TEXAS COMMISSION ON ENVIRONMENTAL QUALITY



NOTICE OF HEARING Williamson County Municipal Utility District No. 52 SOAH Docket No. 582-25-17599 TCEQ Docket No. 2025-0119-DIS TCEQ Internal Control No. D-05232024-057

PETITION.

VORWERK FARMS, LLC, a Texas limited liability company (Petitioner) filed a petition for the creation of Williamson County Municipal Utility District No. 52 (District) with the Texas Commission on Environmental Quality (TCEQ). The petition was filed pursuant to Article XVI, § 59 and Article III, § 52 of the Constitution of the State of Texas; Chapters 49 and 54 of the Texas Water Code; 30 Texas Administrative Code Chapter 293; and the procedural rules of the TCEQ.

The petition states that: (1) the Petitioner holds title to a majority in value of the land to be included in the proposed District; (2) there is no lienholder on the property other than Texas Farm Credit Services, FLCA; (3) the proposed District will contain approximately 152.29 acres of land, more or less, located entirely within Williamson County, Texas; (4) no portion of land within the proposed District is within the corporate limits or extraterritorial jurisdiction of any city, town or village in Texas.

The petition further states that the proposed District will (1) purchase, construct, acquire, improve, or extend inside or outside of its boundaries any and all works, improvements, facilities, plants, equipment, and appliances necessary or helpful to supply and distribute water for municipal, domestic, and commercial purposes; (2) to collect, transport, process, dispose of and control domestic, and commercial wastes; (3) to gather, conduct, divert, abate, amend and control local stormwater or other local harmful excesses of water in the District; and (4) to purchase, construct, acquire, improve, or extend inside or outside or its boundaries such additional facilities, systems, plants and enterprises, road facilities, and park and recreational facilities, as shall be consonant with the purposes for which the District is created.

According to the petition, a preliminary investigation has been made to determine the cost of the project, and it is estimated by the Petitioners, from the information available at this time, that the cost of said project will be approximately \$43,255,000 (\$35,200,000 for water, wastewater, and drainage facilities, \$1,955,000 for recreational and \$6,100,000 for road facilities).

CONTESTED CASE HEARING.

The State Office of Administrative Hearings (SOAH) will conduct a preliminary hearing via Zoom videoconference. A Zoom meeting is a secure, free meeting held over the internet that allows video, audio, or audio/video conferencing.

10:00 a.m. - June 4, 2025

To join the Zoom meeting via computer:

https://soah-texas.zoomgov.com/

Meeting ID: 161 598 4536 Password: TCEQ7599

or

To join the Zoom meeting via telephone: (669) 254-5252 or (646) 828-7666

Meeting ID: 161 598 4536 Password: 54699850

Visit the SOAH website for registration at: http://www.soah.texas.gov/ or call SOAH at (512) 475-4993.

The purpose of a preliminary hearing is to establish jurisdiction, name the parties, establish a procedural schedule for the remainder of the proceeding, and to address other matters as determined by the judge. The evidentiary hearing phase of the proceeding, which will occur at a later date, will be similar to a civil trial in state district court. The hearing will be conducted in accordance with Chapter 2001, Texas Government Code; Chapters 49 and 54, Texas Water Code; Chapter 395, Texas Local Government Code; TCEQ rules, including 30 Texas Administrative Code (TAC) Chapter 293; and the procedural rules of the TCEQ and SOAH, including 30 TAC Chapter 80 and 1 TAC Chapter 155. To participate in the hearing as a party, you must attend the hearing and show you would be affected by the petition in a way not common to members of the general public.

In accordance with 1 Tex. Admin. Code § 155.401(a), Notice of Hearing, "Parties that are not represented by an attorney may obtain information regarding contested case hearings on the public website of the State Office of Administrative Hearings at www.soah.texas.gov, or in printed format upon request to SOAH."

INFORMATION.

For information concerning the hearing process, please contact the TCEQ Office of the Public Interest Counsel (MC 103), P.O. Box 13087, Austin, Texas 78711-3087, telephone (512) 239-6363. For additional information, contact the TCEQ Water Supply Division, Districts Section (MC 152), P.O. Box 13087, Austin, Texas 78711-3087, telephone (512) 239-4691. General information regarding the TCEQ can be found at our web site at www.tceq.texas.gov

Persons with disabilities who plan to attend this hearing and who need special accommodations at the hearing should call the SOAH Docketing Department at (512) 475-4993, at least one week prior to the hearing.

Issued: May 5, 2025

Laurie Gharis, Chief Clerk Texas Commission on Environmental Quality

PETITION FOR CREATION OF WILLIAMSON COUNTY MUNICIPAL UTILITY DISTRICT NO. 52 (OR NEXT AVAILABLE NUMERICAL DESIGNATION)

THE STATE OF TEXAS

§

COUNTY OF WILLIAMSON

§ §

TO THE TEXAS COMMISSION ON ENVIRONMENTAL QUALITY:

VORWERK FARMS, LLC, a Texas limited liability company (herein the "Petitioner"), holding title to a majority in value of the land described in Exhibit A attached hereto and incorporated herein for all purposes, as indicated by the certificate of ownership provided by the Williamson Central Appraisal District, and acting pursuant to the provisions of Chapters 49 and 54, Texas Water Code, together with all amendments and additions thereto, respectfully petitions the Commissioners of the Texas Commission on Environmental Quality (the "TCEQ") for the creation of a municipal utility district, and in support thereof would respectfully show the following:

I.

The name of the proposed District shall be WILLIAMSON COUNTY MUNICIPAL UTILITY DISTRICT No. 52 (or next available numerical designation) (herein the "District"). There is no other conservation and reclamation district in Williamson County, Texas, with the same name.

II.

The District shall be created and organized under the terms and provisions of Article XVI, Section 59 of the Texas Constitution and Chapters 49 and 54, Texas Water Code, together with all amendments and additions thereto.

III.

The District shall have all the rights, powers, privileges, authority and functions conferred by and be subject to all duties imposed by the Texas Water Code and the general laws relating to municipal utility districts. The District shall contain 152.29 acres of land, more or less, situated in Williamson County, Texas. All of the land proposed to be included may properly be included in the District. The land proposed to be included within the District consists of one tract, as described by metes and bounds in Exhibit A attached hereto and incorporated herein for all purposes (the "Land").

Petitioner holds fee simple title to the Land. Petitioner hereby represents that it owns a majority in value of the Land which is proposed to be included in the District, as indicated by the certificate of ownership provided by the Williamson Central Appraisal District.

V.

Petitioner represents that there are no lienholders on the Land, other than Texas Farm Credit Services, FLCA, and that there are no residents on the Land.

VI.

The general nature of the work proposed to be done by the District at the present time is the purchase, design, construction, acquisition, maintenance, ownership, operation, repair, improvement and extension of a waterworks and sanitary sewer system for residential and commercial purposes, and the construction, acquisition, improvement, extension, maintenance and operation of works, improvements, facilities, plants, equipment and appliances helpful or necessary to provide more adequate drainage for the District, and to control, abate and amend local storm waters or other harmful excesses of waters, all as more particularly described in an engineer's report filed simultaneously with the filing of this petition, to which reference is hereby made for more detailed description, and such other purchase, construction, acquisition, maintenance, ownership, operation, repair, improvement and extension of such additional facilities, including roads, park and recreational facilities, systems, plants and enterprises as shall be consistent with all of the purposes for which the District is created.

VII.

There is a necessity for the improvements above described. The territory to be included in said proposed District is not within the corporate boundaries or extraterritorial jurisdiction of any city and will be developed for residential and commercial purposes. There is not available within the area proposed to be included in the District an adequate waterworks system, sanitary sewer system, drainage and storm sewer system, roads, or park and recreational facilities, and the health and welfare of the present and future inhabitants of the District and of the areas adjacent thereto require the purchase, construction, acquisition, maintenance and operation of an adequate waterworks system, sanitary sewer system, and drainage and storm sewer system, roads and park and recreational facilities.

VIII.

The proposed improvements are feasible and practicable. There is an ample supply of water available, and the terrain of the territory to be included in the proposed District is such that a waterworks system, a sanitary sewer system, and drainage and storm sewer system, roads and park and recreational facilities can be constructed at a reasonable cost.

IX.

A preliminary investigation has been made to determine the cost of the proposed District's waterworks system, sanitary sewer system, and drainage and storm sewer system projects, and it is now estimated by the Petitioner, from such information as it has at this time, that such cost will be approximately \$35,200,000.

Χ.

A preliminary investigation has been made to determine the cost of the proposed District's road projects, and it is now estimated by the Petitioner, from such information as it has at this time, that such cost will be approximately \$6,100,000.

XI.

A preliminary investigation has been made to determine the cost of the proposed District's park and recreational facilities, and it is now estimated by the Petitioner, from such information as it has at this time, that such cost will be approximately \$1,955,000.


XII.

The total cost of the proposed District's projects is estimated by the Petitioner to be approximately \$43,255,000.

WHEREFORE, the Petitioner respectfully prays that this petition be properly filed, as provided by law; that all interested persons be notified of the procedures for requesting a public hearing on this petition as required by 30 Tex. Admin. Code §293.12; that this petition be set for consideration at a date to be fixed in keeping with the provisions of Chapters 49 and 54, Texas Water Code, and the rules of the TCEQ; that, if necessary, a hearing be held and notice thereof be given as provided in Chapters 49 and 54, Texas Water Code, and the rules of the TCEQ; that this petition be in all things granted; that the District be created and five directors thereof appointed to serve until their successors are duly elected and qualified; and that such other orders, acts, procedure and relief be granted as are proper and necessary and appropriate to the creation and organization of the District, as the TCEQ shall deem proper and necessary.

RESPECTFULLY SUBMITTED this
VORWERK FARMS, LLC a Texas limited liability company By: Name: Blace Yantis Title: Manager
THE STATE OF Texas s S COUNTY OF Bexar s This instrument was acknowledged before me on this 30 day of 2024, by Blake Youth S VORWERK FARMS, LLC, a Texas limited liability company, on behalf of said limited liability company.
MICHELLE THI HOANG Notary Public, State of Texas Comm. Expires 01-05-2026 Notary ID 133517899 Notary Public, State of Notary Public, State of Notary Public, State of

EXHIBIT A



LEGAL DESCRIPTION 152.29 ACRES OF LAND

152.29 ACRES OF LAND LOCATED IN THE WILLIAM J. BAKER SURVEY, NUMBER 2, ABSTRACT NUMBER 65, WILLIAMSON COUNTY, TEXAS AND BEING A PORTION OF THAT CERTAIN CALLED 152.545 ACRES OF LAND CONVEYED TO, WILBERT J. VORWERK, AS DESCRIBED IN DOCUMENT 2016044897 OF THE OFFICIAL PUBLIC RECORDS OF WILLIAMSON COUNTY, TEXAS; SAID 152.294 ACRES BEING MORE PARTICULARLY DESCRIBED AS FOLLOWS:

BEGINNING, AT A FOUND IRON ROD WITH RED CAP MARKED "TRIAD SURVEYING" ON THE NORTHWEST LINE OF COUNTY ROAD 367, A VARIABLE WIDTH RIGHT-OF-WAY, THE SOUTH CORNER OF SAID 152.545 ACRE TRACT AND THE EAST CORNER OF A 52.390 ACRE TRACT DESCRIBED IN DOCUMENT 2019014334 OF THE OFFICIAL PUBLIC RECORDS OF WILLIAMSON COUNTY, TEXAS;

THENCE, N 21°32'08" W, WITH THE COMMON LINE OF SAID 152.545 ACRE TRACT AND SAID 52.390 ACRE TRACT, A DISTANCE OF 2763.00 FEET TO A TO A SET 1/2" IRON ROD WITH "CUDE" CAP AT THE NORTH CORNER OF SAID 52.390 ACRE TRACT AND A REENTRANT CORNER OF SAID 152.545 ACRE TRACT;

THENCE, S 68°08'47" W, WITH THE COMMON LINE OF SAID 152.545 ACRE TRACT, SAID 52.390 ACRE TRACT, AND A 78.562 ACRE TRACT DESCRIBED IN DOCUMENT 2019014333, A DISTANCE OF 1149.11 FEET TO A FOUND 1/2" IRON PIPE ON THE NORTHWEST LINE OF SAID 78.562 ACRE TRACT AND THE EAST CORNER OF A 7.853 ACRE TRACT DESCRIBED IN VOLUME 2711, PAGE 393 OF THE OFFICIAL RECORDS OF WILLIAMSON COUNTY, TEXAS;

THENCE, N 21°41'20" W, WITH THE COMMON LINE OF SAID 152.545 ACRE TRACT, SAID 7.853 ACRE TRACT, AND A 49.476 ACRE TRACT DESCRIBED IN VOLUME 2711, PAGE 385 OF THE OFFICIAL RECORDS OF WILLIAMSON COUNTY, TEXAS, A DISTANCE OF 1747.78 FEET TO A TO FOUND T-POST AT THE WEST-MOST CORNER OF SAID 152.545 ACRE TRACT THE NORTH CORNER OF SAID 49.476 ACRE TRACT AND ON THE SOUTH RIGHT-OF-WAY LINE OF CHANDLER ROAD, A VARIABLE WIDTH RIGHT-OF-WAY;

THENCE, WITH THE NORTHWEST LINES OF SAID 152.545 ACRE TRACT AND THE SOUTH RIGHT-OF-WAY LINE OF SAID CHANDLER ROAD, THE FOLLOWING BEARINGS AND DISTANCES:

NORTHEASTERLY, ALONG A NON-TANGENT CURVE TO THE LEFT, SAID CURVE HAVING A RADIAL BEARING OF N 16°36'00" W, WITH A RADIUS OF 2100.00 FEET, A CENTRAL ANGLE OF 03°56'39", AN ARC LENGTH OF 144.56 FEET, AND A CHORD BEARING AND DISTANCE OF N 71°25'41" E, 144.53 FEET, TO A FOUND IRON ROD IN CONCRETE FOR A POINT OF TANGENCY:

N 69°27'21" E, A DISTANCE OF 1416.04 FEET TO A SET 1/2" IRON ROD WITH "CUDE" CAP AT THE NORTH CORNER OF SAID 152.545 ACRE TRACT AND THE WEST CORNER OF A 57 ACRE TRACT DESCRIBED IN VOLUME 549, PAGE 186 OF THE DEED RECORDS OF WILLIAMSON COUNTY, TEXAS;

THENCE, S 21°50'10" E, WITH THE COMMON LINE OF SAID 152.545 ACRE TRACT AND SAID 57 ACRE TRACT, A DISTANCE OF 1707.26 FEET TO A FOUND IRON ROD AT A REENTRANT CORNER OF SAID 152.545 ACRE TRACT AND THE SOUTH CORNER OF SAID 57 ACRE TRACT;

THENCE, N 68°10'36" E, WITH THE COMMON LINE OF SAID 152.545 ACRE TRACT AND SAID 57 ACRE TRACT, A DISTANCE OF 1005.63 FEET TO A FOUND 2-INCH IRON PIPE IN CONCRETE AT A NORTHEAST OF SAID 152.545 ACRE TRACT AND THE WEST CORNER OF A 137.656 ACRE TRACT DESCRIBED IN DOCUMENT 199980705 OF THE OFFICIAL PUBLIC RECORDS OF WILLIAMSON COUNTY, TEXAS;

THENCE, S 21°40'18" E, WITH THE COMMON LINE OF SAID 152.545 ACRE TRACT AND SAID 137.656 ACRE TRACT, A DISTANCE OF 2768.00 FEET TO A SET 1/2" IRON ROD WITH "CUDE" CAP AT THE EAST-MOST CORNER OF SAID 152.545 ACRE TRACT AND THE NORTHWEST RIGHT-OF-WAY LINE OF SAID COUNTY ROAD 367;

THENCE, S 68°22'27" W, WITH THE SOUTHEAST LINE OF SAID 152.545 ACRE TRACT AND THE NORTHWEST RIGHT-OF-WAY LINE OF SAID COUNTY ROAD 367, A DISTANCE OF 1427.55 FEET TO THE **POINT OF BEGINNING** AND CONTAINING 152.29 ACRES OF LAND, MORE OR LESS.

) 09-21-21

YURI V. BALMACEDA WHEELOCK REGISTERED PROFESSIONAL LAND SURVEYOR NO. 6815

CUDE ENGINEERS

4122 POND HILL ROAD, SUITE 101 SAN ANTONIO, TEXAS 78231

TBPELS FIRM NO. 10048500

TBPE FIRM NO. 455

JOB NO. 0404.000



TEXAS COMMISSION ON ENVIRONMENTAL OUALITY



NOTICE OF DISTRICT PETITION TCEQ Internal Control No. D-05232024-057

PETITION. VORWERK FARMS, LLC, a Texas limited liability company (Petitioner) filed a petition for the creation of Williamson County Municipal Utility District No. 52 (District) with the Texas Commission on Environmental Quality (TCEQ). The petition was filed pursuant to Article XVI, § 59 of the Constitution of the State of Texas; Chapters 49 and 54 of the Texas Water Code; 30 Texas Administrative Code Chapter 293; and the procedural rules of the TCEQ.

The petition states that: (1) the Petitioner holds title to a majority in value of the land to be included in the proposed District; (2) there is no lienholder on the property other than Texas Farm Credit Services, FLCA and the lienholder consents to the creation of the proposed District; (3) the proposed District will contain approximately 152.29 acres of land, more or less, located entirely within Williamson County, Texas; (4) no portion of land within the proposed District is within the corporate limits or extraterritorial jurisdiction of any city, town or village in Texas.

The territory to be included in the proposed District is depicted in the vicinity map designated as Exhibit "A," which is attached to this document.

The petition further states that the work to be done by the proposed District at the present time is the purchase, design, construction, acquisition, maintenance, ownership, operation, repair, improvement, and extension of a waterworks and sanitary sewer system for residential and commercial purposes, and the construction, acquisition, improvement, extension, maintenance and operation of works, improvements, facilities, plants, equipment and appliances helpful or necessary to provide more adequate drainage for the District, and to control, abate and amend local storm waters or other harmful excesses of waters, all as more particularly described in an engineer's report filed simultaneously with the filing of the petition, to which reference is hereby made for more detailed description, and such other purchase, construction, acquisition, maintenance, ownership, operation, repair, improvement and extension of such additional facilities, including roads, parks and recreational facilities, systems, plants and enterprises as shall be consistent with all of the purposes for which the District is created.

According to the petition, a preliminary investigation has been made to determine the cost of the project, and it is estimated by the Petitioner, from the information available at this time, that the cost of said project will be approximately \$43,255,000 (\$35,200,000 for water, wastewater, and drainage facilities, \$1,955,000 for recreational and \$6,100,000 for road facilities).

CONTESTED CASE HEARING. The TCEQ may grant a contested case hearing on this petition if a written hearing request is filed within 30 days after the newspaper publication of this notice.

To request a contested case hearing, you must submit the following: (1) your name (or for a group or association, an official representative), mailing address, daytime phone number, and fax number, if any; (2) the name of the Petitioners and the TCEQ Internal Control Number; (3) the statement "I/we request a contested case hearing"; (4) a brief description of how you would

be affected by the petition in a way not common to the general public; and (5) the location of your property relative to the proposed District's boundaries. You may also submit your proposed adjustments to the petition which would satisfy your concerns. Requests for a contested case hearing must be submitted in writing to the Office of the Chief Clerk at the address provided in the information section below.

The Executive Director may approve the petition unless a written request for a contested case hearing is filed within 30 days after the newspaper publication of this notice. If a hearing request is filed, the Executive Director will not approve the petition and will forward the petition and hearing request to the TCEQ Commissioners for their consideration at a scheduled Commission meeting. If a contested case hearing is held, it will be a legal proceeding similar to a civil trial in state district court.

INFORMATION. Written hearing requests should be submitted to the Office of the Chief Clerk, MC-105, TCEQ, P.O. Box 13087, Austin, TX 78711-3087. For information concerning the hearing process, please contact the Public Interest Counsel, MC-103, at the same address. General information regarding TCEQ can be found at our web site http://www.tceq.texas.gov/.

Issued: September 11, 2024





WILLIAMSON COUNTY MUD #52 (OR NEXT AVAILABLE NUMERICAL DESIGNATION)

CERTIFICATE OF COURTHOUSE POSTING

THE STATE OF TEXAS	§
	§
COUNTY OF WILLIAMSON	§

I, the undersigned, Mala E Perce hereby certify that I posted a copy of the attached Notice of District Petition of Williamson County Municipal Utility District No. 52 (the "District") from the Texas Commission on Environmental Quality on the bulletin board used for posting public notices of the meetings of the District's Board of Directors at the Williamson County Justice Center on October 7, 2024, as required by 30 Texas Administrative Code §293.12 (b)(2).

WITNESS MY HAND this 7th day of October, 2024.

Courier Depot

Name:_

1220801

TEXAS COMMISSION ON ENVIRONMENTAL QUALITY



NOTICE OF DISTRICT PETITION TCEQ Internal Control No. D-05232024-057

PETITION. VORWERK FARMS, LLC, a Texas limited liability company (Petitioner) filed a petition for the creation of Williamson County Municipal Utility District No. 52 (District) with the Texas Commission on Environmental Quality (TCEQ). The petition was filed pursuant to Article XVI, § 59 of the Constitution of the State of Texas; Chapters 49 and 54 of the Texas Water Code; 30 Texas Administrative Code Chapter 293; and the procedural rules of the TCEQ.

The petition states that: (1) the Petitioner holds title to a majority in value of the land to be included in the proposed District; (2) there is no lienholder on the property other than Texas Farm Credit Services, FLCA and the lienholder consents to the creation of the proposed District; (3) the proposed District will contain approximately 152.29 acres of land, more or less, located entirely within Williamson County, Texas; (4) no portion of land within the proposed District is within the corporate limits or extraterritorial jurisdiction of any city, town or village in Texas.

The territory to be included in the proposed District is depicted in the vicinity map designated as Exhibit "A," which is attached to this document.

The petition further states that the work to be done by the proposed District at the present time is the purchase, design, construction, acquisition, maintenance, ownership, operation, repair, improvement, and extension of a waterworks and sanitary sewer system for residential and commercial purposes, and the construction, acquisition, improvement, extension, maintenance and operation of works, improvements, facilities, plants, equipment and appliances helpful or necessary to provide more adequate drainage for the District, and to control, abate and amend local storm waters or other harmful excesses of waters, all as more particularly described in an engineer's report filed simultaneously with the filing of the petition, to which reference is hereby made for more detailed description, and such other purchase, construction, acquisition, maintenance, ownership, operation, repair, improvement and extension of such additional facilities, including roads, parks and recreational facilities, systems, plants and enterprises as shall be consistent with all of the purposes for which the District is created.

According to the petition, a preliminary investigation has been made to determine the cost of the project, and it is estimated by the Petitioner, from the information available at this time, that the cost of said project will be approximately \$43,255,000 (\$35,200,000 for water, wastewater, and drainage facilities, \$1,955,000 for recreational and \$6,100,000 for road facilities).

CONTESTED CASE HEARING. The TCEQ may grant a contested case hearing on this petition if a written hearing request is filed within 30 days after the newspaper publication of this notice.

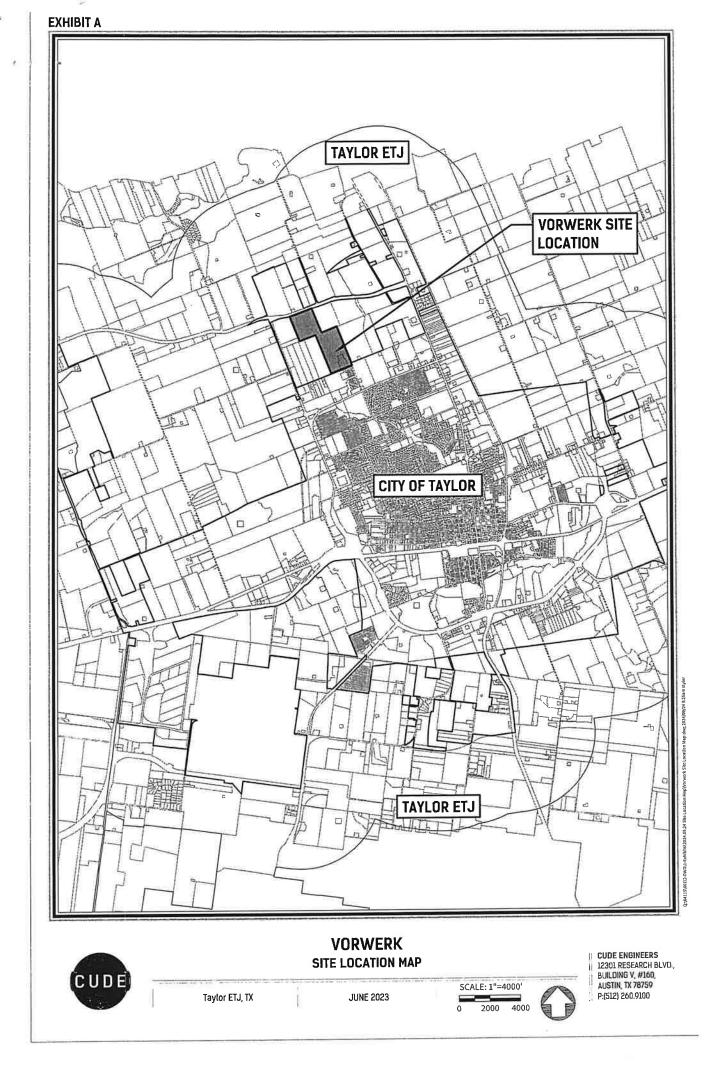
To request a contested case hearing, you must submit the following: (1) your name (or for a group or association, an official representative), mailing address, daytime phone number, and fax number, if any; (2) the name of the Petitioners and the TCEQ Internal Control Number; (3) the statement "I/we request a contested case hearing"; (4) a brief description of how you would

be affected by the petition in a way not common to the general public; and (5) the location of your property relative to the proposed District's boundaries. You may also submit your proposed adjustments to the petition which would satisfy your concerns. Requests for a contested case hearing must be submitted in writing to the Office of the Chief Clerk at the address provided in the information section below.

The Executive Director may approve the petition unless a written request for a contested case hearing is filed within 30 days after the newspaper publication of this notice. If a hearing request is filed, the Executive Director will not approve the petition and will forward the petition and hearing request to the TCEQ Commissioners for their consideration at a scheduled Commission meeting. If a contested case hearing is held, it will be a legal proceeding similar to a civil trial in state district court.

INFORMATION. Written hearing requests should be submitted to the Office of the Chief Clerk, MC-105, TCEQ, P.O. Box 13087, Austin, TX 78711-3087. For information concerning the hearing process, please contact the Public Interest Counsel, MC-103, at the same address. General information regarding TCEQ can be found at our web site http://www.tceq.texas.gov/.

Issued: September 11, 2024



Print Form

TCEQ - Office of the Chief Clerk

MC-105 Attention: Notice Team

PO Box 13087

Austin TX 78711-3087

Applicant Name: WILLIAMSON COUNTY MUD 52

Application Type: PETITION FOR CREATION OF A DISTRICT

AFFIDAVIT OF PUBLICATION

STATE OF TEXAS §		
COUNTY OF: WILLIAMS ON §		
Before me, the undersigned authority, on this day personally appeared		
(name of newspaper representative), who being by me duly		
sworn, deposes and says that (s)he is the (title of newspaper representative)		
of the UKLIAMEN COUNTY SUN SUNDAY SUN; that said newspaper is (name of newspaper)		
regularly published or circulated in County/Countles, (name of county or counties)		
Texas; that the attached notice was published in said newspaper on the following dates:		
OCTOBER 2 2024 and OCTOBER 9 2024. (date or dates of publication)		
Newspaper Representative's Signature		
Subscribed and sworn to before me this theday of		
20 24, to certify which witness my hand and seal of office.		
Notary Public in and for the State of Texas		
(Seal) Notary Public In and for the State of Texas Print or type Name of Notary Public My Commission Expires		
The state of the s		

Southwestern golfers maintain success

he Southwestern

men and women's golf toams are on a roll this fall and with some success.

The women initially won the SCAC Preview in Whitney while the men captured the Rhodes College Invitational in Tumica, Mississippi.

Both teams still have two more fall events.

Both teams still have two more fall events. Senior Rylelgh Erickson guided the women to victorry over the New Course at White Bluff Golf Resort in Central Texas that finished September 17.
Erickson posted rounds of 76-73 for 149.
Other Pirate results were Sydney Jackson 165,

Other Pirate results were Sydney Jackson 155, Rachel Harris 169, Mackenzle Brown 166 and Isabella Valenzuela 182.
The women clipped St. Thomas (Texas) by a single strole with 685; University of Dallas was third and Schreiner University was fourth.

Schreiner University was fourth.

The Pirate women next played in the Texas Legends Cup in Kingsland finishing sixth among the nine teams. The University of Mary Hardin-Baylor won with a potent 604 while.

THE TEXAS GOLFER

Doug Kienitz

the Southwestern women had 638 in the finale that concluded October 1

concuded October 1.
Erickson again led the team with a plus-9 total when Sydney Jackson was plus-18 and Hailey Vardaman was plus-19.

Pirate men

first playoff hole with an even par while Sewanee was plus-5.

LeTourneau came In third with 877, Rhodes 878 and University of Dallas 884. The field included 14 teams.

Texas Commission on Environmental Quality

The person further states that the work to be done by the purposed Clothol at the present time is the purchase, deaton, construction, especialism.

ell led the Pirates with 72-73-71 for even par. That was good for sixth place. Other results were Mat-thew Peesker with plus-5, Bryce Stiemert with plus-5, Williams Suell with plus-7 and Ethan Bridges with rolus-12.

and Ethan Bridges with plus-12.

Next up for both teams occurs in Florida over the Sandestin Golf and Beach Resort in Miramar Beach. The Golfweek Invitational runs from October 13 for three days. three days.

The men's initial event was just slightly challenging.
The Pirates played an initial three rounds and finished with 873, But Sewanee also tallied a final graft the December 1981 and 1982 are the champion for the year and it's not a surprise, although it did take a solid three rounds of golf over The Sun City Men's Golf Association has crowned the champion for the year and it's not a surprise, al-though it did take a solid three rounds of golf over

the trio of courses to claim the trophy.

One round each was contested over Legacy Hills and White Wing layouts, both designed by World Golf Hall of Fame mem-per Billy Casper and Course Round Course.

oven par while Sewanes was plus 5.

Lefourneau came In hird with 877, Rhodes 878 and University of Dallas 184. The field included 14 cams.

Sophomore Ricky Mitch.

he posted 212 over the blue tees. es. He cited the reason for

He cited the reason for his repeat is a "short game is improving." Also, he added "filness and luck."

and luck."

He posted rounds of Legacy Hills 71, Cowan Creek 74 and White Wing

57.
The net flight winners were George Watkins-219 and Alan Conrado-217; Clay Stubbins won the green flight honors with 220.

Among the 9-holers, Jack Schield won with rounds of 46-45-45 over the trio of courses. Schield noted that "I have won some tourna-

ments up north many

Texas senior ladies

Texas senior ladies
The 35th Texas Women's
senior Stroke play event
runs from October 14-16
over a chellenging Lone
Star layout.
The host is the Walden
on Lake Conroe Golf Club
in Montgomery.
The championship is
open to any female amateur-golfer who resides in
Texas and is age 50 or more
mature.

Texas and is age 50 or more mature.

The starting field is limited to 96 players. The format is 54 holes of Individual stroke play with no cut.

The top 16 players, with the lowest handicap indexes will be required to play

was ago niver many
years ago. This is my only
one here in the south."
He cited that "the key
was form the relaw and if
was form the relaw and if
was in the Hermuda rough

Sandesth Golf & Beach,
Miraman Beach Florida
October: 19-20: Berry
Creek CC, senior club
champlonship

NOTICE OF GENERAL ELECTION

Just wedge it out back up play from which range from 5,100 to 5,300 yards.

Hole-in-one

Hole-In-one
Legacy Hills GC, September 23: Jon Rose, No. 4 at 100 yards, gap wedge; witnesses were Dale McJunkin, Ray Foster and Wayne Schaefer

· Future events

October 10: Third/final round of Sun City Wom-en's club championship

en's club championship
October 14-16: 35th Women's Senior Stroke Play,
Walden on Lake Conroe,
Montgomery
October 11-13: Berry
Creek CC championship
October 13-15: Southwestern University men,
Gollweek Invitational,

AVISO DE ELECCION GENERAL

(A br. votatinis regulatidos del Condidado de Willeamon, Texas y Roberto II Texas y Composito de Willeamon, Texas y Roberto II Texas y Composition places Fasic Subsidior valo politico places Fasic Subsidior valo (Cana Fasic T. Am. 16 7 pm. 4) 5 de nordembre de 2004 gara votate en la Blacchia y Compositio y Social film 7 pm. 4) 5 de nordembre de 2004 gara votate en la Blacchia y Compositio y Social film 2 pm. 4) 4 pm. 4 pm.

ELECTION DAY VOTE CENTERS: UBICACIÓN DE LOS CENTROS DE VOTACIÓN EN EL DIA DE LA ELECCIÓN:

Vota Center, Address, Room, City, Zip Codo

Kelly Reeves Athletic Complex, 10211 W Parmer Ln, Conference Room, Austin, 78717 Anderson Mill Limited District, 11500 El Salido Pkwy, Room A / B, Auelin, 78750

Courty and Austin Lakeline, 12833 Rench Road 630 N, Cadar Room,

Gateway Church, 7104 McNeil Dr. Main Lobby, Austin, 78729 Champions School of Real Estate, 13801 Ranch Rd 620 N Ste 100, Sycamore Room, Austin, 78717 Hermony School of Endeavor, 13415 N FM 620, Gymnasium, Austin, 76717

Harffield Performing Arts Center, 5800 McNeil Dr. Lobby, Austin, 78728

Ration Creek Park Community Contact 7017 Elaborat Mountain Till, -Great Room, Austra, 78729 Spicewood Springs Library, #837 Spicewood Springs Rd, Marring Room, Aratin, 76759

SI. Viricent De Paul Catholic Church, 9500 Neenth Ave. Portable Bidg 1 & 2, Austin, 78717 Bethany United Methodist Church, 10010 Anderson Mal Rd, D105 Ministry Center, Austin, 78750

Pinbaliz Lake Creek, 13729 Research Elvd, Purple Room, Austin, 78750 Bartlett City Hall, 140 W Clark St. Council Chambers, Bartlett, 76511

The Senctuary of Ceder Park, 3600 E Whitestone, Multi-Purpose Room, Ceder Park, 78113 The Springs Healthcare & Ruhan Springs Tool Commend Control Tre Lobby, Carles Fam.

Cedar Pelk Randess, 1400 Cypress
Crean Rd, Dell Seating Area, Cedar
Pelk 78610.

Branger, 76530

Granger Biethran Church, 308

W Broodway St, Fellowshi p Hall,
Branger, 76530

ACC Cypress Creek, 1555 Cypress Creek Rd, Bidg 1000, Multipurpose Room 1107, Certer Park, 78513

LISD Child Nutrition Services, 1900 Gouger Country Dr. Room 200, Gedar Park, 78513

Hyat Place Apple, 1315 E New, Hope Dr. Moving Space 1, Cedar Park, 18613

Staybridge Suries Coder Park, 1110 Arrow Point Dr. Boardroom, Cedar . Park, 78513

Reagan Elamentery School, 1700 E Park St, Gymnasium, Cedar Park,

Transport of the Hills Server Cector, 408 Ridgewood Dr. TV Room, Cader Park, 79613

Georgelown Annex, 100 Wilca Way, HR108, Georgelown, 78828 Carver Cenier for Families, 1200 W 17th St. Brightwell Room, Georgetown, 78626

Georgetown City Half, 608 Martin Luther librag In Et, Community Room, Georgetown, 78678 Georgetown ISD Technology Building, 603 Lakeway Dr, Conference Room, Georgetown, 2007a

Harrysoriun Center for Leadership and Learning, 507 E University Ave. Cafeteria, Georgetown, 78826

Georgatown Randells, 5721* Wittamp Dr. Dell Seating Area, Georgatown, 78533 The Oaks Community Center - Sun Chy 301 Del Webb Blvd, Oaks Floom, Geografiant, 2443

Gity of Georgetown Fire Station #6, 6700 Williams Dr. Community Room, Georgetown, 78503 Wike Central Maintenance Feeling 3151 SE Incer Loop, Training Room, Georgetown, 78526

First Bapust Church of Georgetown, 1333 W University Ave. Viorship . Center Foyer, Georgetown, 76525 The Delaney at Georgetown Village, 359 Village Commons Bvd, Great Hall, Georgetown, 76028 Southwestern University, 1001 Southwestern Elvd, Howry Center, Georgetown, 78626

Northstar Georgeown, 2401 Wastinghouse Rt., Great Room, Georgelows, 79856

Herlage Baptist Church, 1601 FM 971, Room 102 & 103, Georgetown, 78626 Emmaus Charch of Georgalown, \$000 E Hwy 29, Africa, Georgalown, 74,004

Coder Park Recrestion Center, 1435
Main St, Brazos, Cotoredo, San
Gabriel Rooms, Ceder Park, 78613
7653

New Hope Christian Church, 9850 FM 1880 South, Worship Center, Hullo 78634

Wilco Hutto Annex, 321 Ed Schmidt Blvd, Sulle 200, Hutto, 78634 James Memorial Park Community Center, 1651 CR 305, Community Center, James, 76537 Sorterra MUD, 510 Somerra 5Nd, Clubhouse, Jamell, 76537

Cool Water MUD Clubbouse, 401 Fighting Seebees Run, Clubbouse, James, 76537 Larksour Elementary School, 424 Rusk Bluff Ave. Gymnastum, Leander, 78541

Tanvin Elementary School, 1280 Logan Del Way, Gymnasium, Leander, 78041

Silles Middle School, 3250 Barley Rd, Gymnasium, Leander, 78641 Park at Crystel Fals, 7860 183A, Clubhouse, Phase Two, Leander, 78641

First Baplist Church Leander, 10000 FM 2243, Gymnualum, Leander, 78641

Liberty Hill roun School, 16500 W SH 24, Lobby, Liberty Hill, 76542 Liberty His ISO Gyrs Arrest, 501 Forwar St. Gymnaelum, Liberty Hit, 76540

Legacy Ranch High School, 450 CR 258, Athletic Entrance Lobby, Liberty Hill, 78842

Round Rock Presbyterian Church, 4010 Eath Base Rd, Fallowship Hell, Round Rock, 75561

Fern Stuff MUD Community Center, 7320 Wyoming Springs Dt. Canyon Room, Round Rook, 76751 Park of Siena, 6001 Co Rd 110, Clubhouse, Round Rock, 76065

Round Rock Sports Center, 2400 Chisholm Tr. Tournament Room, Round Rock, 78564 Embassy Sulles Round Rock, 270 Bass Pro Dr. Bluebell Room, Round Rock, 78885

Forest Creek Elementary School, 3505 Forest Creek Dr. Parlable 076, Round Rock, 72664

Palm Valley Lutheran Church, 2500 E Palm Valley Blvd, Back Porch Bldg, Round Rock, 78885 Wilco Jesler Annex, 1801 E Old Settlors Blvd, Anderson & Harrell Rooms, Round Rock, 78584 Allen F. Baca Contet, 301 W Begded Am, Building 2, Grand Room, Round Rook, 78164

Radiant Church, 1205 Round Rock Ava Ste 109, The Living Room, Round Rock, 78881 Winguise by Wyndham, 1209 N 34 35, High Tech Hopm, Round Rock, 78564

Taxes State University Round Rock, 1555 University Blod, Avery Blog Room 256, Round Rock, 76166 Steep Inn & Sulles, 1980 S IH 35, Meeting Room, Round Rock, 78881 Taylor ISD Event Center, 3101 N Main St, Event Center, 1910, 78574 Witco Expo Center, 5350 88 Picket Td. Ron Marrison Meeting Room





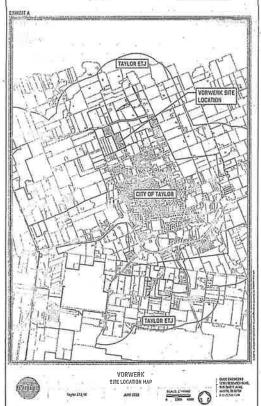
Public Notice Focalmile: (448) 803-7914 - Emilt: kelyumocanyaw.not

dbergneccom

opac Expressway, 2 res 78731 : (512) 472-0506

Texas Commission on Environmental Quality





(406) 202 0(4) DATE: (Festia) 37/2024 9.01 AM John (Astuario), by: T. Schrader, Deputy (Delegado)

Texas Commission on Environmental Quality

