SFR-056/18 July 2019



Joint Groundwater Monitoring and Contamination Report - 2018

Prepared by the Texas Groundwater Protection Committee

Contributing State Agencies and Organizations: Texas Commission on Environmental Quality Texas Water Development Board Railroad Commission of Texas Texas Department of State Health Services Texas Department of Agriculture Texas State Soil and Water Conservation Board Texas Alliance of Groundwater Districts Texas A&M AgriLife Research Bureau of Economic Geology of the University of Texas at Austin Texas Department of Licensing and Regulation

Joint Groundwater Monitoring and Contamination Report - 2018

Prepared by Texas Groundwater Protection Committee

> SFR-056/18 July 2019

TEXAS GROUNDWATER PROTECTION COMMITTEE

<https://tgpc.texas.gov/>



Committee Membership

Texas Commission on Environmental Quality Texas Water Development Board Railroad Commission of Texas Texas Department of State Health Services Texas Department of Agriculture Texas State Soil and Water Conservation Board Texas Alliance of Groundwater Districts Texas A&M AgriLife Research Bureau of Economic Geology of The University of Texas at Austin Texas Department of Licensing and Regulation

The *Joint Groundwater Monitoring and Contamination Report* was designed and produced by the Texas Groundwater Protection Committee in fulfillment of requirements given in Section 26.406 of the Texas Water Code. The effort was partially funded by the U.S. Environmental Protection Agency. While the information contained in the report represents the contribution of each individual participating agency and group, the report as a whole is the work of the committee and does not necessarily reflect all of the views and policies of each participating organization.

Authorization for use or reproduction of any original material contained in this publication, which is not obtained from other sources, is freely granted. The committee would appreciate acknowledgment.

Published and distributed by the Texas Commission on Environmental Quality PO Box 13087 Austin TX 78711-3087

The TCEQ is an equal opportunity employer. The agency does not allow discrimination on the basis of race, color, religion, national origin, sex, disability, age, sexual orientation or veteran status. In compliance with the Americans with Disabilities Act, this document may be requested in alternate formats by contacting the TCEQ at (512) 239-0028, Fax 239-4488, or 1-800-RELAY-TX (TDD), or by writing P.O. Box 13087, Austin, TX 78711-3087.

ACRONYMS

Agencies, Divisions, and Programs:

BS/EACD	Barton Springs/Edwards Aquifer Conservation District
USDOE	United States Department of Energy
DSHS	Department of State Health Services
USEPA/EPA	United States Environmental Protection Agency
MSD	Municipal Setting Designation
RRC	Railroad Commission of Texas
SMRD	RRC Surface Mining and Reclamation Division
TAMAR	Texas A&M AgriLife Research
TAGD	Texas Alliance of Groundwater Districts
TCEQ	Texas Commission on Environmental Quality
TDA	Texas Department of Agriculture
TDLR	Texas Department of Licensing & Regulation
TGPC	Texas Groundwater Protection Committee
TNRCC	Texas Natural Resource Conservation Commission (predecessor to TCEQ)
TNRIS	Texas Natural Resources Information System
TPWD	Texas Parks and Wildlife Department
TSSWCB	Texas State Soil & Water Conservation Board
TWDB	Texas Water Development Board
USGS	United States Geological Survey
UTBEG	Bureau of Economic Geology of The University of Texas at Austin

TCEQ Programs

•	
ENF	Enforcement Division
OCE	Office of Compliance and Enforcement
OOW	Office of Waste
OW	Office of Water
PRSD	Permitting & Registration Support Division
RMD	Radioactive Materials Division
RMD/UTA	Radioactive Materials Division/Uranium and Technical Assessments
REM/CA	Remediation Division/Corrective Action
REM/DCRP	Remediation Division/Dry Cleaners Remediation
REM/PST	Remediation Division/Petroleum Storage Tank
REM/SF	Remediation Division/Superfund
REM/SSDAP	Remediation Division/Superfund Site Discovery and Assessment
REM/VC	Remediation Division/Voluntary Cleanup
REM/VCBSA	Remediation Division/Voluntary Cleanup, Brownfields Site Assessment
REM/VCIO	Remediation Division/Voluntary Cleanup, Innocent Owner/Operator
RO	Regional Offices
TRRP	Texas Risk Reduction Program
UIC	Underground Injection Control
VCP	Voluntary Cleanup Program
WAD	Water Availability Division
WQD/WQAS	Water Quality Division/Water Quality Assessment Section
WPD/IHW	Waste Permits Division/Industrial & Hazardous Waste
WPD/MSW	Waste Permits Division/Municipal Solid Waste
WSD/PDW	Water Supply Division/Public Drinking Water

State Legislation

TSWDA	Texas Solid Waste Disposal Act
TAC	Texas Administrative Code
THSC	Texas Health and Safety Code
TWC	Texas Water Code

Federal Legislation

CERCLA	Comprehensive Environmental Response, Compensation, and Liability Act
CWA	Clean Water Act
FIFRA	Federal Insecticide, Fungicide, and Rodenticide Act
HSWA	Hazardous & Solid Waste Amendments to RCRA, 1984
RCRA	Resource Conservation and Recovery Act
SDWA	Safe Drinking Water Act
UMTRCA	Uranium Mill Tailings Radiation Control Act

Other Abbreviations

CAFO	concentrated animal feeding operation
CFR	Code of Federal Regulations
СОС	chemicals of concern
CSGWPP	comprehensive state groundwater protection program
GCD	groundwater conservation district
GIS	geographic information system
IPD	Interagency Pesticide Database
LPST	leaking petroleum storage tank
MCL	maximum contaminant level
MSW	municipal solid waste
NPL	national priorities list
NPS	non-point source
NORM	naturally-occurring radioactive material
OSSF	on-site sewage treatment facility
PCLE	protective concentration level exceedance
PMP	pesticide management plan
PMZ	plume management zone
PRP	potentially responsible party
PST	petroleum storage tank
RQ	reportable quantity
TDS	total dissolved solids
SWCD	soil and water conservation district
USDW	underground source of drinking water
WCU	waste control unit

Contents

I.	SUMMARY	1
1 ((Purpose and Scope Notification to Local Officials and Public Information Groundwater Protection Groundwater Monitoring Groundwater Contamination	2 3 4
II.	GROUNDWATER PROTECTION	13
]	Texas Groundwater Protection Committee	13
	Federal Involvement and Coordination State Groundwater Protection Strategy TGPC Meetings	15
	Groundwater Protection Policy	
	Groundwater Classification System	
ł	Risk-Based Remediation Programs	18
	The Texas Risk Reduction Program	19
	Municipal Setting Designations	
	Railroad Commission of Texas Remediation Programs	23
(Groundwater Contamination	24
	Reporting of Groundwater Contamination	25
	Reporting Unauthorized Discharges and Spills	
	Notification to Local Officials	
	Notification to Private Water Well Owners	27
I	Public Information	29
	State Agencies' Files	29
	Other Reports and Publications	
III.	USER'S GUIDE	33
F	Rules and Definitions Related to Report Compilation	33
	Jsing the Contamination Case Description Tables	
	Data Fields	
	How Do I Find More Information About a Specific Case? Enforcement Status Matrix	
	Enforcement Status Matrix	
		00

Activity Status Codes	
IV. GROUNDWATER PROTECTION PROGRAM DESCRIPTIONS	43
Texas Commission on Environmental Quality	43
Enforcement Division Regional Offices	
Permitting and Registration Support Division	
Radioactive Materials Division	
Remediation Division	
Waste Permits Division	54
Water Quality Division	58
Water Quality Planning Division	
Water Availability Division	
Water Supply Division	61
	60
Texas Water Development Board	
Railroad Commission of Texas	
Oil and Gas Division	67
Surface Mining and Reclamation Division	
Surface Filling and Rectaination Division	00
Texas Department of State Health Services	71
Texas Department of Agriculture	72
Texas State Soil and Water Conservation Board	
Texas Alliance of Groundwater Districts	
Texas A&M AgriLife Research	
The Bureau of Economic Geology of The University of Texas at Au	stin78
Texas Department of Licensing and Regulation	79
V. GROUNDWATER CONTAMINATION CASE DESCRIPTION TABL	LES81
Table 1. TCEQ Groundwater Contamination Case Descriptions	ТСЕО-1
Table 1a. Summary of TCEQ Groundwater Contamination Cases	
Table 2. RRC Groundwater Contamination Case Descriptions	
Table 2a. Summary of RRC Groundwater Contamination Cases	
VI. APPENDICES	A-1
Appendix 1 Members and Depresentatives of the TCDC	۸ D
Appendix 1. Members and Representatives of the TGPC	
Appendix 2. Texas Groundwater Protection Policy Appendix 3. Groundwater Classification System	
Appendix 5. Groundwater Classification System	
Appendix 4. Rules of the TGPC	
Appendix 6. District and Regional Offices	
Appendix 7. Contacts for Agency Programs	

Appendix 8. Inactive CasesA-2	24
Table 3. Inactive Groundwater Contamination Cases, 1994-2017A-2	25

FIGURES

Figure 1. 20-Year Case History of Groundwater Contamination
Figure 2a. 20-Year Case History of Groundwater Contamination: Total, New, and
Completed Cases
Figure 2b. 20-Year Case History of Groundwater Contamination: Trends for
Activity Status Codes12
Figure 3. Private Water Well Owner Notifications in Calendar Year 201828
Figure 4. Groundwater Contamination Case Descriptions - Data Fields35
Figure 5. Enforcement Status Matrix
Figure 6a. Enforcement Status Matrix - Enforcement Status Codes
Figure 6b. Enforcement Status Matrix - Activity Status Codes
Figure 7. Texas Water Development Board Results of Analyses - 201865
Figure 8. TWDB and Cooperator Sampling Locations - 2018
Figure 9. TCEQ Enforcement Status Summary TCEQ-66
Figure 10. TCEQ County Contamination Map TCEQ-67
Figure 11. RRC Enforcement Status SummaryRRC-18
Figure 12. RRC County Contamination MapRRC-19
Figure 13. Groundwater Classification System of the TGPCA-8
Figure 14. Spill Response Reportable QuantitiesA-12

I. SUMMARY

The Texas Groundwater Protection Committee (TGPC) was created by the 71st Texas Legislature in 1989 to bridge gaps between existing state groundwater programs and to optimize water quality protection by improving coordination among agencies involved in groundwater activities. The resulting statute is located in Texas Water Code (TWC), <u>§§26.401 through 26.408</u>, which sets out the state's groundwater protection policy and provides legislative recognition for the TGPC. The statute requires the TGPC to accomplish the following:

- Coordinate the groundwater protection activities of its members.
- Develop and update a comprehensive groundwater protection strategy for the state.
- For each area in which groundwater is not protected by current regulation, study and recommend appropriate groundwater protection programs to the legislature.
- Before the beginning of each biennial legislative session, file a report of the TGPC's activities and recommendations for groundwater protection legislation to the Governor, Lieutenant Governor, and Speaker of the House of Representatives.
- Each year publish this *Joint Groundwater Monitoring and Contamination Report* (*Joint Report*).

This is the TGPC's 30th edition of the *Joint Report*, which was first issued in 1990. As required in the statute, each report is based on data from the previous calendar year.

This report describes the status of groundwater monitoring programs for each TGPC member, and describes 3,307 groundwater contamination cases documented or under enforcement during the 2018 calendar year. The report further describes the enforcement status of each case of groundwater contamination in the accompanying tables.

Purpose and Scope

Members of the TGPC conduct groundwater monitoring activities to assess ambient groundwater quality and either conduct or require groundwater monitoring at regulated facilities or associated with regulated activities to comply with groundwater protection regulations. This report describes the status of those monitoring activities and provides a general overview of each member's groundwater monitoring activities on a program by program basis.

This report also provides the status of documented groundwater contamination cases that are reasonably suspected of having been caused by activities regulated by state agencies. The report includes a description of each groundwater contamination case that was newly documented during the previous calendar year, and a description of each case that was documented during previous periods for which remedial or enforcement action was not complete at the time the preceding report was issued. The <u>report tables</u> contain the status of enforcement action for each listed case.

Groundwater contamination is broadly defined in this report as any detrimental alteration of the naturally-occurring quality of groundwater. However, the definition is limited to contamination thought to be associated with activities under the jurisdiction of the contributing agencies and affecting usable-quality groundwater. The definition does not include naturally occurring groundwater conditions, such as a high degree of mineralization that may exceed established standards for public supplies of drinking water. The scope of the report is further limited to groundwater contamination that has been documented and to cases that are currently under enforcement action.

Historical cases of documented contamination are not included unless enforcement action is still active, open, or ongoing. However, inactive or closed cases that have been included in joint reports from 1994 through 2017 as "action completed," with a notation of "no further action needed," and those that use institutional or engineering controls where groundwater contamination is still present, are included separately in <u>Appendix 8.</u> Although agency action is complete and no enforcement action is currently active for these cases, <u>Table 3</u>, <u>"Inactive Groundwater Contamination Cases"</u> provides a record that groundwater contamination may still be present.

For the groundwater contamination cases, the report provides technical and administrative agency file numbers and site locations. Agency district and regional office locations (<u>Appendix 6</u>), and contact information (<u>Appendix 7</u>) is provided to assist those who are interested in obtaining or reviewing case-specific data. In addition, for each agency, the report includes information on monitoring and regulatory rules and policies of groundwater-related programs. This information is compiled to assist the public and state policy makers in interpreting the status of groundwater contamination in the state and the degree of state agency response directed toward the contamination.

This report satisfies the legislative requirement of TWC, §26.406 to provide the enforcement status of each case. However, there are specific geographic constraints and the enforcement authorities and procedures of each contributing entity that one should consider when interpreting the report. The conclusions on groundwater contamination and the related specific enforcement actions taken by each individual agency are not subject to the review of the TGPC.

Notification to Local Officials and Public Information

This *Joint Report* is compiled and made available to the public to provide the annual status of groundwater monitoring associated with the regulatory, planning, and administrative programs of state agencies and local groundwater conservation districts (GCDs). The report also gives the annual status of documented groundwater contamination cases that are reasonably suspected of having been caused by activities under the jurisdiction of those programs. Monitoring is discussed in the individual program descriptions.

State law (<u>TWC, §26.406</u>) requires the agencies that have groundwater protection responsibilities to maintain a file of all documented cases of groundwater contamination. This information is a matter of public record and is available for review by contacting the reporting agency. All groundwater contamination cases documented or under enforcement during 2018 are listed in <u>Tables 1 and 2</u> of this document.

TWC, §26.406 requires that the *Joint Report* tabulate all cases of groundwater contamination documented or under enforcement for the preceding calendar year, TWC, §5.236 requires the TCEQ to provide notice to local officials about groundwater contamination that may affect drinking water supplies in their area. <u>Table 1</u> identifies these cases with a "Y" in the column headed "§5.236."

Either a hard copy of this report or a letter notification with a web link to access it is provided to county judges and local public health entities to supply information on potential groundwater impacts to drinking water supplies within the listed counties. The *Joint Report* serves as the TCEQ's secondary notice to local officials, who should have received letters advising them of new cases, as well as newly confirmed cases, meeting the criteria of potential impact to drinking water. The TWC, §5.236 cases are identified in the report only during the first year that the case is determined to affect or have the potential to affect a public drinking water supply. There are 36 reported TWC, §5.236 cases identified in Table 1.

<u>TWC, §26.408</u> became effective on September 1, 2003, and requires TCEQ to provide notice of groundwater contamination to affected GCDs and to owners of potentially affected private drinking water wells. This law requires the TCEQ to provide the notice within 30 days of the date the agency either becomes aware of or documents the contamination, and requires the TGPC to adopt rules to prescribe the form and content of the required notice. TGPC rules in Title 31, Texas Administrative Code (31 TAC), §601.10, effective on November 12, 2003, prescribe the contents for these notices of groundwater contamination (<u>Appendix 4</u>).

Groundwater Protection

TWC, Chapter 26 empowers the TCEQ to establish the level of water quality to be maintained, and to control sources of pollutants that may affect the quality of water in the state, including groundwater. Certain activities requiring the regulatory protection of groundwater are also under the jurisdiction of the Texas Railroad Commission (RRC), the Texas Department of Agriculture (TDA), the Texas State Soil and Water Conservation Board (TSSWCB), and the Texas Department of Licensing and Regulation (TDLR).

The Texas Alliance of Groundwater Districts (TAGD) as an organization has no regulatory or enforcement mandate, but some GCDs have limited authority for action on groundwater contamination. The TWDB has certain monitoring responsibilities regarding groundwater characterization and planning, but is not authorized to regulate activities that may contaminate groundwater. Texas A&M Agrilife Research (TAMAR) and the Bureau of Economic Geology of the University of Texas at Austin (UTBEG) conduct research activities related to groundwater. The goal of the state's groundwater protection policy as stated in <u>TWC, §26.401</u>, (also see <u>Appendix 2</u>) is for usable and potentially usable groundwater to be protected and maintained. The policy recognizes that among other things, the state's aquifers are variable both in their potential for beneficial use and in their susceptibility to contamination. This policy aims for nondegradation and maintaining water quality for existing and potential uses of groundwater, consistent with protecting the environment and public health and welfare, and maintaining and enhancing the long-term economic health of the state.

The policy recognizes that a goal of nondegradation does not mean zero-contaminant discharge. It is recognized that the responsible state agencies will utilize best professional judgement in attaining the stated goals and policy.

The TGPC identified groundwater classification (<u>Appendix 3</u>) as an important tool to be used in the implementation of the state's groundwater protection policy and developed a <u>groundwater classification system</u> for use by state agencies. Through classification, the groundwaters in the state can be categorized, and member agencies can then specify protection or restoration measures based on groundwater quality and present or potential use. The classification developed by the TGPC is based on water quality criteria supporting present and potential uses.

The state's policy on groundwater contamination is that the quality should be restored if feasible. Recognizing that, in some cases, it may not be technically possible or costeffective to clean groundwater to its original quality, the TGPC recommends an approach that focuses on protection of groundwater for its highest quality use related to human health and the environment, while addressing the costs of available remediation technologies.

Groundwater Monitoring

The groundwater monitoring programs of the participating entities generally fall within one of three categories:

- regulatory agencies that require or conduct monitoring to assure compliance with guidelines and regulations for the protection of groundwater from discharges of contaminants,
- agencies or entities that conduct monitoring to assess ambient or existing groundwater quality conditions and track changes in water quality over time, or
- agencies or entities that conduct research activities related to groundwater resources and groundwater conservation.

This report includes detailed monitoring program descriptions for each of the participating entities within Section IV, entitled "<u>Groundwater Protection Program</u> <u>Descriptions</u>."

Each regulatory agency that requires or conducts groundwater monitoring to assure compliance with guidelines and regulations to protect groundwater from discharges of contaminants has its own monitoring program requirements and procedures. Criteria used to assess the need for groundwater monitoring vary among the agencies. The TCEQ's Office of Waste (OOW) and Office of Water (OW) regulate a total of just over 16,000 facilities, and nearly half of those are active public water supply wells. The RRC regulates over 40,000 sites, with a large majority of regulated RRC facilities in the UIC program (88 percent). Nearly 35,000 regulatory wells are utilized for groundwater monitoring purposes in the state, with most of those facilities (approximately 96 percent) under the jurisdiction of the TCEQ, and the remainder under the jurisdiction of the RRC.

The TWDB and the member districts of the TAGD monitor groundwater to assess ambient groundwater quality conditions and to track changes in water quality over time. In 2018, monitoring program activities reported by the TWDB and participating organizations involved 302 water wells and monitoring sites (including springs). The TWDB also maintains a groundwater database for their ambient monitoring program, which includes information on over 140,000 sampling sites such as wells and springs.

Additionally, monitoring programs are sometimes developed for water-quality assessment studies that target specific geographic areas, specific contaminants or constituents, or specific activities. Contamination cases discovered by these entities through groundwater studies or sampling programs are referred to the regulatory agency with appropriate jurisdiction.

The ambient groundwater monitoring network has historic limitations for the parameters that have been analyzed. For example, there are very few historical analyses available for constituents that could generally be attributed to anthropogenic (that is, human-influenced) sources; and there is also limited data for constituents such as volatile and synthetic organic compounds and certain heavy metals.

Ambient monitoring has not traditionally targeted pesticides. Drinking water analyses conducted under the Safe Drinking Water Act (SDWA) include some pesticides in their suite of chemicals; however, this program targets "finished" water rather than ambient groundwater. Analyses conducted under the United States Geological Survey (USGS) National Water Quality Assessment program also include pesticides in a wide range of constituents. The TCEQ, TWDB, and members of TAGD have conducted a cooperative sampling program since the year 2000, which mainly addresses the pesticides atrazine and metolachlor, where the TCEQ analyzes ambient groundwater samples collected by TWDB and GCD staff.

In general, the TCEQ and RRC's waste disposal programs monitor existing and permitted facilities. Groundwater monitoring requirements have been established for these programs: petroleum storage tank (PST), industrial and hazardous waste (IHW), municipal solid waste (MSW), underground injection control (UIC), pollution cleanup, and enforcement programs. Initiatives in the municipal and industrial wastewater permitting program have required groundwater monitoring at facilities where activities pose a higher risk to groundwater quality. Additionally, permits required for surface storage and disposal of oil and gas waste and brine retention ensure the protection of groundwater by requiring pond liners, leak detection systems, groundwater monitoring, or a combination of these methods. TCEQ's Water Supply Division (WSD) regulates public water supply wells. Public water systems receive sufficient monitoring to ensure that violations of drinking water standards are detected and addressed before water is distributed to consumers.

There is currently no state program that requires monitoring of domestic wells, though some GCDs do have programs that routinely monitor private water wells for ambient conditions or suspected contamination. In addition, the TWDB's Groundwater Monitoring program includes many types of wells, including domestic wells. The TDLR is responsible for licensing water well drillers, responding to complaints, and routinely checking compliance with TDLR rules; while the TAMAR provides water quality outreach, continuing education programs, and other educational services.

Groundwater Contamination

Most of the groundwater contamination cases listed in this report were documented through regulatory requirements for compliance monitoring, and the majority were identified during release-detection monitoring in the TCEQ's PST program. Other information in this report identifies groundwater contamination cases that have been documented through investigations in response to groundwater contamination complaints, permits, or self-reporting. However, groundwater contamination is most commonly detected when site-specific groundwater monitoring is conducted at waste disposal or product storage sites.

Groundwater contamination is defined by the TGPC and described in Section II of this report under the heading "<u>Groundwater Contamination</u>" as well as <u>Appendix 4</u>, "<u>Rules of the TGPC</u>." These rules define *groundwater contamination* as the detrimental alteration of the naturally occurring physical, thermal, chemical, or biological quality of groundwater, reasonably suspected of having been caused by the activities of entities under the jurisdiction of the agencies discussed in this report.

The TGPC recognizes that groundwater contamination may result from many sources, including current and past oil and gas production and related practices, agricultural activities, industrial and manufacturing processes, commercial and business endeavors, domestic activities, and natural sources that may be influenced by human activities. The contamination cases identified in this report are primarily those where contaminants were discharged to the surface, to the shallow subsurface, or directly to groundwater from activities such as the storage, processing, transport, or disposal of products or waste materials.

Documented in this report are 3,307 groundwater contamination cases. These cases are presented in a table in Section V, entitled "<u>Groundwater Contamination Case</u> <u>Description Tables</u>." Approximately 83 percent (2,756) of the documented cases fall under the jurisdiction of the TCEQ. The remainder are under the jurisdiction of the RRC (551 cases, or approximately 17 percent).

The most common contaminants reported include gasoline, diesel, and other petroleum products such as benzene, toluene ethylbenzene, and xylenes (BTEX). These constituents are reflective of the fact that over 40 percent of TCEQ's documented contamination cases were reported by the PST Program. Some of the other contaminants found at the sites in this report include heavy metals; organic

compounds such as phenols, trichloroethylene, carbon tetrachloride, dichloroethylene, naphthalene, creosote constituents, and various solvents; and pesticides.

The *Joint Report* indicates the status of enforcement action for each case of groundwater contamination. The tables include codes describing the enforcement status and the activity status for each case. In general, regulatory programs are structured to achieve the desired degree of environmental protection at the lowest possible level of agency oversight. The enforcement status code represents the level of agency procedural action in pursuing investigation and remediation. Still, describing an agency's enforcement actions presents only half the regulatory picture, as enforcement is ineffective if the required corrective actions are not carried out. In this report, agency activities dealing with contamination incidents are assigned an activity status code, which represents the current action addressing the assessment and mitigation of the contamination case. These two indicators (enforcement status and activity status codes) are plotted as a matrix to illustrate the overall enforcement status of each

An enforcement status summary "matrix" is located at the end of each groundwater contamination case table in this report. This matrix shows the number of cases that have been assigned each enforcement status code, and the various codes are discussed in detail in the "<u>USER'S GUIDE</u>" of this report. Specific enforcement actions are typically described in each agency's program description.

The total number of groundwater contamination cases documented and identified by the TGPC in the past twenty years of *Joint Reports* are tabulated in <u>Figure 1</u>, along with the activity status for these cases. All of the 3,307 cases listed in the data tables of this report have documented groundwater contamination. The activity status for each case is identified in the tables, and is summarized as follows for calendar year 2018 (the Activity Status Code, or ASC, is noted in parentheses for each item):

- No activity has occurred in 290 reported cases (ASC=0).
- Detection of contamination is confirmed (validated) in 234 cases (ASC=1).
- Investigations are ongoing for the largest number of cases: 1,021 (ASC=2).
- Corrective action planning is complete in 201 cases (ASC=3).
- Action was implemented in 440 cases (ASC=4).
- Monitoring action is ongoing in 632 cases (ASC=5).
- Action is completed for 498 cases (ASC=6).
- In 12 cases there was no activity status information provided.

Figures 2a and 2b also illustrate data from the past twenty years. <u>Figure 2a</u> is a graph showing the total number of documented contamination cases, the number of new cases of contamination, and the number of sites where enforcement action was completed, plotted against the calendar year of the report. <u>Figure 2b</u> is a graph showing the historical activity status of groundwater contamination cases, plotted against the calendar year of the report.

Several general observations may be drawn from the limited data represented in <u>Figures 1</u>, <u>2a</u>, and <u>2b</u>. However, the limitations of the data do not allow for forecasting of probable trends. In addition, the use of the term "trend" may be too definitive, and should only be considered as a general observation of the historic data compiled to date.

As provided in previous reports, the number of new cases had decreased each year until 1995, but then increased through 1998. These increases are chiefly attributed to increased release detection activity in the Texas Natural Resource Conservation Commission (TNRCC, now the TCEQ), PST program, as well as to the initiation of milestone deadlines related to detection monitoring and cleanup expense reimbursement. These milestone deadlines required some types of remediation activities to be in place before the end of 1998 to qualify for reimbursement. Another part of the upward trend in the number of new cases can also be attributed to cases being reported under the Voluntary Cleanup Program (VCP) of the TCEQ, which was established in 1995.

Historically, the number of new groundwater contamination cases documented each year has been greater than the number of cases in which action was completed during the same year. This was evident in the initial publication of the report in 1989, and continued through the 1999 calendar year. It should be noted that the elevated number of cases where action had been completed in the initial report was cumulative up to the end of 1989, because this reporting period was open-ended, including historical cases before 1989.

Starting in 2000, the number of new groundwater contamination cases has remained lower than previous years, and has remained relatively stable. New cases have ranged from a low of 272 in 2014 to a high of 654 in 2005. The average number of new cases during that period is approximately 477, which is significantly lower than the number of new cases each year before 2000. The number of new cases reported in 2018 was about 23% lower than the previous year, which is within the general variance seen since 2000.

The number of completed cases has varied over the years, and has remained relatively steady for the past 20 years, with year-to-year variances from the 20-year annual average of 745 cases completed. In 2018 there were 498 cases with the status "action completed," a 9-percent increase from the previous year.

The number of cases shown as having "contamination confirmed" peaked in 1991 at 1,717 cases, and while they have since fluctuated, there was a general decline until 2013. For the past five years the number of cases has remained relatively steady, with 2018 having the lowest number with this status (234 cases).

Cases listed as being under "ongoing investigation" and cases with "corrective action planning" status reached a relative plateau from 1992 through 1996. The number of cases shown as being under "ongoing investigation" began to rise again in 1996, to peak in 1999 and has generally declined since 2000; and for the past three years, have been relatively steady at approximately 1,100 cases, with 2018 the lowest to date at 1,021 "ongoing investigations." The cases with "corrective action planning" status have followed a similar trend, with the most recent three years decreasing to a low of 201

cases. Reasons for these trends may be because groundwater contamination tends to move slowly, and remediation can be time consuming.

Cases listed as having "action implemented" reached a relative plateau approximately one year after the plateau seen for "corrective action planning" and shows a general trend lower most years beginning in 2000. This may indicate that the cases are moving through the sequence of actions that should ultimately lead to completion. The overall numbers likely reflect the maturing of the TCEQ regulatory programs, though some differences may be seen if there are case increases resulting from regulatory initiatives.

For all the agencies and entities over the 20-year period from 1999 through 2018 (Figure 1), action was completed on a total of 14,727 groundwater contamination cases, and each of these cases was dropped from the successive annual report. Action was completed on 498 cases in 2018, meaning the desired remedy was achieved or no further regulatory action was required.

ACTIVITY STATUS	1999	2000	2001	2002	2003	2004	2005	2006	2007	2008	2009	2010	2011	2012	2013	2014	2015	2016	2017	2018
TOTAL CASES	8065	7567	7435	7069	6750	6746	6132	5576	5267	4729	4503	4268	3923	3627	3563	3424	3407	3444	3426	3307
NEW CASES	1314	623	585	582	464	645	654	548	566	492	412	384	365	431	419	272	276	440	509	389
NO ACTIVITY	67	63	90	103	91	96	158	149	157	217	234	259	51	132	165	167	195	217	258	290
CONTAMINATION CONFIRMED	1512	1035	1032	1091	821	1107	968	1149	799	620	525	428	301	284	227	341	332	373	288	234
ONGOING INVESTIGATION	4241	4219	3387	3816	3810	2928	2456	2121	1978	2048	1879	1613	1766	1457	1480	1257	1168	1055	1147	1021
CORRECTIVE ACTION PLANNING	343	190	165	209	242	233	242	267	261	247	208	289	376	289	335	328	305	229	216	201
ACTION IMPLEMENTED	549	1050	974	955	925	873	912	843	759	807	685	794	760	750	628	594	587	475	454	440
MONITOR ACTION	368	210	179	283	373	393	427	433	442	518	323	575	745	613	623	671	678	674	615	632
ACTION COMPLETED	1064	833	970	739	725	1277	1171	884	1102	687	646	729	768	510	460	362	404	442	456	498
NO STATUS GIVEN	7	64	51	15	8	25	9	1	2	2	3	5	5	3	4	4	4	6	30	12

Figure 1. 20-Year Case History of Groundwater Contamination

Note: 21 cases had two activity status codes in 2018: "Action Implemented" and "Monitor Action."

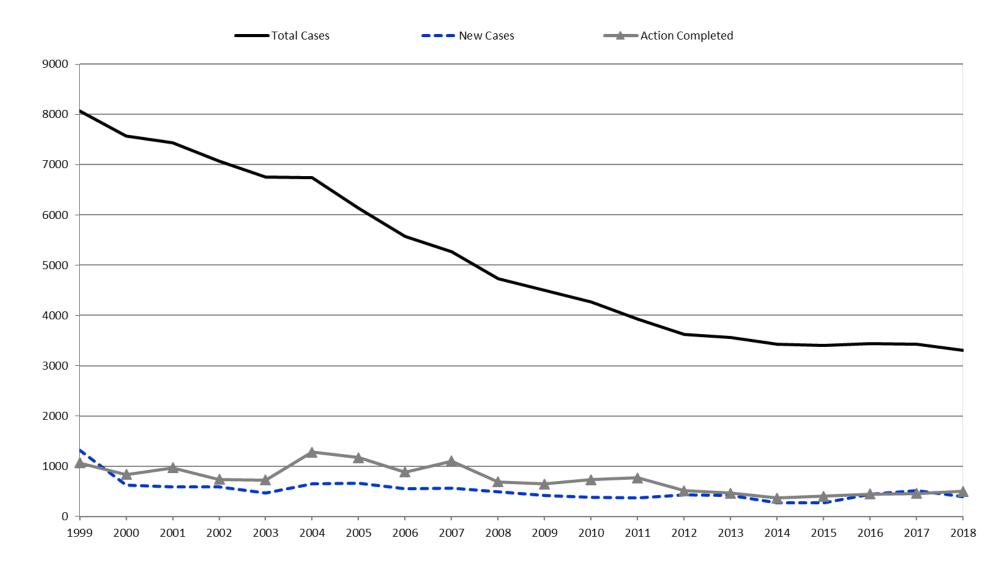


Figure 2a. 20-Year Case History of Groundwater Contamination: Total, New, and Completed Cases

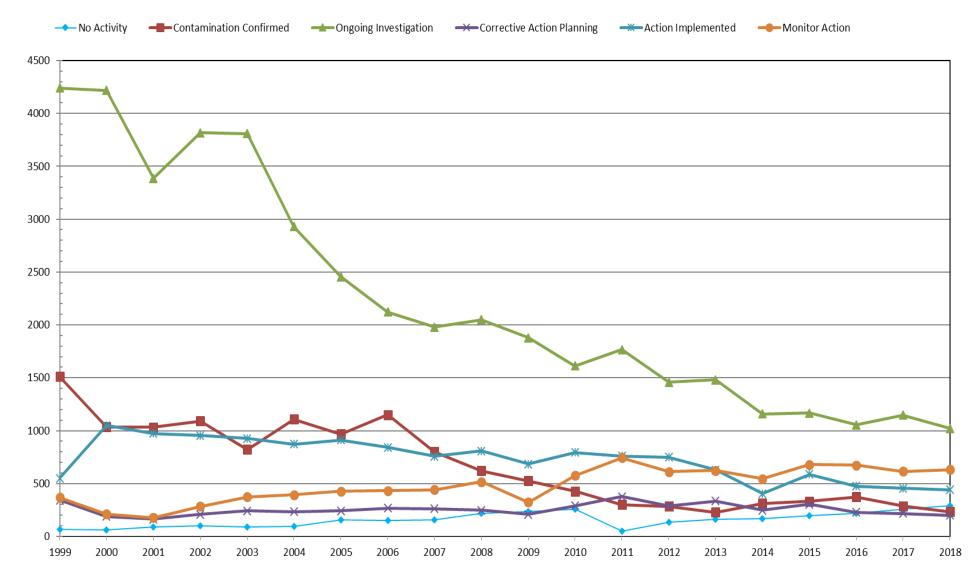


Figure 2b. 20-Year Case History of Groundwater Contamination: Trends for Activity Status Codes

II. GROUNDWATER PROTECTION

This section of the *Joint Report* provides an overview of several groundwater protection topics: the TGPC, the state's groundwater protection policy, the TGPC's groundwater classification system, risk-based cleanup levels for groundwater, the definition of "groundwater contamination" as it applies to this report, and notification to and from regulatory agencies concerning groundwater contamination. Additional sources of public information are also discussed.

Texas Groundwater Protection Committee

The 71st Texas Legislature created the TGPC in 1989 to bridge gaps between existing state groundwater programs and to optimize water-quality protection by improving coordination among agencies involved in groundwater activities. State law codified in <u>TWC, §§26.401 through 26.408</u> established the TGPC; outlined the TGPC's powers, duties, and responsibilities; and established the state's groundwater protection policy.

The TGPC actively identifies opportunities to improve existing groundwater quality programs and promotes coordination between agencies. The TGPC also strives to improve or identify areas where new or existing programs could be enhanced to provide added protection. Major responsibilities of the TGPC include:

- improving interagency coordination for groundwater protection;
- developing and updating a comprehensive groundwater protection strategy for the state;
- studying and recommending to the Legislature groundwater protection programs for areas in which groundwater is not protected by current regulation;
- publishing an interagency groundwater monitoring and contamination report;
- each biennium, prior to each regular legislative session, filing a report of the TGPC's activities with the governor, lieutenant governor, and speaker of the House of Representatives, including any recommendations for legislation related to groundwater protection;
- advising the TCEQ on the development of agricultural chemical plans to prevent groundwater pollution; and
- developing the form and content groundwater contamination notices.

By statute, the TGPC's membership is composed of the following individuals or their designated representative:

- the executive director of the TCEQ;
- the executive administrator of the TWDB;
- the executive director of the RRC of Texas;
- the commissioner of health of the Texas Department of Health (now DSHS);
- the deputy commissioner of the TDA;

- the executive director of the TSSWCB;
- a representative selected by the TAGD;
- the director of the Texas Agricultural Experiment Station (now TAMAR);
- the director of the UTBEG; and
- a representative of the Water Well Drillers and Water Well Pump Installers Program of TDLR selected by the executive director of the department.

The TCEQ is designated as the lead agency for the TGPC and administers the activities of the TGPC. The executive director of the TCEQ serves as the TGPC's chairman and the executive administrator of the TWDB serves as the TGPC's vice-chairman. TGPC members and their designated representatives are listed in <u>Appendix 1</u>.

Federal Involvement and Coordination

The TGPC actively coordinates with federal agencies on groundwater protection issues that affect the state. Examples of coordination include:

- Working with federal agencies on issues related to a comprehensive state groundwater protection program
- Working with agencies on issues related to the development of pesticide management plans for the prevention of groundwater contamination
- Regularly providing national level input to federal agencies on groundwater protection and program issues through the Ground Water Protection Council (an association of state groundwater and underground injection control program directors) and the State Federal Insecticide, Fungicide, and Rodenticide Act (FIFRA) Issues Research and Evaluation Group (a group formed by state agricultural regulatory officials and U.S. EPA to discuss and evaluate pesticide matters affecting states), and other state and federal stakeholder and regulatory guidance groups.
- Working closely with the USGS, which is the federal agency with responsibilities that include national level geologic mapping and hydrologic studies. USGS staff have participated in various TGPC-sponsored projects, providing groundwater expertise and opportunities for state input in federally-sponsored research.

In March 1985, the Texas Department of Water Resources, predecessor to the TCEQ and the TWDB, received a grant from the EPA to improve the coordination of groundwater protection activities undertaken by state agencies. In response to this federal initiative, the state formed the interagency Groundwater Protection Committee, which was the predecessor to the TGPC. Since that time, the coordination of groundwater protection activities of the various state programs and agencies and the development of a groundwater protection strategy have been funded through EPA grants administered under the Clean Water Act (CWA), §106.

State Groundwater Protection Strategy

In evaluating the states' activities under the groundwater protection strategy initiative begun in the early 1980s, the EPA concluded that additional efforts were needed to protect the nation's groundwater. The EPA found that existing groundwater protection programs were a patchwork of federal, state, and local efforts that addressed individual sources of contamination rather than attempting to protect the resource as a whole. During fiscal years 1992 and 1993, the EPA published guidance for the development of comprehensive state groundwater protection programs (CSGWPP). The CSGWPP guidance published early in 1993 encourages the states to further develop existing programs into a more comprehensive approach.

Though the CSGWPP program is no longer an active EPA program, the TGPC is charged by statute with developing a comprehensive strategy that coordinates the activities of all the participating agencies and documents what needs to be done to protect groundwater in the State of Texas. The TGPC addressed this duty directly in 1988 through the formal publication of the *Texas Ground Water Protection Strategy* (*Strategy*). Since that time, there have been several documents published that describe changes to the groundwater protection programs and authorities of state agencies with respect to groundwater. This includes the Texas Ground Water Protection Profiles, 1991, and later the annual *Joint Report*. There have been many changes in agencies and the programs that they administer since 1988. The more recent publications have focused on the water quality aspects of various programs rather than the state strategy for groundwater protection.

Recognizing the changes that had occurred since the state's first groundwater protection strategy was developed, the TGPC decided in January 2001 to begin the process to update it. That process resulted in the document, Texas Groundwater Protection Strategy (TCEQ Publication No. AS-188, February 2003) which provided a road map for the activities of the TGPC. It was divided into thematic sections designed to highlight the state's protection activities, and importantly, identify any gaps that may have needed to be filled among those programs. This Strategy document included:

- the state's groundwater protection goal as established by the Legislature;
- the statewide groundwater classification system and how the state identified contamination and quantity issues;
- the roles and responsibilities of the various state agencies involved in groundwater protection and discussed the TGPC as a coordinating mechanism;
- examples of how the various state agencies implemented groundwater protection programs through regulatory and non-regulatory models;
- how the local, state, and federal agencies coordinated management of groundwater data for the enhancement of groundwater;
- the role that research played in understanding groundwater's importance and the importance of coordinating research;
- public education related to groundwater that was being performed in the state;
- public participation in establishing and implementing groundwater policy;

- a plan to update the groundwater strategy;
- proposals for the next document to identify and rank significant threats to the state's groundwater resources, consideration of the vulnerability of groundwater resources, and a prioritization of actions to address those threats; and
- recommendations and possible actions that could be taken to protect groundwater.

In 2017, the TGPC began the process of updating the *Strategy* again, and at its quarterly public meeting in October 2018, the TGPC adopted the updated *Strategy* (TCEQ Publication No. AS-188, November 2018,

<<u>https://www.tceq.texas.gov/assets/public/comm_exec/pubs/as/188.pdf></u>). The comprehensive strategy for protecting groundwater in Texas includes both the TGPC members' internal programs and the TGPC's internal processes outlined in this adopted *Strategy* update.

The adopted updates streamline the *Strategy* for better integration into the TGPC's vision for all of the committee's mandated reports. By streamlining the documents, the TGPC has sought to reduce redundancy, and increase the inter-dependency between the mandated products of the legislation that created the committee. The adopted updates also represent an initial move toward a dynamic document that is capable of being updated rapidly to respond not only to the rapid advances in groundwater technology and contaminant detection and forecasting, but also to issues that are not anticipated at this time. The TGPC believes that a dynamic strategy, which facilitates addressing not only the "known" groundwater issues, but emerging groundwater issues, is critical to maintaining the protection of the resource.

The principles and the mechanisms that characterize groundwater for protection and conservation identified in the previous *Strategy*, (AS-188, February 2003), are not in any way invalid, amended, modified, or "repealed," and remain in effect. Similarly, no existing groundwater protection measure acquired, adopted, or incurred; nor any rule or order adopted; nor any proceeding instituted by the program areas of any member agency that were pursuant to AS-188 (February 2003), are affected by the adoption of the updated *Strategy*.

The updated *Strategy* addresses a new approach to the contents of the remaining chapters in AS-188 (February 2003), and, as mentioned previously, is the initial framework for a dynamic *Strategy* moving forward.

TGPC Meetings

Members of the public are invited to all TGPC meetings and subcommittee meetings. The TGPC and its subcommittees meet once per quarter.

Meeting times and agendas are published on the TGPC's website at <<u>https://tgpc.texas.gov/meetings/</u>> and in the *Texas Register* on their open meetings website at <<u>http://www.sos.state.tx.us/open/index.shtml</u>>.

The TCEQ maintains written records of all TGPC meetings, and maintains a mailing list of TGPC members (designated and alternate members), agency staff, and interested parties for meeting notification.

Any person interested in attending a TGPC meeting or receiving email notifications may contact the TGPC by email at <u>tgpc@tceq.texas.gov</u> or by phone at (512) 239-4691.

Groundwater Protection Policy

TWC, §26.401 establishes the state's groundwater protection policy (see <u>Appendix 2</u>), which includes a goal of nondegradation of groundwater resources for all state programs. This policy recognizes the variability of the state's aquifers, the importance of maintaining water quality for existing and potential uses, the protection of the environment and the public health and welfare, and the maintenance and enhancement of the long-term economic health of the state. Further, the policy recognizes that groundwater contamination may result from many sources, including current and past oil and gas production and related practices, agricultural activities, industrial and manufacturing processes, commercial and business endeavors, domestic activities, and natural sources that may be influenced by, or may result from, human activities. The use of the best professional judgment by the responsible state agencies in attaining the goal and policy is also recognized.

The policy states that discharges of pollutants, disposal of wastes, and other regulated activities should be conducted in a manner that will maintain present uses and not impair potential uses of groundwater or pose a public health hazard. The programs of the various state agencies are generally coordinated to attain this goal.

Groundwater Classification System

The TGPC and its member agencies recognize that groundwater classification is an important tool to be used in implementing the state's groundwater protection policy. Through classification, the groundwater in the state can be categorized and protection or restoration measures can then be specified by member agencies according to the quality and present or potential use of the groundwater.

The TGPC has developed a Groundwater Classification System for use by state agencies. Four groundwater classes are defined based on the concentration of total dissolved solids (TDS). The names and concentration ranges are based on traditional nomenclature associated with each class. Fresh groundwater is classified as having a TDS concentration range from zero to 1,000 milligrams per liter (mg/l); slightly saline groundwater has a TDS concentration range from 1,000 to 3,000 mg/l; moderately saline groundwater, a TDS concentration range from 3,000 to 10,000 mg/l; and very saline groundwater to brine, a TDS concentration greater than 10,000 mg/l. Quality also determines usability; however, it is implicit in the classification that a waterbearing zone must be able to produce sufficient quantities of water to meet its intended use. <u>Appendix 3</u> of this report contains the Groundwater Classification System developed by the TGPC.

The Groundwater Classification System applies to all groundwater in the state. In assigning a classification, the member agencies attempt to use the natural quality of

the groundwater that is unaffected by discharges of pollutants from human activities. All usable and potentially usable groundwater is subject to the same protection provided by the state's *groundwater protection policy*. Starting with the nondegradation goal, protection or restoration measures can be varied according to the response level set by the classification so long as the following conditions are met:

- current groundwater uses are not impaired;
- potential groundwater uses are not impaired;
- a public health hazard is not created; and
- the quality of groundwater is restored, if feasible.

In determining protection or restoration measures, an agency considers all present or potential beneficial uses of groundwater of a given quality. Generally, drinking water for human consumption would require the highest degree of groundwater protection or restoration. Therefore, protection for this use would arguably be protective of other current or potential uses. These considerations facilitated defining two response levels for purposes of assigning protection or restoration measures that are commensurate with the potential to impact human health and the environment:

- Level I response for the fresh, slightly saline, and moderately saline classes should be based on the current or potential use as a human drinking water supply.
- Level II response for the very saline to brine class should be based on indirect exposure (i.e., by means other than drinking) or no human consumption.

In specifying a protection or restoration measure, member agencies should apply best professional judgment on a case-by-case basis. Evaluations should include such factors as productivity, the availability of alternate sources of water, background concentrations of naturally occurring constituents, the effects of constituents on usability, traditional and potential beneficial uses of the water, economic and technical feasibility of treatment, and projected needs for and types of impacts on these groundwaters.

The classification system is intended to be implemented by member agencies as an integral part of their groundwater protection programs. In addition to its responsesetting function, the classification system fosters consistency among the various programs.

Risk-Based Remediation Programs

The state's policy on groundwater contamination provides that water quality be restored if feasible (<u>Appendix 2</u>), and consequently requires that groundwater be kept reasonably free of contaminants that would interfere with present uses or impair future uses of groundwater. In response, the TCEQ has developed an approach that focuses on protection of groundwater for high quality uses, including human health. The TCEQ, which has primary jurisdiction for the regulatory protection of groundwater, has implemented a risk-based approach in setting cleanup levels that is based on sound science, flexibility, and common sense.

There are many ways that risk-based considerations could be incorporated into a groundwater remediation program. Generally, a risk-based approach takes into consideration the current and/or potential future exposure of humans to unprotective concentrations of contaminants. In addition to consideration of exposure pathways, risk-based determinations using dose-response data are used to calculate human health-protective concentrations of chemicals in environmental media. The primary exposure pathway for humans to groundwater is through ingestion. However, humans can also be exposed via air inhalation of chemicals that have volatilized from groundwater to ambient or indoor air. Also, humans may be exposed to contaminants by dermal contact with and the ingestion of surface water that has been affected by the discharge of contaminated groundwater into the surface water body. Likewise, if humans consume fish from such a surface water body, then the person conducting the assessment would also need to consider fish consumption as an additional human exposure pathway when determining cleanup levels for contaminants in groundwater. Since the mid 1990's, some agency rules have required risk-based concentration levels to be protective not only of human health but also of ecological receptors. The process for determining ecologically-protective concentration levels has been substantially improved in the last decade.

Depending on the level of the risk and the current regulatory policies, risk management may involve no-action, engineering solutions such as soil and groundwater remediation or physical controls, or institutional controls such as deed restrictions or limiting access to the site. Thus, risk-based decision-making can be protective of human health and the environment, and offers a scientifically sound and administratively effective way to respond to the pressures for timely action at large numbers of sites and the efficient use of both public and private resources. The TCEQ has incorporated risk-based corrective action into its rules and policies and has made many of the risk management policy decisions up front to streamline and add consistency to the remediation process.

The Texas Risk Reduction Program

Texas Risk Reduction Program (TRRP) rule is the current remediation rule (30 TAC, Chapter 350) with initial effective date of September 23, 1999. Amendments of various parts were effective September 1, 2003, March 19, 2007, and March 19, 2009. TRRP applies, in various manners, to the: State Superfund; Industrial and Hazardous Waste; Voluntary Cleanup; Underground Injection Control; Municipal Solid Waste; Spill Prevention and Control; Composting; Radioactive Substance; and Wastewater Treatment programs. 30 TAC, § 350.2 (Applicability) describes the manner in which the TRRP rule is applicable to these various TCEQ programs. In addition, the rules of the Dry Cleaner Remediation Program in 30 TAC, Chapter 337 specify use of the TRRP rules for corrective action at eligible dry cleaner sites. The TCEQ has prepared numerous guidance documents to implement the TRRP rules. Please refer to <<u>www.tceq.texas.gov/remediation/trrp/guidance.html</u>> for a current list of available TRRP guidance documents.

On February 25, 2009, the TCEQ adopted changes to 30 TAC, Chapter 334 (Underground and Aboveground Storage Tanks) and 30 TAC, Chapter 350 to remove the requirement that Leaking Petroleum Storage Tank (LPST) sites comply with both 30 TAC, Chapter 334 and Chapter 350 rules. The changes to the rules became effective on

March 19, 2009 and subsequent to that date LPST sites must comply with only the requirements of the 30 TAC, Chapter 334 rules and guidance. Refer to <<u>www.tceq.texas.gov/remediation/pst_rp/pst.html</u>> for current information regarding the remediation of LPST sites in Texas.

TRRP is a risk-based rule in the sense that many of the cleanup levels for the various environmental media are determined through use of risk-based calculations. However, other risk-related factors, such as the location of human points of exposure (POEs) to environmental media and the response objectives for soil and groundwater, are prescribed in the rule for application to all sites rather than being determined on a site-specific basis.

Cleanup levels for chemicals of concern (COCs) under TRRP are referred to as protective concentration levels (PCLs). TRRP uses the federally-promulgated National Primary Drinking Water Regulations maximum contaminant levels (MCL) as groundwater PCLs, when available for a COC. If an MCL is not available for a COC, then a risk-based calculation is used to define the PCL. The PCL for a carcinogenic COC is set such that the risk level from exposure to that COC in groundwater would not exceed 1×10^{-5} (1 in 100,000) and such that the cumulative risk level from exposure to multiple carcinogenic COCs does not exceed 1×10^{-4} (1 in 10,000). The PCL for a noncarcinogenic COC in groundwater is set such that its hazard quotient does not exceed 1 and such that the hazard index from exposure to multiple noncarcinogens does not exceed 10.

TRRP also establishes a groundwater resource classification process that provides criteria to define whether a groundwater-bearing unit containing potentially usable groundwater is a Class 1, 2, or 3 groundwater resource. A groundwater-bearing unit is described as a saturated geologic formation, group of formations, or part of a formation which has a hydraulic conductivity equal to or greater than $1 \ge 10^{-5}$ centimeters/second. Class 1, 2, and 3 resources are defined as follows:

- A Class 1 groundwater resource must meet at least one of the following conditions:
 - a) any groundwater-bearing unit within 1/2 mile of an existing well used to supply drinking water to a public water supply system and that groundwater-bearing unit can contribute COCs to the groundwater production zone of the well based on the chemical properties of the COCs, the hydrogeology, and the construction of the well;
 - b) a groundwater-bearing unit which is the only reliable source of water not more than 800 feet below the land surface that is capable of producing groundwater with a naturally occurring total dissolved solids (TDS) content of less than 1,000 milligrams per liter (mg/l) and at a sustainable rate greater than 5,000 gallons per day to a well with a four-inch diameter casing or an equivalent sustainable rate in gallons per day to a well with a smaller or larger diameter casing; or
 - c) a groundwater-bearing unit capable of yielding groundwater with a naturally occurring TDS content of less than or equal to 3,000 mg/l and at

a sustainable rate greater than or equal to 144,000 gallons per day to a well with a 12-inch diameter casing or an equivalent sustainable rate in gallons per day to a well with a smaller or larger diameter casing, and the natural quality of that groundwater meets all primary drinking water standards.

- A Class 2 groundwater resource includes:
 - a) any groundwater-bearing unit which is a groundwater production zone for an existing well (other than a public supply well) located within 1/2 mile of the affected property and which is used to supply groundwater for human consumption, agricultural purposes, or any purpose which could result in exposure to human or ecological receptors; or
 - b) any groundwater-bearing unit which is capable of producing waters with a naturally occurring TDS content of less than 10,000 mg/l and at a sustainable rate greater than 150 gallons per day to a well with a four-inch diameter casing or an equivalent sustainable rate in gallons per day to a well with a smaller or larger diameter casing.
- A Class 3 groundwater resource includes any groundwater-bearing unit which produces water with a naturally occurring TDS content of greater than 10,000 mg/l or at a sustainable rate less than 150 gallons per day to a well with a four inch diameter casing or an equivalent sustainable rate in gallons per day to a well with a smaller or larger diameter casing.

The standard groundwater response objectives do not apply typically to those stratigraphic units that do not contain enough groundwater to be considered a groundwater-bearing unit (that is, a non-groundwater bearing unit). The PCLs for COCs in Class 1 and 2 groundwater are determined as described above. The PCL for a COC in Class 3 groundwater is 100 times greater than the PCL for that COC in Class 1 or 2 groundwater. The volume of groundwater with COC concentrations that exceed the applicable PCL is described as the protective concentration level exceedence (PCLE) zone. Lower cleanup levels than those required for groundwater ingestion may be necessary to be protective for cross-media exposure pathways such as groundwater-to-air and groundwater-to-surface water.

The POE under TRRP is the location within an environmental medium where a receptor (human or ecological) will be assumed to have a reasonable potential to come into contact with COCs. For Class 1 and 2 groundwater resources, the prescribed POE to groundwater is a well which may be completed at all locations throughout the groundwater PCLE zone. For Class 3 groundwater, the prescribed POE to groundwater is set at all locations throughout the groundwater PCLE zone. Provided the person is authorized by the TCEQ to establish a plume management zone (PMZ) in Class 2 or 3 groundwater, the person may establish an alternate human health POE to groundwater. A PMZ is an exposure prevention approach. In other words, the person is not required to "cleanup" the contaminated groundwater, but is required to manage it and to indefinitely prevent its use. If a PMZ is approved, the person may move the POE from throughout the groundwater PCLE zone to the hydraulically downgradient limit of the PMZ. Alternate POEs and PMZs are discussed thoroughly in the TCEQ guidance document titled "Soil and Groundwater Response Objectives" (RG-366/TRRP-29).

If PCLs are exceeded in the groundwater, a person may choose to conduct a response action so as to achieve the objectives of either Remedy Standard A or Remedy Standard B. Remedy Standard A is a pollution cleanup remedy in that all PCLE zones in surface and subsurface soils, groundwater, and other environmental media must be removed and/or decontaminated to the extent that COC concentrations are less than the applicable PCLs. Physical controls are not allowed as a response action under Remedy Standard A. In contrast, Remedy Standard B, when appropriate, allows exposure prevention response actions (that is, use of physical controls). Additional or more stringent program requirements can apply, such as for hazardous and non-hazardous waste. A response action under either of these remedy standards must be completed within a reasonable time frame.

Under Remedy Standard B, unless a person demonstrates that an affected property meets the qualifying criteria for a modified groundwater response approach, he must use either an active restoration approach or monitored natural attenuation to reduce the concentration of the COCs to the applicable PCLs throughout the groundwater PCLE zone within a reasonable time frame.

Modified groundwater response approaches that may be approved for use under Remedy Standard B include: waste control unit (WCU); technical impracticability; and PMZs. A WCU is a landfill with a liner system and an engineered cap that has been closed pursuant to an approved closure plan, previous regulations, or will be implemented pursuant to an approved response action plan. In the circumstance where an existing or planned WCU overlies an existing groundwater PCLE zone, the TCEQ may approve the exclusion of that portion of the groundwater PCLE zone which directly underlies the WCU from the previously described groundwater response objectives. To use a technical impracticability approach, a person must demonstrate that it is not feasible from a physical perspective using currently available remediation technologies due either to hydrogeologic or chemical-specific factors to reduce the concentrations of COCs throughout all or a portion of the groundwater PCLE zone to the applicable groundwater PCLs within a reasonable time frame. The use of PMZs as a potential alternative approach to the general groundwater response objectives has been discussed previously.

The Petroleum Storage Tank (PST) Program also uses a risk-based approach to corrective action, combining an exposure potential evaluation with risk-based cleanup levels to determine appropriate actions at LPST sites. The risk-based rules, initially effective as of November 8, 1995, are found in 30 TAC, Chapter 334, Subchapter G (Target Concentration Criteria). Numerous guidance documents and memos provide supporting information.

The adoption of the original Risk Reduction Rules in 1993, the PST risk-based rules in 1995, and the Texas Risk Reduction Program rule in 1999 substantiate the TCEQ's philosophy that risk-based cleanups are an acceptable remedial response to affected environmental media. Risk-based corrective action ensures protection of human health and the environment while making response actions more economically feasible than cleanup to background concentrations.

Municipal Setting Designations

In May 2003, the Texas Legislature passed H.B. 3152, providing the TCEQ with the authority to establish Municipal Setting Designations (MSDs), i.e., properties within which the production of groundwater for potable use (e.g., drinking, showering, bathing, cooking, or food crop irrigation) will be restricted and environmental response actions for protection of potable water use will no longer be required. The goal of this law is to reduce corrective action requirements and associated costs for groundwater-bearing units that are not presently used as a potable supply and are not likely to be used as a potable supply in the future. This law took effect on September 1, 2003, and is codified in the Texas Health and Safety Code (THSC), Chapter 361, Subchapter W. However, groundwater concentrations within a MSD must be protective for cross-media exposure pathways, such as groundwater to surface water, which are complete or reasonably anticipated to be completed. Additional information regarding the program is available on the TCEQ's MSD web page at <<wa>www.tceq.texas.gov/remediation/msd.html>.

Corrective action sites subject to TCEQ jurisdiction can apply for an MSD subject to the following requirements:

- *Municipal Area Location.* The corrective action site must be located within the corporate limits or extra-territorial jurisdiction of a municipality. The 80th Texas Legislature, effective May 25, 2007, removed the requirement that a municipality have a population of 20,000 or more. The 82nd Texas Legislature modified the documentation requirements, effective September 1, 2011, for cities with population of two million or more.
- *Public Water Supply Available.* A public drinking water supply must be presently provided or could be provided to the proposed MSD property and to properties within 0.5 mile of the MSD property.
- *Groundwater Use Restriction.* Potable use of groundwater within the proposed MSD must be restricted subject to an ordinance issued by the local municipality or subject to a restrictive covenant that is supported by a resolution passed by the local city council.

During calendar year 2018, 33 MSDs were certified for a total of 386 MSDs certified since 2003. The status of individual MSD applications can be monitored on the MSD web page. Specific information on individual MSD applications can also be obtained from the status information.

Railroad Commission of Texas Remediation Programs

The Site Remediation Section of the RRC of Texas is responsible for the State Managed Cleanup Program, Operator Cleanup Program (OCP), RRC Voluntary Cleanup Program (RRC-VCP), and the Brownfields Response Program (BRP). Oil and Gas cleanup activities fall under the jurisdiction of the RRC and are subject to regulations under Statewide Rule 8, Statewide Rule 20, Statewide Rule 91 (16 TAC, §§3.8, 3.20, and 3.91), and RRC Special Orders.

The Oil and Gas Regulation and Cleanup Fund was created by the 82nd Texas Legislature in 2011 and provides funding for the State Managed Cleanup Program to clean up abandoned oilfield sites. The OCP is tasked with oversight of complex pollution cleanups performed by the oil and gas industry. Complex sites include those that occur in sensitive environmental areas as defined by 16 TAC3.91 (SWR 91). The (RRC-VCP) and BRP provide programs to clean up Oil and Gas-related pollution for persons/entities who did not cause or contribute to the contamination.

Groundwater Contamination

The definition of *groundwater contamination* adopted by the TGPC (31 TAC, § 601.3) for use in this report is included in <u>Appendix 4, "Rules of the Texas Groundwater</u> <u>Protection Committee,"</u> and is paraphrased as follows:

Groundwater Contamination is the detrimental alteration of the naturally occurring physical, thermal, chemical, or biological quality of groundwater. For purposes of including cases in the public files and this *Joint Report*, groundwater contamination is limited to contamination reasonably suspected of having been caused by activities of entities under the jurisdiction of the agencies identified in the TWC, §26.406, TGPC rules, and subsequent legislative amendments. Reported contamination cases are generally limited to those affecting usable quality groundwater (less than 10,000 milligrams per liter of dissolved solids).

The first sentence is based upon the definition of *pollution* provided in TWC, §26.001, and suggests that to identify contamination, the quality of groundwater must be detrimentally altered. The definition implies that a comparison can be made between known background or natural water-quality conditions and a sampling event that indicates the presence of a contaminant not occurring naturally, or a naturally occurring constituent in amounts or at a concentration greater than its naturally occurring concentration. The definition then limits the scope of contamination to sites under the jurisdiction of a TGPC member agency. This limitation excludes naturally occurring saline or highly mineralized water and the intrusion of these waters into usable quality groundwater resources. The contamination cases identified in this report are primarily those where contaminants have been discharged to the surface, to the shallow subsurface, or directly to groundwater from activities such as the storage, processing, transport, or disposal of products or waste materials.

TWC, §26.406 requires the listing and description of documented cases of groundwater contamination reasonably suspected of having been caused by activities under the jurisdiction of state agencies with groundwater protection programs. While the definition of groundwater contamination is broadly interpreted to encompass a large universe of identified cases, the documentation of groundwater contamination should be considered more carefully to assure accuracy and fairness in reporting impacts to groundwater resources. Documentation of contamination requires an evaluation of the significance of the data, the reliability of the data, and proper interpretation of the data.

Information and analyses of groundwater conditions should be representative of the actual conditions at the site. The data must be adequate to justify conclusions or

further actions regarding documenting contamination. Conditions that should be considered include whether a well is completed in more than one aquifer, whether a contaminant is present in the aquifer, or whether a contaminant has been introduced into the well from the surface. These factors are considered necessary and are incorporated into the design of monitoring programs and sampling procedures for each regulatory program, and are also important in the design of an ambient groundwater monitoring program.

Groundwater information must be reliable, and this is especially true for analytical data. A groundwater sample may be subject to inadvertent alteration at many points following its removal from the well to the final laboratory analysis; so it is important to utilize reliable, verifiable procedures for sampling, handling, and laboratory analysis. Before concluding that contamination has occurred, it is often desirable to verify analytical results, such as with resampling and splitting samples with other entities to compare analyses.

Proper interpretation of information and analytical data is essential to documenting groundwater contamination, and it is often necessary to compare sample results to known background water quality to determine if contamination has occurred. Some compounds, such as refined gasoline or synthetic organic compounds, do not occur naturally and their presence in detrimental amounts constitutes contamination. Other constituents such as sodium, chloride, and nitrate are naturally occurring and a comparison to known background water quality is necessary to determine whether contamination has occurred.

As noted earlier, the occurrence of highly mineralized groundwater or the reporting of significant concentrations of dissolved solids and certain other naturally occurring constituents from groundwater monitoring programs does not, of itself, constitute groundwater contamination. Many aquifers contain water categorized as slightly saline to very saline, ranging from 1,000 milligrams per liter of dissolved solids to 10,000 mg/l and greater. Mineralized waters are the result of natural hydrogeologic processes involving restricted circulation, chemical reactivity, and residence time. These conditions exist in many areas of the state and wells producing poor quality water are common.

Reporting of Groundwater Contamination

The Water Code (see <u>TWC</u>, <u>§26.121</u>) prohibits the discharge of waste into or adjacent to water in the state, which includes groundwater. The statute also prohibits other activities that cause pollution of water in the state, including unauthorized discharges from activities regulated by the TCEQ that could impact groundwater.

Numerous state and federal laws require groundwater quality monitoring and notification to regulatory entities when such monitoring indicates an unauthorized discharge has impacted groundwater; and other regulations direct the TCEQ to adopt requirements for monitoring and notification.

Specific monitoring and reporting requirements addressing unauthorized discharges are typically found in rules and regulations specific to the activity being regulated. Section IV of this report (<u>GROUNDWATER PROTECTION PROGRAM DESCRIPTIONS</u>),

details the status of each program's groundwater monitoring activities and groundwater contamination cases.

Reporting Unauthorized Discharges and Spills

The TCEQ is the state's lead response agency for all hazardous substance discharges or spills, discharges or spills of other substances, and certain inland oil discharges or spills that may cause pollution. This authority is derived from TWC, <u>§26.039</u> (*Accidental Discharges and Spills*) and TWC, <u>§§26.261 - 26.267</u> (*Texas Hazardous Substances Spill Prevention and Control Act*). According to TWC, §26.039(b), whenever an accidental discharge or spill occurs at or from any activity or facility which causes or may cause pollution, the individual operating, in charge of, or responsible for the activity or facility shall notify the TCEQ as soon as possible and not later than 24 hours after the occurrence. TWC, §26.039(a) defines an accidental discharge as an act or omission through which waste or other substances are inadvertently discharged into water in the state. The statute further defines a spill as an act or omission in which waste or other substances are deposited where, unless controlled or removed, they will drain, seep, run, or otherwise enter water in the state (including groundwater). These provisions require the individual to notify TCEQ when contamination of soil or groundwater is discovered.

The TCEQ has adopted Spill Prevention and Control Rules at <u>30 TAC, Chapter 327</u>. A *reportable quantity* (RQ) discharge or spill is an unauthorized or accidental discharge or spill of oil, petroleum product, used oil, hazardous waste, industrial solid waste, or other substances into the environment in a quantity equal to or greater than an RQ as defined in the rules. After determining that an RQ or spill has occurred, the responsible person must notify the TCEQ as soon as possible, but no later than 24 hours after its discovery. <u>Appendix 5</u> of this report is a summary of the TCEQ's Spill Prevention and Control Rules.

The RRC is generally responsible for discharges or spills from activities associated with the exploration, development, production, storage, or transportation of oil, gas, and geothermal resources (Texas Natural Resources Code, §§85.042, 91.101, and 91.601). Discharges or spills from brine mining or surface mining are also under the jurisdiction of the RRC. The official rules of the RRC are found in the 16 TAC, Part 1, Chapters 1 through 20 and are available online at <<u>http://www.rrc.texas.gov/general-counsel/rules/current-rules/</u>>.

In general, the RRC has jurisdiction over discharges or spills associated with the transportation of crude oil prior to refining of the oil, and of natural gas prior to its use in manufacturing or as a residential or industrial fuel. Thus, discharges or spills from crude oil or natural gas pipelines are under the jurisdiction of the RRC.

16 TAC §3.20 requires that operators give immediate notice of a fire, leak, spill, or break to the appropriate commission district office. SWR 20 further requires that operators report what steps have been taken, or are in progress, to remedy the reported situation, including quantity of oil, gas, or geothermal resources, lost, destroyed, or permitted to escape. The report of oil loss shall be necessary only in case such oil loss exceeds five barrels in the aggregate.

Reportable releases should be reported to the commission using the H-8 Form: Crude Oil, Gas Well Liquids, or Associated Products Loss Report. A blank copy of the H-8 form is available online at: <<u>https://rrc.texas.gov/media/2697/h-8f.pdf</u>>.

Discharges or spills from pipelines transporting refined products such as gasoline, diesel, or other fuel oils fall under the regulatory jurisdiction of the TCEQ, so the Spill Prevention and Control Rules would apply. As specified under the State of Texas Oil and Hazardous Substances Spill Contingency Plan, the TCEQ serves as the lead agency in directing and approving the response for the discharge or spill of a harmful quantity of crude oil (defined as five or more barrels discharged or spilled on the ground or any quantity discharged or spilled into water) during highway or rail transportation.

Notification to Local Officials

<u>TWC, §5.236</u> requires TCEQ to provide notice to local officials regarding groundwater contamination which may affect drinking water supplies in their area. Notification is provided to county judges and public health officials to supply information on groundwater impacts to drinking water supplies within the county. Notification is also provided to a GCD, if the contamination has occurred or is occurring within its jurisdiction. These cases are identified in the report only during the year the case was reported as new.

<u>Table 1</u> lists the active groundwater contamination cases for the TCEQ in 2018, and those cases requiring notification under TWC, §5.236 are indicated with a "Y" in the column labeled "5.236." Beginning in 1991, the TGPC identified the number of cases subject to these notices through that date, and at that time the total number to date was 507. In subsequent years the numbers have varied. This report for 2018 includes 36 such cases, bringing the current total to 1,354 cases that have been subject to <u>TWC</u>, §5.236 notification (listed as HB 938 cases prior to 1994).

Notification to Private Water Well Owners

Passage of House Bill 3030, 78th Regular Legislative Session (2003), resulted in new TWC, §26.408. The statute requires that when the TCEQ receives notice from another agency or when TCEQ independently documents a case of groundwater contamination, the TCEQ must make every effort to provide notice, via first class mail, to each owner of a private drinking water well that may be affected by the contamination. The notice must be provided within 30 days of the determination, or receipt of information from another agency. Additionally, notice must be provided to any applicable groundwater conservation district.

The TGPC adopted rules (<u>31 TAC, §601.10</u>) as required by statute to "prescribe the form and content of notice" provided to private drinking water well owners by the TCEQ. These rules became effective on November 12, 2003 (see <u>Appendix 4</u>). TCEQ staff meet semimonthly to review groundwater contamination cases resulting in mailed notice to well owners within the mandated timeframe. Twenty-six (26) cases of contamination during calendar year 2018 required notice to private drinking water well owners and are listed in Figure 3.

	Site	Contamination	Date Reviewed	Date Notices Mailed	Number of Mailed Notices
1.	SWR 34918 Air Liquide Large Ind, Ector County	TPH, 1,1-DEC, Pentachlorophenol and Arsenic	01/02/48	02/01/18	3
2.	LPST 119841 Fanwood Food Mart, Montgomery County	Benzene, ethylbenzene	02/06/18	03/05/18	1
3.	LPST 120387 Fresno Fiesta Mart, Fort Bend County	Benzene, toluene, Ethylbenzene and MTBE	02/06/18	03/22/18	43
4.	SWR 62005 Reese AFB, Lubbock County	Per- and polyfluroalkyl substance (PFAS)	03/06/18	05/09/18	70
5.	VCP 2917 Richland Hills Community Center, Dallas County	Benzene, MTBE, PCE, arsenic, barium and lead	03/20/18	04/19/18	1
6.	VCP 2916 Family Dollar, Freestone	PCE, TCE, and vinyl chloride	04/17/18	05/08/18	4
7.	LPST 120400 MJ Mart, Grayson County	Benzene	05/01/18	05/31/18	1
8.	LPST 118514 Porter Springs Mini Mart, Houston County	Benzene, Toluene and MTBE	05/01/18	05/31/18	5
9.	SWR 62005 Reese AFB, Lubbock County	Per- and polyfluroalkyl substance (PFAS)	03/06/18	07/05/18	161
10.	LPST 117244 G's Gas and Grocery, Palo Pinto County	BTEX, MTBE	07/03/18	07/23/18	4
11.	VCP 2933 United Suppliers Lubbock Terminal, Lubbock County	Nitrate	07/17/18	07/31/18	9
12.	VCP 2414 CPS Plains/Agriliane Dry Fertilizer Terminal, Yoakum County	Nitrate	07/17/18	07/31/18	2
13.	LPST 120202 7-11, Victoria County	BTEX	08/07/18	09/07/18	9
14.	DCRP 301 MW Cleaners, Harris County	Perchloroethylene	09/18/18	10/16/18	7
15.	DCRP 282 Central Cleaners, Montgomery County	Perchloroethylene, trichloroethylene, cis- 1,2-DCE	10/02/18	10/29/18	2

Figure 3. Private Water Well Owner Notifications in Calendar Year 2018

	Site	Contamination	Date Reviewed	Date Notices Mailed	Number of Mailed Notices
16.	DCRP 23 Former Time Cleaners, Montgomery County	perchloroethylene, trichloroethylene, cis- 1,2-DCE	10/02/18	10/30/18	1
17.	LPST 116790 Herman's Garage, Robertson County	BTEX, MTBE	10/2/18	11/02/18	1
18.	LPST 120583 King Shell, Harris County	BTEX, MTBE	10/16/18	11/21/18	3
19.	LPST 120509 Dril-Quip, Harris County	BTEX, MTBE	10/16/18	11/21/18	7
20.	LPST 116838 Krolczyk Meats, Inc., Waller County	Benzene	12/18/18	1/17/19	2
				TOTAL:	336

Public Information

The purpose of this document is to compile and make available to the public an annual report that provides the status of groundwater monitoring associated with the activities regulated by the contributing state agencies. The report also provides an annual status of documented groundwater contamination, including new cases and previous cases still undergoing enforcement actions, reasonably suspected of having been caused by activities regulated by the state agencies. <u>Tables 1 and 2</u> provide a summarized tabulation of all groundwater contamination cases documented during 2018. Limited information pertaining to specific contamination cases listed in this report may be available by contacting appropriate agency personnel as listed in Appendix 7.

Each agency, or in some cases, individual programs within an agency, may be required by law, rule, or policy to provide notification of groundwater contamination once it has been confirmed through groundwater studies or validation of analyses. A program may require that a notice be provided to identified groups that may include local officials and health officers; public water suppliers; water well drillers; complainants; or affected or potentially affected parties. Such requirements are commonly based on the need to minimize potential adverse impacts to public health.

State Agencies' Files

TWC, <u>§26.406</u> requires state agencies with responsibilities for groundwater protection to maintain a public file of all documented cases of groundwater contamination. Each agency has procedures for locating, maintaining, and making accessible information related to groundwater contamination cases. Individual regulatory programs within an agency may also have a unique system for maintaining and identifying information related to contamination cases. Contamination case information is a matter of public record and is available for public review by arrangement with each agency. In some

situations, availability of information for certain enforcement actions may either be limited or subject to specific access procedures.

<u>Appendix 6</u> of this report lists the location and general contact information for RRC district offices, TCEQ regional offices, and GCDs. <u>Appendix 7</u> includes agency and program contact names and numbers.

Other Reports and Publications

There are numerous water-agency publications that address groundwater contamination in the state. These publications provide a different focus or perspective on groundwater quality conditions and present information not contained within this report. Other publications provide information on statewide groundwater protection and specific protection programs.

This is the 30th annual edition of the *Joint Groundwater Monitoring and Contamination Report*. These reports, which began in 1989, provide a background on the evolution of the state's groundwater protection programs and may also provide insight to historical cases of contamination that are no longer listed.

The *Texas Integrated Report of Surface Water Quality* (TCEQ, 2014) evaluates the quality of surface waters in the state. This report includes a section titled "Groundwater Assessment," which describes the state's groundwater protection program, including monitoring and assessment activities. The report can be found at <<u>https://www.tceq.texas.gov/waterquality/assessment/14twqi/14txir</u>>. The Groundwater Assessment portion of the 2016 and 2018 *Integrated Reports* will be available on the TCEQ's website once the reports are finalized: <<u>https://www.tceq.texas.gov/waterquality/assessment/305_303.html</u>>.

The TWDB makes available its historic numbered reports, bulletins and publications, and publication catalogs on its web site at:

<<u>https://www.twdb.texas.gov/publications/index.asp</u>>. Drought and water condition information is also available from TWDB at: <<u>https://waterdatafortexas.org/drought</u>> and the TWDB's automated groundwater levels may be accessed at <<u>https://waterdatafortexas.org/groundwater</u>>

2017 State Water Plan (TWDB, 2016) is the fourth state water plan adopted by the TWDB since the passage of Senate Bill 1 (SB 1) during the 75th Texas Legislature in 1997. The publication incorporates the 16 approved regional water plans and describes how local government entities throughout the state will address their water supply needs for the next 50 years. A copy of this plan, as well as an interactive plan, is available on the TWDB web site:

<<u>https://www.twdb.texas.gov/waterplanning/swp/index.asp</u>>.

Advisory Committee on Water Information, Subcommittee on Ground Water (SOGW): In 2007, the SOGW was commissioned by the Federal Advisory Committee on Water Information to develop a framework to establish and encourage implementation of a nationwide, long term ground-water quantity and quality monitoring framework, which would provide information necessary for the planning, management, and development

of ground-water supplies to meet current and future water needs, and ecosystem requirements.

The SOGW published a 2009 report, *A National Framework for Ground-Water Monitoring in the United States*, and initiated five pilot studies with partners Illinois-Indiana, Minnesota, Montana, New Jersey, and Texas. In conjunction with the pilot programs SOGW established an internet based data portal. In 2011, the SOGW published the results of the pilot studies, and began revising the framework document. In 2013 SOGW published <u>A National Framework for Ground-Water Monitoring in the</u> <u>United States</u>. The SOGW studies and reports are available at: <<u>https://acwi.gov/sogw/></u>.

III. USER'S GUIDE

The remainder of this report is divided into two sections:

- <u>Section IV, "Groundwater Protection Program Descriptions,"</u> provides a narrative, program-specific overview for each contributing agency or organization.
- <u>Section V, "Groundwater Contamination Case Description Tables,"</u> includes a tabular listing of individual contamination cases that were documented in calendar year 2018.

The appendices to this report provide more detailed information supporting or supplementing the body of the report.

Groundwater Protection Program Descriptions. This section describes the specific regulatory programs within each agency, including regulated activities, required standards and approvals, monitoring of regulated entities' compliance with the specific conditions of the authorizations, monitoring of groundwater to detect problems, and actions required if groundwater contamination is discovered.

This section includes the status of each program's required groundwater monitoring, including comments on quality assurance policies and procedures as well as the number of facilities that are required to perform monitoring, the status of groundwater contamination, and a summary of the information contained in the case description table.

Groundwater Contamination Case Description Tables. This section describes the individual groundwater contamination cases for each contributing agency that has regulatory groundwater protection authority. Each table lists contamination cases by county for a state agency and contains several fields (columns) of data specific to each case.

On occasion, a contamination site may be listed more than once for some TCEQ program areas. This occurs because there is more than one occurrence of contamination at the named facility, and each occurrence is being addressed as a separate case. In the case of the VCP program, several parties may be affected by a groundwater contamination plume, and each of these parties is listed as a separate "case" in the VCP. Every effort has been made to distill cases down to a single, individual occurrence of groundwater contamination.

Rules and Definitions Related to Report Compilation

TWC, §26.406, requires the TGPC to adopt rules defining the conditions that constitute groundwater contamination for inclusion of cases in this report (see <u>Appendix 4, Rules</u> <u>of the TGPC</u>). In accordance with these requirements, on March 5, 1991 the TGPC adopted rules at 31 TAC, Subchapter A (§§601.1 through 601.5), entitled "General Provisions Relating to Public Files and Joint Report," which include these conditions. Minor clarifying revisions were made on August 13, 1998, which became effective September 13, 1998. The rules were further amended to add Subchapter B (31 TAC,

§601.10), "Notice of Groundwater Contamination," 31 TAC §601.10, in response to passage of HB 3030 (78th Legislature, 2003), codified as TWC, §26.408, effective November 12, 2003.

The rules define *groundwater, groundwater contamination,* and *enforcement action* in broad terms so that the varying jurisdictional abilities and programs of the contributing agencies could be compiled in similar formats and compared. Broad definitions also enable the report to include the largest possible universe of documented contamination from human-induced activities. These definitions are in 31 TAC, §601.3, and are summarized below:

- *Groundwater* is defined as water existing below the land surface in a zone of saturation. That is, the water which completely fills the interconnected pore spaces of the rock or sediment.
- *Groundwater contamination* means any detrimental alteration of the naturally occurring quality of groundwater suspected of being associated with activities under the jurisdiction of the contributing agencies and affecting usable quality groundwater.
- *Enforcement action* is defined very broadly to include any action of a member agency that accomplishes or requires the identification, documentation, monitoring, assessment, or remediation of groundwater contamination.

Using the Contamination Case Description Tables

This report includes tabular summaries of current groundwater contamination cases for each contributing agency that has enforcement authority. While TCEQ is primarily responsible for the regulatory protection of groundwater, other agencies do have some requirements related to groundwater protection. These include the RRC, TDA, TSSWCB, and TDLR. The TAGD has no regulatory or enforcement authority as an organization, but individual GCDs may have limited authority for action regarding groundwater contamination.

Groundwater contamination case descriptions for the TCEQ and RRC are listed in <u>Tables 1</u>, and <u>2</u>, respectively. No contamination cases were reported for 2018 by TAGD, DSHS, TSSWCB, TDLR, TDA, TWDB, TAMAR, or UTBEG.

Data Fields

The first page of each table, entitled "EXPLANATION OF FIELDS / COLUMN HEADINGS" includes a legend of the column headings and a brief description of each heading. The legend describes attributes that may be unique to that table; however, several of the heading descriptions repeat the field definitions provided in this section. The contamination cases are grouped according to the county in which the site is located, with a secondary grouping according to division or specific regulatory program within an agency. Figure 4 below describes the data fields used in the tables:

Data Field Name	Data Field Description
New Cases	An asterisk (*) indicates that the record was reported as "New" for the current year.
File Name / Site Name	The file or site name is provided by the program area or agency and typically means the responsibly party or geographic location. It may consist of a company name, city, person, or other entity considered a potentially responsible party or otherwise associated with the case. It may also be a geographic location name or well number.
File Number	Identification number assigned to the case based on the numbering system used by the agency or program with jurisdiction for the case.
	File numbers can be used to access the files of the regulating agency to obtain data on each groundwater contamination case listed in the report. Cases without file numbers may be accessed in the regulating agencies' files with the case file name.
Location (or Operator)	References the location of the contamination site, including the latitude and longitude. Most location descriptions refer to cities and addresses, others are geographic locations using distances from known points. For RRC sites this may include the operator name or location description.
Contamination Description	Consists of a listing of contaminants or general group of contaminants (such as "gasoline" or "creosote constituents"). Abbreviations may also be used, and these are defined at the beginning of each table,.
Date (Table 1)	The earliest date contamination was confirmed at the site by the jurisdictional agency or program. More detail on the significance of this field is given at the beginning of each table if the date represents something other than the above definition. For agencies other than TCEQ (such as for Table 2), this information is available by contacting the agency.
Enforcement/ Activity Status	One- to two-character codes representing, 1) the status of the case with respect to agency enforcement action and, 2) contamination site activity.
	Each regulatory agency and program that report contamination cases have procedures and internal structures that may differ among programs. Definitions and descriptions for enforcement or activity status have been generalized to account for these differences. A more detailed explanation is given in the following section entitled " <u>Enforcement Status Codes</u> ."
Data Quality	A code (up to 6 characters) describing the reliability of analytical data used by each regulatory agency to analyze the case. Addresses field and laboratory quality assurance procedures and data reliability and quality in determining conclusions for each case.
§5.236 (Table 1)	Included in Table 1 (TCEQ) to distinguish cases subject to notification requirements under TWC, §5.236. A "Y" code identifies cases in which contamination has affected or may potentially affect a public drinking water supply. A "Y" code will appear in the report only once for a site, during the year that the case is listed as new. If a case was identified in a previous report as "Y" this column will be blank in this report.
	An entry in this field constitutes secondary notification from the TCEQ to local officials for cases reported since the publication of the previous report.

Figure 4. Groundwater Contamination Case Descriptions - Data Fields

How Do I Find More Information About a Specific Case?

To find a specific contamination case, look at the table for the appropriate state agency, and then in the first column locate the county where the case is located. All documented contamination cases for that agency and county are listed under the respective heading for each division or regulatory program that has jurisdiction over that case. Under each program heading, contamination case descriptions are listed in alphabetical order according to file names. Check each division or regulatory program heading for the desired contamination case description. Also, check the other agency tables for the desired contamination case descriptions for the county of interest. A location reference is provided in the tables under the field heading LOCATION and can be used to locate a specific case if the file name is unknown.

What should you do if you know about a specific groundwater contamination case, but you can't find it in this report ?

- A previously-listed case may not be in the current report because contamination is no longer present due to remediation or source removal. If so, the case has been removed from the report.
- A previously-listed case may not be listed in the tables of active cases because, although contamination may still be present, agency action is complete due to institutional or engineering controls, or there is a determination that no further action is needed. If so, the case is inactive and it is listed in <u>Appendix 8</u>.
- A previously-listed case may have been transferred to a different program and its file number may have been changed. If so, please contact the appropriate agency and provide the old file number.
- A newly-reported case may not be in the current report because this report includes data from only the most recent complete calendar year. If so, the case will be listed in next year's report. Please contact the appropriate agency for more information about a newly-reported case.
- A case may not be listed under the correct county in this report if the program area had incorrect information. If you find this type of error, please contact the appropriate agency so that the information can be updated in next year's report.

Enforcement Status Matrix

TWC, §26.406 requires that this report indicate the status of enforcement action for each case of groundwater contamination included in the report. For this report, enforcement action includes any agency action that accomplishes or requires the identification, documentation, monitoring, assessing, or remediation of groundwater contamination. However, the objectives of enforcement action and how enforcement is conducted vary among the regulatory programs.

To describe only an agency's enforcement action presents a minimal observance of the regulatory undertaking. Enforcement is ineffective if required actions to address the assessment and mitigation of the contamination cases are not carried out. Therefore,

agency actions dealing with contamination events are also placed in context of the activities necessary to address the events. This comparison of the level of agency action and the status or level of contamination assessment and mitigation is presented in the enforcement status matrix (see Figure 5).

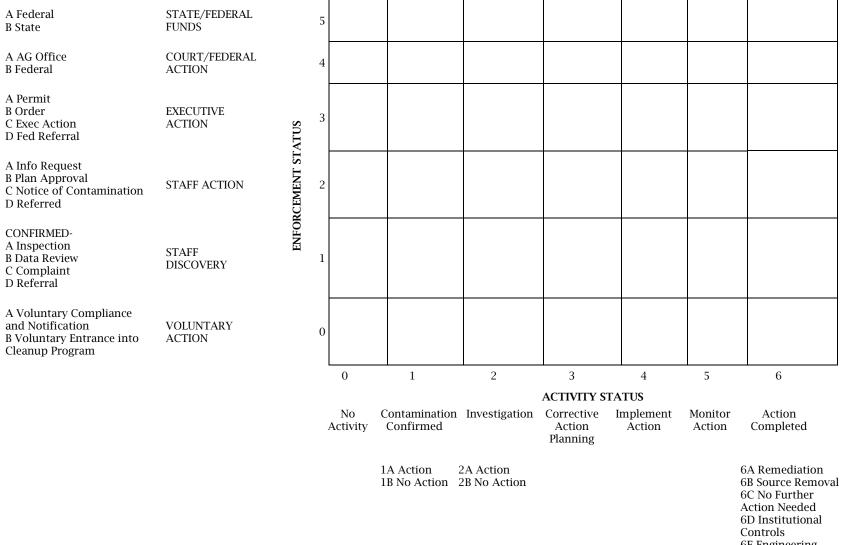
The enforcement status matrix allows a one-to-one correspondence between an agency's response and the completion of the discrete phases in the progression of contamination investigation and clean-up. The vertical (Y) axis of the matrix gives the level of agency response (enforcement status), and corresponds to the first number given in the *ENFORCEMENT STATUS* field in the table. The horizontal (X) axis gives the level or status of contamination site activity (activity status), and corresponds to the second number in the *ENFORCEMENT STATUS* field in the table.

Different circumstances at the same level of agency response or the same level of contamination site activity may be indicated using an alphabetical code associated with each of the two numerical codes. These codes (YA, XA), presenting the enforcement status, followed by the activity status, are tabulated for each contamination case listed in this report. Once familiar with the matrix, a reader should be able to quickly discern the status of a case and relate its progress in the respective regulatory program to all other cases.

The matrix also serves as a summary of the status of all cases by showing how many occur within each grid of the matrix. Each agency table is followed by an *Enforcement Status Summary*, which consists of an enforcement status matrix summarizing the number of cases in each grid space. For the purpose of this summary, any TCEQ cases that list more than one Activity Status Code were placed in the grid corresponding to the highest code, which is the code describing the furthest action attained at the site. For example, if the Enforcement Status Code was "2" and the Activity Status Code listed "4,5" then the case would be placed in the grid corresponding to 2 (vertical) and 5 (horizontal).

Tables 1 (TCEQ) and 2 (RRC) are each accompanied by a statewide map showing the number of groundwater contamination cases in each county (<u>Figure 10 - TCEO</u> and <u>Figure 12 -RRC</u>).

Figure 5. Enforcement Status Matrix



6E Engineering Controls

Enforcement Status Codes

In general, regulatory programs are structured to achieve the desired degree of environmental protection and mitigation with the lowest possible level of agency oversight. Routine monitoring is an example of this type of oversight activity. When monitoring or other activities indicate that greater agency involvement is necessary to address a contamination case, the agency may take enforcement action. Enforcement status codes are described in Figure 6a. The enforcement status codes are ordered to reflect the progression of enforcement actions available to most of the agencies.

Code	Enforcement	Description
0	Voluntary Action	An entity addresses the contamination incident without being compelled to do so by enforcement action and either: A) reports its actions to the agency, or B) enters into an agency's voluntary cleanup program.
1	Staff Discovery	The agency confirms identification of a contamination incident through its activities, such as: A) inspections, B) reviews of self- reported data, C) complaints received, or D) referrals received from other agencies.
2	Staff Action	The agency initiates an action to address a contamination incident, such as: A) an information request of the entity, B) approval of a work plan (e.g., assessment, corrective action, etc.), C) sending a notice of contamination to parties who may be affected, or D) referring the incident to another agency with jurisdiction.
3	Executive Action	Action at the highest level of the agency, such as: A) issuing a permit that includes corrective action provisions; B) issuing an administrative order; C) other executive level action such as letter of approval or revocation, or conditional or final release of liability; or, D) referral to federal authorities such as U.S. EPA.
4	Court or Federal Agency Action	When other options fail or do not apply, an agency can: A) seek legal representation by the Texas Attorney General before the courts, or B) let federal agencies seek resolution according to federal laws or programs.
5	State or Federal Funds	The agency, by utilizing special A) federal or B) state funds, finances the cost of addressing contamination incidents. Examples are the federal and state "superfunds" for abandoned waste sites, and the state fund for plugging oil and gas wells.

Figure 6a. Enforcement Status Matrix - Enforcement Status Codes

Note: Enforcement action includes any agency action which accomplishes or requires the identification, documentation, monitoring, assessing, or remediation of groundwater contamination. The achievements of these objectives vary among the regulatory programs. Not all agencies or programs within an agency will follow this exact sequence; for example, the TCEQ's Superfund program starts at Status Code 5.

Activity Status Codes

Once groundwater contamination has been confirmed, either the regulated entity or the appropriate agency will address the groundwater contamination case. Confirmed cases of contamination are generally addressed by following a prescribed sequence of actions until it is concluded that no further actions are necessary or required. Once contamination has been detected or is suspected, initial actions consist of validation of sampling results or quality assurance controls to confirm contamination has occurred and is human-induced. An investigation to study the extent, composition, and circumstances of the contamination follows the confirmation of contamination.

Additional actions may or may not be required based on the investigation findings. If the investigation finds that further actions are required, the planning of corrective action measures to address the contamination and source are initiated. Following the development of the corrective action plan, actions are taken to implement the plan and physically address the removal, mitigation or treatment of contamination and source. The effectiveness of the corrective action measures is generally monitored during and after the implementation of the plan. Ultimately, the corrective action measures are considered completed when the site has been remediated, the source has been removed, or when no further actions are required. The activity status codes are further described in Figure 6b.

Code	Activity	Description	
0	No Activity (TCEQ only)	No actions have been conducted at the incident site. The code is also given to cases that did not have any activity in the reported calendar year, mainly used by the Voluntary Cleanup Program of the TCEQ.	
1	Contamination Confirmed	Contamination is being verified, such as with resampling or data quality validation, but has not been fully investigated.	
		Based on the confirmation findings, additional actions such as further investigation may or may not be required (1A or 1B).	
2	Investigation	The incident is being studied to determine the extent, composition, or other properties and circumstances of the contamination. Based on the findings additional action may or may not be required (2A or 2B).	
3	Corrective Action Planning	A remedy (corrective action plan) for the contamination is being developed based on the investigation findings. Examples may include remedies such as a plan to remove the source of contamination, remediate impacted groundwater, disinfect impacted wells, or replace wells.	
4	Implement Action	The planned remedy (corrective action plan) is being carried out and actions to address the contamination are being conducted.	
5	Monitor Action	The effectiveness of the remedy is being monitored. This may be a long-term or short-term action and may be performed during and after implementation.	
6	Action Completed	The remedy is considered complete when the desired result has been achieved.	
		Options in which contamination is no longer present include: 6A) remediation or 6B) source removal;	
		Options in which contamination may still be present but action is complete include:	
		6C) determination that no further action is needed, 6D) institutional controls (agency action is final; however, contamination still exists under institutional controls such as deed records noting contamination, use and exposure restrictions, or required maintenance of engineering controls), or 6E) engineering controls (agency action is final; however, contamination still exists under required engineered controls). <i>For RRC, "6C" is the code used when no further action is</i>	
		required/institutional or engineering controls are in effect.	

IV. GROUNDWATER PROTECTION PROGRAM DESCRIPTIONS

Texas Commission on Environmental Quality

The TCEQ is responsible for regulatory groundwater protection programs that aim to prevent contamination and to identify, assess, and remediate existing problems. The TCEQ implements these programs through education, voluntary action assistance, permitting, and enforcement. As the state's lead agency for water quality protection, the TCEQ administers both state and federally mandated programs. Federal programs that TCEQ administers include the Resource Conservation and Recovery Act (RCRA); the Comprehensive Environmental Response, Compensation and Liability Act (CERCLA); the Clean Water Act (CWA); and the Safe Drinking Water Act (SDWA). The TCEQ also develops state management plans under the FIFRA aimed to prevent the contamination of groundwater by pesticides.

The TCEQ's Enforcement Division, in the Office of Compliance and Enforcement (OCE), is responsible for ensuring that groundwater resources are protected during enforcement activities at MSW, hazardous and non-hazardous waste, PST, agricultural and watershed management, water utility, and public water supply sites.

Personnel in the TCEQ OCE Regional Offices work within one of four general areas: The North Central & West Texas Area, the Border & Permian Basin Area, the Coastal & East Texas Area, or the Central Texas Area. Regional personnel conduct field investigations of contamination complaints and inspect permitted and non-permitted facilities. In addition, the Central Texas Area is primarily responsible for the Edwards Aquifer Protection Program (EAPP). The Program Support Section regulates the construction and operation of on-site sewage treatment facilities (OSSF).

The Office of Waste (OOW) includes the Permitting and Registration Support Division (PRSD), Radioactive Material Division (RMD), Remediation Division (REM), and Waste Permits Division (WPD).

- PRSD contributes to the protection of the state's groundwater resources by issuing licenses. The division issues ten different types of licenses that contribute to the protection to the groundwater resources of Texas.
- RMD includes the Radioactive Materials Section and the Underground Injection Control Permits Section. The division addresses questions pertaining to the disposal of low-level radioactive wastes and by-product material waste, recovery of uranium, and the commercial processing and treatment of radioactive substances. The division also regulates a wide range of activities that utilize injection wells for storage or disposal.
- REM oversees the investigation and cleanup of hazardous waste and pollutants released into the environment. This includes the regulatory programs governing PSTs, hazardous and non-hazardous industrial waste sites, voluntary cleanup

activities, innocent owner/operator certifications, state brownfields initiatives, and Superfund activities.

• WPD is responsible for permitting facilities that store, process, or dispose of hazardous and non-hazardous industrial waste or municipal solid waste.

The Office of Water includes the Water Quality Division (WQD), the Water Quality Planning Division (WQPD), the Water Availability Division (WAD), and the Water Supply Division (WSD).

- WQD is responsible for issuing wastewater permits under the Texas Pollutant Discharge Elimination System and implementing the Texas Surface Water Quality Standards (TSWQS), 30 TAC, Chapter 307. WQD also reviews applications and issues permits for the land application of wastewater.
- WQPD implements surface water quality management programs and develops the TSWQS. This division also implements the Texas Non-Point Source (NPS) Pollution Management program, authorized by CWA § 319.
- WAD provides technical support to promote effective and coordinated management of water resources in the state. The division includes the agency's Water Rights Permitting & Availability programs, Watermaster programs, River Compacts, and Groundwater Planning and Assessment program. The Groundwater Planning & Assessment Team (GPAT) is responsible for providing support to the Texas Groundwater Protection Committee (TGPC).
- WSD ensures compliance with state drinking water standards by monitoring public water systems and conducts the Source Water Protection Program.

Enforcement Division

Program Description. The Enforcement Division drafts formal agreements to resolve compliance issues discovered at facilities and sites regulated by the TCEQ. Enforcement actions that involve groundwater contamination are resolved primarily through administrative Agreed Orders that require investigation, monitoring, and remediation activities in accordance with state and federal rules and regulations.

Status of Groundwater Contamination. One enforcement case is listed in this report under the division heading "ENF." Notification under TWC, §5.236 was not required for any case during the current reporting period. No new sites were added during 2018; however, six sites were removed because groundwater contamination was not confirmed during the enforcement process.

Regional Offices

Program Description. Waste Program personnel of the TCEQ Regional Offices are generally the first responders to complaints, spills, or various other situations that may result in groundwater contamination. Reports of alleged groundwater contamination received from citizens or referred from other agencies or entities are assigned for investigation to the appropriate Regional Office Waste Program or

referred to the appropriate TCEQ Central Office Program Area. Regulated activities investigated may include industrial and municipal wastewater discharges, on-site sewage facility discharges, industrial hazardous and solid waste storage and disposal, municipal solid waste transfer and disposal, and the use of petroleum storage tanks.

Information about the potential contamination may be gathered through site investigation, well inventories, and/or water quality sampling. After an investigation is completed and contamination is confirmed, Regional Office personnel will refer the case to the appropriate TCEQ Central Office Program Area for coordination.

Regional Office staff analyze the information gathered from the investigation an information attempt to either effect remediation or initiate enforcement as necessary. Investigation reports are maintained in TCEQ's Central Records.

In accordance with 30 TAC Chapter 213, the Austin and San Antonio Regional Offices also administer the Edwards Aquifer Protection Program (EAPP). Implementation of the EAPP consists of review and approval of water pollution abatement plans, sewage collection system plans, static hydrocarbon and hazardous substance storage facility plans, and plans for regulated activities on the recharge, transition, or contributing zones of the Edwards Aquifer.

Status of Groundwater Monitoring Programs. Investigation of groundwater contamination by Regional Office personnel is essentially a response program that does not require monitoring of groundwater in association with a regulated activity in order to detect contamination. However, during certain remediation activities for identified groundwater contamination, the TCEQ may perform or require groundwater monitoring to evaluate remediation progress or success.

Status of Groundwater Contamination. There are no listed cases of groundwater contamination for this year's report.

Field Operations Program Support Section

Program Description. The Program Support Section administers the regulation of onsite sewage treatment facility (OSSF) construction as authorized in THSC Chapter 366 and guided by 30 TAC Chapter 285. In addition to establishing rules for the installation and maintenance of OSSFs, the TCEQ's OSSF Program performs compliance reviews of local regulating entities to evaluate their enforcement of the state's minimum requirements.

Construction of an OSSF treatment and disposal system must be isolated from certain areas such as water wells, lakes, roads, and other objects subject to contamination from the OSSF or that may prevent the proper operation of the system. To further ensure protection of groundwater, no individual may install, construct, alter, extend, or repair an OSSF unless the individual holds a valid license or registration issued by the executive director of the TCEQ or has a valid exemption from licensing requirements.

Status of Groundwater Monitoring Programs. The Field Operations Program Support Section's OSSF Program serves a complaint response function with regard to claims concerning contamination from OSSFs. Responses to OSSF complaints are coordinated with either the appropriate TCEQ Regional Office or the local authorized agent and do not generally involve the monitoring of groundwater to detect contamination. When appropriate, during certain remediation or enforcement activities involving potential groundwater contamination, the TCEQ may perform or require groundwater monitoring to evaluate remediation progress or success.

Status of Groundwater Contamination. There are no identified cases of groundwater contamination attributed to systems which fall under the OSSF program.

Permitting and Registration Support Division

The Permitting and Registration Support Division (PRSD) within the Office of Waste (OOW) contributes to the protection of the state's groundwater resources by functioning as a licensing entity. The PRSD licenses those environmental professionals who design, construct, install, remove, operate, and maintain environmentally sensitive equipment, facilities, and systems that provide commercial and residential irrigation, water and petroleum storage, drinking water protection and treatment, wastewater processing, on-site sewage facilities, and municipal waste disposal services.

The PRSD regulates 10 different types of occupational licenses lending protection to the groundwater resources of Texas. During FY 2018, the PRSD maintained 56,132 licensed environmental professionals, issued 19,774 new and renewal certifications, and administered 13,481 examinations.

The PRSD also contributes to protection of groundwater by the timely processing and accurate review of licensing applications to include all education, training, experience and examination qualification requirements; the administration and validation of licensing examinations; the development and approval of training courses and instructors; the efficient issuance of new and renewal licenses; the investigation and resolution of competency reviews and enforcement cases; and the establishment and maintenance of licensing rules and standards.

Radioactive Materials Division

The Radioactive Materials Division regulates disposal of low-level radioactive wastes and by-product material waste; commercial processing and treatment of radioactive substances; recovery of uranium by the in-situ solution mining process; underground injection of industrial and municipal waste; and use of injection wells for groundwater remediation and other miscellaneous purposes in protection of underground sources of drinking water. The Radioactive Material Division consists of the Radioactive Materials Section and the Underground Injection Control Permits Section that perform the functions listed below.

Licensing for Radioactive Material Processing, Storage, and Disposal

Program Description. The division regulates disposal of radioactive substances, including low-level radioactive wastes or non-oil and gas naturally occurring radioactive materials (NORM) through a radioactive material licensing program. The program is overseen by the U.S. Nuclear Regulatory Commission. One commercial low-level radioactive waste processing, storage, treatment and disposal site, one non-

commercial low-level radioactive waste disposal site, one commercial byproduct waste disposal site, one additional storage and processing site, and one inactive non-commercial waste site are licensed in the state of Texas. Currently, there are no non-oil and gas NORM disposal facilities licensed in the state of Texas.

Status of the Groundwater Monitoring Program. Licensees currently monitor groundwater at the licensed commercial processing, storage, treatment and disposal facility, the licensed non-commercial disposal facility, the licensed commercial byproduct disposal facility and one inactive non-commercial licensed facility. Groundwater monitoring is conducted according to the license requirements for each facility.

Status of Groundwater Contamination. The licensed inactive non-commercial facility has radionuclide contamination in groundwater from tritium (H-3) detected in monitor wells. One monitor well has tritium levels above the drinking water standard, with decreasing levels of radionuclides in the remaining monitor wells. There are no additional cases of groundwater contamination at the licensed commercial facility or the licensed non-commercial facility or the waste processing and storage sites.

Licensing for Uranium Recovery

Program Description. The division is responsible for licensing and technical reviews in the areas of uranium recovery. The division also evaluates the decommissioning and reclamation of historic tailings impoundments at former commercial uranium mill sites (UMTRCA Title II) and review of groundwater monitoring results associated with these sites. These sites will eventually be transferred to the control of the Department of Energy.

Status of Groundwater Monitoring Programs. Licensees routinely monitor groundwater for general water-quality, radionuclides, and other specified hazardous and potentially-hazardous constituents, as defined in their respective radioactive materials licenses. Licensed facilities currently include three UMTRCA Title II sites and a byproduct waste disposal site. The three UMTRCA Title II sites require approval of groundwater compliance programs by the TCEQ and the Nuclear Regulatory Commission for final closure completion and transfer to the Department of Energy.

Status of Groundwater Contamination. Groundwater at the UMTRCA Title II sites contains contaminants which have seeped from old, pre-regulation unlined impoundments. All are located within areas where naturally occurring uranium and associated metals in groundwater are common.

Permitting for Underground Injection Control

Program Description. The Underground Injection Control (UIC) Program, administered under the authority of the federal SDWA and the Texas Injection Well Act, regulates a wide range of activities using injection wells to ensure protection of underground sources of drinking water. The specific injection wells under TCEQ jurisdiction include Class I industrial and municipal waste disposal injection wells, Class III injection wells for in situ mining of subsurface mineral deposits, Class IV and Class V (miscellaneous, mostly shallow) injection wells. There are two additional classes of injection wells not

listed which do not fall under direct responsibility of TCEQ's UIC Program. These are Class II oil and gas industry injection wells under the Railroad Commission jurisdiction and Class VI injection wells used in geologic carbon sequestration (no such wells in Texas). The Railroad Commission also has jurisdiction for permitting Class III injection wells used for brine mining.

Status of the Groundwater Monitoring Program. Under UIC regulations, in situ uranium mining facilities are monitored for groundwater quality through samples taken to verify permit compliance, with a self-reporting process overseen by the TCEQ. Each uranium mining site has one or more production areas which are required to have groundwater monitoring. The number of wells and samples collected may fluctuate from year to year, increasing as new in situ mining sites or production areas are developed and decreasing as sites complete post-mining monitoring operations.

Status of Groundwater Contamination. There are no known cases of contamination of drinking water supplies by Class I, Class III, Class IV or Class V injection wells in 2018.

Remediation Division

The Remediation Division is responsible for overseeing the investigation and cleanup of hazardous waste and pollutants released into the environment. The regulatory programs addressed by this division include petroleum storage tank sites, hazardous and non-hazardous industrial waste sites, voluntary cleanups, innocent owner/operator certification, state brownfields initiatives, dry cleaner remediation and Superfund activities. With the exception of the Innocent Owner/Operator Program (IOP), the goal of these programs is to remediate soil and groundwater contamination. The IOP does not require innocent owners or operators to investigate or remediate contamination. Ideally, soil and groundwater contamination reported at IOP sites is being or will be remediated under another program. The following programs of the Remediation Division regulate sites with known groundwater contamination.

Voluntary Cleanup Program

Program Description. The Voluntary Cleanup Program was created by amendment to the Texas Solid Waste Disposal Act (TSWDA) and became effective on September 1, 1995. The state rules that guide decision making in this program are found in 30 TAC §§333.1-333.11. The purpose of the Texas Voluntary Cleanup Program is to provide a streamlined, incentive-based process for persons to pursue cleanup of contaminated properties. The Voluntary Cleanup Law provides the TCEQ's administrative and technical requirements and conditions necessary for persons to voluntarily cleanup sites within this program. The following attributes of the law encourage lenders, developers, and prospective purchasers to clean up abandoned or under-utilized properties: non-binding voluntary cleanup agreements with the TCEQ, agreement by the TCEQ not to pursue enforcement action on sites that are being voluntarily remediated, and a release of non-responsible parties from liability to the State of Texas for cleanup of existing contamination in areas covered by the Certificate of Completion.

Sites are investigated to determine if groundwater impacts have occurred. If groundwater contamination is verified, then the persons conducting the voluntary

cleanup propose response actions to address the contamination. The TCEQ assesses their proposal to ensure that the proposed remedy is capable of achieving the goals of the groundwater cleanup. Due to the voluntary nature of the program, some sites may withdraw from the program prior to completing restoration of the groundwater. These sites are indicated with an activity status of "0" in Table 1. Only sites that pose an imminent threat to human health or the environment and withdraw prior to completion of the response action are referred for potential enforcement action to compel the completion of any necessary response actions.

Status of Groundwater Monitoring. There are an estimated 6,612 monitor wells in place under the Voluntary Cleanup Program regulatory program. During 2018, approximately 11,240 groundwater samples were collected from 666 sites. Approximately 6,182 of these samples showed groundwater contamination.

Status of Groundwater Contamination. For 2018, 525 cases are listed by county in Table 1 under the division heading "REM/VC." Seven cases required notification to local officials under TWC §5.236 and four cases required private water well owner notification under TWC §26.408 in 2018. There were 30 new cases of groundwater contamination identified and 60 cases were deleted due to action completed status in the 2017 report (activity status "6"). One case was deleted as it was previously transferred to another TCEQ program area for further action.

Innocent Owner/Operator

Program Description. The Innocent Owner/Operator Program was created by amendment to the TSWDA and became effective on September 1, 1997. The program is handled administratively through the Voluntary Cleanup Program. The purpose of the legislative amendment is to provide liability relief for owners or operators of property that has become contaminated as a result of a release or migration of contaminants from a source or sources not located on or at the owner's/operator's property. Also, a person who, after appropriate inquiry consistent with good commercial or customary practice, did not know or have reason to know of contamination on their property at the time the person acquired the property is released from liability to the State. The program reviews the site investigation report to confirm, through the issuance of a certificate, that the person is an innocent owner or operator.

The number of facilities subject to regulation is "0" because the source of the groundwater contamination is not the owner's or operator's property. Due to the fact that sites reported under the Innocent Owner/Operator Program are not subject to remediation by the "innocent owners," most of these sites are not currently being remediated. These sites are indicated with an activity status of "0" and an enforcement status of "0" in Table 1 until an Innocent Owner/Operator Program certificate is issued, at which time the site is indicated with an enforcement status of "6".

Status of Groundwater Monitoring. There are an estimated 371 monitor wells in place under the Innocent Owner/Operator Program. Approximately 445 groundwater samples were collected during 2018 and approximately 267 of these samples showed groundwater contamination.

Status of Groundwater Contamination. For 2018, 85 cases are listed by county in Table 1 under the division heading "REM/VCIO." Of these, none required notification to local officials under TWC §5.236 and no cases required private water well owner notification under TWC §26.408 in 2018. Of the 85 cases, 22 are new cases of groundwater contamination identified and added in 2018. Forty cases were deleted from the 2017 report; 30 were deleted due to action completed (activity status "6") in the 2017 report and an additional 10 sites were dropped that new information indicates should have been dropped in prior years.

Brownfields Site Assessments

Program Description. The Brownfields Site Assessment (BSA) program provides for the assessment and cleanup of properties that would otherwise remain abandoned. Many former industrial properties lie dormant or underutilized due to liability associated with real or perceived contamination. These properties are broadly referred to as brownfields.

The TCEQ, in close partnership with EPA, other federal, state, and local redevelopment agencies, and stakeholders, facilitates cleanup, transferability, and revitalization of brownfields through the development of regulatory, tax, and technical assistance tools. In addition, TCEQ will provide technical advice, education, and project partnering for brownfields redevelopment projects to local governments at no cost.

Status of Groundwater Monitoring. In 2018, there were no groundwater monitor wells in place under the BSA program.

Status of Groundwater Contamination. For 2018, no cases are listed in Table 1 under the division heading "REM/VCBSA." There were no groundwater contamination cases deleted from the 2017 report due to action completed (activity status "6").

Corrective Action Program

Program Description. The Corrective Action Program oversees remediation activities for many sites under the TCEQ's jurisdiction. These sites include 1) facilities with industrial and hazardous waste permits which have released hazardous contaminants to environmental media from RCRA-regulated units; 2) facilities with contamination caused by releases from the Solid Waste Management Units (HSWA Corrective Action); 3) facilities closing RCRA and non-RCRA Solid Waste Management Units; 4) RCRA and non-RCRA facilities which conduct corrective action through Enforcement Orders; 5) facilities which self-implement the cleanup regulations of 30 TAC, §§335 and 350; and 6) federal facilities which may include all the five items listed above.

Status of Groundwater Monitoring. There are approximately 6,875 monitor wells in place under the Corrective Action Program. During 2018, an estimated 11,000 groundwater samples were collected and approximately 6,600 of these samples showed groundwater contamination.

Status of Groundwater Contamination. For 2018, 606 cases are listed by county in Table 1 under the division heading "REM/CA." There were five cases that required notification to local officials under TWC § 5.236. Two cases required private water

well owner notification under TWC, § 26.408 in 2018. The Corrective Action Program identified 26 new cases of groundwater contamination in the 2018 report and 49 cases were deleted. Of those 49, 35 were removed due to action completed (activity status "6"), four were determined not to have groundwater contamination, and 10 were referred to other TCEQ program areas or the Environmental Protection Agency for further action.

Dry Cleaner Remediation Program

Program Description. In 2003, the Texas legislature passed House Bill 1366, establishing an environmental regulation and remediation program for dry cleaning facilities and dry cleaning drop stations in Texas. The program is administered by the TCEQ. Under the program, operating dry cleaning facilities and drop stations in Texas pay registration and solvent fees into a fund (the Dry Cleaning Facility Release Fund) that is then used by the TCEQ to investigate and address eligible contaminated dry cleaning sites. In addition, certain property owners and preceding property owners may also choose to pay annual registration fees in order to become eligible for participation in the program. The legal requirements related to the Dry Cleaner Remediation Program (DCRP) are found in THSC Chapter 374 and 30 TAC Chapter 337.

Interested parties may submit an Application for Ranking to the DCRP. Complete applications are ranked and accepted to the program within 90 days of receipt. Once accepted into the program, the TCEQ conducts corrective action at DCRP sites in accordance with the requirements of 30 TAC Chapter 350, the Texas Risk Reduction Program or in accordance with other guidance established by the TCEQ.

Under the DCRP, corrective action is taken at sites that have been ranked pursuant to THSC § 374.154 and 30 TAC §337.30. Corrective action is conducted in accordance with site prioritization pursuant to 30 TAC §337.31. Corrective action under the DCRP is predicated on available funding, as set out in THSC Chapter 374. Upon completion of corrective action at a site, the TCEQ DCRP issues a letter of completion to the applicant.

Status of Groundwater Monitoring. By the end of 2018, there were approximately 2,340 regulatory monitor wells located at 234 Dry Cleaner Remediation Program sites. Of these sites, 125 were subject to groundwater monitoring with approximately 1,250 sampled monitor wells and 750 showing contamination. During 2018, approximately 1,875 groundwater samples were collected from these DCRP sites. Approximately 1,125 of these groundwater samples showed contamination.

Status of Groundwater Contamination. In 2018, 234 DCRP sites were reported as having groundwater contamination. There were 22 new cases of groundwater contamination identified and added in 2018. Two groundwater contamination cases required notification of private water well owners under TWC, §26.408 and one case required notification of local officials under TWC, §5.236 in 2018. Seven cases were deleted due to action completed status in the 2017 report (activity status "6").

Superfund

Overall Program Description. In 1980, the United States Congress passed the Comprehensive Environmental Response, Compensation, and Liability Act (CERCLA), commonly known as the "Superfund" law. The purpose of the federal Superfund legislation was to protect public health and the environment from hazardous substances by authorizing federal action in response to releases into the environment from abandoned hazardous waste sites. Potentially contaminated sites are referred to the Remediation Division (REM) by the TCEQ's regional offices, the EPA, local government entities, and individuals and are evaluated and ranked according to the degree of hazard presented to the public health and the environment. High-ranking sites are referred to the EPA for placement on the National Priorities List (NPL). When sites are listed on the NPL, the TCEQ either provides management assistance or takes the lead in investigating and remediating the site through federal grants. After the remedial action is completed, the TCEQ funds any post-completion care activities required during the operations and maintenance phase.

To address those sites not eligible for funding under the Federal Superfund Program, the Texas Legislature amended the TSWDA in 1985 to create the Texas State Superfund Program. The State Superfund Program follows the same step-by-step process, from corrective action planning to remediation, as described for the federal program. The TSWDA requires that sites placed on the Texas Superfund Registry first seek funding for site cleanup from responsible parties or federal resources before using funds from the Hazardous and Solid Waste Remediation Fee Account.

Groundwater monitoring activities occur throughout the Superfund process, from investigation through remediation and into the operation and maintenance phase. Residential, public, and industrial wells near a potential site, in addition to existing or newly installed site monitoring wells, would typically be sampled to help determine whether a site warrants placement on the NPL. If not, the site would be evaluated for possible inclusion on the Texas Superfund Registry for remediation under the State Superfund Program. Once placed on either the NPL or Texas Superfund Registry, the potentially responsible parties (PRPs) are provided the opportunity to enter into an enforceable administrative order to conduct all aspects of site investigation and remediation. If the PRPs are unwilling or unable to enter into an enforceable order, the state proceeds with this work.

A site investigation is conducted to characterize the type and volume of contaminants at a site, the contaminated media (such as soil or groundwater), the lateral and vertical extent of contamination, the risk the site poses to human health and the environment, and to allow the selection of a cleanup remedy during the feasibility study or presumptive remedy study. Groundwater monitoring wells are installed during the site investigation to determine the nature and extent of groundwater contamination.

The remediation technology selected to address groundwater contamination is sitespecific, but may involve controlling the source of the contamination or removing contaminants from the groundwater. After the site remediation is complete, groundwater monitoring may occur as part of the operation and maintenance phase until remediation goals are met. **Program Description**. includes the Superfund Site Discovery and Assessment Program and the Superfund Program. The Superfund Site Discovery and Assessment Program investigates potential Superfund sites to determine if they are eligible for listing on either the Texas Superfund Registry or the NPL. Once a site is eligible for Superfund, the role of the TCEQ varies depending on the program and funding source.

Federal Superfund Sites: The TCEQ provides management assistance, through EPA grants, to the EPA on federally-funded or PRP-funded NPL sites as they progress through the Superfund investigation and remediation process. The TCEQ can also take the lead role on investigating NPL sites when provided EPA grant funds.

State Superfund Sites: The Texas Solid Waste Disposal Act requires that sites placed on the Texas Superfund Registry first seek funding for site cleanup from potentially responsible parties before using funds from the Hazardous and Solid Waste Remediation Fee Account. The TCEQ provides regulatory oversight on PRP-funded sites as they progress through the Superfund investigation and remediation process.

If PRPs are not willing or able to fund a State Superfund site, the TCEQ takes the lead in the Superfund investigation and remediation process with funds from the Hazardous and Solid Waste Remediation Fee Account.

Status of Groundwater Monitoring. In 2018, the Superfund Site Discovery and Assessment Program sampled 33 wells at four sites and 15 wells were affected by contamination. The Superfund Program sampled approximately 2,184 wells at 84 sites and approximately 1,008 wells were affected by contamination.

Status of Groundwater Contamination. The Superfund Site Discovery and Assessment Program had seven cases and the Superfund Program had 84 cases of groundwater contamination in 2018. These cases are in Table 1 under the Division heading "REM/SSDAP" and "REM/SF," respectively.

No new SSDAP cases of groundwater contamination were identified and added in the 2018 report. One new groundwater contamination case was identified in Superfund.

No SSDAP cases or Superfund cases of groundwater contamination required notification to local officials under TWC, §5.236 or to private well owners under TWC, §26.408.

Petroleum Storage Tank Program

Program Description. The Petroleum Storage Tank (PST) program regulates underground and aboveground product storage tanks as authorized by the federal Solid Waste Disposal Act of 1970, as amended by RCRA of 1976, and empowered by TWC, Chapter 26, Subchapter I. Approximately 95 percent of the regulated storage tanks contain petroleum products with the remainder containing regulated hazardous substances.

At regulated facilities, where a product release has impacted groundwater, groundwater monitoring is required in conjunction with any necessary remedial

activities. Groundwater monitoring is required until contaminant concentrations reach acceptable levels as determined by the PST guidance and rules on a site-by-site basis.

Status of Groundwater Monitoring. There are an estimated 7,980 monitor wells in place under the PST program. In 2018, the PST program received monitoring reports from 495 leaking petroleum storage tank (LPST) sites, which contain approximately 3,465 monitor wells. Of these, approximately 2,475 monitor wells have contamination to groundwater. During 2018, approximately 4,914 groundwater samples were collected from the 495 LPST sites. Approximately 3,510 of these samples showed groundwater contamination.

Status of Groundwater Contamination. For 2018, 1,140 cases are listed by county in Table 1 under the division heading "REM/PST." Of these, there are 23 cases that required notification to local officials under TWC, §5.236, and 9 cases that required notification to private water well owners under TWC, §26.408. There were 238 cases added in 2018 of which 235 were newly identified cases of groundwater contamination and 269 cases were deleted due to action completed status in the 2018 report (activity status "6").

Summary

The Remediation Division has a total of 2,681 groundwater contamination case descriptions listed by county in Table 1. In 2018, 36 of the Division's cases required notification to local officials under TWC, §5.236, and 17 required notification to private well owners under TWC, §26.408.

Waste Permits Division

The Waste Permits Division includes the Municipal Solid Waste Permits Section and the Industrial and Hazardous Waste Permits Section.

Municipal Solid Waste Permits

Program Description. The MSW Permits Section regulates the storage, processing, and disposal of municipal solid waste in Texas, under the authority of the TSWDA, as amended (THSC Chapter 361), and under the federal Resource Conservation and Recovery Act (RCRA), Subtitle D, as amended. These statutes are implemented in state regulations in 30 TAC, Chapters 326, 328, 330, and 332.

The MSW Permits Section audits groundwater monitoring results from municipal solid waste landfills and reviews corrective action plans and remedial activities if groundwater contamination occurs. The MSW Permits Section also audits groundwater monitoring results from permitted composting facilities.

MSW Type I landfills, which may receive putrescible waste and household waste, are required to have groundwater monitoring systems, monitor groundwater quality, and evaluate the results statistically in accordance with 30 TAC, Chapter 330, Subchapter J, §§330.401 through 330.415 unless they qualify for an arid exemption under 30 TAC, §330.5(b), or obtain a groundwater monitoring suspension under 30 TAC, §330.401(d).

For Type I landfills, if groundwater analyses indicate an increase from background concentrations for any constituent, the owner or operator must initiate assessment monitoring unless it is demonstrated that a source other than the landfill caused the increase, or that the increase resulted from natural variation in groundwater quality, or an error in sampling, analysis, or statistical evaluation. During assessment monitoring, there are three possible outcomes: (1) if the concentrations of all assessment constituents are shown to be at or below background values for two consecutive sampling events, the owner or operator may return to detection monitoring; (2) if the concentrations of any assessment constituents are above background values, but all are below groundwater protection standards (which may be drinking water maximum contaminant levels, background concentrations, or health-based concentrations), the owner or operator continues assessment monitoring; or (3) if one or more constituents are detected at statistically significant levels above groundwater protection standards. the facility owner or operator must characterize the nature and extent of the release, notify persons who own or occupy the land that directly overlies any part of the plume of contamination if contaminants have migrated off-site, assess potential corrective measures, select a remedy, and implement the remedy (corrective action). Remedies are considered complete when the concentrations of all assessment constituents are at or below groundwater protection standards for a period of three consecutive years. Upon completion of a remedy, the owner or operator may return to detection monitoring if the concentrations of all assessment constituents have been at or below background values for two consecutive sampling events. MSW landfills that closed before implementation of RCRA Subtitle D but were required under earlier rules to conduct groundwater monitoring, continue to follow pre Subtitle D groundwater monitoring requirements during their post-closure care maintenance periods.

MSW Type IV landfills, which are limited to brush, construction and demolition waste, and other rubbish free of putrescible waste and household waste, may be required to conduct groundwater monitoring at the discretion of TCEQ executive director according to 30 TAC, §330.417. For Type IV landfills, if the owner or operator finds the facility to have contaminated or be contaminating the uppermost aquifer, the executive director may order corrective action appropriate to protect human health and the environment up to and including assessing potential corrective measures, selecting a remedy, and implementing the remedy.

Nuisance and abandoned building landfills are landfills owned by counties or municipalities with a population of 12,000 people or less, for disposal of demolition waste from properties with nuisance or abandoned buildings. The landfills are regulated under 30 TAC, §330.7(i) and are not required to monitor groundwater.

Composting facilities that compost grease trap waste or mixed municipal solid waste are subject to groundwater monitoring requirements under 30 TAC, §332.47(6)(C)(ii).

At the end of calendar year 2018, there were 560 MSW landfills and 9 permitted composting facilities in TCEQ databases with permits in issued status. Of the 560 landfills, 239 were active (or could become active), and 321 are closed. All 9 composting facilities are active or could become active.

Status of the Groundwater Monitoring Program. Of the 239 landfills in 2018 that are active or could become active, 130 (104 Type I and 26 Type IV) were subject to the

program area's groundwater regulations. Of the 321 closed landfills in 2018, 30 (all Type I) were subject to groundwater regulations. In addition, in 2018, 9 composting facilities were subject to the program area's groundwater regulations. In total, during 2018, 169 MSW facilities were subject to the program area's groundwater regulations.

Landfills not subject to the program area's groundwater regulations include: landfills that closed before requirements for monitoring were applicable (291), landfills that have qualified for an arid exemption (80), landfills that were not yet constructed or had not yet begun to receive waste (9), landfills that have been granted a suspension from groundwater monitoring (5), and landfills for nuisance and abandoned buildings (15). Groundwater monitoring is conducted semiannually or annually, depending on the type of facility and its permit provisions. Groundwater monitoring reports are due from owners and operators 60 to 90 days after the last monitoring event in a calendar year. At the time this report was prepared, the TCEQ had not yet received groundwater monitoring reports for some facilities for 2018. For those facilities, the activity status of the facility, the number of wells sampled, and the contamination status were based on the most recent reports received.

The 169 MSW facilities subject to groundwater monitoring in 2018 have a total of approximately 2,230 groundwater monitor wells. Approximately 2,085 of the wells were sampled in 2018; 145 wells were not sampled because they were dry or did not yield enough water for sampling or were inaccessible. Approximately 3,855 groundwater samples were collected from the MSW groundwater monitor wells in 2018.

Status of Groundwater Contamination. Fifty-four (54) MSW landfill facilities are listed by county in Table 1 under the heading "MSW." Groundwater contamination was reported at 49 of the 54 facilities, in 317 samples from 175 monitor wells. Constituent concentrations returned to background levels at four facilities that were listed in the 2017 report; those facilities (MSW Permit Nos. 62, 517A, 576C, and 1273A) have been removed from the report for 2018. There were three new contamination cases in 2018 (MSW Permit Nos. 729B, 1249B, and 1463B).

At the end of 2018, confirmation of contamination or an investigation (activity status code 2) was under way at 33 facilities. During 2018, corrective action (activity status code 3, 4, and 5) took place at 15 facilities. No further action was required (activity status code 6C) for five facilities in 2018 (MSW Permit Nos. 42D, 203A, 302, 556, and 1866). One facility had no activity in 2018 (MSW Permit No. 144). Of the MSW landfills where contamination was detected in 2018, one is known to consist only of cells constructed to Subtitle D standards (that landfill, MSW Permit No. 2190, lies adjacent to a closed, pre-Subtitle D landfill and an oil field). The other landfills consist of a mix of pre Subtitle D and Subtitle D cells (MSW Permit Nos. 47A, 66B, 69, 73A, 79, 151A, 208A, 242A, 261B, 262C, 358B, 360A, 568A, 720, 729B, 948A, 956B, 996C, 1003, 1025B, 1249B, 1307D, 1312B, 1384A, 1444C, 1447A, 1454B, 1463B, 1506A, 1521, 1522A, 1554A, 1558A, 1562A, 1571A, 1590A, 1605B, 1663B, and 2105A), or solely of pre Subtitle D cells (MSW Permit Nos. 44A, 144, 464A, 633, 1062A, 1140A, 1236A, and 1237); one landfill is a Type IV landfill (MSW Permit No. 1403).

Industrial and Hazardous Waste Permits

Program Description. The I&HW Permits Section regulates the treatment, storage and disposal of hazardous solid waste and the commercial treatment, storage and disposal of non-hazardous industrial solid waste under the authority of the TSWDA, as amended (THSC, Chapter 361), and under federal authorization to administer the RCRA, as amended. In addition to operating federally-authorized programs, the I&HW Permits program also refers cases to the Office of Compliance and Enforcement when they involve violations of TWC, §26.121, which prohibits unauthorized discharges into or adjacent to waters in the state, including groundwater.

Under RCRA authorization and THSC, Chapter 361, as amended, the I&HW Permits program regulates approximately 181 industrial facilities. Of these, approximately 47 facilities conduct groundwater detection monitoring programs. Land disposal units subject to groundwater detection monitoring include landfills, surface impoundments, land treatment units, and waste piles.

Operators monitor the waste units according to provisions in the facility's permit. A detection monitoring program is required for units for which no release has been indicated. The sampling program is based on hazardous constituents specific to the waste being disposed. If a release occurs, the operator is subject to a compliance monitoring program wherein the monitor well system is sampled for all hazardous constituents and a concentration limit is established for each detected constituent. If this value is exceeded in subsequent sampling events, the operator must implement a corrective action program. Compliance monitoring and the corrective action program are administered by the Remediation Division.

Status of the Groundwater Monitoring Program. The I&HW groundwater detection monitoring program relies upon operators to correctly sample, analyze, interpret, and report on the groundwater quality at their facilities. The TCEQ inspectors and staff check the compliance status of operators annually and perform periodic in-depth reviews, including agency sampling of monitor wells for all hazardous waste facilities. Similar actions are performed for non-hazardous waste sites as the situation dictates. The TCEQ analyses are compared to the facility's reported results, sampling procedures, data quality, and interpretations to determine the validity of the self-reported data.

Status of Groundwater Contamination. The I&HW Permits program oversees detection monitoring at permitted hazardous and non-hazardous industrial waste facilities. If a release to groundwater is confirmed at a facility, the case is transferred to the TCEQ Remediation Division which oversees continued groundwater monitoring and corrective action.

There is one I&HW case reported for 2018. This case is carried over from previous years. One case was transferred to the Remediation Division in 2018 and is no longer tracked by the I&HW Permits program. There were no new cases of contamination in 2018.

Water Quality Division

The Water Quality Division is responsible for the issuance of wastewater permits under the Texas Pollutant Discharge Elimination System; implementation of the Texas Surface Water Quality Standards; and updating the Water Quality Management Plan.

The division is subdivided into three sections, Wastewater Permitting, Water Quality Assessment, and Water Quality Division Support. The Water Quality Assessment Team of the Water Quality Assessment Section actively monitors and reports cases of groundwater contamination.

Water Quality Assessment Section

Program Description. The Water Quality Assessment Team evaluates permit applications for municipal and industrial wastewater treatment facilities, concentrated animal feeding operations (CAFO), sludge disposal, and wastewater land application sites for their potential to impact groundwater, and provides recommended permit provisions to the Wastewater Permitting Section that will aid in the protection of groundwater quality. Permit applications are reviewed for their compliance with applicable portions of Texas Administrative Code, Texas Water Code, and the Code of Federal Regulations.

Status of Groundwater Monitoring Programs. Groundwater monitoring is required by rule for certain wastewater facilities, and the Water Quality Assessment Team may recommend groundwater monitoring for additional facilities in order to be protective of groundwater quality. Information submitted in accordance with groundwater monitoring and TCEQ enforcement order requirements are routinely reviewed and evaluated. Any noncompliance may be referred to the Enforcement Division/Water Section for coordination of appropriate enforcement action.

There are approximately 3,447 individual municipal, industrial, CAFO, and sludge permits under programs of the Water Quality Division. Of those facilities, approximately 60 are currently required to conduct groundwater monitoring. Due to the nature of monitoring and reporting requirements, an exact number of monitor wells cannot be ascertained; however, it is believed that 800 to 1,000 wells are monitored regularly by permit holders.

Status of Groundwater Contamination. The Water Quality Assessment Team has a total of 15 groundwater contamination cases listed in Table 1. The cases are listed by county under the division heading "WQD/WQAS." There were no new cases added to this year's report.

Water Quality Planning Division

Total Maximum Daily Loads. A total maximum daily load (TMDL) is a tool for improving water quality. TMDLs are based on the relationship between pollution sources and instream water quality conditions. They provide a basis for planning and implementing pollution controls, land management practices, and projects to protect and restore water quality. A TMDL establishes the maximum allowable loading of a particular pollutant that a waterway can assimilate and still meet water quality standards. This allowable loading is the scientific basis for restoring impaired surface waters.

A natural waterway is considered impaired if it does not meet the criteria for support of one or more of its beneficial uses, as defined in the Texas Surface Water Quality Standards. The CWA requires all states to identify the water bodies in their jurisdiction that do not meet these standards. This list of impaired segments, also called the 303(d) list, is a section of the *Texas Integrated Report of Surface Water Quality for Clean Water Act Sections 305(b) and 303(d)*.

When developing TMDLs, the TCEQ may collect additional data to better understand the water quality concerns, such as the origin of point and nonpoint sources of the pollution. In some areas, groundwater contamination could be contributing to some of the impaired segments if groundwater interacts with surface waters and pollutants are exchanged during this interaction. For example, mineralized groundwater might be discharged to nearby surface water sources. In a TMDL, instances of such groundwater contamination discharged to surface water would be addressed through the load allocation component.

While TMDLs are being developed, stakeholders in the watershed develop an implementation plan for the TMDL. They take a realistic look at where they are, where they need to get to, and how to get there. They work on how to fairly share the load of reducing pollution and identify financial and technical resources available to them. For example, wastewater treatment facilities may commit to reducing the concentrations of a particular pollutant in their discharges. Cities may work to control and treat runoff from their streets through management of stormwater. Farmers and ranchers may decide to use new or improved "best management practices" to reduce pollution in runoff water. Government agencies or educational institutions may help by providing educational and promotional materials.

Nonpoint Source Pollution Management Program. The Texas Nonpoint Source (NPS) Program, authorized by CWA §319(h), is also implemented within this division. The primary activity of the NPS Program is oversight of outgoing grants to public sector and nonprofit organizations to support voluntary measures to reduce NPS pollution. NPS pollution results when rainwater, running off the land and built surfaces, picks up soil and/or pollutants and carries them into waterways or groundwater.

As required by federal guidelines, the NPS program uses 50% of its 319(h) grant funding to support implementation of Texas watershed-based plans. Implementation activities frequently funded include installation of Low Impact Development features including rainwater harvesting, bioretention, and permeable pavement; inspection, repair and replacement of failing septic systems; education and outreach; and supplemental water quality data collection. The remaining funds are used to develop these stakeholder-led plans, and support other Program priorities. The NPS Program coordinates its planning and implementation activities with other TCEQ water quality programs through the Watershed Action Planning (WAP) process.

The NPS Program also develops the statewide Texas NPS Management Program in cooperation with the Texas State Soil and Water Conservation Board (TSSWCB). This statewide plan includes both groundwater and surface water components and outlines

the State's comprehensive strategy to protect and restore waters impacted by NPS pollution over a five-year period. The TCEQ and TSSWCB have established goals and objectives for managing and tracking the progress of NPS reduction in Texas. Success in achieving the goals and objectives are reported annually in the Annual Report on Managing NPS Water Pollution in Texas.

Water Availability Division

Groundwater Planning and Assessment

Status of Groundwater Monitoring Programs. The Groundwater Planning and Assessment Team compiles and maintains the Interagency Pesticide Database, which contains the results of groundwater monitoring for pesticides collected by various agencies and other entities that sample groundwater. The database is one of several tools that TGPC utilizes to assess groundwater impacts from the label-specified use of agricultural chemicals. The database includes analyses of approximately 14,939 samples from approximately 6,782 different wells. The reason for the changes in these numbers from the previous year is due to adding the sampling results for the year. The United States Geological Survey groundwater pesticide monitoring results were downloaded and entered into the IPD, adding data from September 20, 2017 through August 22, 2018. The USGS data included 12 new wells, 60 samples, and 11,359 analyte analyses. There were no changes for detections from 2017, with the data still indicating a total of 367 confirmed pesticide detections, including the following: 123 confirmed detections of atrazine, 86 of triazine metabolites, 46 of simazine, 25 of prometon, 15 of propazine, seven of Fipronil, six of metolachlor, six of DEET, five of diazinon, four of carbon disulfide, three each of 2,4-D, hexazinone, 3,4-dichloroaniline, terbacil, two each of dieldrin, bromacil, tebuthiuron, p,p'-DDT, 1,1-dichloroethane, 1,4dichlorobenzene, 1,2-dichloropropane, carbaryl, imidacloprid, p,p'-DDE, pentachlorophenol, endrin, and one each of endrin, 1,1,1-trichloroethane, 2,4,5-T, chlorobenzene, desulfinyl fipronil, dichloromethane, heptachlor epoxide, imazaquin, 1,3-dichloropropene, 1,1-dichloroethene, and tetrachloromethane.

GPAT conducts its agricultural chemical monitoring programs as outlined in the Texas State Management Plan for Prevention of Pesticide Contamination of Groundwater. The monitoring represents ambient screening for atrazine and other constituents depending on location, funding, and specific immediate concerns. As necessary, monitoring also addresses initial efforts at contamination response and enforcement for the PMP.

The TCEQ and TWDB have an ongoing cooperative monitoring agreement to screen the state's groundwater for the presence of pesticides. In FY2018 GPAT coordinated with the TWDB to analyze certain samples collected by TWDB for pesticides. TWDB sampled over 200 wells, obtaining 34 primary samples, and 8 duplicates and field blanks, from the following aquifers: Carrizo-Wilcox Aquifer, Gulf Coast Aquifer System, and several minor aquifers. For these 99 samples collected for immunoassay (IA) analysis. Of these, 52 were analyzed for atrazine, 28 for glyphosate, and 19 for 2,4-D.

Analyses were performed by conducting four immunoassay runs from April 25, 2018 through August 29, 2018. Monitoring revealed no quantifiable detections (>0.1 parts

per billion, or ppb) for atrazine. There were no quantifiable detections of 2,4-D or glyphosate.

The ongoing sampling by TCEQ provided 15 samples from four wells and nine springs in the central I-35 corridor for analysis by IA. The 15 samples were analyzed by IA for atrazine, 2,4-D, and glyphosate. The TDSHS Laboratory analyzed five parallel samples for pesticide analysis using USEPA Method 525.2. Except for one detected concentration of atrazine (0.12 ppb, Hawkins Spring in Midlothian), the laboratory analytical results for all pesticides were negative. Laboratory and immunoassay detects were considerably lower than action levels, defined as the Maximum Contaminant Level (MCL) for drinking water. The MCL for atrazine is 3.0 ppb; for 2,4-D is 70 ppb; for glyphosate is 700 ppb.

Status of Groundwater Contamination. Cases of confirmed groundwater contamination that do not fall under the jurisdiction of an individual division or agency are tracked by the Water Availability Division. These cases include contamination that has not been directly linked to a single activity or source; historic enforcement cases where groundwater contamination is known to exist but where no further regulatory action is required by law, rule, or order; existing cases that are outside the current regulatory scope; and cases that are confirmed in the IPD that do not require regulatory action. Out of the total five groundwater contamination cases listed in Table 1 under the heading "WAD," three cases are pesticide related. No cases required notification to local officials in 2018 under TWC, §5.236. Additionally, all pesticide monitoring data is entered in the IPD.

Water Supply Division

Public Drinking Water Section

Status of Groundwater Monitoring Programs. In 2018, the Drinking Water Standards Section of the Water Supply Division monitored 7,026 public water supply systems in its regulatory program. Of these public water systems, 5,581 use groundwater as a primary or secondary source of drinking water. These systems have 8,975 entry points supplying groundwater from 13,825 active public water supply wells. An additional 11,172 wells are classified as inactive. Community and non-transient/non-community systems routinely monitor for regulated and unregulated inorganic and synthetic organic chemicals at least once every three years as well as annually for volatile organic chemicals. All transient/non-community systems monitor for most of the required inorganic chemicals once every three years. Technically defensible source water assessments determine well and geologic vulnerability. The monitoring for source water contaminants may change as source water assessments are updated.

The majority of chemical monitoring for source water contaminants of public drinking water is performed at the entry point where the water enters into the distribution system after all treatment has been applied. Distribution sampling is not addressed here. For many entry point samples, the water analyzed is a blend of water from more than one water well, underground spring, and/or surface water intake. Monitoring of untreated groundwater is conducted when a new public water supply well is constructed, where groundwater is highly vulnerable to microbiological contamination, or when groundwater contamination is suspected based on entry point sampling. In 2018, 34,204 samples were collected from groundwater sources represented by 8,259 entry points and 69 wells. The chemical groups included in the sampling were minerals, metals, nitrates, radio-chemicals, volatile organic chemicals, and synthetic organic chemicals. 125 samples showed contamination from wells or entry points served by wells that have confirmed contamination. In 2018, there were many samples with detections of volatile organic chemicals (attributed to tank coatings, artifacts, etc.), but none showed new groundwater contamination for volatile organic chemicals. Most inorganic and radiochemical contaminants are not assessed for man-made chemical contamination at this time. The potential natural occurrence or the long history of man-made chemical use of some contaminants such as nitrates and arsenic makes the assessment difficult.

Currently, all EPA-certified drinking water chemical analyses under this program are performed by the Texas Department of State Health Services Bureau of Laboratories or the Lower Colorado River Authority Environmental Laboratory Services, both accredited by the TCEQ.

Microbial monitoring may also find contaminated wells. Water systems conduct monthly bacterial (coliform) testing in distribution. Though systems are required to maintain a disinfectant residual, sometimes contaminated wells (usually groundwater under the influence of surface water, or GUI) are discovered. Additional well testing before treatment is conducted. The Drinking Water Standards Section maintains this database of GUIs. Microbiological analyses are conducted by laboratories that have been accredited by the TCEQ.

Status of Groundwater Contamination. For the 2018 report, no new wells were added. A total of 213 unique current or former public water supply wells are considered to be contaminated and are reported in the Historic Table (Table 4). This number includes only contaminations where actual well water was sampled and found to be contaminated. Groundwater contamination is not inferred from entry point sampling alone. A detection of a contaminant in raw water collected directly from a well is required to confirm contamination. The Water Supply Division does not have authority over remediation of groundwater contamination. Compliance with public drinking water rules and regulations is based on the ability to provide water that meets the standards; therefore, a water system can stop using a well, blend the water, treat the water, or use the water as long as the drinking water delivered to customers meets the standards. In addition, at this time, few of the contaminations initiate activities for remediation in other programs of the TCEQ or other state agencies. Currently, the Water Supply Division will not remove contamination cases from the list unless the contamination is known to have undergone remediation.

Texas Water Development Board

Program Description. The Texas Water Development Board (TWDB) conducts an active groundwater resource assessment program. TWDB personnel have identified boundaries and various characteristics for all of the state's major and minor aquifers including geologic information, water availability, and recharge. In addition, TWDB has identified the major entities using groundwater within each river basin, the aquifer(s) from which they pump, the quality of water being developed, and the quantity of water needed for a 50-year planning period. To accomplish this, TWDB has been collecting data on the occurrence, availability, quality, and quantity of groundwater present and the current and projected demands on groundwater resources. The statewide groundwater level measurement programs, groundwater quality sampling program, and groundwater studies are vital to the state's regional water planning efforts.

The purpose of the ambient groundwater quality sampling program is to collect data to: 1) monitor changes, if any, in the quality of groundwater over time and 2) establish, as accurately as possible, the baseline quality of groundwater occurring naturally in the state's aquifers. TWDB conducts the groundwater quality monitoring program in accordance with procedures established in its *Field Manual for Groundwater Sampling*. It also obtains data collected by other entities that follow these and similar procedures, such as groundwater conservation districts, the U.S. Geological Survey, and other state and federal agencies.

TWDB personnel process and store collected data by state well number in the TWDB groundwater database, which also contains indicators of sample reliability, collecting entity, and analytical laboratory along with sample results. Using the geographical coordinates stored in TWDB's groundwater database, statewide water quality data are analyzed using geographical information systems software. Through the TWDB's Water Data Interactive portal, these data are available on the TWDB's Groundwater Data Viewer

<<u>https://www2.twdb.texas.gov/apps/waterdatainteractive/groundwaterdataviewer</u>>, an internet-based mapping application. They are also available from specific reports at <<u>http://www.twdb.texas.gov/groundwater/data/gwdbrpt.asp</u>>.

Status of Groundwater Monitoring Programs. The TWDB sampled 237 sites (wells and springs) in 2018, cooperators sampled at 61 sites, and 4 sites were sampled by other state agencies, for a total of 302 sampling sites. The ambient groundwater quality sampling program comprises TWDB personnel's and cooperators' collection (and analysis by contracted lab) of such samples annually. TWDB enters these water-quality data reports in its groundwater database, scans accompanying images for an image-file database, also available through the Groundwater Data Viewer, and files them in the Located Well Data file room at the TWDB agency's office in Austin. The sites have accurate latitude and longitude data for use with geographic information systems.

<u>Figure 7</u> tabulates the number of analyses collected by the TWDB and its cooperators that contained selected constituents in excess of their primary and secondary standards, or Maximum Contaminant Levels (MCLs).

TWDB contracts with analytical laboratories to measure the concentrations of major ions, selected trace elements, and, on occasion, the isotopic content of groundwater samples. During 2018, TWDB concentrated its sampling in the Carrizo-Wilcox Aquifer (162 wells), Pecos Valley Aquifer (23 wells), Hueco-Mesilla Bolson Aquifer (7 wells), West Texas Bolson Aquifer (7 wells), Gulf Coast Aquifer (6 wells), Hickory Aquifer (6 wells), Lipan Aquifer (5 wells), Rustler Aquifer (5 wells), Trinity Aquifer (3 wells), unassigned (3 wells), Bone Spring-Victorio Peak Aquifer (2 wells), Edwards-Trinity Plateau Aquifer (2 springs), Igneous Aquifer (2 wells), Brazos River Alluvium Aquifer (1 well), Capitan Reef Complex Aquifer (1 well), Ellenburger-San Saba Aquifer (1 well) and other aquifers (1 spring).

In 2018, seven cooperators, following TWDB procedures, also collected samples from the Edwards (Balcones Fault Zone) Aquifer (21 wells), Trinity Aquifer (16 wells), Edwards-Trinity Plateau Aquifer (11 wells, 2 springs), Ellenburger-San Saba Aquifer (7 wells), other aquifers (2 springs, 1 well), unassigned (2 wells, 1 spring), Cross Timbers Aquifer (1 well) and Hickory Aquifer (1 well).

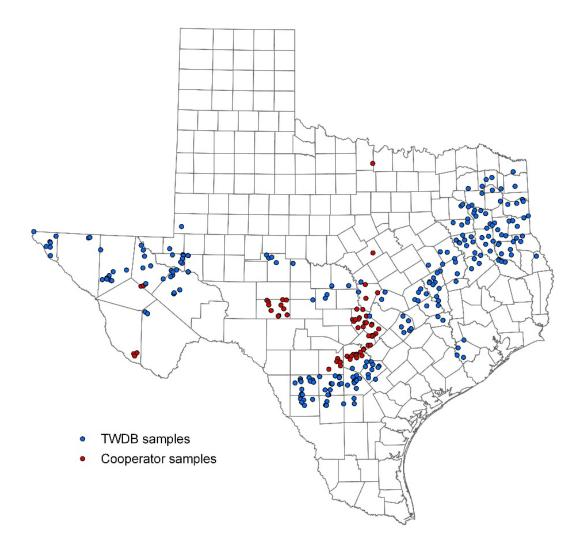
The TWDB is not a regulatory agency and has no groundwater protection regulatory programs. Consequently, the TWDB does not have regulatory jurisdiction over contamination cases detected by the agency. TWDB informs the well owner of any detection of generally naturally-occurring contamination and provides suggestions on appropriate means of contaminant removal. The accompanying map (Figure 8) shows the location of the 302 sites sampled by the TWDB and its cooperators in 2018.

Constituent	Primary Maximum Contaminant Level (MCL)	Number of Analyses Greater than the Primary MCL
Antimony	<u>6 μg/l</u>	0
Arsenic	10 µg/l	7
Barium	2 mg/l	0
Beryllium	4 μg/l	0
Cadmium	5 μg/l	0
Chromium	100 µg/l	0
Fluoride	4 mg/l	3
Gross Alpha	15 pCi/l	12
Lead	Any detection	13
Mercury	2 µg/l	0
$\frac{\text{NO}_2 + \text{NO}_3 (\text{N})}{\text{Radium}^{226 + 228}}$	10 mg/l	6
Radium ^{226 + 228}	5 pCi/l	2
Selenium	50 μg/l	0
Thallium	2 µg/l	1
Uranium	30 µg/l	4
		Number of Analyses Greater
Constituent	Secondary MCL	than the Secondary MCL
Aluminum	50-200 μg/l	0
Chloride	300 mg/l	26
Copper	1 mg/l	0
Fluoride*	2 mg/l	34*
Iron	300 μg/l	57
Manganese	50 µg/l	39
pH	<7.0	229
Silver	100 µg/l	0
Sulfate	300 mg/l	49
Total Dissolved Solids	1,000 mg/l	44
Zinc	5 mg/l	0

Figure 7. Texas Water Development Board Results of Analyses - 2018

*Greater than 2.0 mg/l (Secondary MCL) and less than 4.0 mg/l (Primary MCL) mg/L = milligrams per liter µg/L = micrograms per liter pCi/L = picocuries per liter

Figure 8. TWDB and Cooperator Sampling Locations – 2018



Railroad Commission of Texas

Oil and Gas Division

Class II Underground Injection Control Program Description. The Railroad Commission of Texas (RRC) regulates the disposal by injection of oil and gas wastes generated in connection with activities associated with the exploration, development, and production of oil or gas or geothermal resources under Statewide Rule (SR) 9, the injection of fluid for enhanced oil recovery (SR 46), and the underground storage of hydrocarbons (SRs 95, 96, and 97). As of December 31, 2018, the inventory of active wells in these categories was 35,634 out of 54,777 currently permitted wells. The RRC's Underground Injection Control Program for these categories of wells (Class II) is administered under authority issued by EPA under the Safe Drinking Water Act. The focus of the program is the protection of underground sources of drinking water. Class II wells must meet permitting standards and be tested and monitored to demonstrate mechanical integrity.

Class III Brine Mining Injection Well Program Description. Brine mining injection wells (Class III) are typical of solution mining wells. The RRC Class III Brine Mining Injection Well Program was approved on March 29, 2004. Since then, all active brinemining facilities were re-permitted per the provisions of SWR 81. As of December 31, 2018, there are 208 currently permitted brine mining injection wells in Texas. A majority of brine mining facilities are required to monitor groundwater quality and submit groundwater-monitoring reports from approximately 123 total monitoring wells. Groundwater monitoring is not conducted at facilities where usable quality groundwater is not present, typically located on salt domes along the Gulf Coast.

Statewide Rule 8 Water Protection and Chapter 4, Subchapter B Commercial Recycling Program Description. Through the Texas Administrative Code (TAC), Title 16, Part 1, Chapter 3.8 (SWR 8 Water Protection) and Chapter 4, Subchapter B (Recycling Programs), the RRC regulates the treatment, storage, recycling, and disposal at or near ground surface of oil and gas wastes. The waste streams are generated from activities associated with the exploration, development, and production of oil, gas, or geothermal resources. SWR 8 prohibits the waste of petroleum resources and the pollution of surface and subsurface waters of the state, and requires permits for various pits and other waste management units that are not specifically authorized by rule. Chapter 4, Subchapter B specifies permit requirements and provides guidance for the recycling of generated fluids and solids into a reusable product(s).

There are currently 199 commercial facilities permitted for disposal, treatment, or recycling of oil and gas waste, and approximately 3,993 pits permitted for storage, handling or disposal of oil and gas waste. Of the 3,993 pit permits, 1,623 pits (41% percent) are authorized for use as short-term storage (48-72 hours) of produced water during emergency situations. The remaining permits are for various other categories of pits, including disposal pits, collecting pits, washout pits, skimming pits, brine pits, brine mining pits, and gas plant evaporation or retention pits. Most of the pit permits require liners and leak detection methods.

There are currently 16 permits issued for the commercial recycling of solid oil and gas waste. SWR 8 and Chapter 4, Subchapter B permits require liners, leak detection systems, and groundwater monitoring requirements in certain circumstances. The RRC responds to citizen complaints regarding alleged groundwater or soil contamination, or alleged unauthorized activities that may endanger vadose zone soils, surface water or groundwater. Commission responses may include inspection by the local District Office, referral to enforcement and possible penalty action as appropriate.

Oil field Cleanup Program Description. Oil-field cleanup activities fall under the jurisdiction of the RRC and are subject to regulations under Statewide Rule (SWR) 8, SWR 20, SWR 91, and RRC Special Orders. Other rules that protect groundwater and influence cleanup activities include: SWR 13 (well completion requirements), SWR 14 (plugging requirements), SWR 9 (injection [disposal] into a non-productive zone), SWR 46 (injection into a productive zone), SWR 57 (reclamation plants), SWR 93 (water quality certification), SWR 98 (standards for management of hazardous oil and gas waste), and 16 TAC §4.601-4.632 (disposal of oil and gas NORM waste). Through SWR 30 (Memorandum of Understanding), the RRC maintains jurisdiction over natural gas plants and compressor stations.

If groundwater contamination occurs at a site, the responsible party is required to remediate to acceptable levels. Responsible parties may volunteer remedial action, or cleanup may be required by legal action (Operator Cleanup Program). Operators, developers, or individuals who are not responsible for the contamination may participate in the Voluntary Cleanup Program. When investigation and research cannot locate a responsible party, the Site Remediation Section of the Oil and Gas Division will oversee the remediation of the groundwater contamination with Oil and Gas Regulatory and Cleanup (OGRC) funds (State Funded Cleanup Program).

Monitoring wells are associated with all cases involving groundwater contamination. The number of monitoring wells at a site depends on the severity of the impact, the expanse of the plume, the toxicity of the contaminants of concern, and the sensitivity of the site. Most of the confirmed groundwater cases listed in this report under RRC jurisdiction are under the purview of the Site Remediation Section of the Oil and Gas Division. There are 456 Operator Cleanup Program (OCP) sites, 31 Voluntary Cleanup Program (VCP) sites, two (2) OCP/VCP combined sites, five (5) Brownfields Response Program (BRP) sites, 34 State Funded Cleanup Program (CU) sites in the *2018 Annual Joint Groundwater Monitoring and Contamination Report*. Complaints, District Officemanaged sites, and sites managed by other sections of the Oil and Gas Division of the RRC comprise the remaining 23 listings on the RRC portion of the report.

Status of Groundwater Contamination. There are 551 groundwater contamination cases, located in a total of 114 counties, in Table 2 of this report under the heading RRC. Fifty (50) new cases under RRC regulations were added to the report in 2018 due to self-reporting, routine investigation, review of data, complaints, violation letters, and legal enforcement action. Activities were completed on 25 cases that were listed in the 2017 report. A total of 37 cases were removed from the active table.

Surface Mining and Reclamation Division

Program Description. The Surface Mining and Reclamation Division (SMRD) of the RRC (or, Commission) is authorized to enforce State laws and regulations consistent with the Texas Surface Coal Mining and Reclamation Act (Vernon's Texas Codes Annotated, Ch. 134, Texas Natural Resources Code) and the Texas Uranium Surface Mining and Reclamation Act (Vernon's Texas Codes Annotated, Ch. 131). As part of the groundwater information required in the Regulations, determination of the quality of subsurface water includes the analysis of common inorganic groundwater constituents plus certain trace metals. Monitoring plans for pre-mining, mining, and post-mining conditions are required, normally on a three-month basis, in order to track variations in water-quality parameters.

There are currently 29 coal mine permits in the state of Texas. Six (6) different companies at 12 permitted sites are currently active, but one has not yet mined coal. Six companies at 16 permitted sites have mines that are under reclamation operations and one company has one permitted site where mining activities have not commenced. One company has a permitted site that does not entail any mining but consists of a facilities area to support a nearby active surface coal mining and reclamation project. Five different companies are conducting uranium exploration activities at 10 permitted sites. Groundwater monitoring, both sampling for water-quality analysis and measurement of water levels, is required for one year on a quarterly basis for the baseline information that is submitted with the initial coal mining permit application. There is no monitoring requirement for uranium exploration permits. The coal mining companies are also required to submit plans for quarterly groundwater monitoring during mining and post-mining reclamation activities for Commission review and approval. Monitoring is done by or on behalf of the mining companies, which are required to submit the analytical results to the Commission on a quarterly basis, usually for the following parameters, in milligrams per liter (mg/L):

- Calcium
- Magnesium
- Sodium
- Potassium
- Iron (total and dissolved)
- Manganese (total and dissolved)
- Total Dissolved Solids
- Bicarbonate
- Carbonate
- Sulfate
- Chloride
- Fluoride
- Nitrate as Nitrogen

Typically, an annual sample is also analyzed in a subset of these wells (spoils wells) for the following trace metals, in mg/l:

- Aluminum
- Arsenic
- Barium
- Boron

- Cadmium
- Chromium
- Copper
- Lead
- Mercury
- Molybdenum
- Selenium
 - Zinc

Continued quarterly samples during the entire permit period (mining and reclamation) include the chemical analysis of at least the following parameters:

- Sulfate
- Chloride
- Total Dissolved Solids
- Electrical Conductivity and Temperature
- · Iron (Dissolved)
- Manganese (Dissolved)

Monitoring by the Commission is generally conducted only during investigations for some specific reason, such as water-quality complaints. The Commission no longer maintains a laboratory, and samples collected by enforcement personnel are sent to a commercial laboratory under contract with the Division for chemical and physical analyses. Typically, between one and five water-quality and quantity complaints are investigated annually by Commission field personnel. To date, investigations have not borne out any confirmed contamination cases.

Status of Groundwater Monitoring Programs. The above-mentioned mining facilities, including those under reclamation operations, are subject to groundwater monitoring. Staff estimates that about 800 wells are being sampled four times per year (approximately 1,840 samples and >5,600 analyses). To date, results of the sampling program do not indicate that any contamination attributable to mining and reclamation activities has occurred.

Various commercial laboratories perform chemical analyses for the mining companies, and some have in-house laboratories. The Commission has no control over the actual sampling and sample preparation procedures, except to recommend generally accepted procedures (USEPA, USGS, etc.). Therefore, the Commission has no direct control over the quality of the chemical analyses reported by the companies. Methods for evaluating the results of chemical analyses (ionic balance) are being exercised by the mining companies and the Commission.

Status of Groundwater Contamination. There have been no confirmed contamination cases in the SMRD. Groundwater impacts related to the initial and current mining activities are almost totally associated with aquifer head draw-downs and declines. It may take years to decades for the spoils areas to become re-saturated and the groundwater contributions from the spoils areas to start affecting adjacent aquifers and stream base-flow. At that time, the preventive nature of the Commission permitting activities should minimize the type of groundwater contamination expected from the spoils areas.

Texas Department of State Health Services

Program Description. The Texas Department of State Health Services (DSHS) is responsible for promoting and protecting the health and well-being of Texans. With regard to groundwater issues, DSHS has several programs related to groundwater safety and public health concerns.

The DSHS Health Assessment and Toxicology (HAT) Program is responsible for preventing or reducing the harmful effects of exposure to hazardous substances on human health in Texas. The program offers support when issues arise regarding potential contamination of drinking water, including drinking water that is produced from a groundwater source. DSHS performs Public Health Assessments (PHAs) and Health Consultations to determine if adverse health effects might result from exposures to hazardous substances. Through a cooperative agreement with the Agency for Toxic Substances and Disease Registries, DSHS performs PHAs for all sites on or proposed for listing on the National Priorities List (NPL) of Superfund sites. DSHS provides toxicological and epidemiological support with the goal of protecting public health.

The DSHS Texas Fluoridation Program (TFP) assists the Public Water Systems (PWS) in adjusting the fluoride level in the drinking water thus helping Texans improve their oral health by reducing and preventing tooth decay. TFP promotes community water fluoridation by assisting PWS with the design, installation, maintenance, and inspection of fluoride systems; and providing training on water fluoridation for the PWS personnel engaged in fluoridation. The program also collects and records fluoride levels in the drinking water for quality control.

The DSHS Radiation Control Program (RCP) regulates radioactive materials in Texas. Intermittently, the RCP samples groundwater as a result of an incident, complaint, or situation that leads the RCP to believe there may be groundwater contamination.

The DSHS Laboratory Services Section is the principal drinking water laboratory in the state of Texas. The laboratory performs water quality testing, including chemical and radiological analyses required by the U.S. Environmental Protection Agency (EPA) Safe Drinking Water Act, and other analyses in support of any DSHS program requiring testing of drinking water samples. The Laboratory Services Section also accepts water samples for routine microbiological analysis from the public for a fee.

Texas Department of Agriculture

The Texas Department of Agriculture (TDA) has lead authority for pesticide regulation in Texas. TDA recognizes certain pesticides as potential groundwater contaminants and is responsible for preventing unreasonable risk to human health and the environment from the use of pesticides.

The agency conducts a variety of activities designed in part or entirely to reduce the potential of groundwater contamination by pesticides:

- **Product Registration** All pesticide products sold and used in Texas must be registered with TDA. This process ensures these products have met all EPA requirements for pesticide product labeling.
- **Pesticide Label Compliance and Enforcement** The agency has responsibility and authority under the Texas Agricultural Code to enforce pesticide labels, which include usage information and precautions that directly or indirectly reduce the potential of groundwater contamination.
- **Pesticide Applicator Training** All prospective users of restricted-use or state limited-use pesticides are required to obtain an applicator's license. Obtaining a license includes receiving training in the proper and legal use of pesticides, applicator testing, and continuing education. This includes both agricultural pesticide applicators as well as those for structural pest control. Each structural pest control applicator must be properly registered, trained and supervised or properly licensed to make applications regardless of the classification of the pesticide.
- **Pesticide Laboratory Services** Although TDA does not routinely conduct groundwater monitoring for pesticides, the agency maintains a fully equipped laboratory at Texas A&M University. The lab conducts pesticide residue analysis to assist the department's efforts in enforcing pesticide laws and regulations and as a participant in USDA's Pesticide Data Program.

Texas State Soil and Water Conservation Board

The Texas State Soil and Water Conservation Board (TSSWCB) is the state agency that administers Texas' soil and water conservation law and coordinates the state's conservation and nonpoint source pollution abatement programs. Headquartered in Temple, Texas, the TSSWCB offers technical assistance to the state's 216 Soil and Water Conservation Districts (SWCDs).

Nonpoint source pollution originates from different sources that cannot be traced to any single point, such as a pipe. The TSSWCB administers several programs as the lead state agency for the planning, management, and abatement of agricultural and silvicultural (forestry) nonpoint source pollution.

The Water Quality Management Plan (WQMP) Program offers landowners and operators of agricultural and silvicultural lands a voluntary mechanism for being protective of state water quality with respect to nonpoint source pollution. This program offers cost-share funding for the installation of soil and water land improvement measures to serve as an incentive for participating. Additionally, the TSSWCB offers grants for assessment, demonstration, implementation, education, and research related to nonpoint source pollution.

The Water Supply Enhancement Program (formerly the Texas Brush Control Program) protects groundwater resources by controlling invasive brush species which use a lot of water. Controlling the brush and restoring native grasses leaves more water available to recharge the aquifer below. This program has helped restore seeps and springs that had been dormant for decades due to the invasion of non-native brush species.

The Flood Control Dam Grant Program provides funding to the sponsors of more than 2,000 structures for operation and maintenance, structural repair, and rehabilitation to protect lives, property, and infrastructure.

Texas Alliance of Groundwater Districts

Program Description (General). The Texas Alliance of Groundwater Districts (TAGD), formerly the Texas Groundwater Conservation Districts Association, was formed on May 12, 1988. Its core District Membership is restricted to groundwater conservation districts (GCDs, or districts) in Texas who have the powers and duties to manage groundwater as defined in TWC, Chapter 36; other organizations with an interest in groundwater management may become Associate Members. TAGD is organized exclusively for charitable, educational, or scientific purposes within the meaning of Section 501(c)(3) of the Internal Revenue Code. As such it can accept tax-deductible donations and use these donations to educate the public to the growing need for water conservation and groundwater protection.

The purpose of TAGD is to educate the public, further groundwater conservation and protection activities, and to provide a communications vehicle for the exchange of information between individual districts and the general public. TAGD maintains contact with members of the private sector and various local, state, and federal officials and their agencies to obtain, and provide, timely information on activities and issues relevant to groundwater conservation districts. To date there are 88 district members of TAGD. Appendix 6 includes a map with all the current GCDs, including those which are members of TAGD.

The districts are created by the Legislature or by the TCEQ with the purpose and responsibility of preserving and protecting groundwater. GCDs can be created by one of three procedures: (1) special law districts can be established by the legislature; (2) districts can be created through a property-owner petition filed with the TCEQ; and (3) districts can be created in priority groundwater management areas through procedures initiated by the TCEQ. Districts are local or regional in their jurisdiction and typically have elected boards of directors. Among other things, groundwater conservation districts have been granted authority to monitor groundwater quality. A number of districts also have the authority to bring civil court proceedings for injunctive relief against an entity causing groundwater contamination.

Status of Groundwater Monitoring Programs (General). The groundwater monitoring programs of groundwater districts are primarily reconnaissance in nature. On a long-term basis the districts monitor changes in ambient or natural water quality conditions. Most programs are designed to track water quality trends and identify possible contaminants with minimal expenditure and with the most efficient use of district resources. Groundwater studies of specific areas, contaminants, or constituents are also conducted by some districts. District groundwater quality monitoring can be used to identify problems that may then be referred to appropriate state agencies for more detailed investigation, analysis, and remedial action.

Status of Groundwater Contamination (General). There were no groundwater contamination cases in 2018 reported by GCDs.

Texas A&M AgriLife Research

Regulatory Programs. The Texas A&M AgriLife Research has no regulatory authority and does no regulatory monitoring associated with groundwater. Groundwater samples may be collected and analyzed in connection with research investigations.

Program Description. Texas A&M AgriLife Research is the state's premier research and technology development agency in agriculture, natural resources and the life sciences. Headquartered in College Station, AgriLife Research has a statewide presence, with scientists and research staff on other Texas A&M University System campuses and at the 13 regional Texas A&M AgriLife Research and Extension Centers. The agency conducts basic and applied research to improve the productivity, efficiency and profitability of agriculture, with a parallel focus on conserving natural resources and protecting the environment. AgriLife Research has more than 550 doctoral-level scientists, many of whom are recognized internationally for their work. The Texas Water Resources Institute is an administrative unit of AgriLife Research and coordinates much of the internal water-related research.

Broad goals of the AgriLife Research program include those specifically targeted to protect, preserve and efficiently use groundwater resources. Groundwater programs of AgriLife Research stress the development of management strategies, technologies and educational programs to support sustainable quality water supplies.

AgriLife Research scientists are working to address a variety of groundwater planning, supply, quality and use issues:

- Planning:
 - Aquifer characterization
 - Policy analysis
 - Modeling
 - o Irrigation water conservation
- Supply:
 - Water conservation methods
 - Enhancing aquifer recharge
 - Rainwater harvesting for aquifer recharge
- Water quality:
 - o Waste and wastewater management
 - Proper use of agriculture chemicals (nutrients and pesticides)
 - Pathogens
 - Remediation of contaminated groundwater

- Use:
 - Irrigation systems research and development
 - Economics of water use
 - Efficiency of irrigation and water management
 - Crop selection keyed to water availability
 - Development of drought-resistant crop varieties
 - Conservation in urban and agriculture sectors

Some of the recent AgriLife Research groundwater-related research activities include:

- Developing technologies, procedures and strategies for deficit irrigation applications and effective water management policies to efficiently use and protect the Ogallala Aquifer
- Optimizing limited early season irrigation, overcoming poor germination associated with subsurface drip irrigation and evaluating crop rotations among drought-tolerant crops with the goal of sustaining agriculture through adaptive management to preserve the Ogallala Aquifer under a changing climate
- Investigating locations and techniques appropriate for managed aquifer recharge in Harris County
- Examining plant-based polymers as treatment agents to remove dissolved solids and radioactive materials of the Dockum Aquifer
- Developing a distributed network of field observatories in the Brazos River corridor, for better understanding of the hydrologic flow across various natural and man-made reservoirs in the critical zone at various space and time scales
- Evaluating nitrogen use efficiency of spinach to prevent excessive nitrogen leaching into groundwater
- Investigating the unconfined aquifer as the source of low-pH in surface waters
- Using remote-sensing technologies to save groundwater
- Developing a web-based irrigation scheduling tool to efficiently irrigate cotton with limited water, thus saving groundwater
- Identifying and assessing the condition of transboundary aquifers between the United States and Mexico
- Analyzing the water quality of the San Marcos and Comal Springs aquatic ecosystems
- Determining links between pathogens in surface or near-surface sources, runoff and streams and their impacts on groundwater

- Improving drought tolerance of crops (corn, cotton and others), including plant breeding, conservation tillage systems and water management strategies to conserve groundwater
- Training future groundwater professionals through undergraduate and graduate education and research programs at Texas A&M University and other System institutions; Many of AgriLife Research scientists at Texas A&M University in College Station also hold joint teaching appointments, thus providing the latest research results to students.

AgriLife Research efforts are complimented by the outreach educational programs of the Texas A&M AgriLife Extension Service. For example, AgriLife Extension specialists provide educational and training programs and meetings and provide easy-to-read fact sheets and other publications for specific targeted clientele, such as landowners interested in pumping and desalinating brackish groundwater, proposed guidelines for injection wells and groundwater management among others. Other AgriLife Extension activities include field demonstrations and educational programs for youth and adults.

Specifically, through the Texas Well Owners Network (TWON) AgriLife Extension specialists provide leadership for programs educating private water well owners about potential pollutant sources and what steps can be taken to lessen potential impacts from these sources and plugging abandoned wells to protect groundwater quality and groundwater conservation districts as well as characterizing potable water hazards and resources needs in private well communities impacted by extreme flooding events. Extension specialists also provide technical leadership for development of pesticidespecific management plans adapted to Texas.

Status of Groundwater Monitoring Programs. AgriLife Research has no regulatory monitoring authority. AgriLife Extension operates soil and water testing laboratories in College Station. Through these laboratories in conjunction with subject matter specialists and county-based education agents, AgriLife Extension provides information on groundwater quality to thousands of rural Texans.

The Bureau of Economic Geology of The University of Texas at Austin

Program Description. Established in 1909, the Bureau of Economic Geology of The University of Texas at Austin (UTBEG) is a research entity of the University and functions as the State Geological Survey. The Bureau is also a research unit within UT Austin's Jackson School of Geosciences. The Bureau conducts basic and applied research, including projects related to groundwater resources and quality, water and energy issues, and brackish groundwater assessments in support of other state agency missions. Research activities involve original field research, data collection and analysis, and evaluation of water-quality data from existing databases.

Recent UTBEG groundwater-related research topics include the following:

- Regional groundwater-quality issues related to nitrate and arsenic
- Brackish groundwater resource assessment for the Carrizo/Wilcox and Queen City/Sparta aquifers in southwest Texas
- Water-quality impacts of energy production, focusing on methane sources using isotopes
- Groundwater/surface-water interactions and impacts on endangered species

Status of Groundwater Monitoring Programs. As part of sponsored-research projects, Bureau staff measure groundwater quality and water levels in selected public and private wells across many parts of Texas. Most water-quality data collected in these studies consist of pH, temperature, conductivity, major and minor inorganic ions, total organic carbon, isotopes, and other constituents of interest. Data are used to interpret rates and modes of hydrologic processes and the source and movement of groundwater. Project-specific data are collected in data reports or topical reports. Periodically, digitized data are compiled for inclusion in the Texas Natural Resources Information System (TNRIS).

Status of Groundwater Contamination. The UTBEG is not a regulatory agency and has no groundwater-protection regulatory programs. Consequently, the Bureau does not have regulatory jurisdiction over contamination cases that might be detected in the course of its hydrogeologic investigations. Any detection of contamination is referred to the proper regulatory or sponsoring agency.

Texas Department of Licensing and Regulation

Program Description. Well Drillers/Pump Installers. The need for identification and protection of the state's groundwater resources was recognized by the Legislature through the creation of the Water Well Drillers Board (Board) in 1965. In 1991, the 72nd Legislature expanded the Board's functions to include licensing and regulation of water well pump installers.

Senate Bill 1955 (75th Legislature, 1997) transferred the Water Well Driller Advisory Council and the Well Driller/Pump Installer Program from the Texas Natural Resource Conservation Commission to the Texas Department of Licensing and Regulation (TDLR) effective September 1, 1997.

The Well Driller/Pump Installer/Abandoned Well Referral and Notification Program maintains communications with the Council, industry, various state agencies, and groundwater conservation districts and investigates all alleged violations of Chapters 1901 and 1902 of the Texas Occupations Code and 16 TAC, Chapter 76 (Rules). The Program also investigates consumer complaints filed against well drillers, pump installers, and performs compliance investigations of water, monitor, injection, and dewatering wells to insure compliance with well construction standards.

Investigations include, but are not limited to, surface completions, depth of annular cement, regulated distances from contamination sources and property lines, abandoned and deteriorated water wells, and licensing requirements. In addition, rules requiring isolation of zones containing undesirable or poor-quality water are enforced to prevent commingling with and degradation of fresh water zones.

The TDLR's Well Driller/Pump Installer/Abandoned Well Referral and Notification Program staff also administers the Abandoned Well Notification Program. Chapters 1901 and 1902 of the Texas Occupations Code authorize this function. Investigations are conducted, and landowners are notified that within one-hundred eighty (180) days of notification, the abandoned and/or deteriorated water well must be plugged, completed, or capped in accordance with 16 TAC, Chapter 76 specifications.

Violations of Chapters 1901 and 1902 of the Texas Occupations Code and the Rules are enforced by the TDLR's Enforcement Division through TDLR orders requiring administrative penalties and corrective actions, cease and desist orders or referral to the Office of the Attorney General. Investigations that involve groundwater contamination are referred to the appropriate state agency with jurisdiction for the activity believed to be the cause of the contamination.

Status of Groundwater Monitoring Programs. The Well Driller/Pump Installer/Abandoned Well Referral and Notification Program does not conduct or require groundwater monitoring. At the end of December 2018, there were 1,737 licensed professionals including drillers and pump installers, regulated by the TDLR/ Well Driller/Pump Installer Program. As of December 2018, TDLR has been registering apprentices and we have registered 519 apprentices. During Fiscal Year 2018, 255 investigations were conducted by Well Driller/Pump Installer Program, Field Office, or Enforcement Division staff with all documented violations either remediated or in the enforcement process. Investigations refer to the information gathering activities conducted in response to complaints received by the TDLR. Compliance investigations refer to on-site inspections of wells that are randomly chosen from the State of Texas Well Reports that are submitted to the TDLR.

Thirty-three (33) abandoned wells were reported in 2018, nine (9) have been plugged or brought into compliance, two (2) wells were determined not to be abandoned wells, one (1) complaint was referred to local Groundwater Conservation District for investigation and possible administrative action, and 21 are in various stages of notification, review or investigation. Program, Field Office, and/or Enforcement Division staff collected zero (0) water well (groundwater) samples in response to complaints received in 2018.

V. GROUNDWATER CONTAMINATION CASE DESCRIPTION TABLES

Table 1. TCEQ Groundwater Contamination Case Descriptions

EXPLANATION OF FIELDS / COLUMN HEADINGS

	EXPLANATION OF HELDS / COLUMN HEADINGS
COUNTY:	EACH COUNTY IS LISTED FOR THE FIRST OCCURRENCE IN THE COUNTY AND AT THE TOP OF A NEW PAGE IF APPLICABLE.
DIVISION:	FOR EACH COUNTY, A DIVISION IS LISTED ONLY FOR THE FIRST OCCURRENCE OR AT THE TOP OF A NEW PAGE.
	 ENF - ENFORCEMENT DIVISION RMD - RADIOACTIVE MATERIALS DIVISION REM/CA - REMEDIATION DIVISION, CORRECTIVE ACTION SECTION REM/DCRP - REMEDIATION DIVISION, DRY CLEANER REMEDIATION PROGRAM REM/PASI - REMEDIATION DIVISION, PERLIMINARY ASSESSMENT / SITE ASSESSMENT PROGRAM REM/PST - REMEDIATION DIVISION, PETROLEUM STORAGE TANK PROGRAM REM/SF - REMEDIATION DIVISION, SUPERFUND PROGRAM REM/SF - REMEDIATION DIVISION, SUPERFUND PROGRAM REM/VC - REMEDIATION DIVISION, VOLUNTARY CLEANUP PROGRAM REM/VC - REMEDIATION DIVISION, VOLUNTARY CLEANUP/INNOCENT OWNER PROGRAM REM/VCI - REMEDIATION DIVISION, VOLUNTARY CLEANUP/INNOCENT OWNER PROGRAM WAD/GPAT - WATER AVAILABILITY DIVISION / GROUNDWATER PANNINING AND ASSESSMENT TEAM WPD/HW - WASTE PERMITS DIVISION, INDUSTRIAL AND HAZARDOUS WASTE SECTION WPD/MSW - WASTE PERMITS DIVISION, WATER QUALITY ASSESSMENT SECTION WQD/WQAS - WATER QUALITY DIVISION, PUBLIC DRINKING WATER SECTION WSD/PDW - WATER SUPPLY DIVISION, PUBLIC DRINKING WATER SECTION
NEW CASES:	AN ASTERISK (*) INDICATES THAT THE RECORD WAS REPORTED AS NEW FOR THE CURRENT YEAR.
FILE NAME:	FILE NAME IS PROVIDED BY THE PROGRAM AREA, AND TYPICALLY MEANS THE RESPONSIBLE PARTY OR GEOGRAPHIC LOCATION.
FILE NUMBER:	FILE NUMBER IS ASSIGNED BY EACH PROGRAM ACCORDING TO ITS NUMBERING SYSTEM AND IS USED TO LOCATE THE FILE IN THE TCEQ RECORDS.
LOCATION:	ADDRESS OR A GEOGRAPHIC LOCATION DESCRIPTION
LATITUDE / LONGITUDE:	GEOGRAPHIC COORDINATES DESCRIBING THE LOCATION OF THE SITE
CONTAMINATION DESCRIPTION:	CONSISTS OF A LISTING OF CONTAMINANTS OR GENERAL GROUP OF CONTAMINANTS (SUCH AS "GASOLINE" OR "CREOSOTE CONSTITUENTS"). ABBREVIATIONS IN THIS COLUMN REFER TO VARIOUS CONTAMINANTS, INCLUDING: AS = ARSENIC; BA = BARIUM; BTEX = BENZENE, TOLUENE, ETHYLBENZENE, XYLENES; CARBON TET = CARBON TETRACHLORIDE; CB = CHLOROBENZENE; CO = COBALT; CR = CHROMIUM; CU = COPPER; DBCM = DIBROMOCHLOROMETHANE; DCA = DICHLOROETHANE (1,1-/1,2-DCA = 1,1-/1,2-DICHLOROETHANE); DCB = DICHLOROBENZENE (1,2-/1,4- DCB = 1,2-/1,4-DICHLOROBENZZENE); DCE = DICHLOROETHYLENE /-ETHENE (1,1-/CIS-1,2-/TRANS-1,2-DCE = 1,1-/CIS-1,2-/TRANS-1,2-DICHLOROETHYLENE/-ETHENE); HEX CR = HEXAVALENT CHROMIUM; HG = MERCURY; MECL = METHYLENE (LIORIDE; MEK = METHYL ETHYL KETONE; MTBE = METHYL TERTIARY-BUTYL ETHER; NI = NICKEL; NO3 = NITRATE; ORG = ORGANIC CHEMICALS; PAH = POLYCYCLIC AROMATIC (POLYAROMATIC) HYDROCARBONS; PB = LEAD; PCB = PLOYCHLORINATED BIPHENYLS; PCE = TETRACHLORETHYLENE/-ETHENE; PCP = POLYCHLORINATED PHENYLS; RA = RADIUM (RA-226/228 = RADIUM 226/228; SE = SELENIUM; SO4 = SULFATE; TCA = TRICHLOROETHANE (1,1,1-TCA = 1,1,1-TRICHLOROETHANE); TCE = TRICHLOROETHYLENE/-ETHENE; TCFM = TRICHLOROFLUROMETHANE; TDS = TOTAL DISSOLVED SOLIDS; TOC = TOTAL ORGANIC CARBON/COMPOUNDS; TPH = TOTAL PETROLEUM HYDROCARBONS; VC = VINYL CHLORIDE; VOC/VOCS = VOLATILE ORGANIC COMPOUND(S); ZN = ZINC.
DATE:	DATE OF EARLIEST KNOWN CONTAMINATION CONFIRMATION.
ENF/ACT STATUS:	THE FIRST ENTRY ONE- TO TWO-DIGIT CODE INDICATES THE LEVEL OF AGENCY RESPONSE ("ENFORCEMENT STATUS"). THE SECOND CODE FOLLOWING THE SLASH ("/") IS THE SITE ACTIVITY STATUS. SOME CASES DO NOT HAVE COMPLETE CODES DUE TO INSUFFICIENT DATA. IF THE SITE STATUS IS BORDERLINE BETWEEN LEVELS IT MAY BE ENTERED AS MULTIPLE CODES. SEE THE <u>"ENFORCEMENT STATUS CODES</u> " SECTION OF THIS REPORT FOR A DESCRIPTION OF THE CODES.
DATA QUALITY:	DATA QUALITY REFERS TO THE METHOD OF SAMPLING UTILIZED TO CONFIRM CONTAMINATION: E - EPA APPROVED ANALYTICAL PROCEDURES Q - QUALITY CONTROL PROGRAM ESTABLISHED FOE SAMPLING PROCEDURES V- VERIFICATION OF CONTAMINATION THROUGH PROCEDURES LISTED BELOW: 1. SPLITTING SAMPLES WITH REGULATED ENTITY OR OTHER AGENCY FOR COMPARISON OF ANALYSIS RESULTS 2. RESAMPLING FOR VERIFICATION ANALYSIS RESULTS 3. SUPERVISORY OR COMMITTEE REVIEW OF SAMPLING PROCEDURES AND ANALYSIS RESULTS
§5.236:	A "Y" MEANS THAT TCEQ NOTIFIED LOCAL OFFICIALS PURSUANT TO TEXAS WATER CODE, SECTION 5.236, WHICH REQUIRES TCEQ TO NOTIFY COUNTY JUDGES AND LOCAL PUBLIC HEALTH OFFICIALS BECAUSE CONTAMINATION MAY POTENTIALLY AFFECT A PUBLIC DRINKING WATER SUPPLY OR HAS RESULTED IN POINT-OF-USE IMPACTS. SITES MARKED "Y" MEANS TCEQ PROVIDED NOTIFICATION FOR THOSE CASES REPORTED DURING THE MOST RECENT CALENDAR YEAR THAT WERE NOT INCLUDED IN THE PREVIOUS YEAR'S REPORT. INCLUSION IN THIS REPORT SERVES AS A BACK-UP TO STANDARD NOTIFICATION PROCEDURES

COUNTY	NEW DIVISION CASE	FILE NAME	FILE NUMBER	TEXAS COMMISSION ON ENVIRONMENTA		LONGITUDE	CONTAMINATION DESCRIPTION	DATE	ENF/ACT STATUS	DATA QUALITY §5.236
ANDERSON	REM/CA	DOWELL SCHLUMBERGER	33570	2201 W REAGAN ST, PALESTINE	31 74314966	-95.65204641	TPH, VOCS	11/15/1988	3B/5	E; Q; V2
ANDERSON	REM/CA	EXPLORER PIPELINE PALESTINE SUBSTATION PALESTINE	T1845	NEAR CR 462 & FM 2330, PALESTINE	31.921899	-95.817676	PETROLEUM (BTEX), VOCS	11/21/2002	0A/5	E; Q; V3
ANDERSON	REM/CA	SEEDAMERICA - FORMER MURRAY PALESTINE	33063	2002 TILE FACTORY RD STE A, PALESTINE	31.730022	-95.673794	CHLORINATED SOLVENTS	9/23/1988	3B/0	E; Q; V3
ANDERSON	REM/CA	UNION PACIFIC RAILROAD PALESTINE	68611	END OF BOWERS ST, PALESTINE	31.7666	-95.6372	SVOCS, METALS, VOCS, TPH	9/3/2009	0A/0	E; Q
ANDERSON	REM/DCRP	FMR ROBINSON'S CLEANERS	DC0127	2024B CROCKETT RD	31.73891164	-95.60756	CHLORINATED SOLVENTS	7/23/2007	5B/0	
ANDERSON	REM/PST	COLONY GENERAL STORE	114341	1814 FM 645, TENNESSEE COLONY	31.834938	-95.840613	GASOLINE	1/6/1999	5B/6	E,Q
ANDERSON	REM/PST	PIT STOP 1	119416	4222 W OAK ST, PALESTINE	31.730759	-95.675687	GASOLINE	6/20/2014	2/2A	E,Q
ANDERSON	REM/PST *	REDS 211	120417	1901 CROCKETT RD, PALESTINE		-95.6141719	UNKNOWN	12/22/2018	1B/1A	E,Q
ANDERSON	REM/SF	TUCKER OIL REFINERY - CLINTON MANGES REFINERY	SUP064	E SIDE OF US HIGHWAY 79; 9 MI W OF PALESTINE, TUCKER		-95.74426582		12/1/2002	5B/2A	E, Q
ANDERSON	REM/VC	PALESTINE SHOPPING CENTER	2127	315 E SPRING ST, PALESTINE	31.76318	-95.63004	METALS, TPH, VOCS	12/19/2007	0B/4	E
ANDREWS ANDREWS	REM/CA REM/CA	BJ SERVICES USA DOWELL SCHLUMBERGER ANDREWS	T1696 33585	1301 S MAIN ST, ANDREWS HWY 385, 1.5 MI S OF ANDREWS, ANDREWS	32.299807 32.265	-102.539306 -102.5361	METALS, VOCS METALS, PETROLEUM (BTEX)	3/8/2000 4/25/1989	0A/5 3B/5	E
ANDREWS	REM/PST	KINNEY INC	111431	106 SW 9TH ST, ANDREWS	32,31619	-102.55732	DIESEL	8/6/1996	5B/2A	E.Q
ANDREWS	REM/PST	KW EXPRESS	100826	101 E BROADWAY ST, ANDREWS	32.3185	-102.54631	GASOLINE	11/5/1991	5B/2A	E,Q
ANDREWS	REM/PST	MCKINNEY OIL CO	112538	703 W BROADWAY ST, ANDREWS	32.31703	-102.55376	GASOLINE	7/30/1997	5B/2A	E,Q
ANGELINA	REM/CA	CENTURY FOREST INDUSTRIES	32770	HWY 103, LUFKIN	31.2721	-94.5657	VOCS, PETROLEUM (BTEX)	12/15/1985	3B/0	E; Q; V3
ANGELINA	REM/CA	CHEVRON PIPELINE FORMER MESQUITE PIPELINE MP 69.3	T2059	2.3 MILES SOUTH OF FM 1818 AND FM 58, DIBOLL	31.12774439	-94.66274716	TPH, METALS, PETROLEUM (BTEX), VOCS	2/20/2007	0A/4	E
ANGELINA	REM/CA	CHEVRON PIPELINE FORMER MESQUITE PIPELINE MP 83.4 LUFKIN	T2032	MI POST 83.4 BETWEEN CEDAR CREEK & HURRICANE CREEK ON SW SIDE OF LUFKIN, LUFKIN	31.28318281	-94.75918883	VOCS, METALS, PETROLEUM (BTEX)	2/21/2006	0A/5	E
ANGELINA	REM/CA	CHEVRON PIPELINE MESQUITE PIPELINE SITE LUFKIN	T1899	S CHESTNUT ST FM 58 AND FM 2108, LUFKIN	31.262058	-94.710807	PETROLEUM (BTEX), TPH	11/1/2004	0A/5	E
ANGELINA	REM/CA	FORMER MESQUITE PIPELINE	T3189	MP80.1 IS A LOCATION ALONG A FORMER PIPELINE AND NO PHYSICAL ADDRESS EXISTS, LUFKIN	31.280764	-94.717898	TPH, PETROLEUM (BTEX)	6/16/2015	0A/2A	E; Q; V2
ANGELINA	REM/CA	FORMER MESQUITE PIPELINE MP 86.82	T2413	MP 86.82 NEAR LUFKIN, LUFKIN	31.324754	-94.716817	TPH, PETROLEUM (BTEX)	12/2/2010	0B/2A	E; Q
ANGELINA	REM/CA	FORMER MESQUITE PIPELINE MP 91	T2414	MP 91 OUTSIDE LUFKIN, LUFKIN	31.21073	-94.693124	VOCS	12/10/2009	0A/6C	E;Q
ANGELINA	REM/CA	GASLIGHT MEDICAL PARK - FORMER MESQUITE PIPELINE MP 84.5	T2429	FORMER MESQUITE PIPELINE MP 84.5 - 400 FT SE INTX W FRANK AVE HWY 94 GASLT BLVD, LUFKIN	31.333463	-94.751908	PETROLEUM (BTEX), VOCS	2/10/2010	0A/4	E;Q
ANGELINA	REM/CA	GEAR REPAIR FACILITY	35009	711 INDUSTRIAL BLVD, LUFKIN	31.33851327	-94.75844731	VOCS	10/17/2017	0A/2A	E;Q
ANGELINA	REM/CA	INTERNATIONAL PAPER BUILDING 800 AREA	T3092	US 59 N TEMPLE DR AND LUMBERJACK DR, DIBOLL	31.192806	-94.779517	SVOCS, TPH	10/9/2012	0A/3	E; Q
ANGELINA	REM/CA	LUFKIN INDUSTIRES	30512	300 WINSTON ST, LUFKIN	31.33182625	-94.73415839	OTHER	8/7/2017	0A/1A	E; Q
ANGELINA	REM/CA	PELTIER CHEVROLET	70166	1710 S 1ST ST, LUFKIN		-94.7289866	VOC	1/31/2002	0A/6A	E
ANGELINA	REM/CA	TIN FORMER TEMPLE INLAND FOREST PRODUCTS DIBOLL		600 A ST, DIBOLL	31.186111	-94.788333	SVOCS, VOCS, PAHS	5/22/1986	3A/5	E; Q; V2
ANGELINA	REM/CA	WEST TEXAS LPG LUFKIN STATION	T2000	& FM 843, LUFKIN		-94.5657	OTHER	8/1/2006	0A/3	E
ANGELINA	REM/CA	WEST TEXAS LPG PIPELINE ANGELINA COUNTY MP 70	T2049	1.8 MI S OF FM 1818 & FM 58, DIBOLL		-94.6682772		11/9/2007	0A/4	E
ANGELINA ANGELINA	REM/PST REM/PST *	FIFTH WHEEL OF TEXAS G H TEXACO	107893 117987	4000 N MEDFORD DR, LUFKIN 625 BYNUM ST, LUFKIN	31.3676133 31.329597	-94.705405 -94.739928	DIESEL, GASOLINE UNKNOWN	2/7/1994 2/11/2009	2/2A 5B/2A	E,Q E,Q
ANGELINA	REM/PST *	G H TEXACO GRIMES MOBIL	120546	103 N TIMBERLAND DR, LUFKIN		-94.739928 -94.71779172	UNKNOWN	6/26/2018	5B/2A 2/6	E,Q E,Q
ANGELINA	REM/PST **	JASPER OIL	120546	5589 US HIGHWAY 59 N, LUFKIN	31.33703727	-94.71779172	GASOLINE	3/16/1994	2/6 5B/2A	E,Q E,Q
ANGELINA	REM/PST	LOVES COUNTRY STORE 290	120140	1003 S MEDFORD DR, LUFKIN	31.3284537	-94.6897986	DIESEL	11/30/2016	2/6	E,Q
ANGELINA	REM/PST *	PALS VIDEO PLUS	120324	1523 W FRANK AVE, LUFKIN		-94.7499479	GASOLINE	9/6/2017	2/0 2/2A	E,Q
ANGELINA	REM/VC	AHSC	2645	1312 WILSON AVE, LUFKIN	31.35417	-94.74583	TPH, SVOCS, VOCS	1/29/2014	0B/6C	E
ANGELINA	REM/VC	CYBERSHIELD OF TEXAS	1227	308 ELLEN TROUT DR, LUFKIN		-94.71439987	METALS	10/31/2000	0B/4	E
ANGELINA	REM/VC	HIGGINS WOOD PRESERVING SITE	1397	400 N TIMBERLAND DR, LUFKIN		-94.71530912		1/28/2002	0B/5	E
ANGELINA	REM/VC	LUFKIN PAPER MILL	2295	3201 ATKINSON DR, LUFKIN	31.35568822	-94.67704481	METALS, VOCS	5/5/2008	1A/1A	E
ANGELINA	REM/VC	OLD LUFKIN CREOSOTE SITE	1474	1411 E LUFKIN AVE, LUFKIN		-94.7146891	VOCS, SVOCS	6/11/2002	0B/6A	E
ANGELINA	WPD/MSW	ANGELINA COUNTY LANDFILL (PRE- SUBTITLE D AND SUBTITLE D)	MSW02105A	7521 FM 58, LUFKIN	31.25	-94.7	 MW-10, 11, 13B, 14, 15A: METALS (HG, NI, BE, CO, CU); VOCS (CHLOROBENZENE; CHLOROFORM; 1,4- DICHLOROBENZENE; 1,1-DCA; 1,1-DCE; CIS-1,2-DCE; PCE; 		2B/4,5	Ē,Q,V2

TCEQ - 3

TCE)

				TEXAS COMMISSION ON ENVIRONMENT	AL QUALITY					
COUNTY	NEW DIVISION CASE		FILE NUMBER	LOCATION	LATITUDE	LONGITUDE	CONTAMINATION DESCRIPTION	DATE	ENF/ACT STATUS	DATA QUALITY §5.236
ARANSAS	REM/PST	C B ONE STOP	113832	910 W WHEELER AVE, ARANSAS PASS	27.91115	-97.15294	GASOLINE	9/17/1998	2/2A	E,Q
ARANSAS	REM/PST	JBS SHRIMP	116506	420 BIGELOW ST, ARANSAS PASS		-97.13449841	UNKNOWN	2/22/2005	2/2A	E,Q
ARANSAS	REM/PST	SPEEDY STOP 11	111775	5866 HIGHWAY 35 N, ROCKPORT	28.13942	-97.0063	GASOLINE	10/11/1996	5B/2A	E,Q
ARANSAS	REM/VC	COASTLINE RESOURCES	2194	441 ALLEN BLVD, ARANSAS PASS	27.90206197	-97.13404992	SVOCS, TPH	5, 7/8/2008	0B/3	E
ARANSAS	REM/VC	FORMER ARANSAS PASS CARBON BLACK PLANT	2885	2520 HIGHWAY 35 N, ARANSAS PASS	27.94270284	-97.11860607	METALS, SVOCS	1/29/2018	0A/5	E
ATASCOSA	REM/CA	UNION PACIFIC RR FORMER RED BARN AGRICHEM FACILITY	T2204	1000 BLK MCGUFFIN DR, PLEASONTON	28.967888	-98.48052	SVOCS, METALS	2/8/2003	1B/5	E
ATASCOSA	REM/PST	FORMER CIRCLE K 9402	109686	501 2ND ST, PLEASANTON	28.95487	-98.48391	GASOLINE	6/1/1995	2/6	E,Q
ATASCOSA	REM/PST	PLEASANTON TIRE CHANDLER TEXACO	112765	801 2ND ST, PLEASANTON	28.96606	-98.47932	GASOLINE	11/5/1997	2/2A	E,Q
ATASCOSA	REM/PST	UNION PACIFIC RR FORMER RED BARD AGRICHEM SITE	120317	1000 BLK MCGUFFIN DR, PLEASANTON	28.9756663	-98.48164532	OTHER	4/6/2017	2/2A	E,Q
AUSTIN AUSTIN	REM/PST REM/PST *	7 ELEVEN STORE 36543 FLAM 3	119230 120512	305 MEYER ST, SEALY	29.78066	-96.15781 -96.06629284	GASOLINE UNKNOWN	3/22/2013 11/8/2017	2/2A 2/2A	E,Q E,Q
AUSTIN	REM/PST ^	SHELL RETAIL FUEL FACILITY	120512	6607 COMMERCE ST, WALLIS 1809 MEYER ST, SEALY	29.63156971 29.76586	-96.06629284 -96.15405	DIESEL, GASOLINE	2/12/1993	2/2A 5B/2A	E,Q E,Q
BAILEY	WQD/WQAS	MINSA SOUTHWEST	WQ0003032000	ADJACENT TO US HWY 84, 1.5 MI SOUTHWEST OF THE CITY OF MULESHOE	34.21111	-102.69195	NITRATE	6/5/2002	3A/4,5	E
BASTROP	REM/CA *	ELGIN COTTON OIL MILL	T3484	301 E 1ST ST, ELGIN		-97.36850551	METALS	11/6/2018	1A/1A	E
BASTROP	REM/PST *	7 ELEVEN STORE 19713	120416	301 SHORT ST, SMITHVILLE		-97.15480365	UNKNOWN	9/25/2017	1B/1A	E,Q
BASTROP	REM/VC REM/PST	ELGIN BUTLER BRICK PLANT 1	2205	365 FM 696, ELGIN		-97.28792727 -99.263247	PAHS	7/18/2008	0B/5 5B/6	E
BAYLOR BAYLOR	REM/PST REM/PST	ROCK IN 66 SERVICE STATION SEYMOUR BUTANE CO	95018 112658	211 W CALIFORNIA ST, SEYMOUR 301 E MCLAIN ST, SEYMOUR	33.594093 33.58786	-99.25883	GASOLINE GASOLINE, DIESEL	2/22/1990 9/26/1997	5B/2A	E,Q E,Q
BEE	REM/CA *	CHASE FIELD NAVAL AIR STATION BEEVILLE	68009	SW 202 5 MI E CHASE FIELD, BEEVILLE		-97.66565612	PFAS	11/1/2018	2C/1A	E;Q
BEE	REM/CA	EL PASO CORP FORMER COASTAL STATES CRUDE GATHERING BEEVILLE	T1904	HWY 202, 3 MI E ON INTX WITH LOOP 181 NW OF PRISON AND CHASE FIELD	28.380604	-97.67077	VOC, PETROLEUM (BTEX)	4/24/2003	0A/5	E;Q
BEE	REM/CA	VALERO ENERGY COPR FORMER COASTAL STAES CRUDE GATHERING	F0047	5 M E OF INTERSECTION OF CR 743 & HWY 181	28.67111	-97.813882	PETROLEUM (BTEX)	9/20/1995	2B/5	E
BEE	REM/PST	BUCKS QUICK STOP	119829	208 N 8TH ST, SKIDMORE	28.2553201	-97.68564945	GASOLINE	11/9/2015	2/2A	E,Q
BEE	REM/PST	EASTSIDE TEXACO	116639	501 E HOUSTON ST, BEEVILLE	28.403186	-97.743521	UNKNOWN	8/1/2005	1B/1A	E,Q
BEE	REM/PST	MIGHTY O CONVIENIENCE STORE	111478	HWY 181, SKIDMORE	28.2325	-97.6939	UNKNOWN	8/13/1996	5B/2A	E,Q
BEE	REM/PST	NELCO SINAS EXXON	114074	714 N WASHINGTON ST, BEEVILLE	28.40715	-97.75217	GASOLINE	12/2/1998	5B/2A	E,Q
BEE BEE	REM/PST *	NU WAY OIL FFP 305 STRIPES 9624	113587 120478	108 N 8TH ST, SKIDMORE	28.254302	-97.685512	UNKNOWN UNKNOWN	10/26/1998	5B/2A 2/2A	E,Q
BELL	REM/PST * REM/CA	CENTRAL TEXAS VETERANS HEALTH CARE SYSTEM TEMPLE MEDICAL	T2993	600 E HOUSTON ST, BEEVILLE 1901 S 1ST ST, TEMPLE	28.40345393 31.080604	-97.74226538 -97.346316	PETROLEUM (BTEX)	2/9/2018 9/18/2010	1B/6C	E,Q E
BELL	REM/CA	CEN DEPARTMENT OF VETERANS AFFAIRS	T2924	1901 VETERANS MEMORIAL DR, TEMPLE	31.0797	-97.34859	PETROLEUM (BTEX)	9/18/2010	2A/5	E
DELL		CARDIAC CATHETERIZATION	12724		51.0777	//.0400/		//10/2010	2100	L
BELL	REM/CA	ROBERT GRAY ARMY AIRFIELD FUELING STATION	T2308	BLDG 4219 77TH & WAREHOUSE AVE, FORT HOOD	31.063882	-97.837155	ТРН	8/22/2017	1B/2B	E
BELL	REM/PST *	7 ELEVEN STORE 27496	120408	620 S FORT HOOD ST STE A, KILLEEN	31.11606126	-97.74444053	UNKNOWN	11/9/2017	1B/1A	E,Q
BELL	REM/PST	TEXANS TEXACO	119607	919 N GENERAL BRUCE DR, TEMPLE	31.11131346	-97.35552034	GASOLINE	2/9/2015	1B/6	E,Q
BELL	REM/SF	ROCKWOOL INDUSTRIES INC	SUP033	TAYLOR VALLEY RD, FM 93, BELTON		-97.44042998	ANTIMONY, ARSENIC, LEAD	1/24/2003	5B/5	E,Q
BELL	REM/VC	COSPER TRACT	1874	HIGHWAY 93 AT TAYLORS VALLEY RD FORMER SAND AND GRAVEL PIT NO ADDRESS, BELTON		-97.4459584	METALS, TPH, VOCS, SVOCS	9/30/2005	0B/5	E
BEXAR	REM/CA	AIR FORCE BASE CLOSURE AGENCY	31750	2261 HUGHES AVE, JBSA LACKLAND		-98.58161318	PFAS	7/18/1988	3B/5	E; Q; V3
BEXAR	REM/CA	ALAMO PARK QUARRY GOLF COURSE	39300	8270 JONES MALTZBERGER RD, SAN ANTONIO	29.498021	-98.478631	METALS, OTHER	10/21/1993	0B/5	E
BEXAR	REM/CA	BAKKE DEVELOPMENT	T3239	1003 RITTIMAN RD, SAN ANTONIO	29.4854497	-98.4279108	CHLORINATED SOLVENTS, TPH, PETROLEUM (BTEX)	9/15/2015	0B/0	E; Q; V3
BEXAR	REM/CA	BROOKS CITY BASE	69047	3035 WELCH RD STE B 1135, BROOKS CITY BASE	29.337622	-98.442045	CHLORINATED SOLVENTS, VOCS	12/2/1992	2B/5	E; Q; V3
BEXAR	REM/CA	CALAVERAS PLANT SITE	31445	12940 S US HIGHWAY 181, SAN ANTONIO	29.2899889	-98.3539131	TPH	7/17/2006	0A/5	E
BEXAR	REM/CA	CAMP BULLIS SAN ANTONIO	69062	5050 WILKERSON RD BLDG 5000, SAN ANTONIO	29.4463487	-98.4414957	OTHER, METALS, CHLORINATED SOLVENTS, VOCS	9/7/1999	3A/5	E;Q
BEXAR	REM/CA	CAMP STANLEY USA CAMP STANLEY STORAGE ACTIVITY	69026	25800 RALPH FAIR RD, BOERNE	29.6841282	-98.6314373	CHLORINATED SOLVENTS, VOCS, METALS	8/1/1991	4B/5	E; Q; V2

COUNTY	NE\ DIVISION CAS		FILE NUMBER		LATITUDE		CONTAMINATION DESCRIPTION	DATE	ENF/ACT STATUS	DATA QUALITY §5.236
BEXAR		CELOTEX							3B/4	E
	REM/CA		31143	2943 W SOUTHCROSS BLVD, SAN ANTONIO	29.36931	-98.559566	OTHER, TPH, SVOCS, PETROLEUM (BTEX)			
BEXAR	REM/CA	CITGO SAN ANTONIO TERMINAL	33438	4851 EMIL ST, SAN ANTONIO		-98.3975358	PETROLEUM (BTEX)	10/1/2008	0A/4	E;Q
BEXAR	REM/CA	DITTMAR LUMBER SAN ANTONIO	32653	500 SEGUIN ST, SAN ANTONIO	29.4373	-98.4563	METALS	6/10/2014	0A/2A	E;Q
BEXAR	REM/CA	EG AND G AUTOMOTIVE RESEARCH KLM FACILITY	69022	5404 BANDERA RD, SAN ANTONIO	29.4793421	-98.5923649	TPH, PETROLEUM (BTEX)	5/28/2010	0A/6B	E;Q
BEXAR	REM/CA	FORMER STANDARD INDUSTRIES SAN ANTONIO	31653	8189 NELSON RD, SAN ANTONIO	29.33167	-98.65944	VOCS, CHLORINATED SOLVENTS	12/31/2009	0A/0	E;Q
BEXAR	REM/CA	FORT SAM HOUSTON	69005	2205 15TH ST STE 36, FORT SAM HOUSTON	29.447162	-98.441071	METALS	2/2/1999	5A/6C	E
BEXAR	REM/CA	INDUSTRIAL CHROME PLATE	32312	2805 S FLORES ST, SAN ANTONIO	29.396388	-98.505	METALS	2/1/2009	0A/0	E;Q
BEXAR	REM/CA	JONES AVENUE CNTR - EMER GENERATORS	37558	326 W JONES AVE, SAN ANTONIO	29.438856	-98.483497	METALS	2/1/2016	0A/5	E; Q; V1
BEXAR	REM/CA	LACKLAND AIR FORCE BASE TRAINING AREA SAN ANTONIO	75569	1701 KENLY AVE, LACKLAND AFB	29.38645	-98.61734	PETROLEUM (BTEX), CHLORINATED SOLVENTS, METALS, VOCS	0 6/1/1988	3A/5	E; Q; V3
BEXAR	REM/CA	LAKEVIEW CLEANERS - FORMER LERMA NITE CLUB	T3400	1612 N ZARZAMORA ST, SAN ANTONIO	29.44423789	-98.52475026	CHLORINATED SOLVENTS	1/9/2017	2A/2A	E; Q
BEXAR	REM/CA	MOTIVA SAN ANTONIO TERMINAL	35848	510 PETROLEUM, SAN ANTONIO	29 46150768	-98.4079262	ТРН	10/30/1989	2A/6D	E:Q
BEXAR	REM/CA	NRP CONTRACTORS COSTA VALENCIA	T2104	ON 4000FT E OF HWY 90 AND OLD HWY INTX, SAN ANTONIO		-98.61351017	VOCS, TPH, METALS	6/28/2006	2A/1A	E
BEXAR	REM/CA	RANDOLPH AIR FORCE BASE SAN ANTONIO	69011	FM 1518, RANDOLPH AFB	29.532266	-98.280205	CHLORINATED SOLVENTS, PETROLEUM (BTEX)	5/13/1988	2C/5	E; Q; V1
BEXAR	REM/CA	RED FOX CLEANERS	66867	7504 W MILITARY DR, SAN ANTONIO	29.418327	-98.629312	CHLORINATED SOLVENTS	10/1/2015	1B/1A	E
BEXAR	REM/CA	SALADO STREET CENTER	37555	511 S SALADO ST, SAN ANTONIO	29.4213	-98.5072	TPH	11/21/1989	0A/6B	E;Q
BEXAR	REM/CA	SAN ANTONIO REFINERY	34356	7811 S PRESA ST, SAN ANTONIO	29.3475	-98.46	TPH, PETROLEUM (BTEX)	7/1/1980	3B/5	E; Q; V2
BEXAR	REM/CA	SOUTHWEST RESEARCH INSTITUTE SAN ANTONIO	69046	6220 CULEBRA RD, SAN ANTONIO	29.45151	-98.6089	VOCS	6/9/2009	0A/6D	E;Q
BEXAR	REM/CA	TOBIN HILL	T3024	1405 AND 1509 N MAIN ST, SAN ANTONIO	29.443307	-98.494876	CHLORINATED SOLVENTS, VOCS	8/17/2012	1B/1B	E
BEXAR	REM/CA	UNION PACIFIC RR FORMER DIESEL SHOP-EAST YARD-SAN ANTONIO	39851	1201 SHERMAN, SAN ANTONIO	29.43432619	-98.46512998	PETROLEUM (BTEX), TPH	10/12/1989	0A/5	E; Q
BEXAR	REM/DCRP	WATERFORD SQUARE FORMER TODAYS CLEANERS	DC0172	4202 THOUSAND OAKS DR, SAN ANTONIO	29.55288505	-98.41143598	CHLORINATED SOLVENTS	12/7/2007	5B/0	
BEXAR	REM/PST	7 ELEVEN STORE 36527	120082	26950 US HIGHWAY 281 N, SAN ANTONIO	29.69775396	-98.45104383	GASOLINE	8/3/2015	2/2A	E,Q
BEXAR	REM/PST	CORNER STORE 2464	120229	1703 N NEW BRAUNFELS AVE, SAN ANTONIO	29.43929583	-98.46123485	GASOLINE	2/10/2017	2/2A	E,Q
BEXAR	REM/PST	FARMERS TRUCK CENTER	93878	13183 IH 10 E, SCHERTZ	29.489044	-98.223251	DIESEL	10/24/1989	2/2A	E,Q
BEXAR	REM/PST *	GAS STATION CALLAGHAN RD	120494	6647 CALLAGHAN RD, SAN ANTONIO	29.4936459	-98.57046212	UNKNOWN	3/28/2018	2/6	E,Q
BEXAR	REM/PST *		120330	10151 CULEBRA RD, SAN ANTONIO		-98.6902742	GASOLINE	8/22/2017	2/2A	E,Q
BEXAR	REM/PST	KELLY AFB	100151	BLDG 348, SAN ANTONIO	29.37283306		CHEMICAL	9/9/1991	2D/2A	E,Q
BEXAR	REM/PST	LUCKY SEVEN FOOD MART	113961	5925 S FLORES ST, SAN ANTONIO	29.36599	-98.49513	GASOLINE	12/15/1998	2/2A	E,Q
BEXAR	REM/PST	MISSION MITSUBISHI	120284	9800 SAN PEDRO AVE, SAN ANTONIO		-98.49621193	OTHER	5/19/2017	2/6	E,Q
BEXAR	REM/PST	SAN ANTONIO BULK PLANT	120204	5747 DIETRICH RD, SAN ANTONIO	29.4416837		GASOLINE, DIESEL, KEROSENE	2/23/2017	2/6	E,Q
BEXAR	REM/PST *	SHELL STATION FORMER PHILLIPS	120540	838 BANDERA RD, SAN ANTONIO	29.4564298	-98.5532608	UNKNOWN	6/27/2018	2/6	E,Q
BEXAR	REM/PST	TERRELL HEIGHTS CENTER	120367	1455 AUSTIN HWY, SAN ANTONIO		-98.43568824	GASOLINE	10/13/2017	2/6	E,Q
BEXAR	REM/PST	YTUARTE GULF	107227	19875 SOMERSET RD, SOMERSET		-98.6585742	GASOLINE	8/13/1993	2/2A	E,Q
BEXAR	REM/SF	BANDERA ROAD GROUND WATER PLUME	SUP155	CENTER OF THE PLUME IS LOCATED BETWEEN POSS RD & GRISSOM RD, APPROX 590 FEET SW OF BANDERA RD, LEON VALLEY		-98.62095531	PCE, TCE, VINYL CHLORIDE, DCA	6/15/2004	5A/3	E,Q,V3
BEXAR	REM/SF	ELDORADO CHEMICAL CO, INC	SUP176	14350 LOOKOUT ROAD, LIVE OAK	29.56883433	-98.3500404	VOCs	5/16/2011	5A/2A	E, Q, V3
BEXAR	REM/SF	FIRST QUALITY CYLINDERS	SUP046	931 W LAUREL, SAN ANTONIO, TX, SAN ANTONIO		-98.50504728	CHROMIUM, HEXAVALENT CHROMIUM, VOCs	9/8/1989	5B/5	E,Q,V3
BEXAR	REM/SF	HARRIS SAND PITS	SUP118	23340 HIGHWAY 16 S, VON ORMY	29,18094415	-98.57648923	ARSENIC, CADMIUM, CHROMIUM	8/1/1994	3B/5	E, Q
BEXAR	REM/SF	PIONEER OIL & REFINING COMPANY	SUP019	20280 S PAYNE RD, SOMERSET		-98.6480273	BENZENE, ARSENIC, TPH	4/11/1994	5B/5	E,Q.V3
BEXAR	REM/SF	R & H OIL COMPANY	SUP139	403 SOMERSET RD, SAN ANTONIO		-98.53816276		12/1/2004	4B/2A	E,Q,V3
BEXAR	REM/SF	RIVER CITY METAL FINISHING INC	SUP178	12040 POTRANCO RD, SAN ANTONIO	29.43019404	-98.73170499		6/16/2016	5A/2A	E, Q, V3
BEXAR	REM/SSDAP	MEDICAL DRIVE GW PLUME	FILED BY SITE NAME	770 FLOYD CURL DR	29.50086855	-98.57995682		3/22/2017	5B/2A	V2
BEXAR	REM/VC	ALAMEDA THEATER	2534	318 W HOUSTON ST, SAN ANTONIO	29.426481	-98.496718	CHLORINATED SOLVENTS	10/22/2012	0B/1B	E
BEXAR	REM/VC *	BROADWAY JONES	2928	1001 BROADWAY ST, SAN ANTONIO		-98.48059814	TPH, METALS	11/30/2017	0B/2B	E
BEXAR	REM/VC	CASTLE HILLS MARKET	1853	2211 NW MILITARY HWY, SAN ANTONIO	29.5344	-98.5238	VOCS, SVOCS, METALS, TPH, CHLORINATED SOLVENTS	8/17/2005	0B/0	E

COUNTY	NEW DIVISION CASE		FILE NUMBER	LOCATION	LATITUDE	LONGITUDE	CONTAMINATION DESCRIPTION	DATE	ENF/ACT STATUS	DATA QUALITY §5.23	36
BEXAR	REM/VC	FORMER CHROMALLOY GAS TURBINE		4430 DIRECTOR DR, SAN ANTONIO	29.43806	-98.40667	SVOCS, METALS, TPH	6/4/2015	0B/1A		
BEXAR	REM/VC	FACILITY FORMER THOMPSON HAYWARD	2878	222 SEGUIN ST, SAN ANTONIO	29.436666	-98.458333	CHLORINATED SOLVENTS	12/1/2014	0B/2A	E	
BEXAR	REM/VC	FACILITY FORMER ZARZAMORA SERVICE	2686	4503 4531 AND 4719 S ZARZAMORA ST, SAN ANTONIO	29.379144	-98.534591	PFAS	7/25/2014	0B/3	E	
BEXAR	REM/VC *	CENTER COMPLEX FRIEDRICH CROSSING	2971	1617 E COMMERCE ST, SAN ANTONIO	29.42092834	-98.47096569	VOCS	7/11/2018	0B/1A	F	
BEXAR	REM/VC	IMI CORNELIUS	2028	702 SAN FERNANDO ST, SAN ANTONIO		-98.50782337	METALS, SVOCS	2/12/2007	0B/3	E	
BEXAR	REM/VC	KLN STEEL PRODUCTS	2272	4200 N PAN AM EXPY, SAN ANTONIO	29.46111	-98.40611	VOCS, METALS, TPH	6/5/2009	0B/3	E	
BEXAR	REM/VC	MIRASOL HOMES PARCEL B	1119	4000 SAN FERNANDO ST, SAN ANTONIO	29.42222	-98.54833	METALS	9/28/2018	0B/3	E	
BEXAR	REM/VC	NUSTAR SAN ANTONIO EAST PIPELINE OUT STATION	2946	6090 IH 10 FRONTAGE RD, SAN ANTONIO		-98.3697632	TPH, PETROLEUM (BTEX)	10/26/2015	0B/2A	E	
BEXAR	REM/VC	PILGRIM CLEANERS - VANCE JACKSON	77	8438 FREDERICKSBURG RD, SAN ANTONIO		-98.57233503	CHLORINATED SOLVENTS	10/27/1997	OB/2A	E	
BEXAR	REM/VC	SLATER WHITE CLEANERS	1437	110 W JOSEPHINE ST, SAN ANTONIO		-98.48228182	CHLORINATED SOLVENTS, SVOCS, TPH		0B/5	E	
BEXAR	REM/VC	SOUTHWEST CHROME	1059	9594 S PRESA ST, SAN ANTONIO	29.324206	-98.422445	VOCS	10/29/1999	0B/6D	E	
BEXAR	REM/VC	ST ANTHONY HOTEL	2495	300 E TRAVIS ST, SAN ANTONIO	29.427412	-98.489538	VOCS, METALS, TPH	9/25/2018	0B/1A	E	
BEXAR BEXAR	REM/VC REM/VC	SUNSHINE LAUNDRY TAYLOR TELECOM CENTER	2726 1821	617 N FLORES ST, SAN ANTONIO 100 TAYLOR ST, SAN ANTONIO		-98.49593148 -98.48688625	CHLORINATED SOLVENTS CHLORINATED SOLVENTS, METALS VOCS	3/17/2015 5,5/2/2005	0B/4 0B/2A	E	
BEXAR	REM/VC	THE LIGHT TRACT	2857	420 BROADWAY AND 421 N ALAMO ST, SAN ANTONIO	29.43004129	-98.48515007	VOCS	11/8/2016	0B/2A	E Y	
BEXAR BEXAR	REM/VCIO * REM/VCIO	MARBACH PLAZA ODG ZARZAMORA PROPERTY	1113 1079	7002 MARBACH RD, SAN ANTONIO 500 N ZARZAMORA ST, SAN ANTONIO		-98.62755451 -98.52621925	PCE CUMENE (ISOPROPYLBENZENE), ETHYL BENZENE, TRIMETHYLBENZENE, 1,3,5-, TRIMETHYLBENZENE, 1,2,4-, PROPYLBENZENE, N-, NAPTHALENE, XYLENES, BUTYLBENZENE, SEC-,	11/9/2018 11/20/2017	-/0 -/6C	E	
BEXAR	REM/VCIO	PROPOSED TOBIN PARKING GARAGE	987	213 4TH ST, SAN ANTONIO	29.43006193	-98.48709167	BUTYLBENZENE, N-, BENZENE TCE	12/8/2015	-/0	E	
BEXAR	WPD/MSW	NELSON GARDENS LANDFILL (PRE- SUBTITLE D ONLY)	MSW01237	1100 N NELSON RD S MEDINA BASE 0.8 MI N FM 2536 2 MI W INTERSTATE HWY 410	29.33	-98.67	MW-2, 5B, 6A, P-101: VOCS (CIS- 1,2-DCE; PCE; TCE; VINYL CHLORIDE)		2B/2B	E,V2	
BEXAR	WPD/MSW	PEARSALL ROAD LANDFILL (PRE- SUBTITLE D ONLY)	MSW00633	5302 PEARSALL RD 1 MI SW OF INTERSECTION OF PEARSALL RD AND SW MILITARY DR	29.35833	-98.59333	MW-5A: VOCS (CHLOROBENZENE; 1,4-DICHLOROBENZENE)	3/10/1988	2B/2B	E,V2	
BLANCO	REM/PST	CROWDERS EXXON	106798	HWY 290, JOHNSON CITY	30.27429	-98.40142	GASOLINE	6/4/1993	5B/2A	E,Q	
BLANCO	REM/PST	FORMER GARY HOBBS TEXACO	117314	209 S US HIGHWAY 281, JOHNSON CITY	30.2784	-98.4045	UNKNOWN	6/13/2007	5B/6	E,Q	
BLANCO	REM/PST	PILGRAM BUSHNELL NEWMAN WATER WELLS		1100 S WINTERS FUR ST, JOHNSON CITY	30.2784	-98.4045	DIESEL, WASTE OIL, GASOLINE	11/23/1992	5B/6	E,Q	
BLANCO BOSQUE	REM/PST REM/CA	STRIPES 2290 BNSF RAILROAD MILE POST 260	120016 T3262	1138 MAIN ST, BLANCO HWY 6 AND FM 217 2.3 MILES NORTHWEST OF VALLEY MILLS, VALLEY MILLS	30.1049204 31.662039	-98.4192833 -97.48247	GASOLINE VOCS, TPH	3/18/2016 9/15/2016	2/2A 2A/2A	E,Q E	
BOWIE	REM/CA	CUNNINGHAM CLEANERS	72442	1810 N ROBISON RD, TEXARKANA	33.434951	-94.080072	CHLORINATED SOLVENTS, PETROLEUM (BTEX)	11/18/2006	0A/0	E	
BOWIE BOWIE	REM/CA REM/CA	DAY & ZIMMERMANN LONE STAR LONE STAR ARMY AMMUNITION PLANT	50400 30991	US HWY 82 W, TEXARKANA HIGHWAY 82 W APPROX 12 MI W OF TEXARKANA, HOOKS	33.45505588 33.41	-94.21877642 -94.25	METALS, OTHER OTHER, METALS, CHLORINATED SOLVENTS, VOCS	8/8/2011 2/1/1992	5A/5 3A/5	E;Q E;Q	
BOWIE BOWIE	REM/CA REM/CA	RED RIVER ARMY DEPOT TEXARKANA TRONOX - KERR MCGEE CHEMICAL TEXARKANA	67004 31002	100 JAMES CARLOW DR, TEXARKANA 155 BUCHANAN RD, TEXARKANA	33.5336 33.397222	-94.6522 -94.059722	VOC, CHLORINATED SOLVENTS PETROLEUM (BTEX), TPH, SVOCS, PAHS	2/24/1994 5/17/1989	3A/5 3A/5	E;Q;V3 E;Q	
BOWIE	REM/PST	AUTO REPAIR FACILITY	118220	314 W FRONT ST, DE KALB	33.5095936	-94.6192742	UNKNOWN	12/4/2009	5B/2A	E,Q	
BOWIE	REM/PST	DJ GAME ROOM	112710	835 E FRONT ST, DE KALB		-94.6077825	GASOLINE	10/4/1997	2/2A	E,Q	
BOWIE	REM/PST *	E-Z MART 187	120477	1603 N ROBISON RD, TEXARKANA		-94.08055771	UNKNOWN	2/23/2018	2/2A	E,Q	
BOWIE	REM/PST *	E-Z MART 543	120340	2316 COLLEGE DR, TEXARKANA		-94.07263713	GASOLINE	9/21/2017	1B/1A	E,Q	
BOWIE	REM/PST *	EZ MART 56	119697	1501 E AVENUE A, HOOKS		-94.27222152		4/21/2015	2/2A	E,Q	
BOWIE BOWIE	REM/PST * REM/PST	EZ MART 710 FEDERAL CORRECTION INSTITUTION	120440	5121 SUMMERHILL RD, TEXARKANA 4001 LEOPARD DR, TEXARKANA		-94.06829029 -94.08962316	UNKNOWN DIESEL, GASOLINE	2/22/2018 2/3/2016	2/2A 2/6	E,Q E,Q	
BOWIE	REM/PST	FORMER KWIK PANTRY FFP 5156	119895	2401 NEW BOSTON RD, TEXARKANA	33.43466	-94.08962316	UNKNOWN	9/4/2018	2/6 5B/2A	E,Q E,Q	
BOWIE	REM/PST	GHOST TANKS W 7TH	120030	1737 W 7TH, TEXARKANA		-94.07104	UNKNOWN	2/8/2012	2/2A	E,Q E,Q	
BOWIE	REM/PST	HOOKS TRUCK STOP MOTEL RESTAURNT	114322	910 MAIN ST, HOOKS	33.473619	-94.289125	GASOLINE	10/20/1998	2/2A 2/2A	E,Q	
BOWIE	REM/PST	OTHO CROMER CHEVRON	96657	401 W 7TH ST, TEXARKANA	33.42579	-94.04582	WASTE OIL	8/30/1990	1B/1A	E,Q	
				TCEQ - 6						-	

COUNTY	NEW DIVISION CASE	FILE NAME	FILE NUMBER	LOCATION	LATITUDE	LONGITUDE	CONTAMINATION DESCRIPTION	DATE	ENF/ACT STATUS	DATA QUALITY §	5.236
BOWIE	REM/PST	UPRR FORMER ST LOUIS SW RR CO	118317	319 W FRONT ST, TEXARKANA	33.41928	-94.04483	UNKNOWN	4/5/2010	2/4	E,Q	
BOWIE	REM/SF	TEXARKANA WOOD PRESERVING CO	SUP038	1001 LUBBOCK ST, TEXARKANA		-94.05317228	DIOXINS, PENTACHLOROPHENOL, PAHs	9/29/1990	5A/5	E,Q,V3	
BRAZORIA	REM/CA	ALLWASTE CONTAINER SERVICES ANGELTON	30207	1024A S FRONT ST, ANGLETON		-95.43395248	METALS, SVOCS, VOCS	6/30/1989	3B/0	E	
BRAZORIA	REM/CA	ASCEND PERFORMANCE MATERIALS CHOCOLATE BAYOU PLANT	30138	MORTESEN & FM 2917 ALVIN TX, ALVIN		-95.210277	VOCS, METALS	12/5/1989	2A/5	E	
BRAZORIA	REM/CA	BASF FREEPORT SITE	30024	602 COPPER RD, FREEPORT	29.001388	-95.408611	VOCS	7/3/2014	0A/6C	E	
BRAZORIA	REM/CA *	BNSF RAILWAY COMAPANY RAILYARD		1909 COUNTY ROAD 129, PEARLAND		-95.2273776	METALS	9/12/2018	2A/2A	E	Y
BRAZORIA	REM/CA	CHEVRON PHILLIPS CHEMICAL SWEENY COMPLEX	86586	21441 LOOP 419, SWEENY	29.075	-95.746666	PETROLEUM (BTEX)	1/5/2015	0A/4	E	
BRAZORIA	REM/CA	DANBURY TRAIN DERAILMENT SITE	T2912	MAIN ST AND AVE E, DANBURY	29.229802	-95.345559	VOCS	1/31/2012	4A/5	E	
BRAZORIA	REM/CA		30106	2301 N BRAZOSPORT BLVD STE B1226, FREEPORT	28.9825	-95.352777	CHLORINATED SOLVENTS, VOCS, METALS	4/24/1989	3A/5	E; Q; V3	
BRAZORIA	REM/CA	EQUISTAR CHEMICALS CHOCOLATE BAYOU PLANT LIVERPOOL	32212	FM 2917 12 MI S OF ALVIN 1.5 MI SE OF LIVERPOOL, LIVERPOOL	29.257777	-95.213333	TPH, PETROLEUM (BTEX)	10/20/1994	0A/0	E	
BRAZORIA	REM/CA	GROENDYKE TRANSPORT ANGLETON PLANT	31059	1600 S VELASCO ST, ANGLETON		-95.42946502	VOCS, METALS, CHLORINATED SOLVENTS	4/14/2010	0B/0	E;Q F	
BRAZORIA	REM/CA	GULF CHEMICAL & METALLURGICAL FREEPORT	30952	302 MIDWAY RD, FREEPORT		-95.33843333	PETROLEUM (BTEX), METALS	6/28/1994	3A/0	-	
BRAZORIA	REM/CA	KEESHAN & BOST CHEMICAL MANVEL		22102 HIGHWAY 6, MANVEL	29.45611	-95.32411	VOCS	10/24/2016	0A/0	E	
BRAZORIA	REM/CA	QV SERVICES ALVIN	84996	19391 HIGHWAY 35, ALVIN	29.49578	-95.24498 -95.752777	PETROLEUM (BTEX), TPH VOC, METALS, TPH, PAHS, SVOCS	10/2/2003	0A/4	E	
BRAZORIA	REM/CA	SWEENY REFINERY	30048	8189 OLD FM 524, OLD OCEAN	29.073333			9/17/1998	2A/2A	E	
BRAZORIA BRAZORIA	REM/PST REM/PST	3 STAR FOOD MART ALVIN FAST LUBE MOBIL	119765 115569	1024 W BROAD ST, FREEPORT 260 E HIGHWAY 6, ALVIN	28.95321314 29.42784	-95.36002397 -95.242	GASOLINE UNKNOWN	7/24/2015 11/8/2002	1B/1A 2/6	E,Q E,Q	
BRAZORIA	REM/PST REM/PST	BUMPER TO BUMPER AUTO	114620	210 E BRAZOS AVE, WEST COLUMBIA		-95.242 -95.646541	GASOLINE, WASTE OIL	12/10/1998	2/6 1B/6	E,Q E,Q	
BRAZORIA	REM/PST *	DETAILING C M GROCERY	112937	16239 FM 521 RD, ROSHARON	29.144352	-95.46132	UNKNOWN	1/30/1998	2/2A	E,Q	Y
BRAZORIA	REM/PST *	CHECKERS MINI MART I	120357	21696 HWY 35, OLD OCEAN		-95.7248116	GASOLINE	8/3/2017	1B/1A	E,Q E,Q	Y
BRAZORIA	REM/PST *	CHIANTIS QUICK STOP	115919	2000 E HIGHWAY 6, ALVIN	29.422229	-95.225339	UNKNOWN	8/13/2003	2/6	E,Q	'
BRAZORIA	REM/PST	DAMON SERVICE CENTER	117591	INTERSECTION OF HWY 36 AND MULCAHY, DAMON	29.29182568		GASOLINE	12/7/2007	5B/2A	E,Q	
BRAZORIA	REM/PST	ENVIRONMENTAL IMPACT	118321	N GORDON WILLIS ST, ALVIN	29.428062	-95.24447	UNKNOWN	5/24/2010	5B/6	E,Q	
BRAZORIA	REM/PST *	FORMER CASTLEBERRYS EXXON	120409	406 E HIGHWAY 6, ALVIN	29.4271471		UNKNOWN	10/17/2017	2/6	E,Q	
BRAZORIA	REM/PST	FORMER PST FAC	120131	1800 N GORDON ST, ALVIN		-95.24449185	UNKNOWN	12/9/2016	5B/6	E,Q	
BRAZORIA	REM/PST	FORMER THOMAS TEXACO STATION	94802	101 S VELASCO ST, ANGLETON		-95.4317327	GASOLINE	1/12/1990	5B/2A	E,Q	
BRAZORIA	REM/PST	M I SWACO FRM MAGCCOBAR	116534	205 N GORDON ST, ALVIN		-95.2441077	UNKNOWN	1/12/2005	5B/2A	E,Q	
BRAZORIA	REM/PST	ORTEGAS PLACE	119561	16305 FM 521 RD, ROSHARON		-95.460978	UNKNOWN	12/9/2014	5B/2A	E,Q	
BRAZORIA	REM/PST	POWER MART 2	120248	1700 W SOUTH ST, ALVIN		-95.26118558	GASOLINE	3/9/2017	2/2A	E,Q	
BRAZORIA	REM/PST	SILVERLAKE PLAZA FOOD MART	120272	2501 COUNTY ROAD 89 STE A, PEARLAND		-95.34739892	GASOLINE	3/4/2017	2/2A	E,Q	
BRAZORIA	REM/PST	STRIPES 1080	120000	20135 MORRIS AVE, MANVEL		-95.35616333	DIESEL, GASOLINE	2/15/2016	2/2A	E,Q	
BRAZORIA	REM/PST	W H PIERCE JR	99910	300 E 2ND ST, FREEPORT		-95.342769	DIESEL	2/27/1991	5B/6	E,Q	
BRAZORIA	REM/PST	WAG A BAG 2	119459	95 OAK DR, LAKE JACKSON		-95.44751087	GASOLINE	7/10/2014	2/6	E,Q	
BRAZORIA BRAZORIA	REM/SF REM/SF	CAMTRACO ENTERPRISES INC	SUP165 SUP116	18823 AMOCO ST, PEARLAND 906 MARLIN LN, FREEPORT		-95.27034587	TCE, 1,1-DCE, CIS-1,2-DCE, VINYL CHLORIDE, ARSENIC		5B/5 4B/5	E, Q, V3 E, Q	
						-95.28965602	TCE, METHYLENE CHLORIDE, 1,2- DCE, CIS-1,2-DCE, PCE			. –	
BRAZORIA BRAZORIA	REM/VC REM/VC	ANGELTON SITE DOW CHEMICAL - OYSTER CREEK	2273 675	1508 E CEDAR ST, ANGLETON 1/2 MILE WEST OF STATE HIGHWAY 523 SPILL IN CONSTRUCTION DITCH, OYSTER CREEK	29.167889 28.99139	-95.413301 -95.33917	SVOCS, METALS PCBS, VOCS, METALS, PESTICIDES SVOCS, TPH	9/17/2009 , 12/27/1997	0B/3 0B/5	E	
BRAZORIA	REM/VC	FEDERAL SIGNAL	2293	1616 N MAIN ST, PEARLAND	29.57823	-95.286924	CHLORINATED SOLVENTS, TPH, SVOCS, METALS	12/29/2009	0B/3	E	
BRAZORIA	REM/VC	FORCE ROAD OIL & VACUUM TRUCK	2268	1722 COUNTY RD 573, ARCOLA	29.47	-95.45	VOCS	6/3/2009	0B/5	Е	
BRAZORIA	REM/VC	FORMER EMCHEM FACILITY	2800	4308 AND 4401 RICE DRIER RD, PEARLAND		-95.28983907	CHLORINATED SOLVENTS	3/15/2016	0B/4	E	
BRAZORIA	REM/VC	MIKEN SPECIALITIES SCAFFOLD YARD SALE	2500	427 COMMERCE ST, FREEPORT	29.005642	-95.373783	CHLORINATED SOLVENTS, METALS METALS	, 4/30/2012	0B/6C	E	
BRAZORIA	REM/VC	SWEENEY REFINERY NORTH TANK FARM	1311	Highway 35 and FM 524, OLD OCEAN	29.07563407	-95.74448585	VOCS, TPH, PETROLEUM (BTEX), METALS	5/2/2001	0B/5	E	
BRAZORIA BRAZORIA	REM/VC RMD	TEXAS INDUSTRIAL PAINTING ISO-TEX	1078 RW-1937	211 COMMERCE ST, FREEPORT 511 COUNTY ROAD 129 FRIENDSWOOD TX 77546	29.001625 29.964444	-95.374648 -95.636667	VOCS TRITIUM (H-3), URANIUM	12/17/1999	0B/6A 2B/2B	E V	
BRAZOS	REM/CA	AMERICAN PLANT FOOD MILLICAN FACILITY	T3342	5000 FM 919, MILLICAN	30.46636805	-96.2016228	OTHER	6/8/2017	2A/2A	E	

				TEXAS COMMISSION ON ENVIRONMENTA	AL QUALITY					DATA
COUNTY	NEW DIVISION CASE		FILE NUMBER	LOCATION	LATITUDE	LONGITUDE	CONTAMINATION DESCRIPTION	DATE	ENF/ACT STATUS	DATA QUALITY §5.236
BRAZOS	REM/CA	ARKEMA FORMER ATOFINA CHEMICALS FORMER ELF ATOCHEM	31695	201 W DODGE ST, BRYAN	30.65461959	-96.37248552	SVOCS, HERBICIDES, METALS	2/7/1974	3B/5	E; Q
BRAZOS	REM/CA	BAYTOWN TO IRVING REFINED PRODUCT PIPELINE RELEASE	T1914	HARLAN ROAD AND HIGHWAY 6, NAVASOTA	30.46190789	-96.14168403	PETROLEUM (BTEX), VOCS	9/7/2007	0A/3	E; Q; V2
BRAZOS	REM/DCRP	1.79 CLEANERS	DC0277	505 UNIVERSITY DR, COLLEGE STATION		-96.33182094	CHLORINATED SOLVENTS	6/22/2016	5B/2A	E
BRAZOS	REM/DCRP	JOT 59 CLEANERS	DC0295	103 HOLLEMAN DR E, COLLEGE STATION		-96.31557639	CHLORINATED SOLVENTS	7/26/2017	5B/2A	E
BRAZOS	REM/DCRP	VILLA MARIA CLEANERS	DC0224	710 E VILLA MARIA RD, BRYAN		-96.35248379	CHLORINATED SOLVENTS	6/15/2011	5B/0	
BRAZOS	REM/PST	7 ELEVEN STORE 36539	119840	1721 TEXAS AVE S, COLLEGE STATION		-96.31905099	GASOLINE	7/13/2015	1B/1A	E,Q
BRAZOS	REM/PST *	AGGIES FOOD STORE	120467	301 UNIVERSITY DR, COLLEGE STATION		-96.34680148	UNKNOWN	5/1/2017	2/6	E,Q
BRAZOS	REM/PST	BROACH STATION 110	98523	1615 N TEXAS AVE, BRYAN		-96.3720135	GASOLINE	4/5/1991	5B/2A	E,Q
BRAZOS	REM/PST	BROOKSHIRE BROTHERS 501	117079	801 N TEXAS AVE, BRYAN	30.680283	-96.368732	UNKNOWN	12/13/2006	2/2A	E,Q
BRAZOS	REM/PST * REM/PST	DONS WRECKER SERVICE EXPRESS PONZIO FOOD MART	120401	2207 STATE HWY 21 W, BRYAN 1100 SAN JACINTO LN, BRYAN		-96.39855716 -96.379359	UNKNOWN UNKNOWN	11/8/2017	2/6 2/2A	E,Q E,Q
BRAZOS BRAZOS	REM/PST REM/PST	FORMER TXDOT BRYAN HEAD	116209 120196	1300 N TEXAS AVE, BRYAN	30.685051	-96.379359	GASOLINE	7/1/2004 2/24/2017	2/2A 1B/1A	E,Q E,Q
BRAZOS	REM/PST *	HEADQUATERS GET N GO EXXON	119961	2909 W HIGHWAY 21, BRYAN	30.6855561 30.668326	-96.4060854	GASOLINE	4/4/2016	2/2A	E,Q
BRAZOS	REM/PST REM/PST	RESIDENT DUPLEX & COMMERCIAL BLDG	119407	2010 S COLLEGE AVE, BRYAN		-96.36681532	GASOLINE	3/25/2014	2/2A 2/2A	E,Q E,Q
BRAZOS	REM/PST *	REVEILLES 1	120126	300 GEORGE BUSH DR W, COLLEGE STATION	30.6030117	-96.3412711	DIESEL, GASOLINE	8/19/2016	2/2A	E,Q
BRAZOS	REM/PST *	TOMMYS DRIVE IN	120310	1520 W 28TH ST, BRYAN		-96.38930802	GASOLINE	7/5/2017	2/2A	E,Q
BRAZOS	REM/PST	VACANT LOT	119523	2902 HWY 21 EAST, BRYAN		-96.36171383	GASOLINE	10/27/2014	1B/1A	E,Q
BRAZOS BRAZOS	REM/PST * REM/VC	ZIP N FOOD STORE 103 CITGO PETROLEUM	120415 643	609 UNIVERSITY DR, COLLEGE STATION 1714 FINFEATHER RD, BRYAN	30.6202259 30.653333	-96.3439459 -96.376944	UNKNOWN TPH, VOCS, CHLORINATED SOLVENTS	12/19/2017 10/24/1997	2/6 0B/5	E,Q E
BRAZOS	REM/VC	CITY OF BRYAN TOWNSITE BLOCK 106	2421	600 N MAIN ST, BRYAN	30.67881185	-96.37301154	CHLORINATED SOLVENTS	7/28/2011	0B/2A	E
BRAZOS	REM/VC	HOWELL TRACT	778	200 S MAIN ST, BRYAN	30.67222	-96.37417	VOCS, TPH	5/28/1998	0B/3	E
BRAZOS	REM/VC	UNIVERSITY PARK SHOPPING CENTER	1737	615 UNIVERSITY DR E, COLLEGE STATION	30.6329	-96.3311	CHLORINATED SOLVENTS, CHLORINATED SOLVENTS	9/8/2004	0B/4	E
BRAZOS	WPD/MSW	ROCK PRAIRIE ROAD LANDFILL (PRE- SUBTITLE D AND SUBTITLE D)		2.75 MI SE OF HWY 6 AND LOOP 507 INTERSECTION ADJACENT TO NW SIDE BY GREENS PRAIRIE RD	30.57	-96.25	MW-4, 7, 8R, 10: VOCS (1,1-DCA; CIS-1,2-DCE)		2B/2B	E,Q,V2
BROOKS	REM/PST *	FALFURRIAS DAIRY QUEEN	119800	630 S ST MARY ST, FALFURRIAS		-98.14533729	UNKNOWN	10/15/2015	2/2A	E,Q
BROOKS	REM/PST *	SNAPPY FOODS 11	120528	1419 S US HIGHWAY 281, FALFURRIAS		-98.14139885	UNKNOWN	10/26/2017	2/2A	E,Q
BROWN BROWN	REM/CA REM/CA	3M BROWNWOOD SUPERIOR CABLE BROWNWOOD	30536 31532	4501 HIGHWAY 377 S, BROWNWOOD 2900 MORRIS SHEPPARD DR, BROWNWOOD	31.67222261 31.67639	-98.99695241 -98.9775	METALS, VOCS CHLORINATED SOLVENTS	10/16/2009 5/6/1992	2B/0 5B/2A	E;Q E
BROWN	REM/PST *	E Z MART 400	120579	3311 HIGHWAY 183 N, EARLY	31.756914	-98.959879	UNKNOWN	8/7/2018	2/2A	E,Q
BROWN	REM/PST	JOE JONES OIL	120377	505 W COMMERCE ST, BROWNWOOD		-98.98419021	DIESEL, GASOLINE	9/21/2017	2/6	E,Q
BROWN	REM/PST *	KWIK PANTRY 2	120368	303 W COMMERCE ST, BROWNWOOD	31.72867971	-98.98167244	UNKNOWN	12/7/2017	2/6	E,Q
BROWN	REM/PST	TAYLOR PETROLEUM 72	116483	528 W COMMERCE ST, BROWNWOOD	31.72896	-98.98708	UNKNOWN	3/28/2005	2/2A	E,Q
BROWN	WPD/MSW	REGIONAL LANDFILL OF BROWNWOOD (PRE-SUBTITLE D AND SUBTITLE D)	MSW01562A	2 MI S OF BROWNWOOD 1.5 MI S OF INDIAN CREEK RD & FM 45 INTERSECTION	31.64	-98.97	MW-1S: VOCS (BENZENE)	6/18/2009	2B/2B	E,Q,V2
BURLESON	REM/CA	BURLINGTON NORTHERN SANTA FE RAILYARD	30065	HWY 36 N AT AVE E, SOMERVILLE	30.35683096	-96.53359295	SVOCS, PAHS, METALS	11/5/1987	3A/5	E; Q; V2
BURLESON	REM/PST	ABANDONED GAS STATION	111449	800 BLK AVE B, SOMERVILLE	30.346374	-96.528879	GASOLINE	2/23/1999	1B/6	E,Q
BURLESON	REM/PST *	NORMAN GARAGE	114740	101 E CR 269, SNOOK	30.4886	-96.4641	GASOLINE	1/14/1999	5B/2A	E,Q Y
BURLESON	REM/VCIO	DOUGLAS RLS PROPERTY	1062	W OF 9TH & AVE B, SOMERVILLE		-96.53029541	ETHYL BENZENE, TOLUENE, XYLENE, FLUORANTHENE, FLUORENE, ANTHRACENE, BENZ-A-ANTHRACENE, BENZO- A-PYRENE, BENZO-B- FLUORANTHENE, CHRYSENE, PYRENE, NAPHTHALENE, LEAD, ACENAPHTHENE, PHENANTHRENE, TPH, BENZENI		-/6C	Ε
BURNET	REM/PST	7-ELEVEN 36390	120105	200A N WATER ST, BURNET		-98.2296242	GASOLINE	8/18/2016	2/6	E,Q
BURNET BURNET	REM/PST REM/SF	HILL COUNTRY FOOD MART MAIN STREET GROUND WATER PLUME	116266 SUP174	302 N WATER ST, BURNET COUNTY RD 340 APPROX. 1 MILE SOUTH OF THE CITY OF BURNET	30.76041 30.73714188	-98.22966 -98.22544764	UNKNOWN PCE	9/1/2003 6/29/2010	2/2A 5A/2A	E,Q E, Q, V3
CALDWELL	REM/VC	ALEXANDER TANK	2615	2400 E PIERCE ST, LULING	29.671388	-97.629166	METALS, SVOCS, TPH, VOCS	10/3/2013	0B/0	E
CALHOUN	REM/CA	ALCOA POINT COMFORT OPERATIONS		1472 FM 1593 S, POINT COMFORT	28.645833	-96.561388	METALS, SVOCS, IFT, VOCS	5/13/1989	2A/5	E; Q; V2
CALHOUN	REM/CA	FORMOSA PLASTICS POINT COMFORT		201 FORMOSA DR, POINT COMFORT	28.6888	-96.5472	CHLORINATED SOLVENTS	12/8/1989	4A/5	E; Q

COUNTY	NEW DIVISION CAS		FILE NUMBER	LOCATION	LATITUDE	LONGITUDE	CONTAMINATION DESCRIPTION	DATE	ENF/ACT STATUS	DATA QUALITY §5.236
CALHOUN	REM/CA	GREEN LAKE PLANT	32164	13050 STATE HIGHWAY 185 N, PORT	28.56583	-96.83667	METALS	9/1/2004	5A/5	E
CALHOUN	REM/CA	SEADRIFT COKE	33779	LAVACA 8618 STATE HIGHWAY 185 N, PORT LAVACA	28.5125	-96.793	VOCS	8/14/2001	2A/0	E
CALHOUN	REM/CA	UCC SEADRIFT OPERATIONS	30129	7501 STATE HIGHWAY 185 N, SEADRIFT	28.442227	-96.730023	PAHS, SVOCS, CHLORINATED SOLVENTS, VOCS	3/28/1988	3B/5	E; Q
CALHOUN	REM/PST	7-ELEVEN STORE 36505	119466	1800 STATE HIGHWAY 35 S, PORT LAVACA	28.61211	-96.64343	GASOLINE	8/15/2013	2/6	E,Q
CALHOUN	REM/PST	DUMAS USED CARS	118137	469 BROADWAY ST, PORT LAVACA	28.620234	-96.62664	UNKNOWN	7/27/2009	5B/2A	E,Q
CALHOUN	REM/SF REM/CA	ALCOA - LAVACA BAY BORDER TERMINAL	SUP095 85478	1472 FM 1593 S, POINT COMFORT 8700 STATE HIGHWAY 48, BROWNSVILLE	28.6611 25.955555	-96.54469998 -97.393611	MERCURY, PAH TPH, PETROLEUM (BTEX)	11/9/1999 11/13/1997	4B/5 0A/5	E,Q E
CAMERON	REM/CA	EAGLE COACH BROWNSVILLE	33877	2045 LES MAULDIN RD, BROWNSVILLE	25.909166	-97.438333	ТРН	12/26/2000	0A/0	E
CAMERON	REM/CA	ESCO MARINE BROWNSVILLE	85447	16200 JOSE GARZA RD, BROWNSVILLE	25.9656561	-97.3707016	METALS, TPH	3/6/2017	0A/2A	E
CAMERON	REM/CA	SEC N MAIN ST & E 1ST STREET	T3184	212 N MAIN ST, LA FERIA	26.159795	-97.823441	PETROLEUM (BTEX), METALS	11/24/2014	0A/5	E
CAMERON	REM/CA REM/DCRP	STAR ENTERPRISE BROWNSVILLE	35846 DC0087	HIGHWAY 48 1 MI E OF FM 1792, BROWNSVILLE 314 WEST ELIZABETH ST, BROWNSVILLE	25.957589	-97.398545	TPH, PETROLEUM (BTEX) CHLORINATED SOLVENTS	7/29/1992	1A/5 5B/0	E; Q
CAWERON		CLEANER	DC0087	314 WEST ELIZABETH ST, BROWNSVILLE	25.91154205	-97.50905698	CHEORINATED SOLVENTS	12/28/2006	28/0	
CAMERON	REM/PST *	7-ELEVEN 36545	120300	865 N EXPRESSWAY, BROWNSVILLE		-97.49801144	GASOLINE	6/16/2017	2/6	E,Q
CAMERON	REM/PST *	AMERICAN EAGLE GLASS	92468	101 W HARRISON AVE, HARLINGEN	26.190512	-97.69576	GASOLINE	12/30/1988	2/2A	E,Q
CAMERON	KLIVI/FJI	BREAKTIME 7	119818	802 N COMMERCE ST, HARLINGEN		-97.70258261	GASOLINE	1/6/2016	2/6	E,Q
CAMERON	REM/PST	DANS QUICK STOP	117209	7878 BOCA CHICA BLVD, BROWNSVILLE	25.916858	-97.407564	UNKNOWN	4/3/2007	2/6	E,Q
CAMERON	REM/PST *	FORMER GUARANTY FEDERAL BANK	109150	110 W HARRISON, HARLINGEN	26.19077	-97.69574	GASOLINE	11/20/1994	5B/2A	E,Q E,Q
CAMERON CAMERON	REM/PST * REM/PST *	FORMER MOBILE GAS STATION LONE STAR FOOD STORE	120527 120520	2205 S 77 SUNSHINESTRIP, HARLINGEN 28270 FM 106, RIO HONDO		-97.67172469 -97.56873071	UNKNOWN UNKNOWN	5/15/2018 5/2/2018	2/6 2/6	E,Q E,Q
CAMERON	REM/PST	OLD CITY WAREHOUSE	118936	1006 S COMMERCE ST, HARLINGEN	26.18171	-97.68663	UNKNOWN	6/28/2012	2/0 2/2A	E,Q
CAMERON	REM/PST	ROYS GROCERY	96922	HWY 281, LOS INDIOS	26.1078	-97.6583	GASOLINE	10/11/1990	2/2A 2/2A	E,Q
CAMERON	REM/PST *	STRIPES 7310	120533	2004 E 14TH ST, BROWNSVILLE		-97.48558116		3/23/2018	1B/1A	E,Q
CAMERON	REM/PST	STRIPES 9623	120207	845 INTERNATIONAL BLVD, BROWNSVILLE	25.90077779	-97.49295049	GASOLINE	2/2/2017	2/6	E,Q
CAMERON	REM/PST *	STRIPES 9669	120439	302 N COMMERCE ST, HARLINGEN	26.22693903	-97.71956862	UNKNOWN	11/14/2017	2/2A	E,Q
CAMERON	REM/PST *	TIMES MARKET	119819	2203 S F ST, HARLINGEN	26.17234955	-97.70071191	GASOLINE	1/6/2016	5B/6	E,Q
CAMERON	REM/VC	AGRILIANCE PORT	2416	24581 PORT RD & FM 106, HARLINGEN	26.20287	-97.598	PESTICIDES	7/15/2011	0B/3	E
CAMERON	REM/VC	AMERADA HESS PORT ISABEL RFNRY	483	1.5 MILES SOUTH OF HWY 100 ON PORT ROAD ABANDONED REFINERY, PORT ISABEL	26.062778	-97.219167	PETROLEUM (BTEX)	3/1/1997	0B/6D	E
CAMERON	REM/VC	PROPOSED CHICK-FIL-A RESTAURANT 3613	2771	1900 S 77 SUNSHINESTRIP, HARLINGEN	26.19732812	-97.71961352	VOCS	10/8/2015	0B/3	E
CAMERON	REM/VC	VALLEY METALS RECYCLING FACILITY	1642	NO ADDRESS UNDEVELOPED PROPERTY NORTH OF HWY 106 APPROX 0.5 MILES E OF FM 595, HARLINGEN	26.192777	-97.625833	METALS, TPH, VOCS	10/15/2003	0B/6E	E
CAMERON	REM/VC	VALLEY SOLVENT	492	15281 STATE HIGHWAY 107, HARLINGEN			VOCS, VOCS	3/24/1997	0B/5	E
CAMERON	REM/VCIO	BURGER KING 11180	984	601 S SAM HOUSTON BLVD, SAN BENITO	26.12729461	-97.63536811	MTBE, XYLENES, TPH, BENZENE, ETHYL BENZENE	12/1/2015	-/0	E
CAMERON	REM/VCIO	JACK IN THE BOX	1056	3355 INTERNATIONAL BLVD, BROWNSVILLE		-97.47458001	BENZO-K-FLUORANTHENE, BENZO- G, H, I-PERYLENE, CHRYSENE, DIBENZ-A, H-ANTHRACENE, INDENO-1, 2, 3-CD-PYRENE, METHYLNAPHTHALENE, 1-, METHYLNAPHTHALENE, 2-, TPH, TX1005, >C12-C28, DIISOPROPYL ETHER, TRIMETHYLBENZENE, 1, 3, 5-, FLUORANTHENE, FLUORENE, ACENAPHTHENE, AC			E
CAMERON	REM/VCIO	JACK IN THE BOX	985	3355 INTERNATIONAL BLVD, BROWNSVILLE	25.91137367	-97.47458001	TPH, TX1005, C6-C12, MTBE	12/8/2015	-/L2	E
CAMERON	WQD/WQAS	CITY OF HARLINGEN PLANT NO. 2		APPROX 0.25 MI S OF INTX OF E HARRISON AVE FM 106 AND 54TH ST AND 2.5 MI E OF INTX OF 15TH ST & E HARRISON AVE	26.1855	-97.64	NITRATE, FECAL COLIFORM	7/8/2010	3A/L2	E,Q, V2
CAMP CARSON	REM/PST REM/CA	PARKER FURNITURE US DEPARTMENT OF ENERGY PANTEX PLANT AMARILLO	115625 30459	COMPRESS ST, PITTSBURG 955 FM 2373, PANHANDLE	32.9943 35.31981176	-94.9645 -101.54328943	UNKNOWN OTHER, VOCS, METALS	1/28/2003 7/1/1991	5B/L2 1A/L2	E,Q E;Q;V3
CARSON	REM/PST	PANHANDLE BUTANE OIL CO INC	96161	212 ELSIE, PANHANDLE	35.3456	-101.3792	GASOLINE	2/21/1990	5B/L2	E,Q
CASS	REM/PST	CRESTWOOD 7 11	103497	8921 FM 729, AVINGER	32.792777		GASOLINE	6/8/1992	5B/L2	E,Q

COUNTY	NEW DIVISION CASE		FILE NUMBER	LOCATION	LATITUDE	LONGITUDE	CONTAMINATION DESCRIPTION	I DATE	ENF/ACT STATUS	QUALITY §5.236
CASS CASS	REM/PST REM/SF	MURPHY USA 6572 AVINGER DEVELOPMENT COMPANY -	120265 SUP047	205 LOOP 59, ATLANTA INTERSECTION SH 155 & SH 49,		-94.1830496 -94.54074076	GASOLINE ARSENIC	3/16/2017 9/7/2018	2/L2 5B/L2	E,Q E, Q, V3
		ADCO		AVINGER						
CASS	REM/SF	CASS COUNTY TREATING COMPANY	SUP090	304 HALL ST, LINDEN, TX, LINDEN	33.002778	-94.350556	PCP, DIOXINS, MERCURY, CADMUIM, ARSENIC, CHROMIUM	5/18/1988	5B/L2	E, Q, V3
CASTRO	REM/PST	WEST TEXAS GAS CASTRO WAREHOUSE	99894	118 W BEDFORD ST, DIMMITT	34.551026	-102.306799	GASOLINE	8/6/1991	5B/L2	E,Q
CASTRO	WQD/WQAS	CITY OF DIMMITT	WQ0010080001	4/10 OF A MI NORTH AND ONE MI EAST OF THE INTERSECTION OF US HWY 385 AND STATE HWY 86, EAST OF THE CITY OF DIMMITT	34.56083	-102.29611	NITRATE	10/25/2005	2C/L2	E,Q
CASTRO	WQD/WQAS	DIMMITT ETHANOL LP	WQ0001410000	3/10 OF A MI NORTH AND 4/10 OF A MI EAST OF THE INTERSECTION OF US HWY 385 AND STATE HWY 86, EAST OF THE CITY OF DIMMITT	34.55861	-102.28083	NITRATE	8/16/2005	3A/L2	E,Q,V2
CHAMBERS	REM/CA	BAYER MATERIAL SCIENCE BAYTOWN PLANT	30603	8500 W BAY RD, BAYTOWN	29.760833	-94.908333	VOCS, METALS	5/4/1989	3A/L2	E; Q; V3
CHAMBERS	REM/CA	ENTERPRISE P-63 ROW MILEPOST 16.71 HISTORIC RELEASE SITE	T2944	100 FT SO OF IH 10 AND 350 FT E OF TRINITY RIVER MP 16.71, WALLISVILLE	29.834614	-94.762333	PETROLEUM (BTEX)	6/1/2011	0A/L2	E; Q
CHEROKEE	REM/CA	TEKNOR COLOR	20588	4545 N JACKSON ST, JACKSONVILLE	32.01192129	-95.281474	CHLORINATED SOLVENTS	1/1/1998	0A/L2	E
CHEROKEE	REM/PST	CORNER MARKET 102	113918	202 N JACKSON ST, JACKSONVILLE	31.96693	-95.271816	UNKNOWN	1/5/1999	2/L2	E,Q
CHEROKEE	REM/PST	CORNER MARKET 102	113973	202 N JACKSON ST, JACKSONVILLE	31.96693	-95.271816	GASOLINE	12/15/1998	5B/L2	E,Q
CHEROKEE	REM/PST	KEY FOOD 4	116199	711 N DICKINSON DR, RUSK	31.796414	-95.141414	UNKNOWN	4/29/2004	2/L2	E,Q
CHEROKEE	REM/PST	PICK N PACK	120088	HWY 84 W/LOOP 343, RUSK		-95.16918988	DIESEL, GASOLINE	10/7/2016	2/L2	E,Q
CHEROKEE	REM/PST	STRIPES 5272	120208	130 S DICKINSON DR, RUSK	31.8011749		DIESEL	3/6/2017	2/L2	E,Q
CHEROKEE	REM/VC	SNOKE SPECIAL PRODUCTS	853	2050 N JACKSON ST, JACKSONVILLE	31.9975	-95.27389	METALS, TPH, VOCS	10/27/1998	0B/L2	E
CHILDRESS	REM/CA	TEXAS DEPARTMENT OF TRANSPORTATION CHILDRESS	F0482	1711 AVENUE B SW, CHILDRESS		-100.22591421		10/9/1999	0A/L2	E;Q
CHILDRESS	REM/PST	BRIDGES CHEVRON	113452	110 AVENUE F NW, CHILDRESS	34.426867	-100.205071	GASOLINE, DIESEL	9/15/1998	5B/L2	E,Q
CHILDRESS	REM/PST	KWIK PANTRY FFP 351	108723	HWY 287 @ HWY 62, CHILDRESS	34.43501	-100.22612	GASOLINE	10/13/1994	5B/L2	E,Q
CHILDRESS	REM/PST	TARRANT 63	119742	1000 AVENUE F NW, CHILDRESS		-100.21480573		9/14/2015	5B/L2	E,Q
CHILDRESS	REM/PST	TAYLOR FOOD MART 31	110920	400 AVENUE F NE, CHILDRESS	34.424667	-100.200812	UNKNOWN	4/12/1996	5B/L2	E,Q
CHILDRESS CLAY	REM/VC REM/CA	BURLINGTON NORTHERN RAILROAD - HENRIETTA RELEASE SITE	417 T2978	100 12TH ST NW, CHILDRESS 1/4 MILE SW OF THE INTX OF BROWN RD & HWY 287, HENRIETTA	34.425 33.833298	-100.225 -98.277981	VOCS, SVOCS PETROLEUM (BTEX), TPH	12/13/1996 12/28/2012	0B/L2 2C/L2	E E; Q
CLAY	REM/PST	ALLSUPS 174	112932	301 E OMEGA ST, HENRIETTA	33.814584	-98.19316	GASOLINE	1/27/1998	5B/L2	E,Q
CLAY	REM/PST	BELLEVUE EXXON	113102	HWY 287, BELLEVUE		-98.01827808	GASOLINE	4/9/1998	5B/L2	E,Q
CLAY	REM/PST	REED OIL CO	113893	705 MAIN ST, BYERS	34.0753	-98.1767	GASOLINE	12/14/1998	5B/L2	E,Q
CLAY	REM/PST	WAGON MASTER TRUCK STOP	96382	505 US HIGHWAY 287, BELLEVUE	33.5791	-98.1224	GASOLINE	8/1/1990	5B/L2	E,Q
COCHRAN	REM/PST	FORMER GASOLINE STATION	109426	102 N MAIN ST, MORTON	33.725581	-102.758953	GASOLINE	1/31/1995	5B/L2	E,Q
COCHRAN	WQD/WQAS	CITY OF MORTON	WQ0010226001	1 MI NORTHEAST OF STATE HWY 214 AND FM 1780, NORTHEAST OF THE CITY OF MORTON IN COCHRAN COUNTY, TEXAS	33.73778	-102.7475	NITRATE	10/13/2005	3A,B/L2	E,Q
COLEMAN	REM/PST	ALLSUPS 290	120156	100 SANTA ANNA AVE, COLEMAN	31.8122851	-99.4228564	GASOLINE	11/4/2016	2/L2	E,Q
COLLIN	REM/CA	EXIDE FRISCO BATTERY RECYCLING PLANT	30516	7471 5TH ST, FRISCO		-96.82810509	METALS	9/2/2014	3A/L2	E;Q
COLLIN	REM/CA	EXTRUDERS DIVISION OF ATRIUM	86642	930 HENSLEY LN, WYLIE	32.99914276	-96.56456759	METALS	6/6/2017	0A/L2	E
COLLIN	REM/DCRP	DRY CLEAN SUPER CENTER	DC0284	10045 CUSTER RD, PLANO		-96.73401722	CHLORINATED SOLVENTS	9/8/2016	5B/L2	E
COLLIN	REM/DCRP *	DRY CLEAN SUPER CENTER	DC0314	3901 W PARKER RD, STE 810, PLANO		-96.76863439	CHLORINATED SOLVENTS	10/1/2018	5B/L2	_
COLLIN	REM/DCRP	PREMIER DRY CLEAN EXPRESS	DC0256	601 W PARKER RD STE 112, PLANO		-96.70864601	CHLORINATED SOLVENTS	11/19/2014	5B/L2	E
COLLIN	REM/DCRP	STAR CLEANER	DC0259	6916 INDEPENDENCE PKWY, STE 101, PLANO	33.070978	-96.749689	CHLORINATED SOLVENTS	4/8/2015	5B/L2	E
COLLIN	REM/PST	7 ELEVEN 20767	120221	2417 JUPITER RD, PLANO		-96.68224543	GASOLINE	3/28/2017	2/L2	E,Q
COLLIN	REM/PST	7 ELEVEN STORE 12189	120282	3601 14TH ST, PLANO		-96.66425758	GASOLINE	11/3/2016	2/L2	E,Q
COLLIN	REM/PST	7 ELEVEN STORE 30418	120159	996 W PARKER RD, PLANO		-96.7155955	GASOLINE	8/5/2016	2/L2	E,Q
COLLIN	REM/PST	7 ELEVEN STORE 36416	119490	3301 K AVE, PLANO	33.03766	-96.69937	DIESEL	3/25/2014	1B/L2	E,Q
COLLIN COLLIN	REM/PST * REM/PST	FORMER HILL TOP CONOCO FORMER LL GROCERY GARAGE	120302 91130	724 W PRINCETON DR, PRINCETON 116 E AUDIE MURPHY PKWY, FARMERSVILLE	33.17652886 33.156382	-96.51442926 -96.358583	GASOLINE, DIESEL UNKNOWN	6/22/2017 10/20/1986	2/L2 1B/L2	E,Q E,Q
COLLIN	REM/PST	KWIK PIK FOOD STORE	120262	17610 MIDWAY RD, DALLAS	32 98848303	-96.84208059	DIESEL, GASOLINE	2/28/2017	2/L2	E,Q
COLLIN	REM/PST	PDQ QUICK TRACK	118801	2312 HWY 121, MELISSA	33.2822	-96.5714	GASOLINE	3/5/2012	2/L2 2/L2	E,Q
	REM/PST	SHELL GRANDYS OF PLANO	120048	8601 OHIO DR, PLANO		-96.79721402	GASOLINE, DIESEL	7/12/2012	2/L2 2/L2	E,Q
COLLIN										
COLLIN COLLIN	REM/VC	10TH STREET INDUSTRIES	1601	901 10TH ST, PLANO	33.013937	-96.70145346	CHLORINATED SOLVENTS	6/13/2003	0B/L2	E

COUNTY	NI DIVISION CA	EW		FILE NUMBER		-		CONTAMINATION DESCRIPTION	DATE	ENF/ACT	DATA QUALITY §5.236
		13L									
COLLIN	REM/VC	*	FORMER CHEMICAL RECYCLING	2964	802 W KIRBY, WYLIE		-96.54953329		11/1/1993	0B/L2	E
COLLIN	REM/VC		FORMER DRY CLEAN SUPER CENTER	2843	1020 W PARK BLVD, PLANO	33.02600774		CHLORINATED SOLVENTS	11/8/2016	0B/L2	E
COLLIN	REM/VC		HUTSON INDUSTRIES, INC.	944	1000 HUTSON DR, FRISCO		-96.80207572	CHLORINATED SOLVENTS, VOCS	3/11/1999	0B/L2	E
COLLIN	REM/VC		J PARCEL - STEWART CREEK BUSINESS PARK	2541	N OF DALLAS NORTH TOLLWAY & S OF HICKORY ST FRISCO TX, FRISCO		-96.82810509	VOCS	12/7/2012	0B/L2	E
COLLIN	REM/VC		PSC - PLANO CAMPUS	2480	2300 W PLANO PKWY, PLANO	33.0044	-96.7361	CHLORINATED SOLVENTS, CHLORINATED SOLVENTS	3/26/2012	0B/L2	E
COLLIN	REM/VC		WATTLEY PARK PROPERTY	1258	1/4 MILE SOUTH OF US 380 CONSTRUCTION DEBRIS DISPOSAL AREA, MCKINNEY	33.1913	-96.5645	METALS, CHLORINATED SOLVENTS	9/14/2000	0B/L2	E
COLLIN	REM/VCIO	*	1105 K AVENUE	1088	1105 K AVE, PLANO	33.01380149	-96.70008114	VINYL CHLORIDE, PCE, DCE, CIS- 1,2-, TCE	4/3/2018	-/L2	E
COLLIN	REM/VCIO		DYNACRAFT MCKINNEY	1074	STARTING ON WILMETH RD HWY 75 GO E 75 MI TO POWERHOUSE RD THEN GO N 20 MI TO SITE, MCKINNEY	33.23359597	-96.6226822	XYLENE, O-, MTBE, XYLENE, M-, ETHYL BENZENE, BUTYLBENZENE, N-, TRIMETHYLBENZENE, 1,3,5-, XYLENE, P-, TOLUENE, BENZENI	12/12/2017	-/L2	E
COLLIN	WPD/MSW		NORTH TEXAS MUNICIPAL WATER DISTRICT LANDFILL (PRE- SUBTITLE D ONLY)	MSW00044A	1 MILE S OF FM 544 BETWEEN HOOPER RD AND MAXWELL CREEK RD /DEWITT RD	33.00167	-96.58167	MW-4, 12: VOCS (BENZENE; CHLOROBENZENE; 1,4- DICHLOROBENZENE; CIS-1,2- DCE)	12/31/2004	2B/L2	E,Q,V2
COLLIN	WPD/MSW		NORTH TEXAS MUNICPAL WATER DISTRICT LANDFILL (PRE- SUBTITLE D AND SUBTITLE D)	MSW00568A	500 OLD MILL RD, MCKINNEY	33.1692	-96.615	MW-18: VOCS (CHLOROBENZENE; 1,4-DICHLOROBENZENE)	10/11/2012	2B/L2	E,Q,V2
COLLINGSWORTH	REM/CA		TEXAS DEPT OF TRANSPORTATION COLLINGSWORTH COUNTY MAINTENAN	F0430	0.15 MILES EAST OF US 83 ON SH 338, WELLINGTON	34.84967	-100.20233	ТРН	12/5/2002	3B/L2	E; Q; V2
COLLINGSWORTH	REM/PST		HOLTON OIL CO	103223	1101 8TH ST, WELLINGTON	34.855782	-100.21135	GASOLINE	5/26/1992	5B/L2	E,Q
COLLINGSWORTH	REM/PST		LUCKY CORNER	112917	1500 HOUSTON, WELLINGTON		-100.20506219	GASOLINE	1/21/1998	5B/L2	E,Q
COLLINGSWORTH	REM/PST		T C TRADING CO	118373	1409 HOUSTON ST, WELLINGTON	34.8495087	-100.20434662	UNKNOWN	8/12/2003	5B/L2	E,Q
COLORADO	WPD/MSW		ALTAIR DISPOSAL SERVICES LLC LANDFILL (PRE-SUBTITLE D AND SUBTITLE D)	MSW00203A	2 MILES N OF ALTAIR ON W SIDE OF STATE HIGHWAY 71	29.59	-96.49			-/L2	
COMAL	REM/CA		HEARNE PIPELINE RIGHT-OF-WAY MP 118.5	T3046	MP 118.5 IS LOCATED ON A COMMERCIAL PROPERTY, NEW BRAUNFELS	29.80045	-98.016554	VOCS	6/6/2013	1B/L2	E
COMAL	REM/PST	*	7 ELEVEN 35800	119833	18900 IH 35 N, NEW BRAUNFELS	29.6245415	-98.2394776	GASOLINE	5/28/2015	1B/L2	E,Q
COMAL	REM/PST		SAC N PAC 601	119429	14580 RIVER RD, CANYON LAKE		-98.17502795	GASOLINE	5/27/2014	2/L2	E,Q
COMAL	REM/PST		TIGER TOTE 2	119690	1081 IH 35 E, NEW BRAUNFELS	29.68515906		GASOLINE	5/22/2015	1B/L2	E,Q
COMAL	WPD/MSW		MESQUITE CREEK LANDFILL (PRE- SUBTITLE D AND SUBTITLE D)	MSW00066B	1000 KOHLENBERG RD, NEW BRAUNFELS	29.736111	-98.019166	MW-02A: VOCS (1,1-DCA; CIS-1,2- DCE)	- 7/27/2011	2B/L2	E,Q,V2
COMANCHE	REM/PST		ALLSUPS 181	119962	632 N TEXAS ST, DE LEON	32.114779	-98.536132	DIESEL, GASOLINE	3/29/2016	2/L2	E,Q
CONCHO	REM/PST		EDEN SELF SERVE STATION	110863	106 E BROADWAY ST, EDEN	31.21638	-99.84112	GASOLINE	4/23/1996	5B/L2	E,Q
CONCHO	REM/PST		ENVIRONMENTAL IMPACT	92044	320 E BROADWAY, EDEN	31.216121	-99.840108	UNKNOWN	7/27/1988	5B/L2	E,Q
CONCHO	REM/PST		TRES AMIGOS CONVENIENCE STORE	115719	502 W BROADWAY, EDEN	31.21649	-99.84665	UNKNOWN	5/2/2003	1B/L2	E,Q
COOKE	REM/CA	*	GAINESVILLE FOUNDRY ROAD	30911	2301 N FOUNDRY RD, GAINESVILLE		-97.15074717	METALS	7/6/2018	2B/L2	E;Q
COOKE	REM/PST	*	GAINESVILLE CONOCO	120405	606 E HIGHWAY 82, GAINESVILLE	33.6402601		UNKNOWN	12/1/2017	2/L2	E,Q
COOKE	REM/PST		LAKE KIOWA GENERAL STORE	119815	100 KIOWA DR W STE 100, GAINESVILLE			DIESEL, GASOLINE	11/20/2015	2/L2	E,Q
COOKE COOKE	REM/VC WPD/MSW		ALAN RICHEY PROPERTY CITY OF GAINESVILLE LANDFILL (PRE-SUBTITLE D ONLY)	2661 MSW00302	2300 N IH-35, GAINSVILLE N OF FM 902 2.5 MILE E OF FM 902 AND FM 373 INTERSECTION IN COOKE COUNTY	33.650277 33.59333	-97.153611 -97.0675	VOCS, SVOCS, METALS, TPH	3/26/2014	0B/L2 -/L2	E
CORYELL	REM/CA		BLUEBONNET ORDANCE PLANT MCGREGOR	T1682	CORYELL COUNTY, MCGREGOR	31.3898	-97.7984	CHLORINATED SOLVENTS	6/17/2002	0A/L2	E
CORYELL	REM/CA		MCGREGOR NAVAL WEAPONS INDUSTRIAL RESERVE WACO	30056	1701 BLUEBONNET PKWY, MC GREGOR	31.4181455	-97.419575	SVOCS, VOCS	3/1/1993	3A/L2	E
CORYELL	KEIW/I JI	*	ALON 111	120216	1200 MAIN ST, GATESVILLE		-97.732248	GASOLINE	3/2/2017	1B/L2	E,Q
CORYELL	WPD/MSW		CITY OF COPPERAS COVE LANDFILL (PRE-SUBTITLE D AND SUBTITLE D)	MSW01003	1 MI NE OF BOTS RANCH RD AND FM 2657 1000 FT N OF BOYS RANCH RD	31.071667	-97.905833	MW-8: METALS (ARSENIC); VOCS (ACETONE; TOLUENE)	1/16/2014	2B/L2	
CORYELL	WPD/MSW		FORT HOOD LANDFILL (PRE- SUBTITLE D AND SUBTITLE D)	MSW01866	INTERSECTION OF TURKEY RUN RD AND BASE RD 2.6 MI N OF US HWY 190 OVERPASS	31.158333	-97.833333			-/L2	
CROSBY	REM/PST		ALLSUPS 12	116134	502 W MAIN ST, CROSBYTON	33.66028	-101.24327	UNKNOWN	9/22/2003	2/L2	E,Q
DALLAM	REM/PST		DALHART CONSUMERS FUEL	115218	N HWY 87, DALHART	36.0680437	-102.52422141	UNKNOWN	7/13/2001	2/L2	E,Q

COUNTY	NEV DIVISION CAS		FILE NUMBER	LOCATION	-	LONGITUDE	CONTAMINATION DESCRIPTION	DATE	ENF/ACT STATUS	DATA QUALITY §5.236
DALLAM	REM/PST	DALHART MUNICIPAL WATER WELL	118252	WASHBURN ST, DALHART	36.06787272	-102.53139755	UNKNOWN	3/11/2010	5B/L2	E,Q
DALLAM	REM/PST	DALHART STATION 1	112159	N US HIGHWAY 87, DALHART	36.06846775	-102.5259576	UNKNOWN	3/12/1997	5B/L2	E,Q
DALLAM	REM/PST	FORMER HILLTOP CITGO	115152	701 CHICAGO ST, DALHART		-102.523546	UNKNOWN	5/3/2001	5B/L2	E,Q
DALLAS	REM/CA	ASHLAND CHEMICAL GARLAND	32371	3101 WOOD DR, GARLAND		-96.67607168	CHLORINATED SOLVENTS, PETROLEUM (BTEX)	1/1/2017	1B/L2	E
DALLAS	REM/CA	BYRD PROPERTIES	T3009	SW CORNER OF GRAND AVE & MALCOM X BLVD, DALLAS	32.771717	-96.772042	VOCS, METALS	5/3/2012	4A/L2	E; Q
DALLAS	REM/CA	CALDERON PROPERTY	T3172	2611 N AKARD ST, DALLAS	32.791603	-96.80792	OTHER	7/31/2014	1A/L2	E
DALLAS	REM/CA	DALLAS AREA RAPID TRANSIT OAK LAWN AVE DALLAS	84526	3021 OAK LN, DALLAS		-96.77290812	CHLORINATED SOLVENTS	3/12/1992	0B/L2	E
DALLAS	REM/CA	DALLAS FORT WORTH INTERNATIONAL AIRPORT DFW AIRPORT	72593	3200 E AIRFIELD DR, DFW AIRPORT	32.87481046	-97.0145206	ТРН	3/6/2000	3B/L2	E
DALLAS	REM/CA	DALLAS NAVAL AIR STATION DALLAS	65033	8100 W JEFFERSON BLVD, DALLAS	32.740498	-96.955779	PETROLEUM (BTEX), CHLORINATEI SOLVENTS, TPH, VOCS, PFAS	0 7/18/1986	3A/L2	E; Q; V3
DALLAS	REM/CA	DAL-TILE DALLAS MANUFACTURING	37369	7834 C F HAWN FWY, DALLAS	32.71667	-96.68722	METALS	4/1/1991	0A/L2	E
DALLAS	REM/CA	DART BUTLER STREET PROPERTY	T1802	2537 BUTLER ST, DALLAS		-96.83310274	VOCS	3/29/2005	0A/L2	E;Q
DALLAS	REM/CA *	DFW AIRPORT TERMINAL B GATE 29	T3441	2400 AVIATION DR, DFW AIRPORT		-97.04397776	OTHER	9/12/2018	2A/L2	E
DALLAS	REM/CA	DIXIE METALS DALLAS	30136	3030 MCGOWAN ST, DALLAS	32.7377	-96.7808	METALS	8/19/1992	3B/L2	E;Q
DALLAS	REM/CA *	ELIM INDUSTRIES	T2323	4412 E JEFFERSON ST, GRAND PRAIRIE		-96.92755931	METALS, TPH	12/3/2008	2A/L2	E
DALLAS DALLAS	REM/CA * REM/CA	EXPLORER PIPELINE IRVING FORMER DALCO SOLVENTS	T1994 T3201	5100 BLOCK OF RIVERSIDE, IRVING 2613 NATIONAL PL, GARLAND		-96.92639848 -96.67122149	PETROLEUM (BTEX) CHLORINATED SOLVENTS	9/12/2001	0B/L2 1A/L2	E
DALLAS	REM/CA	KAYCO COMPOSITES	35004	2013 NATIONAL PL, GARLAND 205 N BAGDAD RD, GRAND PRAIRIE	32.88469563	-96.97028	VOCS	5/26/2015 7/1/2000	0A/L2	F
DALLAS	REM/CA	LANE CONTAINER DALLAS	39407	11180 DENTON DR, DALLAS		-96.8850814	TPH, VOCS	10/17/1990		E;Q
DALLAS	REM/CA	MOBIL 1 LUBE EXPRESS 619	T3358	2214 N TOWN EAST BLVD, MESQUITE		-96.63489133	VOCS	6/12/2017	2A/L2	E E
DALLAS	REM/CA	MOBIL TECHNOLOGY	80636	3000 PEGASUS PARK DR, DALLAS		-96.8600689	METALS	1/7/2015	0A/L2	E
DALLAS	REM/CA	MOUNTAIN CREEK INDUSTRIAL CENTER	31268	9314 W JEFFERSON BLVD, DALLAS	32.7438966	-96.9824972	METALS, VOCS, CHLORINATED SOLVENTS	1/11/1994	3A/L2	E; Q; V3
DALLAS	REM/CA	MURDOCK MACHINE & ENGINEERING IRVING	30743	5100 W AIRPORT FWY, IRVING	32.8351989	-97.026289	CHLORINATED SOLVENTS	2/2/1999	0A/L2	E
DALLAS	REM/CA *	NEW PINKSTON HIGH SCHOOL	T3437	3719 GREENLEAF ST, DALLAS	32.7877987	-96.86571766	METALS	7/2/2018	2A/L2	E
DALLAS	REM/CA	PLEASANT RUN LANDFILL	39971	2000 E PLEASANT RUN RD, WILMER	32.6247466	-96.6559923	METALS	5/7/1997	0A/L2	E; Q
DALLAS	REM/CA	STOP N GO MARKETS 506	T3181	9834 BROCKBANK DR, DALLAS	32.873113	-96.874429	VOCS, PETROLEUM (BTEX)	11/21/2014	0A/L2	E
DALLAS	REM/CA	TERIS DBA HEAT TREATMENT SERVICES	50029	4528 SINGLETON BLVD, DALLAS	32.77742219	-96.89416676	VOCS, METALS	11/5/1999	3A/L2	E
DALLAS	REM/CA	TOWN & COUNTRY CLEANERS	55312	11834 INWOOD RD, DALLAS		-96.81802173	CHLORINATED SOLVENTS	2/4/2002	2A/L2	E
DALLAS	REM/CA	UNIVAR USA	31657	4707 ALPHA RD, DALLAS		-96.82967319	VOCS, CHLORINATED SOLVENTS	1/1/1997	3B/L2	E; Q; V3
DALLAS	REM/CA	WEST DALLAS NORTH TEXAS GRAND PRAIRIE	52070	509 IDLEWILD RD, GRAND PRAIRIE	32.7394	-96.9529	METALS	10/14/1991	2A/L2	E; Q
DALLAS	REM/DCRP	B&B CLEANERS	DC0131	1105 E MAIN ST		-96.99086698	CHLORINATED SOLVENTS	8/31/2007	5B/L2	
DALLAS	REM/DCRP	BELTLINE VENTURES SHOPPING	DC0037	2717 EAST BELTLINE RD, DALLAS		-96.85931798	CHLORINATED SOLVENTS	6/11/2001	5B/L2	E
DALLAS	REM/DCRP	BLUE RIBBON CLEANERS AND LAUNDARY	DC0063	102-110 NORTH CEDAR RIDGE DR, DUNCANVILLE		-96.92516198	CHLORINATED SOLVENTS	11/2/2005	5B/L2	E
DALLAS	REM/DCRP	BROADWAY CREEK SHOPPING CENTER	DC0244	6501 DUCK CREEK DR, GARLAND			CHLORINATED SOLVENTS	10/29/2013		
DALLAS	REM/DCRP	COMET CLEANERS	DC0223	12817 PRESTON RD STE 121, DALLAS		-96.8044875	CHLORINATED SOLVENTS	1/23/1996	5B/L2	E
DALLAS	REM/DCRP	COMO CLEANERS	DC0267	16601 ADDISON RD, STE 101, ADDISON		-96.83111208	CHLORINATED SOLVENTS	8/6/2015	5B/L2	
DALLAS	REM/DCRP	CORRIGAN'S PROPERTIES	DC0020	4222 OAK LAWN AVENUE, DALLAS		-96.80197888	CHLORINATED SOLVENTS	8/1/2001	5B/L2	-
DALLAS	REM/DCRP	COUNTRY CLUB CLEANERS	DC0042	2901 VALLEY VIEW LANE, DALLAS		-96.88081398	CHLORINATED SOLVENTS	10/23/1998		E
DALLAS DALLAS	REM/DCRP REM/DCRP	CRAFTSMAN CLEANERS DRY CLEAN SUPER CENTER	DC0214 DC0293	303 SPRING CREEK VILLAGE, DALLAS 8547 S HAMPTON RD, DALLAS		-96.77071499 -96.8576498	CHLORINATED SOLVENTS CHLORINATED SOLVENTS	12/3/2010 4/28/2017	5B/L2 5B/L2	E
DALLAS	REM/DCRP	EASTGATE ONE HOUR MARTINIZING	DC0293 DC0043	4525 SATURN RD, GARLAND		-96.64884598	CHLORINATED SOLVENTS CHLORINATED SOLVENTS	4/28/2017 10/1/2002	5B/L2 5B/L2	E
DALLAS	REM/DCRP *	FASHION PARK CLEANERS	DC0313	500 N GALLOWAY AVE, STE 30, MESQUITE		-96.59832678	CHLORINATED SOLVENTS	8/7/2018	5B/L2	E
DALLAS	REM/DCRP	FMR CONTINENTAL CLEANERS	DC0062	3333 W CAMP WISDOM RD, DALLAS	32 66310338	-96.87557979	CHLORINATED SOLVENTS	3/16/2006	5B/L2	E
DALLAS	REM/DCRP	FMR DRY CLEANER	DC0280	10610 GARLAND RD, DALLAS		-96.68954131	CHLORINATED SOLVENTS	6/27/2016	5B/L2	E
DALLAS	REM/DCRP *	FMR DRY CLEANER LEASE SPACE	DC0280 DC0308	4812 BRYAN ST, DALLAS		-96.77369688	CHLORINATED SOLVENTS	7/25/2018	5B/L2	E
DALLAS	REM/DCRP	FMR DRY CLEANER SUPER CENTER	DC0200	2130 NORTH BELTLINE RD		-96.59522326	CHLORINATED SOLVENTS	11/1/2009	5B/L2	-
DALLAS	REM/DCRP	FMR GAINES CLEANERS	DC0146	2450 JOE FIELD RD		-96.89584027	CHLORINATED SOLVENTS	2/19/2008	5B/L2	E
DALLAS	REM/DCRP	FMR NEWSOME DRY CLEANING & LAUNDRY	DC0107	901 EAST IRVING BLVD, IRVING		-96.93642998	CHLORINATED SOLVENTS	2/5/2001	5B/L2	Ē
DALLAS	REM/DCRP	FORMER CARROLLTON CLEANERS	DC0084	1108 JOSEY RD, CARROLLTON	32.95558705	-96.88966698	CHLORINATED SOLVENTS	7/27/2006	5B/L2	
DALLAS	REM/DCRP	FORMER COWBOY CLEANERS	DC0159	1115 COKER ST		-96.96011198	CHLORINATED SOLVENTS	6/26/2008	5B/L2	
DALLAS	REM/DCRP	FORMER DYNASTY CLEANERS	DC0130	101 NORTH GARLAND AVENUE	32.91252405	-96.64841498	CHLORINATED SOLVENTS	8/28/2007	5B/L2	
DALLAS	REM/DCRP	FORMER HOLIDAY CLEANING AND	DC0160	5712 LOVERS LANE	32.85059405	-96.76926198	CHLORINATED SOLVENTS	5/22/2009	5B/L2	E
		LAUNDRY								
				TOPO 10						

					TEXAS COMMISSION ON ENVIRONMENTA	L QUALITY					DATA
COUNTY	NE DIVISION CA		FILE NAME	FILE NUMBER	LOCATION	LATITUDE	LONGITUDE	CONTAMINATION DESCRIPTION	DATE	ENF/ACT STATUS	DATA QUALITY §5.236
DALLAS	REM/DCRP		FORMER JACKSON CLEANERS	DC0186	3407 HUDNALL	32.82646405	-96.82373598	CHLORINATED SOLVENTS	8/19/1992	5B/L2	E
DALLAS	REM/DCRP		FORMER MANHATTAN CLEANERS	DC0110	11909 PRESTON RD		-96.80475698	CHLORINATED SOLVENTS	4/27/2000	5B/L2	
DALLAS	REM/DCRP *		LAVON CLEANERS	DC0311	3046 LAVON DR STE 105, GARLAND		-96.62076311	CHLORINATED SOLVENTS	8/9/2018	5B/L2	E
DALLAS DALLAS	REM/DCRP REM/DCRP		LONE STAR CLEANERS MACKLIN CLEANERS	DC0046 DC0269	14999 PRESTON RD, DALLAS 2802 N HENDERSON AVE, DALLAS	32.95194405 32.819649	-96.80443898 -96.783488	CHLORINATED SOLVENTS CHLORINATED SOLVENTS	10/21/2005 11/4/2015	5B/L2 5B/L2	E
DALLAS	REM/DCRP		MARTINS DRY CLEAN EXPRESS	DC0153	155 HOWELL ST		-96.82029598	CHLORINATED SOLVENTS	5/1/2008	5B/L2	F
DALLAS	REM/DCRP		MERCURY CLEANERS	DC0290	1044 W CAMP WISDOM RD, DALLAS		-96.83927866	CHLORINATED SOLVENTS	3/31/2017	5B/L2	F
DALLAS	REM/DCRP		ONE HOUR MARTINIZING	DC0294	101 S COIT RD, STE 8, RICHARDSON		-96.76734992	CHLORINATED SOLVENTS	5/22/2017	5B/L2	E
DALLAS	REM/DCRP *		ONE HOUR MARTINIZING 12	DC0305	2030 W GRAUWYLER RD, IRVING		-96.97339511	CHLORINATED SOLVENTS	6/15/2018	5B/L2	E
DALLAS	REM/DCRP *		ONE HOUR MARTINIZING 5	DC0302	2329 W SHADY GROVE RD, IRVING		-96.97564586	CHLORINATED SOLVENTS	1/10/2018	5B/L2	E
DALLAS	REM/DCRP		POLO DRY CLEANING & LAUNDRY	DC0231	18900 DALLAS PKWY STE 100, DALLAS		-96.82799197 -96.85763098	CHLORINATED SOLVENTS	2/24/2011	5B/L2	r.
DALLAS DALLAS	REM/DCRP REM/DCRP		POSH CLEANERS PREMIUM CLEANERS	DC0034 DC0061	10031 MARCH LANE, DALLAS 2217 MARSH LANE, CARROLLTON		-96.85634798	CHLORINATED SOLVENTS CHLORINATED SOLVENTS	8/5/2005 2/16/2006	5B/L2 5B/L2	E
DALLAS	REM/DCRP		ROYAL CLEANERS	DC0285	8250 ABRAMS RD, DALLAS		-96.74059556	CHLORINATED SOLVENTS	11/22/2016	5B/L2	E
DALLAS	REM/DCRP		WALNUT ONE HOUR CLEANERS	DC0094	2947 WALNUT HILL LANE, DALLAS		-96.87897598	CHLORINATED SOLVENTS	9/11/2006	5B/L2	-
DALLAS	REM/PST		7 ELEVEN 17858	116117	1325 E JEFFERSON ST, GRAND PRAIRIE		-96.98801395	UNKNOWN	1/16/2004	2/L2	E,Q
DALLAS	REM/PST		7 ELEVEN STORE 20947	119745	4901 GUS THOMASSON RD, MESQUITE		-96.65458387	GASOLINE, DIESEL	4/22/2015	2/L2	E,Q
DALLAS	REM/PST		7 ELEVEN STORE 22904	120185	1500 N HAMPTON RD, DESOTO		-96.85680954	GASOLINE	1/27/2017	2/L2	E,Q
DALLAS	REM/PST *	×	7 ELEVEN STORE 23379	120465	7037 LAKE JUNE AND JIM MILLER,	32./34/019/	-96.70044714	UNKNOWN	10/5/2017	1B/L2	E,Q
DALLAS	REM/PST *	*	7 ELEVEN STORE 24092	120544	DALLAS 9750 KINGSLEY RD, DALLAS	32 87872362	-96.71838426	UNKNOWN	5/19/2017	2/L2	E,Q
DALLAS	REM/PST		7 ELEVEN STORE 24092 7 ELEVEN STORE 26235	119987	2318 N GALLOWAY AVE, MESQUITE		-96.61124295	GASOLINE	2/8/2016	2/L2 2/L2	E,Q
DALLAS	REM/PST		7 ELEVEN STORE 26376	119778	3401 N STORY RD, IRVING		-96.9760518	GASOLINE	11/7/2014	2/L2	E,Q
DALLAS	REM/PST		AA STAR FOOD MART	120361	102 E BELT LINE RD, CEDAR HILL	32.58967194	-96.942219	GASOLINE	9/22/2017	2/L2	E,Q
DALLAS	REM/PST		ABANDONED METROPOLITAN	116461	4121 METROPOLITAN, DALLAS		-96.7503051	UNKNOWN	2/28/2005	1B/L2	E,Q
DALLAS	REM/PST		AT MEX CONVENIENCE STORE	119989	225 NE 10TH ST, GRAND PRAIRIE		-96.99256564	GASOLINE	6/14/2016	2/L2	E,Q
DALLAS DALLAS	REM/PST * REM/PST *		AT SYSTEMS SOUTHWEST INC CENTRAL TRANSPORT	117859 118974	2311 MEDICAL DISTRICT DR, DALLAS 4500 IRVING BLVD, DALLAS	32.8131178 32.807404	-96.8311946 -96.894342	UNKNOWN UNKNOWN	7/29/2008 8/27/2012	2/L2 1B/L2	E,Q E,Q
DALLAS	REM/PST		CHARLIES AUTOMOTIVE	112993	900 E GRAUWYLER RD, IRVING	32.82946	-96.93524	GASOLINE, DIESEL, WASTE OIL	2/3/1998	5B/L2	E,Q
DALLAS	REM/PST		CHEVRON FUEL TOWN	118757	8000 GREAT TRINITY FOREST WAY, DALLAS		-96.68487716	GASOLINE	12/8/2011	2/L2	E,Q
DALLAS	REM/PST *	*	CIRCLE K 2706113	120191	5527 E R L THORNTON FWY, DALLAS	32 7923021	-96.74689217	GASOLINE	1/10/2016	2/L2	E,Q
DALLAS	REM/PST		CIRCLE S FOOD STOP 1	119894	1400 ROCK ISLAND RD, IRVING		-96.96311301	DIESEL, GASOLINE	12/17/2015	2/L2	E,Q
DALLAS	REM/PST			118896	4127 ELM ST, DALLAS	32.791075	-96.771044	UNKNOWN	4/18/2012	2/L2	E,Q
DALLAS	REM/PST *		EMILYS GROCERY	116812	1818 METROPOLITAN AVE, DALLAS	32.757689	-96.768865	UNKNOWN	2/8/2006	2/L2	E,Q
DALLAS	REM/PST		EXTREME AUTO CARE	120163	2520 E BELT LINE RD, CARROLLTON	32.953133	-96.871224	GASOLINE	8/13/2016	2/L2	E,Q
DALLAS	REM/PST *		EXXON AT FOREST WEBB	120374	3082 FOREST LN, DALLAS		-96.87290505	GASOLINE	10/23/2017	2/L2	E,Q
DALLAS DALLAS	REM/PST * REM/PST *		EZ MART 486 FEDEX FREIGHT	120485 120542	4102 BOBTOWN RD, GARLAND 3100 S BELT LINE RD, IRVING		-96.56916057 -96.9905275	UNKNOWN UNKNOWN	3/12/2018 3/8/2018	2/L2 2/L2	E,Q E,Q Y
DALLAS	REM/PST		FIRE STATION 1	100260	2535 VALLEY VIEW LN, FARMERS	32.92414	-96.89545	DIESEL, GASOLINE	9/9/1991	5B/L2	E,Q
DALLAS	REM/PST *		FORMER BUDGET RENT A CAR SOUTH		BRANCH 3080 CARBON RD, DFW AIRPORT		-97.03652511	UNKNOWN	4/12/2018	2/L2	E,Q
			FACILITY								, –
DALLAS DALLAS	REM/PST REM/PST		FORMER CHEVRON 60163828 FORMER DALFORT AEROSPACE	97465 118184	201 CORINTH ST, DALLAS 7701 LEMMON AVE, DALLAS	32.76024 32.8486248	-96.79424 -96.840971	GASOLINE UNKNOWN	12/6/1990 6/25/2009	2/L2 2/L2	E,Q E,Q
DALLAS	REM/PST *		FORMER DALFORT AEROSPACE	120413	2653 COMMERCE ST, DALLAS	32.8486248	-96.840971 -96.7841203	UNKNOWN	6/25/2009 12/14/2017	2/L2 2/L2	E,Q E,Q
			STATION								
DALLAS DALLAS	REM/PST REM/PST			114544 118005	1215 W SHADY GROVE RD, IRVING 4230 S 2ND AVE, DALLAS	32.80127	-96.96025 -96.74907964	GASOLINE UNKNOWN	3/25/1999	2/L2 5B/L2	E,Q E,Q
DALLAS DALLAS	REM/PST REM/PST		FORMER SERVICE STATION FORMER SOUTHLAND 24117	107843	4230 S 2ND AVE, DALLAS 8001 LEMMON AVE, DALLAS		-96.8426214	AV-GAS	5/1/2000 10/12/1993	5B/L2 2D/L2	E,Q E,Q
DALLAS	REM/PST		FORMER TEXIMAR TEXACO	91399	2525 VALLEY VIEW LN, FARMERS BRANCH	32.924114	-96.895152	GASOLINE	7/21/1987	5B/L2	E,Q
DALLAS	REM/PST		FUEL TOWN	120161	2201 W NORTHWEST HWY, DALLAS	32.8648024	-96.8988979	DIESEL, GASOLINE	11/4/2016	2/L2	E,Q
DALLAS	REM/PST		GHOST TANKS SINGLETON BLVD	119968	717 SINGLETON BLVD, DALLAS		-96.83544008	GASOLINE	3/9/2016	2/L2	E,Q
DALLAS	REM/PST		GRAND PRAIRIE SERVICE CENTER	120144	1821 W FREEWAY ST, GRAND PRAIRIE		-97.0212925	GASOLINE	11/11/2016	2/L2	E,Q
DALLAS	REM/PST *		GUERREROS TIRE SHOP	118543	2976 S WALTON WALKER BLVD, DALLAS		-96.90785662	UNKNOWN	2/15/2011	2/L2	E,Q
DALLAS	REM/PST		IRVING BLVD TEXACO	119737	2899 IRVING BLVD, DALLAS		-96.85052929	GASOLINE	1/9/2015	2/L2	E,Q
DALLAS DALLAS	REM/PST REM/PST		KNOX SUPER STOP KWIKWAY FOOD STORE	115329 120186	2221 IRVING BLVD, DALLAS 1004 W CAMP WISDOM RD, DALLAS	32.79553	-96.8331 -96.83843665	UNKNOWN GASOLINE	1/7/2002 3/6/2017	2/L2 2/L2	E,Q E,Q
DALLAS	REM/PST		LAKE JUNE FINA	119552	12600 LAKE JUNE RD, BALCH SPRINGS		-96.61093392	DIESEL	10/7/2014	2/L2 2/L2	E,Q
DALLAS	REM/PST *		LOVES COUNTRY STORE 294	120547	8800 S POLK ST, DALLAS		-96.83941182	UNKNOWN	5/4/2018	2/L2 2/L2	E,Q
DALLAS	REM/PST		MCBRIDE ELECTRIC	112368	1039 N WALTON WALKER BLVD, IRVING	32.82462	-96.92019	UNKNOWN	6/11/1997	2/L2	E,Q
DALLAS	REM/PST		MOBIL STATION	113055	3800 ELSIE FAYE HEGGINS ST, DALLAS	32.7643	-96.74278	GASOLINE	3/23/1998	5B/L2	E,Q
DALLAS	REM/PST *		MURPHY USA 6548	120619	13729 N CENTRAL EXPY, DALLAS		-96.75259364	UNKNOWN	8/7/2018	1B/L2	E,Q
DALLAS DALLAS	REM/PST * REM/PST		N L SCHUTTE FOUNDATION DRILLING ONE STOP 58	120431 117930	10606 SPANGLER RD, DALLAS 2350 WALNUT HILL LN, DALLAS	32.87185036 32.8807018	-96.91141446	UNKNOWN UNKNOWN	12/14/2017 8/13/2008	2/L2 1B/L2	E,Q E,Q
DALLAS	REM/PST REM/PST		PLAN B MECHANICAL CONTROL	119679	2350 WALNUT HILL LN, DALLAS 2825 STOREY LN, DALLAS		-96.87694641	GASOLINE	2/13/2008	2/L2	E,Q E,Q
DALLAJ	ALW/I JI		TEAM DIMEGNANTOAL CONTROL		ZOZS STORET LN, DALLAS	52.00100071	20.07074041	GROOEINE	2/15/2015	21 22	2,0

				TEXAS COMMISSION ON ENVIRONMENTA	AL QUALITY					
COUNTY	NEW DIVISION CASE		FILE NUMBER	LOCATION	LATITUDE	LONGITUDE	CONTAMINATION DESCRIPTION	DATE	ENF/ACT STATUS	DATA QUALITY §5.236
DALLAS	REM/PST	POBLANOS TIRE SHOP	119430	1502 ROCK ISLAND RD, IRVING	32.814986	-96.963832	GASOLINE	3/26/2014	2/L2	E,Q
DALLAS	REM/PST	PROPOSED DOLLAR GENERAL	118489	3303 SOUTHERN OAKS BLVD, DALLAS		-96.77578613	UNKNOWN	1/21/2011	2/L2	E,Q
DALLAS	REM/PST	QUICK FILL CONVENIENCE STORE	97016	6541 SKILLMAN ST, DALLAS	32.865874	-96.742894	GASOLINE	8/29/1990	2/L2	E,Q
DALLAS	REM/PST *	RACETRAC 472	120122	1100 W BELT LINE RD, CARROLLTON		-96.9088873	GASOLINE	10/21/2016	2/L2	E,Q
DALLAS DALLAS	REM/PST * REM/PST	RACETRAC 725 RACETRAC 969	120443 120198	1015 GROSS RD, MESQUITE		-96.62140147 -96.92304597		2/8/2018	1B/L2 2/L2	E,Q
DALLAS	REM/PST REM/PST	RACETRAC 969 RAY BROCK OLD TEXACO	117058	6011 W DAVIS ST, DALLAS 2743 CEDAR CREST BLVD, DALLAS		-96.789101	GASOLINE, DIESEL UNKNOWN	3/7/2017 5/18/2006	2/L2 5B/L2	E,Q E,Q
DALLAS	REM/PST	ROAD AND BRIDGE 3	120145	1506 E LANGDON RD, DALLAS		-96.71748262	DIESEL, GASOLINE	12/6/2016	2/L2	E,Q
DALLAS	REM/PST	ROYAL CAR WASH	118603	1511 N TOWN EAST BLVD, MESQUITE		-96.61939293	UNKNOWN	2/3/2009	2/L2 2/L2	E,Q
DALLAS	REM/PST	SAVE WAY	117912	1802 SE 14TH ST, GRAND PRAIRIE	32.72044	-96.98569	UNKNOWN	4/23/2007	2/L2	E,Q
DALLAS	REM/PST	SIGMOR 765	114062	106 S FITZHUGH AVE, DALLAS	32.7950267	-96.7631789	GASOLINE	12/21/1998	5B/L2	E,Q
DALLAS	REM/PST *	SNAPPYS 3	120378	421 W LAWSON RD, DALLAS		-96.5791519	GASOLINE	9/21/2017	2/L2	E,Q
DALLAS	REM/PST	STOP N GO 2268	117477	3434 WEBB CHAPEL EXT, DALLAS		-96.86482	UNKNOWN	10/15/2007	2/L2	E,Q
DALLAS	REM/PST *	TECTCO STORE 646 AAC 105 EXXON	120399	14106 DALLAS PKWY, DALLAS		-96.82150522	GASOLINE	11/16/2017	2/L2	E,Q
DALLAS	REM/PST	TETCO 748	116901	2525 N JOSEY LN, CARROLLTON	32.9845	-96.89055	UNKNOWN	6/26/2006	1B/L2	E,Q
DALLAS	REM/PST	TEXACO FOOD MART	117967	12950 COIT RD, DALLAS	32.92307	-96.76861	UNKNOWN	11/19/2008	2/L2	E,Q
DALLAS DALLAS	REM/PST REM/PST *	VITESSE AVIATION SERVICES WALLACE PUMP STATION	118076 120293	8350 DENTON DR, DALLAS		-96.856994 -96.62417204	UNKNOWN DIESEL	4/30/2009 3/27/2017	2/L2 1B/L2	E,Q E,Q
DALLAS	REM/PS1 REM/SF	BIO-ECOLOGY SYSTEMS INC	SUP025	700 WALLACE DR, GARLAND 4100 E JEFFERSON ST, GRAND PRAIRIE		-96.93638611	METALS	12/30/1982	5B/L2	E, Q, V3
DALLAS	REM/SF	DELFASCO FORGE DIVISION	SUP180	114 NE 28TH STREET, GRAND PRAIRIE		-96.96303806	TCE, 1,1-DCE, VINYL CHLORIDE	9/25/2003	5A/L2	E, Q, V3
DALLAS	REM/SF	LANE PLATING WORKS INC	SUP179	5322 BONNIE VIEW RD, DALLAS		-96.76951413	CHROMIUM, HEXAVALENT CHROMIUM	2/24/2016	5A/L2	E, Q, V3
DALLAS	REM/VC	1005 S LAMAR ST & 1000 S AUSTIN ST	2737	1005 S LAMAR ST & 1000 S AUSTIN ST, DALLAS	32.769919	-96.799156	SVOCS, HEAVY METALS	5/28/2015		E
DALLAS	REM/VC	1255 CHAMPION CIRCLE	2834	1255 CHAMPION CIR, CARROLLTON		-96.91140708	CHLORINATED SOLVENTS, CHLORINATED SOLVENTS	9/12/2016	0B/L2	E
DALLAS DALLAS	REM/VC REM/VC	12895 JOSEY LANE 1400 N WESTMORELAND RD AND 2841 REMOND DR	2708 2903	12895 JOSEY LN, FARMERS BRANCH 1400 N WESTMORELAND RD AND 2841 REMOND DR. DALLAS		-96.88279743 -96.87190576	CHLORINATED SOLVENTS METALS, TPH	8/27/2014 9/23/2016	0B/L2 0B/L2	E E
DALLAS	REM/VC	1615 /1621 DRAGON STREET PROPERTY	2616	1621 DRAGON ST, DALLAS	32.793069	-96.821134	METALS, VOCS	10/8/2013	0B/L2	E
DALLAS	REM/VC	2011 RECORD CROSSING ROAD PROPERTY	2376	2011 RECORD CROSSING RD, DALLAS	32.81812361	-96.84678029	METALS, TPH, VOCS	2/4/2011	0B/L2	E
DALLAS	REM/VC		2895	2121 IRVING BLVD, DALLAS		-96.83171065	METALS, VOCS, CHLORINATED SOLVENTS, TPH	7/19/2017		E
DALLAS	REM/VC REM/VC	2128 HAWES AVENUE	2892	2128 HAWES AVE, DALLAS		-96.85023306	CHLORINATED SOLVENTS, TPH, VOCS	6/26/2017	0B/L2	E
DALLAS	REM/VC	2221 WEST MOCKINGBIRD LANE 2615 SPUR 482	2893 2714	2221 W MOCKINGBIRD LN, DALLAS 2615 SPUR 482, IRVING	32.82582991	-96.84888242 -96.9019	CHLORINATED SOLVENTS, TPH, VOCS PETROLEUM (BTEX)	6/26/2017 1/22/2015	0B/L2 0B/L2	E
DALLAS	REM/VC	2625 ELM STREET	2488	2625 ELM ST, DALLAS		-96.78538533	SVOCS, TPH, VOCS	5/1/2012	0B/L2	E
DALLAS	REM/VC	3700 PIPESTONE ROAD	1386	3700 PIPESTONE RD, DALLAS		-96.883281	VOCS, SVOCS, TPH	9/4/2001	0B/L2	E
DALLAS	REM/VC *	4040 FOREST LANE FORMER CONCRETE PIT	2943	4040 FOREST LN, GARLAND	32.90705018		ТРН	6/15/2018	0B/L2	Ē
DALLAS	REM/VC	501-517 S HILL AVENUE PROPERTIES		501 503 509 513 517 S HILL AVENUE, DALLAS		-96.769166	CHLORINATED SOLVENTS	5/28/2015	0B/L2	E
DALLAS	REM/VC	6114 FOREST PARK ROAD	2251	6114 FOREST PARK RD, DALLAS		-96.84199686	TPH, METALS, SVOCS	2/20/2009		E
DALLAS DALLAS	REM/VC REM/VC *	6124 DENTON DRIVE 7901 JOHN W CARPENTER FREEWAY	2754 2975	6124 DENTON DR, DALLAS 7901 JOHN W CARPENTER FWY, DALLAS		-96.8372839 -96.87510043	CHLORINATED SOLVENTS METALS	6/23/2015 7/16/2018	0B/L2 0B/L2	E
DALLAS	REM/VC	8020 DENTON DRIVE	2891	8020 DENTON DR, DALLAS		-96.85404596	CHLORINATED SOLVENTS.	7/18/2018	0B/L2 0B/L2	E
DALLAS	KEIW/ VG	SOZO DENTON DRIVE	2071	0020 DENTON DR, DALLAS	32.0400073	- /0.034043 /0	CHLORINATED SOLVENTS, TPH, VOCS	//10/2017	00/12	L
DALLAS	REM/VC *	8181 AMBASSADOR ROW SITE	2970	8181 AMBASSADOR ROW, DALLAS		-96.8794173	VOCS, CHLORINATED SOLVENTS	12/17/2018	0B/L2	E
DALLAS	REM/VC	8231 JOHN CARPENTER FREEWAY	2860	8231 JOHN CARPENTER FWY, DALLAS		-96.87714942	CHLORINATED SOLVENTS, VOCS	12/23/2016	0B/L2	E
DALLAS	REM/VC	9371 GARLAND ROAD	2787	9371 GARLAND RD, DALLAS		-96.70403245		12/18/2015	0B/L2	E
DALLAS	REM/VC	AMBASSADOR ROW	2730	8000 8120 AMBASSADOR ROW, DALLAS		-96.87689615	CHLORINATED SOLVENTS, METALS		0B/L2	E
DALLAS DALLAS	REM/VC REM/VC	AMBASSADOR ROW PROPERTY APPROX 17 ACRE FORMER UNION PACIFIC RAILROAD TRACT	2942 2608	7901 AMBASSADOR ROW, DALLAS 1240 SARGENT RD, DALLAS		-96.87688494 -96.780972	CHLORINATED SOLVENTS CHLORINATED SOLVENTS, METALS TPH	6/12/2018 , 8/28/2013	0B/L2 0B/L2	E
DALLAS	REM/VC	BANNER PLACE	2875	12660 AND 12770 COIT RD, DALLAS	32.92096808	-96.76885393	TPH, VOCS	12/29/2016	0B/L2	E
DALLAS	REM/VC *	BECKLEY AND OREGON PARCELS	2852	1902 1912 & 1916 N BECKLEY AVE AND 119 121 123 125 129 & 211 OREGON AVE, DALLAS		-96.82174991	vocs	8/15/2016	0B/L2	Ē
DALLAS	REM/VC *	BELTLINE LUNA SITE	2884	1515 COLLEGE AVE, CARROLLTON	32.95436389		METALS, VOCS	1/12/2017	0B/L2	E
DALLAS	REM/VC	BIBBENTUCKERS	2055	11741 PRESTON RD, DALLAS	32.90905197	-96.80456869	CHLORINATED SOLVENTS	5/3/2007	0B/L2	E

	NEW	1		TEXAS COMMISSION ON ENVIRONMENTA	AL QUALITY				ENF/ACT	DATA
COUNTY	DIVISION CASE		FILE NUMBER	LOCATION	LATITUDE	LONGITUDE	CONTAMINATION DESCRIPTION	DATE		QUALITY §5.236
DALLAS	REM/VC	BISHOP PARK PLAZA AND LOFT CONDOMINIUMS	1936	1220 N BISHOP AVE, DALLAS	32.75859159	-96.82556324	VOCS, CHLORINATED SOLVENTS, TPH. METALS	6/5/2006	0B/L2	E
DALLAS	REM/VC	CAMPBELL TAGGART BAKERY RESEAR	551	6211 LEMMON AVE, DALLAS	32.83370616	-96.83039683	CHLORINATED SOLVENTS	6/1/1992	0B/L2	Е
DALLAS	REM/VC	CENTRAL SERVICE CENTER	2901	3111 DAWSON ST, DALLAS		-96.77624249	CHLORINATED SOLVENTS, VOCS	3/24/2015	0B/L2	E
DALLAS	REM/VC	CHALK HILL TRAIL	2743	800 CHALK HILL RD 2900 S COCKRELL HILL RD 2300 GRAND AVE, DALLAS	32.728888	-96.898055	SVOCS	6/2/2015	0B/L2	Ē
DALLAS	REM/VC	CITY LIGHTS PROPERTY	2603	723 CANTEGRAL ST, DALLAS	32.788885	-96.790409	CHLORINATED SOLVENTS, TPH, VOCS	8/15/2013	0B/L2	E
DALLAS	REM/VC	COCKRELL TRACT - LOT E	2559	700 S STEMMONS FWY, DALLAS	32.770438	-96.80528579	VOCS, TPH, METALS	12/17/2012	0B/L2	F
DALLAS	REM/VC	COMET DRY CLEANERS	1473	12817 PRESTON RD STE 121, DALLAS	32.9233136	-96.80491732	CHLORINATED SOLVENTS, METALS VOCS, TPH		0B/L2	E
DALLAS	REM/VC	COMMERCE AND HENRY	2816	2700, 2712, AND 2718 COMMERCE ST, DALLAS	32.78275313	-96.78410736	VOCS	6/14/2016	0B/L2	E
DALLAS	REM/VC	COMMERCIAL PROPERTY	2784	3001 3011 3015 GASTON AVE AND 3014 3016 FLOYD ST, DALLAS	32.78871272	-96.78360155	TPH	12/4/2015	0B/L2	E
DALLAS	REM/VC	COMMERCIAL PROPERTY 11135 HARRY HINES BLVD	2513	11135 HARRY HINES BLVD, DALLAS	32.887674	-96.888843	CHLORINATED SOLVENTS, TPH, VOCS, SVOCS	8/16/2012	0B/L2	E
DALLAS	REM/VC	COMMONWEALTH CENTER	2318	3131, 3137, & 3141 IRVING BLVD, 3140 & 3160 COMMON, DALLAS	32.80864	-96.86437	METALS, VOCS, SVOCS	5/3/2010	0B/L2	E
DALLAS	REM/VC	COZOBEL SITE	2910	2019 VALLEY VIEW LN, FARMERS BRANCH	32.92299396	-96.91040254	CHLORINATED SOLVENTS	3/21/2018	0B/L2	E
DALLAS	REM/VC	DALLAS FLOODWAY PRAA	2717	1001 N WESTMORELAND RD & 200 W MOCKINGBIRD LN, DALLAS	32.79992642	-96.87433545	CHLORINATED SOLVENTS, CHLORINATED SOLVENTS, TPH	1/29/2015	0B/L2	E
DALLAS	REM/VC	DALLAS FREIGHTLINER 3040 IRVING BLVD	2634	3040 IRVING BLVD, DALLAS	32.806207	-96.860548	VOCS, SVOCS, METALS, TPH, PCBS	12/6/2013	0B/L2	E
DALLAS	REM/VC	DALLAS HOUSING AUTHORITY CENTRAL MAINTENANCE FACILITY	879	2075 W COMMERCE ST, DALLAS	32.773582	-96.855574	TPH, VOCS, CHLORINATED SOLVENTS, PETROLEUM (BTEX) PETROLEUM (BTEX)	11/25/1998 '	0B/L2	E
DALLAS	REM/VC	DALLAS LOGISTICS HUB FARM STAGING AREA	1950	1720 E BELT LINE RD, LANCASTER	32.587222	-96.723055	METALS, SVOCS, VOCS, PETROLEUM (BTEX), OTHER	7/12/2006	OB/L2	E
DALLAS DALLAS	REM/VC REM/VC	DALLAS TRAVEL CENTER DALLAS WEIR STREET	2135 1599	2614 BIG TOWN BLVD, MESQUITE 2627 WEIR ST, DALLAS	32.8 32.776106	-96.666666 -96.903058	CHLORINATED SOLVENTS CHLORINATED SOLVENTS, TPH, VOCS	1/18/2008 6/13/2003	0B/L2 0B/L2	E
DALLAS	REM/VC	DEEPWOOD & LOOP 12	1457	NO ADDRESS SOUTH OF LOOP 12 BETWEEN LONG ACRE RD AND S JIM MILLER RD LANDFILLS, DALLAS	32.70739293	-96.7054832	SVOCS, TPH, VOCS	4/24/2002	0B/L2	E
DALLAS	REM/VC	DFW NORTHEAST CARGO FREIGHT AREA	1460	STATE HWY 360 WEST HWY 183 SOUTH HWY 114 AND 121 N STATE HWY 161 E CARGO FREIGHT AREA NO ADDRESS, DALLAS	32.9144986	-97.01847768	CHLORINATED SOLVENTS, PETROLEUM (BTEX), TPH, METALS	4/30/2002	0B/L2	E
DALLAS	REM/VC	DUB THOMPSON LANDFILL	958	SWC BELT LINE AND LUNA ROAD ABANDONED LANDFILL, CARROLLTON	32.94944	-96.92194	TPH, VOCS, SVOCS, METALS, CHLORINATED SOLVENTS	4/20/1999	0B/L2	E
DALLAS	REM/VC *	EXTRA SPACE STORAGE 0628	2936	5431 LEMMON AVE, DALLAS	32.82733193	-96.82429842	CHLORINATED SOLVENTS, TPH, VOCS	12/10/2014	0B/L2	E
DALLAS	REM/VC	FAIRMONT HOTEL DALLAS	2576	1717 N AKARD ST, DALLAS	32.78588943	-96.80199992	CHLORINATED SOLVENTS	4/8/2013	0B/L2	E
DALLAS	REM/VC	FARMERS BRANCH SHOPPING CENTER	2707	2900 VALLEY VIEW LN, FARMERS BRANCH	32.9235	-96.8836	CHLORINATED SOLVENTS	8/27/2014	0B/L2	E
DALLAS	REM/VC	FEIZY PROPERTY	2644	1930 HI LINE DR, DALLAS	32.798073	-96.821872	CHLORINATED SOLVENTS, CHLORINATED SOLVENTS	1/21/2014	0B/L2	E
DALLAS	REM/VC *	FORMER CUBESMART SELF STORAGE	2956	1960 ALMA DR, PLANO	33.02552354	-96.71512441	CHLORINATED SOLVENTS	3/9/2018	0B/L2	E
DALLAS	REM/VC	FORMER DALLAS PLATING	2180	715 W DAVIS ST, DALLAS	32.749852	-96.834891	CHLORINATED SOLVENTS	6/30/2008	0B/L2	E
DALLAS	REM/VC	FORMER DELUXE CHECK FACILITY	1823	9125 VISCOUNT ROW, DALLAS	32.815	-96.89444	CHLORINATED SOLVENTS	5/16/2005	0B/L2	E
DALLAS	REM/VC	FORMER GNB-EXIDE BATTERY	2832	1880 VALLEY VIEW LN, FARMERS BRANCH	32.917939	-96.91128693	METALS	9/7/2016	0B/L2	E
DALLAS	REM/VC	FORMER HARVEYS RACQUET CLUB APARTMENTS	2620	3301 HUDNALL ST, DALLAS		-96.82540941	CHLORINATED SOLVENTS	10/22/2013	0B/L2	E
DALLAS	REM/VC	FORMER ONEAL FACILITY	2874	10848 LUNA RD, DALLAS	32.87844525	-96.91762132	VOCS	1/17/2017	0B/L2	E
DALLAS	REM/VC	FORMER STANDARD FIXTURES FACILITY	2920	913 POWHATTAN ST & 1218 1222 1226 S LAMAR ST, DALLAS	32.76917372	-96.79652064	METALS	5/22/2018	0B/L2	E
DALLAS	REM/VC	FORMER ZEP MANUFACTURING FACILITY	2906	8605 CARPENTER FWY, DALLAS		-96.88050662	CHLORINATED SOLVENTS	9/25/2017	0B/L2	E
DALLAS	REM/VC	FUTURE ADDISON TRANSIT CENTER	470	4801 ARAPAHO RD, ADDISON		-96.82919698	METALS, VOCS	2/19/1997	0B/L2	E
DALLAS	REM/VC	GALLOWAY CROSSING SHOPPING CENTER	2637	2110 N GALLOWAY AVE, MESQUITE	32.79359145	-96.6103922	CHLORINATED SOLVENTS	12/19/2013	0B/L2	E
DALLAS	REM/VC	GASTON AND HALL PROPERTY	2741	3301 GASTON AVE, DALLAS		-96.78223281	CHLORINATED SOLVENTS	4/16/2015	4A/L2	E
DALLAS	REM/VC	GOLD METAL RECYCLERS	2244	4305 S LAMAR ST, DALLAS		-96.76704354	METALS, TPH, SVOCS	1/12/2009	0B/L2	E
DALLAS	REM/VC	GRAPHICS ENGRAVING FACILITY	2696	1012 MCKINNEY AVE, DALLAS	32.78417	-96.80556	METALS, VOCS, SVOCS	10/17/2014	0B/L2	E
				TCEO - 15						

COUNTY	NEW DIVISION CASE		FILE NUMBER	LOCATION			CONTAMINATION DESCRIPTION		ENF/ACT STATUS	DATA QUALITY §5.236
DALLAS DALLAS	REM/VC * REM/VC	HERITAGE CROSSING	2939 2785	2051 W NORTHWEST HWY, DALLAS 439 AND 501 W 2ND ST 416 W IRVING BLVD 127 AND 129 OCONNOR RD, IRVING	32.81357982	-96.90677565 -96.95087287	TPH CHLORINATED SOLVENTS	9/26/2007 12/11/2015	0B/L2 0B/L2	E E
DALLAS	REM/VC	MANUFACTURING	1574	600 W BELT LINE RD, LANCASTER	32.58565	-96.765457	CHLORINATED SOLVENTS, VOCS	3/4/2003	0B/L2	E
DALLAS	REM/VC	INDEPENDENCE PLAZA	2309	1300 N TOWN EAST BLVD, MESQUITE		-96.61284819	CHLORINATED SOLVENTS	3/30/2010	0B/L2	E
DALLAS DALLAS	REM/VC REM/VC *	LAPINE TRUCKS AND TRAILERS LEMMON AVENUE CAR WASH	927 2934	511 W COMMERCE ST, DALLAS 5006 LEMMON AVE, DALLAS		-96.83213397 -96.81865786	CHLORINATED SOLVENTS, METALS CHLORINATED SOLVENTS	2/11/1999 11/28/2017	0B/L2 0B/L2	E
DALLAS	REM/VC	LOT 2, ARTISAN ADDITION	912	NWC JOSEY LANE/WINTERGREEN STREET VACANT LOT 1 ACRE, CARROLLTON	32.94167	-96.89111	METALS, PETROLEUM (BTEX), CHLORINATED SOLVENTS	1/21/1999	0B/L2	E
DALLAS DALLAS	REM/VC REM/VC	MACARTHUR PLAZA SHOPPING CENTER	2786 1878	5111 GREENVILLE AVE, DALLAS 1111 W AIRPORT FWY, IRVING	32.8384712		CHLORINATED SOLVENTS, VOCS CHLORINATED SOLVENTS	12/16/2015 12/19/2005	0B/L2 0B/L2	E
DALLAS	REM/VC		2725	1300 OAK LAWN AVE AKA 1636 N MARKET CENTER BLVD 1639 1615 1601 MARKET CENTER 1626-1630 & 1632-1644 IRVING BLVD 1212 OAK LAWN AVE, DALLAS	32.793333	-96.822222	METALS, OTHER, PAHS, PETROLEUM (BTEX)	3/13/2015		Ε
DALLAS	REM/VC		1089	1388 CRAMPTON ST, DALLAS	32.8	-96.85	PESTICIDES	12/2/1999	0B/L2	E
DALLAS	REM/VC	MEDIAN ENHANCEMENT	2597	138 W DAVIS ST, DALLAS	32.749192	-96.824385	METALS, VOCS	8/2/2013	0B/L2	E
DALLAS	REM/VC		2914	2440 WALNUT HILL LN, DALLAS		-96.89637081	OTHER, TPH, VOCS	12/1/2016	0B/L2	E
DALLAS DALLAS	REM/VC REM/VC	OATES SHOPPING CENTER PARK FOREST SHOPPING CENTER	761 608	4414 GUS THOMASSON RD, MESQUITE 3701 FOREST LN, DALLAS	32.8235795 32.91028	-96.64430046 -96.85389	CHLORINATED SOLVENTS CHLORINATED SOLVENTS	4/27/1998 9/12/1997	0B/L2 0B/L2	E
DALLAS	REM/VC		2550	2425 W NORTHWEST HWY, DALLAS	32.859615	-96.882455	CHLORINATED SOLVENTS, VOCS	2/4/2013	0B/L2 0B/L2	E
DALLAS	REM/VC		1903	3709 SIMPSON STUART RD, DALLAS	32.67613	-96.75933	VOCS	2/10/2006	0B/L2	E
DALLAS	REM/VC		703	970 N COIT RD, RICHARDSON		-96.76753267	VOCS	2/13/1998	0B/L2	E
DALLAS	REM/VC	RESTAURANT 3904	2865	3040 W MOCKINGBIRD LN, DALLAS	32.832	-96.839	METALS, TPH, VOCS, SVOCS	6/22/2016	0B/L2	E
DALLAS	REM/VC	QUEBECOR PRINTING WORLD COLOR DALLAS		4800 SPRING VALLEY RD, DALLAS	32.9387	-96.829	VOCS	4/8/2010	0B/L2	E
DALLAS	REM/VC	RAYTHEON INWOOD ROAD PROPERTIES	1083	3717 INWOOD RD, DALLAS	32.83194	-96.82806	VOCS	11/24/1999	0B/L2	E
DALLAS DALLAS	REM/VC REM/VC		2029 650	1200 S JUPITER RD, GARLAND 6000 LEMMON AVE, DALLAS	32.902222 32.831727	-96.681388 -96.827783	CHLORINATED SOLVENTS, VOCS CHLORINATED SOLVENTS	2/13/2007 11/12/1997	0B/L2 0B/L2	E
DALLAS	REM/VC		2558	777 SPORTS ST, DALLAS	32.831727	-96.80813	CHLORINATED SOLVENTS CHLORINATED SOLVENTS, METALS		OB/L2 OB/L2	E
DALLAS	REM/VC *		2926	202 208 220 226 232 300 N GREENVILLE			PAHS, SVOCS, TPH, VOCS TPH, VOCS	2/26/2018	0B/L2	E
DALLAS	REM/VC	CAMPUS ROCHESTER GAUGES INC	2443	AVE, RICHARDSON 11616 HARRY HINES BLVD, DALLAS	32.904722	-96.893611	CHLORINATED SOLVENTS, TPH,	10/26/2011	0B/L2	E
DALLAS	REM/VC *	ROCK & ROSS PROPERTY	2930	1705 N CARROLL AVE, DALLAS	32.80272241	-96.78096809	VOCS TPH, VOCS	3/22/2018	0B/L2	E
DALLAS	REM/VC	SEC CADIZ AND S HARWOOD	2844	905 AND 915 S HARWOOD & 922 PARK AVE, DALLAS	32.77710335		METALS, TPH	11/15/2016	0B/L2	E
DALLAS	REM/VC	SECOND HICKORY	2904	325 409 413 424 429 S 2ND AVE, DALLAS		-96.77377041	CHLORINATED SOLVENTS	6/28/2017	0B/L2	E
DALLAS DALLAS	REM/VC REM/VC		1552 2210	9759 FOREST LN, DALLAS 6000 E SOUTH LOOP 12, DALLAS	32.91043189 32.7583	-96.72010085 -96.72	CHLORINATED SOLVENTS, TPH METALS, SVOCS, VOCS,	1/7/2003 7/31/2008	0B/L2 0B/L2	E E
DALLAS	REM/VC	SOUTH LAMAR STREET PROPERTY	2328	4801, 5003, 5019, & 5029 S LAMAR ST, DALLAS	32.74465232	-96.76402784	CHLORINATED SOLVENTS METALS, VOCS	7/30/2010	0B/L2	E
DALLAS	REM/VC	SOUTHWEST AIRLINES	1612	2702 LOVE FIELD DR, DALLAS	32.84694	-96.85167	CHLORINATED SOLVENTS	7/24/2003	0B/L2	E
DALLAS	REM/VC		2807	903 SLOCUM ST, DALLAS	32.785706	-96.81408886	METALS, VOCS	4/27/2016	0B/L2	E
DALLAS	REM/VC	SUMMERS PLAZA	2765	3305-3321 W WALNUT HILL, IRVING	32.86564638	-96.99076627	CHLORINATED SOLVENTS	9/14/2015	0B/L2	E
DALLAS	REM/VC		2607	12789 AND 12801 MIDWAY RD AND 3902 4002 AND 4017 HARVEST HILL RD, DALLAS	32.922566	-96.839499	CHLORINATED SOLVENTS, TPH	8/28/2013	0B/L2	E
DALLAS	REM/VC		374	13500 N CENTRAL EXPY, DALLAS	32.930833	-96.755555	CHLORINATED SOLVENTS, VOCS	10/10/1996	0B/L2	E
DALLAS	REM/VC		683	8505 FOREST LN, DALLAS		-96.75408142	VOCS	1/28/1998	0B/L2	E
DALLAS	REM/VC		2705	302-354 SINGLETON BLVD 302-350 BEDFORD ST 2802 PASTOR ST, DALLAS		-96.829711	VOCS	11/12/2014	0B/L2	E
DALLAS	REM/VC	UNITED ELCHEM INDUSTRIES - 11517 REEDER RD	2236	11517 REEDER RD, DALLAS	32.90144612	-96.89636207	VOCS, METALS, CHLORINATED SOLVENTS	12/18/2008	0B/L2	E
				TCFO - 16						

				TEXAS COMMISSION ON ENVIRONMENTA	AL QUALITY				
COUNTY	NEW DIVISION CASE		FILE NUMBER	LOCATION	LATITUDE LONGITUDE	CONTAMINATION DESCRIPTION	DATE	ENF/ACT STATUS	DATA QUALITY §5.236
DALLAS DALLAS	REM/VC REM/VC	US TOP HAT CLEANERS VOGEL ALCOVE	1476 2253	2450 GUS THOMASSON RD, DALLAS NORTHERN CORNER OF GRIFFIN ST W AND S AKARD ST, DALLAS	32.83457717 -96.6738534 32.77286 -96.79466	CHLORINATED SOLVENTS VOCS, TPH	6/11/2002 3/4/2009	0B/L2 0B/L2	E
DALLAS	REM/VC	WILLOW BUILDING 3800	2629	3800 WILLOW ST, DALLAS	32.784502 -96.77108	CHLORINATED SOLVENTS	11/19/2013	0B/L2	E
DALLAS DALLAS	REM/VCIO REM/VCIO	2400 BRYAN STREET 2525 BUTLER STREET	994 850	2400 BRYAN ST, DALLAS 2525 BUTLER ST, DALLAS	32.78736 -96.792964 32.82016159 -96.83348794	PCE CHRYSENE, BROMODICHLOROMETHANE, DCA, 1,2-, LEAD, DIMETHYL PHENOL, 2,4-, METHYLENE CHLORIDE (DICHLOROMETHANE), BENZO- K-FLUORANTHENE, ACETONE (2-PROPANONE), TCE, BENZO-	2/25/2016 12/5/2012	-/L2 -/L2	E
						A-PYRENE, XYLENES, CHROMIUM (TOTAL), ACENAPHTHENE, METHYLNAPHTHALENE, 2-, CHLOROMETHANE (
DALLAS	REM/VCIO *	7901 JOHN W CARPENTER FREEWAY	1104	7901 JOHN W CARPENTER FWY, DALLAS	32.81928407 -96.87510265	PHENANTHRENE, PYRÉNE, VINYL CHLORIDE, TCE, CADMIUM, NAPHTHALENE, TPH, CHROMIUN (TOTAL), DCE, CIS-1,2-, DCE, TRANS-1,2-, ARSENIC, BARIUM, DCE, 1,1-, DCA, 1-1, LEAD, BENZO-B-FLUORANTHENE, BENZO-G,H,I-PERYLENE, FLUORANTHENE	Л	-/L2	Ε
DALLAS	REM/VCIO	CACTUS DISPOSAL OF NORTH TEXAS		4960 SINGLETON BLVD, DALLAS	32.7779009 -96.90360962	ARSENIC, LEAD, BARIUM	6/3/2004	-/L2	E
DALLAS DALLAS	REM/VCIO REM/VCIO *	COMMERCIAL OFFICE BUILDING FORMER AMERICAN RED CROSS BUILDING	1077 1085	5217 AND 5301 MCKINNEY AVE, DALLAS 4800 HARRY HINES BLVD, DALLAS	32.83027934 -96.78340413 32.80895455 -96.83212291	MTBE BENZENE, TPH, TX1005, C6-C12, TPH, TX1005, >C12-C28	11/1/2017 1/23/2018	0B/L2 -/L2	E
DALLAS	REM/VCIO	FORMER ST ANDREW KIM CATHOLIC CHURCH	1061	2712 SWISS AVE, DALLAS	32.78737116 -96.78700988	BUTYLBENZENE, SEC-, ETHYL BENZENE, TOLUENE, XYLENES, PROPYLBENZENE, N., CYMENE (ISOPROPYLTOLUENE), TRIMETHYLBENZENE, 1,3,5-, BUTYLBENZENE, N-, DCE, CIS- 1,2-, BENZENE, CUMENE (ISOPROPYLBENZENE), TRIMETHYLBENZENE, 1,2,4-	3/7/2017	-/L2	Ε
DALLAS	REM/VCIO	FREEDOM FURNITURE AND DESIGN	1024	13810 WELCH RD, FARMERS BRANCH	32.93635081 -96.82992422	TRIMETHYLBENZENE, 1,2,4-, VINYL CHLORIDE, CHLOROETHANE (ETHYL CHLORIDE), BENZENE, XYLENES, DICHLOROBENZENE, 1,2-, DICHLOROBENZENE, 1,3-, DICHLOROBENZENE, 1,4-, DCA, 1,1-, DCA, 1,2-, TCE, TOLUENE, ETHYL BENZENE, DCE, 1,1-, DCE, CIS-1,2-		-/L2	Ε
DALLAS	REM/VCIO *	LG EAST ROSS COMMERCIAL PROPERTY	1111	3700 ROSS AVE, DALLAS	32.79718817 -96.7865159	BENZENE, ETHYL BENZENE, MTBE, XYLENES, TOLUENE, TRIMETHYLBENZENE, 1,2,4-, TRIMETHYLBENZENE, 1,3,5-, PROPYLBENZENE, N-	10/31/2017	-/L2	E; Q
DALLAS	REM/VCIO	ST KIMS	792	2712 SWISS AVE, DALLAS	32.78737116 -96.78700988		9/21/2011	-/L2	E
DALLAS	REM/VCIO	THE SOUTHWESTERN	970	5959 MAPLE AVE, DALLAS	32.82323409 -96.8392194	VINYL CHLORIDE, TCE, DCE, 1,1-, DCE, CIS-1,2-, PCE	9/4/2015	-/L2	E

COUNTY	NEV DIVISION CAS		FILE NUMBER	LOCATION	LATITUDE	LONGITUDE	CONTAMINATION DESCRIPTION	DATE	ENF/ACT STATUS	DATA QUALITY §5.236
DALLAS	WPD/MSW	CASTLE LANDFILL (PRE-SUBTITLE D ONLY)	MSW01062A	0.3 MI NE OF CASTLE DR AND ROWLETT RD, GARLAND	32.9322222	-96.5805556	MW-14B: METALS (ARSENIC, BARIUM, CHROMIUM, COBALT, COPPER, LEAD NICKEL, VANADIUM, ZINC); MW-5A: METALS (BARIUM); MW-20, 21, OW-20: VOCS (CIS-1,2-DCE); MW-21 VOCS (CHLOROBENZENE); MW-22: VOCS (TCE)	6/21/1994	2B/L2	E,Q,V2
DALLAS	WPD/MSW	CITY OF GRAND PRAIRIE LANDFILL (PRE-SUBTITLE D AND SUBTITLE D)	MSW00996C	0.5 MI E OF MYERS RD 750 FT N OF IH 30, GRAND PRAIRIE	32.77167	-96.95	WW-8: METALS (BARIUM); MW-9: VOCS (1,2-DCA)	12/1/1998	2B/L2	E,Q,V2
DALLAS	WPD/MSW	HUTCHINS LANDFILL (PRE-SUBTITLE D ONLY)	MSW01236A	1.75 MI E NE OF IH 45 AND IH 20 INTERSECTION 750 FT S OF IH 20 E END LANGDON DR	32.67	-96.7	MW17-10A: VOCS (CHLOROBENZENE); MW17- 11A: VOCS (CHLOROBENZENE; 1,4-DICHLOROBENZENE)	6/24/2011	2B/L2	E,V2
DALLAS	WPD/MSW	SKYLINE LANDFILL & RECYCLING FACILITY (PRE-SUBTITLE D AND SUBTITLE D)	MSW00042D	1201 N CENTRAL ST, FERRIS (DALLAS AND ELLIS COUNTIES)	32.546667	-96.665944	,		-/L2	
DALLAS	WPD/MSW	TRINITY OAKS LANDFILL (PRE- SUBTITLE D ONLY)	MSW00556	7 MILES S OF MESQUITE .5 MILE SE OF INTERSECTION OF INTERSTATE HWY 635 AND US HWY 175	32.68083	-96.63			-/L2	E,Q,V2
DAWSON	REM/CA	TEXAS DEPT OF TRANSPORTATION LAMESA MAINTENANCE FACILITY	F0493	1613A N HIGHWAY 87, LAMESA	32.761644	-101.943192	PAHS, METALS, VOCS, SVOCS	8/19/1998	2A/L2	E; Q; V2
DAWSON	REM/PST	CHAPA GULF SERVICE	94305	411 N BRYAN AVE, LAMESA	32.73408	-101.96132	GASOLINE	12/12/1989	5B/L2	E,Q
DAWSON	REM/PST	H E MORRIS	94390	802 S DALLAS AVE, LAMESA	32.725661	-101.948406	GASOLINE	12/14/1989	5B/L2	E,Q
DAWSON	REM/PST	J M SHAMROCK	92553	611 N 4TH ST, LAMESA	32.7421	-101.9467	GASOLINE	1/30/1989	5B/L2	E,Q
DAWSON	REM/PST	JOHNSONS 66 STATION	93850	1102 N DALLAS AVE, LAMESA	32.74297	-101.95261	UNKNOWN	9/20/1989	5B/L2	E,Q
DAWSON	REM/PST	LAMESA 66 TRUCK STOP	108399	HIGHWAY 87 SOUTH, LAMESA		-101.92575779	GASOLINE	7/8/1994	5B/L2	E,Q
DAWSON	REM/PST	MCS MINI MART	96331	701 S DALLAS AVE, LAMESA		-101.948439	GASOLINE	7/6/1990	5B/L2	E,Q
DAWSON	REM/PST	SERVICE STATION	92112	211 S DALLAS AVE, LAMESA	32.7319	-101.9494	GASOLINE	8/25/1988	5B/L2	E,Q
DAWSON	REM/VC	AGRILIANCE DRY FERTILIZER TERMINAL LAMESA	2415	125 N 22ND ST, LAMESA		-101.95282933		7/15/2011	0B/L2	E
DEAF SMITH	REM/PST	CONSUMERS FUEL CORP	105059	116 E NEW YORK ST, HEREFORD	34.81365	-102.39683	GASOLINE	8/20/1992	5B/L2	E,Q
DEAF SMITH	REM/PST	TAYLOR PETROLEUM 14	97992	401 E 1ST ST, HEREFORD	34.816899	-102.395011	GASOLINE	2/8/1991	5B/L2	E,Q
DEAF SMITH	WQD/WQAS	HERFORD BY-PRODUCTS	WQ0001300000	APPROX 3.5 MI SW OF HERFORD ON HWY 60, 4.2 MI, SW OF INTX OF FM 1057 AND HWY 60 IN DEAFSMITH CO	34.75417	-102.46555	NITRATE, TOTAL DISSOLVED SOLIDS	10/12/2004	3A/L2	E
DELTA	REM/PST	ABANDONED STATION	115745	930 E DALLAS AVE, COOPER	33.373634	-95.68115	UNKNOWN	5/27/2003	1B/L2	E,Q
DELTA	REM/PST	FORMER FREEMANS GROCERY	120255	HWY 38 & CR 3270, BEN FRANKLIN	33.48028831	-95.7705288	GASOLINE	6/6/2017	5B/L2	E,Q
DENTON	REM/CA	ARTX PARK ADDITION	T3402	995 E VALLEY RIDGE BLVD, LEWISVILLE		-96.97344693	VOCS	9/26/2016	0A/L2	E
DENTON	REM/CA	HERITAGE CLEANERS LEWISVILLE	72894	1310 W MAIN ST, LEWISVILLE	33.041787	-97.028058	CHLORINATED SOLVENTS, PETROLEUM (BTEX)	1/30/2017	2C/L2	E; Q
DENTON	REM/CA	SAFETY-KLEEN SYSTEMS DENTON RECYCLING CENTER	65124	1722 COOPER CREEK RD, DENTON	33.2366	-97.08	PETROLEUM (BTEX)	1/22/1988	1B/L2	E;Q
DENTON	REM/DCRP	BAUMGART FAMILY CLEANERS	DC0047	2216 LONG PRAIRIE RD, FLOWER MOUND		-97.07012062 -97.13362135	CHLORINATED SOLVENTS	8/25/2006	5B/L2	E
DENTON	REM/DCRP REM/DCRP	BEST 1HR CLEANERS	DC0281	2717 N ELM ST, DENTON			CHLORINATED SOLVENTS	6/6/2016	5B/L2	L
DENTON DENTON	REM/DCRP REM/DCRP	COMET CLEANERS - DENTON FMR APPARREL CLEANERS	DC0152 DC0275	507 WEST UNIVERSITY DR, DENTON 2488 MEADOWGLEN DR, LEWISVILLE		-97.13754198 -97.00259144	CHLORINATED SOLVENTS CHLORINATED SOLVENTS	4/17/2008 5/11/2016	5B/L2 5B/L2	E
DENTON	REM/DCRP	GARDEN RIDGE PLAZA - FORMER CALCON CLEANERS	DC0112	601 CROSS TIMBERS RD		-97.03679098	CHLORINATED SOLVENTS	9/28/2001	5B/L2 5B/L2	E
DENTON	REM/DCRP	HI-TECH CLEANERS - NORTH COLON	/ DC0006	6805 MAIN ST, THE COLONY	33.09673005	-96.89421298	CHLORINATED SOLVENTS	1/10/2005	5B/L2	
DENTON	REM/DCRP *	LUCY'S GRAND CLEANERS	DC0317	1900 S GARDEN RIDGE BLVD, STE 101, FLOWER MOUND		-97.03612922	CHLORINATED SOLVENTS	11/9/2018	5B/L2	
DENTON	REM/DCRP *	MOORE CLEANERS AND LAUNDRY	DC0307	424 N HIGHWAY 377, PILOT POINT	33.39356763	-96.94876845	CHLORINATED SOLVENTS	8/16/2018	5B/L2	E
	REM/PST *		120466	1865 E ROSEMEADE PKWY, CARROLLTON		-96.88748523	UNKNOWN	11/6/2017	2/L2	E,Q
DENTON		ALLSUPS 40	119712	102 MAIN ST, LAKE DALLAS		-97.02869249	GASOLINE	5/8/2015	2/L2	E,Q
	REM/PST			219 N LOCUST ST, DENTON		-97.13280749	UNKNOWN	11/15/2017	2/L2	E,Q
DENTON	REM/PST REM/PST *		120495							
DENTON DENTON	REM/PST *	B & O TOWING	120495 120160		33 0556300	_97 015191	DIESEI	11/18/2014	2/12	
DENTON DENTON DENTON	REM/PST * REM/PST	B & O TOWING CHEVRON AT VALLEY RIDGE	120160	900 VALLEY RIDGE BLVD, LEWISVILLE	33.0556308 33.39701	-97.015181 -96.96156	DIESEL	11/18/2016	2/L2 5B/L2	E,Q
DENTON DENTON DENTON DENTON	REM/PST * REM/PST REM/PST	B & O TOWING CHEVRON AT VALLEY RIDGE FORMER SCHONS TEXACO	120160 111264	900 VALLEY RIDGE BLVD, LEWISVILLE 120 N WASHINGTON ST, PILOT POINT	33.39701	-96.96156	GASOLINE	8/28/1996	5B/L2	E,Q E,Q
DENTON DENTON DENTON DENTON DENTON	REM/PST * REM/PST REM/PST REM/PST *	B & O TOWING CHEVRON AT VALLEY RIDGE FORMER SCHONS TEXACO FRANKS MEAN GAS 4	120160 111264 120442	900 VALLEY RIDGE BLVD, LEWISVILLE 120 N WASHINGTON ST, PILOT POINT 3601 E UNIVERSITY DR, DENTON	33.39701 33.23461367	-96.96156 -97.08150465	GASOLINE UNKNOWN	8/28/1996 1/23/2018	5B/L2 2/L2	E,Q E,Q E,Q
DENTON DENTON DENTON DENTON DENTON DENTON	REM/PST * REM/PST REM/PST * REM/PST *	B & O TOWING CHEVRON AT VALLEY RIDGE FORMER SCHONS TEXACO FRANKS MEAN GAS 4 HOWDY DOODY FOOD STORE	120160 111264 120442 119856	900 VALLEY RIDGE BLVD, LEWISVILLE 120 N WASHINGTON ST, PILOT POINT 3601 E UNIVERSITY DR, DENTON 2824 N LOCUST ST, DENTON	33.39701 33.23461367 33.2402876	-96.96156 -97.08150465 -97.1322161	GASOLINE UNKNOWN GASOLINE	8/28/1996 1/23/2018 2/24/2016	5B/L2 2/L2 2/L2	E,Q E,Q E,Q E,Q
DENTON DENTON DENTON DENTON DENTON DENTON DENTON	REM/PST * REM/PST REM/PST * REM/PST * REM/PST	B & O TOWING CHEVRON AT VALLEY RIDGE FORMER SCHONS TEXACO FRANKS MEAN GAS 4 HOWDY DOODY FOOD STORE INTERSTATE TEXACO	120160 111264 120442 119856 117524	900 VALLEY RIDGE BLVD, LEWISVILLE 120 N WASHINGTON ST, PILOT POINT 3601 E UNIVERSITY DR, DENTON 2824 N LOCUST ST, DENTON FM 407, ARGYLE	33.39701 33.23461367 33.2402876 33.1101	-96.96156 -97.08150465 -97.1322161 -97.1556	GASOLINE UNKNOWN GASOLINE UNKNOWN	8/28/1996 1/23/2018 2/24/2016 12/21/2007	5B/L2 2/L2 2/L2 1B/L2	E,Q E,Q E,Q E,Q E,Q
DENTON DENTON DENTON DENTON DENTON DENTON DENTON	REM/PST * REM/PST REM/PST * REM/PST * REM/PST REM/PST	B & O TOWING CHEVRON AT VALLEY RIDGE FORMER SCHONS TEXACO FRANKS MEAN GAS 4 HOWDY DOODY FOOD STORE INTERSTATE TEXACO JOHNNY JOES 2	120160 111264 120442 119856 117524 113659	900 VALLEY RIDGE BLVD, LEWISVILLE 120 N WASHINGTON ST, PILOT POINT 3601 E UNIVERSITY DR, DENTON 2824 N LOCUST ST, DENTON FM 407, ARGYLE 200 W WALCOTT ST, PILOT POINT	33.39701 33.23461367 33.2402876 33.1101 33.39833	-96.96156 -97.08150465 -97.1322161 -97.1556 -96.96176	GASOLINE UNKNOWN GASOLINE UNKNOWN GASOLINE, DIESEL	8/28/1996 1/23/2018 2/24/2016 12/21/2007 11/12/1998	5B/L2 2/L2 2/L2 1B/L2 5B/L2	E,Q E,Q E,Q E,Q E,Q E,Q
DENTON DENTON DENTON DENTON DENTON DENTON DENTON	REM/PST * REM/PST REM/PST * REM/PST * REM/PST	B & O TOWING CHEVRON AT VALLEY RIDGE FORMER SCHONS TEXACO FRANKS MEAN GAS 4 HOWDY DOODY FOOD STORE INTERSTATE TEXACO	120160 111264 120442 119856 117524	900 VALLEY RIDGE BLVD, LEWISVILLE 120 N WASHINGTON ST, PILOT POINT 3601 E UNIVERSITY DR, DENTON 2824 N LOCUST ST, DENTON FM 407, ARGYLE	33.39701 33.23461367 33.2402876 33.1101 33.39833 33.046204	-96.96156 -97.08150465 -97.1322161 -97.1556	GASOLINE UNKNOWN GASOLINE UNKNOWN	8/28/1996 1/23/2018 2/24/2016 12/21/2007	5B/L2 2/L2 2/L2 1B/L2	E,Q E,Q E,Q E,Q E,Q

	NEW			TEAAS COMMISSION ON ENVIRONMENTA	-				ENF/ACT		
COUNTY	DIVISION CASE	FILE NAME	FILE NUMBER	LOCATION	LATITUDE	LONGITUDE	CONTAMINATION DESCRIPTION	DATE	STATUS	QUALITY	§5.236
DENTON	REM/PST	LEWISVILLE PEST CONTROL LTD	114694	331 N MILL ST, LEWISVILLE	33.04852	-96.994	GASOLINE, DIESEL	6/14/1999	2/L2	E,Q	
DENTON	REM/PST	MILLENIUM SHELL 2	120012	3114 W UNIVERSITY DR, DENTON	33.230403	-97.17601	GASOLINE	5/10/2016	2/L2	E,Q	
DENTON	REM/PST	MILLENNIUM SHELL 1	120007	801 E SHERMAN DR, DENTON	33.2368871	-97.124384	DIESEL, GASOLINE	5/10/2016	2/L2	E,Q	
DENTON	REM/PST	STEPHENS FUEL CENTER	118754	442 S HIGHWAY 377, PILOT POINT	33.39341	-96.94747	UNKNOWN	4/19/2011	2/L2	E,Q	
DENTON	REM/PST	TWIN COVES MARINA	119767	4500 MURRELL PARK RD, FLOWER MOUND		-97.10040442	GASOLINE	8/26/2015	1B/L2	E,Q	
DENTON	REM/PST	WHIP IN 111	118155	101 HOLFORDS PRAIRIE RD, LEWISVILLE	33.04838	-96.936	UNKNOWN	1/5/2009	2/L2	E,Q	
DENTON	REM/VC	1288 W MAIN ST	2688	1288 W MAIN ST, LEWISVILLE	33.04039542	-97.02601021	CHLORINATED SOLVENTS, VOCS	8/22/2014	0B/L2	E	
DENTON	REM/VC	300 E MCKINNEY STREET	2561	300 E MCKINNEY ST, DENTON	33.216528	-97.129976	VOCS	12/21/2012	0B/L2	E	
DENTON	REM/VC	BACKWOODS TRAPS	1921	26828 US HIGHWAY 380 E, AUBREY	33.2191294	-96.9092581	TPH, METALS	6/1/2006	0B/L2	E	
DENTON	REM/VC	CORRAL CITY TEXACO	2167	1201 FM 407, CORRAL CITY	33.10022	-97.22576	VOCS	6/18/2008	0B/L2	E	
DENTON	REM/VC	EXPLORER PIPELINE	2411	SWC WARSCHUN RD AND GRIBBLE SPRINGS RD 2700 BLOCK OF WARSHUN RD, AUBREY	33.298071	-97.108194	VOCS, SVOCS	12/30/2011	0B/L2	E	
DENTON	REM/VC	PETERS CLEANERS	2713	2430 SOUTH IH-35 E, DENTON	33.18437	-97.108298	HERBICIDES, CHLORINATED SOLVENTS	1/22/2015	0B/L2	E	
DENTON DENTON	REM/VC REM/VCIO	VICTOR TECHNOLOGIES FACILITY DISCOUNT TIRE	2740 1071	2800 AIRPORT RD, DENTON SWC S LOOP 288 AND E MCKINNEY RD, DENTON		-97.16865451 -97.09132409	CHLORINATED SOLVENTS BENZENE, ETHYL BENZENE, XYLENES, TPH, TX1005, C6- C12, MTBE, TPH, TX1005, >C12-C28, TOLUENE	9/1/2017 9/6/2017	0B/L2 -/L2	E	
DENTON DENTON	REM/VCIO WPD/MSW	STEPHENS SUPERMARKET CAMELOT LANDFILL (PRE-SUBTITLE D AND SUBTITLE D)	941 MSW01312B	444 S US 377, PILOT POINT 0.8 MI S STATE HWY 121 N TRINITY RIVER 1.5 MILE W FM 2281	33.39314365 33.03	-96.9486708 -96.94	PCE MW-1R, 4A, 4R, 9, 9A, 10, 10A, 10B, 11, 12, 12A, 13R2, 26, 28 B-2, B-3: METALS (ARSENIC, COBALT); VOCS (1,1-DCA; CIS-		-/L2 2B/L2	E E,Q,V2	
DENTON	WPD/MSW	CITY OF DENTON LANDFILL (PRE- SUBTITLE D AND SUBTITLE D)	MSW01590A	0.35 MI E OF EDWARDS RD AND MAYHILL RD INTERSECTION 0.35 MI S OF WASTE WATER TREATMENT PLANT	33.191944	-97.077777	1,2-DCE; TCE) WW-5UR,6U,7L,11L: VOCS (BENZENE; 1,4- DICHLOROBENZENE; 1,2-DCA; CIS-1,2-DCE; 1,2- DICHLOROPROPANE; ETHYLBENZENE; PCE; TCE; VC) MW- 4U,5UR,6U,7L,8LS,8LD,10L,11L 12LS: METALS (AS, BA, CD, CR		2B/L2	E,Q,V2	
DENTON	WPD/MSW	DFW RECYCLING AND DISPOSAL FACILITY (PRE-SUBTITLE D AND SUBTITLE D)	MSW01025B	2.25 MILE E SE OF INTERSECTION OF INTERSTATE HWY 35 E AND US HWY 121	33.0461111	-96.9852778	CO, CU, NI, ZN) MW-BB, EE: VOCS (1,1-DCA); MW- A, S, EE: VOCS (CIS-1,2-DCE); MW-P: VOCS (CHLOROBENZENE)		2B/L2	E,Q,V2	
DEWITT	REM/PST *	CITY OF CUERO MAINTENANCE YARD	120345	1007 E COURTHOUSE ST, CUERO	29.08772322	-97.27700497	GASOLINE	3/13/2017	1B/L2	E,Q	
DEWITT	REM/PST *	GET N GO FOOD MART 2	120371	508 IRVINE ST, YOAKUM	29.28899163	-97.1522994	GASOLINE	9/6/2017	2/L2	E,Q	
DEWITT	REM/PST *	TIGER TOTE 16	119705	502 N ESPLANADE ST, CUERO	29.09433333	-97.29027778	GASOLINE	6/4/2015	1B/L2	E,Q	
DEWITT	REM/PST	TIGER TOTE 7	119699	608 US HIGHWAY 77A N, YOAKUM	29.29539242	-97.16137252	GASOLINE, DIESEL	5/22/2015	2/L2	E,Q	
DUVAL	REM/PST	FORMER ARNOLDS EXXON	118063	101 E RILEY, FREER	27.88	-98.5989	UNKNOWN	3/27/2009	2/L2	E,Q	
EASTLAND	REM/CA	GENERAL ELECTRIC CAPITAL RANGER		2318 COUNTY ROAD 339, RANGER	32.496401	-98.663816	VOCS, CHLORINATED SOLVENTS	8/1/1981	3A/L2	E; Q; V2	
EASTLAND	REM/PST	CISCO STORE	115432	2205 CONRAD HILTON BLVD, CISCO		-98.9705067	GASOLINE	9/11/2001	2/L2	E,Q	
EASTLAND	REM/PST	FORMER GAS STATION	118704	1135 CONRAD HILTON BLVD, CISCO		-98.977908	UNKNOWN	9/14/2011	2/L2	E,Q	
EASTLAND	REM/PST *	POSEYS GULF	120434	I 20 & SH 183, CISCO		-98.97125193	UNKNOWN	3/5/2018	5B/L2	E,Q	
EASTLAND	REM/PST	RISING STAR EXXON	111811	201 S MAIN ST, RISING STAR		-98.9639068	UNKNOWN	10/24/1996	1B/L2	E,Q	
EASTLAND ECTOR	REM/SF ENF	SONICS INTERNATIONAL BEARD, CARL RANDLE	SUP146 51179	1300 FM 101 3 MI W OF, RANGER 2604 NORTH MARCO AVENUE, ODESSA		-98.71812333 -102.29481515	VOCs WASTE OILS, UNKNOWN LIQUID, ACIDS, BASIC LIQUIDS, USED PAINTS	11/16/1990 10/7/2015	3B/L2 -/L2	E, Q, V3	
ECTOR	REM/CA	AIR LIQUIDE LARGE INDUSTRIES US	34918	3001 DIXIE BLVD, ODESSA	31.82228206	-102.34583041	CHLORINATED SOLVENTS, METALS VOCS, PESTICIDES, TPH	, 10/31/2017	0A/L2	E	Y
ECTOR	REM/CA	BJ SERVICES MURPHY ST ODESSA	30694	6165 W MURPHY ST, ODESSA	31.804375	-102.44064	VOCS, CHLORINATED SOLVENTS, METALS	2/1/2010	0A/L2	E; Q	
ECTOR	REM/CA	CHAMPION TECHNOLOGIES ODESSA PLANT	30588	115 PROCTOR AVE, ODESSA	31.8755795	-102.3035499	METALS, PETROLEUM (BTEX)	10/5/2016	0A/L2	E; Q	
ECTOR	REM/CA	FRAC TECH ODESSA SITE	T3116	986 MAURICE RD, ODESSA	31.8219105	-102.39871985	PAHS, TPH	12/19/2013	2A/L2	E; Q	
ECTOR	REM/CA	HOMCO INTERNATIONAL ODESSA	52075	2122 MAURICE RD, ODESSA	31.8246	-102.3877	CHLORINATED SOLVENTS	9/22/1993	2B/L2	E	
ECTOR	REM/CA	KATTY INDUSTRIES ODESSA	30926	8815 W COUNTY ROAD, ODESSA	31.93328	-102.419701	METALS	11/17/1983	3B/L2	E; Q; V2	
ECTOR	REM/CA	NATIONAL OILWELL	32806	5621 ANDREWS HWY, ODESSA	31.8972384	-102.3904381	METALS, TPH, CHLORINATED SOLVENTS	4/26/2001	0A/L2	E;Q	
ECTOR	REM/CA	ODESSA PETROCHEMICAL PLANT	30142	2400 S GRANDVIEW AVE, ODESSA TCEQ - 19	31.8225	-102.3225	PETROLEUM (BTEX)	12/15/1986	3A/L2	E; Q; V3	
				1024 10							

	NEW				-				ENF/ACT	
COUNTY	DIVISION CASE	E FILE NAME	FILE NUMBER	LOCATION	LATITUDE	LONGITUDE	CONTAMINATION DESCRIPTION	DATE	STATUS	QUALITY §5.236
ECTOR	REM/CA	ODESSA REFINING EQUILON ENTERPRISES ODESSA	30258	2700 S GRANDVIEW AVE, ODESSA	31.820046	-102.33176	METALS, PETROLEUM (BTEX), TPH	11/12/1986	3B/L2	E; Q; V3
ECTOR	REM/CA	PACCAR FORMER TRICO KOBE	34658	3218 KERMIT HWY, ODESSA	31.8693833	-102.4011437	METALS, CHLORINATED SOLVENTS	5/1/1991	2B/L2	E;Q
ECTOR	REM/CA	STEWART & STEVENSON	37178	11120 W HIGHWAY 80 E, ODESSA		-102.23047796	VOCS	4/14/2003	0B/L2	E
ECTOR	REM/CA	TUBOSCOPE A VARCO	70896	100 E 61ST ST, ODESSA	31.9011707	-102.3909082	PETROLEUM (BTEX)	1/1/2006	0A/L2	E
ECTOR	REM/PASI	N ANDREWS HWY GW PLUME	FILED BY SITE NAME	7311 ANDREWS HWY, ODESSA	31.915568	-102.396219	CHROMIUM, HEXAVALENT CHROMIUM	5/9/2017	5A/L2	E, Q, V3
ECTOR	REM/PST	FORMER MILLERS CORNER	115258	3827 N DIXIE BLVD, ODESSA	31.88457829	-102.37380982	UNKNOWN	3/21/2001	5B/L2	E,Q
ECTOR	REM/PST	KENT LUBE 207	118466	1001 N DIXIE BLVD, ODESSA	31.85802	-102.36034	UNKNOWN	11/30/2003	2/L2	E,Q
ECTOR	REM/PST	LEVERICH AUTO FACILITY	113369	5201 N DIXIE BLVD, ODESSA		-102.3785167	UNKNOWN	7/28/1998	5B/L2	E,Q
ECTOR	REM/PST	STRIPES 233	119677	5201 E 42ND ST, ODESSA		-102.32583801		3/24/2015	2/L2	E,Q
ECTOR	REM/PST *	TRIPP CONSTRUCTION INC	107475	1202 N FM 1936, ODESSA	31.8265	-102.43904	DIESEL, GASOLINE	11/17/1993	5B/L2	E,Q
ECTOR	INCIW/1 ST	UNCLES 130215	120479	2001 W COUNTY RD, ODESSA		-102.39461337		3/26/2018	1B/L2	E,Q
ECTOR	REM/PST	UNITED FUEL ENERGY	119065 118309	9421 ANDREWS HWY, ODESSA		-102.4069326	UNKNOWN	12/6/2012 2/24/2010	2/L2	E,Q E,Q
ECTOR ECTOR	REM/PST REM/SF	UNITED FUEL ENERGY KEY CARD ANGUS ROAD GROUNDWATER SITE	SUP168	9489 ANDREWS HWY, ODESSA 4300 BLOCK OF ANGUS ROAD, ODESSA		-102.4057785 -102.4147425	UNKNOWN		2/L2 5B/L2	E, Q,
ECTOR	REM/SF	EAST 67TH STREET GROUND WATER		CENTER OF PLUME IS LOCATED AT THE		-102.38594868	1,2 DCA, BENZENE, 1,2,3 TCP, MANGANESE	3/1/2004		E, Q, V3
ECTOR	KEIW/ SF	PLUME	SUP150	INTERSECTION OF EAST 67TH STREET & STEVENSON STREET, ODESSA	31.90868203	-102.38594808	PCE, DCE, TCE	4/25/2005	5A/L2	E, Q, V3
ECTOR	REM/SF	ODESSA CHROMIUM 1	SUP030	NEAR BRAZOS AVE & 44TH ST JUST OUTSIDE NW ODESSA, ODESSA	31.88002902	-102.40364201	HEXAVALENT CHROMIUM	2/28/1986	5B/L2	Ε, Q,
ECTOR ECTOR	REM/SF REM/SF	PRECISION MACHINE & SUPPLY PROCESS INSTRUMENTATION AND ELECTRICAL - PIE	SUP060 SUP164	500 W OLIVE ST, ODESSA 4817 ANDREWS HWY, ODESSA			HEXAVALENT CHROMIUM CHROMIUM, HEXAVALENT CHROMIUM	3/16/1987 12/1/2005	5B/L2 5B/L2	E,Q E, Q, V3
ECTOR	REM/SF	SPRAGUE ROAD GROUND WATER PLUME	SUP035	2725 W 81ST ST, 8410 W LOOP 338 AKA SPRAGUE RD, & 2626 STEVEN RD &	31.91861099	-102.42833302	CHROMIUM, HEXAVALENT CHROMIUM	8/1/1984	5A/L2	E, Q, V3
ECTOR	REM/SSDAP	NORTHWEST ODESSA GROUNDWATER	FILED BY SITE NAME	SURROUNDING ACREAGE, ODESSA 5000 ANDREWS HWY, ODESSA	31.89108	-102.38754	PCE, 1,1-DCE, CHROMIUM	6/12/2014	5B/L2	E, Q, V3
ECTOR	REM/VC	CENTRIFLO	1468	340 S MEADOW AVE, ODESSA	31.85309301	-102.33837716	CHLORINATED SOLVENTS	5/10/2002	0B/L2	E
ECTOR	REM/VC	GE INDUSTRIAL SERVICES	2399	2381 E INTERSTATE 20, ODESSA		-102.385919	VOCS	1/1/2011	0B/L2	E
ECTOR	REM/VC	REEF CHEMICAL	2570	2559 W INTERSTATE 20, ODESSA			METALS, VOCS, OTHER, CHLORINATED SOLVENTS	2/15/2013	0B/L2	E
ECTOR ECTOR	REM/VCIO * WPD/MSW	CVS STORE NO 10985 JOHNSON RANCH LANDFILL (PRE- SUBTITLE D AND SUBTITLE D)	1092 MSW01521	1230 E 8TH ST, ODESSA 4 MILES NW OF THE CITY OF ODESSA	31.85658701 31.9008	-102.35962936 -102.4658	TPH MW-6: METALS (MERCURY); VOCS (1,1-DCA; CIS-1,2-DCE; METHYLENE CHLORIDE); MW- 12: METALS (MERCURY); VOCS (METHYLENE CHLORIDE)		-/L2 2B/L2	E E,Q,V2
EL PASO	REM/CA	ASARCO EL PASO	31235	2301 W PAISANO DR, EL PASO	31.76719151	-106.51088793		10/15/1998	3B/L2	E; Q; V1
EL PASO	REM/CA	EQUILON ENTERPRISES SP TERMINAL	T1756	6910 MARKET ST, EL PASO	31.770381	-106.389458	VOCS, PETROLEUM (BTEX)	7/23/1999	1B/L2	E;Q
EL PASO	REM/CA	NAVAJO PIPELINE EL PASO	T0645	1500 N ZARAGOZA RD, EL PASO	31.7381931	-106.2916909	PETROLEUM (BTEX)	1/3/2003	3A/L2	E; Q
EL PASO	REM/CA	NAVAJO REFINING EL PASO	84173	1000 EASTSIDE RD, EL PASO	31.7703	-106.3883	PETROLEUM (BTEX)	10/27/2008	0B/L2	E; Q
EL PASO	REM/CA	POPS UPHOLSTERY	T2144	4705 DYER ST, EL PASO	31.818495	-106.444902	OTHER	12/8/2006	1D/L2	E; Q
EL PASO	REM/CA	SAMPLE SHELTER	T1670	6850 MARKET AVE, EL PASO		-106.38961289		7/23/1999	0A/L2	E;Q
EL PASO	REM/CA	SHELL OIL EL PASO	31837	6767 GATEWAY BLVD W, EL PASO	31.7785	-106.3903	PETROLEUM (BTEX), TPH, METALS	4/27/2007	0A/L2	E;Q
EL PASO	REM/CA	WESTERN REFINING EL PASO ALL SITES	30605	6501 TROWBRIDGE DR, EL PASO	31.7675	-106.395277	PETROLEUM (BTEX)	1/1/1982	3B/L2	E; Q; V3
EL PASO	REM/CA	WESTERN REFINING EL PASO REFINERY SOUTH	86385	6501 TROWBRIDGE DR, EL PASO	31.7675	-106.395277	TPH, PETROLEUM (BTEX)	1/1/1981	3B/L2 2D/L2	E; Q; V3
EL PASO	REM/CA	WHITE SPUR CLEANERS	74682	4798 DONIPHAN DR, EL PASO		-106.5759006		5/12/1995		E;Q
EL PASO EL PASO	REM/DCRP REM/PST	WHITE SPUR CLEANERS 7 ELEVEN 53335	DC0111 119979	4798 DONIPHAN 8601 N LOOP DR, EL PASO		-106.57590064	CHLORINATED SOLVENTS	6/1/1991 3/1/2016	5B/L2 2/L2	E,Q
EL PASO	REM/PST	7 ELEVEN 53335 7 ELEVEN 53346	119524	10900 MCCOMBS ST, EL PASO		-106.32677281	GASOLINE	7/10/2014	2/L2 2/L2	E,Q
EL PASO	REM/PST REM/PST	ALICE ABOUD PROPERTY	115616	4700 MONTANA AVE, EL PASO	31.783553	-106.4069704	UNKNOWN	12/1/1998	2/L2 5B/L2	E,Q E,Q
EL PASO	REM/PST	CIRCLE K 2701641	116119	601 MAIN ST, ANTHONY	31.99584	-106.60542	UNKNOWN	2/25/2004	2/L2	E,Q
EL PASO	REM/PST	CIRCLE K STORE 2701641	118387	601 MAIN ST, ANTHONY	31.99584	-106.60542	UNKNOWN	8/19/2009	2/L2	E,Q
EL PASO	REM/PST	EL PASO AUTO TRUCK STOP INC	98708	1301 N HORIZON BLVD, EL PASO	31.66265	-106.23825	DIESEL	4/22/1991	5B/L2	E,Q
EL PASO	REM/PST	FAST TRAK NO 2	119043	1790 N FABENS RD, FABENS	31.51846	-106.13209	UNKNOWN	12/27/2012	2/L2	E,Q
EL PASO	REM/PST	FORMER KIVA OIL 1531	116613	6000 MONTANA AVE, EL PASO	31.784453	-106.41472	UNKNOWN	5/13/2005	2/L2	E,Q
EL PASO	REM/PST	GOOD TIME STORE 45	102425	101 W MAIN ST, FABENS	31.50317	-106.15849	GASOLINE	3/30/1992	5B/L2	E,Q
EL PASO	REM/PST	LUCEROS CHEVRON	93785	7101 DONIPHAN DR, CANUTILLO	31.915368	-106.600706	GASOLINE	10/4/1989	5B/L2	E,Q
EL PASO	REM/PST	PETRO STOPPING CENTER 1	118222	1299 HORIZON BLVD, EL PASO	31.65886	-106.24338	UNKNOWN	12/14/2009	2/L2	E,Q
EL PASO	REM/PST	PROPERTY 7 ELEVEN	96295	6200 GATEWAY BLVD E, EL PASO	31.7812	-106.40643	GASOLINE	4/23/1990	5B/L2	E,Q
EL PASO	REM/PST *	RIPLEY WAREHOUSE	112984	4617 RIPLEY DR, EL PASO	31.832122	-106.571642	UNKNOWN	2/6/1995	5B/L2	E,Q
				TCEO - 20						

				TEXAS COMMISSION ON ENVIRONMENTA	L QUALITY					
COUNTY	NEW DIVISION CASE	FILE NAME	FILE NUMBER	LOCATION	LATITUDE	LONGITUDE	CONTAMINATION DESCRIPTION	DATE	ENF/ACT STATUS	DATA QUALITY §5.236
EL PASO	REM/PST	ROGELIOS CONVENIENCE STORE	97758	9951 ALAMEDA AVE, SOCORRO	31.663681	-106.298184	GASOLINE	1/11/1991	5B/L2	E,Q
EL PASO	REM/PST	RONNIES SERVICE STATION	113648	9999 ALAMEDA AVE, SOCORRO	31.66239	-106.29714	GASOLINE, DIESEL	11/23/1998	5B/L2	E,Q
EL PASO	REM/PST	SHORTYS FOOD MART		911 TALBOT AVE, CANUTILLO	31.908577	-106.590339	UNKNOWN	7/26/2011	2/L2	E,Q
EL PASO	REM/PST	STOP N GO 1820	97413	7088 DONIPHAN DR, CANUTILLO	31.914882	-106.600394	GASOLINE	12/5/1990	5B/L2	E,Q
EL PASO	REM/PST	UNION PACIFIC RR DALLAS MAINT	118797	201 PIEDRAS ST, EL PASO		-106.46945672		4/4/2011	2/L2	E,Q
EL PASO	REM/VC *	FORMER FORKLIFT FACILITY	2955	206 216 218 RAYNOLDS ST, EL PASO		-106.43251924		6/28/2017	0B/L2	E
EL PASO	REM/VC	KINDER MORGAN ENERGY PARTNERS	1869	1 MILE EAST OF 11700 RAILROAD DRIVE ON PIPELINE TRAIL ROAD [MP 13.07, LINE SEC 17], EP PASO	31.923379	-106.352806	CHLORINATED SOLVENTS, SVOCS, METALS, VOCS, TPH	9/21/2005	0B/L2	E
EL PASO	REM/VC	PHELPS DODGE EL PASO OPERATIONS	1913	897 HAWKINS BLVD, EL PASO	31.76404451	-106.38797519	METALS, METALS, TPH, CHLORINATED SOLVENTS, PETROLEUM (BTEX)	3/22/2006	0B/L2	E
EL PASO	REM/VC	SOCORRO GRANT TRACTS	1736	INTERSECTION OF FRANKLIN PASSMORE AND PETERS RDS, EL PASO	31.621729	-106.276104	PETROLEUM (BTEX)	8/24/2004	0B/L2	E
EL PASO	REM/VCIO *	EL PASO OPERATING EASTSIDE ROAD TERMINAL	1112	1000 EASTSIDE RD, EL PASO	31.77036598	-106.38749858	DCE, CIS-1,2-, TCE, DCE, 1,1-, PCE	5/9/2018	-/L2	E
EL PASO	WPD/MSW *		MSW00729B	1 MILE NE OF BOTS RANCH RD AND FM 2657, 1000 FT N OF BOYS RANCH RD	31.071667	-97.905833	MW-6: VOCS (PCE)	6/14/2018	2B/L2	
ELLIS	REM/CA	AGRICULTURAL WAREHOUSE ENNIS	30901	101 INDUSTRIAL BLVD, ENNIS	32.3175	-96.6156	PESTICIDES, SVOCS, VOCS, METALS, PETROLEUM (BTEX)	10/31/1986	3B/L2	E; Q
ELLIS	REM/CA	CENTERLINE INDUSTRIES ENNIS	32306	283 SPUR 469, ENNIS	32.35231767	-96.6408895	CHLORINATED SOLVENTS, VOCS, PETROLEUM (BTEX)	10/24/1988	3B/L2	E
ELLIS	REM/CA	CHEMICAL RECLAMATION SERVICES AVALON	50084	405 POWELL ST, AVALON	32.21158591	-96.7921283	METALS, CHLORINATED SOLVENTS PETROLEUM (BTEX)	, 9/12/1997	3A/L2	E
ELLIS	REM/CA	EXXONMOBIL PIPELINE MAYPEARL SCRAPER TRAP	T2142	GPS N 32 DEG 18 49	32.313611	-96.961111	PETROLEUM (BTEX)	12/4/2006	1A/L2	E
ELLIS	REM/PST	KWIK MART 6	118642	3100 S KAUFMAN ST, ENNIS	32.31204862	-96.59992154	UNKNOWN	3/16/2011	2/L2	E,Q
ELLIS	REM/PST *	TEXACO 103		251 S HIGHWAY 342, RED OAK		-96.80482805	UNKNOWN	2/2/2018	2/L2	E,Q
ELLIS	REM/VC	POLY-CYCLE INDUSTRIES, INC.	948	1 MILE WST B75 AND 0.5 MILE NORTH OF PALMER, PALMER	32.44	-96.67	METALS	4/2/1999	0B/L2	E
ELLIS	REM/VC	TYLER REFRIGERATION		824 CIRCLE ST, WAXAHACHIE	32.38333	-96.85	CHLORINATED SOLVENTS, VOCS	11/13/1998	0B/L2	E
ELLIS	REM/VCIO	ROOFING AND RESTORATION SERVICES OF AMERICA		310 W JEFFERSON ST, WAXAHACHIE		-96.84981783	ТРН	12/1/2015	-/L2	E
ERATH	REM/CA	RAYLOC DIV STEPHENVILLE		840 EAST RD # 195, STEPHENVILLE	32.2152	-98.2062	VOCS	9/16/2008	0B/L2	E
ERATH	REM/PST	FOOD PLAZA 10	119739	2963 W WASHINGTON ST, STEPHENVILLE		-98.24544854	GASOLINE	3/16/2015	2/L2	E,Q
ERATH	REM/PST	GOCO CARDLOCK STATION	115605	518 S PATRICK ST, DUBLIN	32.079773	-98.344425	UNKNOWN	9/19/2002	5B/L2	E,Q
ERATH	REM/PST *	STEPHENVILLE ISD TRANSPORTATION DEPARTMENT	120402	2680 W OVERHILL DR, STEPHENVILLE		-98.23909569	UNKNOWN	12/5/2017	2/L2	E,Q
ERATH	REM/PST	TEXFAR INC	116878	1690 N GRAHAM ST, STEPHENVILLE	32.23163	-98.21049	GASOLINE	10/3/2005	2/L2	E,Q
ERATH	REM/PST	VACANT LOT	116758	201 W BLACKJACK ST, DUBLIN	32.085332	-98.34359	UNKNOWN	9/24/2004	2/L2	E,Q
FALLS	REM/CA	MP 151 20 ENNIS SUB FORT WORTH SERVICE UNIT	T3221	HWY 14 THREE MILES S OF KOSSE, KOSSE		-96.63699158	TPH, PETROLEUM (BTEX)	7/5/2017	0A/L2	E
FANNIN	REM/CA	VPG NEW BONHAM	32069	230 FM 87, BONHAM		-96.23551971	METALS, PESTICIDES, HERBICIDES		3B/L2	E
FANNIN	REM/CA PEM/PST *	VPG OLD BONHAM FACILITY		220 E 1ST ST, BONHAM		-96.17642123	PESTICIDES, HERBICIDES, METALS		3B/L2	E
FANNIN FAYETTE	REM/PST * REM/CA	KWIK CHEK 8 LCRA SAM SEYMOUR FAYETTE POWER PROJECT		308 N US HIGHWAY 69, LEONARD 6549 POWER PLANT RD, LA GRANGE	29.925	-96.23851425 -96.754166	UNKNOWN METALS	1/25/2018 2/1/2005	2/L2 0A/L2	E,Q E;Q
FAYETTE	REM/CA		T2386	INTERSECTION OF SCHULZE AND MAIN STREETS, SCHULENBURG	29.679285	-96.918109	VOCS	6/15/2009	2A/L2	E;Q
FAYETTE	REM/PST	ALS FOOD MART	112489	401 N JEFFERSON ST, LA GRANGE	29.90835	-96.87882	GASOLINE, DIESEL	7/18/1997	2/L2	E,Q
FAYETTE	REM/PST	FORMER WESTERN CO OF NORTH AMERICA		5025 W STATE HIGHWAY 71, LA GRANGE	29.921076	-96.951391	CHEMICAL, GASOLINE	6/24/1991	5B/L2	E,Q
FAYETTE	WQD/WQAS	LCRA FAYETTE POWER PROJECT	WQ0002105000	TWO MI NORTH OF STATE HWY 71 AND 7 MI EAST OF THE CITY OF LA GRANGE	29.90917	-96.74445	SELENIUM, MOLYBDENUM	7/5/2005	2B/L2	E,Q, V2
FLOYD	REM/PST	FORMER DEANS AUTO SERVICE	91849	HWY 207, SOUTH PLAINS	34.2244	-101.3091	GASOLINE	4/19/1988	5B/L2	E,Q
FOARD	REM/PST	ALLSUPS CONVENIENCE STORE 75		500 E COMMERCE ST, CROWELL	33.984351	-99.718942	GASOLINE	7/6/1989	5B/L2	E,Q
FORT BEND	REM/CA	INDUSTRIES THOMPSONS	31631	YU JONES RD, THOMPSONS	29.47763345		METALS	2/16/1999	0A/L2	E
FORT BEND	REM/CA	SAFETY-KLEEN MISSOURI CITY 6 073 02		1580 INDUSTRIAL DR, MISSOURI CITY	29.620277	-95.538888	VOCS	1/20/1992	3A/L2	E;Q
FORT BEND	REM/CA	VALERO ENERGY FORMER COASTAL STATES CRUDE GATHERING	T1734	THOMPSONS OIL FIELD RD	29.457867	-95.579396	PETROLEUM (BTEX), VOCS	10/25/2001	1B/L2	E
FORT BEND	REM/CA	WHITE LION HOLDINGS	30008	221 SCOTT RD, ROSENBERG	29.54349	-95.84357	METALS	1/1/1988	0A/L2	E; Q; V3
FORT BEND	REM/DCRP	BAYVIEW CLEANERS	DC0262	3302 HIGHWAY 6, SUGAR LAND			CHLORINATED SOLVENTS	4/17/2015	5B/L2	-
FORT BEND	REM/DCRP	CITY CLEANERS	DC0011	2400 CARTWRIGHT RD, MISSOURI CITY	29.5834908	-95.5392352	CHLORINATED SOLVENTS	4/22/2005	5B/L2	E
				TCEO - 21						

	NEW	,		TEAAS COMMISSION ON ENVIRONMENT.	AL QUALITI				ENF/ACT	DATA	
COUNTY	DIVISION CASE	FILE NAME	FILE NUMBER	LOCATION	LATITUDE	LONGITUDE	CONTAMINATION DESCRIPTION	DATE	STATUS	QUALIT	Y §5.236
FORT BEND	REM/DCRP	COUNTRY CLEANERS	DC0260	1478 HIGHWAY 6, SUGAR LAND		-95.63200516	CHLORINATED SOLVENTS	4/17/2015	5B/L2	E	
FORT BEND	REM/DCRP	CRABB RIVER CLEANERS	DC0286	738 CRABB RIVER RD, RICHMOND		-95.69785914	CHLORINATED SOLVENTS	1/5/2017	5B/L2	E	
FORT BEND	REM/DCRP	PROVIDENCE SHOPPING CENTER (FMR PLUS CLEANERS)	DC0124	9446 SOUTH HIGHWAY 6	29.6/51/141	-95.64457306	CHLORINATED SOLVENTS	3/1/1996	5B/L2	E	
FORT BEND	REM/PST	AUTO SPA CAR WASH	115977	3908 AVENUE I, ROSENBERG	29.557696	-95.786576	GASOLINE	1/7/2004	2/L2	E,Q	
FORT BEND	REM/PST	BIG 9 CONVENIENCE FOOD STORE	115189	802 FM 2234 RD STE A, STAFFORD	29.613921	-95.532919	GASOLINE	12/29/2000	2/L2	E,Q	
FORT BEND	REM/PST	BRAZOS BEND HOME RANCH	115712	22930 FM 1462 RD, NEEDVILLE	29.3498804	-95.5828453	UNKNOWN	4/3/2003	2/L2	E,Q	
FORT BEND	REM/PST	CORNER MARKET	116784	5241 FM 521 RD, ARCOLA	29.50744	-95.4606	UNKNOWN	1/12/2006	2/L2	E,Q	
FORT BEND FORT BEND	REM/PST REM/PST *	EAGLE MART 1 FRESNO FIESTA	110827 120387	3201 AVENUE H, ROSENBERG 1439 TRAMMEL FRESNO RD, FRESNO	29.558855 29.535359	-95.794068 -95.4751795	UNKNOWN GASOLINE, DIESEL	4/18/1996 9/16/2017	5B/L2 1B/L2	E,Q E,Q	Y
FORT BEND	REM/PST	GO 4 IT	113837	812 FM 1092 RD, STAFFORD	29.60751	-95.56473	GASOLINE	12/8/1998	5B/L2	E,Q	
FORT BEND	REM/PST	HANDI PLUS 52	117076	333 ALMEDA RD, FRESNO		-95.4505068	UNKNOWN	6/30/2005	2/L2	E,Q	
FORT BEND	REM/PST	HELFMAN FORD	118454	12220 SOUTHWEST FWY, STAFFORD	29.646246	-95.574667	UNKNOWN	9/29/2010	2/L2	E,Q	
FORT BEND FORT BEND	REM/PST REM/PST	HILLTOP GROCERY KRAFTS COUNTRY STORE	110951 114178	13601 S HWY 59, KENDLETON	29.44692725 29.35253	-96.00037399 -95.64206	UNKNOWN GASOLINE	5/8/1996 12/21/1998	5B/L2 5B/L2	E,Q E,Q	
FORT BEND	REM/PST *	NEEDVILLE FOOD STORE	117933	22934 FM 762 RD, NEEDVILLE 13003 HIGHWAY 36, NEEDVILLE	29.35253	-95.833975	UNKNOWN	12/21/1998	5B/L2 1B/L2	E,Q E,Q	
FORT BEND	REM/PST	RUNWAY FOOD MART	119307	722 CRABB RIVER RD, RICHMOND		-95.69856094	GASOLINE	1/2/2014	2/L2	E,Q	
FORT BEND	REM/PST	TIMEWISE FOOD STORE 3301	118858	1274 CRABB RIVER RD, RICHMOND	29.551911	-95.694809	UNKNOWN	2/21/2012	2/L2	E,Q	
FORT BEND	REM/PST	US MART 105	119354	16255 S POST OAK RD, HOUSTON	29.590573	-95.469151	GASOLINE	2/20/2014	2/L2	E,Q	
FORT BEND	REM/PST REM/VC	ZIP IN ZIP OUT BEDROCK ROCKS FACILITY	119937	1804 AVENUE H, ROSENBERG		-95.80867533	GASOLINE, DIESEL	4/29/2016	1B/L2	E,Q	
FORT BEND FORT BEND	REM/VC	EIM FACILITY	2681 2357	10130 CASH RD, STAFFORD 13840 PIKE RD, MISSOURI CITY	29.6289418 29.6220738	-95.5569392 -95.5436264	CHLORINATED SOLVENTS CHLORINATED SOLVENTS, VOCS,	6/27/2014 12/27/2010	0B/L2 0B/L2	E E	
TORT BEND	ICEIN/ VC		2337	13040 FIKE KD, MI3300KI CITT	27.0220730	-75.5450204	TPH	12/2//2010	00/12	L	
FORT BEND	REM/VC	FIRST COLONY COMMONS	806	15201 SOUTHWEST FWY, SUGAR LAND	29.60278	-95.6125	CHLORINATED SOLVENTS	7/16/1998	0B/L2	E	
FORT BEND	REM/VC	FORMER TEK-RAP FACILITY	2442	210 POST, ARCOLA	29.512305	-95.456987	SVOCS, TPH, VOCS	10/18/2011	OB/L2	E	
FORT BEND	REM/VCIO	BLUEBONNET NUTRITION	1081	FROM INTERSECTION OF US HWY 59 ALTERNATE AND S DAIRY ASHFORD RD HEAD N ON DAIRY ASHFORD RD	29.63140145	-95.59861791	TPH, CHLOROFORM	11/8/2017	-/L2	E	
				FOR 1 2 MI SITE IS ON W SIDE OF RD. SUGAR LAND							
FORT BEND	REM/VCIO	IGLESIA RIOS DE AGUA VIVA CHURCH	741	2635 5TH ST, STAFFORD	29.46124	-95.32774	CHLORINATED SOLVENTS	3/5/2010	-/L2	E	
FORT BEND	REM/VCIO	STAFFORD OAKS APARTMENTS	961	3759 COUNTRY PLACE DR, STAFFORD	29.6086559	-95.56577805	TPH, TX1005, C6-C12, TOLUENE, MTBE, XYLENES, ETHYL BENZENE, BENZENE	8/1/2005	-/L2	E	
FORT BEND	WPD/MSW	FORT BEND COUNTY LANDFILL (PRE- SUBTITLE D AND SUBTITLE D)	MSW01554A	330 KLAUKE RD	29.54	-95.83	MW-15: VOCS (TCE)	8/31/1994	2B/L2	E,V2	
FRANKLIN	REM/CA	CONOCO MOUNT PLEASANT	39529	1503 W 1ST ST, MOUNT PLEASANT		-94.98347354	PAHS, PETROLEUM (BTEX)	1/14/2002	2B/L2	E;Q	
FRANKLIN FREESTONE	REM/PST REM/CA	MOREHEAD TEXACO AMERICAN PLANT FOOD WORTHAM	113326 T3279	201 MAIN ST W, MT VERNON 1ST AND COLORADO AVE, WORTHAM	33.18856 31.786061	-95.22142 -96.462268	GASOLINE OTHER	12/10/1997 5/24/2016	5B/L2 2A/L2	E,Q E	
FREESTONE	REM/CA	BIG BROWN STEAM ELECTRIC	30080	FM 2570 11 MI NE OF FAIRFIELD TX,	31.820555	-96.056111	METALS	1/1/2017	1A/L2	E	
FREESTONE	REM/CA	STATION BP PIPELINES NORTH AMERICA RELEASE SITE TEAGUE	T1881	FAIRFIELD 3 MILES WEST OF TEAGUE OFF FM1365, TEAGUE	31.6219	-96.31175	VOCS, PETROLEUM (BTEX)	5/8/2008	0A/L2	E;Q	
FREESTONE	REM/CA	CHEVRON PIPE LINE - FAIRFIELD	T2125	POST 89.36 NEAREST TOWN FAIRFIELD,	31.739862	-96.198631	PETROLEUM (BTEX)	8/22/2016	0B/L2	E;Q	
FREESTONE	REM/PST	FORMER GAS STATION	118768	FAIRFIELD 879 S HWY 75, DEW	21 50270001	-96.13989116	UNKNOWN	1/6/2012	5B/L2	E,Q	
FREESTONE	REM/PST REM/PST	JET TRUCK STOP	100518	771 STATE HIGHWAY 179, TEAGUE		-96.13989116	GASOLINE, DIESEL	1/6/2012 10/31/1991	5B/L2 2/L2	E,Q E,Q	
FREESTONE	REM/PST	JOLLYS BARN STOP	119802	440 E COMMERCE ST, FAIRFIELD		-96.15553365	GASOLINE, DIESEL	8/22/2015	2/L2	E,Q	
FREESTONE	REM/PST *	JOLLYS SHELL	120395	630 W US HIGHWAY 84, FAIRFIELD		-96.17474663	DIESEL	9/27/2017	2/L2	E,Q	
FREESTONE	REM/VC	FD FAIRFIELD PROPERTY	2916	402-418 E COMMERCE ST, FAIRFIELD		-96.15661343	CHLORINATED SOLVENTS	12/7/2015	0B/L2	E	Y
FREESTONE	REM/VCIO	MCDONALDS RESTAURANT NO 042 1060 669	786	669 W US HIGHWAY 84, FAIRFIELD	31.71786115	-96.17393926	MTBE, TOLUENE, ETHYL BENZENE, NAPHTHALENE, TRIMETHYLBENZENE, 1,3,5-,	7/18/2011	-/L2	E	
							XYLENE, M-, METHYL ETHYL KETONE (2-BUTANONE), XYLENE, O-, PROPYLBENZENE,				
							N-, TPH, DCA, 1,2-, BUTYLBENZENE, SEC-, BENZENE, CHLOROTOLUENE, O				
							(2-CHLOROTOLUENE), TRIMETHYLBENZENE, 1,2,4-, C	-			
FRIO	REM/CA	MEDINA ELECTRIC COOPERATIVE PEARSALL GENERATING PLANT	32348	2393 COUNTY ROAD 1005, PEARSALL	28.927777	-99.091666	METALS	5/24/2004	0A/L2	E	
FRIO	REM/PST	PETTY OIL CO BULK PLANT	112242	1229 S OAK ST, PEARSALL	28.8653	-99.106	GASOLINE	4/16/1997	5B/L2	E,Q	
FRIO FRIO	REM/PST REM/VC	WOLF CAR CARE TERRA INTERNATIONAL	117188 2413	104 N OAK ST, PEARSALL 104 W. COMAL ST, PEARSALL	28.892195 28.89195	-99.094968 -99.103802	UNKNOWN OTHER	4/4/2005 7/15/2011	2/L2 0B/L2	E,Q E	
				TCFO - 22							

	NEV	N		TEXAS COMMISSION ON ENVIRONMENTA	AL QUALITY				ENF/ACT	DATA
COUNTY	DIVISION CAS	E FILE NAME	FILE NUMBER	LOCATION	LATITUDE	LONGITUDE	CONTAMINATION DESCRIPTION	DATE	STATUS	QUALITY §5.236
GAINES	REM/PST	CONOCO FUEL INC	93040	1300 HOBBS HWY, SEMINOLE	32.721606	-102.659861	DIESEL	4/24/1989	5B/L2	E,Q
GAINES	REM/PST	PRUETTS TEXACO STATION	99338	306 W AVENUE A, SEMINOLE	32.719192	-102.648054	GASOLINE	6/13/1991	5B/L2	E,Q
GAINES	REM/PST	WEST TEXAS GAS	115187	HWY 83, LOOP	32.915166	-102.416384	GASOLINE	10/31/2000	2/L2	E,Q
GALVESTON	REM/CA	BLANCHARD REFINING GALVESTON BAY REFINERY	30139	2401 5TH AVE S, TEXAS CITY	29.360555	-94.920555	TPH, PETROLEUM (BTEX)	1/23/1984	0A/L2	E;Q
GALVESTON	REM/CA	BP AMOCO CHEMICAL TEXAS CITY	30373	2800 FM 519 RD E, TEXAS CITY	29.3638	-94.9094	VOCS	12/8/2004	0A/L2	E;Q
GALVESTON	REM/CA	BURIED RR TANK CAR CRUISE TERM 2	T2409	CRUISE TERMINAL 2 PORT OF GALVESTON, GALVESTON	29.306803	-94.801982	METALS	12/1/2010	0A/L2	E;Q
GALVESTON	REM/CA	CHEMICAL PROCESS AND PRODUCTION SANTA FE	31214	15133 LINDA LN, SANTA FE	29.36361	-95.14528	PETROLEUM (BTEX), CHLORINATED SOLVENTS, VOCS	0 3/16/2006	0A/L2	E;Q
GALVESTON	REM/CA	COASTAL STATES CRUDE GATHERING TEXAS CITY	36472	700 14TH ST S, TEXAS CITY	29.377365	-94.9143316	VOCS	12/4/1997	0A/L2	E; Q
GALVESTON	REM/CA	COMMERCIAL METALS	T3314	501 71ST STREET, GALVESTON	29.290277	-94.85	METALS	8/5/2015	0B/L2	E; Q
GALVESTON	REM/CA	EASTMAN CHEMICAL TEXAS CITY	30285	201 BAY ST N, TEXAS CITY	29.38	-94.893333	CHLORINATED SOLVENTS, METALS	12/1/1988	4A/L2	E; Q
GALVESTON	REM/CA	ENTERPRISE TRANSPORTATION TEXAS CITY	30570	3630 5TH AVE N, TEXAS CITY	29.38889	-94.95306	METALS, TPH	12/23/2014	2A/L2	E; Q; V3
GALVESTON	REM/CA	FREEPORT MCMORAN GALVESTON SULFUR TERMINAL GALVESTON	30771	4500 OLD PORT INDUSTRIAL RD, GALVESTON	29.3063238	-94.819969	CHLORINATED SOLVENTS, VOCS	12/3/2001	0A/L2	E; Q; V3
GALVESTON	REM/CA	ISP TECHNOLOGIES TEXAS CITY PLANT	30037	4501 ATTWATER AVE, TEXAS CITY	29.42821227	-94.97740509	HERBICIDES, VOCS, SVOCS	12/1/2000	2A/L2	E; Q
GALVESTON	REM/CA	LEAGUE CITY PAVING	T2201	2514 ANDERS LN, KEMAH	29.521083	-95.025616	TPH, PETROLEUM (BTEX)	11/17/2007	0A/L2	E
GALVESTON	REM/CA	MARATHON PETROLEUM - TEXAS CITY REFINERY	30326	502 10TH ST S, TEXAS CITY	29.377222	-94.903611	TPH, PETROLEUM (BTEX)	12/31/1989	2B/L2	E; Q
GALVESTON	REM/CA	MONSANTO ANDERS LANE SITE	52183	2830 ANDERS LN, KEMAH TX	29.517447	-95.025596	VOCS	5/13/1983	0A/L2	E
GALVESTON	REM/CA *	MPM TEXAS CITY	31034	5700 CENTURY BLVD, TEXAS CITY	29.42436813	-95.01860452	SVOCS	3/16/2018	2A/L2	E
GALVESTON	REM/CA	NORTH 80	83178	LOOP 197 AND 0.7 MI N BAY ST N, TEXAS CITY	29.417687	-94.894438	VOCS	6/2/1982	2B/L2	E
GALVESTON	REM/CA	STANTRANS SERVICES TEXAS CITY	31060	201 DOCK RD, TEXAS CITY	29.37415529	-94.89164922	PETROLEUM (BTEX), TPH	5/1/2010	0B/L2	E;Q
GALVESTON	REM/CA	TEXAS CITY CHEMICAL PLANT	87677	2800 FM 519 E, TEXAS CITY	29.359444	-94.930555	VOCS	12/8/2004	2B/L2	E;Q
GALVESTON	REM/CA	UNION CARBIDE TEXAS CITY	30689	3301 5TH AVE S, TEXAS CITY	29.3785738	-94.94395563	CHLORINATED SOLVENTS, VOCS	12/3/1990	4B/L2	E;Q
GALVESTON	REM/CA	UNION CARBIDE TEXAS CITY MARINE OPERATIONS TERMINAL		2800 LOOP 197 S, TEXAS CITY	29.36861	-94.94306	VOCS, SVOCS	12/14/1987	3A/L2	E; Q; V3
GALVESTON	REM/DCRP	FORMER DRY CLEANERS - FRIENDSWOOD	DC0188	1602 SOUTH FRIENDSWOOD		-95.18821303	CHLORINATED SOLVENTS	8/12/2009	5B/L2	E
GALVESTON	REM/DCRP *	QUALITY CLEANERS	DC0316	5117 BROADWAY ST, GALVESTON		-94.82458174	CHLORINATED SOLVENTS	10/18/2018	5B/L2	_
GALVESTON	REM/DCRP	THU PHUONG ENTERPRISE CLEANERS		2201 W MAIN ST, LEAGUE CITY		-95.12142934	CHLORINATED SOLVENTS GASOLINE	6/9/2015	5B/L2	E
GALVESTON GALVESTON	REM/PST REM/PST	CLOSED VACANT BLDG DICKINSON GROCERY	108258 119324	7202 HIGHWAY 6, HITCHCOCK 2221 FM 517 RD E, DICKINSON		-95.0079226 -95.05784329	GASOLINE	6/15/1994 10/23/2013	5B/L2 1B/L2	E,Q E,Q
GALVESTON	REM/PST	EXPRESS LANE MOBIL MART	118565	1801 W MAIN ST, LEAGUE CITY		-95.11617606	UNKNOWN	8/20/2010	2/L2	E,Q
GALVESTON	REM/PST *	FORMER AMOCO SERVICE STATION	120383	201 HIGHWAY 3 S, LEAGUE CITY		-95.09455745	GASOLINE	9/27/2017	2/L2	E,Q
GALVESTON	REM/PST *	FORMER HWY 6 AUTO SERVICE	120287	6608 HIGHWAY 6, HITCHCOCK		-95.00106545	GASOLINE	6/16/2017	5B/L2	E,Q
GALVESTON	REM/PST	FORMER TESORO MARINE SERVICES	114451	1300 COASTWIDE DR, GALVESTON		-94.787048	OTHER	2/12/1999	2/L2	E,Q
GALVESTON	REM/PST *	FUEL DEPOT 37	120165	11705 FM 1764 RD, SANTA FE		-95.07560187	GASOLINE	12/20/2016	2/L2	E,Q
GALVESTON	REM/PST	ICE BOX 7340	119301	4502 SEAWALL BLVD, GALVESTON	29.275757	-94.811016	GASOLINE	10/17/2013	2/L2	E,Q
GALVESTON	REM/PST	PLANTATION 19 PWI 264	115162	1801 W MAIN ST, LEAGUE CITY		-95.11617606	GASOLINE	11/18/2000	2/L2	E,Q
GALVESTON	REM/PST	SAN LEON MARINA	115350	105 6TH ST, SAN LEON	29.496416	-94.915446	GASOLINE, DIESEL	5/1/2001	2/L2	E,Q
GALVESTON	REM/PST	SHOPPERS MART 106	99256	7727 HIGHWAY 6, HITCHCOCK	29.348053	-95.016178	GASOLINE	6/4/1991	5B/L2	E,Q
GALVESTON	REM/SF	HALL STREET	SUP008	N OF INTERSECTION OF CALIFORNIA ST AND 20TH ST E, DICKINSON		-95.03676507	BENZENE, SVOCs, VOCs, METALS, CHLOROBENZENE		5B/L2	E, Q,V3
GALVESTON	REM/SF	MALONE SERVICE CO INC	SUP127	800 CAMPBELL BAYOU RD, TEXAS CITY		-94.90277802	BENZENE, VOCs	1/29/1987	4B/L2	E.Q.V3
GALVESTON	REM/SF	MOTCO INC	SUP129	NEAR JUNCTION OF HIGHWAY 3 & IH 45; 2 MI SE OF LAMARQUE, TEXAS CITY	29.33471901		1-1-2 TCA	3/15/1985	4B/L2	E,Q,V3
GALVESTON	REM/SF	TEX-TIN CORPORATION	SUP037	INTERSECTION OF FM 519 & HIGHWAY146 SW EDGE OF A HEAVY INDUSTRIAL AREA, TEXAS CITY	29.35666698	-94.94166701	BERYLLIUM, BENZENE, RADIUM 226, RADIUM 228, GROSS ALPHA PARTICLES	5/24/1991	4B/L2	Ε, Q
GALVESTON	REM/VC	8400 OLD CAUSEWAY	1790	ALONG NORTH SIDE OF OLD HWY 6, NW OF THE INTERSECTION OF IH-45 AND HARBORSIDE DR VACANT PROPERTY, GALVESTON		-94.86540069	METALS	8/5/2005	0B/L2	E
GALVESTON GALVESTON	REM/VC REM/VC	AMOCO CHEMICAL CEDAR TERRACE	220 2580	2800 FM 519 E, TEXAS CITY NEC OF 30TH ST AND SEALY AVE, GALVESTON	29.3329 29.30038911	-94.8019 -94.80029315	METALS METALS, SVOCS	6/17/1999 5/7/2013	0B/L2 0B/L2	E
GALVESTON	REM/VC	CITY OF GALVESTON OLD MUNICIPAL INCINERATOR	1962	#3 LENNOX AVE, GALVESTON	29.29134587	-94.83704044	METALS, PETROLEUM (BTEX)	9/18/2006	0B/L2	E
GALVESTON	REM/VC	FORMER MOTOR BANK	2670	2215 CHURCH ST, GALVESTON	29.30261	-94.79254	METALS	5/5/2014	0B/L2	E
GALVESTON	REM/VC	MAGNOLIA HOMES	2590	NEC 18TH ST AND MECHANIC ST, GALVESTON	29.307469	-94.788517	METALS, SVOCS, TPH	7/1/2013	0B/L2	Ē
				ТСЕО - 23						

COUNTY	NEW DIVISION CAS		FILE NUMBER		LATITUDE		CONTAMINATION DESCRIPTION	DATE	ENF/ACT	DATA QUALITY	SE 224
											95.230
GALVESTON	REM/VC	PALMER PLAZA	2181	3220 PALMER HWY, TEXAS CITY	29.3962931	-94.9479714	CHLORINATED SOLVENTS, VOCS, METALS		0B/L2	E	
GALVESTON	REM/VC	PETROLEUM TERMINAL PORT	1428	2425 HIGHWAY 146 N, TEXAS CITY	29.4044997	-94.9540306	SVOCS	1/11/2002	0B/L2	E	
GALVESTON	REM/VC	SPTCO GALVESTON WHARVES SITE	977	4100 OLD PORT INDUSTRIAL RD, GALVESTON	29.30333	-94.815	SVOCS	5/11/1999	0B/L2	E	
GALVESTON	REM/VCIO *	3016 MARINA BAY DRIVE PROPERTY	1090	3016 MARINA BAY DR, LEAGUE CITY	29.54161899	-95.06322798	MTBE, ETHYL BENZENE, VINYL CHLORIDE, TCE, TOLUENE, DCE TRANS-1,2-, DCE, CIS-1,2-, BENZENE, PCE	8/1/2013 ,	-/L2	E	
GARZA	REM/PST *	LOUISA VALDEZ PROPERTY	120197	702 N AVENUE F, POST	33.1981572	-101.3726369	DIESEL	3/17/2017	5B/L2	E,Q	
GARZA	REM/PST	SOUTHLAND HARDWARE	100127	HWY 84, SOUTHLAND	33.3581	-101.55423	DIESEL, GASOLINE	9/4/1991	5B/L2	E,Q	
GILLESPIE	REM/PST	CRENWELGE OIL CO 2	97352	713 W MAIN ST, FREDERICKSBURG	30.283123	-98.883989	GASOLINE	11/16/1990	5B/L2	E,Q	
GILLESPIE	REM/PST	MINI MART 12	120121	1902 N LLANO ST, FREDERICKSBURG		-98.8524017	GASOLINE	11/1/2016	2/L2	E,Q	
GOLIAD	REM/CA	TGPL STATION 5 PETTUS	T2426	8 MI E OF PETTUS ON CR 883, PETTUS		-97.69121269	TPH	2/1/2010	2D/L2	E;Q	
GOLIAD	REM/PST	HI WAY GROCERY	93636	RT 2, GOLIAD		-97.417045	GASOLINE, UNKNOWN	9/18/1989	5B/L2	E,Q	
GONZALES	REM/PST	CIRCLE K 4051	120104	105 E CENTRAL AVE, NIXON		-97.76437309	GASOLINE	10/12/2016		E,Q	
GONZALES	REM/PST	LEXINGTON EXXON	119695	3324 US HIGHWAY 90A E, GONZALES		-97.4160426	GASOLINE	5/22/2015	2/L2	E,Q	
GONZALES	REM/VC	GONZALES STATION	1624	6862 COUNTY ROAD 240, WAELDER	29.669722	-97.3875	PETROLEUM (BTEX), CHLORINATED SOLVENTS	0 8/8/2003	0B/L2	E	
GRAY	REM/CA	CELANESE PAMPA	30072	8201 FM 2300, PAMPA	35 48343333	-101 05147610	METALS, VOCS	10/22/1997	2C/L2	E;Q	
GRAY	REM/CA	FORMER BJ SERVICES FACILITY	T3298	11781 HIGHWAY 152, PAMPA		-100.9431773	TPH, VOCS	9/16/2016	1B/L2	E	
GRAY	REM/PST	FORMER CROCKETT EXXON STATION		SW CORNER OF THE INTERSECTION OF I-40 E FRONTAGE RD AND FM 291, ALANREED		-100.73464657		10/11/1990	5B/L2	Ē,Q	
GRAYSON	REM/CA	EL DORADO CHEMICAL WHITEWRIGHT PLANT	T2449	1102 S BOND ST, WHITEWRIGHT	33.502976	-96.392315	METALS, HERBICIDES, OTHER, PESTICIDES	4/26/2010	0B/L2	E; Q	
GRAYSON	REM/CA	NORTH TEXAS REGIONAL AIRPORT	T3081	5501 AIRPORT DR, DENISON	33.7075598	-96.6659455	CHLORINATED SOLVENTS	5/23/2008	2A/L2	E	
GRAYSON	REM/CA	PERRIN AIR FORCE BASE DENISON	52042	GRAYSON COUNTY AIRPORT, DENISON		-96.68049051	VOCS, METALS	5/1/1991	2B/L2	E; Q; V2	
GRAYSON	REM/CA	TEXAS INSTRUMENTS SHERMAN	30427	6400 S US HIGHWAY 75, SHERMAN		-96.6057255	PETROLEUM (BTEX), CHLORINATED SOLVENTS		2B/L2	E; Q; V2	
GRAYSON	REM/DCRP	DRY CLEAN CITY	DC0288	1905 TEXOMA PKWY, SHERMAN		-96.60311439	CHLORINATED SOLVENTS	2/3/2017	5B/L2	E	
GRAYSON	REM/PST *	K & P GROCERY	120356	5026 S TEXOMA, DENISON		-96.5715327	DIESEL, GASOLINE	9/29/2017	2/L2	E,Q	
GRAYSON	REM/PST REM/PST *	MAYOS E Z SERVE 100115	109520	608 W MAIN ST, WHITESBORO	33.65643	-96.91385	GASOLINE UNKNOWN	5/1/1995	5B/L2	E,Q E,Q	Y
GRAYSON GRAYSON	REM/PST * REM/SSDAP	MJ MART CHERRY STREET GROUNDWATER PLUME	120400 FILED BY SITE NAME	101 W FM 120, POTTSBORO E CHERRY ST AND S 1ST ST INTERSECTION	33.635249	-96.66874211 -96.601715	TCE	11/13/2017 4/19/2007	1B/L2 5B/L2	E, Q, V3	Ŷ
GRAYSON	REM/VC	DENISON TX - TIE PLANT WASTE STORAGE 2	2437	401 LUM LN, DENISON	33.75853963	-96.57089314	SVOCS, VOCS	8/17/2011	0B/L2	E	
GREGG	REM/CA	AIR LIQUIDE USA LONGVIEW FACILITY	T2331	1531 FM 1845 S, LONGVIEW	32.4529066	-94.726983	VOCS	10/8/2009	0A/L2	E;Q	
GREGG	REM/CA	BURLINGTON NORTHERN AND SANTA FE RAILROAD LONGVIEW		325 S CLUB DR, LONGVIEW	32.48692	-94.70486	OTHER, SVOCS, PAHS, METALS	12/1/2002	0A/L2	E	
GREGG	REM/CA	KILGORE INDUSTRIAL PARK TRACTS 5 AND 6	T2020	ENERGY DR KILGORE, KILGORE	32.400489	-94.855244	PETROLEUM (BTEX), TPH	7/20/2005	2C/L2	E;Q	
GREGG	REM/CA	LETOURNEAU LONGVIEW	30062	2400 S MCARTHUR BLVD, LONGVIEW	32.4566978	-94.7331166	VOCS	9/29/1998	2A/L2	E;Q	
GREGG	REM/CA	LEVI STRAUSS & CO FORMER RESISTOL HAT LONGVIEW	38266	KODAK BLVD, LONGVIEW	32.5121	-94.7803	CHLORINATED SOLVENTS	10/29/1984	3B/L2	E; Q; V3	
GREGG	REM/CA *	MERRITT TOOL KILGORE	33042	703 OLD GLADEWATER HWY, KILGORE		-94.88702282	METALS	6/12/1990	3B/L2	E;Q	
GREGG GREGG	REM/CA * REM/CA	NUCOR STEEL LONGVIEW ROYLE CONTAINER LONGVIEW	96497 39897	5400 WEST LOOP 281, LONGVIEW 200 VALENTINE LN, LONGVIEW	32.45788397 32.4931	-94.73805417 -94.811	VOCS METALS	6/14/2018	1A/L2 3B/L2	E; Q E	
GREGG	REM/CA REM/CA	SKEETER PRODUCTS	39897 30629	1 SKEETER RD, KILGORE		-94.811	VOCS	7/12/1994 9/15/1993	3B/L2 5A/L2	E	
GREGG	REM/CA	SONNLEITNER PROPERTY 2.9 ACRES	T2399	NE CORNER OF N 2ND ST AND MARSHALL, NO ADDRESS, SEVERAL COMMERCIAL BUILDINGS, CLOSEST CITY IS LONGVIEW		-94.73355949	CHLORINATED SOLVENTS	9/24/2009	0A/L2	E;Q	
GREGG	REM/CA	UNION TANK CAR	32631	2173 FM 2087, LONGVIEW	32.4676537	-94.7728789	VOCS	7/1/1995	1B/L2	E; Q; V2	
GREGG	REM/CA	WEATHERFORD ARTIFICIAL LIFT SYSTEM LONGVIEW	31050	2143 FM 2751, LONGVIEW	32.6166	-94.7416	METALS	3/9/2010	0B/L2	E;Q	
GREGG	REM/PST *	COWBOYS QUICK STOP 2	118365	601 S MOBBERLY AVE, LONGVIEW	32.484579	-94.729227	UNKNOWN	5/10/2005	5B/L2	E,Q	
GREGG	REM/PST *	EZ MART 437	120488	1232 MCCANN RD, LONGVIEW		-94.74911931	UNKNOWN	3/15/2018	2/L2	E,Q	
GREGG	REM/PST *	EZ MART 445	120461	600 HOUSTON ST, KILGORE		-94.8750128	UNKNOWN	3/26/2018	2/L2	E,Q	
GREGG	REM/PST *	EZ MART 467	119890	6465 HIGHWAY 135, KILGORE		-94.92941696	GASOLINE	1/20/2016	2/L2	E,Q	
GREGG GREGG	REM/PST REM/PST	FFP 234 FORMER CIRCLE J QUICK STOP	92843 114199	4306 W MARSHALL AVE, LONGVIEW IH 20. GLADEWATER	32.507435 32.5294	-94.803072 -94.9533	GASOLINE GASOLINE	3/28/1989 12/18/1998	2/L2 5B/L2	E,Q E,Q	
GREGG	REM/PST REM/PST	FORMER CIRCLE J QUICK STOP	118696	811 ESTES DR, LONGVIEW	32.5294 32.439077	-94.9533 -94.711606	UNKNOWN	12/18/1998	5B/L2 2/L2	E,Q E,Q	
GREGG	REM/PST	FORMER SERVICE STATION	115970	424 S MOBBERLY AVE, LONGVIEW	32.488719	-94.728943	UNKNOWN	5/10/2004	2/L2 2/L2	E,Q	
GREGG	REM/PST	GREGG COUNTY OIL CO	112223	210 W TYLER ST, LONGVIEW	32.49549	-94.74213	GASOLINE, DIESEL	3/31/1997	5B/L2	E,Q	
				TCFO - 24							

				TEXAS COMMISSION ON ENVIRONMENTA	AL QUALITY					5.171
COUNTY	NEW DIVISION CASE	FILE NAME	FILE NUMBER	LOCATION	LATITUDE	LONGITUDE	CONTAMINATION DESCRIPTION			QUALITY §5.236
GREGG	REM/PST	I 20 TRUCK STOP		I 20, GLADEWATER	32.5279	-94.9493	GASOLINE, DIESEL	6/1/1999	2/L2	E,Q
GREGG	REM/PST	JERRY BARROW GLADEWATER SHELL	94808	101 W UPSHUR AVE, GLADEWATER	32.536459	-94.943053	GASOLINE	2/13/1990	2/L2	E,Q
GREGG	REM/PST	JRS KWIK STOP 5	111673	601 S MOBBERLY AVE, LONGVIEW	32.484579	-94.729227	GASOLINE	9/24/1996	5B/L2	E,Q
GREGG GREGG	REM/PST REM/PST	SHORT STOP 24 SHORT STOP 4	114972 114958	2851 N EASTMAN RD, LONGVIEW 808 BROADWAY AVE, GLADEWATER	32.531645 32.534446	-94.722572 -94.934157	UNKNOWN GASOLINE, DIESEL	5/23/2000 5/23/2000	2/L2 2/L2	E,Q E,Q
GREGG	REM/PST	SHORT STOP 4 SHORT STOP FINA 23	114958	451 S HIGH ST, LONGVIEW	32.487544	-94.934137	UNKNOWN	5/2/1999	2/L2 2/L2	E,Q
GREGG	REM/PST	STROHS BREWERY	105979	1400 W COTTON ST, LONGVIEW	32.49457	-94.76925	DIST F OIL	12/22/1992	2/L2 2/L2	E,Q
GREGG	REM/PST	WESTERN PETROLEUM 8626	120194	415 N SPUR 63, LONGVIEW		-94.75030252	GASOLINE	1/27/2017	1B/L2	E,Q
GREGG	REM/SF	GARLAND CREOSOTING	SUP052	3915 GARLAND RD, LONGVIEW		-94.71164699	TCE; BENZO (A) PYRENE; 1,2- DCA; VC; BTEX; PAH; NAPHTHALENE	8/13/1985	5A/L2	E,Q,V3
GREGG	REM/SF	VODA PETROLEUM INC		711 DUNCAN RD, CLARKSVILLE CITY	32.56127729	-94.87858247	BENZENE, VINYL CHORIDE	7/10/2002	5B/L2	E, Q, V3
GREGG	REM/VC	COASTAL UNILUBE DISTRIBUTION C	1093	2204 N LONGVIEW ST, KILGORE	32.401676		METALS, CHLORINATED SOLVENTS		0B/L2	E
GREGG	REM/VC	DOUGLAS FEE SALT WATER DISPOSAL WELL	2524	E OF OLD HIGHWAY 135 KILGORE TX, KILGORE		-94.93804636	TPH, METALS, METALS, CHLORINATED SOLVENTS		0B/L2	E
GREGG	REM/VC	HVAC COIL MANUFACTURING	1655	2734 FM 1252 W, KILGORE	32.44112	-94.90733	METALS, VOCS, TPH, SVOCS	11/6/2003	0B/L2	E
GREGG GREGG	REM/VC REM/VC	MCLENDON CLEANERS NATIONAL OILWELL	2574 959	1410 JUDSON RD, LONGVIEW 102 POWDERHORN RD, KILGORE	32.5180011 32.39669042	-94.740383 -94.86719381	CHLORINATED SOLVENTS CHLORINATED SOLVENTS, METALS TPH, PETROLEUM (BTEX)	3/15/2013 , 4/20/1999	OB/L2 OB/L2	E
GREGG	REM/VC	SHORE REFINING	1791	2201 N LONGVIEW ST, KILGORE	32.402121	-94.85838	VOCS	3/30/2007	0B/L2	E
GREGG	REM/VCIO	EAST TEXAS ALLERGY & ASTHMA	645	1009 N 4TH ST STE A, LONGVIEW		-94.73132601	VOCS, TPH	10/20/2007	-/L2	E
GRIMES	REM/CA	EXXONMOBIL PIPELINE - NAVASOTA PUMP STATION	T2100	11765 HIGHWAY 6, NAVASOTA	30.3547	-96.0583	PETROLEUM (BTEX), TPH	6/1/2009	0B/L2	E
GRIMES	REM/CA	INTERNATIONAL PAPER NAVASOTA TREATMENT FACILITY	31894	HWY 6 NORTH, NAVASOTA	30.4069	-96.0955	SVOCS, PAHS	3/5/1991	3A/L2	E;Q;V3
GRIMES	REM/CA	MILE POST 46.2 STATE ROUTE 6	T3200	MILE POST 46.2 STATE ROUTE 6 AT INTERSECTION OF HWY 6 AND FM 105 E, NAVASOTA	30.361248	-96.06236	VOCS	1/13/2016	OB/L2	E
GRIMES	REM/PST *	A J GROCERY	116612	1420 S LA SALLE ST, NAVASOTA	30.376261	-96.082154	UNKNOWN	7/18/2005	2/L2	E,Q
GRIMES	REM/PST	PADRONS GROCERY	119479	24019 FM 39, IOLA	30.7258	-96.0889	DIESEL, GASOLINE	10/3/2014	5B/L2	E,Q
GRIMES GRIMES	REM/PST REM/PST	RATTLERS COUNTRY STORE 2 VACANT FORMER FOUR WAY STOP	119981 119910	1701 E WASHINGTON AVE, NAVASOTA N INTERSECTION HWY 90 & HWY 30, ROANS PRAIRIE	30.3964281 30.5851271	-96.0726724 -95.94439332	GASOLINE GASOLINE, DIESEL	5/11/2016 6/23/2015	2/L2 2/L2	E,Q E,Q
GUADALUPE	REM/CA	EXXON PIPELINE	T3185	500 FEET OF GEMBLER RD, MARION	29.568055	-98.129515	VOCS	11/25/2014	0A/L2	E
GUADALUPE	REM/CA	SMI TEXAS	31533	1 STEEL MILL DR, SEGUIN	29.575555	-98.0325	METALS	9/30/1990	2A/L2	E; Q; V3
GUADALUPE	REM/PST	ABANDONED GAS STATION	108753	105 W IH 10, SEGUIN		-97.96573278	GASOLINE	8/17/2015	2/L2	E,Q
GUADALUPE	REM/PST	FORMER 7-ELEVEN 36279	120115	500 N HIGHWAY 123 BYP, SEGUIN		-97.9416326	GASOLINE	10/5/2016	2/L2	E,Q
GUADALUPE GUADALUPE	REM/PST * REM/PST	QUICK PICK FOOD MART TIGER TOTE 17	120391 119689	1642 N AUSTIN ST, SEGUIN 2701 ROY RICHARD DR, SCHERTZ	29.5865214	-97.9652035 -98.26499186	GASOLINE GASOLINE	12/15/2017 5/7/2015	1B/L2 2/L2	E,Q E,Q
GUADALUPE	REM/VC	JIMS FORMAL WEAR	2642	1002 SCHRIEWER, SEGUIN	29.59502	-97.951107	CHLORINATED SOLVENTS, CHLORINATED SOLVENTS	1/9/2014	0B/L2	E,Q E
HALE	REM/PST	MACS SEVICE STATION	114817	2103 N COLUMBIA ST, PLAINVIEW	34.20266	-101.70776	UNKNOWN	12/1/1999	5B/L2	E,Q
HALE	REM/PST	MILLER FLYING SERIVCE		801 SW 3RD ST, PLAINVIEW		-101.7098992	AV-GAS	3/6/1998	5B/L2	E,Q
HALE	REM/VC	DELTA AND PINE LAND	109	3600 N COLUMBIA ST, PLAINVIEW	34.2226876	-101.70612301	TPH, VOCS, METALS, CHLORINATED SOLVENTS, SVOCS	2/12/1997	0B/L2	E
HALE	REM/VC	GREEN FAMILY R (GREEN MACHINE	323	1201 E 5TH ST, PLAINVIEW		-101.688851	PESTICIDES	1/22/1999	0B/L2	E
HALE	REM/VC	MARTIN RESOURCES, INC.	1240	1920 STATE HIGHWAY 194, PLAINVIEW	34.223333	-101.755833	OTHER	8/2/2000	0B/L2	E
HALE	WQD/WQAS	CARGILL MEAT SOLUTIONS PLAINVIEW	WQ0001463000	IMMEDIATELY NORTHEAST OF THE INTERSECTION OF US HWY 87 AND FM 3183, 1.5 MI NORTH OF PLAINVIEW	34.25278	-101.69806	CHLORIDE, NITRATE	1/1/1987	3A/L2	E
HALL HALL	REM/PST REM/PST	FORMER JERRYS CHEVRON SHIPP PROPERTY	94567 116535	921 W NOEL ST, MEMPHIS 921 W MAIN ST, MEMPHIS	34.724069 34.725111	-100.541295 -100.54129	GASOLINE UNKNOWN	12/5/1989 11/2/1999	5B/L2 5B/L2	E,Q E,Q
HARDEMAN	REM/PST	FORMER CONOCO	92066	100 W 11TH ST, QUANAH	34.289851	-99.741924	GASOLINE	7/26/1988	5B/L2 5B/L2	E,Q E,Q
HARDEMAN	REM/PST	FORMER PHILLIPS 66	91958	201 W 11TH ST, QUANAH	34.289781	-99.741924	GASOLINE	6/24/1988	5B/L2 5B/L2	E,Q E,Q
HARDEMAN	REM/PST	KERR MCGEE 6695	119816	601 W 11TH ST, QUANAH		-99.74486964	GASOLINE, WASTE OIL, DIESEL	11/18/2015	2/L2	E,Q
HARDEMAN	REM/PST	L M FOOD	93681	700 S 2ND ST CHILLICOTHE TX, CHILLICOTHE	34.2566	-99.5177	GASOLINE	9/12/1989	5B/L2	E,Q
HARDIN HARDIN	REM/CA REM/CA	LOUISANA PACIFIC SILSBEE SOUTH HAMPTON RESOURCES	30109 30672	735 FM 92, SILSBEE 7752 FM 418, SILSBEE	30.37 30.398888	-94.178055 -94.2275	VOCS PETROLEUM (BTEX)	4/4/2000 4/8/1993	2A/L2 3B/L2	E E; Q; V2
	DEN (DOT	SILSBEE	1005/1					0/10/0000	o " -	5.0
HARDIN	REM/PST *	BROOKSHIRE BROTHERS 29 CRAWDADS NO 2	120561 119915	333 S 5TH ST, SILSBEE		-94.1792156	UNKNOWN GASOLINE	8/18/2018 4/19/2016	2/L2 2/L2	E,Q
HARDIN HARDIN	REM/PST REM/PST	KWIK PANTRY FFP 265	119915	839 N MAIN ST, LUMBERTON 2343 HIGHWAY 69 S, LUMBERTON	30.26578862 30.21788	-94.20028349 -94.19179	GASOLINE	4/19/2016 12/7/1999	2/L2 5B/L2	E,Q E,Q
HARDIN	REM/PST	M & K 1	119347	1050 N 5TH ST, SILSBEE			DIESEL, GASOLINE	2/21/2014	2/L2	E,Q
				TCFO - 25						. –

COUNTY	NEW DIVISION CASE		FILE NUMBER		~		CONTAMINATION DESCRIPTION	DATE	ENF/ACT	DATA QUALITY §5.236
HARDIN	REM/SF	TOUPS	SUP022	W SIDE OF HWY 326 2.1 MI N OF THE INTERSECTION OF HIGHWAY 326 & HIGHWAY 105, SOUR LAKE	30.17046632	-94.39989187	LEAD, PENTACHLOROPHENOL	1/1/1998	5B/L2	Ε, Ο
HARDIN	REM/VCIO *	KOUNTZE PINES AT ALLEN STREET	1102	0 ALLEN ST KOUNTZE TX 77625, KOUNTZE	30.39576112		BARIUM, CHROMIUM (TOTAL), LEAD, ARSENIC	9/6/2018	-/L2	E
HARRIS	REM/CA	5405 CONSULATE PLAZA DRIVE	T3226	5405 CONSULATE PLAZA DR, HOUSTON		-95.3141995	PAHS	6/10/2015	1A/L2	E
HARRIS	REM/CA	6.9 ACRE WEST 12TH STREET PROPERTY	T3205	3480-3484 EVENS WEST 12TH ST, HOUSTON	29.792297	-95.434741	CHLORINATED SOLVENTS, PETROLEUM (BTEX)	4/20/2015	0A/L2	E
HARRIS	REM/CA	911 S LOOP W FWY	83553	911 S LOOP W, HOUSTON	29.679271	-95.389627	METALS	9/30/2013	2A/L2	E;Q
HARRIS	REM/CA	ADAMS RESOURCES & ENERGY	T3028	6603 KIRBYVILLE ST, HOUSTON		-95.3267382	VOCS	7/4/2012	0B/L2	E;Q
HARRIS HARRIS	REM/CA REM/CA	ADMIRAL LINEN SERVICE AGRIFOS FORMER MOBIL MINING AND MINERALS FERTILIZER PLANT	T3254 30051	2116 MCGOWEN ST, HOUSTON 2001 JACKSON RD, PASADENA	29.7394473 29.740833	-95.3642258 -95.193611	OTHER METALS, OTHER	11/23/2015 1/13/1999	2D/L2 0A/L2	E E; Q
HARRIS	REM/CA	AIR PRODUCTS PASADENA PLANT	30317	1423 PASADENA FWY, PASADENA	29.71467885	-95.19348656	VOCS	1/29/1985	3A/L2	E; Q
HARRIS	REM/CA	ALLOY CARBIDE	31565	7827 AVENUE H, HOUSTON	29.7354662	-95.2833674	CHLORINATED SOLVENTS, CHLORINATED SOLVENTS, METALS, VOCS	2/14/2014	0B/L2	E; Q; V3
HARRIS	REM/CA	ARATEX SERVICES HOUSTON	T0010	903 PORT HOUSTON ST, HOUSTON	29.7716	-95.2808	CHLORINATED SOLVENTS	8/11/2009	0A/L2	E
HARRIS	REM/CA	ARISTECH CHEMICAL PASADENA	33849	4403 LAPORTE HWY 225, PASADENA	29.712457	-95.146633	VOCS, SVOCS, CHLORINATED SOLVENTS	10/1/2009	0A/L2	E; Q
HARRIS	REM/CA	BAKER HUGHES FORMER WESTERN ATLAS	30307	10201 WESTHEIMER RD BLDG 10, HOUSTON		-95.55563912	VOCS	4/23/1999	2B/L2	E; Q; V2
HARRIS	REM/CA	BAROID ATLAS BRADFORD	31223	7707 WALLISVILLE RD, HOUSTON		-95.28766722	METALS, VOCS	11/9/1987	3B/L2	E; Q; V3
HARRIS	REM/CA	BBVA COMPASS STADIUM	T3086	2200 TEXAS ST, HOUSTON		-95.352433	OTHER	5/13/2013	OB/L2	E;Q
HARRIS	REM/CA	BEAZER EAST HOUSTON	30419	7201 W HARDY RD, HOUSTON		-95.3544485	METALS, PAHS, SVOCS	4/1/1985	3B/L2	E; Q; V1; V2
HARRIS	REM/CA	CANNINO WEST	T3423	6125 INDUSTRIAL WAY, HOUSTON	29.7524299	-95.31152222	CHLORINATED SOLVENTS	4/1/1997	OB/L2	E
HARRIS	REM/CA	CARVER ELEMENTARY SCHOOL BAYTOWN	T1882	800 CARVER ST, BAYTOWN	29.7275	-94.979166	PETROLEUM (BTEX), TPH	2/28/2005	2C/L2	E; Q; V2
HARRIS	REM/CA	CELANESE PASADENA	30022	9502 BAYPORT BLVD, PASADENA		-95.06329342	CHLORINATED SOLVENTS, METALS OTHER		3A/L2	E
HARRIS	REM/CA	CFF RECYCLING HOUSTON METAL PROCESSING	71068	5225 FIDELITY ST, HOUSTON		-95.25862847	METALS	1/22/1997	1D/L2	E
HARRIS	REM/CA	CHEVRON CHEMICAL BAYTOWN	30091	9500 INTERSTATE 10 E, BAYTOWN	29.802161	-94.9997636	VOCS, METALS	5/1/2001	2A/L2	E
HARRIS	REM/CA	CHEVRON USA GALENA PARK MARKETING TERMINAL	33437	12523 AMERICAN PETROLEUM RD, GALENA PARK		-95.20856662	SVOCS	3/1/2017	1A/L2	E
HARRIS	REM/CA	CHEVRONTEXACO FORMER TEXACO UPSTREAM TECHNOLOGY	31650	5901 S RICE AVE, BELLAIRE	29.717555	-95.466334	METALS, VOCS, SVOCS, CHLORINATED SOLVENTS	5/29/2009	0A/L2	E; Q
HARRIS	REM/CA	CITGO PETROLEUM HOUSTON	31964	12325 NORTH FWY, HOUSTON		-95.41769765	METALS, TPH, PETROLEUM (BTEX)		3B/L2	E
HARRIS	REM/CA	CLEAN HARBORS DEER PARK	50089	2027 INDEPENDENCE PKWY S, DEER PARK		-95.0946972	SVOCS, METALS, PESTICIDES, VOCS	1/1/1983	3A/L2	E; Q
HARRIS	REM/CA	CONCOCOPHILLIPS GALENA PARK BOOSTER STATION	T2206	901 CLINTON DR, GALENA PARK	29.74417	-95.22611	VOCS, PETROLEUM (BTEX), TPH	11/13/2007	0A/L2	E; Q
HARRIS HARRIS	REM/CA REM/CA	CRAY VALLEY WALLISVILLE ROAD CROWN CENTRAL PETROLEUM PASADENA	37739 30311	17335 WALLISVILLE RD, HOUSTON 111 RED BLUFF RD, PASADENA	29.825692 29.7241	-95.113809 -95.2061	VOCS TPH, PETROLEUM (BTEX)	8/30/1993 12/1/1988	3B/L2 3A/L2	E; Q E; Q; V1; V2
HARRIS	REM/CA	CTMS BLDG	30171	6922 OLD KATY RD, HOUSTON	29.7828319	-95.44046657	TPH, VOCS, METALS, SVOCS	6/22/1992	3B/L2	E
HARRIS	REM/CA	DE SOTO AT WHITE OAK	T3188	DESOTO ST AT WHITE OAK BAYOU, HOUSTON		-95.45221067	VOCS	12/19/2014	0A/L2	E;Q
HARRIS	REM/CA	DENSIMIX	T3077	13501 INDUSTRIAL RD, HOUSTON	29.75725146	-95.18862683	METALS	3/12/2014	2A/L2	E;Q
HARRIS	REM/CA	DOW CHEMICAL LA PORTE SITE	30464	550 INDEPENDENCE PKWY S, LA PORTE		-95.08027344	VOCS	10/21/1988	3A/L2	E; Q; V3
HARRIS	REM/CA	E I DU PONT DE NEMOURS LA PORTE PLANT	30046	12501 STRANG RD, LA PORTE	29.686111	-95.034166	METALS, SVOCS, CHLORINATED SOLVENTS, HERBICIDES, VOCS		3A/L2	E; Q
HARRIS	REM/CA	ENGINEERED CARBONS BAYTOWN	30303	9300 NEEDLEPOINT RD, BAYTOWN	29.815555	-94.916111	VOCS	5/20/2005	2A/L2	E;Q
HARRIS	REM/CA	ENTERPRISE PRODUCTS OPERATING PIPELINE ORANGE COUNTY	T3093	1100 LOUISIANA ST STE 1000, HOUSTON		-94.02647912	PETROLEUM (BTEX), TPH	6/3/2013	2A/L2	E; Q
HARRIS HARRIS	REM/CA REM/CA	ENTERPRISE REFINED PRODUCTS ENTERPRISE TRANSPORTATION BAYTOWN	38112 31100	4225 DECKER DR, BAYTOWN 5206 WADE RD, BAYTOWN	29.765758 29.776388	-95.011472 -95.016944	TPH VOCS	3/25/2015 12/31/2014	0B/L2 2C/L2	E;Q E;Q
HARRIS	REM/CA	EPTD HUMBLE FLOW LOOP FACILITY	82591	18619 1/2 WOODLAND HILLS DR, HUMBLE	29.99159887	-95.2169956	CHLORINATED SOLVENTS, METALS	1/1/2017	1A/L2	E
HARRIS	REM/CA	EQUISTAR CHEMICALS LA PORTE COMPLEX	85436	1515 MILLER CUT OFF RD, LA PORTE	29.710833	-95.0625	PETROLEUM (BTEX), CHLORINATEL SOLVENTS, PCBS	0 6/1/1992	3A/L2	E;Q
HARRIS	REM/CA	ETHYL HOUSTON TERMINAL	30465	1000 N SOUTH ST, PASADENA	29.744722	-95.168333	METALS, VOCS	3/29/1988	3A/L2	E
HARRIS	REM/CA	EXXON CHEMICAL AMERICAS HOUSTON CHEMICAL PLANT	30415	8230 STEDMAN ST, HOUSTON	29.75333	-95.27833	VOCS, SVOCS, METALS	12/15/1998	0A/L2	E;Q

HARRIS REMACA Excessionalize Selectivity 3000 2000 DECKER DR, SAVTOWN 207 75141 -04, 9038 METALS SUGGE, VOCS 927/1190 44 HARRIS REMACA EXCOM MOBIL CHERCEL REVITOWN 3402 3227 DECKER DR, BAYTOWN 29, 7516315 -050,06460 VOCS 10/10/2014 29 HARRIS REMACA EXCOM MOBIL CHERCEL REVITOWN 3402 3227 DECKER DR, BAYTOWN 29, 75756315 -050,06460 VOCS CHERNER SUPERITS, 720,0192 32 HARRIS REMACA EXCOM INCEL CHERNER S500 DEVINITO 29, 4102,014 -46, 402440 74 10/11/10/00 32 10/11/10/10/01 32 10/11/10/10/11/10/10/11/10/10/10/11/10/10	DI	NI IVISION CA	EW ASE	FILE NAME	FILE NUMBER	LOCATION	LATITUDE	LONGITUDE	CONTAMINATION DESCRIPTION	DATE	ENF/ACT STATUS	DATA QUALITY §5.236
HAMENS REMICA EXCOMMOBIL BATTOME FACULTY 30040 2000 DECKER DR, RANTOME 297.7147 44.9895 MATALS, SUDES, VDES, V	RE	EM/CA			84495	217 W GREENS RD, HOUSTON	29.94827195	-95.42006337	CHLORINATED SOLVENTS, VOCS	12/1/1995	0A/L2	E
HARPIS RELACA DEXIDE MOBIL CHRIGEL BATTOWN 31404 3225 DECKER DR, BATTOWN 29 75 46 80 10240 VOCS 10/11/2014 23 HARRIS REMCA EXXON USE INDECINE 34923 3227 DECKER DR, BATTOWN 29 75/6615 90.023171 9005 C-HORNITED SQUENES 6/17/1900 32 HARRIS REMCA EXXON USE INDECINA 38902 3000 DETTI FAY, ILCUSTON 29 4704289 70 0724793 77 90.023177 PTIN ETERDICUM (RTED) 6/17/1900 32 HARRIS REMCA EXXON USE INDECTIA 38800 BODD DELTI F, ILCUSTON 29 41014 95 0024073 PTIN ETERDICUM (RTED) 9/17/170 32 HARRIS REMCA FORMER TARCE HARRIS INCER INCE	RE	EM/CA			30040	2800 DECKER DR, BAYTOWN	29.75417	-94.99389		9/27/1990	4A/L2	E; Q; V2
HARRIS RELINCA EXXON INFELINE BATTOWN 34623 3222 DECKRUE RE, BATTOWN 29,7578515 96,002317 STOCS, CHLORINATE BOUVENTS, 77,07190 28 HARRIS RELINCA CXXON USE HAUTOWN 33880 5000 DARWAY DR, BATTOWN 29,7410451 94,0142031 PETROLUM URTLO, PETROLUM URTLO, CALEMICAL BATTOWN 3225/2010 07 HARRIS RELINCA CONNERT AFCV MARTIN DR, BATTOWN 29,74102 95,3040563 PETROLUM URTLO, PETROLUM URTLO, PEROLUMATE SUBJECT FALL 3225/2010 07 HARRIS RELINCA FORMER ACC WART FAPER 7213 RESU DR, HOUSTON 29,74102 95,304065 PETROLUM (BEX), PETROLUM (BEX), P	RE	EM/CA			31404	3525 DECKER DR, BAYTOWN	29.75	-95.016666		10/10/2014	2B/L2	E
HARRIS EFMCAL EXX/MARCAL PULSA HOLISTON SBR3 S700 NORTH PW, HOLISTON 29 8807141 -05 4102446 TH, FETROLE IM (GETS) 6/17/990 DI HARRIS REMCA EXX/MARCAL PULSA HOLISTON 3880 S000 NATURE IN, ANTONN 29 446014 -06 483751 TH TH, FETROLE IM (GETS) 9/27/1990 DI HARRIS REMCA EXX/MARCA PURSA TZ88 800 RELIST, HOLISTON 29 /1672 -06 343050 THER, FETROLE IM (GETS) 9/22/2014 0/22/22/2014 0/22/2014 0/22	RE	EM/CA			34923	3227 DECKER DR, BAYTOWN	29.75756515	-95.00223177		7/30/1992	3B/L2	E; Q; V1; V2
LARRIS REMCA CHIMALA PANT T2438 BOD BELL ST, HOUSTON 29.416014 -95.48275 TTH J252/201 DE HARRIS REMCA FORMER CONSTONT T2880 403.ENSEN DR, HOUSTON 29.76472 -95.34306 OHER, PETRCEM (BTEO, P225/2014 05. HARRIS REMCA FORMER BAKER HUGHS FNOCTSS B1840 77.21 PIRLEMONT DR, HOUSTON 29.76472 -95.34306 OHER, PETRCEM (BTEO, P225/2014 05. HARRIS REMCA FORMER BAKER HUGHS FNOCTSS B1840 77.21 PIRLEMONT DR, HOUSTON 29.761747 19.747752-92.56378 MELLS, SCHORMALLES OULVENTS 27.272017 05. HARRIS REMCA FORMER LEGY AND PARTS T3240 5501 MINICATION AVE, HOUSTON 29.76607 95.363784 MELLS, SCOS S 37.17918 00.0000000000000000000000000000000000	RE	EM/CA		EXXON USA HOUSTON	38873	8700 NORTH FWY, HOUSTON	29.88661741	-95.41024468		6/1/1990	0A/L2	E
HARRIS REM/CA VILLAGE SUBDIV - MOUSTON T2800 ADJ ENSEN DR. HOUSTON 29 774/12 45 31306 CHEER ETRULEUM (REEX), INS 92/2/2/101 0 HARRIS REM/CA * FORMER ACCUMSTE PARCE MAD PIELUM STATUSTON 1310 PIELUM 7721 PIELUM (DIELUM 29 774/12 45 305074 CHEER ETRULEUM (REEX), PIELUX 2/27/2017 0 HARRIS REM/CA * FORMER CACUS PIELUM SUPPLY T4007 310 PIELUX 310 PIELUX 29 772/12/12 45 30863768 METALS, CHEORINATED SOLVENTS 2/27/2017 0 HARRIS REM/CA * FORMER RED TOOL 3120 PIELUX 310 PIELUX 27 766/17 29 766/17 20 766/17 20 766/17 20 76002 20 743333 20 7001 20 7002	RE	EM/CA			33880	5000 BAYWAY DR, BAYTOWN	29.74042587	-95.02497031	PETROLEUM (BTEX), TPH	9/17/1990	3B/L2	E; Q; V2
HARRIS REM/CA CALDITY MATALS MATALS HARRIS REM/CA FORMER BARCE RUICHER SERVICE TAGUITY 1000 7721 PINEMONT DR, HOUSTON 29 441002 95 507844 MCLORINATE DSULVENTS 7227017 10 HARRIS REM/CA FORMER FORME LIRCY AUTO REPAIR FAC 1302 NDEWOOD RD, LA PORT 95 643303 METALS, COLORINATE DSULVENTS 1027/2011 00 HARRIS REM/CA FORMER FORME NATION REPAIR FAC 1222 3316 W 1THT ST, HOUSTON 29 76657 95 643303 WETALS, VOCS 31/0/2009 10 HARRIS REM/CA GALENA PARK TERMINAL 30573 906 CLINION RE # A GLENA PARK 29.25 95 248933 PMIS, PSTTCIEDERS, TM, METALS, VOCS SUCKINS 2/10/2002 0 HARRIS REM/CA GALSINE PARK TERMINAL 30573 906 CLINION DR # A GLENA PARK 29.650144 -95.408933 PMIS, PSTTCIEDERS, TM, METALS, VOCS SUCKINS 2/10/2002 0 HARRIS REM/CA GALSINE PARK TENDERS 1107 NC GANER PARK PARK PARK 29.650144 -95.408933 PARK PSTTCIEDERS 2/10/2002 <td>RE</td> <td>EM/CA</td> <td></td> <td></td> <td>T2438</td> <td>800 BELL ST, HOUSTON</td> <td>29.616014</td> <td>-95.483751</td> <td>TPH</td> <td>3/25/2010</td> <td>0A/L2</td> <td>E</td>	RE	EM/CA			T2438	800 BELL ST, HOUSTON	29.616014	-95.483751	TPH	3/25/2010	0A/L2	E
HARRIS REMCA OF PERLINE SERVICE FACILITY BIS DORSETT ST, HOUSTON 20 7742772 -95 2863785 METALS CHORINATED SOLVENTS 10/27/2017 FORMER HARRIS REMCA FORMER CERDY ATTORX 3120 3140 WISHMOTON 27 7627 -95 2863785 METALS CHORINATED SOLVENTS 21/20019 00 HARRIS REMCA FORMER REPOY ATTORX 3120 S15 DORSETT ST, HOUSTON 29 716677 -95 248333 WICLS CHORINATED SOLVENTS 21/2019 00 HARRIS REMCA COMERT WESTERN AUTO REPAIR FAC 12923 3316 WITHST, HOUSTON 29 77002 -95 248333 CHORINATED SOLVENTS 2/27/2011 00 HARRIS REMCA GALEMA PARK TEMINIAL 30373 POC CLINTON R # A SOLENA PARK 29.725 -95 146660 HEALS, CHORINATED SOLVENTS 2/10/2002 0 HARRIS REMCA GB SOLIFICES CERLIN FRANC TEMAND 30552 2239 HADEN RO, HOUSTON 29 7625 -95 146660 HEALS, CHORINATED SOLVENTS 2/10/2002 0 HARRIS REMCA GB SOLIFICES CERLIN FRANC TEMONAND 300552 2039 HADEN RO, HOUSTON	RE	EM/CA			T2880	403 JENSEN DR, HOUSTON	29.76472	-95.34306		9/25/2014	0B/L2	E;Q
HARRIS REMICA * FORMER DONS RAJIATOR ************************************	RE	EM/CA	*		88169	7721 PINEMONT DR, HOUSTON	29.8410026	-95.5078946	CHLORINATED SOLVENTS	2/27/2017	0A/L2	E
HARRIS RIMUCA FORMER LERGY AUTO PARTS 12265 5430 WASHINGTON WALLINGUSTON 29 78667 98 43333 SVXCS 3/10/2009 1/10/2009 HARRIS REMUCA FORMER WESTERN AUTO REPAIR FAC 12923 6301 MANIGATION BUD, HOUSTON 29 79002 -95 43333 SVXCS 3/10/2009 1/10/2000 1/10/2009 1/10/2009		LIVI/CA		FORMER CACTUS PIPE AND SUPPLY	T3409	815 DORSETT ST, HOUSTON	29.77427752	-95.28636785	METALS, CHLORINATED SOLVENTS	10/27/2017	1B/L2	E
HARRIS REM/CA FORMER REED TOOL 31202 6501 MAVIGATION BUD, HOUSTON 29,7501501 94,3042002 METALS, VOCS 3/1/1991 0.0 HARRIS REM/CA FORMER WART TERNIALD 30573 3316 W11H1 ST, HOUSTON 29,7002 -95,425833 CHLORINATED SOLVENTS 2/18/1986 34 HARRIS REM/CA GALSAMER TERNIALD 30573 966 CLINTON DR # A, GALENA PARK 29,255 -95,245833 CHLORINATED SOLVENTS 2/10/2002 04 HARRIS GASSMER AND SOLT FOST OAK T1707 NE CORNER LOT S POST OAK RD & CASSMER ST, HOUSTON 29,6530144 -95,466661315 CHLORINATED SOLVENTS 2/10/2002 04 HARRIS REM/CA GB BIOSCIENCES GREENS BAYOU 3052 2239 HADEN RD, LAPORTE 29,7274009 -95,166666 METALS, CHLORINATED SOLVENTS 1/14/1988 2/14/1988 2/15/1998 3/11/1991 0/0 1/14/1988 2/15/1990 0/0 1/14/1988 2/15/1990 0/0 1/14/1988 2/15/1990 0/0 1/14/1988 2/15/1990 0/0 1/14/1980 2/15/1990 0/0 1/14/1980	RE	EM/CA	*	FORMER DONS RADIATOR	T3474	3122 UNDERWOOD RD, LA PORTE	29.66369874	-95.08726869	METALS, VOCS	2/1/2018	0A/L2	E
HARRIS REM/CA FORMER WESTERN AUTO REPAIR FAC T2923 3316 W 11TH ST, HOUSTON 92-7002 -95-43438 CHLORINATED SOLVENTS 2/29/2011 04 HARRIS REM/CA GALINA PARK TERMINAL 30573 906 CLINTO DR # A, GALINA PARK 2725 -95-24583 PAILS, PESTICIDES, TH4, METALS, Z1/1/1986 24 HARRIS REM/CA GALINA PARK TERMINAL 30573 POC CORREL OT SPOST OAK RD AS 29 65301444 -95.466661315 CHLORINATED SOLVENTS 2/10/2002 04 HARRIS REM/CA GE DISCIENCES GREENS BAYOU 30552 2239 HADEN RD, HOUSTON 29 7523 -95.166666 METALS, CHLORINATED SOLVENTS 1/2/1/1989 32 HARRIS REM/CA GEODOXAW VINTL 31077 2400 MILLEG CUTOFF RD, LA PORTE 29 72027 -95.17226 VOCS 1/2/1/1989 32 HARRIS REM/CA GEODOXAW RINGLINE PACILITY 30332 2000 GOODYEAR RD, HOUSTON 29 747220 -95.17226 VOCS 3/2/2/1989 30 HARRIS REM/CA GEODOXAW RINGLINE PACILITY 30332 2000 GOODYEAR RD, HOUSTON 29 747217 <td< td=""><td>RE</td><td>EM/CA</td><td></td><td>FORMER LEROY AUTO PARTS</td><td>T2365</td><td>5430 WASHINGTON AVE, HOUSTON</td><td>29.76667</td><td>-95.43333</td><td>SVOCS</td><td>3/10/2009</td><td>1C/L2</td><td>E</td></td<>	RE	EM/CA		FORMER LEROY AUTO PARTS	T2365	5430 WASHINGTON AVE, HOUSTON	29.76667	-95.43333	SVOCS	3/10/2009	1C/L2	E
HARRIS REM/CA POMMER WESTERN AUTO REPAIR FAC T223 3310 W 111H T, HUSTON 29 7000 -95.43438 CHLORINATED SOLVENTS 2/25/211 0 HARRIS REM/CA GALENA PARK TERMINAL 30573 906 CLINTON DR # A, GALENA PARK 29 725 -95.24583 Palie pesticibasto, TH, METLS, SUBJECT, TH, METLS, SUBJECT, TH, METLS, SUBJECT, TH, METLS, SUBJECT, TH, METLS, CHLORINATED SOLVENTS 2/10/2002 0 HARRIS REM/CA GB BIOSCIENCES DREINS BAYOU 30552 2239 HADEN RD, HOUSTON 29 7652 -95.166666 METALS, CHLORINATED SOLVENTS 2/10/2002 0 HARRIS REM/CA GE BIOSCIENCES DREINS BAYOU 30552 2239 HADEN RD, HOUSTON 29 7625 -95.166666 METALS, CHLORINATED SOLVENTS 1/2/1/1988 28 HARRIS REM/CA GEONCAV VINUL 31077 2400 MILLER CUT OFF RD LA PORTE 29 72027 -95.17222 VOCS 3////////////////////////////////////	RE	EM/CA		FORMER REED TOOL	31202	6501 NAVIGATION BLVD, HOUSTON	29.75015191	-95.30642052	METALS, VOCS	3/1/1991	0A/L2	E;Q
HARRIS REM/CA GASSMER AND SOUTH POST OAK FORMER FABRICATION AND TRUCKING T1707 NE CORNER LOT S POST OAK RD & GASSMER ST. HOUSTON 29.65301444 -95.4608135 CHLORINATED SOLVENTS 2/10/2002 0////////////////////////////////////					T2923						0A/L2	E;Q
HARRIS REM/CA GASSMER AND SOUTH POST OAK FORMER FARRICATION AND TRUCKING GB DIOSCIENCES GREENS BAYOU PLANT 11707 CASSMER 5.T. HOUSTON DE CORNER DAS CASSMER 5.T. HOUSTON 29,625 -95.166660 METALS, CHLORINATED SOLVENTS 2/10/2022 0/2023 HARRIS REM/CA GB DIOSCIENCES GREENS BAYOU PLANT 31077 2409 MILLE CUT OFF PD, LA PORTE 29,714208 95,0765652 WOCS 1/25/1999 0/2 HARRIS REM/CA GGODYEAR HOUSTON 30032 2000 GODYEAR DR, HOUSTON 29,724208 90,756252 VOCS 1/25/1999 0/2 HARRIS REM/CA GOODYEAR HOUSTON CHEMICAL 30032 2000 GODYEAR DR, HOUSTON 29,70634717 -95,2541238 VOCS 3/8/2011 5/ HARRIS REM/CA GOODYEAR HOUSTON CHEMICAL 30032 2000 GODYEAR DR, HOUSTON 29,647222 -95,047222 VOCS 3/8/2011 5/ HARRIS REM/CA H OCLARKE SERVICE CHTER 31341 BAY AREA BLOD RD, CHANNELVIEW PACINTY 29,647222 9,6047222 VOCS S/047201 1/11/9007 0 HARRIS REM/CA H OCLARARE SERV	RE	EM/CA		GALENA PARK TERMINAL	30573	906 CLINTON DR # A, GALENA PARK	29.725	-95.245833	SVOCS, CHLORINATED	2/18/1986	3A/L2	E; Q; V2
HARRIS REW/CA GB BIOSCIENCES GREENS BAYOU 3052 2239 HADEN RD, HOUSTON 29,7625 -95,16666 METALS, CHLORINATED SOLVENTS 12/14/1988 28 HARRIS REW/CA GEORI-OXY VINYL 3107 2400 MILLER CUT OFF RD, LA PORTE 29,72742008 -95,07656522 VOCS 12/26/1999 0.0 HARRIS REW/CA GEORIA GULF PASADENA 3106 3503 PASADENA PW, PASADENA 29,70271 -95,047222 VOCS SVOCS 8/28/1986 0.0 HARRIS REW/CA GOODYEAR ITRE AND RUBBER 3031 13441 BAY AREA BLVD, PASADENA 29,647222 -95 047222 VOCS 3/8/2011 5/ HARRIS REM/CA GOODYEAR TIRE AND RUBBER 30316 13441 BAY AREA BLVD, PASADENA 29,647222 -95 047222 VOCS 11/9/2007 0.0 HARRIS REM/CA HALLBUR STIN EARD RUBBER 30316 12045 MAIN STE A. HOUSTON 29,61707 54526271 OTHER 11/9/2007 0.0 11/9/2007 0.0 12/11/988 3 12/11/98 3 12/11/98 3 12/11/98	RE	EM/CA		FORMER FABRICATION AND	T1707		29.65301444	-95.46081315		2/10/2002	0A/L2	E
HARRIS REM/CA GEON-OXY VINVL 31077 2400 MILLER CUT OFF RD, LA PORTE 29,724208 -95,0765652 VOCS 1/26/1999 30 HARRIS REM/CA GEORIA GULF PASADENA 31003 2000 GOODYEAR DR, HOUSTON 29,7063717 -95,57224 VOCS 1/26/1990 30 HARRIS REM/CA GOODYEAR TIRE AND RUBBER 30316 13441 BAY AREA BLVD, PASADENA 29,647222 -95,047223 VOCS 3/8/2011 5/ HARRIS REM/CA GOODYEAR TIRE AND RUBBER 30316 13441 BAY AREA BLVD, PASADENA 29,647222 -95,047223 VOCS 3/8/2011 5/ HARRIS REM/CA GOODYEAR TIRE AND RUBBER 30316 12415 MAY AREA BLVD, PASADENA 29,647222 -95,047223 VOCS 11/9/2007 5/ HARRIS REM/CA GOODYEAR CHANNELVIEW FACILITY 31047 12045 MAIN ST ST E, HOUSTON 29,6171 -95,3069318 VOCS 1/1/9/2007 12/1/1988 3 HARRIS REM/CA HALIBURTON ENERGY SERVICES 30619 300019 SAM HOUSTON 29,77604 -95,3501708 <td>RE</td> <td>EM/CA</td> <td></td> <td>GB BIOSCIENCES GREENS BAYOU</td> <td>30552</td> <td>2239 HADEN RD, HOUSTON</td> <td>29.7625</td> <td>-95.166666</td> <td>METALS, CHLORINATED SOLVENTS</td> <td>12/14/1988</td> <td>2B/L2</td> <td>E; Q; V3</td>	RE	EM/CA		GB BIOSCIENCES GREENS BAYOU	30552	2239 HADEN RD, HOUSTON	29.7625	-95.166666	METALS, CHLORINATED SOLVENTS	12/14/1988	2B/L2	E; Q; V3
HARRIS REM/CA RARRIS GEORGIA GULF PASADENA REM/CA BAMPCA 31608 COOTPAR HOUSTON CHEMICAL 30032 3503 PASADENA FWY, PASADENA 2000 GOOVPAR DUSTON PLANT 29, 730277 29, 730277 -95, 157222 -95, 047222 VOCS 12/15/1986 8/8/2011 36 HARRIS REM/CA BAMPCA GOOVPAR THE AND RUBBER BAMPCOT T FACILITY PASADENA BAMPCAT TACLITY PASADENA ARRIS 13441 BAY AREA BLVD, PASADENA 29, 047222 -95, 047222 -95, 047222 VOCS 11/10/2007 00 HARRIS REM/CA BAMPCA GOOVPAR THE AND RUBBER BAMPCA 3016 13441 BAY AREA BLVD, PASADENA 2014 BAY AREA BLVD, PASADENA 29, 047222 -95, 047222 VOCS 11/10/2007 00 HARRIS REM/CA HARRIS HARRIS CONTEXT CLITY THASADENA HARRIS 1040 STATISTICA 29, 647021 -95, 3501708 OTHE R OTHE AND DOWNTOWN T3236 3000 MAURY ST, HOUSTON 29, 792451 -95, 3501708 ChLORINATED SOLVENTS, SVOCS, 8/11/2015 8/11/2015 0/02 VOCS, METALS 12/11/198 32 HARRIS REM/CA HARRIS HARRIS COUNTY MOSQUITO CONTECOL 13087 6104 DIXIE DR, HOUSTON 29, 77264 -95, 320798 METALS 5/15/2013 4/2 HARRIS REM/CA HOUSTON TREMINAL 35842 2661 STEVENS ST, HOUSTON 29, 73664	RE	EM/CA			31077	2400 MILLER CUT OFF RD, LA PORTE	29.72742008	-95.07656582	VOCS	1/26/1999	0A/L2	E; Q
HARRIS REMCA GOODYLEAR HOUSTON CHEMICAL 30032 2000 GOODYLAR DR, HOUSTON 29.70634717 95.25412388 VOCS, SVOCS 8/28/1986 92 HARRIS REM/CA GOODYLAR TIRE AND RUBBER 30316 13441 BAY AREA BLVD, PASADENA 29.647222 95.047222 SVOCS 3/8/2011 5/4 HARRIS REM/CA GROENDYKE CHANNEL/UEW FACILITY 31197 8503 SHELDON RD, CHANNEL/UEW 29.7808 +95.12466 VOCS 11/9/2007 60 HARRIS REM/CA GROENDYKE CHANNEL/UEW FACILITY 31197 12045 MAIN ST SEE A, HOUSTON PKW PE, 29.79341771 -95.34069318 VOCS 11/9/2007 60 HARRIS REM/CA HARDY TOLL FOOLD DOWNTOWN 12326 3200 MAURY ST, HOUSTON 29.7924516 -95.320798 METALS 5/15/2013 4/4 HARRIS REM/CA HOUSTON TERMINAL 35842 2661 STEVENS ST, HOUSTON 29.77664 -95.320798 METALS 5/8/2002 2/10/1988 4/4 HARRIS REM/CA HOUSTON TERMINAL 35842 2661 STEVENS ST, HOUSTON 29.77156											3A/L2	E;Q
HARRIS REM/CA HUGSTON TERMINAL TERMINAL 35842 2661 STEVENS ST, HOUSTON 29, 75108 -95, 12486 VOCS 11/9/2007 06 HARRIS REM/CA HALLIBURTON ENERGY SERVICES 30619 12045 MAIN ST STE A, HOUSTON 29, 651017 -95, 4526721 07HER 11/11/196 26 HARRIS REM/CA HALLIBURTON ENERGY SERVICES 30619 12045 MAIN ST STE A, HOUSTON 29, 9341771 -95, 34069318 VOCS 12/11/198 3E HOUSTON NORTH BELT FACILITY HARRIS REM/CA HARDY TOLL ROAD DOWNTOWN T326 3200 MAURY ST, HOUSTON 29, 9341771 -95, 34069318 VOCS 81/17/2015 07 HARRIS REM/CA HARDY TOLL ROAD DOWNTOWN T326 3200 MAURY ST, HOUSTON 29, 7924516 -95, 3501708 CHLORINATED SOLVENTS, SVOCS, 8/17/2015 07 CONNECTOR DETENTION BASIN C HARRIS COUNTY MOSQUITO T3087 6104 DIXIE DR, HOUSTON 29, 677604 -95, 320798 METALS 5/15/2013 44 HARRIS REM/CA HOUSTON TERMINAL 35842 2661 STEVENS ST, HOUSTON 29, 78694 -95, 34444 PETROLEUM (BTEX) 5/8/2002 22 12000 LAWNDALE ST # ST14, HOUSTON 79, 795, 342444 PETROLEUM (BTEX) 5/8/2002 22 12000 LAWNDALE ST # ST14, HOUSTON 79, 795, 395, 232403 METALS, VOCS 5/2/9/18 44 HARRIS REM/CA HOUSTON TERFINING 30092 12000 LAWNDALE ST # ST14, HOUSTON 29, 7136 -95, 232403 METALS, VOCS 5/2/9/18 44 HARRIS REM/CA HOUSTON TERFINING 30092 12000 LAWNDALE ST # ST14, HOUSTON 29, 7136 -95, 232403 METALS, VOCS 5/2/9/18 44 HARRIS REM/CA HOUSTON TARELT MARET FACILITY 31386 12001 AMNERICAN PETROLEUM RD, 29, 7136 -95, 237404 METALS, VOCS 5/2/9/18 44 HARRIS REM/CA HOUSTON TARELT MARET FACILITY 31386 12001 AMNERICAN PETROLEUM RD, 29, 7136 -95, 237403 METALS, VOCS, VOCS 1/1/2005 26 GALENA PARK HARRIS REM/CA HUGHES CHRISTENSEN HOUSTON 3032 5425 POLK ST, HOUSTON 29, 7340 7543 -95, 3176803 METALS, SVOCS, VOCS 1/1/2005 26 GALENA PARK HARRIS REM/CA I HUGHES CHRISTENSEN HOUSTON 30323 5425 POLK ST, HOUSTON 29, 768049 -95, 53087 METALS 10/9/2000 1E HARRIS REM/CA INTERCONTINENTAL TERMINAL S0966 1143 INDEPENDENCE PKWY S, LA PORTE 29, 27, 71027 -95, 9157263 VOCS, CHLORINATED SOLVENTS, FPH HARRIS REM/CA INTERCONTINENTAL TERMINAL S0966 911 HARDY ST, HOUSTON 29, 768049 -95, 53087 METALS 10/9/2000 1				GOODYEAR HOUSTON CHEMICAL							0B/L2	E; Q; V2
HARRIS REM/CA H O CLARKE SERVICE CENTER 3163 12045 MAIN ST STË A, HOUSTON 29.6510017 -95.4526721 OTHER 1/1/1996 20.20 HARRIS REM/CA HALLIBURTON ENERGY SERVICES 30619 3000 N SAM HOUSTON PKWY E, HOUSTON 29.6510017 -95.4526721 OTHER 1/1/1996 22.71/1988 32 HARRIS REM/CA HARDY TOLL ROAD DOWNTOWN CONNECTOR DETENTION BASIN T323 3200 MAURY ST, HOUSTON 29.7724516 -95.3501708 CHLORINIATED SOLVENTS, SVOCS, METALS 8/17/2015 4/2 HARRIS REM/CA HARRIS COUNTY MOSQUITO T3087 6104 DIXIE DR, HOUSTON 29.77604 -95.320798 METALS 5/15/2013 4/4 HARRIS REM/CA HOUSTON TERMINAL 35842 2661 STEVENS ST, HOUSTON 29.77604 -95.34444 PETROLEUM (BTEX) 5/8/2002 2/19/1988 4/4 HARRIS REM/CA HOUSTON TREFI MARKET FACILITY 36395 8425 MARKET ST, HOUSTON 29.71325 -95.232403 METALS, VOCS, VOCS 1/1/2005 2/2/2/2012 2/2 4/4 4/4 4/2 5/19/2/20	RE	EM/CA			30316	13441 BAY AREA BLVD, PASADENA	29.647222	-95.047222	SVOCS	3/8/2011	5A/L2	E
HARRIS REM/CA HALLIBURTON ENERGY SERVICES 30619 3000 N SAM HOUSTON PKWY E, HOUSTON 29.934171 -95.34069318 VOCS 12/1/1988 38 HARRIS REM/CA HARDY TOLL ROAD DOWNTOWN CONNECTOR DETENTION BASIN CONNECTOR DETENTION BASIN CONNECTOR CONNECT	RE	EM/CA		GROENDYKE CHANNELVIEW FACILITY	31197	8503 SHELDON RD, CHANNELVIEW	29.78808	-95.12486	VOCS	11/9/2007	0B/L2	E;Q
HARRIS REM/CA HALLIBURTON ENERGY SERVICES 30619 3000 N SAM HOUSTON PKWY E, HOUSTON 29.934171 -95.34069318 VOCS 12/1/1988 38 HARRIS REM/CA HARDY TOLL ROAD DOWNTOWN CONNECTOR DETENTION BASIN C T3236 3200 MAURY ST, HOUSTON 29.7924516 -95.3501708 CHLORINATED SOLVENTS, SVOCS, 8/17/2015 04 HARRIS REM/CA HARRIS COUNTY MOSQUITO CONTROL T3087 6104 DIXIE DR, HOUSTON 29.677604 -95.320798 METALS 5/15/2013 44 HARRIS REM/CA HOUSTON TREMINAL 3582 2661 STEVENS ST, HOUSTON 29.677604 -95.320798 METALS 5/15/2013 44 HARRIS REM/CA HOUSTON REFINING 3092 12000 LAWNDALE ST # ST14, HOUSTON 29.77664 -95.32403 METALS, VOCS 2/19/198 44 HARRIS REM/CA HOUSTON TREFINING 3092 12000 LAWNDALE ST # ST14, HOUSTON 29.7736 95.23403 METALS, VOCS 2/19/198 44 HARRIS REM/CA HOUSTON TAR PLANT 31386 6425 MARKET ST, HOUSTON 29.7736 95.23	RE	EM/CA		H O CLARKE SERVICE CENTER	31635	12045 MAIN ST STE A, HOUSTON	29.6510017	-95.4526721	OTHER	1/11/1996	2C/L2	E
CONNECTOR DETENTION BASIN VOCS, METALS C C HARRIS REM/CA HARRIS COUNTY MOSQUITO CONTROL T3087 6104 DIXIE DR, HOUSTON 29.677604 -95.320798 METALS 5/15/2013 4/4 HARRIS REM/CA HOUSTON TERMINAL 35842 2661 STEVENS ST, HOUSTON 29.78694 -95.34444 PETROLEUM (BTEX) 5/8/2002 22 HARRIS REM/CA HOUSTON TERMINAL 35842 2661 STEVENS ST, HOUSTON 29.776 -95.232403 METALS, VOCS 2/19/1988 4/4 HARRIS REM/CA HOUSTON STREET MARKET FACILITY 36395 12000 LAWNDALE ST # ST14, HOUSTON 29.7716 -95.232403 METALS, VOCS 2/19/1988 4/4 HARRIS REM/CA HOUSTON TAR PLANT 31386 12901 AMERICAN PETROLEUM RD, GALENA PARK 29.731055 -95.232403 METALS, VOCS 2/12/19/1988 4/4 HARRIS REM/CA HUGHES CHRISTENSEN HOUSTON 30323 5425 POLK ST, HOUSTON 29.73407543 95.31768039 METALS, SVOCS, VOCS 1/1/2007 0 HARRIS REM/CA INTERCONTINENTAL TERMINALS 30966 1943 INDEPE					30619	3000 N SAM HOUSTON PKWY E,			VOCS	12/1/1988	3B/L2	E
HARRISREM/CAHARRIS COUNTY MOSQUITO CONTROLT30876104 DIXIE DR, HOUSTON29.677604-95.320798METALS5/15/201344HARRISREM/CAHOUSTON HOUSTON TERMINAL HARRIS358422661 STEVENS ST, HOUSTON29.78694-95.34444PETROLEUM (BTEX) METALS, VOCS5/8/2002 2/19/19882/19/198844HARRISREM/CAHOUSTON REFINING HOUSTON TAR PLANT309212000 LAWNDALE ST # ST14, HOUSTON 12000 LAWNDALE ST # ST14, HOUSTON 29.7736-95.2777 -95.22403WETALS, VOCS2/19/198844HARRISREM/CAHOUSTON TAR PLANT3138612901 AMRETCAN PETROLEUM RD, GALENA PARK29.75189817-95.2170WOCS5/29/20132/2HARRISREM/CAHUGHES CHRISTENSEN HOUSTON303235425 POLK ST, HOUSTON29.73407543-95.3176803METALS, SVOCS, VOCS1/1/20052/2HARRISREM/CAINTERCONTINENTAL TERMINALS DEER PARK TERMINAL309661943 INDEPENDENCE PKWY S, LA PORTE29.75189617-95.35087METALS10/9/20001/1/20070/2HARRISREM/CAINTERIOR DRAIN AND SHALLOW85895911 HARDY ST, HOUSTON29.768049-95.35087METALS10/9/20001/1/20070/2HARRISREM/CAI INTERIOR DRAIN AND SHALLOW85895911 HARDY ST, HOUSTON29.768049-95.35087METALS10/9/20001/1/2007HARRISREM/CAI INTERIOR DRAIN FORMER AC LOUDIDATING LA PORTE30772530 WITTER ST, PASADENA29.7290667-95.20129006PETR	RE	EM/CA		CONNECTOR DETENTION BASIN	T3236	3200 MAURY ST, HOUSTON	29.7924516	-95.3501708		8/17/2015	0A/L2	E
HARRISREM/CA REM/CAHOUSTON HOUSTON TERMINAL HOUSTON REFINING35842 300922661 STEVENS ST, HOUSTON 12000 LAWNDALE ST # ST14, HOUSTON 29.71325-95.34444 -95.32403PETROLEUM (BTEX) METALS, VOCS5/8/2002 2/19/198828HARRISREM/CAHOUSTON TREFINING HOUSTON TAR PLANT30992 3138612000 LAWNDALE ST # ST14, HOUSTON 12901 AMERICAN PETROLEUM RD, GALENA PARK29.7786 -95.2777-95.234444 -95.23203METALS, VOCS METALS, VOCS2/19/198844HARRISREM/CAHUGHES CHRISTENSEN HOUSTON DEER PARK TERMINAL309235425 POLK ST, HOUSTON S133229.75189817-95.31768039 -95.2777METALS, PAHS, SVOCS, vOCS3/27/200224HARRISREM/CAINTERCONTINENTAL TERMINALS DEER PARK TERMINAL309661943 INDEPENDENCE PKWY S, LA PORTE SUMP29.751027-95.09157263VOCS1/1/20070EHARRISREM/CAINTERCONTINENTAL TERMINAL DEER PARK TERMINAL309661943 INDEPENDENCE PKWY S, LA PORTE SUMP29.758099-95.35087METALS, PAHS, SVOCS, vOCS1/1/20070EHARRISREM/CAINTERIOR DRAIN AND SHALLOW SUMP85895911 HARDY ST, HOUSTON29.651741-95.057785VOCS, CHLORINATED SOLVENTS1/1/319993/2HARRISREM/CAJASON R MORMAN FORMER AC LIQUIDATING LA PORTE3161811101 FAIRMONT PKWY, LA PORTE29.651741-95.057785VOCS, CHLORINATED SOLVENTS1/2/13/19993/2HARRISREM/CAKINDER MORGAN LIQUID TERMINALS FORMER GATX TERMINALS30772530 WITTE	RE	EM/CA		HARRIS COUNTY MOSQUITO	T3087	6104 DIXIE DR, HOUSTON	29.677604	-95.320798	METALS	5/15/2013	4A/L2	E
HARRISREM/CAHOUSTON REFINING3009212000 LAWNDALE ST # ST14, HOUSTON29.713255-95.232403METALS, VOCS2/19/198844HARRISREM/CAHOUSTON STREET MARKET FACILITY363958425 MARKET ST, HOUSTON29.7736-95.2777VOCS5/29/201324HARRISREM/CAHOUSTON TAR PLANT3138612901 AMERICAN PETROLEUM RD, GALENA PARK29.7736-95.2777VOCS5/29/201324HARRISREM/CAHUGHES CHRISTENSEN HOUSTON303235425 POLK ST, HOUSTON29.73407543-95.31768039METALS, PAHS, SVOCS, VOCS3/27/200224HARRISREM/CAINTERCONTINENTAL TERMINALS309661943 INDEPENDENCE PKWY S, LA PORTE29.72717027-95.09157263VOCS1/1/20070EHARRISREM/CAINTERCONTINENTAL TERMINALS309661943 INDEPENDENCE PKWY S, LA PORTE29.72717027-95.09157263VOCS1/1/20070EHARRISREM/CAINTERIOR DRAIN AND SHALLOW85895911 HARDY ST, HOUSTON29.768049-95.35087METALS10/9/20001EHARRISREM/CAJASON R MORMAN FORMER AC3161811101 FAIRMONT PKWY, LA PORTE29.651741-95.057785VOCS, CHLORINATED SOLVENTS12/13/199936HARRISREM/CAKINDER MORGAN LIQUID TERMINALS30772530 WITTER ST, PASADENA29.7290667-95.20129006PETROLEUM (BTEX)5/18/20100AHARRISREM/CALIBC HOUSTON BAYPORT TERMINALS3098511666 PORT RD, SEABROOK29.6036701 </td <td>RF</td> <td>FM/CA</td> <td></td> <td></td> <td>35842</td> <td>2661 STEVENS ST. HOUSTON</td> <td>29.78694</td> <td>-95.34444</td> <td>PETROLEUM (BTEX)</td> <td>5/8/2002</td> <td>2B/L2</td> <td>E:Q</td>	RF	FM/CA			35842	2661 STEVENS ST. HOUSTON	29.78694	-95.34444	PETROLEUM (BTEX)	5/8/2002	2B/L2	E:Q
HARRISREM/CA REM/CAHOUSTON STREET MARKET FACILITY HARRIS36395 ALSON TAR PLANT8425 MARKET ST, HOUSTON 12901 AMERICAN PETROLEUM RD, GALENA PARK29.7736 29.75189817-95.2777 -95.20441441VOCS METALS, SVOCS, VOCS5/29/2013 1/1/200524 29HARRISREM/CAHUGHES CHRISTENSEN HOUSTON DEER PARK TERMINALS303235425 POLK ST, HOUSTON 1943 INDEPENDENCE PKWY S, LA PORTE29.73407543 29.72717027-95.09157263METALS, PAHS, SVOCS, CHLORINATED SOLVENTS, TPH3/27/200224HARRISREM/CAINTERCONTINENTAL TERMINALS DEER PARK TERMINAL309661943 INDEPENDENCE PKWY S, LA PORTE 29.7271702729.509157263VOCS1/1/20070EHARRISREM/CAINTERIOR DRAIN AND SHALLOW SUMP85895911 HARDY ST, HOUSTON29.768049-95.35087METALS10/9/20001EHARRISREM/CA* INTERIOR DRAIN FORMER AC LIQUIDATING LA PORTE3161811101 FAIRMONT PKWY, LA PORTE SOM WITTER ST, PASADENA29.7290667-95.20129006PETROLEUM (BTEX)5/18/20100AHARRISREM/CAKINDER MORGAN LIQUID TERMINALS FORMER GATX TERMINALS30772530 WITTER ST, PASADENA FORMER ST, PASADENA29.729067-95.0315269TPH, PETROLEUM (BTEX)3/18/20143/HARRISREM/CALBC HOUSTON BAYPORT TERMINAL SO98511666 PORT RD, SEABROOK29.6036701-95.0358269TPH, PETROLEUM (BTEX)3/18/20143/											4A/L2	E;Q
HARRISREM/CAHOUSTON TAR PLANT3138612901 AMERICAN PETROLEUM RD, GALENA PARK29.75189817-95.20441441METALS, SVOCS, VOCS1/1/200524HARRISREM/CAHUGHES CHRISTENSEN HOUSTON303235425 POLK ST, HOUSTON29.73407543-95.31768039METALS, PAHS, SVOCS, VOCS2/7/20022/7HARRISREM/CAINTERCONTINENTAL TERMINALS DEER PARK TERMINAL309661943 INDEPENDENCE PKWY S, LA PORTE29.72717027-95.09157263VOCS1/1/20070/9HARRISREM/CAINTERIOR DRAIN AND SHALLOW85895911 HARDY ST, HOUSTON29.768049-95.35087METALS10/9/20001/1HARRISREM/CAJASON R MORMAN FORMER AC LIQUIDATING LA PORTE3161811101 FAIRMONT PKWY, LA PORTE29.7290667-95.057785VOCS, CHLORINATED SOLVENTS1/1/20073/4HARRISREM/CAKINDER MORGAN LIQUID TERMINALS FORMER GATX TERMINALS3072530 WITTER ST, PASADENA29.7290667-95.20129006PETROLEUM (BTEX)5/18/20100/4HARRISREM/CALBC HOUSTON BAYPORT TERMINALS3098511666 PORT RD, SEABROOK29.6036701-95.0358269TPH, PETROLEUM (BTEX)3/18/2014<											2A/L2	E;Q
HARRISREM/CAHUGHES CHRISTENSEN HOUSTON303235425 POLK ST, HOUSTON29.73407543-95.31768039METALS, PAHS, SVOCS, CHLORINATED SOLVENTS, TPH29.727100224.HARRISREM/CAINTERCONTINENTAL TERMINALS DEER PARK TERMINAL309661943 INDEPENDENCE PKWY S, LA PORTE 911 HARDY ST, HOUSTON29.72717027-95.09157263VOCS11/200706HARRISREM/CA*INTERIOR DRAIN AND SHALLOW SUMP85895911 HARDY ST, HOUSTON29.768049-95.35087METALS10/9/200016HARRISREM/CA*JASON R MORMAN FORMER AC LIQUIDATING LA PORTE3161811101 FAIRMONT PKWY, LA PORTE S30 WITTER ST, PASADENA29.651741-95.057785VOCS, CHLORINATED SOLVENTS VOCS, CHLORINATED SOLVENTS12/13/199936HARRISREM/CAKINDER MORGAN LIQUID TERMINALS FORMER GATX TERMINALS3072530 WITTER ST, PASADENA FORMER GATX TERMINALS29.7290667-95.0358269TPH, PETROLEUM (BTEX)3/18/201436HARRISREM/CALBC HOUSTON BAYPORT TERMINAL FORMER GATX TERMINALS3098511666 PORT RD, SEABROOK29.6036701-95.0358269TPH, PETROLEUM (BTEX)3/18/201436						12901 AMERICAN PETROLEUM RD,					2B/L2	E;Q
HARRISREM/CAINTERCONTINENTAL TERMINALS DEER PARK TERMINAL309661943 INDEPENDENCE PKWY S, LA PORTE 1943 INDEPENDENCE PKWY S, LA PORTE29.72717027 95.0915726395.09157263VOCS1/1/20070EHARRISREM/CA*INTERIOR DRAIN AND SHALLOW SUMP85895911 HARDY ST, HOUSTON29.768049-95.35087METALS10/9/20001eHARRISREM/CAJASON R MORMAN FORMER AC LIQUIDATING LA PORTE3161811101 FAIRMONT PKWY, LA PORTE29.651741-95.057785VOCS, CHLORINATED SOLVENTS12/13/199934HARRISREM/CAKINDER MORGAN LIQUID TERMINALS3072530 WITTER ST, PASADENA29.7290667-95.20129006PETROLEUM (BTEX)5/18/201004HARRISREM/CALBC HOUSTON BAYPORT TERMINAL3098511666 PORT RD, SEABROOK29.6036701-95.0358269TPH, PETROLEUM (BTEX)3/18/201434	RE	EM/CA		HUGHES CHRISTENSEN HOUSTON	30323		29.73407543	-95.31768039		3/27/2002	2A/L2	E; Q
HARRIS REM/CA * INTERIOR DRAIN AND SHALLOW 85895 911 HARDY ST, HOUSTON 29.768049 -95.35087 METALS 10/9/2000 1e HARRIS REM/CA JASON R MORMAN FORMER AC 31618 11101 FAIRMONT PKWY, LA PORTE 29.651741 -95.057785 VOCS, CHLORINATED SOLVENTS 12/13/1999 34 HARRIS REM/CA KINDER MORGAN LIQUID TERMINALS 3072 530 WITTER ST, PASADENA 29.7290667 -95.20129006 PETROLEUM (BTEX) 5/18/2010 04 HARRIS REM/CA LBC HOUSTON BAYPORT TERMINALS 30985 11666 PORT RD, SEABROOK 29.6036701 -95.0358269 TPH, PETROLEUM (BTEX) 3/18/2014 3/	RE	EM/CA			30966	1943 INDEPENDENCE PKWY S, LA PORTE	29.72717027	-95.09157263		1/1/2007	0B/L2	E
HARRIS REM/CA JASON R MORMAN FORMER AC 31618 11101 FAIRMONT PKWY, LA PORTE 29.651741 -95.057785 VOCS, CHLORINATED SOLVENTS 12/13/1999 34 HARRIS REM/CA KINDER MORGAN LIQUID TERMINALS 3072 530 WITTER ST, PASADENA 29.7290667 -95.20129006 PETROLEUM (BTEX) 5/18/2010 04 HARRIS REM/CA LBC HOUSTON BAYPORT TERMINALS 30985 11666 PORT RD, SEABROOK 29.6036701 -95.0358269 TPH, PETROLEUM (BTEX) 3/18/2014 3/	RE	EM/CA	*	INTERIOR DRAIN AND SHALLOW	85895	911 HARDY ST, HOUSTON	29.768049	-95.35087	METALS	10/9/2000	1B/L2	E; Q
HARRIS REM/CA KINDER MORGAN LIQUID TERMINALS 30772 FORMER GATX TERMINALS 530 WITTER ST, PASADENA 29.7290667 -95.20129006 PETROLEUM (BTEX) 5/18/2010 0/4 HARRIS REM/CA LBC HOUSTON BAYPORT TERMINAL 30985 11666 PORT RD, SEABROOK 29.6036701 -95.0358269 TPH, PETROLEUM (BTEX) 3/18/2014 3/4	RE	EM/CA		JASON R MORMAN FORMER AC	31618	11101 FAIRMONT PKWY, LA PORTE	29.651741	-95.057785	VOCS, CHLORINATED SOLVENTS	12/13/1999	3A/L2	E; Q; V2
HARRIS REM/CA LBC HOUSTON BAYPORT TERMINAL 30985 11666 PORT RD, SEABROOK 29.6036701 -95.0358269 TPH, PETROLEUM (BTEX) 3/18/2014 3/	RE	EM/CA		KINDER MORGAN LIQUID TERMINALS	30772	530 WITTER ST, PASADENA	29.7290667	-95.20129006	PETROLEUM (BTEX)	5/18/2010	0A/L2	E; Q
	RF	EM/CA			30985	11666 PORT RD, SEABROOK	29,6036701	-95.0358269	TPH, PETROLEUM (BTFX)	3/18/2014	3A/L2	E:Q
HOUSTON				LONE STAR HEAT TREATING							2A/L2	E
	RE	EM/CA			30324	41 TIDAL RD, DEER PARK	29.720555	-95.112777	CHLORINATED SOLVENTS,	2/5/1985	3A/L2	E; Q; V3

COUNTY	NEW DIVISION CASE	FILE NAME	FILE NUMBER	LOCATION	LATITUDE	LONGITUDE	CONTAMINATION DESCRIPTION	DATE	ENF/ACT STATUS	
HARRIS	REM/CA	LYONDELL CHEMICAL BAYPORT	30368	10801 CHOATE RD, PASADENA	29.621111	-95.051111	CHLORINATED SOLVENTS, VOCS	6/16/1997	3A/L2	E; Q; V2
HARRIS	REM/CA	CHOATE PLANT MAGELLAN TERMINALS GALENA PARK TERMINAL	T3315	12901 AMERICAN PETROLEUM RD, GALENA PARK	29.74737535	-95.20486596	ТРН	12/15/2017	1B/L2	E
HARRIS	REM/CA	MARTIN ASPHALT	30677	300 CHRISTI PL, SOUTH HOUSTON	29.66186987	-95.23255939	VOCS	3/28/2007	0B/L2	E
HARRIS	REM/CA	MATHESON TRI-GAS	30287	1920 W FAIRMONT PKWY, LA PORTE	29.65236	-95.03525	CHLORINATED SOLVENTS, VOCS	11/18/2013	2B/L2	E
HARRIS	REM/CA	MCCARTY ROAD LANDFILL GASS RECOVERY FACILITY	72146	9416 LEY RD, HOUSTON	29.830705	-95.248951	METALS, VOCS, TPH	9/26/2015	0A/L2	E
HARRIS	REM/CA	MERICHEM SASOL USA HOUSTON	30595	1914 HADEN RD, HOUSTON	29.760525	-95.176777	CHLORINATED SOLVENTS, SVOCS, VOCS		0A/L2	E
HARRIS	REM/CA	MOTIVA ENTERPRISES - PASADENA TERMINAL	31815	1320 W SHAW AVE, PASADENA	29.71194	-95.22778	TPH, VOCS	2/9/2004	0A/L2	E;Q
HARRIS	REM/CA	MTBE POLYOLS AREA	30676	2502 SHELDON RD, CHANNELVIEW	29.81444	-95.10667	PETROLEUM (BTEX), CHLORINATED SOLVENTS, VOCS		3A/L2	E; Q; V2
HARRIS	REM/CA	NAILOR INDUSTRIES OF TEXAS	T3030	4714 WINFIELD RD, HOUSTON	29.8994	-95.3208	VOCS	8/21/2012	0A/L2	E;Q
HARRIS	REM/CA	NOV R&M PRESSURE CONTROL HOUSTON	84755	7135 ARDMORE ST, HOUSTON	29.692277	-95.379064	PETROLEUM (BTEX)	10/1/2009	0A/L2	E;Q
HARRIS	REM/CA	NOVA CHEMICALS BAYPORT SITE PASADENA	39186	12222 PORT RD, PASADENA		-95.0157412	PETROLEUM (BTEX)	7/8/2003	0A/L2	E;Q
HARRIS	REM/CA	OMSCO - 6230 NAVIGATION BLVD	39537	6230 NAVIGATION BLVD, HOUSTON		-95.31019615	METALS, PETROLEUM (BTEX)	2/20/2007	0B/L2	E;Q
HARRIS HARRIS	REM/CA REM/CA	PACIFIC CLEANERS PCI FACILITY	90632 T3308	6405 ANTOINE DR, HOUSTON 9805 MONROE RD, HOUSTON	29.85995286	-95.47404792 -95.265495	CHLORINATED SOLVENTS CHLORINATED SOLVENTS	2/2/2018 10/18/2016	2A/L2 1A/L2	E; Q; V3 E
HARRIS	REM/CA	PERFECTO CLEANERS	51298	2819 FANNIN ST, HOUSTON	29.743111	-95.205495	VOCS	12/31/2007	0A/L2	E;Q
HARRIS	REM/CA	PHILIP RECLAMATION SERVICES HOUSTON	30271	4050 HOMESTEAD RD, HOUSTON	29.79889	-95.30083	VOCS, CHLORINATED SOLVENTS, METALS	12/16/1994	3A/L2	E;Q
HARRIS	REM/CA	PMSV RIVER OAKS CLEANERS	51304	4206 SAN FELIPE ST, HOUSTON	29.746995	-95.4489747	CHLORINATED SOLVENTS	6/12/1996	4A/L2	E
HARRIS	REM/CA	PPG INDUSTRIES LA PORTE	30553	1901 AVENUE H, LA PORTE	29.65556	-95.0375	METALS	7/1/1992	0A/L2	E
HARRIS	REM/CA	PRAXAIR DEER PARK	30296	622 TIDAL RD, DEER PARK	29.718611	-95.113055	VOCS	4/30/2001	4A/L2	E; Q
HARRIS	REM/CA	PURITY LINE 7	T3388	LOCATED NORTH OF INTERSECTION OF RANCO GRANDE DR AND LAZO CANYON, HOUSTON	29.80413761	-95.13571477	VOCS	10/2/2017	0A/L2	E; Q; V1
HARRIS	REM/CA	ROHM AND HAAS TEXAS DEER PARK PLANT	30041	1900 TIDAL RD, DEER PARK	29.728888	-95.104166	OTHER	2/10/1987	3A/L2	E; Q; V3
HARRIS	REM/CA		71143	3333 FEDERAL RD, PASADENA	29.66	-95.19306	CHLORINATED SOLVENTS, VOCS	8/1/1994	3A/L2	E; Q; V2
HARRIS	REM/CA	SCHUMACHER POLK STREET FACILITY	31579	5610 POLK ST, HOUSTON	29.73277364	-95.31653235	CHLORINATED SOLVENTS, METALS	8/5/1995	2B/L2	E;Q
HARRIS	REM/CA	SEKISUI VAM PIPELINE EASEMENT 2014 RELEASE SITE 2	T3218	700 FEET EAST OF N WITTER STREET, PASADENA		-95.20034643	SVOCS	5/19/2015	0B/L2	E
HARRIS	REM/CA	SEKISUI VAM PIPELINE EASEMENT 2014 RELEASE SITE 3	T3219	530 WITTER ST, PASADENA	29.7290667	-95.20129006	SVOCS	2/10/2015	0B/L2	E
HARRIS	REM/CA	SEMINOLE TUBULAR PRODUCTS FORMER BAKER HUGHES	20327	6247 NAVIGATION BLVD, HOUSTON		-95.31067815	CHLORINATED SOLVENTS	4/1/1989	0A/L2	E; Q
HARRIS	REM/CA	SGL ACOTEC	84254	8320 HEMPSTEAD RD, HOUSTON	29.786944	-95.436388	VOCS	1/1/1994	2A/L2	E
HARRIS	REM/CA	SHAFFER WEST LITTLE YORK ROAD FACILITY	32145	12950 W LITTLE YORK RD, HOUSTON	29.865	-95.620277	CHLORINATED SOLVENTS	12/2/1996	0A/L2	E; Q; V2
HARRIS	REM/CA	SHAW GAS MART	T3159	5606 S SHAVER ST, HOUSTON		-95.22169935	PETROLEUM (BTEX)	5/8/2014	5B/L2	E;Q
HARRIS	REM/CA	SHELDON INDUSTRIAL	30941	18511 BEAUMONT HWY, HOUSTON		-95.1048745	VOCS, METALS, SVOCS	8/20/2010	0A/L2	E;Q
HARRIS HARRIS	REM/CA REM/CA	SHELL OIL DEER PARK SILVER EAGLE DISTRIBUTORS	30007 71768	5900 HIGHWAY 225, DEER PARK 7721 WASHINGTON AVE, HOUSTON	29.726111 29.779355	-95.138333 -95.4330926	VOC, CHLORINATED SOLVENTS VOCS	1/18/1989 7/15/2016	4A/L2 2A/L2	E
HARRIS	REM/CA	SOUTHWEST OILFIELD PRODUCT	87218	10340 WALLISVILLE RD, HOUSTON		-95.4330926	VOCS VOCS, CHLORINATED SOLVENTS	4/25/2016	2A/L2 2A/L2	E
HARRIS	REM/CA	SOUTHWEST SHIPYARD	31208	18310 MARKET ST, CHANNELVIEW	29.789722	-95.065277	CHLORINATED SOLVENTS	1/12/1990	3B/L2	E;Q
HARRIS	REM/CA	STANDCO INDUSTRIES	F0914	2701 FOOTE ST, HOUSTON		-95.3438419	SVOCS	3/27/2015	1A/L2	E;Q
HARRIS	REM/CA	TEX TUBE	31216	1503 N POST OAK RD, HOUSTON		-95.45931726	VOCS, SVOCS	6/26/2006	2D/L2	E; Q; V2
HARRIS	REM/CA	TEXAS PETROCHEMICALS HOUSTON	30417	8600 PARK PLACE BLVD, HOUSTON		-95.25491355	PETROLEUM (BTEX)	3/29/2000	2A/L2	E
HARRIS	REM/CA	TEXAS PIPE THREADERS	34551	4511 BRITTMOORE RD, HOUSTON	29.83702499	-95.57254367	METALS	3/19/2010	2A/L2	E Y
HARRIS	REM/CA	UCR	T2970	7007 PINEMONT DR, HOUSTON		-95.4973939	TPH, CHLORINATED SOLVENTS	1/1/2017	2D/L2	E; Q
HARRIS	REM/CA	UNION PACIFIC RAILROAD HOUSTON TIE PLANT		4910 LIBERTY RD, HOUSTON	29.7863	-95.3213	VOC, SVOCS, TPH, VOCS	1/1/1984	3A/L2	E; Q; V2
HARRIS	REM/CA	UNION PACIFIC RAILROAD WASHINGTON AVE HOUSTON	T1661	7502 WASHINGTON AVE, HOUSTON	29.7794	-95.4315	VOC, SVOCS, CHLORINATED SOLVENTS	6/25/1999	0A/L2	E;Q
HARRIS	REM/CA	VALERO REFINING HOUSTON	30520	9701 MANCHESTER ST, HOUSTON	29.722222	-95.255	PETROLEUM (BTEX)	7/18/1990	3B/L2	E
HARRIS	REM/CA	VARN PRODUCTS	85503	14000 WESTFAIR EAST DR, HOUSTON	29.902222	-95.611388	CHLORINATED SOLVENTS	4/9/2007	0A/L2	E;Q
HARRIS	REM/CA	VOPAK TERMINAL DEER PARK FORMER PAKTANK DEER PARK	33579	2759 INDEPENDENCE PKWY S STE C, LA PORTE		-95.09092397	PETROLEUM (BTEX), TPH	9/15/2004	0A/L2	E
HARRIS	REM/CA	VOPAK TERMINAL GALENA PARK	30566	1500 CLINTON DR, GALENA PARK	29.73333	-95.235636	VOCS	12/1/2007	2A/L2	E; Q
HARRIS	REM/CA	W P BALLARD	78216	2041 JOHANNA DR, HOUSTON	29.809021	-95.483594	CHLORINATED SOLVENTS	9/25/2013	OA/L2	E;Q
			78216 30984 31159	2041 JOHANNA DR, HOUSTON 1002 N RICHEY ST, PASADENA 10802 KATY FWY, HOUSTON	29.72228558	-95.483594 -95.22108613 -95.56689	CHLORINATED SOLVENTS METALS CHLORINATED SOLVENTS, VOCS	9/25/2013 12/23/2013 6/10/1994	0A/L2 5A/L2 2A/L2	E;Q E E

				TEXAS COMMISSION ON ENVIRONMENTA	L QUALITY					
COUNTY	NEW DIVISION CASE	FILE NAME	FILE NUMBER	LOCATION	LATITUDE	LONGITUDE	CONTAMINATION DESCRIPTION	DATE	ENF/ACT STATUS	DATA QUALITY §5.236
HARRIS	REM/CA	WINDMILL LAKES PROPERTY	82892	70000 MINNESOTA ST, HOUSTON	29.621355	-95.239778	VOCS, METALS, SVOCS	10/15/1992	2B/L2	E
HARRIS	REM/CA	OWNERS ASSN HOUSTON	32010	5151 SOUTH LOOP E, HOUSTON	29.683333	-95.341666	VOCS	12/4/1991	1B/L2	E
HARRIS	REM/CA	WOOD PROTECTION HOUSTON YES PREP PUBLIC SCHOOLS	T2889	8329 LAWNDALE ST, HOUSTON		-95.27478443	CHLORINATED SOLVENTS, METALS		0B/L2	E:Q
HARRIS	REM/CA	ZENNECA FORMER STAUFFER	31181	8901 HEMPSTEAD RD, HOUSTON		-95.44653		12/9/1986	2B/L2	E; Q; V3
		MANAGEMENT								, _, .
HARRIS	REM/DCRP	1.25 CLEANERS	DC0265	12379 BISSONNET ST, HOUSTON	29.67572398	-95.597706	CHLORINATED SOLVENTS	7/24/2015	5B/L2	E
HARRIS	REM/DCRP	1634 WESTHEIMER PROPERTY	DC0106	1634 WESTHEIMER, HOUSTON		-95.40067598	CHLORINATED SOLVENTS	1/8/1993	5B/L2	E
HARRIS	REM/DCRP	5 STARS CLEANERS	DC0242	5713 FONDREN RD, HOUSTON		-95.51941499	CHLORINATED SOLVENTS	7/10/2013	5B/L2	
HARRIS HARRIS	REM/DCRP REM/DCRP	99 CENTS CLEANERS A-1 CLEANERS	DC0238 DC0279	8122 FM 1960 RD E, HUMBLE 12754 MEMORIAL DR, HOUSTON		-95.15115686 -95.55807589	CHLORINATED SOLVENTS CHLORINATED SOLVENTS	5/1/2013 8/9/2016	5B/L2	E
HARRIS	REM/DCRP	A-T CLEANERS A-1 DRY CLEANERS	DC0279 DC0199	6 UVALDE RD		-95.18404098	CHLORINATED SOLVENTS CHLORINATED SOLVENTS	10/16/2009	5B/L2 5B/L2	E
HARRIS	REM/DCRP	A-1 DRY CLEANERS	DC0235	7731 WESTHEIMER RD, HOUSTON		-95.50484221	CHLORINATED SOLVENTS	10/17/2012	5B/L2	F
HARRIS	REM/DCRP	AFTON OAKS FINE CLEANERS	DC0291	4701 RICHMOND AVE, HOUSTON		-95.45604704	CHLORINATED SOLVENTS	6/1/2017	5B/L2	E
HARRIS	REM/DCRP	ALAMO CLEANERS	DC0276	6707 WILCREST DR, HOUSTON		-95.57083176	CHLORINATED SOLVENTS	4/1/2016	5B/L2	E
HARRIS	REM/DCRP	BAY PLAZA SHOPPING CENTER	DC0071	2348 NORTH ALEXANDER		-94.94765698	CHLORINATED SOLVENTS	4/22/1996	5B/L2	
HARRIS	REM/DCRP	BEECHNUT CENTRE 1 LP	DC0024	10828 BEECHNUT, HOUSTON		-95.57012698	CHLORINATED SOLVENTS	8/1/1999	5B/L2	
HARRIS	REM/DCRP	BELL CLEANERS - FAIRBANKS PLAZA	DC0117	14163 NORTHWEST FREEWAY, HOUSTON		-95.52740498	CHLORINATED SOLVENTS	4/13/2007	5B/L2	E
HARRIS HARRIS	REM/DCRP REM/DCRP *	BELL CLEANERS - WESTHEIMER BELLNOTT MARTINIZING	DC0194 DC0309	9310 WESTHEIMER RD 13238 BELLAIRE BLVD, HOUSTON		-95.52727498 -95.61632144	CHLORINATED SOLVENTS CHLORINATED SOLVENTS	8/13/2009 7/27/2018	5B/L2 5B/L2	E
HARRIS	REM/DCRP	BEST CLEANERS	DC0209	9600 WESTHEIMER RD		-95.53816287	CHLORINATED SOLVENTS	2/23/1998	5B/L2	L
HARRIS	REM/DCRP	BOSS CLEANERS	DC0283	7342 ANTOINE DR, HOUSTON		-95.47113056	CHLORINATED SOLVENTS	8/17/2016	5B/L2	E
HARRIS	REM/DCRP	CARDINAL CLEANERS	DC0296	2302 BISSONNET ST, HOUSTON		-95.41298072	CHLORINATED SOLVENTS	8/18/2017	5B/L2	E
HARRIS	REM/DCRP	CENTRAL CLEANERS	DC0282	25119 GROGANS MILL RD, THE WOODLANDS	30.12749961	-95.45583636	CHLORINATED SOLVENTS	7/27/2016	5B/L2	E
HARRIS	REM/DCRP	CHAMP CLEANERS	DC0268	6428 FM 1960 RD W, HOUSTON	29.9736512	-95.52612577	CHLORINATED SOLVENTS	8/6/2015	5B/L2	
HARRIS	REM/DCRP	CLASSIC CLEANERS - KINGWOOD	DC0141	1524 KINGWOOD DR		-95.23248882	CHLORINATED SOLVENTS	6/9/1999	5B/L2	E
HARRIS	REM/DCRP	CORNERSTONE PLAZA SHOPPING CENTER FMR DRY CLEANER	DC0138	4051 FM 1960 WEST, HOUSTON		-95.48864892	CHLORINATED SOLVENTS	10/2/2007	5B/L2	E
HARRIS	REM/DCRP	CRAIGS CLEANERS	DC0105	20701 KINGSLAND BOULEVARD, KATY		-95.72988098	CHLORINATED SOLVENTS	3/5/1998	5B/L2	
HARRIS	REM/DCRP	CRAIGS CLEANERS	DC0191	3735 WESTHEIMER RD		-95.44003398	CHLORINATED SOLVENTS	8/17/2009	5B/L2	
HARRIS HARRIS	REM/DCRP REM/DCRP	CROSBY CLEANERS AND LAUNDARY CRYSTAL CLEANERS	DC0170 DC0114	14045 2100 RD 6237 WESTHEIMER		-95.06471898 -95.49384398	CHLORINATED SOLVENTS CHLORINATED SOLVENTS	5/15/2009 6/14/2004	5B/L2 5B/L2	E
HARRIS	REM/DCRP	CUSTOM CLEANERS	DC0040	4517 GARTH RD, BAYTOWN		-95.49384398	CHLORINATED SOLVENTS CHLORINATED SOLVENTS	9/9/2005	5B/L2 5B/L2	E
HARRIS	REM/DCRP	CYPRESS STATION SHOPPING CENTER	DC0098	217 FM 1960, HOUSTON		-95.43061598	CHLORINATED SOLVENTS	10/24/2006	5B/L2	
HARRIS	REM/DCRP	DE BEST CLEANERS	DC0243	12651 BISSONNET ST, HOUSTON	29.67652607	-95.60055688	CHLORINATED SOLVENTS	11/1/2013	5B/L2	E
HARRIS	REM/DCRP	DELUXE CLEANERS	DC0093	13817 CYPRESS NORTH HOUSTON RD, HOUSTON		-95.63027498	CHLORINATED SOLVENTS	7/13/2007	5B/L2	E
HARRIS	REM/DCRP	DRIVE THRU CLEANERS	DC0264	9401 GLENFIELD CT, HOUSTON		-95.495632	CHLORINATED SOLVENTS	5/12/2015	5B/L2	
HARRIS	REM/DCRP	DRY CLEAN IT	DC0207	10915 SCARSDALE BLVD		-95.21304842	CHLORINATED SOLVENTS	4/30/2010	5B/L2	
HARRIS	REM/DCRP	DRY CLEANER SUPER CENTER - CLEAR LAKE	DC0113	1035 CLEAR LAKE CITY BLVD		-95.15649898	CHLORINATED SOLVENTS	2/22/2007	5B/L2	E
HARRIS	REM/DCRP	DRY CLEANER USA	DC0171	10359 CLUB CREEK DR		-95.55441698	CHLORINATED SOLVENTS	11/30/2008	5B/L2	E
HARRIS	REM/DCRP	EMPIRE VENTURES/\$1.25 DRY CLEAN SUPER CENTER		6327 N ELDRIDGE PARKWAY, HOUSTON		-95.60869898	CHLORINATED SOLVENTS	1/30/2007	5B/L2	E
HARRIS	REM/DCRP	ESPRIT CLEANERS	DC0240	3256 WESTHEIMER RD, HOUSTON		-95.42520425	CHLORINATED SOLVENTS	7/31/2013	5B/L2	
HARRIS HARRIS	REM/DCRP REM/DCRP	EXCLUSIVE CLEANERS FASHION FLAIR CLEANERS	DC0202 DC0210	2555 WEST HOLCOMBE 5137 FM 1960		-95.41781047 -95.50756236	CHLORINATED SOLVENTS CHLORINATED SOLVENTS	6/3/2010 8/18/2005	5B/L2 5B/L2	E
HARRIS	REM/DCRP	FMR A-1 DRY CLEANERS	DC0273	6603 S BRAESWOOD BLVD, HOUSTON		-95.50761593	CHLORINATED SOLVENTS	1/19/2016	5B/L2	L
HARRIS	REM/DCRP	FMR CELEBRITY CLEANERS	DC0125	283 LOCKHAVEN DR, HOUSTON		-95.41977598	CHLORINATED SOLVENTS	2/10/1998	5B/L2	E
HARRIS	REM/DCRP	FMR CLEANERS	DC0254	21949 KATY FWY, KATY		-95.7529939	CHLORINATED SOLVENTS	8/28/2014	5B/L2	
HARRIS	REM/DCRP	FMR COMET CLEANERS - WESTHEIMER	DC0208	11950 WESTHEIMER RD		-95.58899804	CHLORINATED SOLVENTS	8/15/2002	5B/L2	
HARRIS	REM/DCRP	FMR CRAIG'S CLEANER	DC0155	9709 WESTHEIMER RD		-95.54112598	CHLORINATED SOLVENTS	11/17/1995	5B/L2	
HARRIS	REM/DCRP *	FMR DRY CLEANER	DC0320	6115 KIRBY DR, HOUSTON		-95.41815966	CHLORINATED SOLVENTS	12/13/2018	5B/L2	-
HARRIS	REM/DCRP	FMR FLAIR DRY CLEANER	DC0115	7416 FAIRBANKS NORTH HOUSTON RD		-95.52423798	CHLORINATED SOLVENTS	2/27/2007	5B/L2	E
HARRIS HARRIS	REM/DCRP REM/DCRP	FMR GLOBE LAUNDRY FMR HALLMARK CLEANERS	DC0065 DC0001	1111 STUWOOD, HOUSTON 4201 SAN FELIPE, HOUSTON		-95.38826098 -95.44887498	CHLORINATED SOLVENTS CHLORINATED SOLVENTS	3/17/2006 2/10/1997	5B/L2 5B/L2	
HARRIS	REM/DCRP	FMR MINKS DRY CLEANERS	DC0248	5141 ANTONE DR, HOUSTON		-95.47422004	CHLORINATED SOLVENTS	5/16/2014	5B/L2 5B/L2	
HARRIS	REM/DCRP *	FMR MW CLEANERS	DC0301	18511 KUYKENDAHL RD, SPRING		-95.48825347	CHLORINATED SOLVENTS	1/26/2018	5B/L2	E
HARRIS	REM/DCRP	FMR OAK VILLAGE CLEANERS	DC0015	10082 LONG POINT RD, HOUSTON		-95.54353383	CHLORINATED SOLVENTS	3/15/2005	5B/L2	
HARRIS	REM/DCRP	FMR ONE HOUR MARTINIZING	DC0258	4515 FM 1960 RD W, HOUSTON		-95.4999438	CHLORINATED SOLVENTS	2/26/2015	5B/L2	E
HARRIS	REM/DCRP	FMR PILGRIM CLEANERS - KINGWOOD	DC0150	3005 WOODLAND HILLS DR, KINGWOOD		-95.21349998	CHLORINATED SOLVENTS	3/1/2008	5B/L2	E
HARRIS	REM/DCRP	FMR PILGRIM DRY CLEANERS - LONG POINT	DC0129	7430 LONG POINT	29.80314105	-95.47760798	CHLORINATED SOLVENTS	8/20/2007	5B/L2	
				TOTO DO						

				TEXAS COMMISSION ON ENVIRONMENT	AL QUALITY					
COUNTY	NEW DIVISION CASE		FILE NUMBER	LOCATION	LATITUDE	LONGITUDE	CONTAMINATION DESCRIPTION	DATE	ENF/ACT STATUS	DATA QUALITY §5.236
HARRIS	REM/DCRP	FMR PILGRIM LAUNDRY - WEST ALABAMA	DC0126	2307 WEST ALABAMA ST	29.73825305	-95.41527898	CHLORINATED SOLVENTS	3/8/2007	5B/L2	
HARRIS	REM/DCRP	FMR PIONEER CLEANERS	DC0012	7140 PARKER RD, HOUSTON	29.85732112	-95.30122944	CHLORINATED SOLVENTS	2/24/2005	5B/L2	E
HARRIS	REM/DCRP	FMR STAR CLEANERS	DC0064	6763 HIGHWAY 6 SOUTH, HOUSTON		-95.64312598		3/11/2004	5B/L2	-
HARRIS	REM/DCRP	FMR WOODFOREST FOODMART	DC0052	388 UVALDE RD, HOUSTON		-95.18740698	CHLORINATED SOLVENTS	4/17/2006	5B/L2	E
HARRIS	REM/DCRP	FORMER BEL AIR CLEANERS	DC0081	4306 GARTH RD, BAYTOWN		-94.97808898		2/23/2007	5B/L2	E
HARRIS	REM/DCRP	FORMER BELAIR CLEANERS FORMER BINDER S SID ONE HOUR CLEANERS	DC0081 DC0175	6069 BISSONNET ST		-95.48831098		11/19/2008	5B/L2	E
HARRIS	REM/DCRP	FORMER CRAIG'S CLEANERS - SHEPARD	DC0104	3520 S SHEPARD DR	29.73442205	-95.41114598	CHLORINATED SOLVENTS	4/4/2007	5B/L2	E
HARRIS	REM/DCRP	FORMER CRESENT CLEANERS	DC0079	2604 SUNSET BLVD, HOUSTON	20 72332005	-95.41882698	CHLORINATED SOLVENTS	7/6/2006	5B/L2	
HARRIS	REM/DCRP	FORMER EXPERT CLEANERS	DC0168	123313 BELLAIRE BLVD SUITE D		-95.59658198		11/7/2008	5B/L2	
HARRIS	REM/DCRP	FORMER KINGS CLEANERS	DC0157	2855 WEST LAKE HOUSTON PARKWAY		-95.18403798		6/9/2008	5B/L2	E
HARRIS	REM/DCRP	FORMER METRO CLEANERS	DC0137 DC0174	6119 WILCREST DR		-95.57112198		11/17/2008	5B/L2	L
										F
HARRIS	REM/DCRP	FORMER PILGRIMS CLEANERS 71	DC0217	4798 BEECHNUT RD		-95.46084935		1/12/2011	5B/L2	-
HARRIS	REM/DCRP	GOOD NEIGHBOR CLEANERS	DC0060	6410 CAVALCADE ST, HOUSTON		-95.30530598		2/10/2006	5B/L2	E
HARRIS	REM/DCRP	GOOD NEIGHBORS CLEANERS	DC0213	2400 BOLSOVER ST		-95.41522326		11/3/2010	5B/L2	
HARRIS	REM/DCRP	GOT SPORTS CLEANERS AND ALTERATIONS	DC0237	2683 WILCREST DR, HOUSTON		-95.57121005	CHLORINATED SOLVENTS	3/7/2013	5B/L2	
HARRIS	REM/DCRP	GREENS IMPERIAL CENTER/TIP TOP CLEANERS	DC0057	17571 IMPERIAL VALLEY DR, HOUSTON		-95.40110998		3/1/1998	5B/L2	E
HARRIS	REM/DCRP	GREG'S CLEANERS	DC0204	7848 HILLCROFT ST		-95.49340164		3/15/2010	5B/L2	
HARRIS	REM/DCRP	HAWTHORNE PLAZA - FORMER IMAGE CLEANERS	DC0108	3407 MONTROSE AVENUE, HOUSTON	29.74196305	-95.39052598	CHLORINATED SOLVENTS	12/26/2006	5B/L2	E
HARRIS	REM/DCRP	IMPERIAL LAUNDRY & CLEANERS	DC0287	3401 HARRISBURG BLVD, HOUSTON	29.74837714	-95.34098623	CHLORINATED SOLVENTS	1/19/2017	5B/L2	E
HARRIS	REM/DCRP	INWOOD EXPERT CLEANERS	DC0187	8450 FONDREN RD, HOUSTON	29.68667432	-95.50998472	CHLORINATED SOLVENTS	6/12/2009	5B/L2	
HARRIS	REM/DCRP	INWOOD PLAZA - FORMER BELL CLEANERS	DC0004	8193 ANTOINE DR, HOUSTON		-95.47465722		12/22/2004	5B/L2	E
HARRIS	REM/DCRP	KB MASTER CLEANERS	DC0250	15210 SPRING CYPRESS RD, CYPRESS	29.98509462	-95.6581431	CHLORINATED SOLVENTS	8/4/2014	5B/L2	
HARRIS	REM/DCRP	LA ROSE CLEANERS	DC0085	3933 BROADWAY ST, HOUSTON		-95.2770668	CHLORINATED SOLVENTS	7/28/2006	5B/L2	F
HARRIS	REM/DCRP	LABELLE CLEANERS	DC0173	5658 TREASCHWIG RD		-95.34784498		11/17/2008	5B/L2	E
HARRIS	REM/DCRP	MEMORIAL VILLAGE DRY CLEANERS	DC0010	949 BUNKER HILL, HOUSTON		-95.53214898		2/9/2005	5B/L2	L
HARRIS	REM/DCRP *	MINNETTE BOESEL	DC0321	4109 MCKINNEY ST, HOUSTON		-95.33683323	CHLORINATED SOLVENTS	12/19/2018	5B/L2	
HARRIS	REM/DCRP	MIRICLE MILE CLEANERS	DC0223			-95.36427393		10/18/2007	5B/L2 5B/L2	E
	REM/DCRP		DC0233 DC0119	1415 LITTLE YORK RD, HOUSTON						E
HARRIS		MORNING STAR CLEANERS		16300 KUKENDAHL RD		-95.46857506		5/3/2007	5B/L2	
HARRIS	REM/DCRP	NEW WAY CLEANERS	DC0196	5980 RENWICK DR		-95.48570488		10/18/2007	5B/L2	
HARRIS	REM/DCRP	NIFTY CLEANERS	DC0028	7555A LONG POINT, HOUSTON		-95.47908098	CHLORINATED SOLVENTS	5/11/2001	5B/L2	
HARRIS	REM/DCRP	NORTHCHESTER VILLAGE SHOPPING CENTER	DC0218	10938 GRANT RD		-95.58259787	CHLORINATED SOLVENTS	1/20/2011	5B/L2	
HARRIS	REM/DCRP	NORTHGATE SHOPPING CENTER	DC0016	2200 FM 1960, HOUSTON		-95.46161894	CHLORINATED SOLVENTS	3/15/2005	5B/L2	E
HARRIS	REM/DCRP	ONE HOUR MARTINIZING	DC0297	2028 E T C JESTER BLVD, HOUSTON	29.80423104	-95.42669023	CHLORINATED SOLVENTS	9/25/2017	5B/L2	E
HARRIS	REM/DCRP	PILGRIM CLEANERS	DC0078	12442 MEMORIAL DR, HOUSTON	29.76649105	-95.54909098	CHLORINATED SOLVENTS	7/3/2006	5B/L2	E
HARRIS	REM/DCRP	PILGRIM DRY CLEANERS	DC0128	13015 HIRAM CLARKE	29.63706805	-95.44597598	CHLORINATED SOLVENTS	1/1/2004	5B/L2	
HARRIS	REM/DCRP	PINEWOOD CLEANER	DC0197	1444 KINGWOOD DR	30.04869303	-95.23359978	CHLORINATED SOLVENTS	9/23/2009	5B/L2	E
HARRIS	REM/DCRP	PRISM	DC0299	2631 REVERE ST, HOUSTON	29.74198151	-95.41605806	CHLORINATED SOLVENTS	11/27/2017	5B/L2	E
HARRIS	REM/DCRP *	PRO CLEANER	DC0315	14623 MEMORIAL DR, HOUSTON		-95.6071327	CHLORINATED SOLVENTS	10/25/2018	5B/L2	
HARRIS	REM/DCRP	RANDALLS CENTER - BAY AREA /FMR ALPINE CLEANERS	DC0145	4903 FAIRMONT PARKWAY		-95.16936598	CHLORINATED SOLVENTS	11/1/1998	5B/L2	E
HARRIS	REM/DCRP	RANDALLS CENTER - BAY AREA /FMR ALPINE CLEANERS	DC0050	3100 FM 528, FRIENDSWOOD	29.52370534	-95.16159293	CHLORINATED SOLVENTS	11/25/1998	5B/L2	E
HARRIS	REM/DCRP	REGENCY CLEANERS	DC0176	2110 HOLLY HALL ST	29.68479405	-95.39940198	CHLORINATED SOLVENTS	12/10/2008	5B/L2	E
HARRIS	REM/DCRP	RYANS DRY CLEANERS	DC0274	3937 SPENCER HWY, PASADENA		-95.18409958		5/10/2016	5B/L2	E
HARRIS	REM/DCRP	RYAN'S EXPRESS CLEANERS	DC0021	216 N BENDER, HUMBLE		-95.26728198		4/7/2005	5B/L2	E
HARRIS	REM/DCRP	RYAN'S EXPRESS CLEANERS	DC0022	480 UVALDE, HOUSTON		-95.18740798		4/7/2005	5B/L2	E
HARRIS	REM/DCRP	SHARPSTOWN CLEANERS	DC0220	7616 CLAREWOOD DR, HOUSTON		-95.51865578		2/2/2011	5B/L2	E
HARRIS	REM/DCRP	SHEPHERD CORNER SHOPPING CENTER	DC0192	2103 W ALABAMA ST, HOUSTON		-95.41111512		7/27/2009	5B/L2	L
HARRIS	REM/DCRP	SIMS CITY CLEANERS INC	DC0270	9623 HILLCROFT ST, HOUSTON	29.67661405	-95.4930193	CHLORINATED SOLVENTS	11/6/2015	5B/L2	E
HARRIS	REM/DCRP	SPARKY'S CLEANERS	DC0003	905 CENTER ST, DEER PARK			CHLORINATED SOLVENTS	12/22/2004	5B/L2	E
HARRIS	REM/DCRP	STERLING CLEANERS	DC0139	8312 BROADWAY, HOUSON		-95.27711498		12/17/2007	5B/L2	E
HARRIS	REM/DCRP	SUMMIT CLEANERS	DC0095	3734-3740 WESTHEIMER, HOUSTON		-95.44018898		7/27/2000	5B/L2	-
HARRIS	REM/DCRP	SUNNY CLEANERS	DC0177	13196 VETERANS MEMORIAL DR		-95.49102398		12/10/2008	5B/L2	E
HARRIS	REM/DCRP	SUPER ROYAL CLEANERS	DC0151	1901 GESSNER DR, STE B, HOUSTON		-95.54572494		4/1/2008	5B/L2	-
		SWANS CLEANERS		2350 W ALABAMA ST, HOUSTON						F
HARRIS	REM/DCRP		DC0271			-95.41554501		10/26/2015	5B/L2	E
HARRIS	REM/DCRP	TOMS FINE CLEANERS	DC0123	7956 WESTHEIMER		-95.50763698		7/24/2002	5B/L2	F
HARRIS	REM/DCRP	TOP 1 HOUR DRY CLEANERS	DC0211	10795 W BELLFORT ST HOUSTON		-95.57015207		7/1/2003		E
HARRIS	REM/DCRP	TOWN PARK CLEANERS	DC0178	6038 S GESSNER DR	29.71427905	-95.54038698	CHLORINATED SOLVENTS	12/10/2008	5B/L2	
				TCEO - 30						

COUNTY	NEW DIVISION CASE		FILE NUMBER	LOCATION	-	LONGITUDE	CONTAMINATION DESCRIPTION	I DATE	ENF/ACT STATUS	DATA QUALITY	§5.236
HARRIS	REM/DCRP	US CLEANERS	DC0236	1942 W GRAY ST, HOUSTON	29 75308887	-95.40580931	CHLORINATED SOLVENTS	10/25/2013	5B/L2		
HARRIS	REM/DCRP	US STAR CLEANERS	DC0234	1570 S DAIRY ASFORD ST STE 111, HOUSTON	29.75194507	-95.60692107	CHLORINATED SOLVENTS	7/31/2013	5B/L2		
HARRIS	REM/DCRP	VERLANDER CLEANERS	DC0263	5108 SPRUCE ST, BELLAIRE		-95.4687573	CHLORINATED SOLVENTS	6/29/2015	5B/L2	_	
HARRIS	REM/DCRP	VILLAGE CLEANERS	DC0229	14646 FM 529 RD, HOUSTON		-95.62802083	CHLORINATED SOLVENTS	12/9/2011	5B/L2	E	
HARRIS	REM/DCRP	WESTBURY TRIANGE CENTER - FORMER LIBERTY CLEANERS	DC0148	5359 WEST BELLFORT AVENUE, HOUSTON		-95.47864298	CHLORINATED SOLVENTS	4/8/2009	5B/L2	E	
HARRIS	REM/DCRP	WESTHEIMER PLAZA - FMR \$1.49 DELUXE CLEANERS	DC0147	16205 WESTHEIMER		-95.67449598	CHLORINATED SOLVENTS	2/25/2008	5B/L2	E	
HARRIS	REM/PST *	0.2 ACRE PAVED VACANT PROPERTY	120483	1116 W GRAY ST, HOUSTON		-95.39271028		3/6/2018	1B/L2	E,Q	
HARRIS HARRIS	REM/PST REM/PST	1ST CHOICE FOOD MART 1ST CHOICE FOOD STORE 1	117077 117693	15103 BELLAIRE BLVD, HOUSTON 7335 FAIRBANKS N HOUSTON RD, HOUSTON	29.70097 29.88243	-95.65283 -95.52526	GASOLINE UNKNOWN	10/26/2005 2/14/2008	2/L2 2/L2	E,Q E,Q	
HARRIS	REM/PST	225 PHILLIPS 66	118478	9934 LA PORTE FWY, HOUSTON	29.70561669	-95.24714644	UNKNOWN	1/26/2011	2/L2	E,Q	
HARRIS	REM/PST	A & L AUTOMOTIVE SERVICE	120312	3818 NASA PKWY, EL LAGO	29.56442919	-95.04964332	GASOLINE	8/12/2017	2/L2	E,Q	Y
HARRIS	REM/PST *	A C MOBILE	120370	15515 KUYKENDAHL RD, HOUSTON	30.00267516	-95.46069596	GASOLINE	12/12/2017	2/L2	E,Q	
HARRIS	REM/PST	A MADCO FOOD STORE	116088	7440 LONG POINT RD, HOUSTON		-95.47815452	UNKNOWN	1/26/2004	2/L2	E,Q	
HARRIS	REM/PST *	ABEL MOTORS	119947	2002 N SHEPHERD DR, HOUSTON		-95.40983	GASOLINE, DIESEL	12/22/2015	2/L2	E,Q	
HARRIS	REM/PST	ALL SEASONS	115709	15050 BEECHNUT ST, HOUSTON	29.689894	-95.651652	WASTE OIL	12/11/2002	2/L2	E,Q	
HARRIS	REM/PST	ALMEDA FOOD STORE	119672	9418 ALMEDA GENOA RD, HOUSTON		-95.24808586	GASOLINE, DIESEL	10/22/2014	2/L2	E,Q	
HARRIS	REM/PST *	AM MINI MART 12	112919	12106 HOMESTEAD RD, HOUSTON	29.89954	-95.30059	GASOLINE	1/22/1998	5B/L2	E,Q	N/
HARRIS	KLIVI/FJI	ARCTIC FUEL RETAIL CENTER	120463	11702 JONES RD, HOUSTON		-95.58443068	UNKNOWN	2/5/2018	1B/L2	E,Q	Y
HARRIS HARRIS	REM/PST REM/PST		119960	5019 FULTON ST, HOUSTON		-95.36931418 -95.22932	DIESEL, GASOLINE GASOLINE	4/19/2016	2/L2	E,Q	
			115596	11055 S SAM HOUSTON PKWY E, HOUSTON	29.60134			10/30/2002	2/L2	E,Q	
HARRIS	REM/PST	BEST FOOD MARKET 4	119569	7839 RANKIN RD, HUMBLE		-95.26993946	UNKNOWN	12/5/2014	2/L2	E,Q	
HARRIS HARRIS	REM/PST REM/PST	BRAESWOOD FLORIST INC BRAESWOOD TEXACO	116482 112167	2303 W HOLCOMBE BLVD, HOUSTON 8521 STELLA LINK RD, HOUSTON	29.705986 29.69142	-95.4128 -95.43951645	UNKNOWN UNKNOWN	3/23/2005 2/10/1997	2/L2 5B/L2	E,Q E,Q	
HARRIS	REM/PST REM/PST	BROWNIES 2	115928	1322 UNDERWOOD RD, LA PORTE	29.684592	-95.08811	GASOLINE	7/23/2003	5B/L2 5B/L2	E,Q E,Q	
HARRIS	REM/PST	BUILDING DOLPHIN GRAPHICS	109501	15755 WOODFOREST BLVD, CHANNELVIEW	29.789171	-95.125318	GASOLINE	5/13/1995	2/L2	E,Q	
HARRIS	REM/PST *	CADECO INDUSTRIES	120523	5719 CLINTON DR, HOUSTON	29.76229481	-95.30897191	UNKNOWN	5/8/2018	2/L2	E,Q	
HARRIS	REM/PST	CAR CARES	112967	1020 HOGAN ST, HOUSTON	29.7772	-95.358219	GASOLINE, DIESEL, WASTE OIL	9/15/1997	5B/L2	E,Q	
HARRIS	REM/PST	CHANNELVIEW TEXACO	120157	16121 EAST FWY, CHANNELVIEW	29.782717	-95.113899	GASOLINE	12/27/2016	2/L2	E,Q	
HARRIS	REM/PST	CHEVRON 314	120182	7614 LYONS AVE, HOUSTON		-95.29107424	GASOLINE	2/15/2017	2/L2	E,Q	
HARRIS	REM/PST *	CHEVRON 314 FORMER SUNMART 314	120305	7614 LYONS AVE, HOUSTON		-95.29105659	GASOLINE, DIESEL	3/7/2017	2/L2	E,Q	
HARRIS	REM/PST	CIRCLE A FOOD STORE	117056	11302 HUFFMEISTER RD, HOUSTON	29.93917	-95.6286	UNKNOWN	5/10/2006	2/L2	E,Q	
HARRIS	REM/PST	CITY OF BAYTOWN 3300 N MAIN	120200	3300 N MAIN ST, BAYTOWN		-94.9632793	GASOLINE, DIESEL	12/2/2014	2/L2	E,Q	
HARRIS	REM/PST	COBRA SHELL	119120	17141 I 10 E, CHANNELVIEW	29.7908	-95.09079	UNKNOWN	4/2/2013	2/L2	E,Q	
HARRIS	REM/PST	COLT MART	107511	4103 REED RD, HOUSTON	29.65854	-95.36767	GASOLINE	12/3/1993	5B/L2	E,Q	
HARRIS HARRIS	REM/PST REM/PST *	COMMERCIAL PROPERTY CORNER STORE 2591	115117 120578	8625 W MONTGOMERY RD, HOUSTON 1544 N SHEPHERD DR, HOUSTON	29.87177	-95.43791 -95.40985301	GASOLINE UNKNOWN	7/28/2000 8/28/2018	5B/L2 2/L2	E,Q E,Q	Y
HARRIS	REM/PST *	CORNER STORE 2591 CORNER STORE 2607	120578	2201 SOUTHMORE AVE, PASADENA	29.6920553	-95.182511	UNKNOWN	8/8/2018	2/L2 2/L2	E,Q E,Q	T
HARRIS	REM/PST *	CROSBY STOP N DRIVE	120037	5926 FM 2100 RD, CROSBY	29.914462	-95.0692873	GASOLINE, DIESEL	8/3/2016	2/L2 2/L2	E,Q	
HARRIS	REM/PST	CULLEN SHELL	120170	7401 CULLEN BLVD, HOUSTON	29.68003025		GASOLINE	11/28/2016	2/L2	E,Q	
HARRIS	REM/PST	CULLEN VALERO MART	119530	6626 CULLEN BLVD, HOUSTON		-95.3530981	GASOLINE	10/28/2014	1B/L2	E.Q	
HARRIS	REM/PST	CYPRESS POINT SHELL	119909	16150 SPRING CYPRESS RD, CYPRESS		-95.67144081	GASOLINE	3/10/2016	2/L2	E,Q	
HARRIS	REM/PST	DIAMOND CAR WASH	119188	11722 VETERANS MEMORIAL DR, HOUSTON	29.95398	-95.47224	UNKNOWN	5/21/2013	2/L2	E,Q	
HARRIS	REM/PST	DIAMOND SHAMROCK 562	91308	8203 FONDREN RD, HOUSTON	29.69004	-95.50887	GASOLINE	6/1/1987	2/L2	E,Q	
HARRIS	REM/PST	DIAMOND SHAMROCK 564	112010	9091 S GESSNER RD, HOUSTON	29.68324	-95.528	GASOLINE	11/22/1996	2/L2	E,Q	
HARRIS	REM/PST	DISCOUNT TIRES	104508	8103 FONDREN RD, HOUSTON	29.69117	-95.50939	WASTE OIL, GASOLINE	9/3/1992	2/L2	E,Q	
HARRIS	REM/PST *	DOWNTOWN FUELING CENTER	97962	1320 PRESTON ST, HOUSTON	29.759405	-95.358283	GASOLINE	2/8/1991	5B/L2	E,Q	Y
HARRIS HARRIS	REM/PST * REM/PST *	DRIL QUIP DRIVER PIPELINE	120509 120620	8221 LEGHORN ST, HOUSTON 3316 INDUSTRIAL DR, PEARLAND		-95.52126251 -95.2612363	UNKNOWN UNKNOWN	3/27/2018 10/1/2018	2/L2 1B/L2	E,Q E,Q	ř
HARRIS	REM/PST ^	EL DORADO FOOD MART	120620	245 EL DORADO BLVD, WEBSTER		-95.14901452	GASOLINE	5/1/2018	1B/L2 2/L2	E,Q E,Q	
HARRIS	REM/PST REM/PST	EL TACO RICO	120289	3701 N MAIN ST, HOUSTON		-95.37320771	GASOLINE	7/24/2017	2/L2 2/L2	E,Q E,Q	
HARRIS	REM/PST *	ENVIRONMENTAL IMPACT	120173	299 W GRAY ST, HOUSTON	29.7534511	-95.3856817	UNKNOWN	3/8/2017	5B/L2	E,Q E,Q	
HARRIS	REM/PST	EXXON 6 4656	116034	8605 MEMORIAL DR, HOUSTON	29.77315	-95.45673	UNKNOWN	10/6/2003	2/L2	E,Q	
HARRIS	REM/PST *	FIESTA	99731	5600 MYKAWA RD, HOUSTON	29.693688	-95.326727	GASOLINE	5/23/1991	2/L2	E,Q	
HARRIS	REM/PST	FORMER E G DRIVE INN	117095	300 TIDWELL RD, HOUSTON	29.845478	-95.3716	UNKNOWN	12/18/1998	2/L2	E,Q	
HARRIS	REM/PST	FORMER JRS GROCERY	118729	4627 N HIGHWAY 146, BAYTOWN	29.76804	-94.91968	UNKNOWN	11/14/2011	2/L2	E,Q	
HARRIS	REM/PST	FORMER KEES FULTON GROCERY	113498	9812 FULTON ST, HOUSTON	29.84846	-95.37882	GASOLINE	10/3/1998	2/L2	E,Q	
HARRIS	REM/PST *	FORMER LONGS TIRE	120380	2702 N MAIN ST, BAYTOWN	29.7516052	-94.963399	GASOLINE	9/20/2017	2/L2	E,Q	
HARRIS	REM/PST	FORMER ROYAL TRUCK STOP	115808	11618 FM 249, HOUSTON		-95.46321233	GASOLINE, DIESEL	6/4/2003	2/L2	E,Q	
HARRIS	REM/PST	FORMER SERVICE STATION	120053	3354 OLD SPANISH TRL, HOUSTON	29.701144	-95.371656	UNKNOWN	8/19/2016	2/L2	E,Q	
				TCEO - 31							

					TEXAS COMMISSION ON ENVIRONMENTA	AL QUALITY						
COUNTY	DIVISION	NEW CASE	FILE NAME	FILE NUMBER	LOCATION	LATITUDE	LONGITUDE	CONTAMINATION DESCRIPTION	DATE	ENF/ACT STATUS	DATA QUALITY	§5.236
HARRIS	REM/PST		FORMER SHELL	116896	7703 KATY FWY, HOUSTON	29.783486	-95.468806	GASOLINE	2/13/2006	2/L2	E,Q	
HARRIS	REM/PST		FORMER STRIP SHOPPING CTR	119896	110 SHELDON RD, CHANNELVIEW		-95.12394837	GASOLINE	8/20/2015	2/L2	E,Q	
HARRIS	REM/PST	*	FORMER TEXACO STATION	120514	2415 MAIN ST, HOUSTON	29.7459969		UNKNOWN	4/20/2018	2/L2	E,Q	
HARRIS	REM/PST	*	FORMER TEXAS PACKING CO	120227	1119 COMMERCE ST, HOUSTON		-95.35793302	GASOLINE	4/3/2017	2/L2	E,Q	
HARRIS	REM/PST		FORMER WILD WEST GAS	119721	9601 WESTHEIMER RD, HOUSTON		-95.53516463	GASOLINE, DIESEL	6/25/2015	2/L2	E,Q	
HARRIS	REM/PST		FOUR CORNERS CHEVRON	111488	7730 DECKER DR, HIGHLANDS	29.790248	-95.0573	GASOLINE	7/29/1996	5B/L2	E,Q	
HARRIS	REM/PST	*	FOURWAY GROCERY	115827	9228 MESA DR, HOUSTON	29.845615	-95.261978	UNKNOWN	11/18/2003	1B/L2	E,Q	
HARRIS	REM/PST	Ŷ	FUEL DEPOT 6	116672	2610 BROADWAY ST, HOUSTON	29.70304	-95.27838	UNKNOWN	4/14/2005	2/L2	E,Q	
HARRIS HARRIS	REM/PST REM/PST	*	FULTON PROPERTY GATEWAY ACE HARDWARE	118379 120385	3824 FULTON ST, HOUSTON 6860 TELEPHONE RD, HOUSTON	29.795309	-95.365537 -95.28934284	UNKNOWN UNKNOWN	7/16/2010 10/17/2017	2/L2 1B/L2	E,Q E,Q	
HARRIS	REM/PST		GO 4 IT FOOD FUEL	117474	5455 COURT RD, HOUSTON	29.590219	-95.26934284	UNKNOWN	9/13/2004	1B/L2 1B/L2	E,Q	
HARRIS	REM/PST	*	GOODYEAR AUTO SERVICE CENTER	120444	1519 FANNIN ST, HOUSTON	29.75200625		UNKNOWN	2/8/2018	1B/L2 1B/L2	E,Q E,Q	
HARRIS	REM/PST		GRAY STREET STATION	117080	1719 W GRAY ST, HOUSTON	29.753023	-95.401627	UNKNOWN	10/24/2006	2/L2	E,Q	
HARRIS	REM/PST		GULF FREEWAY TEXACO	112963	8115 GULF FWY, HOUSTON	29.68148	-95.27284	GASOLINE	1/12/1998	2/L2	E,Q	
HARRIS	REM/PST		HANDI PLUS 47	116043	24930 ALDINE WESTFIELD RD, SPRING	30.06679	-95.40532	GASOLINE	10/21/2003	2/L2	E,Q	
HARRIS	REM/PST		HANDI STOP 22	116324	7015 N BELT PKWY E, HUMBLE	29.94162	-95.28169	UNKNOWN	8/30/2004	2/L2	E,Q	
HARRIS	REM/PST		HANDI STOP 3	106612	12948 BEAUMONT HWY, HOUSTON	29.83694	-95.19912	GASOLINE	5/5/1993	2/L2	E,Q	
HARRIS	REM/PST		HANDI STOP 37	118613	11931 SPRING CYPRESS RD, TOMBALL	30.0124	-95.60779	UNKNOWN	4/20/2011	2/L2	E,Q	
HARRIS	REM/PST		HANDI STOP 40	116178	6355 WILL CLAYTON PKWY, HUMBLE	29.9836	-95.29622	UNKNOWN	12/18/2002	1B/L2	E,Q	
HARRIS	REM/PST		HANDI STOP 53	115904	8203 FONDREN RD, HOUSTON	29.69004	-95.50887	UNKNOWN	9/16/1999	2/L2	E,Q	
HARRIS	REM/PST		HANDI STOP 55	115445	9091 S GESSNER RD, HOUSTON	29.68324	-95.528	GASOLINE	1/10/2002	2/L2	E,Q	
HARRIS	REM/PST		HANDI STOP 76	117998	3825 MANGUM RD, HOUSTON	29.82503	-95.46253	UNKNOWN	3/26/2009	2/L2	E,Q	
HARRIS	REM/PST		HAPPY GROCERY	118198	7530 HARRISBURG BLVD, HOUSTON	29.73185	-95.29055	UNKNOWN	10/23/2009	2/L2	E,Q	
HARRIS	REM/PST		HCCC PROPERTY	118597	3000 MAIN ST, HOUSTON	29.742804	-95.376393	UNKNOWN	3/1/2011	2/L2	E,Q	
HARRIS	REM/PST	*	HEMPSTEAD TRUCK STOP	120350	14304 HEMPSTEAD RD, HOUSTON		-95.53359314	GASOLINE	6/14/2017	1B/L2	E,Q	
HARRIS	REM/PST	*	HERTZ RENT A CAR	91348	5050 WRIGHT RD, HOUSTON	29.98669	-95.317551	GASOLINE	8/2/2006	1B/L2	E,Q	
HARRIS	REM/PST		HISTORIC GAS STATION	119038	701 E 11TH ST, HOUSTON	29.790935	-95.389793	UNKNOWN	12/12/2012	5B/L2	E,Q	
HARRIS HARRIS	REM/PST REM/PST		HOPCUS MINI MART HOUSTON 231	118720 120021	5902 LOCKWOOD DR, HOUSTON 3102 ELYSIAN ST, HOUSTON	29.81377	-95.31696 -95.35081156	UNKNOWN GASOLINE	12/2/2011 7/15/2016	2/L2 2/L2	E,Q E,Q	
HARRIS	REM/PST REM/PST	*	HOUSTON 231 HOUSTON YACHT CLUB	120021	3620 MIRAMAR DR. LA PORTE	29.6174991	-95.001562	GASOLINE	8/9/2017	2/L2 1B/L2	E,Q E,Q	
HARRIS	REM/PST	*	HUMBLE CHEVRON HUMBLE PLUS 25	120587	1607 S HOUSTON AVE, HUMBLE		-95.26047524	UNKNOWN	9/13/2018	2/L2	E,Q	
HARRIS	REM/PST	*	IBIZA MAGNOLIA PARK APARTMENTS	120506	202 73RD ST, HOUSTON		-95.29587089	UNKNOWN	4/30/2018	2/L2	E,Q	
HARRIS	REM/PST		IRVINGTON FOOD MART	120017	717 NORTH LOOP, HOUSTON		-95.36144748		4/5/2016	2/L2	E,Q	
HARRIS	REM/PST		ISHAQ SHAMROCK 305	115993	7007 SCOTT ST, HOUSTON	29.689465	-95.3631	UNKNOWN	8/29/2003	1B/L2	E,Q	
HARRIS	REM/PST		J T AUTOMOTIVE	110667	9046 WESTVIEW DR, HOUSTON	29.79444	-95.51202	WASTE OIL, GASOLINE	3/14/1996	2/L2	E,Q	
HARRIS	REM/PST		JACKS FOOD STORE	119138	8702 MESA DR, HOUSTON	29.840827	-95.261938	UNKNOWN	7/20/2012	2/L2	E,Q	
HARRIS	REM/PST		KING FUELS FOOD 4	119848	3803 SAN JACINTO ST, HOUSTON	29.73644958	-95.37829049	GASOLINE	12/14/2015	2/L2	E,Q	
HARRIS	REM/PST		KING FUELS FOOD STORE	119850	720 RANKIN RD, HOUSTON	29.96559434	-95.39962603	DIESEL, GASOLINE	12/16/2015	2/L2	E,Q	
HARRIS	REM/PST		KING M FOOD STORE	119404	9201 HOMESTEAD RD, HOUSTON	29.84516	-95.30245	DIESEL, GASOLINE	1/22/2014	2/L2	E,Q	
HARRIS	REM/PST		KING MART 1	118979	5800 ALMEDA RD, HOUSTON		-95.38120598	UNKNOWN	10/12/2012	1B/L2	E,Q	
HARRIS	REM/PST	*	KING SHELL	120583	11907 E SAM HOUSTON PKWY N, HOUSTON	29.8916384	-95.203936	UNKNOWN	8/10/2018	1B/L2	E,Q	Y
HARRIS	REM/PST		KINGWOOD FARMERS MARKET	116462	22310 LOOP 494, HUMBLE	30.036752	-95.253275	UNKNOWN	10/4/2004	2/L2	E,Q	
HARRIS	REM/PST		KIRBY SHELL	119891	2540 W HOLCOMBE BLVD, HOUSTON	29.70646041		UNKNOWN	11/10/2015	2/L2	E,Q	
HARRIS	REM/PST		KS 29	120152	1402 FM 1960 RD W, HOUSTON		-95.4510254	DIESEL, GASOLINE	12/12/2016	2/L2	E,Q	
HARRIS	REM/PST		LAZER ENERGY CO INC	117333	8811 ALMEDA GENOA RD, HOUSTON		-95.258332	UNKNOWN	3/15/2007	1B/L2	E,Q	
HARRIS	REM/PST	*	LOS GAS DIESEL	112333	9501 W TIDWELL RD, HOUSTON		-95.5295939	GASOLINE, DIESEL	5/14/1997	5B/L2	E,Q	
HARRIS HARRIS	REM/PST REM/PST	×	LOVES TRAVEL STOP 234 LUCKY STOP	120355 118784	612 PEDERSON RD, KATY 14455 BAMMEL NORTH HOUSTON RD,	29.78009595 29.986426	-95.8818853 -95.489159	DIESEL UNKNOWN	8/30/2017 2/12/2012	2/L2 2/L2	E,Q E,Q	
					HOUSTON							
HARRIS	REM/PST		M & Y TEXACO	120263	10401 W FAIRMONT PKWY, LA PORTE		-95.07316498	GASOLINE	6/22/2016	2/L2	E,Q	
HARRIS	REM/PST		MADCO GROCERY	119806	4802 FUQUA ST, HOUSTON	29.6135588	-95.45198599	GASOLINE	10/7/2015	2/L2	E,Q	
HARRIS	REM/PST		MAYOS TEXACO	115274	4916 KELLEY ST, HOUSTON	29.813231	-95.321089	DIESEL	9/5/2001	2/L2	E,Q	
HARRIS	REM/PST		MIDTEX OIL TOMBALL WAREHOUSE 93	120332	1311 W MAIN ST, TOMBALL	30.0906	-95.629	GASOLINE	7/12/2017	2/L2	E,Q	
HARRIS	REM/PST	*	MILLERS AUTO	120499	2401 N SHEPHERD DR, HOUSTON	29.8080807	-95.4104611	UNKNOWN	3/27/2018	2/L2	E,Q	
HARRIS	REM/PST	*	MISTER CAR WASH 7	120123	6107 HILLCROFT ST, HOUSTON		-95.4965097	DIESEL, GASOLINE	10/22/2016	2/L2	E,Q	
HARRIS	REM/PST		MISTER CAR WASH 9	120188	9637 FM 1960 BYPASS RD W, HUMBLE		-95.27940138	GASOLINE	1/9/2017	2/L2	E,Q	
HARRIS	REM/PST		MOBIL 440 CORNER STORE	119451	3 EVANSTON ST, HOUSTON	29.80595	-95.17804	UNKNOWN	8/7/2014	2/L2	E,Q	
HARRIS	REM/PST		MOODYS FUEL STOP	120046	13403 STATE HIGHWAY 249, HOUSTON	29.9161457	-95.4878744	GASOLINE	8/15/2016	2/L2	E,Q	
HARRIS	REM/PST		MS BROWNIES GROCERY	119148	1301 W PASADENA BLVD, DEER PARK	29.68212	-95.13458	UNKNOWN	5/20/2013	1B/L2	E,Q	
HARRIS	REM/PST		MUFFLERS N MORE	118305	8517 LONG POINT RD, HOUSTON	29.802894	-95.49843		3/22/2010	2/L2	E,Q	
HARRIS	REM/PST	*	MUNICIPAL SERVICE CENTER	119372	2123 MARKET ST, BAYTOWN	29.730591	-94.992459	GASOLINE	8/28/2013	2/L2	E,Q	
HARRIS	REM/PST	_	MURPHY USA 7012	120510	5745 E SAM HOUSTON PKWY N, HOUSTON		-95.16446088		12/20/2017	2/L2	E,Q	
HARRIS	REM/PST	*	MURPHY USA 7126	120320	5204 FAIRMONT PKWY, PASADENA		-95.16160501	GASOLINE	2/3/2017	2/L2	E,Q	
HARRIS	REM/PST	*	MUSTANG CAT	120521	12800 NORTHWEST FWY, HOUSTON	29.84416109	-95.49241371	UNKNOWN	4/26/2018	2/L2	E,Q	
					TCEO - 32							

					TEXAS COMMISSION ON ENVIRONMENTA	AL QUALITY					
COUNTY	N DIVISION C	NEW CASE	FILE NAME	FILE NUMBER	LOCATION	LATITUDE	LONGITUDE	CONTAMINATION DESCRIPTION	DATE	ENF/ACT STATUS	DATA QUALITY §5.236
HARRIS	REM/PST	*	NAYGROW PROPERTY	120353	2801 POLK ST, HOUSTON		-95.35053366	GASOLINE	7/28/2017	2/L2	E,Q
HARRIS	REM/PST		NEW TERMINAL WHSE	116864	1 WHARF ST, HOUSTON	29.7305	-95.2783	UNKNOWN	3/16/2006	2/L2	E,Q
HARRIS	REM/PST		NOORAANS FOOD STORE	119888	1530 CLINTON DR, GALENA PARK		-95.23603328	DIESEL, GASOLINE	12/18/2015	2/L2	E,Q
HARRIS	REM/PST	*	PARCEL EE048 PROPERTY	118229	4801 HARRISBURG BLVD, HOUSTON	29.743455	-95.32737	UNKNOWN	11/9/2009	2/L2	E,Q
HARRIS	REM/PST		PHILLIPS 66 CO 17433	117866	5502 W AIRPORT BLVD, HOUSTON	29.644841	-95.482507	UNKNOWN	8/25/2008	2/L2	E,Q
HARRIS	REM/PST		PORT SHAMROCK	119980	105 HIGHWAY 146 S, LA PORTE		-95.02855757	GASOLINE	5/5/2016	2/L2	E,Q
HARRIS	REM/PST		POWER MART 4	120181	1601 N ALEXANDER DR, BAYTOWN		-94.95420964	GASOLINE	1/31/2017	2/L2	E,Q
HARRIS HARRIS	REM/PST REM/PST	*	PRIMO FOOD PRIMOS1 FOOD MART	114535 119250	1023 HOGAN ST, HOUSTON 4700 N MAIN ST, HOUSTON	29.77776 29.7978	-95.35809 -95.38197	UNKNOWN UNKNOWN	5/21/1998 7/13/2013	5B/L2 1B/L2	E,Q E,Q
HARRIS	REM/PST REM/PST		PRIMOSTFOOD MART PROPERTY DIVESTITURE 1 ACRE LAND	119250	504 S MAIN ST, HIGHLANDS		-95.05723094	GASOLINE	9/22/2013	2/L2	E,Q E,Q
HARRIS	REM/PST		QUICK EASY	116370	12010 SPRING CYPRESS RD, TOMBALL	30.01298	-95.60822	UNKNOWN	2/18/2004	2/L2	E,Q
HARRIS	REM/PST REM/PST	*	RAINES 66	93978	1001 N SAN JACINTO ST, HOUSTON	29.766975	-95.356518	GASOLINE	3/26/2018	2/L2 2/L2	E,Q E,Q
HARRIS	REM/PST REM/PST		REGENCY CAR WASH	120242	506 HIGHWAY 6 S, HOUSTON		-95.64552757	DIESEL, GASOLINE	4/27/2018	2/L2 2/L2	E,Q E,Q
HARRIS	REM/PST		RESTAURANT BUILDING	120242	2002 YALE ST, HOUSTON	29.8042767	-95.3988775	DIESEL, GASOLINE	1/11/2017	2/L2 2/L2	E,Q
HARRIS	REM/PST		ROYAL CAR WASH	106346	5900 S GESSNER RD, HOUSTON	29.71564	-95.53952	GASOLINE	12/23/1992	5B/L2	E,Q
HARRIS	REM/PST		SAMS DRIVE INN	118789	7005 DECKER DR, BAYTOWN	29.78659	-95.04214	UNKNOWN	2/12/2012	2/L2	E,Q
HARRIS	REM/PST		SAMS MART 3	117059	19931 FM 2920 RD, TOMBALL	30.07998	-95.73603	UNKNOWN	7/18/2006	2/L2	E,Q
HARRIS	REM/PST	*	SAN FELIPE SHELL	120525	5890 SAN FELIPE ST, HOUSTON		-95.48556308	UNKNOWN	5/4/2018	2/L2	E,Q
HARRIS	REM/PST	*	SEARS 1067	120565	400 MEMORIAL CITY WAY, HOUSTON	29.77841963	-95.54394809	UNKNOWN	5/2/2018	1B/L2	E,Q
HARRIS	REM/PST	*	SEATS STORE 1197	120519	9570 SOUTHWEST FWY, HOUSTON		-95.54164509	UNKNOWN	5/3/2018	2/L2	E,Q
HARRIS	REM/PST		SHELDON ROAD TEXACO	107058	817 SHELDON RD, CHANNELVIEW	29.7891	-95.12518	GASOLINE, DIESEL	7/30/1993	5B/L2	E,Q
HARRIS	REM/PST		SHELL	117634	1101 KINGWOOD DR, KINGWOOD	30.049798	-95.240316	UNKNOWN	7/27/2007	2/L2	E,Q
HARRIS	REM/PST		SHELL ST	91693	2302 W HOLCOMBE BLVD, HOUSTON	29.70665	-95.4128	GASOLINE	2/25/1988	2/L2	E,Q
HARRIS	REM/PST		SHELL TPG 251 05	120090	7100 GARTH RD, BAYTOWN	29.8039858	-94.9814022	GASOLINE	4/15/2016	2/L2	E,Q
HARRIS	REM/PST	*	SHELL TPG 571	120382	10 ALDINE BENDER RD, HOUSTON		-95.41050499	GASOLINE	11/2/2017	2/L2	E,Q
HARRIS	REM/PST		SHOP N GO 7	119842	1432 FM 1960 E, HUMBLE		-95.24623972		12/8/2015	2/L2	E,Q
HARRIS	REM/PST	*	SHOP RIGHT	118550	14245 WALLISVILLE RD, HOUSTON	29.806083	-95.196761	UNKNOWN	3/7/2011	2/L2	E,Q
HARRIS	REM/PST	*	SIGMOR SHAMROCK 288	120605	428 E TIDWELL RD, HOUSTON		-95.39446726		9/12/2018	1B/L2	E,Q
HARRIS HARRIS	REM/PST REM/PST		SOUTH HOUSTON FACILITY	119543	4500 S SHAVER ST, HOUSTON	29.64219471 29.6816	-95.209682 -95.3672	GASOLINE, DIESEL	12/23/2013	2/L2 1B/L2	E,Q
HARRIS	REM/PST REM/PST		SOUTH SIDE FOOD MART SOUTHWESTERN MUFFLER BRAKE	115324 117355	3839 SOUTH LOOP E, HOUSTON 110 S HEIGHTS BLVD, HOUSTON	29.6816 29.769166	-95.3672 -95.397407	GASOLINE UNKNOWN	8/23/2001 8/9/2007	1B/L2 1B/L2	E,Q E,Q
HARRIS	REM/PST REM/PST	*	SOUTHWESTERN MUFFLER BRAKE SPACE CENTER CHEVRON 1	120254	2395 CLEAR LAKE CITY BLVD, HOUSTON		-95.397407	GASOLINE	8/9/2007 4/17/2013	1B/L2 2/L2	E,Q E,Q
HARRIS	REM/PST REM/PST		SPACE CENTER CHEVRON T SPECTRA ENERGY	120254	2395 CLEAR LAKE CITY BLVD, HOUSTON 2805 MCKINNEY ST, HOUSTON	29.59227102 29.747577	-95.1387473	GASOLINE	4/1//2013 2/13/2014	2/L2 2/L2	E,Q E,Q
HARRIS	REM/PST		SPEEDWAY JOINT VENTURE	118158	5275 BUFFALO SPEEDWAY, HOUSTON	29.7257335	-95.4277199	UNKNOWN	6/2/2009	2/L2 2/L2	E,Q E,Q
HARRIS	REM/PST		SPRING MART	117937	19255 KUYKENDAHL RD, SPRING	30.04996	-95.49322	UNKNOWN	11/2/2007	2/L2 2/L2	E,Q
HARRIS	REM/PST		STOP N FUEL	114858	3050 FM 1960 RD, HOUSTON	30.02031	-95.3807	GASOLINE, DIESEL	8/18/1999	5B/L2	E,Q
HARRIS	REM/PST		STOP N GO FOOD N GAS	118743	14109 S POST OAK RD, HOUSTON		-95.46482686	UNKNOWN	1/27/2012	1B/L2	E,Q
HARRIS	REM/PST		STOP N SERV 023	110583	10910 BAMMEL NORTH HOUSTON RD, HOUSTON	29.93607	-95.4975	UNKNOWN	3/1/1996	5B/L2	E,Q
HARRIS	REM/PST		STOP N ZIP	116708	14455 MARKET STREET RD, HOUSTON	29.77133	-95.16542	UNKNOWN	10/13/2005	2/L2	E,Q
HARRIS	REM/PST	*	STRIPES 1020	120475	2817 RED BLUFF RD, PASADENA		-95.1715141	UNKNOWN	1/11/2018	1B/L2	E,Q
HARRIS	REM/PST		SUNMART 158	120285	3003 SPEARS RD, HOUSTON	29.9642432	-95.47314636	GASOLINE	7/17/2016	2/L2	E,Q
HARRIS	REM/PST	*	SUNMART 327	120529	11283 HOMESTEAD RD, HOUSTON		-95.30090764	UNKNOWN	5/15/2018	2/L2	E,Q
HARRIS	REM/PST		SUNMART 329	119971	12305 EAST FWY, HOUSTON		-95.2202111	GASOLINE	4/27/2016	2/L2	E,Q
HARRIS	REM/PST		SUNMART 374	119851	12315 FM 1960, HUFFMAN		-95.08942406	GASOLINE, DIESEL	12/23/2015	2/L2	E,Q
HARRIS	REM/PST		SUNNYS CONOCO	116730	13717 S POST OAK RD, HOUSTON	29.62787	-95.46484	UNKNOWN	11/8/2005	2/L2	E,Q
HARRIS	REM/PST	*	SUPER JOHN FOOD MART	120342	5418 GESSNER RD, HOUSTON	29.8451648	-95.5447869	GASOLINE	8/15/2017	2/L2	E,Q
HARRIS	REM/PST		SUPER STOP	115647	7821 HIGHWAY 6 S, HOUSTON	29.69347	-95.64329	UNKNOWN	12/16/2002	2/L2	E,Q
HARRIS	REM/PST		TEXAS FOOD STORE	118659	2144 LITTLE YORK RD, HOUSTON	29.87049	-95.35198	UNKNOWN	1/31/2011	2/L2	E,Q
HARRIS	REM/PST	+	TIME SAVER GAS AND GROCERY	119277	9430 MESA DR, HOUSTON	29.849724	-95.261971	GASOLINE	10/14/2013	2/L2	E,Q
HARRIS	REM/PST	*	TIMEWISE EXXON 834	120429	12355 KATY FWY, HOUSTON		-95.6062336	UNKNOWN	11/9/2017	2/L2	E,Q Y
HARRIS	REM/PST REM/PST		TIMEWISE FOOD STORE 007 00	120446	1336 CROSSTIMBERS ST, HOUSTON	29.8279768	-95.38164774		1/2/2018	1B/L2	E,Q E,Q
HARRIS HARRIS	REM/PST REM/PST		TPG 577 07 UNDEVELOPED LOT MAIN ST	120189 120114	8602 MEMORIAL DR, HOUSTON 2600 N MAIN ST, HOUSTON	29.77354071	-95.45685476 -95.36494247	GASOLINE GASOLINE	2/14/2017 11/2/2016	2/L2 2/L2	E,Q E,Q
HARRIS	REM/PST REM/PST	*	UNIVERSITY SHELL	119041	3505 GULF FWY, HOUSTON	29.78362943	-95.36494247	UNKNOWN	3/21/2018	2/L2 2/L2	E,Q E,Q
HARRIS	REM/PST REM/PST		US MART 109	119624	15795 BELLAIRE BLVD, HOUSTON		-95.66423913	GASOLINE	12/18/2014	2/L2 2/L2	E,Q E,Q
HARRIS	REM/PST		WINNERS CORNER 2	119886	11219 EASTEX FWY, HOUSTON		-95.32602191	GASOLINE	12/10/2015	2/L2 2/L2	E,Q E,Q
HARRIS	REM/SF		BRIO REFINING INC	SUP101	2501 DIXIE FARM RD, FRIENDSWOOD		-95.20333102	1,2 DCA, 1-1-2 TCA, VINYL CHLORIDE, 1,1-DCE, VOC	6/27/1985	4B/L2	E.Q.V3
HARRIS	REM/SF		CRYSTAL CHEMICAL COMPANY	SUP107	3502 ROGERDALE ROAD, HOUSTON	29.72081757	-95.5646286	ARSENIC	8/26/1983	5A/L2	E.Q
HARRIS	REM/SF		DIXIE OIL PROCESSORS INC	SUP108	DIXIE FARM RD, 1.5 MI SW OF IH 45 S AT ELLINGTON FIELD EXIT,		-95.20469999	1,2 DCA, VOC	3/31/1988	4B/L2	E,Q,V3
HARRIS	REM/SF		FEDERATED METALS	SUP112	FRIENDSWOOD BEHIND FED METALS PLANT AT 9200 MARKET ST, HOUSTON	29.76876357	-95.2636366	PCE, TCE, CIS-1,2-DCE, VINYL CHLORIDE, LEAD, BENZENE, RADIONUCLIDES	1/1/2005	3B/L2	Ε, Q
					TCEO 22						

COUNTY	NE DIVISION CA	W SE FILE NAME	FILE NUMBER	LOCATION	LATITUDE	LONGITUDE	CONTAMINATION DESCRIPTION	DATE	ENF/ACT STATUS	DATA QUALITY §5.236
HARRIS	REM/SF	FRENCH LTD	SUP114	2 MI SW OF CROSBY AND 1 MI E OF SAN JACINTO, CROSBY	29.87960001	-95.07390002	BTEX, 1-2 DCA, CHLOROETHANE, TERTIARY-BUTYL ALCOHOL, VINYL CHLORIDE, MTBE, ACETONE, 1,1-DCA, ARSENIC, 1,1, DCE, TCE, CARBON TETRACHLORIDE, CHLOROFORM, CIS-1,2-DCE, DCE, METHYLENE CHLORIDE, PCE (PERCHOLOROETHYLENE), NAPHTHALENE	3/24/1988	4B/L2	E,Q,V3
HARRIS	REM/SF	GENEVA INDUSTRIES - FUHRMANN ENERGY	SUP024	9334 CANNIFF ST, HOUSTON	29.66	-95.25000001	BENZENE, TOLUENE, POLYNUCLEAF AROMATICS, PCB,	R 1/31/1981	5B/L2	E, Q, V3
HARRIS	REM/SF	HIGHLANDS ACID PIT	SUP027	CLEAR LAKE DR, APPROXIMATELY 1.4 MI W OF HIGHLANDS, HIGHLANDS	29.8138547	-95.07999044	ETHYLBENZENE, PCE, XYLENE BENZENE, CADMIUM, PYRIDINE, PHENOL, CHROMIUM, XYLENE, TOLUENE, ARSENIC	4/2/1983	5A/L2	EQV.2.3
HARRIS	REM/SF	HOUSTON SCRAP	SUP009	S OF LOOP 610 & W HIGHWAY 59, HOUSTON	29.80163871	-95.34490549		12/21/1997	5B/L2	E,Q, V2, V3
HARRIS	REM/SF	JENSEN DRIVE SCRAP	SUP013	3603 JENSEN DR, HOUSTON	29.79712944	-95.34290029	PCB	8/30/1996	3B/L2	E, Q, V3
HARRIS	REM/SF	JONES ROAD GROUND WATER PLUME		1/2 MILE N OF INTERSECTION OF JONES RD & FM 1960, HOUSTON		-95.58509064	PCE (PERCHOLOROETHYLENE), 1,2- DCE (CIS & TRANS), VINYL CHLORIDE		5A/L2	E,Q,V3
HARRIS HARRIS	REM/SF REM/SF	MANY DIVERSIFIED INTERESTS INC NORTH CAVALCADE STREET	SUP042 SUP029	1520 OLIVER ST, HOUSTON NE OF INTERSECTION CAVALCADE & MAURY ST; 1 MI SE OF LOOP 610 N & US HIGHWAY 59, HOUSTON	29.76777801 29.80693244	-95.331667 -95.34940337	BENZENE, BENZO(A)PYRENE, LEAD	11/28/2003 8/7/1986	4B/L2 5B/L2	E, Q, V3 E,Q
HARRIS	REM/SF	SAN JACINTO WASTE PITS	SUP160	W BANK OF SAN JACINTO RIVER, N & S OF HWY 10, CHANNELVIEW	29.79465923	-95.06252	DIOXINS	11/1/2013	4B/L2	E,Q,V3
HARRIS	REM/SF	SIKES DISPOSAL PITS	SUP034	OLD US HIGHWAY 90 ON THE E BANK OF THE SAN JACINTO RIVER, CROSBY	29.88166901	-95.08666901	NICKEL, VINYL CHLORIDE, BERYLLIUM,	6/30/1985	5A/L2	E, Q, V3
HARRIS	REM/SF	SOL LYNN - INDUSTRIAL TRANSFORMERS	SUP028	1415, 1417, & 1419 S LOOP 610 W, HOUSTON	29.67888901	-95.398611		12/1/1998	5A/L2	E.Q.V3
HARRIS	REM/SF	SOUTH CAVALCADE STREET	SUP147	NE OF INTERSECTION OF CAVALCADE & MAURY ST 1 MI SE OF LOOP 610 N & US HIGHWAY 59, HOUSTON	29.79833099	-95.34778098	POLYAROMATIC HYDROCARBONS (PAHS & CPAHS), BTEX, NAPHTHALENE, ARSENIC, CHROMIUM, COPPER, LEAD, ZINC	3/28/1985	4B/L2	E,Q,V3
HARRIS	REM/VC	0.5 ACRE COMMERCIAL PROPERTY	2760	2017 PRESTON ST, HOUSTON	29 75616889	-95.35195305	CHLORINATED SOLVENTS	8/7/2015	0B/L2	E
HARRIS	REM/VC	1.49 JET CLEANERS	1863	3670 E FM 528 RD, FRIENDSWOOD		-95.16909213	TPH, SVOCS, METALS	9/7/2005	0B/L2	E
HARRIS	REM/VC	1302 MONTROSE BOULEVARD PROPERTY	2701	1302 MONTROSE BLVD, HOUSTON	29.755277	-95.3925	VOCS, CHLORINATED SOLVENTS, PETROLEUM (BTEX)	10/23/2014	0B/L2	E
HARRIS	REM/VC	1501 BLODGETT STREET	2735	1501 BLODGETT ST, HOUSTON	29.729672	-95.379974	CHLORINATED SOLVENTS, TPH	5/8/2015	0B/L2	F
HARRIS	REM/VC	1508 BINGLE ROAD	2822	1508 BINGLE RD, HOUSTON		-95.50017151	VOCS	7/11/2016	0B/L2	F
HARRIS	REM/VC	2104 LYONS AVE	2602	2104 LYONS AVE, HOUSTON		-95.3472952	CHLORINATED SOLVENTS	8/15/2013	0B/L2	F
HARRIS	REM/VC	2500 SHAKESPEARE	2527	2500 SHAKESPEARE, HOUSTON		-95.4164479	CHLORINATED SOLVENTS	8/16/2012	0B/L2	E
HARRIS	REM/VC *	3004 MAXROY STREET	2924	3004 MAXROY ST, HOUSTON		-95.43083691	VOCS	5/17/2018	0B/L2	Ē
HARRIS	REM/VC	3025 MAXROY STREET SITE	2581	3025 MAXROY ST, HOUSTON		-95.43015807	VOCS	5/10/2013	0B/L2	E
HARRIS	REM/VC	3120 BUFFALO SPEEDWAY	2868	3120 BUFFALO SPEEDWAY, HOUSTON		-95.43090539	METALS, CHLORINATED SOLVENTS		0B/L2	E
HARRIS	REM/VC	400 JENSEN	2812	400 JENSEN DR, HOUSTON		-95.34310457	CHLORINATED SOLVENTS, METALS VOCS		0B/L2 0B/L2	E
HARRIS	REM/VC	4847 BLAFFER	2833	4847 BLAFFER ST, HOUSTON	29 80603256	-95.30698766	CHLORINATED SOLVENTS	9/15/2016	0B/L2	E
HARRIS	REM/VC	5910 NAVIGATION	2905	5910 NAVIGATION BLVD, HOUSTON		-95.31439115	CHLORINATED SOLVENTS, TPH, VOCS	9/6/2017	0B/L2	E; Q; V1
HARRIS	REM/VC	900 910 GEMINI SITE	532	900 THROUGH 910 GEMINI AVE, WEBSTER	29.550635	-95.119307	VOCS, VOCS	5/23/1997	0B/L2	E
HARRIS	REM/VC	9405 E SAM HOUSTON PKWY N	2204	9405 E SAM HOUSTON PKWY N, HOUSTON	29.862	-95.189	METALS	9/3/2008	0B/L2	E
HARRIS	REM/VC	ADA FABRICATION AND MANUFACTUR	1105	2510 E SAM HOUSTON PKWY S, PASADENA	29.67528	-95.15611	VOCS, CHLORINATED SOLVENTS	12/27/1999	0B/L2	E
HARRIS	REM/VC	ADMIRAL LINEN PLANT 2	2803	2116 MCGOWEN ST, HOUSTON	29.7390887	-95.36446723	CHLORINATED SOLVENTS, PETROLEUM (BTEX), VOCS	4/5/2016	0B/L2	E
HARRIS	REM/VC	AG TEX CHEMICALS	2563	802 AVENUE A, KATY	29.787222	-95.821111	OTHER, METALS	1/2/2013	0B/L2	E
HARRIS	REM/VC	AIRE LIQUIDE CONTIGUOUS FACILITIES 3535 & 3543 W 12TH	2719	3535 & 3543 W 12TH ST, HOUSTON	29.791161	-95.441568	CHLORINATED SOLVENTS, VOCS	2/9/2015	0B/L2	E

ST

COUNTY	NEW DIVISION CASE		FILE NUMBER	LOCATION	LATITUDE	LONGITUDE	CONTAMINATION DESCRIPTION	DATE	ENF/ACT STATUS	QUALITY §5.236
HARRIS	REM/VC	AIRE LIQUIDE CONTIGUOUS FACILITIES 3560 & 3570 W 12TH ST	2720	3560 & 3570 W 12TH ST, HOUSTON	29.791666	-95.443055	CHLORINATED SOLVENTS, VOCS	2/9/2015	0B/L2	E
HARRIS	REM/VC	AMERICAN DOOR PRODUCTS	1899	7967 BLANKENSHIP DR, HOUSTON	29.81943089	-95.4897386	METALS, PESTICIDES, METALS, CHLORINATED SOLVENTS, SVOCS, VOCS	2/28/2006	0B/L2	E
HARRIS	REM/VC	AMERICAN TEL AND TEL LON	2777	3303 WESLAYAN ST, HOUSTON	29.73732079	-95.44071836	VOCS, SVOCS, CHLORINATED SOLVENTS	11/9/2015	0B/L2	E
HARRIS	REM/VC	ANDERSON GREENWOOD HOUSTON	845	5425 S RICE AVE, HOUSTON	29.72307024	-95.46579837	CHLORINATED SOLVENTS, TPH, PETROLEUM (BTEX)	10/8/1998	0B/L2	E
HARRIS	REM/VC	ARCHER MOTOR SALES	2169	8711 NORTH FWY, HOUSTON	29.887717	-95.413417	CHLORINATED SOLVENTS	5/9/2008	0B/L2	E
HARRIS	REM/VC	ASHLAND SPECIALTY CHEMICAL	1412	6121 ALMEDA GENOA RD, HOUSTON	29.621666	-95.3125	METALS, SVOCS, VOCS	1/15/2002	0B/L2	E
HARRIS	REM/VC	ASPEN MANUFACTURING	1628	5101 HARTWICK RD, HOUSTON	29.885762	-95.315429	VOCS	8/28/2003	0B/L2	E
HARRIS	REM/VC	ATC PLASTICS	2915	1235 KRESS ST AND 1240 GAZIN ST, HOUSTON	29.76565623	-95.30659352	CHLORINATED SOLVENTS	8/15/2017	0B/L2	Ē
HARRIS	REM/VC	AWTY SCHOOL RD PROPERTY	1870	1000 SILBER RD, HOUSTON		-95.4679605	CHLORINATED SOLVENTS, VOCS	10/18/2005	0B/L2	E
HARRIS	REM/VC	BALDWINS INDUSTRIAL SERVICES	1730	925 S LOOP W, HOUSTON	29.6777424	-95.39096849	CHLORINATED SOLVENTS, VOCS	8/17/2004	0B/L2	E
HARRIS	REM/VC	BAYPORT PLANT	2297	10201 BAY AREA BLVD, PASADENA	29.611666	-95.054722	VOCS, METALS, HERBICIDES	1/29/2010	0B/L2	E
HARRIS	REM/VC	BELTWAY 8 DREDGE MATERIAL PLACEMENT AREA	1897	NEC OF THE INTERSECTION OF BELTWAY 8 AND THE HOUSTON SHIP CHANNEL AND SEC OF BELTWAY 8 AND JACINTOPORT BLVD, HOUSTON	29.74664571	-95.13861317	METALS	1/13/2006	0B/L2	E
HARRIS	REM/VC	BLOCK 39	2588	502 W 25TH ST, HOUSTON	29.808826	-95.407133	CHLORINATED SOLVENTS	6/14/2013	0B/L2	E
HARRIS	REM/VC	BLOCK 94	2778	801 FANNIN ST, HOUSTON		-95.36287333		11/4/2015	0B/L2	E
HARRIS	REM/VC	BODYCOTE THERMAL PROCESSING	2876	4111 ROBERTSON ST. HOUSTON		-95.35745915	METALS, CHLORINATED SOLVENTS		0B/L2	E
HARRIS	REM/VC	BOILER TUBE OF AMERICA LA PORTE	1725	240 E BARBOURS CUT BLVD, LA PORTE	29.67306	-95.01778	CHLORINATED SOLVENTS, VOCS, SVOCS, METALS, TPH, PCBS	8/9/2004	0B/L2	E
HARRIS	REM/VC	BUFFALO POINTE TRACT D	2862	1600 FT NW OF THE INTERSECTION OF KIRBY DR AND N HOLMES RD, HOUSTON	29.6675	-95.4179	METALS, CHLORINATED SOLVENTS	1/9/2017	0B/L2	E
HARRIS	REM/VC	CAMERON - KATY ROAD FACILITY	221	1000 SILBER RD, HOUSTON	29.78757163	-95.46483679	VOCS, CHLORINATED SOLVENTS	6/15/1996	0B/L2	E
HARRIS	REM/VC	CEMENT MFG/OIL REFINERY	1906	8945 MANCHESTER ST, HOUSTON	29.72389	-95.26667	PETROLEUM (BTEX), VOCS	8/24/2004	0B/L2	E
HARRIS	REM/VC	CES GRIGGS ROAD SITE	2751	4900 4904 GRIGGS RD AND 5910 WAYLAND ST, HOUSTON		-95.3436194	VOCS	4/1/2016	0B/L2	E
HARRIS	REM/VC	CHARTER INTERNATIONAL OIL RESE	887	1505 CENTRAL ST, HOUSTON		-95.25726966	PETROLEUM (BTEX), VOCS	12/8/1998	0B/L2	E
HARRIS	REM/VC	CLARK CLEANERS	2105	4529 FM 1960 RD W, HOUSTON	29.98526271	-95.50056451	VOCS, METALS	10/18/2007	0B/L2	E
HARRIS	REM/VC	COMMERCIAL PROPERTY NEC MEMORIAL & ASBURY	2348	5502 MEMORIAL DR, HOUSTON		-95.41777	CHLORINATED SOLVENTS, METALS		OB/L2	E
HARRIS	REM/VC	COMMERCIAL PROPERTY-6230 BINGLE RD	2486	6230 BINGLE RD, HOUSTON	29.857299	-95.487611	CHLORINATED SOLVENTS	4/20/2012	OB/L2	E
HARRIS	REM/VC	CORROSION PROTECTION SERVICES	2703	340 W 26TH ST, HOUSTON	29.809589	-95.403205	CHLORINATED SOLVENTS	11/10/2014	0B/L2	E
HARRIS	REM/VC	CRANE VALVE SERVICES	1691	3602 W 12TH ST, HOUSTON		-95.44432867	VOCS	4/6/2004	0B/L2	E
HARRIS	REM/VC	CROCKETT OLIVER TRACT	1751	2580 SHEARN ST, HOUSTON	29.7745058	-95.38478242	CHLORINATED SOLVENTS, METALS SVOCS, VOCS, TPH, PESTICIDES	3/11/2005	0B/L2	E
HARRIS	REM/VC	CROWN SERVICES FACILITY	919	7715 KATY FWY, HOUSTON	29.78324432	-95.46890383	VOCS	2/2/1999	0B/L2	E
HARRIS	REM/VC	CRUDE OIL TEST FACILITY	1510	18619 1/2 WOODLAND HILLS DR, HUMBLE		-95.21709128	METALS, VOCS	8/30/2002	0B/L2	E
HARRIS	REM/VC	DASHIELL	1216	1300 UNDERWOOD RD, DEER PARK		-95.08923624	CHLORINATED SOLVENTS	10/17/2000	0B/L2	E
HARRIS	REM/VC	DIXIE CULLEN INTERESTS	2191	4300 DIXIE DR, HOUSTON	29.69997	-95.35216	VOCS	7/30/2008	0B/L2	E
HARRIS	REM/VC	DIXIE ELECTRO PLATING	495	3001 ENGELKE ST, HOUSTON	29.75672571	-95.33914647	METALS, HERBICIDES, PESTICIDES, VOCS, SVOCS, TPH	3/27/1997	0B/L2	E
HARRIS	REM/VC	DOERNER INDUSTRIES	2873	3609 3611 3615 3617 3619 W ALABAMA ST, HOUSTON	29.73737611	-95.434963	CHLORINATED SOLVENTS	10/22/2015	0B/L2	E
HARRIS	REM/VC	DOOR AND WINDOW MANUFACTURING	1672	1615 DART ST, HOUSTON	29.769478	-95.37419144	CHLORINATED SOLVENTS	12/31/2003	0B/L2	E
HARRIS	REM/VC	DRY CLEAN USA	2252	8616 S BRAESWOOD BLVD, HOUSTON		-95.52890524		2/25/2009	0B/L2	E
HARRIS	REM/VC	EARLE M JORGENSEN	1763	5311 CLINTON DR, HOUSTON	29.7652	-95.3178	CHLORINATED SOLVENTS, CHLORINATED SOLVENTS, PAHS, PETROLEUM (BTEX)	4/15/2005	0B/L2	E
HARRIS	REM/VC	EAST END CORRIDOR IV	2234	5209 5219 5304 5314 HARRISBURG BLVD, HOUSTON	29.742168	-95.322624	VOCS, METALS, CHLORINATED SOLVENTS	11/12/2008	0B/L2	E
HARRIS	REM/VC	EAST END CORRIDOR PARCEL EE_113 AT 512 NORWOOD STREET	2521	512 NORWOOD ST, HOUSTON	29.739522	-95.318797	VOCS	8/3/2012	0B/L2	
HARRIS	REM/VC	ECO CLEANERS	2628	2620 S SHEPHERD DR, HOUSTON	29.74126705	-95.4110348	CHLORINATED SOLVENTS	11/8/2013	0B/L2	E
				TCEQ - 35						

				TEXAS COMMISSION ON ENVIRONMENTA	AL QUALITY					
COUNTY	NEW DIVISION CASE		FILE NUMBER	LOCATION	LATITUDE	LONGITUDE	CONTAMINATION DESCRIPTION	DATE	ENF/ACT STATUS	
HARRIS	REM/VC	ELF ATOCHEM NORTH AMERICA	644	18000 CROSBY EASTGATE RD, CROSBY	29.94881273	-95.02316008	METALS, TPH, VOCS, PETROLEUM (BTEX)	10/28/1997	0B/L2	E
HARRIS	REM/VC	ELG IRELAND ALLOYS	1234	11300 FM 529 RD, HOUSTON	29.87860551	-95.57891118	CHLORINATED SOLVENTS	7/27/2000	0B/L2	E
HARRIS	REM/VC	ELLIOTT VALVE	2153	5436 CLAY ST, HOUSTON	29.7330853	-95.31762356	CHLORINATED SOLVENTS	3/12/2008	0B/L2	E
HARRIS	REM/VC	FABRICATION/ASSEMBLY	1525	9720 KATY FWY, HOUSTON	29.7851	-95.5335	CHLORINATED SOLVENTS, VOCS	10/7/2002	0B/L2	E
HARRIS	REM/VC	FELIX CENTER ON KIRBY	2627	5829 KIRBY DR, HOUSTON	29.719278	-95.418119	CHLORINATED SOLVENTS	11/8/2013	0B/L2	E
HARRIS	REM/VC	FISHER SERVICE LA PORTE	966	1831 W E ST, LA PORTE		-95.03736016		4/27/1999	0B/L2	E
HARRIS	REM/VC	FLOWSERVE	1910	2525 W BELLFORT AVE, HOUSTON		-95.41692782	VOCS, TPH, METALS	3/10/2006	0B/L2	F
HARRIS	REM/VC	FORMER CAMERON IRON WORKS	1408	1060 SILBER RD, HOUSTON		-95.46741775	METALS, TPH, VOCS, CHLORINATED SOLVENTS	12/18/2001	0B/L2	E
HARRIS	REM/VC	FORMER CROWN BEVERAGE PACKAGING	2568	5900 CANAL ST, HOUSTON	29.74499009	-95.31479211	VOCS	2/21/2013	0B/L2	E
HARRIS	REM/VC *	FORMER DELUXE CHECK PRINTERS	2962	3900 DACOMA ST, HOUSTON	29.81022575	-95.44966927	CHLORINATED SOLVENTS	7/1/2015	0B/L2	E
HARRIS	REM/VC	FORMER DELUXE CHECK PRINTERS	2894	3900 DACOMA ST, HOUSTON	29.80995613	-95.45014065	CHLORINATED SOLVENTS	7/1/2015	0B/L2	E
HARRIS	REM/VC *	FORMER EXXONMOBIL HOUSTON CHEMICAL PLANT	2948	8230 STEDMAN ST, HOUSTON	29.75270897	-95.27954409	CHLORINATED SOLVENTS, METALS, SVOCS, VOCS, DIOXINS/FURANS	1/1/1999	0B/L2	E
HARRIS	REM/VC	FORMER H&W PETROLEUM	2863	9617 WALLISVILLE RD, HOUSTON	29.79383086	-95.25956692	CHLORINATED SOLVENTS, TPH	1/9/2017	0B/L2	F
HARRIS	REM/VC	FORMER JOY TABERNACLE CHURCH PROPERTY	2729	4906 4910 4922 GRIGGS RD, HOUSTON	29.699421	-95.341582	VOCS, CHLORINATED SOLVENTS	4/6/2015	0B/L2	E
HARRIS	REM/VC	FORMER MAPLEWOOD TEXACO	2902	9770 HILLCROFT ST, HOUSTON	29.67418066	-95.49376908	PETROLEUM (BTEX)	8/21/2017	0B/L2	E
HARRIS	REM/VC *	FORMER SALVAGE YARD	2837	3626 AIRPORT BLVD, HOUSTON	29.64501404	-95.36997172	METALS	10/22/2018	0B/L2	E
HARRIS	REM/VC	FORMER SHELL PROPERTY	2690	5802 NAVIGATION BLVD, HOUSTON		-95.31525896	CHLORINATED SOLVENTS, METALS, VOCS, SVOCS		0B/L2	E
HARRIS	REM/VC	FORMER SUNDOWN AUTO STORAGE	2835	4121 OSAGE ST, HOUSTON		-95.52580701	VOCS	8/17/2016	0B/L2	E
HARRIS	REM/VC	FORMER TEXAS TILE MANUFACTURING FACILITY	2747	1705 OLIVER ST, HOUSTON	29.77447452	-95.38766428	CHLORINATED SOLVENTS, METALS, SVOCS	6/4/2015	0B/L2	E
HARRIS	REM/VC	FORMER WAUKESHA-PEARCE INDUSTR	960	825 S LOOP W # 610, HOUSTON		-95.38839482	CHLORINATED SOLVENTS	4/20/1999	0B/L2	E
HARRIS	REM/VC	FORMER WIRE ROPE WAREHOUSE	2881	5532 HARVEY WILSON DR, HOUSTON	29.75870896	-95.31472954	CHLORINATED SOLVENTS, METALS	3/30/2017	0B/L2	E
HARRIS	REM/VC	FOSTER PRODUCTS	989	6107 INDUSTRIAL WAY, HOUSTON	29.751944	-95.310277	TPH, CHLORINATED SOLVENTS	7/28/1999	0B/L2	E
HARRIS	REM/VC	GE HYDRIL MANUFACTURING HUMBLE PLANT	2261	18000 EASTEX FWY, HUMBLE	29.977589	-95.278279	CHLORINATED SOLVENTS	5/1/2009	0B/L2	E
HARRIS	REM/VC	GEORGIA PACIFIC	1116	10120 HIRSCH RD, HOUSTON	29.85694	-95.31917	CHLORINATED SOLVENTS, PETROLEUM (BTEX), METALS	2/25/2000	0B/L2	E
HARRIS	REM/VC *	GLOBAL WASTE SERVICES	2967	7103 7107 & 7213 E MOUNT HOUSTON RD, HOUSTON	29.8919356	-95.2833829	METALS, OTHER	8/13/2018	0B/L2	E
HARRIS	REM/VC	GMY DBA SPECTRUM RECYCLING	2636	6502 RUSK ST & 0 SUPPLY ROW HOUSTON TX 77011, HOUSTON	29.736291	-95.313209	CHLORINATED SOLVENTS, METALS		0B/L2	E
HARRIS	REM/VC	GOLDEN DUCK MEAT & POULTRY	2453	2619 TEXAS ST, HOUSTON		-95.34807727	METALS, VOCS	1/18/2013	0B/L2	E
HARRIS HARRIS	REM/VC REM/VC	GREENSTREET GULF METALS SITE	2769 1430	1215 MAIN ST, HOUSTON 6712 TELEAN ST, HOUSTON		-95.36635587 -95.30395099	CHLORINATED SOLVENTS, VOCS HERBICIDES, PESTICIDES, METALS, PCBS, SVOCS, TPH, VOCS	10/8/2015 1/11/2002	0B/L2 0B/L2	E
HARRIS	REM/VC	HALLIBURTON GEOPHYSICAL SERVIC	525	6906 SOUTHWEST FWY, HOUSTON	29 70920456	-95.50487315	VOCS, CHLORINATED SOLVENTS	5/14/1997	0B/L2	E
HARRIS	REM/VC	HOLMES ROAD INCINERATOR	1452	3100 BELLFORT ST, HOUSTON		-95.38052138	PESTICIDES, METALS, SVOCS, VOCS	4/11/2002	0B/L2	E
HARRIS	REM/VC	HOUSTON OCTG	2254	13500 INDUSTRIAL RD, HOUSTON	29.756394	-95.19277	METALS	3/18/2009	0B/L2	E
HARRIS	REM/VC	HYDRIL GENERAL	2262	3300 N SAM HOUSTON PKWY E, HOUSTON		-95.33635666	METALS	5/27/2009	0B/L2	E
HARRIS	REM/VC	INSULATION MFG	1387	1370 E 40TH ST, HOUSTON	29.81980375	-95.38179973	VOCS, TPH	9/21/2001	0B/L2	E
HARRIS	REM/VC	J AND B PAVELKA TRUCK AND TRAILER SALES	2756	11113 WALLISVILLE RD, HOUSTON		-95.23539501	CHLORINATED SOLVENTS, METALS		0B/L2	E
HARRIS	REM/VC	JESTER SHOPPING CENTER	1687	2028 E T C JESTER BLVD, HOUSTON	29.804563	-95.424262	METALS, VOCS	3/25/2004	0B/L2	E
HARRIS	REM/VC	KIRKSEY MACHINE	2817	3517 PINEMONT DR, HOUSTON	29.8405179	-95.43369456	VOCS, CHLORINATED SOLVENTS	6/17/2016	0B/L2	E
HARRIS	REM/VC	KLEINWOOD SHOPPING CENTER	1514	7310 LOUETTA RD, SPRING	30.022608	-95.527437	CHLORINATED SOLVENTS	8/29/2002	0B/L2	E
HARRIS	REM/VC	KOCH REFINING CHANNELVIEW TERM	574	16514 DE ZAVALLA RD STE A, CHANNELVIEW	29.7791	-95.1033	PETROLEUM (BTEX), CHLORINATED SOLVENTS	7/24/1997	0B/L2	E
HARRIS	REM/VC	KQUE RADIO TRANSMITTER SITE	498	315 N ENNIS ST, HOUSTON	29.75713799	-95.33952449	METALS	4/3/1997	0B/L2	E
HARRIS	REM/VC	KWIK WASH	2663	1436 STUDEWOOD ST, HOUSTON	29.7982789	-95.3877132	CHLORINATED SOLVENTS	3/31/2014	0B/L2	E
HARRIS	REM/VC	L K INDUSTRIES	2733	6952 LAWNDALE ST, HOUSTON	29.719166	-95.300833	CHLORINATED SOLVENTS	5/4/2015	0B/L2	E
HARRIS	REM/VC	LAKEWOOD FOREST SHOPPING CENTE	1076	21147 STATE HIGHWAY 249, HOUSTON	29.99816833	-95.58216665	CHLORINATED SOLVENTS, METALS, TPH	10/27/1999	0B/L2	E
HARRIS HARRIS	REM/VC REM/VC	LAMAR CLEANERS LITTON RESOURCES SYSTEMS	1094 2117	5335 RICHMOND AVE, HOUSTON 3930 WESTHOLME DR, HOUSTON	29.73056 29.72386067	-95.475 -95.51302218	METALS, PETROLEUM (BTEX), TPH CHLORINATED SOLVENTS	12/9/1999 11/26/2007	0B/L2 0B/L2	E

				TEXAS COMMISSION ON ENVIRONMENT.	AL QUALITY						
COUNTY	NEW DIVISION CASE		FILE NUMBER	LOCATION	LATITUDE	LONGITUDE	CONTAMINATION DESCRIPTION	DATE	ENF/ACT STATUS	DATA QUALITY	§5.236
HARRIS	REM/VC	LONE STAR INDUSTRIES	2068	8901 MANCHESTER ST, HOUSTON	29.721464	-95.269323	METALS, SVOCS, TPH,	6/1/2007	0B/L2	E	
							CHLORINATED SOLVENTS,				
HARRIS	REM/VC	LOOP SHOPPING CENTER	207	9417 MAIN ST. HOUSTON	20 69120256	-95.42353709	VOCS CHLORINATED SOLVENTS	3/19/1996	0B/L2	Е	
HARRIS	REM/VC	LUNSFORD ESTATE PROPERTY /VG	462	1525 N POST OAK RD, HOUSTON	29.79806	-95.42353709		2/14/1997	0B/L2 0B/L2	E	
HARRIS	REM/VC	MAACO 2092	2823	1808 JACQUELYN DR, HOUSTON	29.80329426		CHLORINATED SOLVENTS	7/15/2016	0B/L2	E	
HARRIS	REM/VC *	MAXIMUS COFFEE FACILITY	2968	3900 HARRISBURG BLVD, HOUSTON		-95.33694005	CHLORINATED SOLVENTS, TPH,	10/30/2018	0B/L2	E	
							VOCS				
HARRIS	REM/VC	MCKINLEY PAPER	2526	1300 N POST OAK RD, HOUSTON	29.792777	-95.454166	VOCS	9/24/2012	0B/L2	E	
HARRIS	REM/VC	MEMORIAL GREEN	2700	12601 MEMORIAL DR, HOUSTON	29.765	-95.552222	VOCS, CHLORINATED SOLVENTS	6/16/2015	0B/L2	E	
HARRIS	REM/VC	MERCEDES NORTH HOUSTON	1533	13915 NORTH FWY, HOUSTON	29.96861	-95.42105	CHLORINATED SOLVENTS, VOCS, PETROLEUM (BTEX)	11/12/2002	0B/L2	E	
HARRIS	REM/VC	MIDDLE STREET PROPERTY	1966	VACANT PROPERTY SWC BUFFALO	29.760833	-95.341944	VOCS, TPH, PCBS	8/30/2006	0B/L2	Е	
				BAYOU & MIDDLE ST, HOUSTON							
HARRIS	REM/VC	MIDTOWN REDEVELOPMENT	2907	4201 MAIN ST, HOUSTON		-95.38122788	TPH, VOCS	10/3/2017	0B/L2	E	
HARRIS	REM/VC	MOGAS EAST HARDY ROAD SITE	2727	14330 E HARDY RD, HOUSTON		-95.37710753	CHLORINATED SOLVENTS	3/19/2015	0B/L2	E	
HARRIS	REM/VC	MPI INTEREST	2334	8350 MOSLEY RD, HOUSTON	29.648325	-95.254362	CHLORINATED SOLVENTS	8/19/2010	0B/L2	E	
HARRIS	REM/VC	NAVIGATION BUSINESS PARK	2748	3401-3403 NAVIGATION BLVD,	29.75645169	-95.33656518	METALS	6/5/2015	0B/L2	E	
HARRIS	REM/VC	NORTH 45 PLAZA	2535	HOUSTON 10922 NORTH FWY STE A, HOUSTON	29.923553	-95.4105502	CHLORINATED SOLVENTS	9/21/2012	0B/L2	E	
HARRIS	REM/VC	NORTH VELASCO ROAD PROPERTY L	334	709 N VELASCO ST, HOUSTON	29.75833	-95.3375	METALS	9/9/1996	0B/L2 0B/L2	E	
HARRIS	REM/VC	NUPI AMERICAS	2148	1511 SUPERIOR WAY, HOUSTON		-95.3619901	METALS, TPH, VOCS	3/6/2008	0B/L2	E	
HARRIS	REM/VC	OAKITE PRODUCTS FACILITY	526	10100 HIRSCH RD, HOUSTON		-95.31941411	VOCS	5/14/1997	0B/L2	Ē	
HARRIS	REM/VC	OCCIDENTAL CHEMICAL	348	1000 TIDAL RD, DEER PARK	29.7175	-95.123333	CHLORINATED SOLVENTS, METALS		0B/L2	E	
HARRIS	REM/VC	ODFJELL TERMINALS	2255	12211 PORT RD, SEABROOK		-95.01885692	VOCS, CHLORINATED SOLVENTS,		0B/L2	E	
							HERBICIDES				
HARRIS	REM/VC	OFFICE WAREHOUSE BUILDING	2710	2102-2314 EDWARDS ST EVEN S,	29.771241	-95.381316	CHLORINATED SOLVENTS, VOCS,	1/2/2015	0B/L2	E	
HARRIS	REM/VC		2549	HOUSTON 2700 APPELT DR, HOUSTON	29.767481	-95.144595	METALS VOCS, TPH	11/12/2012	0B/L2	Е	
HARRIS	REIVI/VC	OIL TANKING - 2700 BLOCK APPELT DRIVE	2549	2700 APPELT DR, HOUSTON	29.707481	-95.144595	VOCS, TPH	11/12/2012	UB/L2	E	
HARRIS	REM/VC	OILFIELD EQUIPMENT	1681	8204 FAIRBANKS N HOUSTON RD,	29.900277	-95.524722	CHLORINATED SOLVENTS, TPH,	3/12/2004	0B/L2	E	Y
				HOUSTON			METALS				
HARRIS	REM/VC	OILFIELD PRODUCTS	1647	11835 CHARLES RD, JERSEY VILLAGE	29.883055	-95.586111	CHLORINATED SOLVENTS	10/2/2003	0B/L2	E	
		MANUFACTURING								_	
HARRIS	REM/VC	OLD KATY ROAD DRIVING RANGE	665	10400 KATY FWY, HOUSTON		-95.55499489	CHLORINATED SOLVENTS	12/19/1997	0B/L2	E	
HARRIS HARRIS	REM/VC REM/VC *	OLD KATY ROAD PROPERTY OLSHAN LUMBER PROPERTY	191 2932	10420 KATY FWY, HOUSTON	29.78611	-95.55417	CHLORINATED SOLVENTS	3/5/1996	0B/L2	E	
HARRIS	REIVI/VC	OLSHAN LUMBER PROPERTY	2932	2611 COMMERCE ST 15 25 41 N LIVE OAK ALLEY 2420 2600 2714 CANAL	29./000200/	-95.34411165	CHLORINATED SOLVENTS, METALS	9/24/2018	0B/L2	E	
				ST 27 N DELANO ST, HOUSTON							
HARRIS	REM/VC	PARADIGM VALVE SERVICES	2061	901 W 13TH ST, DEER PARK	29.699693	-95,131761	VOCS, METALS	5/18/2007	0B/L2	Е	
HARRIS	REM/VC	PASADENA COURTHOUSE ANNEX	1954	816 W PASADENA FWY, PASADENA	29.694722	-95.218888	METALS, VOCS, CHLORINATED	8/9/2006	0B/L2	E	
							SOLVENTS, SVOCS				
HARRIS	REM/VC	PEOPLES TRUST FEDERAL CREDIT	2673	413 BASTROP ST, HOUSTON	29.754166	-95.35	SVOCS, METALS, CHLORINATED	5/29/2014	0B/L2	E	
	551440	UNION	<i>(</i>)			05 10007000	SOLVENTS, VOCS	0/14/1005	00 // 0	-	
HARRIS HARRIS	REM/VC REM/VC	PILGRIM CLEANERS - BRIAR RIDGE PILGRIM CLEANERS HOUSTON	63 1788	2538A BRIAR RIDGE DR, HOUSTON 5210 N SHEPHERD DR, HOUSTON	29.7393529 29.8424	-95.49207829 -95.41052	CHLORINATED SOLVENTS CHLORINATED SOLVENTS, VOCS,	9/11/1995 2/2/2005	0B/L2 0B/L2	E	
HARKIS	REIVI/VC	FILGRINI CLEANERS HOUSTON	1700	3210 N SHEPHERD DR, HOUSTON	29.0424	-95.41052	METALS	2/2/2005	UD/LZ	E	
HARRIS	REM/VC	PILGRIMS LAUNDRY	2040	2307 W ALABAMA ST, HOUSTON	29.73805457	-95.41535022	VOCS, SVOCS	3/12/2007	0B/L2	E	
HARRIS	REM/VC	POLO CLEANERS	2088	6210 WESTHEIMER RD, HOUSTON	29.737777	-95.489722		8/13/2007	0B/L2	E	
							METALS				
HARRIS	REM/VC	PORT OF HOUSTON AUTHORITY - SI	579	9887 LAWNDALE ST, HOUSTON		-95.2504864	TPH, PETROLEUM (BTEX), PAHS	11/1/2000	0B/L2	E	
HARRIS	REM/VC	POWER TOOL MANUFACTURING	1633	7007 PINEMONT DR, HOUSTON		-95.4973939	CHLORINATED SOLVENTS, VOCS	9/5/2003	0B/L2	E	
HARRIS	REM/VC	PROLER PROPERTIES	1509	7501 LIBERTY RD, HOUSTON		-95.29276792	METALS	8/26/2002	0B/L2	E	
HARRIS	REM/VC	PROPOSED WOMBLE	689	13605 INDUSTRIAL RD, HOUSTON	29.7525	-95.1819	CHLORINATED SOLVENTS	2/2/1998	0B/L2	E	
HARRIS	REM/VC	QUEST CHEMICAL	2091	12255 FM 529 RD, HOUSTON	29.876388	-95.594722	TPH, VOCS	8/16/2007	0B/L2	E	
HARRIS	REM/VC	REDI PACKAGING	2052	6002 DONOHO ST, HOUSTON	29.678	-95.328	VOCS, METALS	6/15/2007	0B/L2	E	
HARRIS	REM/VC	RESERVE A OF PLEASANT HILL	2808	3814 LYONS AVE, HOUSTON	29.77563807	-95.33097627	CHLORINATED SOLVENTS, CHLORINATED SOLVENTS	5/4/2016	0B/L2	E	
HARRIS	REM/VC	VILLAGE REVAK ENTERPRISES	2130	12204 W FAIRMONT PKWY, LA PORTE	29.6511989	-95.0418048	CHLORINATED SOLVENTS CHLORINATED SOLVENTS, VOCS	1/7/2008	0B/L2	E	
HARRIS	REM/VC	REXAM BEVERAGE CAN	1882	8501 EAST FWY, HOUSTON	29.778794	-95.274044	CHLORINATED SOLVENTS, TPH,	11/15/2005	0B/L2 0B/L2	E	
					_/// 0//14		METALS, PCBS	,, 2000	00/12	-	
HARRIS	REM/VC	REYNOLDS ALUMINUM HOUSTON	2171	10000 NORTH LOOP E, HOUSTON	29.78512307	-95.26706944	VOCS, METALS, CHLORINATED	5/9/2008	0B/L2	E	
		CAN PLANT					SOLVENTS				
HARRIS	REM/VC	SANDVIK ROCK TOOLS FACILITY	837	8760 CLAY RD, HOUSTON	29.834138	-95.510762	CHLORINATED SOLVENTS, METALS		0B/L2	E	
HARRIS	REM/VC	SAYBOLT LAB	1393	1404 S HOUSTON RD, PASADENA	29.6897	-95.2217	PETROLEUM (BTEX)	9/26/2001	0B/L2	E	
HARRIS	REM/VC	SCHLUMBERGER TECHNOLOGY	1848	7030 ARDMORE ST, HOUSTON		-95.38019701	CHLORINATED SOLVENTS	4/7/2008	0B/L2	E	
HARRIS	REM/VC	SERCEL FALLSTONE	1299	10502 FALLSTONE RD, HOUSTON	29.00102589	-95.56383303	CHLORINATED SOLVENTS	1/8/2001	0B/L2	E	
				TCFO - 37							

COUNTY	NEW DIVISION CASE	FILE NAME	FILE NUMBER	LOCATION	-	LONGITUDE	CONTAMINATION DESCRIPTION		ENF/ACT STATUS	DATA QUALITY §5.236
HARRIS	REM/VC		2721	3602 W 11TH ST, HOUSTON	29.78983	-95.439326	PETROLEUM (BTEX)	2/9/2015	0B/L2	E
HARRIS	REM/VC		275	8300 HEMPSTEAD RD, HOUSTON	29.79167	-95.43333	VOCS	6/13/1996	0B/L2	E
HARRIS	REM/VC REM/VC	SOUTH COAST TERMINALS	457	9317 E AVENUE S, HOUSTON		-95.26093585	PETROLEUM (BTEX), VOCS, SVOCS		0B/L2 0B/L2	E
		(MANCHES								
HARRIS	REM/VC REM/VC		2352	3206 HOLMES RD, HOUSTON	29.67540546		TPH, SVOCS	9/30/2010	0B/L2	E
HARRIS		SPECTRUM METAL RECYCLING	2243	308 HUGHES ST, HOUSTON		-95.313399	METALS, VOCS	2/11/2009	OB/L2	E
HARRIS	REM/VC	STANDCO INDUSTRIES	2531	2701 CLINTON DR, HOUSTON		-95.34147172	CHLORINATED SOLVENTS	10/24/2012	0B/L2	E
HARRIS	REM/VC		2439	505 BASTROP ST, HOUSTON	29.753359	-95.350388	CHLORINATED SOLVENTS	10/10/2011	0B/L2	E
HARRIS	REM/VC		2775	2520 MAIN ST, HOUSTON		-95.37394352	TPH, VOCS, METALS	10/27/2015	0B/L2	E
HARRIS	REM/VC		2678	1700-1898 OLIVER ST, HOUSTON		-95.38576769	CHLORINATED SOLVENTS, METALS VOCS		0B/L2	E
HARRIS	REM/VC		1374	9715 STELLA LINK RD, HOUSTON		-95.43946178	VOCS, TPH	7/30/2001	0B/L2	E
HARRIS	REM/VC	SYSTEM PROPERTY DEVELOPMENT	378	1301 PRESTON ST, HOUSTON	29.75917	-95.35861	METALS, PAHS, VOCS	10/22/1996	0B/L2	E
HARRIS	REM/VC		661	5510 S RICE AVE, HOUSTON	29.72333	-95.47028	METALS	1/30/1998	0B/L2	E
HARRIS	REM/VC		2477	621 RICHEY ST, PASADENA	29.699746	-95.21833	VOCS	2/29/2012	0B/L2	E
HARRIS		THERMO ELECTRON	531	411 JACKSON HILL ST, HOUSTON		-95.40234318	VOCS, VOCS, VOCS	5/15/1997	0B/L2	E
HARRIS	REM/VC	TIDELAND SIGNAL	2506	4310 DIRECTORS ROW, HOUSTON	29.80813941	-95.45080638	CHLORINATED SOLVENTS, TPH, VOCS	7/26/2012	0B/L2	E
HARRIS	REM/VC	TIMCO SCRAP PROCESSING	2161	15911 WOOD DR, CHANNELVIEW	29.77528	-95.11222	METALS	5/22/2008	0B/L2	E
HARRIS	REM/VC	TOP STAR CLEANERS	2106	9474 HAMMERLY BLVD, HOUSTON	29.81060997	-95.5249118	CHLORINATED SOLVENTS	10/18/2007	0B/L2	E
HARRIS	REM/VC	TOWN SQUARE/COPPERFIELD SHOPPI	883	8475 HIGHWAY 6 N STE C, HOUSTON	29.90057684	-95.63626532	CHLORINATED SOLVENTS, CHLORINATED SOLVENTS	12/3/1998	0B/L2	E
HARRIS	REM/VC	TRACT 26 OF JAMES COOPER SURVEY	2805	23601 ROTHWOOD RD, SPRING	30.09993003	-95.49348484	TPH, SVOCS	6/24/2015	0B/L2	E
HARRIS	REM/VC	TURCO PRODUCTS, INC.	709	1606 HENDERSON ST, HOUSTON	29.772549	-95.378689	METALS, TPH	2/25/1998	0B/L2	E
HARRIS	REM/VC	TWIN OAKS CLEANERS	1015	3949 RICHMOND AVE, HOUSTON	29.73221361	-95.44076321	CHLORINATED SOLVENTS	7/21/1999	0B/L2	E
HARRIS	REM/VC		2755	6800 DIXIE DR, HOUSTON		-95.30852882	VOCS	6/23/2015	0B/L2	E
HARRIS	REM/VC		669	7010 MYKAWA RD, HOUSTON	29.6768625		CHLORINATED SOLVENTS	12/30/1997	OB/L2	E
HARRIS			1348	SOUTH ST AND HARRINGTON, HOUSTON		-95.36376936	CHLORINATED SOLVENTS, TPH	6/6/2001	0B/L2	E
HARRIS	REM/VC		1478	9401 STRANG RD, LA PORTE	29.70083	-95.08139	CHLORINATED SOLVENTS, VOCS	6/20/2002	0B/L2	E
HARRIS	REM/VC		1066	602 S 16TH ST, LA PORTE	29.65778	-95.03556	CHLORINATED SOLVENTS	10/13/1999	0B/L2	E
HARRIS			2151	12221 N HOUSTON ROSSLYN RD, HOUSTON	29.90861	-95.49611	CHLORINATED SOLVENTS, METALS VOCS, SVOCS, TPH		0B/L2	E
HARRIS	REM/VC	WAL-MART 1409	2374	10750 WESTVIEW DR, HOUSTON	29.7929348	-95.5643502	METALS	5/20/2011	0B/L2	E
HARRIS	REM/VC	WEATHERFORD ENTERRA - WELLCAT	615	950 MCCARTY ST, HOUSTON	29.76944	-95.28333	VOCS, TPH	12/2/2016	0B/L2	E;Q
HARRIS	REM/VC	WEST BELT BUSINESS PARK	1637	10611 HARWIN DR. HOUSTON	29.71620547	-95.55596972	VOCS	9/9/2003	0B/L2	E
HARRIS	REM/VC	WEST DALLAS STREET PARCEL	2543	2606-2616 W DALLAS ST, HOUSTON	29.757316	-95.393427	METALS, CHLORINATED SOLVENTS	12/18/2012	0B/L2	E
HARRIS			1007	1500 WEST LOOP N, HOUSTON	29.79444	-95.45	VOCS, PAHS	7/14/1999	0B/L2	E
HARRIS			13	17011 OLD BEAUMONT HWY 90, HOUSTON		-95.13572193	CHLORINATED SOLVENTS	9/19/1995	0B/L2	E
HARRIS	REM/VC	WIRE ROPE FABRICATION	1610	1902 FEDERAL RD, HOUSTON	29.75356	-95.213558	CHLORINATED SOLVENTS, VOCS	7/17/2003	0B/L2	E
HARRIS	REM/VC	YALE STREET PROPERTY	2732	357 YALE ST, HOUSTON	29.777613	-95.398733	METALS	4/13/2015	0B/L2	E
HARRIS	REM/VCIO		1052	11600 E HARDY RD, HOUSTON		-95.36894047	PENTACHLOROPHENOL	1/25/2017	-/L2	E
HARRIS	REM/VCIO *		1094	5601 NAVIGATION BLVD, HOUSTON		-95.31700661	DCE, 1,1-, DCA, 1-1	2/12/2018	-/L2	E
HARRIS	REM/VCIO	617 FUGATE STREET PROPERTY	904	617 FUGATE ST, HOUSTON		-95.37860804	XYLENES, BENZENE, TOLUENE, CYMENE (ISOPROPYLTOLUENE), CUMENE (ISOPROPYLBENZENE) BUTYLBENZENE, SEC-, BUTYLBENZENE, N-, ETHYL BENZENE, BUTYLBENZENE, TERT-, PROPYLBENZENE, N-	11/22/2013 ,	-/L2	Ε
HARRIS	REM/VCIO	8400 HEMPSTEAD ROAD	983	8400 HEMPSTEAD RD, HOUSTON	29.78709145	-95.4385251	DCE, CIS-1,2-, MTBE, TCE, TCA 1,1,2-, DCE, 1,1-	11/18/2015	-/L2	E
HARRIS	REM/VCIO		1080	3723 WESTHEIMER RD, HOUSTON	29.74128756	-95.4388637	PCE, TCE, VINYL CHLORIDE, DCE, CIS-1,2-	11/20/2017	-/L2	E
HARRIS HARRIS	REM/VCIO * REM/VCIO		1086 1060	210 AND 214 AVONDALE ST, HOUSTON 7721 PINEMONT DR, HOUSTON		-95.38367548 -95.50690185	TCE, PCE, DCE, CIS-1,2- DCE, 1,1-, DCE, CIS-1,2-, VINYL CHLORIDE, TCE, PCE	11/20/2017 3/1/2017	-/L2 -/L2	E E
HARRIS	REM/VCIO *	BINGLE SHOPPING CENTER	1108	1805 BINGLE RD, HOUSTON	29.80395746	-95.50118104	TPH	8/6/2018	-/L2	E
HARRIS	REM/VCIO	BRIARWOOD APARTMENTS	1046	1711 JAMES BOWIE DR, BAYTOWN		-94.94606616	VINYL CHLORIDE, DCE, CIS-1,2-, DCE, 1,1-, PCE, DCE, TRANS- 1,2-, TCE	11/18/2016	-/L2	E
HARRIS	REM/VCIO	C AND J ENERGY SERVICES PROJECT 6325		10771 WESTPARK DR, HOUSTON	29.72093309	-95.56199521	METALS	5/21/2015	-/L2	E
HARRIS	REM/VCIO	C AND J ENERGY SERVICES PROJECT 6326	959	3990 ROGERDALE RD, HOUSTON	29.71949406	-95.56079614	METALS	5/21/2015	-/L2	E

COUNTY	NEW DIVISION CASE		FILE NUMBER	TEXAS COMMISSION ON ENVIRONMENT		LONGITUDE	CONTAMINATION DESCRIPTION	DATE	ENF/ACT STATUS	DATA QUALITY §5.236
HARRIS	REM/VCIO	CHATEAUX DUPRE APARTMENTS	1070	7900 LOCKE LN, HOUSTON	29.7385238	-95.50791751	VINYL CHLORIDE, DCE, TRANS-1,2 , DCA 1,2-, DCE, CIS-1,2-, DCE 1,1-, TCE, PCE, TCA 1,1,2-		-/L2	E
HARRIS	REM/VCIO	CHICK FIL A INC	722	ON KUYKENDAHL RD AT FM 2920 STORE NO 2484, SITE IS RETANGULAR SHAPED APPROX 0.916 ACRE VACANT TRACT OF LAND ASSOC WITH A LARGER 15.019 ACRE WAL-MART RETAIL DEVELOPMENT AT 610 SAWDUST RD, SPRING		-95.45336961	MTBE	5/15/2009	OB/L2	Ε
HARRIS	REM/VCIO	CHICK FIL A RESTAURANT 2820	775	4410 NORTH FWY, HOUSTON	29.82899	-95.38057	METALS	3/22/2011	-/L2	E
HARRIS HARRIS	REM/VCIO REM/VCIO	CUNNINGHAM ELEMENTARY DEEPWATER CORROSION	1007 1053	5100 GULFTON ST, HOUSTON 13813 FM 529 RD, HOUSTON		-95.46915142 -95.61857471	DCE, 1,1-, PCE, TCE DCA, 1,1-, PCE, TCE, DCA, 1,2-, DCE, 1,1-	4/26/2016 11/11/2016	-/L2 -/L2	E
HARRIS	REM/VCIO	DELTA COURT APARTMENTS	1018	3101 S BROADWAY ST, LA PORTE	29.62643382	-95.01789591	DCE, 1,1- DCA, 1-1, CHLOROBENZENE, MTBE DCE, 1,1-	, 8/1/2016	-/L2	E
HARRIS	REM/VCIO	DEMETRY AUTOMOTIVE	1075	15780 BELLAIRE BLVD, HOUSTON	29.69999843	-95.66371242	TPH, TX1005, C6-C12, MTBE, BENZENE	5/9/2017	-/L2	E
HARRIS	REM/VCIO *	DOERNER INDUSTRIES SITE	1098	3609-3611 W ALABAMA ST, HOUSTON		-95.4350025	VINYL CHLORIDE, DCE, TRANS-1,2 , DCE, CIS-1,2-, TCE, PCE		-/L2	E
HARRIS	REM/VCIO	FORMER DISCOUNT TIRE	1066	10929 CHIMNEY ROCK RD, HOUSTON		-95.4759407	DCE, CIS-1,2-, DCE, TRANS-1,2-, PCE, TCE		-/L2	E
HARRIS HARRIS	REM/VCIO REM/VCIO	GE ENERGY MCS FACILITY IBERIABANK AT GREENWAY COMMONS	849 746	10311 WESTPARK DR, HOUSTON 3810 RICHMOND AVE, HOUSTON	29.72198715 29.43586	-95.54984195 -96.26192	ICE VOCS, SVOCS, TPH, CHLORINATED SOLVENTS	11/27/2012 4/15/2010	-/L2 -/L2	E
HARRIS	REM/VCIO	LEGENDS OF MEMORIAL APARTMENTS	1033	910 & 915 SILBER RD, HOUSTON		-95.46835053		10/30/2015	-/L2	Ε
HARRIS HARRIS	REM/VCIO REM/VCIO	PILIES FURNITURE SHOWROOM RIVER OAKS TIRE AND AUTO	1045 1073	3621 W ALABAMA ST, HOUSTON 3720 WESTHEIMER RD, HOUSTON		-95.43560901 -95.43896076	PCE TCE, VINYL CHLORIDE, DCE, CIS- 1,2-, DCE, 1,1-, PCE, DCE, TRANS-1.2-	11/15/2016 10/19/2017	-/L2 -/L2	E E
HARRIS HARRIS	REM/VCIO REM/VCIO	ROYAL GATE APARTMENTS SHEPHERD SHOPPING CENTER	1039 950	1711 GESSNER RD, HOUSTON 2620 S SHEPHERD DR, HOUSTON		-95.54554638 -95.4110437		11/2/2016 2/18/2015	-/L2 -/L2	E E
HARRIS HARRIS	REM/VCIO REM/VCIO	SITE LOCATED AT 3777 W 12TH ST SKEETERS TRUCK WASH	836 1072	3777 W 12TH ST, HOUSTON 1213 FEDERAL RD, HOUSTON		-95.449166 -95.21266609	ARSENIC TOLUENE, CUMENE (ISOPROPYLBENZENE), ETHYL BENZENE, TPH, CYCLOHEXANE, BENZENE, METHYL CYCLOHEXANE, XYLENES	10/5/2012 9/8/2017	-/L2 -/L2	E E
HARRIS	REM/VCIO *	TEMPLO PENTECOSTAL DE JESUCRISTO GETSEMANI	1101	8502 RAYSON RD, HOUSTON	29.82591882	-95.50004161	DCE, 1,1-, DCA, 1,1-, MTBE, VINYL CHLORIDE	6/19/2018	-/L2	E;Q
HARRIS	REM/VCIO *	THE AVA	1103	7600 HIGHMEADOW DR, HOUSTON	29.735622	-95.503122	DCE, 1,1-, DCE, CIS-1,2-, DCE, TRANS-1,2-, VINYL CHLORIDE, PCE, TPH, TCE, MTBE	9/10/2018	-/L2	E
HARRIS	REM/VCIO	THE DOMAIN AT KIRBY	1038	1333 OLD SPANISH TRL, HOUSTON		-95.41221521	TCE, VINYL CHLORIDE, PCE	10/31/2016	-/L2	E
HARRIS HARRIS	REM/VCIO * REM/VCIO	THE VILLAGE OF SOUTHAMPTON UNITED RENTALS	1115 962	2506 ROBINHOOD ST, HOUSTON 6800 DIXIE DR, HOUSTON		-95.41704365 -95.30861043	PCE, TCE TCE, DCA, 1-1, DCE, 1,1-, PCE, VINYL CHLORIDE	4/18/2018 10/15/2014	-/L2 -/L2	E
HARRIS	REM/VCIO	WEST BY NORTHWEST BUSINESS PARK	933	6300 6310 6320 ROTHWAY ST, HOUSTON	29.85908137	-95.5285147	DCE, TRANS-1,2-, DCE, CIS-1,2-, TCE, PCE, DCE, 1,1-, VINYL CHLORIDE	10/9/2014	-/L2	E
HARRIS	REM/VCIO *	WFB HOLLOW LANE	1110	70 BRIAR HOLLOW LN, HOUSTON	29.74783623	-95.44928481	TCE, PCE, DCE, TRANS-1,2-, DCE, CIS-1,2-, DCE, 1,1-, VINYL CHLORIDE	8/25/2009	-/L2	E
HARRIS	WPD/MSW	CASCO HAULING AND EXCAVATION LANDFILL (TYPE IV LANDFILL)	MSW01403	1306 E ANDERSON RD, HOUSTON	29.61	-95.4	MW-106R: METALS (ARSENIC)	12/31/2005	2A/L2	E,Q,V2

COUNTY	NE DIVISION CA	SE FILE NAME	FILE NUMBER	LOCATION	LATITUDE	LONGITUDE	CONTAMINATION DESCRIPTION	DATE	ENF/ACT STATUS	QUALITY §5.236
HARRIS	WPD/MSW	CITY OF TOMBALL LANDFILL (PRE- SUBTITLE D ONLY)	MSW01140A	1.6 MI NE OF FM 2920 AND FM 149 INTERSECTION 0.4 MI NE OF RUDOLPH HUFF AND SMITH RDS	30.1	-95.61	MW-2A, 6, 7, 9, 12, 13, 15, 16: VOCS (ACETONE; BENZENE; 1,4-DICHLOROBENZENE; 1,1- DCA; CIS-1,2-DCE; TRANS-1,2- DCE; PCE; TCE; VINYL CHLORIDE; XYLENES)	6/23/2011	2B/L2	E,V1,2
HARRIS	WPD/MSW	MCCARTY ROAD LANDFILL (PRE- SUBTITLE D AND SUBTITLE D)	MSW00261B	US 90E, 0.9 MI E OF FM 527, HOUSTON	29.8275	-95.24333	MW-4UB, 10UB, 11LB, 11UBR, 12UB, 43UB: VOCS (BENZENE; CARBON TET; CHLOROBENZENE; CHLOROFORM: 1,4- DICHLOROBENZENE; 1,1-DCE; CIS-1,2-DCE; PCE; TCE; TOLUENE); MW-4UB, 8LB, 11UBR, 43UB, 46LB, 46UB: METALS (AS, BA, CO, CU, HG, NI, PB)	11/19/1991	2B/L2	E,Q,V2
HARRIS	WPD/MSW	WM ATASCOCITA RECYCLING DISPOSAL FACILITY (PRE- SUBTITLE D AND SUBTITLE D)	MSW01307D	3 MILES SW OF HUMBLE, 3 MILES E OF US HWY 59 S SIDE ATASCOCITA RD	29.9583	-95.2383	MW-4-2R: METALS (ARSENIC, BARIUM); VOCS (BENZENE; 1,2-DCA; CIS-1,2-DCE)	10/2/2006	2A/L2	E,Q,V2
HARRISON	REM/CA *	AEP SWEPCO - MARSHALL POLE STORAGE AREA	T2306	268 FT N OF W TRAVIS ST BETWEEN S FULTON ST AND S FRANKLIN ST, MARSHALL	32.54239333	-94.36977732	METALS	3/16/2010	1B/L2	E
HARRISON	REM/CA	EASTMAN CHEMICAL TEXAS OPERATIONS	30137	300 KODAK BLVD, LONGVIEW	32.439444	-94.701944	CHLORINATED SOLVENTS, VOCS	6/26/1989	3A/L2	E; Q; V3
HARRISON HARRISON	REM/CA REM/CA	MOBIL OIL WASKOM MOTIVA ENTERPRISES FORMER STAR ENTERPRISE WASKOM	31667 35841	1100 ELYSIAN FIELDS RD, WASKOM 1090 ELYSIAN FIELDS RD, WASKOM	32.4679381 32.46667	-94.0702736 -94.06889	PETROLEUM (BTEX), TPH TPH, PETROLEUM (BTEX)	11/7/1986 11/1/1990	2C/L2 3B/L2	E; Q; V2 E; Q; V2
HARRISON	REM/CA	PONDER INVESTMENTS LOONEY LANE PROPERTY MARSHALL	T1906	BUSSEY RD & LOONEY LN, MARSHALL	32.602378	-94.344499	METALS	1/31/2007	2B/L2	E;Q
HARRISON	REM/CA	TECHNICAL MACHINE SALES	82643	2120 E LOOP 281, LONGVIEW	32.51524052	-94.68342456	SVOCS, VOCS, METALS, CHLORINATED SOLVENTS	2/13/2009	0B/L2	E; Q
HARRISON	REM/CA	TRW REDA PUMP MARSHALL	34132	3304 ROSBOROUGH SPRINGS RD, MARSHALL	32.51495	-94.37584	CHLORINATED SOLVENTS	1/22/1985	4A/L2	E; Q; V1; V2
HARRISON	REM/CA	UPPR BLANCHE STREET BRIDGE	T3338	BLANCHE STREET, MARSHALL	32.54972949	-94.35456938	ТРН	3/10/2017	1A/L2	E
HARRISON	REM/CA	WELLMAN INDUSTRIES LONGVIEW	33350	7 INDUSTRIAL DR, LONGVIEW	32.49730202	-94.68620299	METALS	5/15/1990	4A/L2	E
HARRISON	REM/CA	WESCO VALVE AND MANUFACTURING MARSHALL		4000 S AIRPORT RD, MARSHALL	32.524166	-94.317777	METALS	3/7/1994	0A/L2	E
HARRISON	REM/PST	CITY OF MARSHALL GARAGE	99436	1600 STARR ST, MARSHALL	32.54086	-94.351895	GASOLINE	7/2/1991	2/L2	E,Q
HARRISON	REM/PST	HAWKINS GROCERY	113600	7920 FM 450 N, HALLSVILLE	32.602563	-94.583798	GASOLINE, DIESEL	6/16/1998	5B/L2	E,Q
HARRISON	REM/PST	PACE OIL CO OF TX INC	94412	1402 E GRAND AVE, MARSHALL	32.548319	-94.353703	GASOLINE	12/21/1989	5B/L2	E,Q
HARRISON HARRISON	REM/PST REM/SF	STEMCO LONGHORN ARMY AMMUNITION	108640 SUP126	300 INDUSTRIAL DR, LONGVIEW 15600 ST HWY 134, KARNACK	32.49371 32.66500001	-94.6853 -94.12333901	GASOLINE VOCs, METALS, PERCHLORATE	7/22/1994 5/12/1995	5B/L2 4B/L2	E,Q E, Q, V3
HARRISON	REM/SF	PLANT MARSHALL WOOD PRESERVING	SUP016	2700 W HOUSTON ST, MARSHALL	32.54560745	-94.3916467	BENZENE, CARBAZOLE, NAPHTHALENE, PENTACHLOROPHENOL	6/25/1997	5B/L2	E, Q, V3
HARRISON HARRISON	REM/VC REM/VC	800 SOUTH WASHINGTON AVE DRESSER OIL TOOLS - AXELSON FA	2323 824	800 S WASHINGTON AVE, MARSHALL 110 INDUSTRIAL DR, LONGVIEW	32.537848 32.50016183	-94.367752 -94.68488946	METALS, SVOCS, TPH, VOCS CHLORINATED SOLVENTS, METALS PETROLEUM (BTEX)	7/1/2010 , 8/26/1998	0B/L2 0B/L2	E E
HAYS	REM/DCRP	FMR COOPERS CLEANERS	DC0118	242 NORTH LBJ DR		-97.93990398	CHLORINATED SOLVENTS	4/28/2003	5B/L2	E
HAYS	REM/DCRP	SUNSHINE LAUNDRY AND CLEANERS	DC0182	214 HUTCHISON ST		-97.93955098	CHLORINATED SOLVENTS	11/30/2008	5B/L2	E
HAYS	REM/PST *	7-ELEVEN STORE 40569	120455	2700 HUNTER RD UNIT B, SAN MARCOS		-97.97386404	UNKNOWN	2/16/2018	1B/L2	E,Q
HAYS	REM/PST	HEB 243	116883	641 E HOPKINS ST, SAN MARCOS		-97.9199951	UNKNOWN	12/16/2002	2/L2	E,Q
HAYS HAYS	REM/PST REM/PST	PIT STOP FOOD MART 18 SAC N PAC 107	119946 119356	1214 S IH 35, SAN MARCOS 1202 N HIGHWAY 123, SAN MARCOS	29.8854257 29.86268	-97.9185978 -97.93944	DIESEL DIESEL, GASOLINE	5/11/2016	2/L2 2/L2	E,Q E,Q
								11/14/2013		
HAYS	REM/PST	SAC N PAK 117	119385 119776	510 S GUADALUPE ST, SAN MARCOS 18701 INTERSTATE 35, KYLE		-97.94051461 -97.84506737	GASOLINE GASOLINE, DIESEL	4/9/2014	2/L2 1B/L2	E,Q E,Q
HAYS HAYS	REM/PST REM/SF	TEX BEST TRAVEL CENTER 3 STATE HIGHWAY 123 PCE PLUME	SUP062	GROUNDWATER PLUME LOCATED NEAR THE INTERSECTION OF IH 35 & HIGHWAY 123, SAN MARCOS	29.869003	-97.935503	PCE (PERCHOLOROETHYLENE), VINYL CHLORIDE, 1,2-DCA, TCE	8/17/2015 5/30/1997	5B/L2	E, Q, V3
HAYS	REM/VC	CHATLEFF CONTROLS	2124	900 W GOFORTH RD, BUDA	30.075833	-97.830833	CHLORINATED SOLVENTS	12/14/2007	0B/L2	E
HEMPHILL	REM/PST	CARD PUMPS	95834	320 N 2ND ST, CANADIAN	35.916872	-100.382346	GASOLINE	5/8/1990	5B/L2	E,Q
HENDERSON	REM/PASI	COUNTY ROAD 3507 GW PLUME			32.347222	-95.712501	BENZENE	7/1/2014	5A/L2	Ε, Q
HENDERSON	REM/PST *	FORMER EAST TEXAS TRAVEL CTR	117220	10641 STATE HIGHWAY 31 W, MALAKOFF	32.18336	-95.95814	UNKNOWN	1/11/2007	5B/L2	E,Q

COUNTY	NEW DIVISION CASE		FILE NUMBER	LOCATION	LATITUDE	LONGITUDE	CONTAMINATION DESCRIPTION	DATE	ENF/ACT STATUS	DATA QUALITY §5.236
HENDERSON	REM/PST	FORMER GAS STATION	118722	203 S ELM ST, KEMP	32.441793	-96.229764	UNKNOWN	11/21/2011	1B/L2	E,Q
HENDERSON	REM/PST	FORMER MALAKOFF TRUCK STOP	99304	E HWY 31, MALAKOFF	32.18043617	-95.96923309	DIESEL, GASOLINE	1/22/1991	5B/L2	E,Q
HENDERSON	REM/PST *	TWIN STOP 4	120018	806C W CORSICANA ST, ATHENS	32.204541	-95.8703974	GASOLINE	6/23/2016	2/L2	E,Q
HENDERSON	REM/VC	PRENGLER IRON AND METAL	2465	ON HWY 175 AT 0.5 MILE NW INTX HWY 31 AND 175, ATHENS		-95.8762142	METALS	11/21/2011	0B/L2	E
HIDALGO	REM/CA	M-I SWACO FACILITY	T3280	12303 VICKINGSBURG DR, EDINBURG		-98.12087062	ТРН	12/9/2016	1A/L2	E
HIDALGO	REM/CA	PHARR PLANTATION	52175	431 PLANTATION DR, PHARR	26.161431	-98.17967	PESTICIDES, HERBICIDES	9/5/2007	3B/L2	E; Q; V1
HIDALGO	REM/CA	SCHLUMBERGER TECHNOLOGY MISSION WELL SERVICES	33568	1005 N GLASSCOCK RD, MISSION	26.212549	-98.294374	TPH, VOCS, METALS	4/8/1989	3B/L2	E; Q; V2
HIDALGO	REM/CA	WAL-MART STORE 93549	T2055	NORTHWEST CORNER OF TRENTON & FM 2061 A MCCOLL RD, EDINBURG		-98.20456544	SVOCS	11/18/2005	0A/L2	E
HIDALGO	REM/DCRP	PRIDE'S CLEANERS	DC0025	2204 WEST NOLANA, MCALLEN			CHLORINATED SOLVENTS	4/29/2005	5B/L2	E
HIDALGO	REM/PST	23RD STREET GW PLUME	117954	23RD ST, MCALLEN	26.2135	-98.2371		7/18/1989	5B/L2	E,Q
HIDALGO	REM/PST *	7-ELEVEN STORE 36529	120290	822 W US HIGHWAY 83, SAN JUAN		-98.1671335	GASOLINE	8/22/2016	2/L2	E,Q
HIDALGO	REM/PST * REM/PST	7-ELEVEN STORE 40672	120511	6400 S 23RD ST, MCALLEN		-98.25468543		3/7/2018	2/L2 2/L2	E,Q E,Q
HIDALGO HIDALGO	REM/PST REM/PST	AZIZ CONVENIENCE STORE 13 AZIZ CONVENIENCE STORE 16	119728 119730	1451 FM 495, ALAMO 3000 N WARE RD, MCALLEN		-98.13164175 -98.25640757	GASOLINE, DIESEL GASOLINE, DIESEL	6/29/2015 6/29/2015	2/L2 1B/L2	E,Q E,Q
HIDALGO	REM/PST REM/PST	AZIZ CONVENIENCE STORE 18 AZIZ CONVENIENCE STORE 26	119735	6601 S JACKSON RD, PHARR		-98.25640757 -98.21488509	GASOLINE, DIESEL	6/29/2015	2/L2	E,Q E,Q
HIDALGO	REM/PST REM/PST	AZIZ CONVENIENCE STORE 28	119725	600 E BUS HWY 83, SAN JUAN		-98.14673952	DIESEL, GASOLINE	6/29/2015	2/L2 2/L2	E,Q E,Q
HIDALGO	REM/PST	AZIZ CONVENIENCE STORE 8	119727	2831 W US HIGHWAY 83, MCALLEN		-98.2532489	GASOLINE, DIESEL	6/29/2015	2/L2 2/L2	E,Q
HIDALGO	REM/PST	ECONOMY 3646	117208	1217 E FERGUSON ST, PHARR	26.209638	-98.165202	UNKNOWN	3/30/2007	2/L2 2/L2	E,Q
HIDALGO	REM/PST	ECONOMY DRIVE INN FFP 290	116761	2015 S MCCOLL RD, EDINBURG		-98.19804608	GASOLINE	10/13/2005	1B/L2	E,Q
HIDALGO	REM/PST	ECONOMY FOOD N GAS STORE 53	119012	601 S CLOSNER BLVD, EDINBURG	26.296313	-98.163493	UNKNOWN	8/14/2012	1B/L2	E,Q
HIDALGO	REM/PST *	EL TIGRE FOOD STORE 14	120407	2903 W 7 MILE LINE RD, ALTON		-98.3473235	UNKNOWN	12/7/2017	2/L2	E,Q
HIDALGO	REM/PST	FFP 297 FORMER ECONOMY DRIVE IN		1525 N TEXAS BLVD, WESLACO	26.17638	-97.99115	GASOLINE	7/9/1999	5B/L2	E,Q
HIDALGO	REM/PST	FORMER GINOS MEAT MARKET	120247	700 W STATE AVE, PHARR		-98.19179857	GASOLINE	4/24/2017	2/L2	E,Q
HIDALGO	REM/PST	HERNANDEZ FOOD MART	117177	502 S SAN ANTONIO AVE, SAN JUAN	26.19015	-98.16019	UNKNOWN	9/29/2006	1B/L2	E,Q
HIDALGO	REM/PST	HOP N SHOP 5 (TORTILLERIA RUIZ)	118036	400 S CAGE BLVD, PHARR		-98.18489577	UNKNOWN	3/3/2009	1B/L2	E,Q
HIDALGO	REM/PST	HOP SHOP 1	113110	1417 N CONWAY AVE, MISSION		-98.3253089	GASOLINE	3/25/1998	2/L2	E,Q
HIDALGO	REM/PST	QUICK PIC 4	111723	2002 W HWY 83, MERCEDES		-97.87815823	UNKNOWN	10/8/1996	2/L2	E,Q
HIDALGO	REM/PST	QUICK PIC COUNTRY STOP	115600	11110 MILE 2 E, MERCEDES		-97.87815823	UNKNOWN	10/8/2002	1B/L2	E,Q
HIDALGO	REM/PST	SANDOVAL USED CARS	116071	1101 W BUSI HWY 83, ALAMO	26.18375	-98.123212	UNKNOWN	3/15/2004	2/L2	E,Q
HIDALGO	REM/PST *	STRIPES 2554	120438	710 W GRIFFIN PKWY, MISSION	26.23127242	-98.3310773	UNKNOWN	12/1/2017	2/L2	E,Q
HIDALGO	REM/PST	STRIPES 2557	120314	1406 W NOLANA LOOP, PHARR		-98.19707402	OTHER	6/30/2017	2/L2	E,Q
HIDALGO	REM/PST *	STRIPES 7320	120530	721 N CLOSNER BLVD, EDINBURG		-98.16151164	UNKNOWN	3/5/2018	2/L2	E,Q
HIDALGO	REM/PST *	STRIPES 9625	120410	721 N MCCOLL RD, MCALLEN		-98.21195494	UNKNOWN	12/11/2017	2/L2	E,Q
HIDALGO	REM/PST	STRIPES 9634	119665	602 W 2ND ST, MERCEDES		-97.9160834	GASOLINE	12/13/2014	2/L2	E,Q
HIDALGO	REM/PST *	STRIPES 9646	120448	1601 N 10TH ST, MCALLEN		-98.22792786	UNKNOWN	10/20/2017	2/L2	E,Q
HIDALGO	REM/PST *	STRIPES 9673	120419	621 E NOLANA AVE, MCALLEN		-98.2069651	UNKNOWN	11/3/2017	1B/L2	E,Q
HIDALGO	REM/PST	SUNRISE 1	103228	FM 1015, WESLACO	26.22782	-97.95988	GASOLINE	6/3/1992	2/L2	E,Q
HIDALGO	REM/PST	SUPER OXXO STATION	115176	FM 1015, PROGRESO	26.09042	-97.95864	GASOLINE, DIESEL	5/2/2001	2/L2	E,Q
HIDALGO	REM/PST	TEJANO MART 402	119928	1420 E US HIGHWAY 83, MCALLEN	26.1987897	-98.2052669	GASOLINE	4/1/2016	2/L2	E,Q
HIDALGO HIDALGO	REM/PST REM/VC	TEXACO 200 WEST RAILROAD STREET	98334 2304	1701 S 10TH ST, MCALLEN 200 W RAILROAD ST, WESLACO	26.1887625 26.160388	-98.2321888 -97.991605	GASOLINE PESTICIDES, HERBICIDES	3/22/1991 3/26/2010	5B/L2 0B/L2	E,Q E
HIDALGO	REM/VC REM/VC	ADOBE REFINERY	1657	ABANDONED REFINERY NO ADDRESS 0.5 MILES NORTH OF HIGHWAY 107 ON		-98.03597037	METALS, CHLORINATED SOLVENTS		0B/L2 0B/L2	E
HIDALGO	REM/VC	AGRILIANCE EDINBURG FACILITY	2417	FM 493, LA BLANCA 501 E MONTE CRISTO RD, EDINBURG	26 337000⊑	-98.150698	OTHER	7/15/2011	0B/L2	E
HIDALGO	REM/VC REM/VC	AGRILIANCE EDINBURG FACILITY ANGLO IRON AND METAL MCALLEN	2417 196	2 S 21ST ST, MCALLEN	26.20278	-98.23778	VOCS	3/7/1996	OB/L2 OB/L2	E
HIDALGO	REM/VC REM/VC	CROP PRODUCTION SERVICES	2313	WESLACO CITY BUSINESS 83 MILANO RD 3KM EAST OF DONNA CITY,		-98.01760769	VOCS, PESTICIDES, METALS, SVOCS, PCBS	5/6/2010	0B/L2 0B/L2	E
HIDALGO	REM/VCIO *	MCDONALDS 42-1615	1087	WESLACO 3318 US BUSINESS HWY 83, WESLACO	26.15301418	-97.95683565	PROPYLBENZENE, N-, TOLUENE,	3/20/2018	-/L2	E
							TPH, TX1005, C6-C12, ETHYL BENZENE, XYLENES, ACENAPHTHENE, ANTHRACENE, BENZ-A-ANTHRACENE, CUMENE (ISOPROPYLBENZENE), BUTYLBENZENE, N-, TRIMETHYLBENZENE, 1,3,5-, BUTYLBENZENE, SEC-, NAPHTHALENE, FLUORENE, TPH TX1005, >C12-C28,	,		
HIDALGO	WPD/MSW	C & T LANDFILL (PRE-SUBTITLE D AND SUBTITLE D)	MSW00151A	S SIDE OF FM 1017, 4.0 MI W OF INT US 281 AND FM 1017, NW OF EDINBURG	26.58	-98.18	MW-6, 7, 12, 15: VOCS (1,1-DCA; CIS-1,2-DCE; DICHLORODIFLUOROMETHANE)	2/13/1995	2B/L2	E,Q,V2

COUNTY	NEW DIVISION CASE		FILE NUMBER	LOCATION	LATITUDE	LONGITUDE	CONTAMINATION DESCRIPTION	DATE	ENF/ACT STATUS	DATA QUALITY §	5.236
HIDALGO	WPD/MSW	CITY OF EDINBURG LANDFILL (PRE- SUBTITLE D AND SUBTITLE D)	MSW00956B	900 E ENCINITOS RD, EDINBURG	26.395	-98.1316	MW-4A: VOCS (1,1-DCA); MW-22: VOCS (CIS-1,2-DCE)	7/25/2012	2B/L2	E,Q,V2	
HILL	REM/PST *	FORMER J D GULF	120178	400 N MAGNOLIA AVE, HUBBARD	31.84310376	-96.79143546	GASOLINE	1/12/2017	2/L2	E,Q	
HILL	REM/PST	THE EAGLE STOP	117233	101 I 35 HWY NW, HILLSBORO	32.01106	-97.09659	UNKNOWN	2/28/2006	5B/L2	E,Q	
HOCKLEY	REM/PST	TEXACO STATION	110101	911 S SLAUGHTER AVE, SUNDOWN		-102.48905447		11/27/1995	5B/L2	E,Q	
HOCKLEY	REM/PST	UNITED COTTON GROWERS	95282	HWY 385, LEVELLAND		-102.37837167		3/29/1990	2/L2	E,Q	
HOCKLEY	REM/SF	STATE ROAD 114 GROUND WATER PLUME	SUP054	IN THE OGALLALA AQUIFER UNDERLYING THE W BOUNDARY OF LEVELLAND, LEVELLAND			BENZENE, IRON, 1,2-DCA, MANGANESE, ARSENIC	4/17/1991	5A/L2	E, Q, V3	
HOOD	REM/PST	GRANBURY CITGO	113162	413 W PEARL ST, GRANBURY	32.44201	-97.79123	GASOLINE	5/5/1998	5B/L2	E,Q	
HOOD	REM/PST	J MART CHEVRON	118649	4505 E US HIGHWAY 377, GRANBURY	32.46249	-97.71616	UNKNOWN	6/16/2011	2/L2	E,Q	
HOOD	REM/PST	TEXAN TRIANGLE	117849	5681 ACTON HWY, GRANBURY	32,44667	-97.69058	UNKNOWN	8/28/2008	2/L2	E.Q	
HOPKINS	REM/CA	NORDSTROM VALVES SULPHUR SPRINGS	30504	1511 JEFFERSON ST E STE A, SULPHUR SPRINGS	33.146509	-95.562872	CHLORINATED SOLVENTS, VOCS	12/1/1988	1A/L2	E; Q; V1; V2	
HOPKINS	REM/CA	VPG RIDGEWAY SITE	80955	HWY 11 4.6 MI E OF HOPKINS CO LINE, UNDEVELOPED LAND 33 ACRES, COMMERCE	33.1717	-95.5806	OTHER	7/16/2010	0A/L2	E;Q	
HOPKINS	REM/DCRP	CENTER @ SULPHUR SPRINGS	DC0055	1402 MOCKINGBIRD LANE, SURPHUR SPRINGS	33.11353705	-95.59063498	CHLORINATED SOLVENTS	12/28/2005	5B/L2	E	
HOPKINS	REM/PST *	E-Z MART 325	120206	1441 SHANNON RD E, SULPHUR SPRINGS		-95.5649565	GASOLINE	1/24/2017	1B/L2	E,Q	
HOPKINS	REM/PST	E-Z MART 327	119460	1313 LEAGUE ST S, SULPHUR SPRINGS		-95.61398914	GASOLINE	4/30/2014	2/L2	E,Q	
HOPKINS	REM/PST *	E-Z MART 328	120500	732 MAIN ST, SULPHUR SPRINGS		-95.61073809	UNKNOWN	3/21/2018	2/L2	E,Q	
HOPKINS	REM/PST *	TEXAS DEPT OF PUBLIC SAFETY	120522	1528 SHANNON RD E, SULPHUR SPRINGS	33.1431666	-95.5614885	UNKNOWN	4/16/2018	2/L2	E,Q	
HOUSTON	REM/CA	EASTHAM LANDFILL	70070	2665 PRISON ROAD 1, LOVELADY	30.978251	-95.632018	PESTICIDES, HERBICIDES	9/18/2000	1B/L2	E; Q	
HOUSTON	REM/PST	FORMER GAS STATION	118851	204 S 4TH ST, CROCKETT	31.317164	-95.457694	UNKNOWN	4/16/2012	5B/L2	E,Q	
HOUSTON	REM/PST *	FUEL MART 1	120427	211 S 4TH ST, CROCKETT	31.3166186	-95.4582464	UNKNOWN	12/19/2017	1B/L2	E,Q	Y
HOUSTON	REM/PST	PORTER SPRINGS MINI MART	118514	2557 FM 2967, CROCKETT	31.3098	-95.4695	UNKNOWN	2/3/2011	5B/L2	E,Q	Y
HOUSTON	REM/SF	MCBAY OIL & GAS	SUP084	3 MI NW OF GRAPELAND ON FM 1272, GRAPELAND	31.50717669	-95.52337703	ARSENIC, BENZENE, TOTAL PETROLEUM HYDROCARBONS	1/18/2000	5B/L2	Ε, Q,	
HOWARD	REM/CA	ALON USA FORMER FINA OIL AND CHEMICAL BIG SPRING	30083	200 REFINERY RD, BIG SPRING	32.269444	-101.421388	METALS, VOCS, PETROLEUM (BTEX)	7/1/1988	3A/L2	E; Q; V3	
HOWARD	REM/CA	FINA PIPELINE COAHOMA	52083	I-20 0.5 MI WEST OF COAHOMA, COAHOMA	32.30624	-101.43459	TPH	1/1/1978	3B/L2	E; Q; V3	
HOWARD	REM/CA	SID RICHARDSON CARBON BIG SPRING FACILITY	30890	1211 N MIDWAY RD, BIG SPRING	32.254166	-101.415277	VOCS	8/25/2011	0A/L2	E;Q	
HOWARD HOWARD	REM/CA REM/PST	WEBB AIR FORCE BASE BIG SPRING CX TRANSPORTATION	T1618 110700	I-20 AND HWY 87, BIG SPRING INTERSTATE 20 & MIDWAY RD, BIG SPRING	32.23288762 32.2923	-101.5190482 -101.3048	METALS UNKNOWN	1/1/2017 4/9/1996	1A/L2 2/L2	E E,Q	
HOWARD	REM/PST	FINA BIG SPRING FUELS 2	97733	1100 LAMESA HWY, BIG SPRING	32.2626	-101.48933	GASOLINE	11/15/1990	5B/L2	E,Q	
HOWARD	REM/PST	FORMER LUTHER COUNTRY STORE	112428	12904 GAIL HWY, BIG SPRING	32.436541	-101.49	GASOLINE	6/5/1997	5B/L2	E,Q	
HOWARD	REM/PST	FORMER RIP GRIFFIN TRAVEL CENTER	111380	IH 20 HWY 87, BIG SPRING	32.26442	-101.49025	UNKNOWN	7/17/1996	5B/L2	E,Q	
HOWARD	REM/SF	MOSS LAKE ROAD GROUNDWATER SITE	SUP167	A GROUNDWATER PLUME UNDERLYING THE N MOSS LAKE RD RESIDENCES APPROX 1/4 MILE NW OF THE INTERSECTION OF NORTH MOSS LAKE RD AND IH-20 APPROX 4 MI E OF BIG SPRING, BIG SPRING	32.27952356	-101.37151636	PCE	11/1/2007	5B/L2	E, Q, V3	
HOWARD HUDSPETH	REM/VC REM/PST	BIG FARM SUPPLY FACILITY ZACARIAS R DOMINGUEZ JR FIELD	2394 120083	2404 N US HIGHWAY 87, BIG SPRING FM 1088 PORT OF ENTRY, FT HANCOCK		-101.49394659 -105.85526317		3/31/2011 10/31/2014	0B/L2 2/L2	E E,Q	
HUNT	REM/CA	OFFICE HUNT COUNTY	T3064	2020 GILMER ST, CADDO MILLS	33.062088		VOCS	2/1/2013	0A/L2	E;Q	
HUNT	REM/CA	L-3 COMMUNICATIONS MAJORS FIELD	30449	10001 JACK FINNEY BLVD, GREENVILLE		-96.07552059	CHLORINATED SOLVENTS, PETROLEUM (BTEX), CHLORINATED SOLVENTS	9/13/1988	3A/L2	E; Q; V3	
HUNT	REM/PST	CAUSEY BILLY - FORMER GAS STATION	119602	3680 HIGHWAY 380, GREENVILLE	33.13888615	-96.22192992	UNKNOWN	3/4/2015	5B/L2	E,Q	
HUNT	REM/PST	EZ MART 94	119781	445 HIGHWAY 34 S, QUINLAN	32.9040693	-96.12771207	GASOLINE	8/6/2015	1B/L2	E,Q	
HUNT	REM/PST	FLYING L FASTMART	115779	1611A STATE HIGHWAY 50, COMMERCE	0	0	UNKNOWN	8/12/2003	1B/L2	E,Q	
HUNT	REM/PST	FORMER E Z MART 145	117435	1308 LIVE OAK ST, COMMERCE	33.247327	-95.900691	UNKNOWN	4/20/2007	1B/L2	E,Q	
HUNT	REM/VC	SHERWOOD MEDICAL	592	400 MAPLE ST, COMMERCE	33.23694	-95.86528	VOCS, METALS	8/13/1997	0B/L2	E	
HUNT	REM/VC	WALKER MCDONALD MANUFACTURING,	245	7101 INTERSTATE HIGHWAY 30, GREENVILLE	33.08889	-96.10444	CHLORINATED SOLVENTS	4/29/1996	0B/L2	E	
HUTCHINSON	REM/CA	AGRIUM US BORGER NITROGEN OPERATIONS	30770	FM 1551 NEAR HIGHWAY 136 BORGER TX, BORGER	35.645397	-101.4260321	METALS	3/22/1993	3B/L2	E; Q; V1	
				TCEO 42							

COUNTY	NEW DIVISION CASE		FILE NUMBER	LOCATION	LATITUDE	LONGITUDE	CONTAMINATION DESCRIPTION	DATE	ENF/ACT STATUS	DATA QUALITY §5.23
HUTCHINSON	REM/CA	BORGER PLAINS PLANT BULK	20492	SPUR 119 E, BORGER	35.6590238	-101.45748934	VOCS	11/17/2014	2A/L2	E
HUTCHINSON	REM/CA	STORAGE BORGER REFINERY	30111	STATE HWY SPUR 119 N APPROX 2 MI NE OF THE CITY OF BORGER ON STATE HWY SPUR 119, BORGER	35.69700864	-101.3648426	SVOCS, VOCS	4/19/1988	0A/L2	E;Q;V3
HUTCHINSON	REM/CA	BORGER REFINERY	T3148	STATE SPUR 119 N, BORGER	35.666113	-101.370629	VOCS	2/12/1987	0A/L2	E; Q
HUTCHINSON	REM/CA	CHEVRON PHILLIPS CHEMICAL BORGER PLANT	30131	STATE HIGHWAY SPUR 119 BORGER TX, BORGER	35.69700864	-101.3648426	PETROLEUM (BTEX), VOCS	10/24/1989	3A/L2	E; Q; V2
HUTCHINSON	REM/CA	CONOCO PHILLIPS BORGER RUBBER CHEMICALS COMPLEX	30043	4 MI W OF BORGER ON ST HWY, BORGER	35.6583	-101.4416	METALS, VOCS	12/17/1986	3A/L2	E; Q; V3
HUTCHINSON	REM/CA	DOWELL SCHLUMBERGER BORGER	33597	424 LOCUST ST, BORGER		-101.38566654		11/9/1988	3C/L2	E; Q; V2
HUTCHINSON	REM/PST	EDWARD PETROLEUM SALES	105472	228 N MAIN ST, BORGER	35.66706	-101.38983	GASOLINE	11/19/1992	5B/L2	E,Q
HUTCHINSON HUTCHINSON	REM/PST REM/VC	PAK A SAK BURNETT TANK FARM	119183 1803	301 S CEDAR ST, BORGER ON STATE HWY 207 AND COUNTY RD 30, BORGER	35.663193 35.6291674	-101.398024 -101.39133856	UNKNOWN METALS, TPH, VOCS	7/18/2013 5/9/2005	2/L2 0B/L2	E,Q E
JACKSON	REM/PST	R R GROCERY	114518	201 S BENNETT ST, LA SALLE	28.7913	-96.6688	GASOLINE	2/16/1999	5B/L2	E.Q
JACKSON	REM/PST *	STRIPES 9761	120464	905 W MAIN ST, EDNA		-96.65626017		2/23/2018	2/L2	E,Q Y
JASPER	REM/CA	TEXAS ELECTRIC COOPERATIVES TREATING DIVISION JASPER	31340	2240 BEVIL LOOP, JASPER			PAHS, SVOCS, METALS	1/20/1999	3B/L2	E;Q
JASPER	REM/PST	DOUBLE S S SERVICE CENTER	118648	320 MAIN ST, BUNA	30.4211	-93.991	UNKNOWN	6/16/2011	2/L2	E,Q
JASPER	REM/PST	DURDIN DRIVE IN GROCERY	118131	3660 US HIGHWAY 190 W, JASPER	30.88914	-94.05813	UNKNOWN	7/21/2009	2/L2	E,Q
JASPER	REM/PST	FORMER ZION HILL GROCERY	117332	S HWY 96, JASPER	30.9371	-94.044	UNKNOWN	3/5/2007	2/L2	E,Q
JASPER	REM/PST	JASPER OIL CO	116302	1625 S WHEELER ST, JASPER	30.904834	-93.993525	UNKNOWN	9/21/2004	2/L2	E,Q
JASPER	REM/PST	PINEY POINT PLAZA	119811	HWY 255, SAM RAYBURN		-94.04393924	GASOLINE	6/26/2015	2/L2	E,Q
JASPER	REM/PST	ROGERS TEXACO	119191	311 S MARGARET AVE, KIRBYVILLE		-93.89420206	UNKNOWN	6/18/2013	5B/L2	E,Q
JASPER	REM/PST	STRIP MALL 3 STORES	117522	1211 MARGARET ST, KIRBYVILLE	30.6935	-93.9475	UNKNOWN	12/18/2007	5B/L2	E,Q
JASPER	REM/PST	SUNSHINE GROCERY	118735	711 W HOUSTON ST, JASPER		-94.00842679		12/13/2011	2/L2	E,Q
JASPER	REM/PST	TIDELANDS MARINA	115757	W HWY 190, JASPER	30.9371	-94.044	GASOLINE	5/24/2003	2/L2	E,Q
JASPER	REM/SF	HART CREOSOTING COMPANY	SUP119	W SIDE OF HIGHWAY 96 1 MI S OF JASPER, JASPER	30.89334498	-93.99446901	DINITROPHENOL, ETHYLBENZENE, CHRYSENE, NAPHTHALENE, XYLENE, FLOURATHENE, PYRENE, PHENANTHRENE	4/25/1994	5A/L2	E, Q, V2,3
JASPER	REM/SF	JASPER CREOSOTING COMPANY INC	SUP044	600 MCQUEEN ST, JASPER	30.93271065	-93.98361206	PENTACHLOROPHENOL, CHRYSENE NAPHTHALENE, DINITROPHENOL, DINITROPHENOL, PYRENE, ETHYLBENZENE, FLOURATHENE XYLENE, PHENANTHRENE		5A/L2	E, Q, V2, 3
JEFF DAVIS	WQD/WQAS	VILLAGE FARMS	WQ0004973000	8200 FEET SOUTHWEST OF THE INTERSECTION OF STATE HWY 17 SOUTH AND STATE HWY 166	30.542539	-103.93066	NITRATE	6/7/2005	2A/L2	E
JEFFERSON	REM/CA	1111 N 11TH ST	T2111	1111 N 11TH ST, BEAUMONT	30.091814	-94.129639	VOCS	7/14/2006	0A/L2	E
JEFFERSON	REM/CA	320 COLLEGE STREET BEAUMONT TX	T3265	320 COLLEGE ST, BEAUMONT	30.080216	-94.095819	METALS	12/9/2014	1B/L2	E
JEFFERSON	REM/CA	AMERIPOL SYNPOL PORT NECHES	30144	1615 MAIN ST, PORT NECHES		-93.94747802	TPH, METALS, VOCS	4/3/2006	2A/L2	Ē
JEFFERSON	REM/CA	ARKEMA BEAUMONT PLANT	30663	2810 GULF STATES RD, BEAUMONT		-94.05697969	TPH, SVOCS, VOCS	2/10/2000	3A/L2	E; Q; V1
JEFFERSON	REM/CA	BASF BEAUMONT	30053	14385 W PORT ARTHUR RD, BEAUMONT	29.96861	-94.05639	SVOCS	11/8/1988	3A/L2	E; Q; V3
JEFFERSON	REM/CA	BROWNING FERRIS INDUSTRIES CHEMICAL SERVICES	39021	W PT ARTHUR RD, PORT ARTHUR	29.9516	-94.0433	SVOCS, VOCS	4/10/1991	2A/L2	E; Q; V3
JEFFERSON	REM/CA	CHEMICAL WASTE MANAGEMENT	50384	HWY 73, 3.5 MI W OF TAYLOR BAYOU, PORT ARTHUR	29.853055	-94.095277	VOCS, METALS, SVOCS	10/13/1989	3A/L2	E; Q; V2
JEFFERSON	REM/CA	CHEVRON FORMERLY UNOCAL BEAUMONT TERM NEDERLAND	30001	3900 HIGHWAY 366, NEDERLAND	29.993611	-93.986944	VOCS, METALS, PETROLEUM (BTEX)	5/2/1990	3A/L2	E; Q; V1
JEFFERSON	REM/CA	DUPONT BEAUMONT WORKS INDUSTRIAL PARK	30010	5470 N TWIN CITY HWY, NEDERLAND			METALS, VOCS, CHLORINATED SOLVENTS	7/1/1980	3A/L2	E; Q; V2
JEFFERSON	REM/CA	ENTERPRISE PRODUCTS	T3102	800 DORSEY ST, PORT ARTHUR		-94.009292	OTHER	8/1/2012	2A/L2	E; Q
JEFFERSON	REM/CA	PIPELINE JEFFERSON COUNTY	T3163	JEFFERSON COUNTY PIPELINE SEGMENT(S)		-94.25042915	TPH	9/1/2014	1A/L2	E
JEFFERSON JEFFERSON	REM/CA REM/CA	EQUISTAR CHEMICALS PORT ARTHUR EXPLORER PIPELINE	30508 T3167	FM 823 AND HWY 73, PORT ARTHUR END OF KARNES RD NEAR MILE POST 9, LABBELLE		-93.99485016 -94.149502	VOCS TPH, PETROLEUM (BTEX)	7/22/1994 7/3/2014	2A/L2 0A/L2	E E; Q
JEFFERSON JEFFERSON	REM/CA REM/CA	EXXONMOBIL BEAUMONT REFINERY EXXONMOBIL OIL BEAUMONT CHEMICAL PLANT	30587 30047	1795 BURT ST, BEAUMONT 2775 GULF STATES RD, BEAUMONT	30.063888 30.06806	-94.070277 -94.05944	SVOCS, VOCS TPH, PETROLEUM (BTEX)	1/22/1987 11/6/1995	3B/L2 1A/L2	E E; Q
JEFFERSON	REM/CA	FINA OIL & CHEMICAL PORT ARTHUR	30002	INTER OF HWY 87 AND FM 366, PORT ARTHUR	29.96	-93.8886	METALS	1/24/1992	3A/L2	E;Q

COUNTY		NEW CASE	FILE NAME	FILE NUMBER	LOCATION	LATITUDE	LONGITUDE	CONTAMINATION DESCRIPTION	DATE	ENF/ACT STATUS	DATA QUALITY §5.236
JEFFERSON	REM/CA	*	FORMER EXXONMOBIL AMELIA-HULL	T3397	17827 OLD SOUR LAKE RD, BEAUMONT	30.0998636	-94.3254681	TPH, VOCS, METALS	7/25/2018	0A/L2	E
JEFFERSON	REM/CA		TX33 PIPELINE UPRR BEAUMONT GOODYEAR TIRE & RUBBER BEAUMONT CHEMICAL PLANT	30012	11241 IH 10, BEAUMONT	29.97522624	-94.2160281	METALS, SVOCS, VOCS	1/1/1981	3A/L2	E; Q
JEFFERSON	REM/CA		GROENDYKE TRANSPORT	30854	4510 WASHINGTON BLVD, BEAUMONT	30.0557249	-94.1331769	VOCS	12/30/2002	0A/L2	E;Q
JEFFERSON	REM/CA		HUNTSMAN PORT NECHES	30029	6001 HIGHWAY 366, PORT NECHES	29.969722	-93.929177	PAHS, CHLORINATED SOLVENTS	3/18/1991	3A/L2	E; Q; V2
JEFFERSON	REM/CA		KANSAS CITY SOUTHERN	T1803	4095 MARTIN LUTHER KING PKWY,	30.047688	-94.07447	TPH, METALS, VOCS	1/27/2003	2A/L2	E
			RAILWAYCHAISON YARD BEAUMONT		BEAUMONT						
JEFFERSON	REM/CA		MTR 4 STORMWATER IMPOUNDMENT	30121	2555 SAVANNAH AVE, PORT ARTHUR	29.883055	-93.966388	VOCS, PETROLEUM (BTEX)	2/5/1991	3D/L2	E; Q; V3
JEFFERSON	REM/CA		PD GLYCOL BEAUMONT PLANT	37988	3510 GULF STATES RD, BEAUMONT			ТРН	1/14/2014	0A/L2	E; Q
JEFFERSON	REM/CA		PORT DRUM PORT ARTHUR	31377	237 W 9TH ST, PORT ARTHUR	29.8716	-93.9448	VOCS, METALS	11/24/1997	OA/L2	E
JEFFERSON	REM/CA		PORT NECHES TERMINAL	30017	100 E PORT NECHES AVE, PORT NECHES		-93.9401295	TPH, PETROLEUM (BTEX)	8/7/1990	3D/L2	E
JEFFERSON	REM/CA		PPG INDUSTRIES BEAUMONT PREMCOR REFINING GROUP FORMER	30583	3510 GULF STATES RD, BEAUMONT		-94.0585036	OTHER SVOCS, PETROLEUM (BTEX)	10/7/1998	0A/L2	E
JEFFERSON	REM/CA		CLARK FORMER CHEVRON	30004	1801 GULFWAY DR, PORT ARTHUR	29.80310200	-93.96321966	SVOCS, PETROLEOW (BTEX)	8/30/1991	3B/L2	E; Q; V2
JEFFERSON	REM/CA		TDPI PORT ARTHUR PROPERTIES	T2141	APPROX 660 ACRES NEAR THE INTERSECTION OF HWYS 73 AND 214, PORT ARTHUR	29.872428	-93.984258	VOCS	10/20/2006	0A/L2	E; Q; V2
JEFFERSON	REM/CA		TEPPCO BEAUMONT TERMINAL	38022	3275 AMOCO ROAD EXTENSION, NEDERLAND	30.01072152	-94.05727685	PETROLEUM (BTEX)	1/27/2012	0A/L2	E;Q
JEFFERSON	REM/CA		TRANSPORT SERVICE	31854	6355 WALDEN RD, BEAUMONT		-94.16493264	CHLORINATED SOLVENTS	9/18/2013	0A/L2	E; Q
JEFFERSON	REM/CA		UNITED STATES COAST GUARD STATION SABINE	69528	7034 S 1ST ST, SABINE PASS	29.728388	-93.871152	VOCS	6/22/2009	0B/L2	E
JEFFERSON	REM/CA		VEOLIA ES TECHNICAL SOLUTIONS	50212	7665 HWY 73, PORT ARTHUR	29.853055	-94.095277	VOCS, METALS	3/20/2004	5A/L2	E; Q; V3
JEFFERSON	REM/DCRP	*	FMR STADIUM CLEANERS	DC0304	3220 AVENUE A, BEAMOUNT		-94.09898109 -93.91160398	CHLORINATED SOLVENTS	6/1/2018	5B/L2	E
JEFFERSON JEFFERSON	REM/DCRP REM/PST		JEFFERSON CLEANERS 7-ELEVEN STORE 36513	DC0031 120363	1901 JEFFERSON DR, PORT ARTHUR 5590 CALDER AVE, BEAUMONT		-93.91160398	CHLORINATED SOLVENTS GASOLINE	10/1/2005 7/13/2015	5B/L2 1B/L2	E E,Q
JEFFERSON	REM/PST		BONURAS SERVICE CENTER	114362	6080 CONCORD RD, BEAUMONT	30.12912	-94.15577937	GASOLINE	12/18/1998	2/L2	E,Q E,Q
JEFFERSON	REM/PST	*	BURNEYS DRIVE INN	118215	6101 S GULFWAY DR, SABINE PASS	29.7431	-93.9331	UNKNOWN	10/2/2009	5B/L2	E,Q
JEFFERSON	REM/PST		COWBOY TRUCK STOP PFI 17	120294	24740 HAMSHIRE RD, HAMSHIRE	29.8650453		DIESEL, GASOLINE	4/19/2017	2/L2	E,Q
JEFFERSON	REM/PST		EXXPRESS MART 10	119990	2210 IH 10 S, BEAUMONT		-94.14065726	GASOLINE, DIESEL	5/17/2016	2/L2	E,Q
JEFFERSON	REM/PST		FASTLANE NO 28	119432	1650 W CARDINAL DR, BEAUMONT	30.03491716	-94.09885216	GASOLINE	4/17/2014	2/L2	E,Q
JEFFERSON	REM/PST	*	FISCO CONVENIENCE STORE 2	120501	2539 JEFFERSON DR, PORT ARTHUR		-93.91754331	UNKNOWN	3/14/2018	1B/L2	E,Q
JEFFERSON	REM/PST	*	FORMER FUELING BUTLER SHELL	120420	3670 FANNETT RD, BEAUMONT		-94.12230425	UNKNOWN	1/15/2018	2/L2	E,Q
JEFFERSON	REM/PST	*	FORMER FUELING FACILITY	120362	5565 CALDER AVE, BEAUMONT		-94.1553954	GASOLINE	11/10/2017	2/L2	E,Q
JEFFERSON	REM/PST		FORMER STOP N DRIVE 6	114227	24652 HIGHWAY 124, HAMSHIRE	29.86073	-94.30774	GASOLINE	12/21/1998	2/L2	E,Q
JEFFERSON JEFFERSON	REM/PST REM/PST		HAMSHIRE FULL SERVICE K W DILLARD	116498 98837	24758 HIGHWAY 124, HAMSHIRE 8235 BROUSSARD RD, BEAUMONT	29.859929 30.174638	-94.309314 -94.20807	UNKNOWN GASOLINE	3/4/2005 4/14/1991	2/L2 5B/L2	E,Q E,Q
JEFFERSON	REM/PST		KEVINS MOBIL	119570	2790 EASTEX FWY, BEAUMONT	30.104286	-94.135833	GASOLINE	12/8/2014	2/L2	E,Q
JEFFERSON	REM/PST		KING TOBACCO	119450	8095 COLLEGE ST, BEAUMONT		-94.18705495	DIESEL, GASOLINE	6/19/2014	1B/L2	E,Q
JEFFERSON	REM/PST		KOCH MOBIL SERVICE	104483	5590 COLLEGE ST, BEAUMONT	30.06794	-94.15525	GASOLINE	8/18/1992	5B/L2	E,Q
JEFFERSON	REM/PST		LIBERTY PEARL COMPLEX	120132	285 LIBERTY ST, BEAUMONT	30.0848	-94.099506	GASOLINE	10/27/2016	2/L2	E,Q
JEFFERSON	REM/PST	*	MARCELL B PREVOST	120394	548 REV DR RANSOM HOWARD ST, PORT ARTHUR	29.87391119	-93.93689607	GASOLINE	11/30/2017	5B/L2	E,Q
JEFFERSON	REM/PST		PETRO STOPPING CENTER 304	120002	5405 WALDEN RD, BEAUMONT		-94.15607455	DIESEL	5/23/2016	2/L2	E,Q
JEFFERSON	REM/PST	*	PFI 19	120349	190 N MAJOR DR, BEAUMONT		-94.1893101	GASOLINE, DIESEL	8/25/2017	2/L2	E,Q
JEFFERSON	REM/PST		RODNEY DARBONNE	120050	3327 N TWIN CITY HWY, NEDERLAND		-94.01384477	DIESEL, GASOLINE	2/16/2016	2/L2	E,Q
JEFFERSON	REM/PST	*	SHELL C STORE	120549	2549 MEMORIAL BLVD, PORT ARTHUR		-93.9368725		7/2/2018	2/L2	E,Q
JEFFERSON JEFFERSON	REM/PST REM/PST		STAR MINI MART STOP DRIVE 34	117656 118893	5575 FANNETT RD, BEAUMONT 13868 SOUR LAKE RD, BEAUMONT	30.0309 30.0875	-94.15421 -94.27449	UNKNOWN GASOLINE	10/29/2007 7/20/2012	2/L2 5B/L2	E,Q E,Q
JEFFERSON	REM/PST	*	SUPER STOP 19	120406	6450 CALDER AVE, BEAUMONT		-94.1702341	UNKNOWN	10/24/2012	2/L2	E,Q
JEFFERSON	REM/SF		INTERNATIONAL CREOSOTING	SUP093	1110 PINE ST, BEAUMONT		-94.09917298	CREOSOTE COMPONENTS	2/21/1992	4B/L2	E, Q, V3
JEFFERSON	REM/VC	*	CAROTEX FACILITY	2848	1500 INTRAL COAST RD, PORT ARTHUR		-93.8606728	CHLORINATED SOLVENTS, METALS TPH, VOCS		OB/L2	E
JEFFERSON	REM/VC		HALLIBURTON ENERGY SERVICES - BEAUMONT FACILITY	799	6750 BROADOAK ST, BEAUMONT	30.18333	-94.18333	METALS, VOCS, TPH	7/7/1998	0B/L2	E
JEFFERSON	REM/VC		PORT OF BEAUMONT - BEAUMONT EL		1745 BUFORD ST, BEAUMONT	30.07558	-94.07739	CHLORINATED SOLVENTS, VOCS, METALS		0B/L2	
JEFFERSON	REM/VC		STEEL BY DOLLINGER	2228	2360 DOLLINGER RD, BEAUMONT		-94.12294311	METALS, PCBS, VOCS, PAHS	10/21/2008	0B/L2	E
JEFFERSON	REM/VC		TRINITY INDUSTRIES	1942	850 PINE ST, BEAUMONT	30.088055	-94.088611	PAHS	6/27/2006	OB/L2	E
JEFFERSON	REM/VC		WESTMONT SHOPPING CENTER	2277	6460 PHELAN BLVD, BEAUMONT	30.077756	-94.170358	CHLORINATED SOLVENTS, METALS PCBS, TPH, VOCS		0B/L2	E
JIM HOGG JIM WELLS	REM/PST REM/CA		KWIK PANTRY 104 DOWELL SCHLUMBERGER ALICE	119266 33569	520 W VIGGIE ST, HEBBRONVILLE 1126 S FLOURNOY RD, ALICE		-98.68275272 -98.04322534	GASOLINE PETROLEUM (BTEX), CHLORINATED	4/12/2013 4/20/1989	2/L2 3B/L2	E,Q E;Q;V3
JIM WELLS	REM/CA		HALLIBURTON ENERGY SERVICES	34416	850 COMMERCE ST, ALICE	27.7790771	-98.0676038	SOLVENTS, VOCS METALS	2/10/2016	0A/L2	E
					TCEQ - 44						

	NE				-			DATE	ENF/ACT	
COUNTY	DIVISION CAS	SE FILE NAME	FILE NUMBER	LUCATION	LATITUDE	LONGITUDE	CONTAMINATION DESCRIPTION	DATE	STATUS	QUALITY §5.23
JIM WELLS	REM/PST	CIRCLE K STORE 6972	119931	1617 E MAIN ST, ALICE	27.75809784	-98.05490592	GASOLINE	4/21/2016	2/L2	E,Q
JIM WELLS	REM/PST	CIRCLE K STORE 6974	119907	1605 S US HIGHWAY 281, ALICE	27.73600464	-98.07936434	GASOLINE	2/23/2016	2/L2	E,Q
JIM WELLS	REM/PST	CIRCLE K STORE 6977	119954	215 N JOHNSON ST, ALICE	27.752626	-98.08294135	DIESEL, GASOLINE	4/21/2016	2/L2	E,Q
JIM WELLS	REM/VCIO	CHICKEN EXPRESS	1082	1217 E MAIN ST, ALICE	27.75433477		BENZENE, CUMENE	12/14/2017	-/L2	E
							(ISOPROPYLBENZENE), ETHYL			
							BENZENE, TOLUENE, TPH,			
							TX1005, >C12-C28, XYLENES,			
							TPH, TX1005, C6-C12			
JIM WELLS	WPD/MSW	CITY OF ALICE LANDFILL (PRE-	MSW00262C	2.6 MILES N OF CITY LIMITS .5 MILES N	27.7925	-98.095	MW-13: VOCS (1,1-DCA)	7/2/2008	2B/L2	E,Q,V2
JIN WELLS	WI B/WSW	SUBTITLE D AND SUBTITLE D	10130002020	OF COUNTY ROAD 241 AND US	21.1725	-70.075	10003 (1,1-DCA)	//2/2000	20/12	L, Q, VZ
		SUBTILLE D'AND SUBTILLE D)								
	DENAVOA		22101	HIGHWAY 281 JUNCTION	32.361388	07.01////	CUILODINATED SOLVENTS	0/22/2010	04/12	E;Q
JOHNSON	REM/CA	ALVARADO JET RESEARCH CENTER	32191	8432 S IH 35 W, ALVARADO		-97.216666	CHLORINATED SOLVENTS	8/23/2010	0A/L2	
JOHNSON	REM/CA	BARKENS HARDCHROME PLATING	95520	486 COUNTY ROAD 318, ALVARADO	32.3910/3/2	-97.28848131	METALS	5/2/2016	0A/L2	E;Q
1011110011	0514/0000	FACILITY	D00045		00 54540050	07 0005577/		0 /10 /001 /	50 // 0	-
JOHNSON	REM/DCRP	ABC CLEANERS	DC0245	321 NW RENFRO ST, BURLESON		-97.32855776	CHLORINATED SOLVENTS	3/13/2014	5B/L2	E
JOHNSON	REM/PST	ALVARADO MARKET	116638	1100 W HIGHWAY 67, ALVARADO	32.41662	-97.224	UNKNOWN	8/10/2005	2/L2	E,Q
JOHNSON	REM/PST	ALVARADO MARKET	118259	1100 W HIGHWAY 67, ALVARADO	32.41662	-97.224	UNKNOWN	1/22/2010	2/L2	E,Q
JOHNSON	REM/PST	MARTINS GARAGE	113307	201 S MAIN, VENUS	32.43361	-97.10722	GASOLINE	7/1/1998	5B/L2	E,Q
JOHNSON	REM/PST *	INIGEWITI 700	120097	271 SW WILSHIRE BLVD, BURLESON	32.5414745		GASOLINE	6/2/2016	2/L2	E,Q
JOHNSON	REM/PST *	SOI ERIOR GROOERS	120596	5537 E HIGHWAY 67, ALVARADO		-97.26265773	UNKNOWN	8/20/2018	2/L2	E,Q
JOHNSON	REM/PST *	TEX MEX EZ MART	120375	1001 N MAIN ST, CLEBURNE	32.3610063	-97.39140306	GASOLINE	9/29/2017	2/L2	E,Q
JOHNSON	REM/VC	LAMBERT OIL CLEBURNE FACILITY	2888	701 E HENDERSON ST, CLEBURNE	32.34913588	-97.38110514	SVOCS, VOCS	6/30/2017	0B/L2	E
JONES	REM/CA	ATLAS AIR FORCE FACILITY S-11	T3018	LOCATED ABOUT 23 MI NW OF ABILENE	32.71132	-99.90959	CHLORINATED SOLVENTS, TPH	11/5/2012	2A/L2	E; Q; V3
				ON US HWY 277, ABILENE						
JONES	REM/PST	ALLSUPS 241	111615	1633 COMMERCIAL AVE, ANSON	32.75168	-99.89644	GASOLINE	3/29/1996	5B/L2	E,Q
JONES	REM/PST	BARNETTS GROCERY MART	116561	1520 17TH ST, ANSON	32.751741	-99.901961	UNKNOWN	8/15/2001	5B/L2	E,Q
JONES	REM/PST	BILL LEPARD OIL CO	115169	1715 17TH ST, ANSON	32.75149	-99.90434	UNKNOWN	5/7/2001	5B/L2	E,Q
JONES	REM/PST	CITY OF ANSON MAINTENANCE BARN		6039 HWY 83, ANSON	32.7548	-99.8981	GASOLINE	3/3/1989	5B/L2	E,Q
JONES	REM/PST	COOPER TEXACO	113185	53 S CENTRAL AVE, HAMLIN	32.88159	-100.12569	GASOLINE	5/10/1998	5B/L2	E,Q
JONES	REM/PST	COOPER TEXACO	113186	12 S CENTRAL AVE, HAMLIN	32.88411	-100.12616	GASOLINE	5/10/1998	5B/L2	E,Q
JONES	REM/PST	LEPARDS 66 TRUCK STOP	115170	1632 17TH ST, ANSON	32.751739	-99.903164	UNKNOWN	5/7/2001	5B/L2	E,Q
JONES	REM/PST *		119228	12 N CENTRAL AVE, HAMLIN	32.885046	-100.126424	UNKNOWN	10/2/2006	5B/L2	E,Q
JONES	REM/PST	NORTHSIDE FILLING STATION	91966	202 COMMERCIAL AVE, ANSON	32.7661	-99.8963	GASOLINE	6/8/1988	5B/L2	E,Q
JONES	REM/PST *		120211	401 W MCHARG ST, STAMFORD		-99.8071649	WASTE OIL, GASOLINE	3/24/2017	5B/L2	E,Q Y
JONES	REM/PST	WYLIE 25	93931	330 COMMERCIAL AVE, ANSON	32.765327	-99.897019	GASOLINE	10/5/1989	5B/L2	E,Q
KARNES	REM/PST	CIRCLE K STORE 2706980	119934	102 N SUNSET STRIP ST, KENEDY		-97.85795345	GASOLINE	4/28/2016	2/L2	E,Q
KARNES	RMD	CONQUISTA PROJECT	R01634	8 MILES WEST OF FALLS CITY	28.90778	-98.099236	URANIUM, CADMIUM, ARSENIC,	4/20/2010	-/L2	L,Q
KARNES	RIVID	CONQUISTA PROJECT	K01034	6 MILLS WEST OF TALLS CITT	20.90770	= 70.077230	RADIUM 226-228, GROSS		-/ LZ	
							ALPHA			
KARNES	RMD	RGR/PANNA MARIA	R02404	3 MILES EAST OF FALLS CITY	28.96816	-97.94177	URANIUM, SELENIUM, RADIUM 226		-/L2	
NARINES	RIVID	KGR/PANNA WARTA	R02404	3 MILES EAST OF FALLS CITY	20.90010	-97.94177	228, GROSS ALPHA	-	-/LZ	
KAUFMAN	REM/PST	BRISCOE OIL	117000		22 72200	04 272420	UNKNOWN	E /1E /2009	2/L2	E,Q
			117889	420 E GROVE ST, TERRELL	32.73399	-96.273639		5/15/2008		
KAUFMAN	REM/PST	FORMER SERVICE STATION	114821	HWY 175, KEMP	32.3684	-96.2225	GASOLINE, DIESEL	9/14/1999	2/L2	E,Q
KAUFMAN	REM/PST *	JACKRABBIT QUICK STOP	119397	100 E BROAD ST, FORNEY	32.74913	-96.470143	GASOLINE	1/13/2014	5B/L2	E,Q
KAUFMAN	REM/PST	ROGERS GENERAL MERCHANDISE	114114	HWY 198, MABANK		-95.98983825	GASOLINE	12/22/1998	1B/L2	E,Q
KAUFMAN	REM/SF	VAN DER HORST USA CORPORATION		419 E GROVE ST, TERRELL		-96.27388895	CR, HEX CR, TCE	6/2/2008	5A/L2	E, Q, V3
KAUFMAN	REM/VC	FOOD FAST 64	2136	200 S 3RD ST, MABANK	32.365555	-96.113055	CHLORINATED SOLVENTS, VOCS,	1/22/2008	0B/L2	E
							TPH			
KERR	WPD/MSW	CITY OF KERRVILLE LANDFILL (PRE-	MSW01506A	3315 LOOP 534 APPROX 2.5 MI SE OF	30.03	-99.1	MW-6A, 7: VOCS	12/31/2004	2B/L2	E,Q,V2
		SUBTITLE D AND SUBTITLE D)		INTERSECTION STATE HWY 27 AND			(CHLOROBENZENE; 1,4-			
				STATE HWY 16			DICHLOROBENZENE)			_
KIMBLE	REM/CA	JUNG OIL	T2237	HWY 83 NEAR INTX OF HWY 190 ON N	30.9388856	-99.78272038	TPH, PETROLEUM (BTEX)	11/29/2011	1B/L2	E
				SIDE OF CITY OF MENARD, MENARD						
KIMBLE	REM/PST	LONDON SHORT STOP	120062	17483 N US HWY 377, LONDON		-99.57658401	DIESEL	8/24/2016	2/L2	E,Q
KINNEY	REM/PST	BRACKETT ISD	120243	400 N ANN ST, BRACKETTVILLE	29.31582455	-100.4122333	GASOLINE	3/15/2017	2/L2	E,Q
KLEBERG	REM/CA	ENTERPRISE KINGSVILLE STATION	T3351	EAST SANTA GERTRUDIS STREET,	27.5227891	-97.81726731	TPH	7/11/2017	2A/L2	E
				KINGSVILLE						
KLEBERG	REM/CA	NAVY AUXILIARY FIELD NO 55 -	T2376	18 MILES SOUTHEAST OF KINGSVILLE,	27.477686	-97.828491	VOCS, METALS	6/23/2009	1B/L2	E;Q
		KINGSVILLE		KINGSVILLE						
KLEBERG	REM/CA	VALERO LOGISTICS OPERATIONS	T1967	PIPELINE RIGHT OF WAY APPROX 0.25	27.4157	-97.6162	PETROLEUM (BTEX)	5/1/2004	0A/L2	E; Q
		KING RANCH PIPELINE		MI SOUTHWEST OF HIGHWAY 141			· · ·			
		CORRIDOR		NEAR KING RANCH ENTRANCE,						
				KINGSVILLE						
KLEBERG	REM/PST	CIRCLE K 414	96347	1202 N ARMSTRONG AVE, KINGSVILLE	27.527776	-97.877765	GASOLINE	8/1/1990	2/L2	E,Q
KLEBERG	REM/PST	CIRCLE K STORE 6984	119958	2700 S US HIGHWAY 77 BYP.		-97.84550451	DIESEL, GASOLINE	2/12/2016	2/L2	E,Q
NEEDENO	NEW/101	SINGLE IN STORE 0704		KINGSVILLE	27.47000333	//.0-00-01	S.ESEE, ONSOLINE	2/12/2010	2/ 62	2,02
KLEBERG	REM/PST	FORMER CARQUEST	115355	528 E KLEBERG AVE, KINGSVILLE	27 51701967	-97.86215598	GASOLINE, DIESEL	5/23/2001	2/L2	E,Q
NEEDENO	ILEW/1 J1	I GRIMEN GARGOEST	110000		27.31701707	77.00210070	GROOLINE, DIEGEE	5,25,2001	2/ 22	2,2
				TCEQ - 45						

				TEXAS COMMISSION ON ENVIRONMENTA	L QUALITY						
COUNTY	NEW DIVISION CASE	FILE NAME	FILE NUMBER	LOCATION	LATITUDE	LONGITUDE	CONTAMINATION DESCRIPTION	DATE	ENF/ACT STATUS	DATA QUALITY §5.2	236
KNOX	REM/PST	ALLSUPS 1012	111611	105 S CENTRAL AVE, KNOX CITY	33.417742	-99.818941	GASOLINE	9/16/1996	2/L2	E,Q	
KNOX	REM/PST	ALLSUPS 102	118326	105 S CENTRAL AVE, KNOX CITY	33.417742	-99.818941	UNKNOWN	1/25/2010	2/L2	E,Q	
KNOX	REM/PST	ENVIRONMENTAL IMPACT	120172	300 N CENTRAL AVE, KNOX CITY		-99.81927406	GASOLINE	11/22/2016	5B/L2	E,Q	
KNOX	REM/PST *	PENMAN CONOCO SERVICE	120493	609 E MAIN ST, KNOX CITY		-99.81223657	UNKNOWN	3/29/2018	1B/L2	E,Q	
KNOX	REM/PST	V L BRIDGES DBA BRIDGES OIL	92299	109 MAIN ST, KNOX CITY	33.41891	-99.824626	DIESEL	11/9/1988	5B/L2	E,Q	
LA SALLE	REM/PST	MARTINEZ SERVICE STATION	120240	206 MAIN ST, ENCINAL		-99.35471465	GASOLINE	5/16/2017	5B/L2	E,Q	
LAMAR	REM/CA	SOUTHWESTERN FOUNDRY PARIS	39818	1415 19TH ST SW, PARIS	33.642582	-95.579937	OTHER	3/16/1999	2A/L2	E	
LAMAR	REM/PST	CRUTCHFIELD CORNER GROCERY	91215	FM 38, SUMNER		-95.75158736	UNKNOWN	1/16/1987	5B/L2	E,Q	
LAMAR	REM/VC	PHILIPS LIGHTING	2466	3010 CLARKSVILLE ST, PARIS	33.648733	-95.522374	VOCS, METALS	10/22/2015	0B/L2	E	
LAMAR	WPD/MSW	CITY OF PARIS LANDFILL (PRE- SUBTITLE D ONLY)	MSW00144	STILLHOUSE RD, 3 MI NE OF LOOP 286, PARIS	33.72	-95.52	TCE; VINYL CHLORIDE)	8/20/1991	2A/L2	5.0.1/2	
LAMAR	WPD/MSW	PARIS LANDFILL (PRE-SUBTITLE D AND SUBTITLE D)	MSW01454B	4.4 MI N OF PARIS TX CITY LIMITS ON US HWY 271 33900 CR, POWDERLY	33.7755	-95.535	MW-13, 24: VOCS (1,1-DCA)	1/24/2011	2B/L2	E,Q,V2	
LAMB	REM/PST	DAVES AUTO SALES	96283	521 HALL AVE, LITTLEFIELD	33.920101	-102.325453	GASOLINE	7/25/1990	5B/L2	E,Q	
LAMB	REM/VC	UAP DISTRIBUTION	2379	FM 1072, FIELDTON		-102.22416017		5/11/2011	0B/L2	E	
LAVACA	REM/PST	MORTONS DRIVE IN GROCERY	119330	1005 E 4TH ST, HALLETTSVILLE	29.44535	-96.93472	DIESEL, GASOLINE	2/5/2014	2/L2	E,Q	
LEON	REM/CA	NUCOR STEEL - JEWETT	33095	8812 US HIGHWAY 79 W, JEWETT	31.357222	-96.164722	METALS	12/29/2003	3D/L2	E;Q	
LEON	REM/PST	ARMADILLO COUNTRY STORE 3	105444	518 E US HIGHWAY 79, OAKWOOD	31.58548	-95.84733	GASOLINE	11/23/1992	2/L2	E,Q	
LEON	REM/PST *	BREWER MOTORE CO	114217	N BUFFALO, BUFFALO	31.4427	-96.0463	GASOLINE, DIESEL	12/22/1998	1B/L2	E,Q	
LEON	REM/PST *	COMMUNITY NATIONAL BANK AND TRUST OF TEXAS	120469	412 S COMMERCE ST, CENTERVILLE	31.2557739	-95.9785332	UNKNOWN	2/8/2018	2/L2	E,Q	
LEON	REM/PST	CORNER MARKET	110076	200 BROAD ST, OAKWOOD	31.585547	-95.847421	GASOLINE	11/7/1995	2/L2	E,Q	
LEON	REM/PST	JJ TRUCK STOP	119598	2605 W COMMERCE ST, BUFFALO	31.448449	-96.07873581	GASOLINE	1/30/2015	2/L2	E,Q	
LEON	REM/PST *	TIGERMART EXXON	119905	2430 W US HIGHWAY 79, BUFFALO		-96.0773076	DIESEL	2/24/2016	1B/L2	E,Q E,Q	
LEON LEON	REM/PST REM/VC	WALLACE TIRE & BATTERY	120271 2491	401 S COMMERCE ST, CENTERVILLE		-95.97892557	GASOLINE, DIESEL METALS	3/8/2017	2/L2 0B/L2	E,Q E	
LIBERTY		KEITHS FARM & FUEL LIBERTY CLEANERS	DC0278	7480 FM 39 S, FLYNN		-96.12598828	CHLORINATED SOLVENTS	5/10/2012 6/22/2016	5B/L2	E	
LIBERTY	REM/DCRP REM/PST	BUDGET FOOD STORE	114170	2333 N MAIN ST, LIBERTY 2702 N MAIN ST, LIBERTY	30.0757	-94.78351211 -94.77974	GASOLINE	12/16/1998	2/L2	E,Q	
LIBERTY	REM/PST	CLEVELAND FOOD MART	119976	610 CROLEY CTR, CLEVELAND		-94.77974 -95.08268587	GASOLINE	5/9/2016	2/L2 2/L2	E,Q	
LIBERTY	REM/PST	DAYTON ISD	117748	302 S CLEVELAND ST, DAYTON	30.041701	-94.888675	UNKNOWN	4/7/2008	2/L2 2/L2	E,Q	
LIBERTY	REM/PST	FORMER CHARTER FOOD STORE 8023		314 S WASHINGTON AVE, CLEVELAND	30.339473	-95.092239	GASOLINE	7/25/2007	5B/L2	E,Q	
LIBERTY	REM/PST	FORMER MILLER MART 2	120303	301 W HWY 390, LIBERTY		-94.89008397	GASOLINE, DIESEL	7/24/2017	2/L2	E,Q	
LIBERTY	REM/PST	ROCKS TEXACO	120158	302 E HIGHWAY 90, DAYTON		-94.88608802	DIESEL, GASOLINE	12/8/2016	2/L2	E,Q	
LIBERTY	REM/SF	PETRO-CHEMICAL SYSTEMS INC - TURTLE BAYOU	SUP136	FRONTIER PARK RD 15 MI S OF LIBERTY, LIBERTY		-94.68806101	BENZENE, TOLUENE, TERTIARY- BUTYL ALCOHOL, TRANS-1,2- DCE, CIS-1,2-DCE, VINYL CHLORIDE, 1,1-DCE, 1,2-DCA, NAPHTHALENE, STYRENE, 1,1,2 TCA, TCE, 1,2- DICHLOROPROPANE	5/31/1984	4B/L2	Ε,Q	
LIBERTY	REM/VC	COX ROAD LANDFILL	1922	ONE MILE NORTH OF FM 1413 ON CR 491, DAYTON	29.97218714	-94.9427008	METALS, VOCS, PCBS, PESTICIDES	5/16/2006	0B/L2	E	
LIMESTONE	REM/CA	HANSON AGGREGATES FORMER GROESBECK QUARRY	T2024	CR 641 W OF GROESBECK, GROESBECK	31.52	-96.578	PETROLEUM (BTEX), TPH	6/29/2005	0A/L2	E	
LIMESTONE	REM/PST *	DYNO-MART OF MEXIA	91408	501 S MARTIN LUTHER KING JR HWY, MEXIA	31.6713	-96.4964	GASOLINE	7/19/1987	2/L2	E,Q	
LIMESTONE	REM/PST WPD/MSW	KIMBELL HUGHES PROPERTY MEXIA LANDFILL (PRE-SUBTITLE D AND SUBTITLE D)	119471 MSW01558A	351 LCR 749, GROESBECK SW OF MEXIA W ADJACENT TO COUNTY RD 460 1.2 MI E SE STATE HWY 14 AND FM 2705	31.5305 31.61	-96.5545 -96.5	GASOLINE MW-11: VOCS (CHLOROBENZENE)	5/23/2014 12/31/2006	2/L2 2B/L2	E,Q E,Q,V2	
LIVE OAK	REM/CA	VALERO THREE RIVERS REFINERY	31553	301 LE ROY ST, THREE RIVERS	28.45833	-98.18778	PETROLEUM (BTEX)	1/15/1996	3B/L2	E; Q; V3	
LIVE OAK	REM/PST	DON MOORE TEXACO	99686	600 NUECES ST, GEORGE WEST	28.332035	-98.116906	DIESEL, GASOLINE	7/23/1991	5B/L2	E,Q	
LIVE OAK	REM/PST	TWO W PROPERTIES	117427	702 N HARBORTH AVE, THREE RIVERS	28.46731188	-98.17968831	UNKNOWN	7/20/2007	2/L2	E,Q	
LIVE OAK	REM/VCIO	500 NUECES STREET	992	500 NUECES ST, GEORGE WEST		-98.11609134	MTBE, TPH, TX1005, >C12-C28	2/16/2016	-/L2	E	
LIVE OAK	RMD	EXXONMOBIL/RAY POINT	R01431	5 MILES EAST OF THREE RIVERS ON SH 72	28.524811	-98.100881	URANIUM, MOLYBDENUM, RADIUM 226-228, GROSS ALPHA		-/L2		
LLANO	REM/SF	KINGSLAND	SUP002	FROM THE 900 BLOCK OF HWY 1431 W TO THE INTERSECTION OF HIGHWAY 1431 & RANCH RD 2545, KINGSLAND	30.66242111	-98.4476906	PCE, TCE, CIS-1,2-DCE, VINYL CHLORIDE	1/1/1989	5B/L2	E,Q,V3	
LOVING LUBBOCK	REM/PST REM/CA	HOPPER EXXON STATION CITY OF LUBBOCK FIRE TRAINING	102950 62058	HWY 302, MENTONE 102 MUNICIPAL DR, LUBBOCK	31.70566 33.6098	-103.59837 -101.8197	GASOLINE TPH	5/19/1992 9/22/2002	5B/L2 2A/L2	E,Q E	
LUBBOCK	REM/CA	ACADEMY LUBBOCK POWER & LIGHT HOLLY	37374	3550 E SLATON RD, LUBBOCK	33.521509	-101.789414	PETROLEUM (BTEX)	3/1/1994	0A/L2	E; Q; V2	
LUBBOCK	REM/CA	POWER PLANT REESE AIR FORCE BASE LUBBOCK	62005	9801 REESE BLVD N, LUBBOCK	33.59357182	-102.02974594		9/12/1988	3A/L2	E; Q; V3	Y
LUBBOCK	REM/CA	VERTICAL TURBINE SPECIALISTS	32658	1802 E 50TH ST, LUBBOCK	33.54878	-101.81815	PFAS VOCS	3/31/2001	0A/L2	E	
				TCEQ - 46							

				TEXAS COMMISSION ON ENVIRONMENTA	AL QUALITY						
COUNTY	NEW DIVISION CASE	FILE NAME	FILE NUMBER	LOCATION	LATITUDE	LONGITUDE	CONTAMINATION DESCRIPTION	DATE	ENF/ACT STATUS	DATA QUALITY §	5.236
LUBBOCK	REM/DCRP	BRITE WAY CLEANERS	DC0162	3331 70TH ST			CHLORINATED SOLVENTS	8/15/2008	5B/L2	E	
LUBBOCK	REM/DCRP	MASTER CLEANERS 2	DC0212	3420 82ND ST			CHLORINATED SOLVENTS	8/26/2010	5B/L2		
LUBBOCK	REM/DCRP	PRESTIGE FABRICARE	DC0070	8201 QUAKER AVE, LUBBOCK			CHLORINATED SOLVENTS	6/5/2006	5B/L2		
LUBBOCK	REM/PST	BALCH GO GAS	97529	1550 34TH ST, LUBBOCK	33.5636	-101.85268	GASOLINE	11/26/1990	5B/L2	E,Q	
LUBBOCK	REM/PST	BALCH OIL CO BULK PLANT	111587	330 INDUSTRIAL DR, SLATON	33.44673	-101.6462	DIESEL, GASOLINE	9/6/1996	5B/L2	E,Q	
LUBBOCK	REM/PST	CITY OF LUBBOCK	93153	5 TH ST, LUBBOCK	33.591104	-101.847916	GASOLINE	5/25/1989	2D/L2	E,Q	
LUBBOCK	REM/PST	CITY OF LUBBOCK	93157	5 TH ST, LUBBOCK	33.591107	-101.846829	GASOLINE	5/24/1989	2D/L2	E,Q	
LUBBOCK	REM/PST	INCE OIL 17	99841	US HWY 84 BYPASS, SLATON	33.4347	-101.6655	GASOLINE	8/2/1991	5B/L2	E,Q	
LUBBOCK	REM/PST REM/PST	INCE OIL 3	113096	3402 AVENUE A, LUBBOCK	33.56293	-101.83633 -101.870761	GASOLINE	3/19/1998 3/19/1998	5B/L2 5B/L2	E,Q E,Q	
LUBBOCK		INCE OIL 4	113097	206 N UNIVERSITY AVE, LUBBOCK	33.595581	-101.870761	GASOLINE				
LUBBOCK LUBBOCK	REM/PST REM/PST	INCE OIL 7 LUBBOCK POWER LIGHTING CO	93680 93557	2602 34TH ST, LUBBOCK AVE J, LUBBOCK	33.5633161 33.5866	-101.8728145	GASOLINE DIESEL	7/20/1989 6/30/1989	5B/L2 2D/L2	E,Q E,Q	
LUBBOCK	REM/PST REM/PST	LUBBOCK POWER LIGHTING CO	93557	5 TH ST, LUBBOCK	33.591318	-101.8505	DIESEL	1/3/1989	2D/L2 2D/L2	E,Q E,Q	
LUBBOCK	REM/PST	MERCHANTS FAST MOTOR LINES	93997	4201 MARTIN L KING BLVD, LUBBOCK	33.555681	-101.818192	GASOLINE, DIESEL	10/30/1989	5B/L2	E,Q	
LUBBOCK	REM/PST	PRESTON STORE 4	111873	4701 AVNEUE H, LUBBOCK	33.55112	-101.84357	GASOLINE	11/6/1996	5B/L2	E,Q	
LUBBOCK	REM/PST *	SWIFT SHOP 1	120436	4407 IDALOU RD, LUBBOCK		-101.77707753		1/9/2018	2/L2	E,Q	
LUBBOCK	REM/PST	TAYLOR FOOD MART 2058	120044	4337 50TH ST, LUBBOCK		-101.9045981	DIESEL, GASOLINE	6/13/2016	2/L2	E,Q	
LUBBOCK	REM/PST	TAYLOR FOOD MART 2059	119303	5202 82ND ST, LUBBOCK	33.519867	-101.92273	GASOLINE	7/12/2013	2/L2	E,Q	
LUBBOCK	REM/PST	TEXACO BRANDED STATION	115763	2017 50TH ST, LUBBOCK	33.54862	-101.86134	GASOLINE	8/23/2001	2/L2	E,Q	
LUBBOCK	REM/PST	TOWNSEND STRONG YARD	111830	1320 E BROADWAY, LUBBOCK		-101.8205405	UNKNOWN	11/1/1996	5B/L2	E,Q	
LUBBOCK	REM/PST *	WEST TEXAS LUBES INC	117108	3802 50TH ST, LUBBOCK	33.5492582	-101.89684281	UNKNOWN	2/6/2006	5B/L2	E,Q	
LUBBOCK	REM/SF *	SCRUB-A-DUBB BARREL COMPANY	SUP175	1102 N ASH AVE, LUBBOCK	33.61174717	-101.83509449	VOCS AND METALS	12/7/2018	5B/L2	E, Q, V3	
LUBBOCK	REM/VC	MERCHANTS TRANSPORTATION - LUB	782	4201 MMARTIN LUTHER KING BLVD, LUBBOCK	33.5549407	-101.8168247	PETROLEUM (BTEX), VOCS	5/29/1998	0B/L2	E	
LUBBOCK	REM/VC	STAUFFER CHEMICAL	908	2601 N QUAKER AVE, LUBBOCK	33.626061	-101.905167	PESTICIDES	1/7/1999	0B/L2	E	
LUBBOCK	REM/VC	TEXAS INSTRUMENTS - PORTION OF LUBBOCK SITE	920	2301 N UNIVERSITY AVE, LUBBOCK	33.628333	-101.878888	CHLORINATED SOLVENTS	2/2/1999	0B/L2	E	
LUBBOCK	REM/VC *	UNITED SUPPLIERS LUBBOCK TERMINAL	2933	1413 FM 2378, LUBBOCK	33.58164768	-102.07641665	NITRATES	3/27/2018	0B/L2	E	Y
LUBBOCK	WPD/MSW	CITY OF LUBBOCK LANDFILL (PRE- SUBTITLE D AND SUBTITLE D)	MSW00069	1.0 MI N OF FM 2641, ON N AVENUE P, LUBBOCK	33.67083	-101.86	MW-101, 102, 104, 106-109, 111- 118: VOCS (BENZENE; 1,4- DICHLOROBENZENE; 1,1-DCA; CIS-1,2-DCE; METHYLENE CHLORIDE; PCE; TCE; VINYL CHLORIDE)	12/1/1998	2B/L2	E,Q,V2	
LUBBOCK	WQD/WQAS	CITY OF LUBBOCK	WQ0010353002	EASTERN TERMINUS OF 38TH ST JUST SOUTH OF THE FORT WORTH AND DENVER RAILROAD CROSSING OF DOUBLE MOUNTAIN FORK BRAZOS RIVER (GRAY FARMS SITE)	33.55917	-101.79727	NITRATE	1/1/1968	3A,B/L2	E,Q,V2	
LYNN	REM/CA	GASOLINE FUEL TANKER SPILL HWY 87 TAHOKA	T2992	N OF INTERX OF HWY 87 & FM 400 1.8 MI N OF TAHOKA, TAHOKA	33.19646345	-101.79561563	PETROLEUM (BTEX)	2/3/2012	0A/L2	E;Q	
LYNN	REM/CA	TEXAS DEPARTMENT OF TRANSPORTATION TAHOKA	F0491	1611 US HIGHWAY 87, TAHOKA	33.180833	-101.794167	VOCS, METALS, SVOCS	3/9/2000	3B/L2	E;Q	
LYNN	REM/PST	SLATON GAS EQUIP CO INC	101749	10TH, WILSON	33.3170314	-101.7243065	DIESEL, UNKNOWN, GASOLINE	1/27/1992	5B/L2	E,Q	
LYNN	REM/PST	WILSON OIL COMPANY INC	104472	10TH ST, WILSON	33.31693	-101.72387	HYDR FLUID, GASOLINE	8/5/1992	5B/L2	E,Q	
MADISON	REM/PST	AMERICAN STAR TRAVEL PLAZA	114703	8966 US HIGHWAY 271 N, GILMER	32.85743	-94.95108	UNKNOWN	8/2/1999	2/L2	E,Q	
MARION	REM/PST	FATS EXXON	117392	104 S WALCOTT ST, JEFFERSON	32.76123	-94.35448	UNKNOWN	8/13/2007	2/L2	E,Q	
MARION	REM/PST *	JEFFERSON CROSSROADS MARKET	103126	102 S POLK ST, JEFFERSON	32.75655	-94.34383	GASOLINE	5/12/1992	5B/L2	E,Q	
MARION	REM/PST	PETTWAYS CEDAR STATION	105613	HWY 49, GRAY		-94.06748437	DIESEL, GASOLINE	12/14/1992	2/L2	E,Q	
MARTIN	REM/PST	BLOCKER PROPERTY	91258	700 W FRONT, STANTON	32.1531	-101.8436	GASOLINE	6/4/1984	5B/L2	E,Q	
MASON	REM/PST	ABANDON STATION	107883	N HWY 87, MASON	30.7216	-99.2161	UNKNOWN	2/14/1994	5B/L2	E,Q	
MATAGORDA	REM/CA	CELANESE BAY CITY PLANT	30134	2001 FM 3057, BAY CITY	28.8630639	-96.019888	METALS, PAHS, SVOCS, TPH, TPH, CHLORINATED SOLVENTS, VOCS	12/20/1995	3A/L2	E; Q; V2	
MATAGORDA	REM/PST	7TH STREET MINI MART	120201	2120 7TH ST, BAY CITY	28 98293428	-95.96434064	GASOLINE, DIESEL	11/17/2016	2/L2	E,Q	
MATAGORDA	REM/PST	BAY CITY FOOD MART	119897	2300 7TH ST, BAY CITY		-95.96258494	GASOLINE	7/17/2015	2/L2 2/L2	E,Q	
MATAGORDA	REM/PST	MS EXPRESS 4	115915	1417 7TH ST, BAY CITY	28.9832274		UNKNOWN	4/21/2003	2/L2	E,Q	
MATAGORDA	REM/PST	PEOPLES LAUNDRY	117371	2020 AVENUE G, BAY CITY		-95.9692091	UNKNOWN	8/29/2007	1B/L2	E,Q	
MATAGORDA	REM/PST *	PROPOSED DOLLAR GENERAL	120384	AVE G, VAN VLECK		-95.89279675	DIESEL, GASOLINE	10/19/2017	2/L2	E,Q	
MATAGORDA	REM/PST	TRIANGLE RICE FARMS	117529	10919 STATE HIGHWAY 60 S, BAY CITY	28.8701347		UNKNOWN	9/27/2007	2/L2	E,Q	
MATAGORDA	REM/SF	HU-MAR CHEMICALS	SUP055	MCGLOTHIN RD BETWEEN 4TH & 12TH ST, PALACIOS		-96.21961289	4-CHLORANILINE, 1,2- DICHLOROBENZENE, 1,4- DICHLOROBENZENE, EPTC,	1/31/1984	5B/L2	E, Q, V3	
MAVERICK	REM/PST	MAVERICK COUNTY ROAD BRIDGE	116419	1609 DEL RIO BLVD, EAGLE PASS	28.725684	-100.497444	ARSENIC, BENZENE, VANADIUM UNKNOWN	6/9/2004	2/L2	E,Q	

				TEXAS COMMISSION ON ENVIRONMENTA	AL QUALITY						
COUNTY	NEW DIVISION CASE	FILE NAME	FILE NUMBER	LOCATION	LATITUDE	LONGITUDE	CONTAMINATION DESCRIPTION	DATE	ENF/ACT STATUS	DATA QUALITY §	§5.236
MCCULLOCH	REM/CA	FORMER CITY OF BRADY POWER PLANT	84607	900 W 1ST ST, BRADY	31.13472996	-99.3421108	SVOCS, TPH	8/28/1999	3B/L2	E; Q; V1	
MCCULLOCH	REM/PST	FORMER CONOCO 2475	116342	614 N BRIDGE ST, BRADY	31.14069	-99.33458	UNKNOWN	10/5/2004	2/L2	E,Q	
MCCULLOCH	REM/PST	FORMER COX FIRESTONE FACILITY	103161	702 W COMMERCE ST, BRADY	31.134979	-99.340244	WASTE OIL	5/13/1992	5B/L2	E,Q	
MCCULLOCH	REM/SF	BAILEY METAL PROCESSORS INC	SUP085	N US HIGHWAY 87 1 MI, BRADY			ANTIMONY, LEAD	1/1/2009	5B/L2	E, Q, V3	
MCLENNAN	REM/CA	BRAZOS PLACE	T3340	522 S UNIVERSITY PARKS DR, WACO	31.55639	-97.12209306	METALS	8/31/2017	2A/L2	E; Q	
MCLENNAN MCLENNAN	REM/CA REM/CA *	CITGO PETROLEUM WACO TERMINAL CITY OF WACO SANITARY SEWER	31960 T3468	1600 S LOOP DR, WACO 2600 BLOCK OF UNIVERSITY PARK DR,	31.562581 31.5410509	-97.099672 -97.1004379	PETROLEUM (BTEX) METALS	1/9/1995 8/13/2018	0A/L2 1A/L2	E E	
MCLENNAN	REM/CA	LINE EXTENSION		WACO		-97.114293	VOCS	10/7/2009	0A/L2	E	
MCLENNAN	REM/CA *	ERD RESOURCE RECOVERY WACO HELENA CHEMICAL	T1532 T3412	615 FORREST ST, WACO 101 STATE HIGHWAY 7, EDDY	31.56658		HERBICIDES, OTHER, PESTICIDES		0A/L2 2A/L2	E; Q; V3	Y
MCLENNAN	REM/CA	JAMES CONNALLY AIR FORCE BASE WACO	T1610	OUR WAY RD & MONTHIE RD, WACO		-97.06625955	METALS, VOC, CHLORINATED SOLVENTS, CHLORINATED SOLVENTS, CHLORINATED SOLVENTS	10/2/2002	3A/L2	E; Q, V3 E; Q	Ţ
MCLENNAN	REM/CA	MAGELLAN PIPELINE	T3241	HWY 6 NEAR WACO, WACO	31.32	-97.2	TPH	3/30/2015	0B/L2	E	
MCLENNAN	REM/CA	OWENS-ILLINOIS	31496	5200 BEVERLY DR, WACO	31.5125	-97.169444	TPH	8/31/2015	2B/L2	E; Q; V3	
MCLENNAN	REM/CA	PRECISE HARD CHROME WACO	38542	6613 N 19TH ST, WACO	31.6025	-97.1947	METALS, METALS	12/18/1991	3B/L2	E	
MCLENNAN	REM/DCRP	CLOVER CLEANERS & LAUNDRY	DC0251	4100 BELLMEAD DR, BELLMEAD			CHLORINATED SOLVENTS	7/15/2014	5B/L2	5.0	
MCLENNAN MCLENNAN	REM/PST REM/PST	FORMER QUIK PAK 12 LUCKY LOTTO	115202 119988	2232 AIR BASE RD, WACO 529 E PARK ST, WACO	31.63475 31.581791	-97.09238 -97.1109016	UNKNOWN GASOLINE, DIESEL	7/3/2001 6/13/2016	2/L2 2/L2	E,Q E,Q	
MCLENNAN	REM/PST REM/PST	QUIX 407	118835	13331 CHINA SPRING RD, CHINA SPRING	31.64	-97.29706	UNKNOWN	5/15/2012	2/L2 1B/L2	E,Q E,Q	
MCLENNAN	REM/PST	SAMS GROCERY	115122	1426 HERRING AVE, WACO	31.56877	-97.15691	UNKNOWN	2/12/2001	2/L2	E,Q	
MCLENNAN	REM/PST	TXDOT PARCEL 5 12	119246	W HWY 84, MCGREGOR		-97.28634427	UNKNOWN	9/17/2013	2/L2	E,Q	
MCLENNAN	REM/VC	FAIRGATE SHOPPING CENTER	1808	3900 BOSQUE BLVD, WACO	31.539822	-97.17742	CHLORINATED SOLVENTS, METALS	3/17/2005	0B/L2	E	
MCLENNAN MCLENNAN	REM/VC WPD/MSW	PRECISION NATIONAL PLATING SER CITY OF WACO LANDFILL (PRE- SUBTITLE D AND SUBTITLE D)	505 MSW00948A	333 S VALLEY MILLS DR, WACO 3000 FT SW OF FM 434 AND TINSLEY RD INTX 0.33 MI S OF TINSLEY RD	31.52667 31.47167	-97.16078 -97.255	METALS MW-19: VOCS (BENZENE; 1,4- DICHLOROBENZENE; CIS-1,2- DCE); MW-18: METALS	4/15/1997 3/24/2015	0B/L2 2A/L2	E E,Q,V2	
MEDINA	REM/CA	HONDO ARMY AIRFIELD HONDO	81941	HONDO MUNICIPAL AIRPORT, HONDO	29.3908	-99.1067	(ANTIMONY); MW-20 METALS (SELENIUM) VOCS	8/12/1993	3B/L2	E; Q; V1	
MEDINA	REM/VC	MEDINA ELECTRIC COOPERATIVE	862	2308 18TH ST, HONDO	29.58333	-99	CHLORINATED SOLVENTS, TPH	11/6/1998	0B/L2	E	
MIDLAND	REM/CA	BAKER PETROLITE MIDLAND	30698	10500 W INTERSTATE HIGHWAY 20 E, MIDLAND	31.910746	-102.218542	VOCS	12/19/1986	2C/L2	E; Q; V3	
MIDLAND	REM/CA	BASIC ENERGY SERVICES MIDLAND	T2326	511 W OHIO AVE, MIDLAND	32.0005363	-102.0795143	OTHER	6/1/2009	0A/L2	E;Q	
MIDLAND	REM/CA	CENTRILIFT	67488	2065 MARKET ST, MIDLAND		-102.1338479	CHLORINATED SOLVENTS, PETROLEUM (BTEX), TPH	2/12/1991	2A/L2	E; Q; V2	
MIDLAND	REM/CA		T1415	1100 N CR 1160, MIDLAND	32.015546	-102.034054	OTHER	10/17/2008	0A/L2	E;Q	
MIDLAND	REM/CA	DIAMONDBACK ENERGY RLEASE SITE		FM 1788 S AND LOOP 40, MIDLAND	31.938488	-102.226955	PETROLEUM (BTEX)	2/11/2015	1B/L2	E	
MIDLAND	REM/CA	DOWELL SCHLUMBERGER MIDLAND	33591	32 E INDUSTRIAL LOOP, MIDLAND	31.968611	-102.109722	VOCS	12/29/1989	3B/L2	E;Q	
MIDLAND MIDLAND	REM/CA REM/CA	EQUILON PIPELINE MIDLAND GE OIL & GAS ESP	82835 38568	1301 S COUNTY ROAD 1150, MIDLAND 2707 S COUNTY ROAD 1208, MIDLAND	32.015 31.961971	-102.013333 -102.102166	PETROLEUM (BTEX) CHLORINATED SOLVENTS, TPH	4/18/2000 9/9/2008	0A/L2 0A/L2	E; Q; V2 E; Q	
MIDLAND	REM/CA *	HIRSCHFELD STEEL GROUP MIDLAND		8 E INDUSTRIAL LOOP, MIDLAND		-102.102188		6/1/2009	0A/L2 0A/L2	E; Q; V1	
MIDLAND	REM/CA	SHOP HOLLY ENERGY PARTNERS FORMER	T2076	250 YARDS NW OF CONFEDERATE AIR			PETROLEUM (BTEX)	2/8/2006	1D/L2	E;Q	
MIDLAND	REM/CA	ALON PIPELINE UNIVERSAL COMPRESSION MIDLAND	72856	FORCE MUSEUM, MIDLAND 5200 W IH 20, MIDLAND		-102.21383418	CHLORINATED SOLVENTS	12/15/2004	0A/L2	E, Q	
MIDLAND	REM/CA	WILLBROS CONSTRUCTION RELEASE SITE	T3321	2800 HIGHWAY 349, MIDLAND			PETROLEUM (BTEX), TPH	3/24/2017	0A/L2 0A/L2	E	
MIDLAND	REM/DCRP	FMR DART CLEANERS	DC0206	4324 ANDREWS HIGHWAY	32.00263192	-102.13624393	CHLORINATED SOLVENTS	7/26/2010	5B/L2	E	
MIDLAND	REM/DCRP	FORMER MASTER CLEANERS	DC0195	4415 NORTH GARFIED ST	32.03586805	-102.11284498	CHLORINATED SOLVENTS	8/28/2009	5B/L2	E	
MIDLAND	REM/PST	7 ELEVEN 57813	120049	115 W WADLEY AVE, MIDLAND		-102.083027	DIESEL, GASOLINE	7/7/2016	2/L2	E,Q	
MIDLAND	REM/PST	COTTONFLAT GROCERY	119146	2804 S COUNTY ROAD 1200, MIDLAND		-102.0890244	UNKNOWN	6/6/2013	5B/L2	E,Q	
MIDLAND MIDLAND	REM/PST REM/PST	ENVIRONMENTAL IMPACT HINKLE LOC 5 BULK PLANT	118274 111925	RR 307 AND RR1379, MIDLAND 3910 S FM 1788, MIDLAND	32.027	-101.895269	UNKNOWN DIESEL, GASOLINE	3/17/2010 10/31/1996	5B/L2 5B/L2	E,Q E,Q	
MIDLAND	REM/PST REM/PST	HINKLE LOC 5 BULK PLANT KWIK MART 3	111925 114085	3910 S FM 1788, MIDLAND 312 N MIDLAND DR, MIDLAND	31.91550038	-102.21792163 -102.13204	GASOLINE	10/31/1996	5B/L2 5B/L2	E,Q E,Q	
MIDLAND	REM/PST REM/PST	LARRY HODGE	117160	312 N MIDLAND DR, MIDLAND 3800 W WALL ST, MIDLAND	31.9783815	-102.13204	GASOLINE	1/10/2007	2/L2	E,Q E,Q	
MIDLAND	REM/PST	MIDLAND INTERNATIONAL AIRPORT	119786	9506 LA FORCE BLVD, MIDLAND		-102.2075202	JET FUEL, GASOLINE	7/7/2015	2/L2 2/L2	E.Q	
MIDLAND	REM/PST	MIDLAND SHOP	98876	3705 E STATE HIGHWAY 158, MIDLAND	31.976281	-102.015103	DIESEL	5/6/1991	5B/L2	E,Q	
MIDLAND	REM/PST	PILOT TRAVEL CENTER 257	117848	4015 S FM 1788, MIDLAND	31.91539	-102.21555	UNKNOWN	8/21/2007	2/L2	E,Q	
MIDLAND	REM/PST	TOWN COUNTRY 66	113170	1119 ANDREWS HWY, MIDLAND	32.00188	-102.11748	GASOLINE	5/1/1998	5B/L2	E,Q	
MIDLAND MIDLAND	REM/PST REM/SF	WESTERN PETROLEUM 8622 CITY VIEW ROAD GROUNDWATER PLUME	119555 SUP081	2410 W WALL ST, MIDLAND NORTHWEST OF IH 20 & STATE HIGHWAY 158 INTERSECTION,		-102.10198059 -102.0470331		10/1/2014 6/1/2003	2/L2 5B/L2	E,Q E,Q.V3	
				MIDLAND							

COUNTY	NEW DIVISION CASE	FILE NAME	FILE NUMBER	LOCATION	LATITUDE	LONGITUDE	CONTAMINATION DESCRIPTION	DATE	ENF/ACT STATUS	DATA QUALITY §5.
MIDLAND	REM/SF	MIDESSA GROUND WATER PLUME	SUP159	THE KNOWN GROUNDWATER PLUME IS APPROX CENTERED AT THE INTERSECTION OF CR 1290 AND CR 128, BETWEEN IH 20 TO THE S AND	31.90878993	-102.23121174	1,2-DCA; 1,1-DCE; TCE; CARBON TET; PCE; CHLOROFORM; 1,4- DIOXANE	2/3/2006	5A/L2	E, Q, V3
MIDLAND	REM/SF	WEST COUNTY ROAD 112 GROUND WATER	SUP169	US HWY 80 TO THE N, ODESSA THE CENTER OF THE PLUME IS GENERALLY UNDER THE INTERSECTION OF WEST COUNTY ROAD 112 AND COTTON FLAT ROAD IN MIDLAND, MIDLAND	31.96403308	-102.09472033	HEXAVALENT CHROMIUM	4/20/2009	5B/L2	Ε, Q
MIDLAND	REM/VC	SMITH INTERNATIONAL DRILCO COMPLEX LANDFILL	392	3100 GARDEN CITY HWY, MIDLAND	31.98364566	-102.04364611	CHLORINATED SOLVENTS	11/6/1996	0B/L2	E
MIDLAND	REM/VCIO *	CVS STORE NO 10984	1091	3200 N BIG SPRING ST, MIDLAND	32.0289701	-102.08289041	PCE, DCE, CIS-1,2-, DCE, TRANS- 1,2-, TCE, VINYL CHLORIDE	3/29/2016	-/L2	E
MIDLAND	WPD/MSW	CITY OF MIDLAND LANDFILL (PRE- SUBTITLE D AND SUBTITLE D)	MSW01605B	7 MI E OF MIDLAND 0.50 MI NE OF STATE HWY 158	31.97	-101.93	MW-1A: METALS (ARSENIC, VANADIUM), VOCS (1,1-DCA); MW-5A: VOCS (1,1-DCA; 1,1- DCE; TCE); MW-19: METALS (BARIUM), VOCS (ACETONE); MW-28: VOCS (1,1-DCA)	2/16/2007	2B/L2	E,Q,V2
MIDLAND	WQD/WQAS	CITY OF MIDLAND PLANT NO 1		13.5 MI SOUTHEAST OF THE INTERSECTION OF IH 20 AND SH 307	31.89882	-101.83211	NITRATE, FECAL COLIFORM, TDS	7/8/2010	3A/L2	E,Q
MILAM	REM/CA	ALCOA ROCKDALE OPERATIONS	30132	4069A CHARLES MARTIN HALL RD, ROCKDALE		-97.0636811	METALS, OTHER, OTHER	9/1/1990	1B/L2	E; Q; V2
MILAM	REM/CA	SANDOW STEAM ELECRIC STATION	88209	3986 CHARLES MARTIN HALL RD, ROCKDALE	30.5664194		PETROLEUM (BTEX)	10/3/2012	2C/L2	E;Q
MILAM MILAM	REM/PST * REM/VC	STRIPES 5263 CAMERON COMPRESS WAREHOUSE	120548 968	309 TRAVIS & HWY 36, CAMERON 908 DOSSETT STREET ABANDONED COTTON WAREHOUSE, CAMERON	30.85290054 30.84861	-96.97720183 -96.9875	UNKNOWN SVOCS, METALS, PESTICIDES	6/5/2018 4/28/1999	2/L2 0B/L2	E,Q E
MITCHELL	REM/CA	DOWELL SCHLUMBERGER ENVIRONMENTAL	33589	STATE HWY 208 S, COLORADO CITY	32.38477281	-100.83976445	METALS, PETROLEUM (BTEX), VOCS, TPH	11/1/1989	3B/L2	E; Q; V1; V2
MITCHELL	REM/PST	BILLS TRUCK TOWN	118052	891 E INTERSTATE 20, COLORADO CITY	32.4258	-100.848	UNKNOWN	3/26/2009	5B/L2	E,Q
MITCHELL	REM/SF	COL-TEX REFINERY	SUP105	US HIGHWAY 80 BRIDGE AT COLORADO CITY, COLORADO CITY	32.38945394	-100.87856053	PAH, NAPHTHALENE, PHENOL, PHENANTHRENE, XYLENE, BTEX BENZ-A-ANTHRACENE, VOC	9/15/1991 ,	4B/L2	E, Q, V3
MONTAGUE	REM/PST	DYNAMIC INDUSTRIES FFP 580	109780	HWY 82, SAINT JO	33.70858	-97.54549	GASOLINE	8/7/1995	5B/L2	E,Q
MONTAGUE	REM/PST	GENE PARK CHEVRON	113509	501 W WISE ST, BOWIE	33.56159	-97.85346	GASOLINE	10/6/1998	5B/L2	E,Q E;Q
MONTGOMERY MONTGOMERY	REM/CA REM/CA *	CONROE PLASTIC MOLDING EXPLORER PIPELINE CONROE	95670 T3295	1700 ORVAL RD, CONROE 14531 OLD TEXACO RD, CONROE	30.300542 30.2643969	-95.428158 -95.3515936	VOCS VOCS	4/17/2014 5/23/2016	0A/L2 0A/L2	E;Q
MONTGOMERY	REM/CA	EXPLORER PIPELINE CONROE	23417	11137 INTERSTATE 45 S. CONROE		-95.45359615	TPH, SVOCS, DIOXINS/FURANS	5/24/1990	2B/L2	E,Q
MONTGOMERY	REM/CA	GILES LUMBER	T3202	23249 HIGHWAY 105 W, MONTGOMERY		-95.7268075	SVOCS, DIOXINS/FURANS	2/20/2015	26/L2 0A/L2	E
MONTGOMERY	REM/CA	QUICK FOOD MART - MAGNOLIA	T2137	21852 FM 1488 RD, MAGNOLIA	30.189859	-95.803067	PETROLEUM (BTEX)	11/3/2006	1D/L2	E
MONTGOMERY	REM/CA	WOOD CREEK CENTER	T3091	2017 N FRAZIER ST, CONROE	30.332445	-95.467624	CHLORINATED SOLVENTS	3/1/2013	1A/L2	E;Q
MONTGOMERY	REM/DCRP	GROGAN'S CENTRE ONE	DC0023	502 SAWDUST, THE WOODLANDS		-95.45143698	CHLORINATED SOLVENTS	12/1/1999	5B/L2	E
MONTGOMERY	REM/PST	BILLS 3 GS FOOD MART	119903	23550 FM 1485 RD, NEW CANEY	30.14980644	-95.20657323	GASOLINE, DIESEL	11/12/2015	2/L2	E,Q
MONTGOMERY	REM/PST	BP FOOD MART	118143	23077 FM 1314 RD, PORTER		-95.26672802	UNKNOWN	3/20/2009	2/L2	E,Q
MONTGOMERY	REM/PST	CHRISTINE CORNER	117764	20181 FM 1314 RD, PORTER		-95.30871285	UNKNOWN	3/27/2008	2/L2	E,Q
MONTGOMERY	REM/PST	CM PATTON VILLAGE GROCERY	117276	16868 MAIN ST, SPLENDORA	30.19843	-95.17684	GASOLINE	5/16/2007	2/L2	E,Q
MONTGOMERY MONTGOMERY	REM/PST REM/PST	DINKS FOOD STORE ENVIRONMENTAL IMPACT	117744 117720	12295 FM 1097 RD W, WILLIS 27000 BL FM 1485, NEW CANEY	30.42638 30.164	-95.54138 -95.1885	UNKNOWN UNKNOWN	12/18/2007 5/30/2008	2/L2 5B/L2	E,Q E,Q
MONTGOMERY	REM/PST REM/PST	EZ MART 5	93533	11487 HIGHWAY 105 E, CONROE		-95.3996564	UNKNOWN	8/24/1989	3B/LZ 2/L2	E,Q E,Q
MONTGOMERY	REM/PST *	FAWNWOOD FOOD MART	119841	31102 TERRI LN, MAGNOLIA		-95.71853694	DIESEL, GASOLINE	12/14/2015	2/L2 2/L2	E,Q E,Q
MONTGOMERY	REM/PST	K&M FOOD MART	119475	409 W MONTGOMERY ST, WILLIS		-95.48383248	GASOLINE, DIESEL	5/5/2014	2/L2 2/L2	E,Q
MONTGOMERY	REM/PST	KENS BREAD BUTTER	112623	34703 STATE HIGHWAY 249, PINEHURST	30.1645808		GASOLINE	2/23/1997	2/L2	E,Q
MONTGOMERY	REM/PST *	MONTGOMERY COUNTY SHERIFF OFFICE	120585	108 ACADEMY DR, CONROE	30.33370436	-95.4532871	UNKNOWN	8/22/2018	2/L2	E,Q
MONTGOMERY	REM/PST	PICK N GO	118486	14600 HIGHWAY 59, SPLENDORA	30.23302	-95.16603	UNKNOWN	9/25/2009	2/L2	E,Q
MONTGOMERY	REM/PST	PINEY WOODS MART	108725	11845 CALVARY RD, WILLIS	30.46434	-95.53243	GASOLINE	10/14/1994	5B/L2	E,Q
MONTGOMERY	REM/PST	PORTER CHEVRON	115681	24205 FM 1314 RD, PORTER	30.10492	-95.24567	GASOLINE	7/9/2002	2/L2	E,Q
MONTGOMERY MONTGOMERY	REM/PST REM/PST	ROY C CRYSEL SHELL	116366 120328	21120 HIGHWAY 105, CLEVELAND 141 FM 1097 RD W. WILLIS		-95.2379775 -95.49292752	UNKNOWN GASOLINE	12/6/2004 8/18/2017	5B/L2 1B/L2	E,Q E,Q
MONTGOMERY	REM/PST REM/PST	SHELL SINGLE TREE 1	119534	14717 HIGHWAY 59, SPLENDORA	30.22948264		DIESEL, GASOLINE	6/15/2014	2/L2	E,Q E,Q
	REM/PST	SMALLS DRIVE IN	119904	21562 HIGHWAY 105, CLEVELAND		-95.23073759	UNKNOWN	1/26/2014	5B/L2	E,Q
						-95.44521838	UNKNOWN	9/11/2008	2/L2	
	REM/PST	SNAPPY MARI 6	11/880	8546 HIGHWAY 242, CUNRUP	30,20781323					E.U
MONTGOMERY MONTGOMERY MONTGOMERY	REM/PST REM/PST	SNAPPY MART 6 SPLENDORA FOOD MART	117880 118823	8546 HIGHWAY 242, CONROE 14651 HIGHWAY 59, SPLENDORA	30.20781353	-95.16429	UNKNOWN	8/12/2011	2/L2 2/L2	E,Q E,Q
MONTGOMERY					30.23176					

				TEXAS COMMISSION ON ENVIRONMENTA	AL QUALITY					
COUNTY	NEW DIVISION CASE		FILE NUMBER	LOCATION	LATITUDE	LONGITUDE	CONTAMINATION DESCRIPTION	DATE	ENF/ACT STATUS	DATA QUALITY §5.236
MONTGOMERY MONTGOMERY	REM/SF REM/SF	CONROE CREOSOTE UNITED CREOSOTING CO	SUP091 SUP040	1776 E DAVIS ST, CONROE E OF IH 45 & BUSINESS HIGHWAY 75 & N OF HIGHWAY 105, CONROE		-95.43542801 -95.45666902	CREOSOTE COMPONENTS PENTACHLOROPHENOL, BENZO(a)PYRENE, NITRATES, PAHs	9/29/2003 8/1/1985	5A/L2 5B/L2	E, Q, V3 E, Q
MONTGOMERY	REM/SSDAP	WIGGINSVILLE VICTORY TABERNACLE	FILED BY SITE NAME	13401 WIGGINSVILLE RD, CONROE	30.25931	-95.341432	MERCURY, BENZENE	4/1/2017	5B/L2	E, Q, V2
MONTGOMERY	REM/VC REM/VC	CHARLIE BURCH PITS	421	25529 RICHARDS RD, SPRING		-95.43026862	CHLORINATED SOLVENTS	12/17/1996	0B/L2	E
MONTGOMERY MONTGOMERY	REM/VC REM/VC	EXXON FORMER TEXAS PUP SITE	2420 1072	12310 OLD MONTGOMERY RD, WILLIS 640 HIGHWAY 75 N, WILLIS	30.419114 30.4334792	-95.492333 -95.48189047	TPH, METALS SVOCS	7/22/2011 10/19/1999	0B/L2 0B/L2	E
MONTGOMERY	REM/VC	NESBITS CLEANER RESEARCH	1582	4747 RESEARCH FOREST DR STE 175, THE WOODLANDS	30.184722	-95.489166	CHLORINATED SOLVENTS	4/11/2003	0B/L2	E
MONTGOMERY	REM/VC	RUTCO CONROE SITE	2801	3705 N FRAZIER ST, CONROE		-95.47474114	VOCS, CHLORINATED SOLVENTS	2/16/2016	0B/L2	E
MONTGOMERY MONTGOMERY	REM/VCIO REM/VCIO	12751 IH45 NORTH FORESTBURG DR	742 321	12751 IH45 N, WILLIS 1106 FORESTBURG DR, SPRING		-95.4936873 -95.4259094	VOCS, METALS, TPH DCA, 1,2-	3/8/2010 3/10/2003	-/L2 -/L2	E
MONTGOMERY	REM/VCIO	VACANT WALMART	1027	610 SAWDUST RD, SPRING		-95.4527201	BENZENE, ETHYL BENZENE, TOLUENE, XYLENES	9/2/2016	-/L2 -/L2	E
MOORE	REM/CA	CACTUS PLANT	30076	US HIGHWAY 287 AND FM 281 ABANDONED FERTILIZER PLANT, CACTUS	36.02332189	-101.99655874		6/17/2010	2D/L2	E;Q
MOORE	REM/CA	VALERO MCKEE REFINERY	30871	6701 FM 119 SIDE OF, SUNRAY	35.95795793	-101.88216147	PETROLEUM (BTEX)	2/25/1992	3B/L2	E
MORRIS	REM/CA	LONE STAR SPECIALTY PRODUCTS	30660	6412 US HIGHWAY 259 S, LONE STAR	32.92603325	-94.70957631	PAHS, SVOCS	3/1/1989	2B/L2	E
MORRIS	REM/CA	LONE STAR TUBULAR OPERATIONS	30093	6866 US HIGHWAY 259 S, LONE STAR		-94.71466888	METALS	1/5/1985	3B/L2	E; Q
MORRIS	REM/PST	TOPPS EXXON JUNCTION	119351	304 BROADNAX ST, DAINGERFIELD	33.03391	-94.72531	GASOLINE	10/17/2013	2/L2	E,Q
MORRIS	REM/PST	TOPPS FOOD FUEL	117249	304 BROADNAX ST, DAINGERFIELD	33.03391	-94.72531	UNKNOWN	2/15/2007	2/L2	E,Q
MOTLEY NACOGDOCHES	REM/PST * REM/CA	ALLSUPS 242 AMERICAN PLANT FOOD	120174 F0277	1220 BAILEY, MATADOR 1809 BENNETT CLARK RD, NACOGDOCHES	34.01220702 31.5836916	-100.8211952 -94.647975	GASOLINE OTHER	11/4/2016 7/28/1998	1B/L2 4A/L2	E,Q E
NACOGDOCHES	REM/CA	BISTRO PIZZA	F1541	108 N LANANA ST, NACOGDOCHES	31.6024835	-94.649807	CHLORINATED SOLVENTS	7/2/2004	2A/L2	E; Q; V2
NACOGDOCHES	REM/CA	NEW COLEMAN HOLDINGS	37143	5004 SOUTH ST, NACOGDOCHES	31.5609	-94.6808	CHLORINATED SOLVENTS, PETROLEUM (BTEX)	7/1/1989	1B/L2	E; Q
NACOGDOCHES	REM/PST *	M & M MINIT MARKET	120118	119 BEALL ST, NACOGDOCHES	31.6286934	-94.6533072	GASOLINE	11/3/2016	2/L2	E,Q
NACOGDOCHES	REM/PST	TEXAS TRAVEL PLAZA	118934	4010 SOUTH ST, NACOGDOCHES		-94.67705599	UNKNOWN	5/23/2012	2/L2	E,Q
NACOGDOCHES	REM/PST	TOMS GROCERY	120119	14542 N US HIGHWAY 59, NACOGDOCHES		-94.6120173	GASOLINE	10/6/2016	2/L2	E,Q
NACOGDOCHES	REM/PST	TRIP STOP 2	120098	2446 NE STALLINGS DR, NACOGDOCHES		-94.61310419	UNKNOWN	8/18/2016	2/L2	E,Q
NACOGDOCHES	REM/VC	LONE STAR PHOSPHATE	2024	NO ADDRESS, NACOGDOCHES		-94.64732795	OTHER SVOCS METALS DAHS	2/5/2007	OB/L2	E;Q
NACOGDOCHES NACOGDOCHES	REM/VC REM/VC	NIBCO INC. NACOGOCHES PLANT TEXAS FARM PRODUCTS	2469 2005	723 S FREDONIA ST, NACOGDOCHES NO ADDRESS, NACOGDOCHES		-94.65568021 -94.64051341	SVOCS, METALS, PAHS OTHER	2/1/2012 2/5/2007	0B/L2 0B/L2	E
NACOGDOCHES	WPD/MSW	CITY OF NACOGDOCHES LANDFILL (PRE-SUBTITLE D AND SUBTITLE D)	MSW00720	3.50 MILES N OF NACOGDOCHES CENTRAL AREA ALONG E SIDE NW LOOP 224	31.65	-94.67333	MW-1A: VOCS (CHLOROBENZENE)	12/31/2005	2B/L2	E,Q,V2
NAVARRO NAVARRO	REM/CA REM/CA	CHEVRON PIPELINE HIGHWAY 31 AND REGAL DRIVE PROPERTY CORSICANA	31863 T1895	US HWY 31 E, DAWSON 9.158 ACRE VACANT PROPERTY AT THE NE CORNER OF HWY 31 AND REGAL DR. CORSICANA	31.951019 32.09917702	-96.66971 -96.43720965	TPH, PETROLEUM (BTEX) METALS	3/30/1987 12/31/2013	3C/L2 3A/L2	E; Q; V2 E; Q
NAVARRO	REM/PST	AZTEC GASOLINE STATION	102616	HWY 31, KERENS	32.13245	-96.23243	UNKNOWN, GASOLINE	3/20/1992	5B/L2	E,Q
NAVARRO	REM/PST	BRUTONS CHEVRON	118878	1201 S 7TH ST, CORSICANA	32.086668	-96.454178	UNKNOWN	5/17/2012	5B/L2	E,Q
NAVARRO	REM/PST	JIFFY MART 1	98901	2821 W 7TH AVE, CORSICANA	32.07763	-96.49165	GASOLINE	5/10/1991	5B/L2	E,Q
NAVARRO	REM/PST	THE GENERAL STORE	119124	601 N 7TH ST, CORSICANA		-96.46316199	UNKNOWN	2/25/2013	5B/L2	E,Q
NAVARRO NAVARRO	REM/PST WPD/MSW	TIMES MARKET 501 CITY OF CORSICANA LANDFILL (SUBTITLE D ONLY)	120348 MSW02190	941 W 7TH AVE, CORSICANA 0.66 MILE SE OF THE US 45 AND STATE HWY 31 INTERSECTION 0.2 MILE N OF MAGNOLIA LAKE	32.08674396 32.09033	-96.47260507 -96.425	GASOLINE MW-7: VOCS (ACETONE; BENZENE 1,4-DICHLOROBENZENE; CIS- 1,2-DCE; ETHYLBENZENE; MEK XYLENES)		2/L2 2B/L2	E,Q E,Q,V1,2
NEWTON	REM/CA	TE PRODUCTS PIPELINE TEPPCO NEWTON	T1708	OFF HWY 187 APPROX 10 MI S, NEWTON	30.756872	-93.77727	PETROLEUM (BTEX), TPH	1/1/2006	2B/L2	E
NEWTON NOLAN	REM/PST REM/CA	TROUT CREEK GULF FORMER GULF OIL REFINERY	112296 52139	S HWY 87, CALL W OF STATE HWY 710 & S IH-10, SWEETWATER	30.59561728 32.3034	-93.79548504 -100.4057	GASOLINE TPH, PETROLEUM (BTEX), METALS	4/14/1997 6/30/1988	5B/L2 2C/L2	E,Q E;Q
NOLAN	REM/PST	FISCA OIL CO INC	115472	200 HAILEY ST, SWEETWATER	32.474889	-100.398686	GASOLINE	11/16/2001	2/L2	E,Q
NOLAN NOLAN	REM/PST REM/SSDAP	STRIPES 226 FIRST AND CEDAR GROUNDWATER	119713 FILED BY SITE	1101 MAIN ST, ROSCOE 100 CEDAR ST, ROSCOE	32.43539987 32.443856	-100.53463788 -100.545038	PCE, 1,2-DCA, CARBON	3/23/2015 4/13/2004	2/L2 5A/L2	E,Q E, Q, V3
NUECEC			NAME	F720 COUNTY DOAD & DICUOD	27 50/111	07 700000	TETRACHLORIDE	2/24/1007	24/12	F. O. V2
NUECES NUECES	REM/CA REM/CA	BISHOP FACILITY CHEMICAL WASTE MANAGEMENT	30084 32325	5738 COUNTY ROAD 4, BISHOP 6901 GREENWOOD DR, CORPUS CHRISTI	27.586111 27.7139933	-97.798888 -97.46050652	VOCS, METALS CHLORINATED SOLVENTS, SVOCS, VOCS	2/24/1987 4/14/1988	3A/L2 3A/L2	E; Q; V3 E; Q; V2

COUNTY	NEN DIVISION CAS		FILE NUMBER	LOCATION	LATITUDE	LONGITUDE	CONTAMINATION DESCRIPTION	DATE	ENF/ACT STATUS	QUALITY §5.236
NUECES	REM/CA	CITGO CORPUS CHRISTI REFINERY -	33763	7350 IH 37, CORPUS CHRISTI	27.8116753	-97.5048434	TPH, PETROLEUM (BTEX)	11/15/2010	3A/L2	E; Q
NUECES	REM/CA	WEST PLANT CITGO CORPUS CHRISTI REFINERY EAST PLANT	30532	1801 NUECES BAY BLVD, CORPUS CHRISTI	27.81066726	-97.42633613	PETROLEUM (BTEX)	10/1/1981	3B/L2	E; Q; V1
NUECES	REM/CA	CITGO CORPUS CHRISTIE DEEP SEA TERMINAL	32501	4809 UP RIVER RD, CORPUS CHRISTI	27.80816209	-97.44013836	PETROLEUM (BTEX), TPH	12/6/1989	3B/L2	E; Q; V1
NUECES	REM/CA	COASTAL STATES CRUDE GATHERING DRISCOLL	39988	1.5 MI EAST OF INTERSECTION OF FM 665 & HWY 77, DRISCOLL	27.7695	-97.4618	PAHS, VOC, TPH	3/9/1992	2B/L2	E
NUECES	REM/CA	CORPUS CHRISTI NAVAL AIR STATION CORPUS CHRISTI	30479	11001 D ST, CORPUS CHRISTI	27.694398	-97.271005	CHLORINATED SOLVENTS, PETROLEUM (BTEX), VOCS, PFAS	3/13/1987	3A/L2	E; Q; V2
NUECES	REM/CA	CORPUS CHRISTI TECHNICAL CENTER	30483	1901 N CLARKWOOD RD, CORPUS CHRISTI	27.81724661	-97.53875356	SVOCS, VOCS, METALS, OTHER	1/1/1983	3A/L2	E; Q
NUECES	REM/CA	EF90 CORPUS CHRISTI FACILITY	95725	BORDERED BY UP RIVER RD, HWY 37 FRONTAGE RD, AND SOUTHERN MINERALS RD, CORPUS CHRISTI	27.812221	-97.503292	METALS	8/6/2014	0A/L2	E
NUECES	REM/CA	ELEMENTIS CHROMIUM CORPUS CHRISTI	31661	3800 BUDDY LAWRENCE DR, CORPUS CHRISTI	27.81704684	-97.44522707	METALS, VOC	1/1/1980	3B/L2	E
NUECES	REM/CA	EQUISTAR CHEMICALS FORMER OXYCHEM PETROCHEMICALS	31685	1501 MCKINZIE RD, CORPUS CHRISTI	27.8268013	-97.5723318	PETROLEUM (BTEX), VOCS, TPH	8/11/1998	1B/L2	E
NUECES	REM/CA	FLINT HILLS MID-TERMINAL 2 CORPUS CHRISTI	84209	4701 TRIBBLE LN, CORPUS CHRISTI	27.80747995	-97.44268652	PETROLEUM (BTEX), VOCS	1/1/1980	3B/L2	E; Q; V1
NUECES	REM/CA	FLINT HILLS RESOURCES CORPUS CHRISTI WEST PLANT	30529	2825 SUNTIDE RD, CORPUS CHRISTI	27.835319	-97.52054	TPH, PETROLEUM (BTEX)	10/1/1981	3A/L2	E;Q
NUECES NUECES	REM/CA REM/CA	HALE DUSTING SERVICE ROBSTOWN KOCH REFINING FORMER SOUTHWESTERN REFINING	32963 30033	5138 COUNTY ROAD 44, ROBSTOWN 1700 NUECES BAY BLVD, CORPUS CHRISTI	27.8356736 27.80437082	-97.7945 -97.42477096	METALS PETROLEUM (BTEX), VOCS	3/20/1985 6/22/1989	3B/L2 3B/L2	E; Q; V2 E; Q; V3
NUECES NUECES	REM/CA REM/CA	MAGELLAN PIPELINE PORT OF CORPUS CHRISTI DISCOVERY SITE	39033 T3302	1802 POTH LN, CORPUS CHRISTI TAKE SOUTHERN MINERALS FROM I-37 TURN RIGHT ONTO UP RIVER RD 1-2 MI ON LEFTSIDE, CORPUS CHRISTI	27.80863989 27.81822	-97.43629518 -97.50102	PETROLEUM (BTEX) TPH	7/12/1990 3/10/2016	3B/L2 2D/L2	E; Q E; Q
NUECES	REM/CA *	TDR METER STATION AT BUCKYEYE SEE T3470	41451	1215 SOUTHERN MINERALS RD, CORPUS CHRISTI	27.8040627	-97.502584	TPH, PETROLEUM (BTEX)	5/4/2017	0A/L2	E; Q; V1
NUECES	REM/CA	TESORO CORPUS CHRISTI	T2136	201 N BROWNLEE BLVD, CORPUS CHRISTI	27.788962	-97.408525	PETROLEUM (BTEX)	3/12/2014	0A/L2	E;Q
NUECES NUECES	REM/CA REM/CA	TEXAS ECOLOGISTS TECO TEXAS MOLECULAR CORPUS CHRISTI SERVICES	50052 83093	3277 CR 69, ROBSTOWN 6901 GREENWOOD DR, CORPUS CHRISTI	27.728611 27.7139933	-97.645555 -97.46050652	SVOCS, VOCS VOCS, SVOCS	2/17/1987 7/16/1998	3A/L2 3A/L2	E; Q; V3 E
NUECES	REM/CA	VALERO CORPUS CHRISTI REFINERY EAST PLANT	30530	1300 CANTWELL LN, CORPUS CHRISTI	27.81547343	-97.43396182	VOCS, PETROLEUM (BTEX)	1/1/1989	4A/L2	E; Q; V2
NUECES	REM/CA	VALERO CORPUS CHRISTI REFINERY WEST PLANT	30478	5900 UP RIVER RD, CORPUS CHRISTI	27.818872	-97.488457	TPH, PETROLEUM (BTEX)	7/1/1988	2D/L2	E; Q; V3
NUECES	REM/PST *	7-ELEVEN STORE 36536	120329	5175 IH 37, CORPUS CHRISTI	27.803473	-97.4532201	GASOLINE	4/4/2017	2/L2	E,Q
NUECES	REM/PST	CIRCLE K STORE 2706971	119955	5636 WEBER RD, CORPUS CHRISTI	27.71306165	-97.40351209	DIESEL, GASOLINE	4/28/2016	2/L2	E,Q
NUECES	REM/PST	CIRCLE K STORE 2706978	119952	5801 S STAPLES ST, CORPUS CHRISTI	27.69558846	-97.37790919	GASOLINE, DIESEL	4/21/2016	2/L2	E,Q
NUECES	REM/PST	CIRCLE K STORE 6970	119932	1902 BALDWIN BLVD, CORPUS CHRISTI	27.77076958	-97.41361365	GASOLINE	4/21/2016	2/L2	E,Q
NUECES	REM/PST	CIRCLE K STORE 6973	119957	2730 AGNES ST, CORPUS CHRISTI	27.78728848	-97.41977254	GASOLINE	2/6/2016	2/L2	E,Q
NUECES	REM/PST	CIRCLE K STORE 6982	119953	14005 SPID DR, CORPUS CHRISTI		-97.22608678	GASOLINE, DIESEL	4/21/2016	1B/L2	E,Q
NUECES	REM/PST	CITY OF ROBSTOWN	119517	101 E AVENUE A, ROBSTOWN	27.789057	-97.669232	DIESEL, GASOLINE	6/13/2014	2/L2	E.Q
NUECES	REM/PST	CORPUS CHRISTI NAVAL AIR STATION	101682	8851 OCEAN DR, CORPUS CHRISTI	27.6856	-97.27244	KEROSENE	1/22/1992	2/L2	E,Q
NUECES	REM/PST	CORPUS CHRISTI NAVAL AIR STATION	91734	8851 OCEAN DR, CORPUS CHRISTI	27.6856	-97.27244	GASOLINE	3/15/1988	2/L2	E,Q
NUECES NUECES	REM/PST REM/PST	FORMER SAMS PAINT & BODY SHOP GARCIAS AUTO SERVICE	120234 99373	1908 LEOPARD ST, CORPUS CHRISTI 4655 KOSTORYZ SUNNYBROOK, CORPUS CHRISTI	27.79671968 27.73573	-97.41191232 -97.408679	DIESEL, GASOLINE GASOLINE	5/22/2017 6/19/1991	5B/L2 5B/L2	E,Q E,Q
NUECES	REM/PST	HIGHWAY STOP	117296	11102 IH 37 ACCESS, CORPUS CHRISTI	27.85092	-97.58103	UNKNOWN	8/25/2006	2/L2	E,Q
NUECES	REM/PST	NATIONAL CAR RENTAL	118781	335 PINSON DR, CORPUS CHRISTI	27.77751204	-97.50421835	UNKNOWN	2/2/2012	1B/L2	E,Q
NUECES	REM/PST *	STRIPES 2107	120421	14526 S PADRE ISLAND DR, CORPUS CHRISTI		-97.2213081	UNKNOWN	2/6/2018	2/L2	E,Q
NUECES	REM/PST	STRIPES 2160	120171	2002 MORGAN AVE, CORPUS CHRISTI	27 77848868	-97.41177196	GASOLINE, DIESEL	9/15/2016	2/L2	E,Q
NUECES	REM/PST *		120381	5939 S PADRE ISLAND DR, CORPUS CHRISTI	27.7035459		GASOLINE GASOLINE	11/9/2017	2/L2 2/L2	E,Q E,Q
NUECES	REM/PST	STRIPES 7124	120264	597 S PADRE ISLAND DR, CORPUS CHRISTI	27.75585391	-97.46082925	GASOLINE	4/26/2017	2/L2	E,Q
NUECES	REM/PST	STRIPES 9267	118952	3058 LAGUNA SHORES RD, CORPUS	27 6314026	-97.2907582	UNKNOWN	8/24/2012	2/L2	E,Q

COUNTY	NEW DIVISION CASE		FILE NUMBER		~		CONTAMINATION DESCRIPTION	DATE	ENF/ACT STATUS	DATA QUALITY §5.23
NUECES	REM/PST	STRIPES 9387	117694	4502 LEOPARD ST, CORPUS CHRISTI	27.797105	-97.443175	UNKNOWN	1/31/2008	2/L2	E,Q
NUECES	REM/PST	TIMES MARKET 121	120068	3418 BALDWIN BLVD, CORPUS CHRISTI		-97.4294795	GASOLINE	7/26/2016	2/L2	E,Q
NUECES	REM/PST	TIMES MARKET 35	119788	3518 UP RIVER RD, CORPUS CHRISTI		-97.42931994	GASOLINE	10/2/2015	2/L2	E,Q
NUECES	REM/PST	TIMES MARKET 9	110268	4245 COLUMBIA ST, CORPUS CHRISTI	27.75764	-97.43829	GASOLINE	1/12/1996	2/L2	E,Q
NUECES	REM/PST	TIMES MARKET 9	118157	4245 COLUMBIA ST, CORPUS CHRISTI	27.75764	-97.43829	UNKNOWN	10/5/2009	2/L2	E,Q
NUECES	REM/PST	UNREGISTERED FAC	117704	2101 AYERS ST, CORPUS CHRISTI	27.769386	-97.406709	UNKNOWN	9/5/2007	5B/L2	E,Q
NUECES	REM/PST	WALLYS GARAGE	114215	131 E AVENUE A, ROBSTOWN	27.78894	-97.6664	UNKNOWN	1/7/1999	5B/L2	E,Q
NUECES	REM/PST	WALLYS GARAGE	118433	131 E AVENUE A, ROBSTOWN	27.789244	-97.668815	UNKNOWN	9/8/2010	5B/L2	E,Q
NUECES	REM/SF	BALDWIN WASTE OIL	SUP005	COUNTY ROAD 44, ROBSTOWN	27.81489191	-97.66862572	BENZENE	2/7/1997	3B/L2	E, Q, V3
NUECES	REM/SF	BALLARD PITS	SUP099	LOTS 2 & 3 OF SECTION 6 OF THE WADE RIVERSIDE SUBDIVISION, ON BALLARD PROPERTIES AT THE END OF BALLARD LANE WEST OF ITS INTERSECTION WITH COUNTY RD 73, ROBSTOWN		-97.68308594	ARSENIC, BENZENE	1/1/2004	5B/L2	Ε, Q,
NUECES	REM/SF	INDUSTRIAL ROAD - INDUSTRIAL METALS	SUP010	3000 AGNES ST, CORPUS CHRISTI	27.78843519	-97.4244704	LEAD, ARSENIC, 1,2-DCA, MANGANESE, MANGANESE	8/30/2002	5B/L2	E, Q, V2, V3
NUECES	REM/VC	1407 NAVIGATION BLVD PROPERTY	2761	1407 NAVIGATION BLVD, CORPUS CHRISTI	27.81577304	-97.45305476	METALS	8/7/2015	0B/L2	E
NUECES	REM/VC	COMMERCIAL METALS	222	4614 AGNES ST, CORPUS CHRISTI	27.787507	-97.449969	METALS	4/2/1996	0B/L2	E
NUECES	REM/VC	FEDERAL IRON & METAL WORKS CORPUS CHRISTI	1448	4000 AGNES ST, CORPUS CHRISTI	27.78624	-97.43504	CHLORINATED SOLVENTS, METALS		0B/L2	E
NUECES	WQD/WQAS	BARNEY M DAVIS LLP	WQ0001490000	BARNEY M. DAVIS POWER STATION, 4301 WALDRON DR., CORPUS CHRISTI	27.62833	-97.345	CHLORIDE, TDS	12/9/1992	3A/L2	E,Q
OCHILTREE	REM/SF	CITY OF PERRYTON WELL NO 2	SUP103	NW CORNER OF THE INTERSECTION AT N AMHERST ST & SANTA FE AVE, PERRYTON	36.40055598	-100.80472198	CARBON TETRACHLORIDE	11/12/1990	5B/L2	E, Q, V3
ORANGE	REM/CA	DUPONT SABINE RIVER WORKS	30019	3055 FM 1006, ORANGE	30.056111	-93.753888	PETROLEUM (BTEX), CHLORINATED SOLVENTS	0 8/1/1987	3A/L2	E; Q; V2
ORANGE	REM/CA	INLAND PAPERBOARD AND PACKAGING ORANGE	30006	1750 IP WAY, ORANGE	30.0606	-93.9107	VOCS	9/1/1998	2A/L2	E
ORANGE	REM/CA	MARATHON OIL	T3155	CHILDES, ORANGE	30.077062	-93.726388	SVOCS, VOCS, TPH, METALS	4/7/2014	0A/L2	E
ORANGE	REM/CA	NORTH STAR STEEL TEXAS BEAUMONT	31237	100 OLD HIGHWAY 90 W, VIDOR	30.083333	-94.074166	METALS	2/11/2002	1B/L2	E
ORANGE	REM/PST	ALL IN ONE GROCERY	104670	8628 HIGHWAY 87 N, ORANGE	30.19267	-93.76023	GASOLINE	9/10/1992	5B/L2	E,Q
ORANGE	REM/PST	CHEVRON FOOD MART	119929	2323 LUTCHER DR, ORANGE		-93.75525089	GASOLINE, DIESEL	1/8/2016	2/L2	E,Q
ORANGE	REM/PST	FLYING J TRAVEL PLAZA	117733	7112 IH 10 W, ORANGE	30.116777	-93.819505	UNKNOWN	8/23/2007	2/L2	E,Q
ORANGE	REM/PST	FORMER GOOBERS GROCERY STORE	114754	4480 N MAIN ST, VIDOR	30.19416	-94.02043	UNKNOWN	9/1/1999	2/L2	E,Q
ORANGE	REM/PST	GRANGERS GROCERY	120035	10127 FM 105, ORANGEFIELD		-93.86360809	GASOLINE	9/15/2016	5B/L2	E,Q
ORANGE	REM/PST	JR FOOD MART	118104	3190 N MAIN, VIDOR	30.173811	-94.023794	UNKNOWN	4/23/2009	1B/L2	E,Q
ORANGE	REM/PST	KEITHS C STORE	112630	2210 S MAIN ST, VIDOR	30.094989	-94.006402	UNKNOWN	9/19/1997	5B/L2	E,Q
ORANGE	REM/PST	NORMAN HIGHWAY CONSTRUCTION	114369	3302 WOMACK RD, ORANGE		-93.80572656	GASOLINE, DIESEL	12/21/1998	2/L2	E,Q
ORANGE	REM/PST *	PARK AVE SERVICE STATION	118342	409 W PARK AVE, ORANGE	30.099307	-93.732407	UNKNOWN	4/16/2010	2/L2	E,Q
ORANGE	REM/PST	STAR STOP 6	119274	1101 GREEN AVE, ORANGE		-93.74045439	DIESEL	10/22/2013	1B/L2	E,Q
ORANGE	REM/PST	TXDOT FORMER HAYNES OIL CO	115077	4410 N MAIN ST, VIDOR	30.1928	-94.02036	UNKNOWN	2/18/1999	2/L2	E,Q
ORANGE	REM/SF	SPECTOR SALVAGE YARD	SUP043	S 10TH ST AT POLK, ORANGE		-93.74042358	CARBON TETRACHLORIDE, CHLOROFORM, PCE, TCE, METHYLENE CHLORIDE	10/17/2001	5B/L2	E, Q, V3
ORANGE	REM/SF	TRIANGLE CHEMICAL CO	SUP039	SH 87 0.5 MI N OF HIGHWAY 62, BRIDGE CITY	30.05828593	-93.80920514	BENZENE, CHLOROBENZENE, TOLUENE, ETHYLBENZENE, 1,1- DCE, VINYL CHLORIDE,	11/22/1987	5B/L2	E, Q, V3
ODANCE	DEMAIC		2424		20.22040000	02.0100//02	METHYLENE CHLORIDE	0/22/2014		r
ORANGE	REM/VC	20 ACRE TRACT VIDOR	2434	1675 TEXLA RD, VIDOR		-93.91206623	METALS, TPH, PFAS	8/23/2011	0B/L2	E F: O
PALO PINTO	REM/CA	TXDOT GORDON MAINT	78270	4015 S FM 919, GORDON		-98.36755325	METALS, TPH, VOCS	9/7/2010	0B/L2	E;Q
PALO PINTO	REM/DCRP	FMR KOUNTRY CLEANERS	DC0154	102 - GARRETT MORRIS PARKWAY		-98.08420798	CHLORINATED SOLVENTS	5/12/2008	5B/L2	5.0
PALO PINTO	REM/PST	AWARD OIL	118329	3655 N HIGHWAY 281, MINERAL WELLS	32.838605	-98.105832	UNKNOWN	3/30/2010	5B/L2	E,Q
PALO PINTO	REM/PST	GS GAS GROCERY	117244	8161 N HIGHWAY 281, MINERAL WELLS	32.894192	-98.086607	UNKNOWN	5/23/2007	5B/L2	E,Q Y
PALO PINTO PANOLA	REM/PST REM/CA	SAMS DOCK HERBERT TO WASKOM 8 RELEASE	117331 T3168	1777 FM 2951, GRAFORD FROM THE INTX OF HWY 31 & FM452, PROCEED W ON FM452 FOR 1.53 MI, TAKE A LEFT ON AN UNNAMED LEASE	32.890494 32.046572	-98.469386 -94.106399	UNKNOWN TPH	3/28/2007 6/15/2015	2/L2 1B/L2	E,Q E
				FOR 0.35 MI, SITE IS WITHIN THE						
54NO1 /	0511/067		000.40	RIGHT OF WAY, DEADWOOD		o				5.0
PANOLA	REM/PST	COTTONS STORE	99243	HWY 149, BECKVILLE	32.239198	-94.457751	GASOLINE	6/11/1991	2/L2	E,Q
PANOLA	REM/PST *	EZ MART 201	120550	615 N SAINT MARY ST, CARTHAGE	32.1675337	-94.3410606	UNKNOWN	2/23/2018	2/L2	E,Q
PANOLA	REM/PST	GLENNS GULF	107025	202 W PANOLA ST, CARTHAGE	32.157239	-94.340897	WASTE OIL	7/26/1993	5B/L2	E,Q

				TEXAS COMMISSION ON ENVIRONMENTA	AL QUALITY					
COUNTY	NEW DIVISION CASE	FILE NAME	FILE NUMBER	LOCATION	LATITUDE	LONGITUDE	CONTAMINATION DESCRIPTION	DATE	ENF/ACT STATUS	DATA QUALITY §5.236
PANOLA	REM/PST	TANK N TOTE	109328	900 W PANOLA ST, CARTHAGE	32.157928	-94.352529	GASOLINE	3/22/1995	1B/L2	E,Q
PARKER	REM/CA	ARCO PIPELINE ALEDO	F0500	115 RIM ROCK RD, ALEDO	32.679437	-97.649322	PETROLEUM (BTEX)	5/13/1999	1A/L2	E;Q
PARKER	REM/CA	CHEVRON PIPELINE WEATHERFORD	31938	HWY 1543 1 MILE S OF BROCK, BROCK	32.673949	-97.93036	VOCS	6/1/1991	2B/L2	E; Q; V2
		LPG & PRODUCTION								
PARKER	REM/CA	COLUMBIA STREET PLANT	33990	1020 E COLUMBIA ST, WEATHERFORD		-97.78051572	CHLORINATED SOLVENTS, VOCS	1/23/1998	4A/L2	E;Q
PARKER	REM/CA	HYDROCARBON SERV SPRINGTOWN	41814	320 SCROGGINS RD, SPRINGTOWN	32.9855	-97.6811	PETROLEUM (BTEX)	8/4/2008	2D/L2	E; Q
PARKER	REM/CA	PHILIPS COMPONENTS MINERAL	86065	800 HARVEY RD, MINERAL WELLS	32.788385	-98.05872	CHLORINATED SOLVENTS	2/18/1986	2A/L2	E
PARKER	REM/CA	WELLS THIRD STREET PLANT	30117	610 W 3RD ST, WEATHERFORD	32 77264614	-97.80530949	CHLORINATED SOLVENTS, METALS	3/26/1001	4A/L2	E:Q
PARKER	REM/PST	BIG PANTRY 1	113678	1111 FORT WORTH HWY, WEATHERFORD	32.75914	-97.77941	GASOLINE	11/23/1998	5B/L2	E,Q
PARKER	REM/PST	BIG PANTRY FOOD & TRAVEL STORE	119723	1014 N MAIN ST, WEATHERFORD		-97.79704327	DIESEL	2/6/2015	2/L2	E,Q
		3								_/_
PARKER	REM/PST	CODYS MARKET MARINA	117040	5105 NEW TIN TOP RD, WEATHERFORD	32.5972	-97.81294	UNKNOWN	11/14/2006	5B/L2	E,Q
PARKER	REM/PST	FORMER EASTSIDE SHELL	118253	1004 FORT WORTH HWY, WEATHERFORD		-97.781752	UNKNOWN	12/21/2009	2/L2	E,Q
PARKER	REM/PST	FORMER SINCLAIR PETROLEUM FAC	115166	FORT WORTH, WEATHERFORD	32.7544	-97.7915	UNKNOWN	5/4/2001	2/L2	E,Q
PARKER	REM/PST	FT WORTH HWY TEXACO	120138	3201 FORT WORTH HWY, HUDSON OAKS	32.757508	-97.698004	GASOLINE	11/22/2015	2/L2	E,Q
PARKER	REM/PST	MATHISON CHEVRON	115885	416 PALO PINTO ST, WEATHERFORD	32.7767	-97.8029	GASOLINE	9/4/2003	5B/L2	E,Q
PARKER PARKER	REM/PST REM/PST	MIDWAY FOOD STORE	120239 120074	100 S FM 1187, ALEDO 1832 S MAIN ST, WEATHERFORD		-97.60272926 -97.7934249	DIESEL, GASOLINE	12/14/2016	2/L2 2/L2	E,Q E,Q
PARKER	REM/PST	MURPHY USA 5718 PETRO STOPPING CENTER 302	118763	2001 SANTA FE DR, WEATHERFORD	32.73809	-97.76471	GASOLINE UNKNOWN	6/23/2016 11/15/2012	2/L2 2/L2	E,Q E,Q
PARKER	REM/PST *	RENEGADE CYLES	118882	510 N MAIN ST, WEATHERFORD	32.764432	-97.797172	UNKNOWN	4/12/2012	5B/L2	E,Q
PARKER	REM/PST	VACANT PROPERTY	119573	902 FORT WORTH HWY, WEATHERFORD		-97.78458046	UNKNOWN	12/10/2014	5B/L2	E,Q
PARKER	REM/SF	CIRCLE COURT GROUND WATER	SUP172	117 CIRCLE CT, WILLOW PARK		-97.67916974	TCE	3/24/2010	5A/L2	E, Q
		PLUME								
PARKER	REM/VC	LAMBERT OIL WEATHERFORD FACILITY	2889	133 W WATER ST, WEATHERFORD	32.76279222	-97.79885397	VOCS, METALS	2/27/2017	0B/L2	E
PARKER	WPD/MSW	CITY OF WEATHERFORD LANDFILL (PRE-SUBTITLE D AND SUBTITLE D)	MSW00047A	2 MILES SW OF CITY LIMITS AND SOUTH OF OLD BROCK RD	32.71667	-97.8575	MW-14: METALS (NICKEL); MW-25 METALS (COPPER); MW-18: METALS (THALLIUM)	: 8/7/2009	2A/L2	E,Q,V2
PARMER	WQD/WQAS	CARGILL MEAT SOLUTIONS FRIONA	WQ0001350000	4 MI WEST OF FRIONA ON US HWY 60 WEST	34.60495	-101.75468	NITRATE	11/4/2010	3A/L2	E,Q
PECOS	REM/PST	SMITH TRIANGLE	112935	404 E RAILROAD AVE, FORT STOCKTON	30.89701	-102.8742	GASOLINE	1/27/1998	5B/L2	E,Q
PECOS	REM/PST	SOUTHWEST MARKETERS BULK PLANT	112816	405 W RAILROAD AVE, FORT STOCKTON	30.88029	-102.89767	GASOLINE	12/4/1997	5B/L2	E,Q
POLK	REM/CA	WALKER WOOD PRESERVING	34399	3947 STATE HIGHWAY 146 S, LIVINGSTON	30.66861	-94.89083	SVOCS, PAHS	9/11/1989	3A/L2	E; Q
POLK	REM/PST	BEACON BAY MARINA	119755	RT 9, LIVINGSTON	30.68775574	-95.03477514	GASOLINE	11/17/2014	2/L2	E,Q
POLK	REM/PST	BROOKSHIRE BROTHERS 24	117170	100 S HOME ST, CORRIGAN		-94.82654336	UNKNOWN	2/27/2007	5B/L2	E,Q
POLK	REM/PST *	ENVIRONMENTALIMPACT	120369	HOME ST & WEST 3RD, CORRIGAN		-94.8269683	UNKNOWN	12/11/2017	5B/L2	E,Q
POLK	REM/PST	HEFLEY GROCERY	111669	FM 942, LEGGETT	30.8177	-94.8702	UNKNOWN	3/2/1994	5B/L2	E,Q
POLK	REM/PST	HUGHES 7 FORMER MARCELLS FISH MKT	93980	HWY 59, GOODRICH	30.5969	-94.9279	DIESEL	10/29/1989	5B/L2	E,Q
POLK	REM/PST	LUCKY FOOD MART	119375	100 N HOME ST, CORRIGAN		-94.82701015	DIESEL, GASOLINE	2/28/2014	2/L2	E,Q
POLK	REM/PST	MELBOS FOOD STORE	120084	212 E CHURCH ST, LIVINGSTON		-94.9319257	GASOLINE	9/30/2016	2/L2	E,Q
POLK	REM/PST	SERPAS TEXACO	104158	302 E CHURCH ST, LIVINGSTON	30.71086	-94.93103	UNKNOWN, GASOLINE	8/5/1992	5B/L2	E,Q
POLK	WPD/MSW	POLK COUNTY LANDFILL (PRE- SUBTITLE D AND SUBTITLE D)	MSW01384A	3477 FM 942 W, LEGGETT	30.831666	-94.923055	MW-7: METALS (MERCURY)	5/17/2011	2B/L2	E,Q,V2
POTTER	REM/CA	AMARILLO COPPER REFINERY	30089	7001 N STATE HIGHWAY 136, AMARILLO	35.2825	-101.725	METALS	6/16/2004	3A/L2	E
POTTER	REM/CA	MARKETING AMARILLO	81663	4200 CLIFFSIDE RD, AMARILLO	35.2661	-101.8872	PETROLEUM (BTEX), TPH	12/1/2000	2A/L2	E; Q
POTTER	REM/CA	FORMERLY TEXACO REFINERY AMARILLO - CHEVRON ENV SERV	30005	4240 SE 3RD AVE, AMARILLO			PETROLEUM (BTEX), VOCS	12/17/1986	3A/L2	E; Q
POTTER	REM/CA	PHILLIPS PIPE LINE AMARILLO TERMINAL	31810	4300 CLIFFSIDE RD, AMARILLO	35.26789	-101.89031	TPH	1/1/2017	0A/L2	E
POTTER	REM/PST		119440	10801 AIRPORT BLVD, AMARILLO			GASOLINE, DIESEL	4/22/2014	2/L2	E,Q
POTTER	REM/PST	BILLS TRUCK STOP	102202	10500 IH 40 EAST, AMARILLO		-101.7157171	UNKNOWN, GASOLINE	2/21/1992	5B/L2	E,Q
POTTER	REM/PST	CITY OF AMARILLO SATELLITE SHOP	118505	609 S PIERCE ST, AMARILLO	35.206937	-101.833141	UNKNOWN	11/5/2010	2/L2	E,Q
POTTER	REM/PST	E Z MART 323	102977	2015 S WESTERN ST, AMARILLO	35.192185	-101.8834859	GASOLINE	4/28/1992	5B/L2	E,Q
POTTER	REM/PST	FORMER KERR MCGEE 6021	94099	300 W AMARILLO BLVD, AMARILLO	35.222163	-101.836604	GASOLINE	11/3/1989	5B/L2	E,Q
POTTER	REM/PST	SMITHSON AUTOMOTIVE CENTER	116186	2821 WOLFLIN AVE, AMARILLO		-101.86875678		3/9/2004	5B/L2	E,Q
POTTER POTTER	REM/PST REM/PST	TONY DEALESSIO III TOOT N TOTUM 37	118467 116091	1601 S WASHINGTON ST, AMARILLO 4206 W IH 40, AMARILLO	35.1982703 35.19194	-101.848378 -101.884212	UNKNOWN UNKNOWN	9/23/2005 8/24/2004	5B/L2 2/L2	E,Q E,Q
I OTTEN	NEW/1 31		110071		55.17174	101.004212		0,27,2004	2/ 62	

COUNTY	NEW DIVISION CASE		FILE NUMBER	LOCATION	LATITUDE	LONGITUDE	CONTAMINATION DESCRIPTION	DATE	ENF/ACT STATUS	DATA QUALITY §5.236
POTTER	WPD/MSW	CITY OF AMARILLO LANDFILL (PRE- SUBTITLE D AND SUBTITLE D)	MSW00073A	3 MILES NW OF AMARILLO 2 MI N INTERSTATE HWY 40 AT 16250 BEZNER RD, AMARILLO	35.2211111	-102.0277777	MW-801, 802, 803, 805, 806, 807, 817: METALS (BARIUM, CHROMIUM, IRON, LEAD, NICKEL, VANADIUM); MW-802, 806: VOCS (DICHLORODIFLUOROMETHANE; TRICHLOROFLUOROMETHANE; 1,1-DCA)		2B/L2	E,Q,V2
POTTER	WQD/WQAS	SOUTHWESTERN PUBLIC SERVICE CO.	WQ0001990000	1.25 MI WEST OF STATE HWY 136 AND 6 MI NORTHEAST OF AMARILLO	35.28333	-101.74528	NITRATE, CHLORIDE, SULFATE, TDS	1/1/1978	3B/L2	E,Q
RANDALL	REM/CA	VALERO LOGISTICS OPERATIONS FORMER DIAMOND SHAMROCK	T1572	RANDALL, CANYON	34.9656	-101.8956	PETROLEUM (BTEX), VOCS	10/26/2000	1B/L2	E
RANDALL	REM/DCRP *	RHONDAS CLEANRITE CLEANERS	DC0310	2714 SW 34TH AVE, AMARILLO	35.17861171	-101.86706139	CHLORINATED SOLVENTS	6/26/2018	5B/L2	E
RANDALL	REM/PST *	AUTO CONNECTION	120120	2740 SW 45TH AVE, AMARILLO	35.164186	-101.8684101	UNKNOWN	9/1/2016	2/L2	E,Q
RANDALL	REM/PST	CANYON DRIVE FULL SERVICE	95341	4308 CANYON DR, AMARILLO	35.1697	-101.8677	GASOLINE	3/27/1990	5B/L2	E,Q
RANDALL	REM/PST	REX GRIFFIN	95334	2113 23RD AVE, CANYON, TX, 79015, CANYON	34.9657	-101.9204	GASOLINE	4/9/1990	5B/L2	E,Q
RANDALL	REM/PST	SUN COUNTRY FOOD MART 541	115551	701 23RD ST, CANYON		-101.91900174		10/21/2002	5B/L2	E,Q
RANDALL	REM/PST	TOOT N TOTUM 59	100194	3601 SW 45TH AVE, AMARILLO	35.16353	-101.875322	GASOLINE	9/18/1991	5B/L2	E,Q
RANDALL	WPD/MSW	SOUTHWEST LANDFILL TX LP (PRE- SUBTITLE D AND SUBTITLE D)	MSW01663B	1 MILE N OF CANYON CITY LIMITS 2 MI W OF IH 27 OF BUFFALO STATION RD	35.004722	-101.95	MW-4: VOCS (1,1-DCA; 1,1-DCE); MW-18: VOCS (1,1-DCA)		2B/L2	E,Q,V2
REAGAN	REM/CA	BIGLAKE SHOP	81161	107 W HIGHWAY 67, BIG LAKE	31.191773	-101.46482	VOCS	5/31/2013	2B/L2	E;Q
REAGAN	REM/PST	FORMER PRIDE FLEET FUEL STATION	112854	811 E 2ND ST, BIG LAKE	31.191558	-101.457042	GASOLINE	12/30/1997	5B/L2	E,Q
REEVES	REM/PST	FINA STORE	94301	714 W 3RD ST, PECOS	31.423307	-103.501484	GASOLINE	10/5/1989	5B/L2	E,Q
REEVES	REM/PST	FLYING J TRAVEL PLAZA	109493	100 E PINEHURST ST, PECOS	31.401012	-103.486025	GASOLINE, DIESEL	5/12/1995	5B/L2	E,Q
REEVES REEVES	REM/PST REM/PST	FORMER GREYHOUND BUS STATION	119747	202 W 3RD ST, PECOS	31.4249578	-103.49659385		6/1/2015	5B/L2	E,Q
REEVES	REM/PST	PETES CHEVRON 6023 RIO GRANDE DISTRIBUTORS INC	101268 93591	701 S EDDY ST, PECOS 620 W 3RD ST, PECOS	31.423625	-103.50267853 -103.50053	GASOLINE	12/6/1991 8/25/1989	5B/L2 5B/L2	E,Q E,Q
REEVES	REM/PST	TRANS PECOS GAS CO INC	93354	134 W 3RD ST, PECOS	31.425307	-103.495655	GASOLINE	7/13/1989	5B/L2 5B/L2	E,Q E,Q
REEVES	REM/PST	WAFER CHEVRON	93354 101820	9TH ST, PECOS	31.41988	-103.495655	GASOLINE	2/6/1992	5B/L2 5B/L2	E,Q
REEVES	REM/PST REM/PST	WEST SIDE GULF	92765	702 W 3RD ST, PECOS		-103.49114 -103.50149304		3/17/1989	5B/L2 5B/L2	E,Q E,Q
REEVES	REM/PST	WEST TEXAS GAS	102980	10TH ST, PECOS	31.41876	-103.30149304	GASOLINE	5/4/1992	2/L2	E,Q
REFUGIO	REM/CA	NUSTAR GRETA SOUTH RELEASE SITE	T2193	OCONNOR RANCH REFUGIO TEXAS 78377 - 8 MI N OF REFUGIO ON HWY 77 3 MI SW OFF HWY 77, REFUGIO	28.369531	-97.146133	PETROLEUM (BTEX), TPH, VOCS	6/29/2007	0A/L2	E;Q
REFUGIO	REM/CA	TRANSCO GAS PIPELINE STATION NO 20 - REFUGIO	T2281	5 NORTH OF REFUGIO ON HWY 183, REFUGIO	28.35674635	-97.29186463	OTHER	6/6/2008	0B/L2	E
REFUGIO	REM/CA	VALERO ENERGY FORMER COASTAL STATES CRUDE GATHERING	T1774	TOM OCONNOR RANCH NEAR HWY 77 & QUINTANA 7 MI E OF REFUGIO, REFUGIO	28.345877	-97.144297	VOCS, PETROLEUM (BTEX)	1/17/2001	0A/L2	E
REFUGIO	REM/PST	ALAMO TEXACO	93384	201 S ALAMO ST, REFUGIO	28.30391388	-97.27514971	UNKNOWN	7/12/1989	1B/L2	E,Q
REFUGIO	REM/PST	CIRCLE K STORE 6979	119930	217 N ALAMO ST, REFUGIO	28.3080708	-97.27509201	GASOLINE	4/22/2016	2/L2	E,Q
REFUGIO	REM/PST	KWIK CHEK FOOD STORE	111565	808 S ALAMO ST, REFUGIO	28.29717	-97.27648	UNKNOWN	9/6/1996	5B/L2	E,Q
REFUGIO	REM/PST	MR CUT RATE 602 FFP 602	118382	HWY 35 W SIDE, TIVOLI	28.462074	-96.886545	UNKNOWN	6/25/2010	5B/L2	E,Q
REFUGIO	REM/PST	MR CUT RATE FFP 602	118410	HWY 35 W SIDE, TIVOLI	28.462074	-96.886545	UNKNOWN	6/25/2010	5B/L2	E,Q
REFUGIO	REM/PST	NORTH REFUGIO EXXON 1	112589	601 N ALAMO ST, REFUGIO	28.31327	-97.27377	GASOLINE, DIESEL	9/3/1997	5B/L2	E,Q
REFUGIO	REM/PST *	STRIPES 2288	120503	108 N ALAMO ST, REFUGIO		-97.27467599	UNKNOWN	2/9/2018	1B/L2	E,Q
ROBERTS ROBERTS	REM/PST REM/PST	BAILEY CONOCO SS IMPACT TO WATER WELL	96902 96931	101 W COMMERCIAL ST, MIAMI UNKNOWN IMPACT TO MUNICIPAL WATER WELL, MIAMI	35.691447 35.7798	-100.638634 -100.7679	GASOLINE GASOLINE	8/29/1990 8/20/1990	5B/L2 5B/L2	E,Q E,Q
ROBERTS	REM/PST	TAYLOR FOOD MART FFP 5127	106989	201 W COMMERCIAL, MIAMI	35.690462	-100.638924	GASOLINE	7/28/1993	5B/L2	E,Q
ROBERTSON	REM/CA	HEARNE MAINTENANCE FACILITY	32643	1401 W BROWN ST, HEARNE	30.863888	-96.601388	CHLORINATED SOLVENTS	7/15/1990	2B/L2	E
ROBERTSON	REM/CA	HEARNE TERMINALS - TANK FARMS - MGD BY RELLC	T2288	ROUTE 1 & HIGHWAY 6 HEARNE TX, HEARNE	30.862339	-96.579375	PETROLEUM (BTEX)	6/22/2009	0A/L2	E; Q
ROBERTSON	REM/CA	MOTIVA HEARNE TERMINAL	35844	HIGHWAY 6 S, HEARNE	30.86258228	-96.58057682	PETROLEUM (BTEX)	10/2/1992	0A/L2	E;Q
ROBERTSON	REM/CA	OAK GROVE STEAM ELECTRIC STATION	32043	8127 OAK GROVE RD, FRANKLIN		-96.4807821	OTHER	5/27/2009	2A/L2	E
ROBERTSON	REM/PST	HERMANS GARAGE	116790	502 MARKET ST, HEARNE		-96.59373634	UNKNOWN	6/28/2001	5B/L2	E,Q Y
ROCKWALL	REM/VC	RIDGE ROAD SHOPPING CENTER	2709	1102-1209 RIDGE ROAD, ROCKWALL	32.91667	-96.46	VOCS, CHLORINATED SOLVENTS	9/30/1997	0B/L2	E
RUNNELS	REM/CA	ATLAS AIRFIELD FACILITY S 8 WINTERS	T1642	WINTERS, WINTERS	31.8295	-99.9748	CHLORINATED SOLVENTS	5/10/2005	2A/L2	E; Q; V3
RUNNELS	REM/PST	R A BAGWELL OIL CO INC	111367	US HIGHWAY 67, ROWENA	31.6481	-100.05155	GASOLINE	7/8/1996	5B/L2	E,Q
RUNNELS	REM/PST	SPRING MARKET 724	120351	1010 N MAIN ST, WINTERS		-99.96183773	GASOLINE	7/21/2017	2/L2	E,Q
RUNNELS	REM/VC	ELECTROSPACE SYSTEMS	1739	8601 US HIGHWAY 67, BALLINGER	31.7382001	-99.947302	VOCS, CHLORINATED SOLVENTS, TPH	9/21/2004	0B/L2	E

	NEW			TEXAS COMMISSION ON ENVIRONMENTA					ENF/ACT	
COUNTY	DIVISION CASE	FILE NAME	FILE NUMBER	LOCATION	LATITUDE	LONGITUDE	CONTAMINATION DESCRIPTION	DATE	STATUS	QUALITY §5.236
RUSK	REM/CA	BOB YOUNG	T3003	LOCATED ON E SIDE OF FORMER RAIL LINE, S SIDE OF WILSON ST, HENDERSON	32.161449	-94.79295	VOCS	2/1/2013	0B/L2	E;Q
RUSK	REM/CA	MARTIN LAKE STEAM ELECTRIC STATION	31277	8850 FM 2658 N, TATUM	32.27	-94.55	VOC, METALS	4/11/2005	2B/L2	E
RUSK	REM/PST	KIRBY OVERTON	112920	1001 S COMMERCE ST, OVERTON	32.266994	-94.979874	GASOLINE	11/10/1997	2/L2	E,Q
RUSK	REM/PST	RUSK REALTY CO	117775	206 S MAIN ST, HENDERSON	32.151636	-94.799713	UNKNOWN	5/13/2008	5B/L2	E,Q
RUSK	REM/PST	SHIRLEYS PIC PAY	96683	FM 840, HENDERSON	32.127001	-94.726986	GASOLINE	9/7/1990	5B/L2	E,Q
RUSK	REM/PST	SHORT STOP FINA 9	114962	355 N HILL ST, TATUM	32.317544	-94.517598	UNKNOWN	5/23/2000	2/L2	E,Q
RUSK	REM/PST	TXU BECKVILLE MINE	117404	HWY 43, TATUM	32.3185	-94.5461	DIESEL	1/29/2007	2/L2	E,Q
RUSK	REM/PST	VELVIN OIL CO	118630	403 WEBSTER DR, HENDERSON		-94.7939453	UNKNOWN	6/21/2011	2/L2	E,Q
RUSK	WPD/MSW *	IESI EAST TEXAS REGIONAL LANDFILL (PRE-SUBTITLE D AND SUBTITLE D)	MSW01249B	1 MI E FM 2867 AND FM 840 INTERSECTION N FM 2867 5.5 MI SE HENDERSON CITY LIMITS	32.126388	-94.709444	MW-13: METALS (BARIUM, CADMIUM, COBALT, NICKEL, ZINC)	3/1/2017	2B/L2	E,Q,V2
SABINE	REM/PST	FORMER OUR COUNTRY	116213	SE CORNER OF HWY 87 FM 2928, YELLOWPINE	31.3249	-93.77	UNKNOWN	6/29/2004	5B/L2	E,Q
SABINE	REM/PST	NEEDMORE TACKLE	117811	4239 RECREATION ROAD 255, BROOKELAND	31.0664	-94.017	UNKNOWN	7/24/2008	5B/L2	E,Q
SAN JACINTO	REM/PST	CHAMPION TRAVEL PLAZA	118791	10000 HIGHWAY 59 S, SHEPHERD		-95.03027306	UNKNOWN	2/21/2012	2/L2	E,Q
SAN JACINTO	REM/PST	MIDWAY 23	120001	6899 US HIGHWAY 190 W, POINTBLANK		-95.21961433	GASOLINE	7/13/2016	2/L2	E,Q
SAN PATRICIO	REM/CA	COASTAL STATES CRUDE GATHERING PORTLAND SITE		INTERSECTION OF FM 1074 & CR 67, PORTLAND		-97.44193588	PETROLEUM (BTEX)	10/23/1989		E
SAN PATRICIO	REM/CA *	CORPUS CHRISTI ALUMINA	96779	4633 HIGHWAY 361 E, GREGORY		-97.2583088	METALS	9/24/2018	2A/L2	E
SAN PATRICIO	REM/CA	EI DUPONT DE NEMOURS GREGORY	30018	3 MI SE OF GREGORY ON HWY 361, GREGORY		-97.24277474	CHLORINATED SOLVENTS, METALS			E; Q; V1
SAN PATRICIO	REM/CA	PORT OF CORPUS CHRISTI AUTHORTY VOESTALPINE TEXAS	T3271	2810 LA QUINTA RD, PORTLAND		-97.28235855	VOCS	3/25/2016	0A/L2	
SAN PATRICIO	REM/CA	REYNOLDS METALS GREGORY SAN PATRICIO PLANT	32027	S HIGHWAY 362 2.9 MI S GREGORY TX, GREGORY	27.885177	-97.261003	METALS	2/1/2002	1B/L2	
SAN PATRICIO	REM/CA		T0006	AT THE INTERSECTION OF HWY 188 AND HWY 77, SINTON		-97.5424	PESTICIDES, METALS, HERBICIDES		3B/L2	
SAN PATRICIO	REM/CA REM/CA	VALERO ENERGY FORMER COASTAL STATES CRUDE GATHERING	83087	2 MI NORTH OF CR 893 & 1074, E WHITE POINT	27.889897 27.912986	-97.420285		7/16/1993	2B/L2	E; Q; V3 E; Q; V3
SAN PATRICIO	REM/PST	VALERO ENERGY FORMER COASTAL STATES CRUDE GATHERING CIRCLE K STORE 2706985	83092 119956	2.27 M SW OF CSCG MIDWAY TERMINAL 101 NORTHSHORE BLVD, PORTLAND		-97.39172 -97.31027966	TPH, PETROLEUM (BTEX) DIESEL, GASOLINE	3/3/1996	2B/L2 1B/L2	E;Q;V3
SAN PATRICIO	REM/PST	CIRCLE K STORE 6976	119959	901 VOSS AVE, ODEM		-97.58560372	GASOLINE	2/10/2016	2/L2	E,Q E,Q
SAN PATRICIO	REM/PST *	CST 979	120299	1402 WILDCAT DR, PORTLAND		-97.31879406	GASOLINE	6/20/2017	2/L2 2/L2	E,Q
SAN PATRICIO	REM/PST	FORMER GARRETT OIL CO	115530	269 S BAY ST, ARANSAS PASS	27.9159	-97.1539	GASOLINE, DIESEL	8/9/2002	2/L2 2/L2	E,Q
SAN PATRICIO	REM/PST	FORMER GULF KING SHRIMP COMPANY	118769	322 HUFF ST, ARANSAS PASS	27.906124	-97.136024	UNKNOWN	1/9/2012	2/L2	E,Q
SAN PATRICIO	REM/PST	FORMER PARADISE LOUNGE FACILITY	106458	2601 DEMORY LN, ARANSAS PASS	27.92124	-97.17874	GASOLINE	4/8/1993	1B/L2	E,Q
SAN PATRICIO	REM/PST	LORITA FORD	119135	1202 WILDCAT DR, PORTLAND	27.881759	-97.318986	UNKNOWN	3/12/2013	2/L2	E,Q
SAN PATRICIO	REM/PST	LUCKY STORE 100132	117394	2769 AVENUE B, INGLESIDE	27.878202	-97.211929	UNKNOWN	9/14/2006	2/L2	E,Q
SAN PATRICIO	REM/PST *	STRIPES 2122	120481	204 E SINTON ST, SINTON		-97.50900787	UNKNOWN	2/12/2018	2/L2	E,Q Y
SAN PATRICIO	REM/PST	STRIPES 2146	118631	133 N AVE B, INGLESIDE	27.88102	-97.20961	UNKNOWN	5/3/2011	2/L2	E,Q
SAN PATRICIO	REM/PST	TEXAS STAR 170	117194	10537 N HIGHWAY 359, MATHIS	28.1121	-97.81991	UNKNOWN	2/14/2007	2/L2	E,Q
SAN PATRICIO	REM/SF	FALCON REFINERY	SUP111	1472 FM 2725, INGLESIDE	27.8600058	-97.17932442	1,2-DCA, BENZENE, XYLENE, TOLUENE, ETHYLBENZENE	2/25/2000	5A/L2	E, Q, V3
SAN PATRICIO	REM/VC	INGLESIDE ISD TRACT	2548	APPROX 0.5 MI FROM HIGHLAND ST SH361 AND MCCAMPBELL RD, INGLESIDE	27.880439	-97.221205	PETROLEUM (BTEX)	12/19/2012	0B/L2	E
SAN PATRICIO	REM/VC	LOYD W RICHARDSON	2393	630 E RANSOM RD, ARANSAS PASS	27.888544	-97.147514	METALS, TPH	3/31/2011	0B/L2	E
SAN PATRICIO	REM/VC	SURE-GROW SOLUTIONS	2419	103 DAVIS RD, TAFT	27.97863	-97.398759	OTHER	7/15/2011	0B/L2	E
SAN PATRICIO	WPD/MSW	SINTON LANDFILL (PRE-SUBTITLE D AND SUBTITLE D)	MSW00242A	APPROX 3 MI SW OF SINTON, NW CORNER OF INT FM 1945 AND COUNTY RD 39, SINTON	28.0125	-97.55917	MW-6S, 9S, 12A, 12B, 12S, 15A, 19S: VOCS (1,1-DCA; 1,1-DCE; CIS-1,2-DCE; TCE; 1,2- DICHLOROBENZENE); METALS	6/7/1991	2B/L2	E,Q,V1,2
SAN SABA	REM/PST	LARRYS GROCERY MARKET	97146	902 E WALLACE ST, SAN SABA	31 10507702	-98.72861772	(NICKEL) GASOLINE	10/10/1990	5B/L2	E,Q
SCURRY	REM/PST	CITY OF SNYDER	98621	3701 COLLEGE AVE, SNYDER		-100.919376	GASOLINE	2/20/1991	5B/L2	E,Q
SCURRY	REM/PST	PILOT THOMAS LOGISTICS 8614	120020	205 LUBBOCK HWY, SNYDER		-100.9252083	DIESEL, GASOLINE	7/7/2016	2/L2	E,Q
SCURRY	WPD/MSW *	CITY OF SNYDER LANDFILL (PRE- SUBTITLE D AND SUBTITLE D)	MSW01463B	3621 S FM 1673, SNYDER	32.67	-100.81	MW-7: VOCS (BENZENE; CHLOROBENZENE; 1,4- DICHLOROBENZENE)	7/6/2017	2B/L2	2,0
SHELBY	REM/CA	EXXONMOBIL OIL CENTER TERMINAL	31668	377 STATE HIGHWAY 87 S, CENTER	31.797215	-94,144522	TPH, PETROLEUM (BTEX)	5/30/2008	0A/L2	E;Q
SHELBY	REM/PST *	FORMER ALFORD OIL CO	100586	500 HURST ST, CENTER		-94.18908674	GASOLINE	10/2/1991	5B/L2	
				TCEQ - 55						

	TEXAS COMMISSION ON ENVIRONMENTAL QUALITY ENF/ACT DATA											
COUNTY		W SE FILE NAME	FILE NUMBER	LOCATION	LATITUDE	LONGITUDE	CONTAMINATION DESCRIPTION	DATE		DATA QUALITY §5.236		
SHELBY	REM/PST *	FORMER GRIFFIN OIL CO	118417	500 HURST ST, CENTER		-94.18908674	UNKNOWN	5/31/2010	5B/L2	E,Q		
SHELBY	REM/PST	GRIFFIN OIL CO	114372	200 MARTIN LUTHER KING DR, CENTER		-94.1686934		12/20/1998	5B/L2	E,Q		
SHELBY	REM/PST	HANDY ANDY GROCERY	119871	407 HURST ST, CENTER		-94.18942394	GASOLINE	2/8/2016	2/L2	E,Q		
SHELBY	REM/PST *		120614	250 ROUGH RIDER DR, CENTER		-94.19300094	UNKNOWN	7/24/2018	1B/L2	E,Q		
SHELBY	REM/PST	THE COOK BUILDING	118575	13139 US HIGHWAY 84 E, JOAQUIN		-94.0170191 -94.17795783		4/1/2011	2/L2	E,Q		
SHELBY SHELBY	REM/PST REM/SF	TOMS TEXACO TENAHA WOOD TREATING	119813 SUP087	420 CORA ST, CENTER 275 COUNTY ROAD 4382, TEHAHA,		-94.17795783	GASOLINE PENTACHLOROPHENOL, DIOXIN,	10/29/2015 7/29/2014	2/L2 5B/L2	E,Q E, Q,		
SMITH	REM/CA	AMERICAN ECOLOGY	32123	TEXAS 13640 STATE HIGHWAY 155 N, TYLER	32.46083	-95.18	ARSENIC VOCS, CHLORINATED SOLVENTS	10/30/1990	3B/L2	E; Q; V2		
SMITH	REM/CA	DELEK TYLER REFINERY	30872	1702 E COMMERCE ST, TYLER	32.3625	-95.18	METALS, TPH, PAHS, SVOCS, VOCS		4A/L2	E; Q; V2 E; Q; V3		
SMITH	REM/CA	FERTILIZER STORAGE PLANT	T3329	650 S GEORGIA ST, TROUP		-95.12069269	OTHER	12/30/2016	0A/L2	E;Q		
SMITH	REM/CA	HOWE BAKER ENGINEERS	39420	3733 SHILOH RD, TYLER	32.293888	-95.249722	CHLORINATED SOLVENTS	9/20/2011	0A/L2	E;Q		
SMITH	REM/CA	TYLER PIPE	30140	11721 US HIGHWAY 69 N, TYLER	32.435624	-95.36834191	OTHER	5/19/1983	3A/L2	E; Q; V2		
SMITH	REM/DCRP	FITES CLEANERS	DC0134	120 TROUP RD, TYLER		-95.29949998	CHLORINATED SOLVENTS	8/2/2000	5B/L2	, _,		
SMITH	REM/PST	CHEVRON CORNER MARKET	103842	14773 STATE HIGHWAY 110 N, LINDALE	32.48248	-95.52262	DIESEL, GASOLINE	7/10/1992	5B/L2	E,Q		
SMITH	REM/PST	CITY OF TYLER MUNICIPAL COMPLEX	(98812	400 W OAKWOOD ST, TYLER	32.3541	-95.30418	GASOLINE	4/14/1991	2/L2	E,Q		
SMITH	REM/PST	EZ WAY FOOD MART FFP 242	93181	351 S GLENWOOD BLVD, TYLER	32.34711	-95.31641	UNKNOWN	6/20/1989	5B/L2	E,Q		
SMITH	REM/PST	FFP NU WAY OIL	119422	1232 E 5TH ST, TYLER	32.332606	-95.286235	GASOLINE	5/14/2014	5B/L2	E,Q		
SMITH	REM/PST	FIFTH AVENUE MART	119010	1106 E 5TH ST, TYLER	32.332229	-95.288511	UNKNOWN	11/14/2012	2/L2	E,Q		
SMITH	REM/PST	FOOD FAST 58	112913	8604 STATE HIGHWAY 64 E, TYLER	32.33242	-95.25306	GASOLINE	1/15/1998	5B/L2	E,Q		
SMITH	REM/PST	FOOD FAST 62	117236	13168 STATE HIGHWAY 64 E, TYLER	32.31102	-95.18965	UNKNOWN	2/4/2007	2/L2	E,Q		
SMITH	REM/PST	JOHNSON GROCERY STORE	113325	15884 HWY 31 E, TYLER	32.361753	-95.142094	GASOLINE DIESEL	6/16/1997	5B/L2	E,Q E,Q		
SMITH SMITH	REM/PST REM/PST	KENS TEXACO KIDD JONES 8	114781 119913	2425 S SOUTHEAST LOOP 323, TYLER 11421 HIGHWAY 64 W, TYLER	32.323118 32.35631394	-95.266174 -95.3567134	GASOLINE, DIESEL GASOLINE, DIESEL	4/12/1999 3/24/2016	2/L2 2/L2	E,Q E,Q		
SMITH	REM/PST REM/PST	KIDD JONES 8 KIDD JONES LINDALE	116994	303 S MAIN ST, LINDALE	32.51343	-95.3567134 -95.40976	UNKNOWN	7/17/2006	2/L2 2/L2	E,Q E,Q		
SMITH	REM/PST	KIRBY SOUTH LOOP	113232	1301 W SOUTHWEST LOOP 323, TYLER	32.30409	-95.3153	GASOLINE	6/1/1998	5B/L2	E,Q		
SMITH	REM/PST *		120555	700 S SOUTHEAST LOOP 323, TYLER		-95.26669816	UNKNOWN	7/11/2018	2/L2	E,Q		
SMITH	REM/PST	MULTI MART 7	114107	401 STATE HIGHWAY 110 N, WHITEHOUSE	32.23048	-95.22754	GASOLINE, DIESEL	12/20/1998	5B/L2	E,Q		
SMITH	REM/PST	MULTI MART 8	114106	6393 PALUXY DR, TYLER	32.27787	-95.27966	GASOLINE, DIESEL	12/20/1998	5B/L2	E,Q		
SMITH	REM/PST	N U WAY OIL GROCERY	115112	10129 STATE HIGHWAY 64 E, TYLER	32.33214	-95.24322	GASOLINE	8/15/2000	2/L2	E,Q		
SMITH	REM/PST *	PILOT THOMAS LOGISTICS	120418	10449 US HIGHWAY 69 N, TYLER	32.41625537	-95.35486428	UNKNOWN	10/24/2016	2/L2	E,Q		
SMITH	REM/PST	SUPER FOOD MART 2	114108	HWY 271, TYLER	32.38791	-95.27485	GASOLINE, DIESEL	12/20/1998	5B/L2	E,Q		
SMITH SMITH	REM/PST REM/VC	SUPER KID MART 2 FORMER CARRIER CORPORATION	116863 2283	128 N NORTHWEST LOOP 323, TYLER 1700 E DUNCAN ST, TYLER	32.3702 32.37392135	-95.3433 -95.28079049	UNKNOWN CHLORINATED SOLVENTS	4/13/2006 9/9/2009	5B/L2 0B/L2	E,Q E		
SMITH STARR	REM/VCIO REM/CA	FACILITY PALUXY SELF STORAGE TXDOT MAINTENANCE RIO GRANDE	538 F1456	6435 PALUXY DR, TYLER 3939 E US HWY 83, RIO GRANDE CITY		-95.28076948 -98.80056652	MTBE SVOCS, VOCS, METALS	2/23/2006 3/21/2008	-/L2 3B/L2	E E;Q		
STERLING	REM/PST	CITY FINCHERS WHOLESALE FUEL	109994	401 WASHINGTON, STERLING CITY	31.8359	-100.98479	DIESEL	11/6/1995	5B/L2	E,Q		
SWISHER	REM/CA	KEYLOCK UNITED PETROLEUM TRANSPORT TRUCK SPILL AT I-27 AND MM 7	T2430 7	I-27 AND MM 77 - TULIA, TULIA	34.552334	-101.794853	PETROLEUM (BTEX)	10/22/2015	0A/L2	E; Q		
SWICHED	REM/PST	- T DIMMITT AGRI INDUSTRIES	109954		24 52211207	101 725 47044	CASOLINE	10/10/1005	5B/L2	E,Q		
SWISHER SWISHER	REM/PST REM/PST	ENVIRONMENTAL IMPACT HAPPY	119831	HIGHWAY 86 E, TULIA NE 2ND & SE 2ND, HAPPY		-101.73547966 -101.85018599		10/19/1995 6/18/2014	5B/L2 5B/L2	E,Q E,Q		
SWISHER	REM/PST	TULIA 66	97453	225 N HIGHWAY 87, TULIA	34.539653	-101.776646	GASOLINE	12/7/1990	5B/L2	E,Q		
SWISHER	REM/SF	NORTH EAST 2ND STREET SITE	SUP163	37700 S US HIGHWAY 87, HAPPY				11/20/2006	5A/L2	E, Q, V3		
TARRANT	REM/CA	ADVANCED GRAPHICS TECHNOLOGIES GRAPEVINE	30346	942 MINTERS CHAPEL RD, GRAPEVINE	32.93028	-97.06472	METALS	9/8/1998	3B/L2	E; Q		
TARRANT	REM/CA	AIR FORCE PLANT 4 LOCKHEED MARTIN	30584	1 LOCKHEED BLVD, FORT WORTH		-97.4448013	CHLORINATED SOLVENTS, VOCS, METALS	10/1/1982	5A/L2	E;Q		
TARRANT TARRANT	REM/CA REM/CA	BELL HELICOPTER PLANT 1 CHEVRON FORT WORTH TERMINAL	30406 31862	600 E HURST BLVD, HURST 2525 BRENNAN AVE, FORT WORTH		-97.1610683 -97.32703475	SOLVENTS, PETROLEUM (BTEX)	6/8/1992 7/22/1993	3A/L2 2C/L2	E; Q E		
TADDANT			00057		22.000/7/	07.00001		(/15 /200)	00/10	F		
TARRANT TARRANT	REM/CA	CITGO ARLINGTON PUMP STATION COMBINED SUPPORT MAINT RD	82957	3301 S HIGHWAY 157, EULESS 855 E INDUSTRIAL AVE, SAGINAW	32.808676	-97.09981	TPH, PETROLEUM (BTEX), METALS CHLORINATED SOLVENTS			E E: O		
TARRANT	REM/CA REM/CA	DETREX ARLINGTON	82136 33533	322 INTERNATIONAL PKWY, ARLINGTON		-97.3494347 -97.07280956	CHLORINATED SOLVENTS CHLORINATED SOLVENTS	7/20/2009 12/10/2001	0A/L2 3A/L2	E;Q E		
TARRANT	REM/CA	FORT WORTH ARMY DEPOT FORT WORTH	T1635	FORT WORTH		-97.33602811	METALS, VOCS, SVOCS	11/17/2017	0A/L2	E		
TARRANT	REM/CA	FORT WORTH CONVENTION MECHANICAL FACILITY	T2410	1011 COMMERCE ST, FORT WORTH	32.749664	-97.327709	VOCS	4/25/2017	2A/L2	E		
TARRANT	REM/CA *	GOILING GEE/ITIERS	T2427	1001 W MAGNOLIA AVE, FORT WORTH		-97.335221	VOCS	10/28/2009	1B/L2	E		
TARRANT	REM/CA	HUNTINGTON PACIFIC CERAMICS	38142	3600 CONWAY ST, FORT WORTH TCEQ - 56	32.76723603	-97.29551881	METALS	3/3/1989	0A/L2	E; Q; V3		
				ICEQ - 50								

COUNTY	NEW DIVISION CASE	FILE NAME	FILE NUMBER	LOCATION	LATITUDE	LONGITUDE	CONTAMINATION DESCRIPTION	DATE	ENF/ACT STATUS	DATA QUALITY §5.236
TARRANT	REM/CA	KENAN TRANSPORT	T2097	2100 BLOCK OF MORNING GLORY AVENUE, FORT WORTH	32.79491	-97.348678	PETROLEUM (BTEX)	3/3/2016	1A/L2	E
TARRANT	REM/CA	LAFARGE FORT WORTH	31074	3900 ANGLE AVE, FORT WORTH	32.82472	-97.37917	OTHER	11/16/1998	0A/L2	E; Q; V1
TARRANT	REM/CA	LDI METAL WORKS	T3373	2140 S MAIN ST, FORT WORTH	32.71923651	-97.32733501	METALS	2/2/2017	1A/L2	E
TARRANT	REM/CA	LIQUITEK ARLINGTON LIQUID WASTE FACILITY	39108	408 113TH ST, ARLINGTON		-97.0424563	CHLORINATED SOLVENTS	3/11/2011	2A/L2	E
TARRANT	REM/CA	MOTIVA ENTERPRISES FORMER STAR ENTERPRISE FORT WORTH	34146	3200 N SYLVANIA AVE, FORT WORTH	32.804166	-97.303888	PAHS, PETROLEUM (BTEX)	8/10/1993	2A/L2	E
TARRANT	REM/CA *	NATIONAL METAL & SMELTER	39927	210 NW 4TH ST, FORT WORTH	32.76342	-97.33846	METALS	6/14/1992	5B/L2	E
TARRANT	REM/CA	PHILLIPS PIPELINE EULESS	31812	12401 CALLOWAY CEMETERY RD, EULESS	32.811111	-97.096111	PETROLEUM (BTEX)	1/30/2001	1B/L2	E; Q; V2
TARRANT	REM/CA	REALTY ALLIANCE	52202	6601 CRANE RD, NORTH RICHLAND HILLS	32.86804	-97.1905	ТРН	1/17/2014	0A/L2	E; Q
TARRANT	REM/CA	SARGENT SOWELL GRAND PRAIRIE	30460	1172 107TH ST, GRAND PRAIRIE	32.764798	-97.057935	VOCS	8/10/1980	2C/L2	E; Q; V2
TARRANT	REM/CA	SHRED TECH	T3275	12700 CALLOWAY CEMETERY RD, EULESS	32.8103517	-97.0901152	METALS	3/31/2016	4A/L2	E;Q
TARRANT	REM/CA	STYROCHEM CANADA MINTON FACILITY	33862	400 MINTON RD, SAGINAW	32.8722489	-97.368602	CHLORINATED SOLVENTS	3/8/2014	1A/L2	E
TARRANT	REM/CA	TEXAS NATIONAL GUARD SHOREVIEW FACILITY	65403	8101 SHOREVIEW DR, FORT WORTH	32.77667029	-97.45661103	METALS	1/22/2010	2B/L2	E;Q
TARRANT	REM/CA	TOWN & COUNTRY CLEANERS	55112	302 MARTHA ST, EULESS	32.8343	-97.0863	TPH, CHLORINATED SOLVENTS	8/21/2000	1B/L2	E; Q
TARRANT	REM/DCRP	ACE CLEANERS	DC0266	5026 E LANCASTER AVE, FORT WORTH		-97.245742	CHLORINATED SOLVENTS	7/21/2015	5B/L2	E
TARRANT	REM/DCRP	BLACKMON CLEANERS	DC0247	1918 BAIDR FARM RD, ARLINGTON	32.76512414		CHLORINATED SOLVENTS	3/19/2014	5B/L2	
TARRANT	REM/DCRP	BOSS CLEANERS	DC0039	4001 W GREEN OAKS BLVD, ARLINGTON	32.68304305	-97.19484998	CHLORINATED SOLVENTS	3/11/1999	5B/L2	
TARRANT	REM/DCRP	CENTRE CLEANERS	DC0225	4002 WHITE SETTLEMENT RD, FORT WORTH	32.75959889	-97.37714786	CHLORINATED SOLVENTS	7/31/2013	5B/L2	
TARRANT	REM/DCRP *	COMET CLEANERS	DC0319	2017 8TH AVE, FORT WORTH	32.72160057	-97.34333366	CHLORINATED SOLVENTS	12/4/2018	5B/L2	
TARRANT	REM/DCRP	COMET CLEANERS MID CITIES	DC0068	6723 MID CITIES BLVD, NORTH RICHLAND HILLS	32.86084355	-97.23600398	CHLORINATED SOLVENTS	3/8/2001	5B/L2	
TARRANT	REM/DCRP	COMET FOSSIL CREEK	DC0169	3300 WESTERN CENTER BLVD	32.86039205	-97.31269598	CHLORINATED SOLVENTS	11/8/2008	5B/L2	
TARRANT	REM/DCRP	COUSINS CLEANERS	DC0133	4100 W VICKERY BLVD	32.72720005	-97.37749998	CHLORINATED SOLVENTS	9/17/2007	5B/L2	
TARRANT	REM/DCRP	COWBOY CLEANERS	DC0205	1120 EAST BERRY ST	32.70540913	-97.31276219	CHLORINATED SOLVENTS	4/9/2010	5B/L2	E
TARRANT	REM/DCRP	FISHBURN DRY CLEANERS	DC0298	3325 FAIRFIELD AVE, FORT WORTH		-97.41691529	CHLORINATED SOLVENTS	11/10/2017	5B/L2	E
TARRANT	REM/DCRP	FMR COLLINS STREET CLEANERS	DC0036	2131 NORTH COLLINS, ARLINGTON	32.76883305	-97.09544898	CHLORINATED SOLVENTS	8/23/2005	5B/L2	
TARRANT	REM/DCRP *	FMR DOVE CLEANERS	DC0306	7804 HARWOOD RD, NORTH RICHLAND HILLS	32.84226617	-97.21369127	CHLORINATED SOLVENTS	7/12/2018	5B/L2	E
TARRANT	REM/DCRP	FMR SELECT CLEANERS	DC0241	1060 N MAIN ST STE 105, EULESS	32.85003349	-97.08167944	CHLORINATED SOLVENTS	7/31/2013	5B/L2	
TARRANT	REM/DCRP *	FMR TOWN AND COUNTRY CLEANERS	DC0312	5064 DAVIS BLVD, NORTH RICHLAND HILLS	32.83943577	-97.21376951	CHLORINATED SOLVENTS	8/2/2018	5B/L2	E
TARRANT	REM/DCRP	FORMER A CLEANERS	DC0142	100 NORTH PARK BLVD	32.94038105	-97.10001898	CHLORINATED SOLVENTS	5/23/1997	5B/L2	E
TARRANT	REM/DCRP	FORMER TOWER CLEANERS	DC0161	263 WEST BEDFORD EULESS RD		-97.17190498	CHLORINATED SOLVENTS	8/7/2008	5B/L2	E
TARRANT	REM/DCRP	HOLY CLEANERS	DC0230	420 GRAPEVINE HWY STE 114, HURST		-97.17421046	CHLORINATED SOLVENTS	6/28/2013	5B/L2	E
TARRANT	REM/DCRP *	LYDIA'S CLEANERS	DC0300	9479 HIGHWAY 377 S, BENBROOK		-97.47203541	CHLORINATED SOLVENTS	1/9/2018	5B/L2	E
TARRANT	REM/DCRP	MONARCH LAUNDRY & CLEANERS	DC0292	2828 W LANCASTER AVE, FORT WORTH		-97.35804392	CHLORINATED SOLVENTS	5/19/2017	5B/L2	E
TARRANT	REM/DCRP *	PARK CLEANERS	DC0303	1071 COUNTRY CLUB DR, STE 110, MANSFIELD		-97.13046356	CHLORINATED SOLVENTS	4/17/2018	5B/L2	E
TARRANT	REM/DCRP	PARK CLEANERS	DC0096	1700 WEST PARK ROW SUITE 120, ARLINGTON	32.72069305	-97.13396698	CHLORINATED SOLVENTS	4/20/2006	5B/L2	
TARRANT	REM/DCRP	PARKWAY CENTRAL SHOPPING	DC0033	839 LAMAR BLVD, ARLINGTON	32.76689005	-97.09754198	CHLORINATED SOLVENTS	10/1/2003	5B/L2	E
TARRANT	REM/DCRP	REINO CLEANERS	DC0249	1810 BAIRD FARM RD, ARLINGTON		-97.08579701	CHLORINATED SOLVENTS	5/21/2014	5B/L2	
TARRANT	REM/DCRP	THIRTY OAKS SHOPPING CENTER	DC0092	5656 MEADOWBROOK DR, FORT WORTH		-97.23290198	CHLORINATED SOLVENTS	12/14/2007	5B/L2	
TARRANT	REM/DCRP	TOWN & COUNTRY	DC0029	630 SOUTH MAIN ST, GRAPEVINE		-97.07886408	CHLORINATED SOLVENTS	6/1/2005	5B/L2	E
TARRANT	REM/DCRP	VAL-U CLEANERS	DC0030	1112 N FIELDER RD, ARLINGTON		-97.13230298	CHLORINATED SOLVENTS	11/22/1999		
TARRANT	REM/DCRP	VILLAGE CUSTOM CLEANERS	DC0185	5205 DAVIS BLVD SUITE J		-97.21490598	CHLORINATED SOLVENTS	2/1/1997	5B/L2	
TARRANT	REM/DCRP	VILLAGE CUSTOM CLEANERS	DC0032	4409 COLLEYVILLE BLVD, COLLEYVILLE	32.87488105	-97.16191498	CHLORINATED SOLVENTS	7/18/2005	5B/L2	
TARRANT	REM/DCRP	WJ INVESTORS PROPERTY	DC0221	5237 DAVIS BLVD, NORTH RICHLAND HILLS	32.84323006	-97.21515717	CHLORINATED SOLVENTS	2/10/2011	5B/L2	
TARRANT	REM/PST	7 ELEVEN 26342	118951	101 E GLADE RD, EULESS	32.8809	-97.08253	GASOLINE	5/14/2012	2/L2	E,Q
TARRANT	REM/PST	7 ELEVEN STORE 21569	120288	1201 W RANDOL MILL RD, ARLINGTON		-97.12363956		5/25/2017	2/L2	E,Q
TARRANT	REM/PST	7 ELEVEN STORE 24261	120281	1501 N COOPER ST, ARLINGTON		-97.11390413		11/15/2016		E,Q
TARRANT	REM/PST	7 ELEVEN STORE 24593	119153	3930 W PIONEER PKWY, ARLINGTON	32.71514	-97.16872	UNKNOWN	2/1/2013	2/L2	E,Q
TARRANT	REM/PST	7 ELEVEN STORE 36311	120233	1920 N COLLINS ST, ARLINGTON		-97.0974161	DIESEL, GASOLINE	4/4/2017	2/L2	E,Q
TARRANT	REM/PST *	7-ELEVEN STORE 37326	120289	2401 US HIGHWAY 380, CROSSROADS		-97.01629482	GASOLINE	6/28/2016	2/L2	E,Q
TARRANT	REM/PST	ARLINGTON TEXACO	119104	800 W PIONEER PKWY, ARLINGTON		-97.11573715	UNKNOWN	2/1/2013	2/L2	E,Q
TARRANT	REM/PST *	ARLINGTON TEXACO & AUTO SERVICE	120470	901 E PIONEER PKWY, ARLINGTON		-97.0972361	UNKNOWN	1/13/2018	2/L2	E,Q
TARRANT	REM/PST	AVBD AUTOMOTIVE	117193	2423 W DIVISION ST, ARLINGTON	32.736035	-97.147479	UNKNOWN	4/2/1998	1B/L2	E,Q
				TCEQ - 57						

	NEW				~ .				ENF/ACT	
COUNTY	DIVISION CASE	FILE NAME	FILE NUMBER	LOCATION	LATITUDE	LONGITUDE	CONTAMINATION DESCRIPTION	I DATE	STATUS	QUALITY §5.236
TARRANT	REM/PST	AZLE MULTIPLE SITES	91442	SH 199 STEWART RD, AZLE	32.89219458	-97.53945387	GASOLINE	8/27/1987	5B/L2	E,Q
TARRANT	REM/PST	AZLE STATE BANK	91745	HWY 199, AZLE	32.89219458	-97.53945387	GASOLINE	9/1/1987	5B/L2	E,Q
TARRANT	REM/PST	BETTY WILLIAMSON PROPERTY	117011	1049 SOUTHEAST PKWY, AZLE	32.876846	-97.530779	UNKNOWN	7/28/2006	2/L2	E,Q
TARRANT	REM/PST	BRENNAN SERVICE CENTER	95012	2500 BRENNAN AVE, FORT WORTH	32.78799	-97.326214	DIESEL, GASOLINE	1/18/1990	2/L2	E,Q
TARRANT	REM/PST *	C & D KWIK STOP 2	120096	2401 W SEMINARY DR, FORT WORTH	32.684247	-97.353371	GASOLINE	8/2/2016	2/L2	E,Q
TARRANT	REM/PST *	CALLNET COMMUNICATIONS INC	117519	3101 MANSFIELD HWY, FOREST HILL	32.684716	-97.282785	UNKNOWN	7/3/2007	2/L2	E,Q
TARRANT	REM/PST	CARTERS COUNTRY STORE	117865	14520 FM 730 N, AZLE	32.99216	-97.54315	UNKNOWN	8/25/2008	2/L2	E,Q
TARRANT	REM/PST	CHISM CAR CARE	91686	101 SOUTHEAST PKWY, AZLE	32.891741	-97.53984	GASOLINE	2/19/1988	5B/L2	E,Q
TARRANT TARRANT	REM/PST REM/PST	CITY OF ARLINGTON FLEET SERVICE COOKS SHELL MART	119900 118639	1015 W MAIN ST, ARLINGTON 1401 COOKS LN, FORT WORTH		-97.12052607 -97.18278155	GASOLINE, DIESEL UNKNOWN	11/30/2015 7/6/2011	2/L2 2/L2	E,Q E,Q
TARRANT	REM/PST	CORNER STORE 2241	119520	1201 N LITTLE SCHOOL RD, ARLINGTON	32.665363	-97.206345	GASOLINE	9/15/2014	2/L2 2/L2	E,Q
TARRANT	REM/PST	DC & JEANS MARKET	119973	9234 TEN MILE BRIDGE RD, FORT WORTH		-97.47572765	GASOLINE	6/14/2016	2/L2 2/L2	E,Q
TARRANT	REM/PST *	E-Z MART 491	120460	3080 MAYFIELD RD, GRAND PRAIRIE	32 69200395	-97.06153953	UNKNOWN	3/16/2018	2/L2	E.Q
TARRANT	REM/PST *	EZCO	118815	311 E NORTHSIDE DR. FORT WORTH		-97.343732	UNKNOWN	12/2/2011	2/L2	E,Q
TARRANT	REM/PST	FORMER 7 ELEVEN STORE 36322	119977	13351 SOUTH FWY, BURLESON		-97.31749861	GASOLINE	10/2/2015	2/L2	E,Q
TARRANT	REM/PST	FORMER EXPRESS STOP	120209	9301 WESTPARK DR, BENBROOK	32.671143	-97.47184	GASOLINE, DIESEL	1/9/2017	2/L2	E,Q
TARRANT	REM/PST	FORMER HIGHWAY FOOD MART FFP 829	118209	7505 MANSFIELD HWY, KENNEDALE	32.623501	-97.196632	UNKNOWN	8/15/2009	2/L2	E,Q
TARRANT	REM/PST	FORMER MR DISCOUNT CITGO	119265	2401 S COOPER ST, ARLINGTON	32.70415	-97.11854	GASOLINE	5/29/2013	2/L2	E,Q
TARRANT	REM/PST	FORMER NIKIS CONVENIENCE STORE		5601 DAVIS BLVD, NORTH RICHLAND HILLS		-97.21418978	GASOLINE	4/25/1991	5B/L2	E,Q
TARRANT	REM/PST *	FORMER THE ELI WITT	120338	2020 E 4TH ST, FORT WORTH		-97.31517877	GASOLINE	8/2/2017	2/L2	E,Q
TARRANT	REM/PST	FORMER WESTERN CABINET	115790	508 109TH ST, ARLINGTON		-97.0534002	UNKNOWN	9/8/2003	1B/L2	E,Q
TARRANT	REM/PST	FOUR STAR CITGO 4	109709	500 N LAS VEGAS TRL, WHITE SETTLEMENT	32.76624	-97.46855	GASOLINE	7/11/1995	2/L2	E,Q
TARRANT	REM/PST *	HARBISON FISCHER CROWLEY	118507	901 N CROWLEY RD, CROWLEY	32.59456	-97.35386	UNKNOWN	12/17/2010	2/L2	E,Q
TARRANT	KEIW/T ST	HEMPHILL FOOD MART	120591	1824 HEMPHILL ST, FORT WORTH	32.7237507	-97.3318248	UNKNOWN	10/16/2018	1B/L2	E,Q
TARRANT	REM/PST	JONES TEXACO	97616	1106 W NORTHWEST HWY, GRAPEVINE	32.941244	-97.086648	UNKNOWN	1/3/1991	5B/L2	E,Q
TARRANT	REM/PST	KOLD SPOT 4	118354 93559	7305 RENDON BLOODWORTH RD, MANSFIELD	32.574897	-97.203438 -97.4514		4/12/2010	2/L2	E,Q
TARRANT TARRANT	REM/PST REM/PST	KWIK STOP M N FOOD MART	93559 116327	2025 S CHERRY LN, WHITE SETTLEMENT 5201 MANSFIELD HWY, FOREST HILL	32.73887 32.666869	-97.24399	GASOLINE UNKNOWN	8/29/1989 10/22/2004	5B/L2 2/L2	E,Q E,Q
TARRANT	REM/PST REM/PST	MEADOR DODGE CHRYSLER JEEP	120071	2301 SE LOOP 820, FORT WORTH		-97.24399	DIESEL	9/15/2016	2/L2 2/L2	E,Q E,Q
TARRANT	REM/PST	MONTICELLO TEXACO	117241	3100 CAMP BOWIE BLVD, FORT WORTH	32.751315	-97.361582	UNKNOWN	5/1/2007	1B/L2	E,Q
TARRANT	REM/PST *	N & S FOOD MART	120222	4000 DENTON HWY, HALTOM CITY		-97.26424358	GASOLINE	3/31/2017	2/12	E.Q
TARRANT	REM/PST *	NEW PIONEER DELI	120433	2518 W MARSHALL DR, GRAND PRAIRIE	32.721027	-97.042967	UNKNOWN	3/22/2018	1B/L2	E,Q
TARRANT	REM/PST	NIKUS LUCKY LADY	119302	6728 DAVIS BLVD, NORTH RICHLAND HILLS	32.87011	-97.208	GASOLINE	1/22/2014	2/L2	E,Q
TARRANT	REM/PST	P & P MART	119983	317 W KENNEDALE PKWY, KENNEDALE	32.6500573	-97.2255218	UNKNOWN	4/6/2016	2/L2	E,Q
TARRANT	REM/PST	QUICK SHOP GROCERY	92213	500 N STEWART ST, AZLE	32.892367	-97.539135	GASOLINE	10/10/1988	5B/L2	E,Q
TARRANT	REM/PST	QUICK STOP 1 TEXACO	120268	701 N HENDERSON ST STE 101, FORT WORTH		-97.34424124	GASOLINE	1/5/2017	2/L2	E,Q
TARRANT	REM/PST *	QUICK TRACK 16	120313	4624 E FM 1187, BURLESON		-97.26312441	GASOLINE	6/30/2017	2/L2	E,Q
TARRANT	REM/PST	QUIK SAK 14	113134	1101 SOUTHEAST PKWY, AZLE	32.875774	-97.529749	GASOLINE	4/23/1998	5B/L2	E,Q
TARRANT	REM/PST *	QUIK SAK 6	118325	9640 WHITE SETTLEMENT RD, FORT WORTH	32.761213	-97.485735 -97.3997	UNKNOWN	3/31/2010	2/L2	E,Q
TARRANT	REM/PST *	QUIK SAK 8 QUIK TRIP 860	118176 120553	1930 ROBERTS CUT OFF RD, FORT WORTH 1500 PRECINCT LINE RD, HURST	32.7886	-97.18554478		8/20/2009	2/L2 2/L2	E,Q E,Q
TARRANT	REM/PST ^	RACEWAY 711/314	120553	1005 N BEACH ST. FORT WORTH	32.84027439	-97.29048	UNKNOWN	4/5/2018 5/14/2007	2/L2 2/L2	E,Q E,Q
TARRANT	REM/PST *	RACEWAY 711/314 RACEWAY 968	120343	900 E SEMINARY DR. FORT WORTH		-97.31882757	DIESEL, GASOLINE	9/21/2017	2/L2 2/L2	E,Q E,Q
TARRANT	REM/PST	RENDON FOOD MART	119884	5595 E FM 1187, BURLESON	32.5800749		UNKNOWN	11/12/2015	2/L2 2/L2	E,Q
TARRANT	REM/PST *	SIDAKS PETRO	120423	4049 BOAT CLUB RD, LAKE WORTH		-97.42034282	UNKNOWN	9/1/2017	2/L2 2/L2	E,Q
TARRANT	REM/PST	SPEEDY BEE	111761	12201 RENDON RD, BURLESON	32.57952	-97.2410118	GASOLINE	9/26/1996	5B/L2	E,Q
TARRANT	REM/PST	THE STOCKYARDS TRACT 1	117876	401 EXCHANGE BLVD, FORT WORTH	0	0	UNKNOWN	8/25/2008	1B/L2	E,Q
TARRANT	REM/PST *	TRACT OF PROPERTY	119868	5028 DAVIS BLVD, NORTH RICHLAND HILLS	32.8383838	-97.21386413	GASOLINE, DIESEL	8/10/2015	2/L2	E,Q
TARRANT	REM/PST	TRINITY INDUSTRIES	105404	205 W HURST BLVD, HURST	32.80810917	-97.17197008	DIESEL, GASOLINE	4/2/2015	2/L2	E,Q
TARRANT	REM/PST *	WATER SERVICE CENTER	120491	2201 W DAGGETT AVE, FORT WORTH		-97.35013665	UNKNOWN	3/13/2018	1B/L2	E,Q
TARRANT	REM/PST	WORTH OIL 9724	114626	500 N LAS VEGAS TRL, WHITE SETTLEMENT	32.76624	-97.46855	UNKNOWN	6/3/1999	2/L2	E,Q
TARRANT	REM/SF	AIR FORCE PLANT 4 - GENERAL DYNAMICS	SUP094	1 LOCKHEED BLVD, FORT WORTH	32.77894601	-97.45167498	TCE, PCE, VINYL CHLORIDE, 1,2- DCE (CIS & TRANS)	11/1/1983	4B/L2	Ε, Q

COUNTY		EW ASE FILE NAME	FILE NUMBER	LOCATION	LATITUDE	LONGITUDE	CONTAMINATION DESCRIPTION	DATE	ENF/ACT STATUS	DATA QUALITY §5.236
TARRANT	REM/SF	SANDY BEACH ROAD GROUND WATER PLUME	SUP143	GENERAL AREA OF 1713 PELICAN OVAL. THE PLUME IS CENTERED ALONG SANDY BEACH RD AT THE INTERSECTION OF ALLISON AVE, PELICAN BAY	32.92860241	-97.52965114	TCE, CIS 1,2-DCE	3/17/2004	5A/L2	E,Q,V3
TARRANT	REM/VC	1174 NORTH GREAT SOUTHWEST PARKWAY	1491	1174 N GREAT SOUTHWEST PKWY, GRAND PRAIRIE	32.765555	-97.043888	CHLORINATED SOLVENTS	7/23/2002	0B/L2	E
TARRANT	REM/VC	1301 NORTH COLLINS	2712	1301 COLLINS ST, ARLINGTON	32.7538425	-97.0960941	PETROLEUM (BTEX), TPH, VOCS	12/29/2014	0B/L2	E
TARRANT	REM/VC	3479 WEST VICKERY	2305	3479 W VICKERY BLVD, FORT WORTH	32.730066	-97.368529	METALS, SVOCS, TPH, VOCS	3/29/2010	0B/L2	E
TARRANT	REM/VC	515 NORTH CARROLL AVENUE/4420	1193	515 N CARROLL AVE, DALLAS	32.9462845	-97.1340643	CHLORINATED SOLVENTS	5/30/2000	0B/L2	E
TARRANT	REM/VC	APAC-TEXAS FORT WORTH	2883	1401 SWIFT ST, FT WORTH		-97.32820619	METALS	1/14/2016	0B/L2	E
TARRANT	REM/VC	AVENUE J BUILDING PINNACLE BRANDS	486	924 E AVENUE J, GRAND PRAIRIE	32.76525506	-97.05103423	CHLORINATED SOLVENTS, VOCS	3/11/1997	0B/L2	E
TARRANT	REM/VC	BELL HELICOPTER TEXTRON	18	1700 N HWY 360, GRAND PRAIRIE	32.775833	-97.058888	CHLORINATED SOLVENTS	11/1/1996	0B/L2	E
TARRANT	REM/VC	CHEMGUARD	2431	204 S 6TH AVE, MANSFIELD	32.55624	-97.155756	METALS, TPH, PFAS	8/26/2011	0B/L2	E
TARRANT	REM/VC	CHEMICAL PACKAGING	1417	3800 E RANDOL MILL RD, ARLINGTON	32.75000502	-97.040825	CHLORINATED SOLVENTS, VOCS	11/30/2001	0B/L2	E
TARRANT	REM/VC	CHESAPEAKE LAND DEVELOPMENT COMPANY LLC	2487	1600 E NORTHSIDE DR, FORT WORTH	32.785179	-97.3218739	METALS, SVOCS	4/26/2012	0B/L2	E
TARRANT	REM/VC	CHEVRON 106161	2397	3017 W 7TH ST, FORT WORTH	32.750815	-97.360956	METALS, TPH, VOCS	4/20/2011	0B/L2	E
TARRANT	REM/VC	COST CUTTER CLEANERS	702	1220 AIRPORT FWY STE H, BEDFORD	32.83833	-97.14972	CHLORINATED SOLVENTS	2/13/1998	0B/L2	E
TARRANT	REM/VC	ESCO INDUSTRIAL BUILDING	2870	718-728 N GREAT SOUTHWEST PKWY, ARLINGTON	32.75307211	-97.04525783	CHLORINATED SOLVENTS	8/2/2016	0B/L2	E
TARRANT	REM/VC	EXPLORER PIPELINE ARLINGTON	2275	1000-1200 BLOCK OF WEST RD TO SIX FLAGS, ARLINGTON	32.75683	-97.12076	VOCS	8/5/2009	0B/L2	E
TARRANT	REM/VC	FINA OIL AND CHEMICAL - GRAPEVINE	771	2401 HIGHWAY 26 W, SOUTHLAKE	32.923888	-97.115	VOCS, CHLORINATED SOLVENTS	5/22/1998	0B/L2	E
TARRANT	REM/VC	FOCH STREET PROPERTY	2780	925 & 1057 FOCH ST, FORT WORTH	32.74958489	-97.35606426	CHLORINATED SOLVENTS	11/16/2015	0B/L2	E
TARRANT	REM/VC	FORMER FABRAL FABRICATION FACILITY	2842	404 E DALLAS RD, GRAPEVINE	32.93250248	-97.07353756	VOCS	11/1/2016	0B/L2	E
TARRANT	REM/VC	FORMER SWIFT PACKING	2750	601 609 613 NE 23RD ST, FORT WORTH	32.78747419	-97.34192375	METALS	6/16/2015	0B/L2	E
TARRANT	REM/VC	FORT WORTH RIFLE AND PISTOL CL	788	1950 SILVER CREEK ROAD RIFLE RANGE, FORT WORTH	32.7875	-97.4875	METALS	2/19/2008	0B/L2	E
TARRANT	REM/VC	FORT WORTH STOCKYARDS	2749	130 STOCKYARD BLVD AND 157 E EXCHANGE AVE, FORT WORTH	32.79095571	-97.34549654	METALS	5/14/2015	0B/L2	E
TARRANT	REM/VC	GRAND PRAIRIE PROPERTY	2767	1905 110TH ST, GRAND PRAIRIE	32.78108386	-97.05161504	CHLORINATED SOLVENTS, METALS	9/24/2015	0B/L2	E
TARRANT	REM/VC	HVAC SYSTEM MANUFACTURING	1613	1102 W N CARRIER PKWY STE 100, GRAND PRAIRIE	32.7844496	-97.0494124	VOCS	7/21/2003	0B/L2	E
TARRANT	REM/VC	* I 35 W AND W RISINGER RD GRAVEL PIT	2912	IH 35W AND W RISINGER RD, FORT WORTH	32.62412089	-97.33134544	VOCS, CHLORINATED SOLVENTS	3/22/2018	0B/L2	E
TARRANT	REM/VC	LA TEX SALVAGE	2155	505 N HOUSTON ST, FORT WORTH	32.76410417	-97.33915459	CHLORINATED SOLVENTS, METALS TPH, VOCS, PCBS	, 3/21/2008	0B/L2	E
TARRANT	REM/VC	MCKINLEY IRONWORKS PARCEL ,78,106,109,110 & 119 SITE 42	2474	901 N THROCKMORTON ST, FORT WORTH	32.76872302	-97.34327374	SVOCS, OTHER, TPH	2/3/2012	0B/L2	E
TARRANT	REM/VC	MIDTOWN	1920	2222 W ROSEDALE ST, FORT WORTH	32.7353402	-97.3511741	METALS	8/22/2006	0B/L2	E
TARRANT	REM/VC	MMM GROUP TRWD PARCELS 111 AND 165	2472	505 W 5TH ST, FORT WORTH	32.7661564	-97.34355719	VOCS	2/3/2012	0B/L2	E
TARRANT	REM/VC	OGDEN BULK FUEL FACILITY	1241	2001 W AIRFIELD DR, DALLAS	32.9078541	-97.06973503	TPH, CHLORINATED SOLVENTS	8/2/2000	0B/L2	E
TARRANT	REM/VC	PANTHER INDUSTRIES	2611	600 N BEACH ST, FORT WORTH	32.772396	-97.286357	CHLORINATED SOLVENTS	9/26/2013	0B/L2	E
TARRANT	REM/VC	PARK AVENUE CLEANERS	1880	1030 W ARKANSAS LN STE 214, ARLINGTON	32.705421	-97.1192636	VOCS, TPH, METALS, CHLORINATED SOLVENTS	12/17/2005	0B/L2	E
TARRANT	REM/VC	PEP BOYS 720	1827	4621 E. LANCASTER, FORT WORTH	32.741668	-97.254299	TPH, VOCS	6/23/2005	0B/L2	E
TARRANT	REM/VC	PROPOSED QUIKTRIP 878	2355	6640 NE LOOP 820, NORTH RICHLAND HILLS	32.839275	-97.239336	CHLORINATED SOLVENTS	10/29/2010	0B/L2	E
TARRANT	REM/VC	RICHLAND HILLS COMMUNITY CENTER	2917	6718 AND 6720 BAKER BLVD 3271 MATTHEWS DR 3250 3272 AND 3280 DIANA DR AND PORTION OF DIANA DR ROW, RICHLAND HILLS	32.80857023	-97.23745551	METALS, VOCS	12/5/2017	0B/L2	E Y
TARRANT	REM/VC	RIDGLEA PLAZA SHOPPING CENTER	1532	6353 CAMP BOWIE BLVD, FORT WORTH	32.726146	-97.420206	PCBS, VOCS, SVOCS, METALS, TPH	11/4/2002	5A/L2	E
TARRANT	REM/VC	RIVERSIDE WASTEWATER TREATMENT PLANT	1462	WASTEWATER TREATMENT PLANT GATEWAY PARK IH-30 NO ADDRESS,	32.759669	-97.278828	VOCS	5/1/2002	0B/L2	E
TARRANT	REM/VC	SEALANTS MFG/DISTRIBUTION	1376	FORT WORTH 10950 S PIPELINE RD, EULESS	32.814444	-97.1325	VOCS, CHLORINATED SOLVENTS, METALS	8/22/2001	0B/L2	E
TARRANT	REM/VC	SOLVAY AND ONCOR SITE	2882	2417 AND 2460 E LONG AVE, FORT WORTH	32.80651218	-97.32147775	METALS CHLORINATED SOLVENTS	9/7/2016	0B/L2	E Y

COUNTY	NEN DIVISION CAS		FILE NUMBER	LOCATION	LATITUDE	LONGITUDE	CONTAMINATION DESCRIPTION	DATE	ENF/ACT STATUS	DATA QUALITY §5.236
TARRANT	REM/VC *	STADIUM AND FAIRVIEW PROPERTIES	2927	110 114 118 122 STADIUM DR & 109 115 119 123 FAIRVIEW DR, ARLINGTON	32.73728191	-97.08470799	CHLORINATED SOLVENTS, TPH, TPH	2/28/2018	0B/L2	E
TARRANT	REM/VC	STARRFOAM MANUFACTURING	2680	1012 N COMMERCE ST, FORT WORTH	32.77313628	-97.34196311	VOCS, METALS	5/23/2016	0B/L2	E
TARRANT	REM/VC	STOCKYARDS TRACTS	2858	401 E EXCHANGE AVE, FORT WORTH	32.79191369	-97.34333202	METALS	10/31/2017	0B/L2	E
TARRANT	REM/VC	STYROCHEM US MINTON PLANT	1817	400 MINTON RD, SAGINAW	32.8706	-97.3694	TPH, VOCS, PCBS, METALS	10/20/2005	0B/L2	E
TARRANT	REM/VC	TECHNICOATS SITE	2444	301 NE 6TH ST, FORT WORTH		-97.33683532	CHLORINATED SOLVENTS	10/5/2011	0B/L2	E
TARRANT	REM/VC	TEXAS REFINERY HOUSTON STREET	2302	901 N HOUSTON ST, FORT WORTH		-97.34622429	TPH	1/26/2010	0B/L2	E
TARRANT	REM/VC	TPI PETRROLEUM	1394	3520 S MAIN ST, EULESS	32.8130466		VOCS, TPH	10/8/2001	0B/L2	E
TARRANT	REM/VC	TXU NORTH MAIN METALS RECYCLING SITE	2841	210 NW 4TH ST, FORT WORTH		-97.33828887	CHLORINATED SOLVENTS, TPH, VOCS	10/28/2016	0B/L2	E
TARRANT	REM/VC	UNION PACIFIC RAILROAD SPUR	2301	UNION PACIFIC RR SPUR BETWEEN NORTHSIDE DR AND FIFTH ST, N OF FORT WORTH CENTRAL BUSINESS DISTRICT AND E OF UNION PACIFIC MAINLINE, FORT WORTH	32.768744	-97.34371	METALS	1/8/2010	0B/L2	E
TARRANT	REM/VC	VAN WATERS ROGERS - GRAND PRAIRIE	419	1102 AVENUE R, GRAND PRAIRIE	32.7828327	-97.0483295	PETROLEUM (BTEX), CHLORINATE SOLVENTS	0 1/30/1997	0B/L2	E
TARRANT	REM/VC	WOODLANDS WEST SHOPPING CENTER	1352	2725 W PARK ROW DR, ARLINGTON	32.7219	-97.1497	CHLORINATED SOLVENTS	5/30/2001	0B/L2	E
TARRANT	REM/VCIO *	BEATY STREET APARTMENTS	1069	5532 BEATY ST, FORT WORTH	32.73966947	-97.23482984	ETHYL BENZENE, TCE, PCE, DCE, CIS-1,2-, TCA, 1,1,2-	3/27/2017	-/L2	E
TARRANT	REM/VCIO *	BRENNAN SERVICE CENTER	1100	2500 BRENNAN AVE, FORT WORTH	32.78656934	-97.3318364	TRIMETHYLBENZENE, 1,3,5-, BENZO-B-FLUORANTHENE, BENZ-A-ANTHRACENE, BIS (2- CHLOROETHYL) ETHER, ETHYL BENZENE, TPH, TX1005, C6- C12, FLUORENE, NAPHTHALENE CHRYSENE, MTBE, LEAD, DCE, 1,1-, ARSENIC, TOLUENE, BIS (2-ETHYL-HEXYL) PHTHALATE,	8/20/2018	-/L2	Ε
TARRANT TARRANT	REM/VCIO REM/VCIO	KROGER STORE SW 451 LAKE WORTH MURPHY EXPRESS	1059 1031	1060 N MAIN ST, EULESS 6781 LAKE WORTH BLVD, LAKE WORTH	32.850833 32.81481994		 LOTENDATE, 23-CD-PYRE DCE, CIS-1,2-, TCE, PCE, MTBE FLUORANTHENE, FLUORENE, ACENAPHTHENE, ANTHRACENE BENZ-A-ANTHRACENE, BENZO- A-PYRENE, CHRYSENE, BENZO- G,H,I-PERYLENE, PYRENE, DIBENZ-A,H-ANTHRACENE, DIBENZOFURAN, INDENO-1,2,3 CD-PYRENE, PHENANTHRENE, BENZO-B-FLUORANTHRENE 		-/L2 -/L2	E
TARRANT TARRANT	REM/VCIO * WPD/MSW	MEI INVESTMENTS SITE CITY OF ARLINGTON LANDFILL (PRE- SUBTITLE D AND SUBTITLE D)	1106 MSW00358B	7433 E LANCASTER AVE, FORT WORTH APPROX 2.5 MI N OF DFW TURNPIKE W FM 157 AND SW INTERSECTION WITH CRIP RAILROAD	32.72938815 32.8	-97.19641738 -97.10833	CHROMIUM (TOTAL) MW-3: VOCS (BENZENE; CHLOROBENZENE; CIS-1,2- DCE)	3/23/2018 12/31/2004	-/L2 2A/L2	E E,Q,V2
TARRANT	WPD/MSW	LAIDLAW FORT WORTH LANDFILL (PRE-SUBTITLE D ONLY)	MSW00464A	300 FEET S STATE HWY 12 1.4 MILE N OF ELLIOTT REEDER ROAD IN FORT WORTH HALTOM CITY	32.78667	-97.24333	MW-9, 103, 105, 106: VOCS (BENZENE; CHLOROBENZENE; 1,2-DICHLOROBENZENE; 1,4- DICHLOROBENZENE)	12/31/2005	2B/L2	E,Q,V2
TARRANT	WPD/MSW	MILL CREEK LANDFILL (PRE- SUBTITLE D AND SUBTITLE D)	MSW00208A	SOUTH OF FM 1886 & SILVER CREEK RD, 3.5 MI W SH 199	32.82	-97.53	MW-3C, 4C: METALS (ARSENIC); VOCS (CHLOROBENZENE; 1,4- DICHLOROBENZENE)	5/20/1999	2B/L2	E,Q,V2
TAYLOR	REM/CA	DYESS AIR FORCE BASE ABILENE	64003	710 3RD ST, DYESS AFB	32.4186	-99.8197	VOCS	2/11/1988	3A/L2	E; Q; V3
TAYLOR	REM/CA	HAWLEY TERMINAL	33770	US HIGHWAY 277, ABILENE		-99.78619437	VOCS, PETROLEUM (BTEX)	12/13/1989	2B/L2	E; Q; V2
TAYLOR	REM/CA	US BRASS ABILENE	33330	2117 IH 20, ABILENE	32.3019	-99.8905	OTHER	5/2/2003	2A/L2	E
TAYLOR	REM/PST	BERRYS DISCOUNT WAREHOUSE	116247	1901 N TREADAWAY, ABILENE	32.4720293	-99.7258751	UNKNOWN	7/21/2004	2/L2	E,Q
TAYLOR	REM/PST	FORMER AFFILIATED FOOD STORES	118702	4109 VINE ST, ABILENE	32.403437	-99.744542	UNKNOWN	9/20/2011	2/L2	E,Q
TAYLOR	REM/PST	FORMER BANK BUILDING	118567	542 OAK ST, ABILENE	32.443687	-99.733139	UNKNOWN	4/8/2011	2/L2	E,Q
TAYLOR	REM/PST	JOHNSON OIL BULK PLANT	119785	325 S 13TH ST, ABILENE		-99.72707521	GASOLINE, DIESEL	9/23/2015	2/L2	E,Q
TAYLOR	REM/PST	SKINNYS 18	111073	4801 S 14TH ST, ABILENE	32.42822	-99.78436	GASOLINE	5/24/1996	5B/L2	E,Q
TAYLOR	REM/PST	UNKNOWN	95599	3342 S 1ST ST, ABILENE	32.451051	-99.764663	GASOLINE	5/14/1990	5B/L2	E,Q
TAYLOR	REM/PST	WES T GO 1	120029	3901 S 1ST ST, ABILENE	32.4513627	-99.770651	GASOLINE	4/15/2016	2/L2	E,Q
TAYLOR	REM/VCIO	KC CLEANERS	543	259 SOUTH PIONEER DRIVE, ABILENE	32.2701	-99.4644	VOCS, CHLORINATED SOLVENTS	3/22/2006	-/L2	E
TERRY	REM/PST	BROWNFIELD POWER LIGHT PLANT	92823	121 N 7TH ST, BROWNFIELD	33.1741	-102.3351	DIESEL	3/27/1989	5B/L2	E,Q
TERRY	REM/PST	FOOD PLAZA 211	110182	101 N 1ST ST, BROWNFIELD		-102.27552016		12/18/1995	5B/L2	E,Q
TITUS	REM/CA	AEP - WELSH POWER PLANT	31086	1187 COUNTY ROAD 4865, PITTSBURG TCEO - 60	33.055279	-94.840182	PETROLEUM (BTEX)	3/31/1994	2B/L2	E;Q

THE PRIOD MARCENT CLASS FOR AT LETTICE Model PERSON ACTIVE 21/3/201 Model	COUNTY	NEW DIVISION CASE		FILE NUMBER		LATITUDE	LONGITUDE	CONTAMINATION DESCRIPTION		ENF/ACT STATUS	DATA QUALITY §5.236
TITUE BELRIPST 1.1.1.2.2 COLUME STREED AND, BETREED AND, BETR			MONTICELLO STEAM ELECTRIC		8MI SW OF MT PLEASANT ON FM 127,						
TUTUS DEMONST C. 2. AMORT SS 300, DDD DUBBON DUT TREASON 00, DDD DUBBON D	TITUC	DEM/DOT		111104		22.17/0	04.07010		1/11/1000	0/1.0	5.0
THUS ERROR Description Statistics Statis <											
THUS DELVCE DECONSIGNED DelL TO BERCH DELVCE DelL TO BERCH DELVCE DelL TO BERCH DELVCE DelL TO BERCH DELVCE DELVCE <thdelvce< th=""> <thdelvce< th=""> <thdelvce<< td=""><td></td><td>ITE III I OI</td><td></td><td></td><td></td><td></td><td></td><td></td><td></td><td></td><td></td></thdelvce<<></thdelvce<></thdelvce<>		ITE III I OI									
THUS RELAYC DORCHELTER RETINKE 2010 T/TO LLOCK W.157 MOUNT FLAGWATT 21 42233 TAU GERMA 40/2 SOLUME 2010 </td <td></td>											
TOM GREW REMICA EDSTWICES SMA INSELD JA025 MODE SCILLING LEVEL AND LEDW ATTERS AND AREED CLC TOM GREW REMICA FERMICAS SMA AREED JOINT SMA INFO TOM SMA I											
TAYA GEFEN REW/GA CP/INCOM CP/INCOM <thcp incom<="" th=""> <</thcp>								PETROLEUM (BTEX), CHLORINATED			
TOM SERIE REMICA PROVE CODER-LICUTOR LINE DECEMBER 300, CODER-LICUTOR ADD 11, 2012 ADD 2012 F CODER-LICUTOR CODER-LICUTOR ADD 11, 2012 F CODE CODE CODE CODE CODE CODE CODE CODE				21070	2240 DUULIAN CT. CAN ANGELO	01 47417	100 00000		0/11/1000	04/10	5.0
IDM GREH FRMCA SAM ANGEL I FRMINAL T27.1 AGGE N LIS HIGHWAY / JAM ANGELO T100-0000000000000000000000000000000000			GOODFELLOW AIR FORCE BASE SAN					METALS, CHLORINATED SOLVENTS			
TIME MEMBER REMARCE AMEGE IN ALLA TRUCK STOP 91398 NHW YR J. SMA MAGE IG 313,244294 TOM SAME MEMBER MUNUK YR J. SMA MAGE IG 313,244294 TOM SAME MEMBER MUNUK YR J. SMA MAGE IG 313,244294 TOM SAME MEMBER MUNUK YR J. SMA MAGE IG 313,244294 TOM SAME MEMBER MUNUK YR J. SMA MAGE IG 313,244294 TOM SAME MEMBER MUNUK YR J. SMA MAGE IG 313,244294 TOM SAME MEMBER MUNUK YR J. SMA MAGE IG 313,244294 TOM SAME MEMBER MUNUK YR J. SMA MAGE IG 314,242 TOM SAME MEMBER MUNUK YR J. SMA MAGE IG 314,242 TOM SAME MEMBER MUNUK YR J. SMA MAGE IG 314,242 TOM SAME MEMBER MUNUK YR J. SMA MAGE IG 314,242 TOM SAME MEMBER MUNUK YR J. SMA MAGE IG 314,242 TOM SAME MEMBER MUNUK YR J. SMA MAGE IG 314,242 TOM SAME MEMBER MUNUK YR J. SMA MAGE IG 314,242 TOM SAME MEMBER MUNUK YR J. SMA MAGE IG 314,242 TOM SAME MEMBER MUNUK YR J. SMA MAGE IG 314,242 TOM SAME MEMBER MUNUK YR J. SMA MAGE IG 314,242 TOM SAME MEMBER MUNUK YR J. SMA MAGE IG 314,2423 TOM SAME MEMBER MUNUK YR J. SMA MAGE IG 314,4243 TOM SAME MEMBER MU	TOM GREEN	REM/CA		T2475	4008 N US HIGHWAY 67, SAN ANGELO	31.5569008	-100.2828285		10/20/2011	2D/L2	E:Q
TOM GREEN REAM ST NOM GREEN REAM ST IN MAGENATION REAM ST IN MAGE											
TOM GREEN REM/ST REAL HORES 6: (1) (2) (2) (2) (2) (2) (2) (2) (2) (2) (2				119817						2/L2	E,Q
TOM GREEN REMOVED REMOVED REMOVED TOW/S COUNTRY 1/S AMAGES COUNTRY 1/S	TOM GREEN	REM/PST	HOBBS 66	100937		31.45757	-100.45125	GASOLINE	9/7/1989		E,Q
TOM GREEN BERNETS THESA MACOS CONVENTINCE STORE 1201 (D) LEGE HILLS BLVD, SM 31.44205 -100.74985 GASQUINE 98.2016 3.2.2 C COM GREEN BERNETS THESA MACOS CONVENTINCE STORE 319.00 ANDELL 31.44205 100.41970 DIEE, GASQUINE 00.111799 001.2 E COM GREEN BERNETS THESA MACOS CONVENTINCE STORE 31.4008 100.41971 TOTHER, GASQUINE 01171999 001.2 E COM GREEN REMVC0 SEC OF LOOP 306 AND VENTURE DR 107 SEC OF LOOP 306 AND VENTURE DR 31.41036 100.3225 METALS, GLACIMANTES ON MARTINE 001.2 E TOM GREEN REMVC0 SEC OF LOOP 306 AND VENTURE DR NA 31.41036 100.387 METALS, GLACIMANTES ON MARTINES 71.71990 31.2 F, 0.92 TOM GREEN REMVCA SEC OF LOOP 306 AND VENTURE DR NA 31.41036 SEC OF LOOP 306 AND VENTURE DR 71.4105 METALS, GLACIMANTES ON MARTINES 71.71070 31.2 F, 0.92 TOM GREEN REMVCA REMCA GENDER STAN MARTER TAMA STAR R	TOM GREEN	REM/PST	MURPHY USA 5694	118706	5525 SHERWOOD WAY, SAN ANGELO	31.4282	-100.51017	UNKNOWN	5/3/2011	2/L2	E,Q
MM GREEN REALVOC TOM GREEN REALVOC TOM GREEN REALVOC RE	TOM GREEN	REM/PST	TOWN COUNTRY 145	113443	1821 N BRYANT BLVD, SAN ANGELO		-100.45389	GASOLINE	9/9/1998		E,Q
TOM GREEN REMOVE UND GREEN REMOVE GREEN REMOVE GREEN REMOVE GREEN REMOVE REMO	TOM GREEN	REM/PST		120127	1801 COLLEGE HILLS BLVD, SAN	31.444265	-100.476985	GASOLINE	9/8/2016	2/L2	E,Q
TOM GREEN RELAYC RELAYC DARLING INTERNATIONAL, INC. 54 bit 100 200 68394 P 30, SAN ANCELO 200 31.4028 31.407 101.4347 OTH CRUENT 2005 OTH	TOM GREEN	REM/PST		109976		31.4238715	-100.4192197	DIESEL, OTHER, GASOLINE	11/29/1995	2/L2	E.Q
TOM GREEN ING GREEN REMUC REMUC END Thunc. 101 2068 13348 2068 1017 2068 1017 207 1017 207 1017 207 1017 <td></td> <td>REM/VC</td> <td></td> <td>545</td> <td></td> <td></td> <td>-100.43417</td> <td>OTHER</td> <td>6/11/1997</td> <td></td> <td></td>		REM/VC		545			-100.43417	OTHER	6/11/1997		
TOM GREEN REM/YC SEC OP 2668 926 PULLIAM ST, SAN ANGELO 31.4709953 100.4223 METALS, TEGS, TOM, STRANTED SOLVENTS, 1/1/1994 08/L2 E TOM GREEN REM/YCI0 SEC OF LOOP 306 AND VENTURE DR, TS, NA MAGELO ON SUBTICE 31.47549331 -100.3842457 DCL, 1, T-RCL, TCC, TCC, TCC, TCC, TCC, TCC, TCC, T								VOCS, CHLORINATED SOLVENTS			
TOM GREEN REM/CD SEC OF LOOP 306 AND VENTURE DR 107.6 SEC OF LOOP 306 AND VENTURE DR 31.757.49331 -100.3012/357 DE LOILORIMATE DO LUNTINE DILLORIMATE DO SUBTINE DILLORIMATE DILLORIMATE D											
SAN ANGELO SAN ANGELO LANDFILL (MRE-SUBTILE DAND SUBTILE D SAN ANGELO DAN SUB OF DE GE SAN ANGELO SUB OF DE GE SAN ANGELO DAN SUB OF DE GE SAN ANGELO SUB OF DE GE SA								METALS, PCBS, PCBS,	,		_
Image: Substrate Substr	TOM GREEN	REM/VCIO			SAN ANGELO				10/26/2017		
TRAVIS REMCA BERGSTROM AIR FORCE BASE 6602 SH 71, AUSTNI 30.2156149 -97.642030 PETROLEUM (BTEX), VOCS, METALS, PFAS 71/1990 30.2 E.0.33 TRAVIS REMCA CHASON BUSINESS PARK T2440 1804 CHICON ST, AUSTNI 30.2790066 -97.7213470 CHICORINATED SOLVENTS 71/1701 20/12 E TRAVIS REMCA CLASSIC MARBLE T399 1804 CHICON ST, AUSTNI 30.315078 -97.7431015 ETALS 124/2017 24/12 E TRAVIS REMCA FAST STOP T3144 5325 AIRPORT BLVD, AUSTNI 30.315078 -97.743073 CHICORINATED SOLVENTS 10/02/031 84/12 E 0 TRAVIS REMOCRP HORE STEAM LAUNDRY & CLEAMERS DC0318 2011 MARCORE WOODS, AUSTNI 30.2481563 -97.7458073 CHICORINATED SOLVENTS 10/02/031 84/12 E 0 84/12 E 0 84/12 E 0 84/12 E 0 30.3340507 -97.748073 CHICORINATED SOLVENTS 11/16/200 58/12 E 0	TOM GREEN	WPD/MSW	(PRE-SUBTITLE D AND SUBTITLE	MSW00079	US 62/277 (OLD BALLINGER HWY) AND AT&SF RR (APPROX 1.8 MI NE OF INT BELL ST AND OLD US 67/277)	31.50833	-100.3875	19, 21, 23, 59, 60R, 61: METALS (ARSENIC, BARIUM); VOCS (BENZENE; CHLOROFORM; 1,1-DCA; 1,2-	2/18/1994	2B/L2	Ε,Q,V2
TRAVIS REM/CA CLASSIC MARBLE T334 1601 IBATTON LN, AUSTIN 30.46971028 -97.67431165 METALS 12/4/201 2A/L2 E TRAVIS REM/CA IBM 3057 11400 BURNET RD, AUSTIN 30.1509 -97.712201 VOCS 11/21/998 3A/L2 E TRAVIS REM/CA RESEARCH BLVD 31368 1100 BURNET RD, AUSTIN 30.4005 -97.7225 VOCS 11/21/998 3A/L2 E TRAVIS REM/CA RESEARCH BLVD 31368 1100 BURNET RD, AUSTIN 30.400516 -97.74207 CHORINATED SOLVENTS 07/2001 58/L2 - TRAVIS REM/DCRP ARK BROWN BALCONNES WOODS DC0008 5114 BALCONE VOODS, AUSTIN 30.35460510 -97.745679 CHORINATED SOLVENTS 07/2005 58/L2 -			AUSTIN					PETROLEUM (BTEX), VOCS, METALS, PFAS			
TRAVIS REM/CA FAST STOP T3144 532 AIRPORT RLVD, AUSTIN 30.31508 -97.714204 OTHER 3/17/2014 20/2 E TRAVIS REM/CA RESTARCH BLVD 31368 11700 BURRET RD, AUSTIN 30.4005 -97.742507 CHLORINATED SOLVENTS 6/20/2013 0AL2 E TRAVIS REM/CA RESTARL HUNDRY & CLEANRERS DC0018 5114 ABLCONES WODDS, AUSTIN 30.423370 -97.7452075 CHLORINATED SOLVENTS 6/20/2013 0AL2 E TRAVIS REM/DCRP HIDS CLEANRERS DC0017 730 BURNET RD, AUSTIN 30.48405105 -97.7460370 GASOLINE 7/14/2016 2/12 E.0 TRAVIS REM/PST 7 ELEVEN STORE 3205 119941 114 GUADAULPE ST, AUSTIN 30.316/059 -97.742087 GASOLINE 7/14/2016 2/12 E.0 TRAVIS REM/PST 7 ELEVEN STORE 36653 120052 560 LAMARE BLVD, AUSTIN 30.24976176 GASOLINE 7/14/2016 2/12 E.0 TRAVIS REM/PST 7 ELEVEN STORE 36653 120052 560 LAMARE BLVD, AUSTIN 30.2476738 GASOLINE 7/17/2016 2/12 E.0<											
TRAVIS REM/CA IBM 3057 11/00 BURNET RD, AUSTIN 30.4005 -97.225 VCCS 11/2/1998 34/2 E TRAVIS REM/DCRP HOME STEARCH BLVD, AUSTIN 30.42370 0-412075 64L0RINATED SOLVENTS 0/26/2018 58L2 TRAVIS REM/DCRP HOME STEAM LAUNDRY & CLEANERS DC0318 231 MANOR RD, AUSTIN 30.4481583 -97.7155735 64L0RINATED SOLVENTS 1/2/0205 58L2 TRAVIS REM/DCRP REM/DCRP REXIS CLEANERS 3 DC0219 3016 FAR WEST BLVD, STE 102, AUSTIN 30.34864005 -97.73559792 64L0RINATED SOLVENTS 6/2/2006 58L2 - TRAVIS REM/PST 7 ELEVEN STORE 323295 119942 1314 GUADALIPE ST, AUSTIN 30.34874405 6ASOLINE 7/11/2/016 2/12 E.0 TRAVIS REM/PST 7 ELEVEN STORE 36663 120052 5530 N LAMAR BLVD, AUSTIN 30.23595007 6ASOLINE 7/11/32015 2/12 E.0 TRAVIS REM/PST 8 EVERPST 7 ELEVEN STORE 35601 120412 5230 HCMAW 7210K, AUSTIN 30.23595077 6ASOLINE 7/11/32015 2/12 E.0 TR											
TRAVIS REM/CA REM/CA RESEARCH BLVD 33368 1705 RESEARCH BLVD, AUSTIN 30.42370 -97.7452073 CHLORINATE D SOLVENTS 6/20/201 58/L2 TRAVIS REM/DCRP HOME STEAM LAUDRY & CLEANERS DC0019 301 6400 RD, AUSTIN 30.4881583 97.7165378 CHLORINATED SOLVENTS 1///2005 58/L2 TRAVIS REM/DCRP RICK'S CLEANERS DC0017 701 BURNET RD, AUSTIN 30.34805105 -97.74550792 CHLORINATED SOLVENTS 1///2005 58/L2 TRAVIS REM/DCRP RICK'S CLEANERS DC0017 701 BURNET RD, AUSTIN 30.3487405 -97.7450792 CHLORINATED SOLVENTS 1///2015 2/L2 E.0 TRAVIS REM/PST 7 ELEVEN STORE 36301 120052 530 I LAMAR BLVD, AUSTIN 30.3487405 -97.742081 GASOLINE 1//17/2015 2/L2 E.0 TRAVIS REM/PST 7 ELEVEN STORE 36501 120052 530 I LAMAR BLVD, AUSTIN 30.3487405 -97.343248 GASOLINE 1//17/2015 2/L2 E.0 TRAVIS REM/PST 7 ELEVEN STORE 36501 17905 12013 1706762 55024 IGHWAW 71E, DOL AUSTIN 30.2456381 </td <td></td>											
TRAVIS REM/DCRP * HOME STEAM LAUNDRY & CLEANERS DC0318 2301 MANOR RD, AUSTIN 30.24815833 -97.71785733 CHLORINATED SOLVENTS 17/2005 58/2 TRAVIS REM/DCRP REM/DS CLEANERS 3 DC0219 3616 FAR WEST BLVD, STE 102, AUSTIN 30.3480507 97.726080 GASOLINE DSOLVENTS 17/4005 58/2 E.O TRAVIS REM/PST 7 TELEVEN STORE 23295 119942 181 GUADALUPE ST, AUSTIN 30.3480579 97.742087 GASOLINE, DIESEL 11/13/2016 2/12 E.O TRAVIS REM/PST 7 TELEVEN STORE 36633 120052 552.01 (FIOMAY 12, UASTIN 30.3167069 97.742087 GASOLINE, DIESEL 11/13/2016 2/12 E.O TRAVIS REM/PST 7 FORADORYS GROCERY 120412 2524 HIGH/MAY 12, UASTIN 30.3167059											
TRAVIS REM/DCRP JACK BROWN BALCONES WOODS DC0008 5114 BALCONES WOODS, AUSTIN 30.40806105 97.74655998 CHLORINATED SOLVENTS 2/7/2005 54/2 TRAVIS REM/DCRP REM/DCRP REM/SES JSCLEAMERS 3 DC0077 3016 FAR WEST BLO, JUSTIN 30.40806105 -97.73603998 CHLORINATED SOLVENTS 6/7/2000 54/2 TRAVIS REM/PST 7 ELEVEN STORE 326953 11904 1184 GUADALUPE ST, AUSTIN 30.3487405 -97.74207 GASOLINE DE2175/2015 2/12 E<0											E;Q
TRAVIS REM/DCRP RELDS CLEAMERS 3 DC0219 3616 FAR / MEST EL/D, STE 102, AUSTIN 30.3484050 -97.7550792 CHLORINATED SOLVENTS 1/2/2000 55/2/2/200 TRAVIS REM/PST * 7 ELEVEN STORE 23295 11942 1814 GUADALUPE ST, AUSTIN 30.2812767 -97.742087 GASOLINE 12/2/2006 2/2 E.O TRAVIS REM/PST * 7 ELEVEN STORE 35801 19942 1814 GUADALUPE ST, AUSTIN 30.3814705 -97.742087 GASOLINE 17/18/2016 2/1.2 E.O TRAVIS REM/PST * 7 ELEVEN STORE 35801 199704 GLESL N, AUSTIN 30.33167059 -97.742087 GASOLINE, DIESEL 1/13/2015 2/1.2 E.O TRAVIS REM/PST * FORADOR'S GROCERY 12011 5326 HIGHWAY 71F, DEL VALLE 30.140973 -97.54324981 UMKNOWN 12/19/2017 2/1.2 E.O TRAVIS REM/PST * FORADER TEXACO ONE STOP 111964 9520 HIGHWAY 290 W, AUSTIN 30.24074 -97.833249 UMKNOWN 12/19/2018 2/1.2 E.O TRAVIS REM/PST * FORMER TEXACO ONE STOP 1117827											
TRAVIS REM/DCRP RICK'S CLEANERS DC0077 7301 BURNET RD, AUSTIN 30.34874405 -97.73503998 CHLORINATED SOLVENTS 6/27/2006 5B/L2 TRAVIS REM/PST 7 ELEVEN STORE 23295 19942 181 GUADALUPE ST, AUSTIN 30.321767 -97.74268176 GASOLINE 12/15/015 2/12 E,0 TRAVIS REM/PST 7 ELEVEN STORE 33801 119951 9704 GILES LN, AUSTIN 30.3216705 97.7268176 GASOLINE, DIESEL 11/13/2015 2/12 E,0 TRAVIS REM/PST 7-ELEVEN STORE 33801 119951 9704 GILES LN, AUSTIN 30.3216705 97.7628174 GASOLINE, DIESEL 11/13/2015 2/12 E,0 TRAVIS REM/PST FORADORYS GROCERY 120113 1130 AIRPORT PAUV, AUSTIN 30.3216767 GASOLINE, DIESEL 12/19/90 58/L2 E,0 TRAVIS REM/PST FORMER ANG SENERAL 11963 9520 HIGHWAY 71 e,0L VALLE 30.230744 -97.832249 UNKNOWN 7/21/2008 18/L2 E,0 TRAVIS REM/PST H COMARD SENERAL 119626, MANCHACA 30.140347 -97.83249 UNKNOWN 7/21/2008 18/L2											
TRAVIS REM/PST * 7 FLEVEN STORE 32925 119942 1814 GUADALUPE ST, AUSTIN 30.2812767 -97.42087 GASOLINE 12/15/2015 2/L2 E.O. TRAVIS REM/PST 7 FLEVEN STORE 3665 120052 5630 N LAMAR BLVD, AUSTIN 30.3259507 -97.742087 GASOLINE 1718/2016 2/L2 E.O. TRAVIS REM/PST 7 FLEVEN STORE 3665 120052 530 N LAMAR BLVD, AUSTIN 30.3259507 -97.742087 GASOLINE 1718/2016 2/L2 E.O. TRAVIS REM/PST * FORADORYS GROCERY 120113 1130 AIRPORT BLVD, AUSTIN 30.230744 -97.934528 GASOLINE 171/13/2016 2/L2 E.O. TRAVIS REM/PST * FORMER TEXACO ONE STOP 117827 1105 FM 1626, MANCHACA 30.140347 -97.934528 GASOLINE 12/1/2008 1B/L2 E.O. TRAVIS REM/PST * FORMER TEXACO ONE STOP 117827 2015 EC SAR CHAVEZ ST, AUSTIN 30.2476431 -97.83249 UNKNOWN 12/12/081 2/L2 E.O. TRAVIS REM/PST * HUY 71 FOOD & FUEL											
TRAVIS REM/PST 7 ELEVEN STORE 36653 12005 5630 N LAMAR BLVD, AUSTIN 30.32595097 97.72680176 GASOLINE 7/18/2016 2/L2 E.O TRAVIS REM/PST 7-ELEVEN STORE 35801 119951 9704 GLES LN, AUSTIN 30.32150509 97.6283734 GASOLINE 11/13/2015 2/L2 E.O TRAVIS REM/PST * FORADCRYS GROCERY 120113 1130 AIRPORT BLVD, AUSTIN 30.32150709 97.54524981 UNKNOWN 12/19/190 2/L2 E.O TRAVIS REM/PST * FORMER ANGERMANS GENERAL 111963 9520 HIGHWAY 71 E, DEL VALLE 30.18409739 97.54524981 UNKNOWN 7/21/2008 18/L2 E.O TRAVIS REM/PST FORMER TAXCO ONE STOP 117827 1105 FM 1626, MANCHACA 30.140347 -97.83249 UNKNOWN 7/21/2008 18/L2 E.O TRAVIS REM/PST * HRVHAT 1005 FM 1626, MANCHACA 30.2101803 -97.543064 UNKNOWN 7/21/2017 2/L2 E.O TRAVIS REM/PST * HWY T1 FOOD & FUEL 120452 2101 S 1ST ST, AUSTIN 30.2456315 -97.7543066 UNKNOWN 7/15/2018											
TRAVIS REM/PST F-ELEVEN STORE 35801 11991 9704 GLES LN, AUSTIN 30.33167059 -97.438734 GASOLINE, DIESEL 11/13/2015 2/L2 E,O TRAVIS REM/PST BEST STOP FOOD MART 120113 1130 AIRPORT BLVD, AUSTIN 30.237645388 -97.69652708 GASOLINE, DIESEL 91/2016 2/L2 E,O TRAVIS REM/PST + FORADORYS GROCERY 120412 5326 HIGHWAY 71E, DEL VALLE 30.1840973 -97.433249 GASOLINE 12/91996 58/L2 E,O TRAVIS REM/PST + FORADORYS GROCERY 11963 9520 HIGHWAY 290 W, AUSTIN 30.230744 -97.333249 UNKNOWN 7/21/2008 BB/L2 E,O TRAVIS REM/PST + RICHARDS OIL CO CAPITOL CITY 97874 2105 E CESAR CHAVEZ ST, AUSTIN 30.2476535 -97.7116768 GASOLINE 21/2017 2/L2 E,O TRAVIS REM/PST * HWYT 1F OOD & FUEL 120358 2777 HWY 71 E, DEL VALLE 30.210803 -97.5743066 UNKNOWN 2/15/2018 2/L2 E,O TRAVIS REM/PST * DECAN FOOD MART 12039 2328 LAMAR BLVD, AUSTIN 30.24455375 -97.77365											
TRAVIS TRAVIS REM/PST REM/PST * BEST STOP FOOD MART 12013 1130 AIRPORT BLVD, AUSTIN 30.26763388 -97.96452708 GASOLINE 9/1/2016 2/1.2 E.O TRAVIS REM/PST * FORADORYS GROCERY 120112 5326 HIGHWAY 71 E, DEL VALLE 30.18409739 -97.95452498 GASOLINE 12/9/1996 58/1.2 E.O TRAVIS REM/PST * FORMER ANGERMANS GENERAL 111963 9520 HIGHWAY 290 W, AUSTIN 30.230744 -97.933249 UNKNOWN 7/21/208 18/1.2 E.O TRAVIS REM/PST * HORARDS OIL CO CAPITOL CITY 99374 2915 E CESAR CHAVEZ ST, AUSTIN 30.2476814 -97.833249 UNKNOWN 7/21/207 2/1.2 E.O TRAVIS REM/PST * HWY 71 FOOD & FUEL 120358 2777 HWY 71 E, DEL VALLE 30.2476814 -97.7574306 UNKNOWN 2/15/2018 2/12 E.O TRAVIS REM/PST * PECAN FOOD MART 120452 2101 S 1ST ST, AUSTIN 30.2476814 -97.75743064 UNKNOWN 2/15/2018 2/1.2 E.O TRAVIS REM/PST TECCAN FOOD MART											
TRAVIS REM/PST * FORADORYS GROCERY 12012 5326 HIGHWAY 71 E, DEL VALLE 30.18409739 -97.54524981 UNKNOWN 12/19/2017 2/L2 E,O TRAVIS REM/PST FORMER ANGERMANS GENERAL 111963 -9520 HIGHWAY 290 W, AUSTIN 30.230744 -97.934528 GASOLINE 12/9/1996 5B/L2 E,O TRAVIS REM/PST FORMER TEXACO ONE STOP 1117827 1105 FM 1626, MANCHACA 30.140347 -97.833249 UNKNOWN 7/21/2008 1B/L2 E,O TRAVIS REM/PST H RICHARDS OIL CO CAPITOL CITY 99374 2915 E CESAR CHAVEZ ST, AUSTIN 30.2257835 -97.716768 GASOLINE 110/26/1990 5B/L2 E,O TRAVIS REM/PST H WY 71 FOOD & FUEL 120358 2777 HWY 71 E, DEL VALLE 30.24455375 -97.75743066 UNKNOWN 2/15/2018 2/L2 E,O TRAVIS REM/PST OUICKIE PICKIE SOUTH LAMAR 120389 2238 S LAMAR BLVD, AUSTIN 30.2475637 97.75743066 UNKNOWN 2/15/2018 2/L2 E,O TRAVIS REM/PST TOP LIQUOR 120223 10814 US HIGHWAY 290 E, MANOR 30.3456954 </td <td></td>											
TRAVIS REM/PST FORMER ANGERMANS GENERAL 111963 9520 HIGHWAY 290 W, AUSTIN 30.230744 -97.83228 GASOLINE 121/9/1966 5B/L2 E.O TRAVIS REM/PST FORMER TEXACO ONE STOP 117827 1105 FM 1626, MANCHACA 30.140347 -97.83228 GASOLINE 12/9/1966 5B/L2 E.O TRAVIS REM/PST H RICHARDS OIL CO CAPITOL CITY 99374 2915 E CESAR CHAVEZ ST, AUSTIN 30.2252835 -97.7116768 GASOLINE 2/1/2017 2/L2 E.O TRAVIS REM/PST + HUY 71 FOOD & FUEL 120358 2777 HWY 71 E, DEL VALLE 30.2101803 -97.6522043 DIESEL, GASOLINE 2/1/2017 2/L2 E.O TRAVIS REM/PST * HWY 71 FOOD & FUEL 120452 2101 S 1ST ST, AUSTIN 30.24455375 -97.75743066 UNKNOWN 2/15/2018 2/L2 E.O TRAVIS REM/PST * DUIC IF ICKIE SOUTH LAMAR 120352 238 S LAMAR BLVD, AUSTIN 30.24455375 -97.75743064 UNKNOWN 2/15/2018 2/L2 E.O TRAVIS REM/PST TOP LIQUOR 120223 10814 US HIGHWAY 290 K, AUSTIN 30.337569 -97											
TRAVIS REM/PST FORMER TEXACO ONE STOP FORMER TEXACO ONE STOP ULLARAPDS OIL CO CAPITOL CITY OIL 117827 1105 FM 1626, MANCHACA 2915 E CESAR CHAVEZ ST, AUSTIN 30.140347 -97.833249 UNKNOWN 7/21/2008 1B/L2 E, Q TRAVIS REM/PST + HWY 71 FOOD & FUEL 120358 2777 HWY 71 E, DEL VALLE 30.2101803 -97.6522043 DIESEL, GASOLINE 10/26/1990 52/L2 E, Q TRAVIS REM/PST * PECAN FOOD MART 120452 2101 S 1ST ST, AUSTIN 30.24455375 -97.75743064 UNKNOWN 2/15 2/12 E, Q TRAVIS REM/PST * OLICKIE PICKIE SOUTH LAMAR 120389 2238 S LAMAR BLVD, AUSTIN 30.2478041 -97.773702 WASTE OIL 10/26/2017 2/L2 E, Q TRAVIS REM/PST TOP LIQUOR 120232 10814 U S HIGHWAY 290 E, MANOR 30.347609 -97.756547 GASOLINE 3/1/2006 2/L2 E, Q TRAVIS REM/VC 11950 JOLLYVILLE ROAD (COLUMBI 2539 5501 W PARMER LN, AUSTIN 30.4251383 -97.757657 PH. CHLORINATED SOLVENTS 3/22/1999 0B/L2 E TRAVIS REM/VC S501 WEST PARMER LANE 2		KEIW/1 ST									
TRAVIS REM/PST H RICHARDS OIL CO CAPITOL CITY 99374 2915 E CESAR CHAVEZ ST, AUSTIN 30.2525835 -97.7116768 GASOLINE 10/26/1990 5B/L2 E,O TRAVIS REM/PST * H RICHARDS OIL CO CAPITOL CITY 99374 2915 E CESAR CHAVEZ ST, AUSTIN 30.2525835 -97.7116768 GASOLINE 10/26/1990 5B/L2 E,O TRAVIS REM/PST * PECAN FOOD MART 120452 2101 S 1ST ST, AUSTIN 30.24455375 -97.75743066 UNKNOWN 2/12017 2/L2 E,O TRAVIS REM/PST * OUICKIE PICKIE SOUTH LAMAR 120389 2238 S LAMAR BLVD, AUSTIN 30.2478041 -97.756664 GASOLINE 3/312066 2/L2 E,O TRAVIS REM/PST TOP LIQUOR 120223 10814 US HIGHWAY 290 E, MANOR 30.34860954 -97.756676 DIESEL, GASOLINE 3/312/2017 2/L2 E,O TRAVIS REM/VC 11950 JOLLYVILLE ROAD (COLUMBI 945 11950 JOLLYVILLE RD, AUSTIN 30.4251383 -97.756676 THC, CHARDIS, METALS, NIST, NISTOR 11/27/2012 0B/L2 E TRAVIS REM/VC 5501 WEST PARMER LANE <			STORE								
TRAVIS REM/PST * HWY 71 FOOD & FUEL 120358 2777 HWY 71 E, DEL VALLE 30.2101803 -97.6522043 DIESEL, GASOLINE 2/1/2017 2/L2 E,Q TRAVIS REM/PST * PECAN FOOD MART 120452 2101 S 1ST ST, AUSTIN 30.24455375 -97.75743066 UNKNOWN 2/15/2018 2/L2 E,Q TRAVIS REM/PST * OUICKIE PICKIE SOUTH LAMAR 120389 2238 S LAMAR BLVD, AUSTIN 30.2445375 -97.75743066 UNKNOWN 2/12/2017 2/L2 E,Q TRAVIS REM/PST * OUICKIE PICKIE SOUTH LAMAR 120389 2238 S LAMAR BLVD, AUSTIN 30.2478041 -97.756654 GASOLINE 10/26/2017 2/L2 E,Q TRAVIS REM/PST TOP LIQUOR 120223 10814 US HIGHWAY 290 E, MANOR 30.34860954 -97.556657 DIESEL, GASOLINE 3/2/2006 2/L2 E,Q TRAVIS REM/VC 11950 JOLLYVILLE ROAD (COLUMBI 945 1950 VOLLYVILLE RD, AUSTIN 30.434008 -97.7576567 DIESEL, GASOLINE 3/2/2/199 0B/L2 E TRAVIS REM/VC AUSTIN COMMUNITY COLLEE 2285 <t< td=""><td></td><td></td><td>H RICHARDS OIL CO CAPITOL CITY</td><td></td><td></td><td></td><td></td><td></td><td></td><td></td><td></td></t<>			H RICHARDS OIL CO CAPITOL CITY								
TRAVIS REM/PST * PECAN FOOD MART 120452 2101 S 1ST ST, AUSTIN 30.24455375 -97.75743060 UNKNOWN 2/15/2018 2/L2 E,Q TRAVIS REM/PST * QUICKIE PICKIE SOUTH LAMAR 120389 2238 S LAMAR BLVD, AUSTIN 30.24455375 -97.757400 UNKNOWN 2/15/2018 2/L2 E,Q TRAVIS REM/PST TETCO STORE 77 116886 3324 NORTHLAND DR, AUSTIN 30.337569 -97.7566564 GASOLINE 3/31/2006 2/L2 E,Q TRAVIS REM/PST TOP LIQUOR 1102623 10814 US HIGHWAY 290 E, MANOR 30.337569 -97.756657 GASOLINE 3/9/2017 2/L2 E,Q TRAVIS REM/VC 11950 JOLLYVILLE ROAD (COLUMBI 945 11950 JOLLYVILLE RO, AUSTIN 30.4251383 -97.757657 TPH, CHLORINATED SOLVENTS 3/22/1999 0B/L2 E TRAVIS REM/VC AUSTIN COMMUNITY COLLEE 2285 7748 HIGHWAY 290 W, AUSTIN 30.231944 -97.879722 METALS, VOCS, TPH 11/20/2009 0B/L2 E TRAVIS REM/VC * AUSTIN COMMUNITY COLLEE 2285 7748 HIGHWAY 290 W, AUST	754140	0511/007		100050		00.0455555	07 / 5655 - 5		0 14 105	0	5.0
TRAVIS REM/PST * QUICKIE PICKIE SOUTH LAMAR 120389 2238 S LAMAR BLVD, AUSTIN 30.2478041 -97.773702 WASTE OIL 10/26/2017 2/L2 E,Q TRAVIS REM/PST TECC STORE 77 116886 3324 NORTHLAND DR, AUSTIN 30.337569 -97.756654 GASOLINE 3/31/2006 2/L2 E,Q TRAVIS REM/PST TOP LIQUOR 11950 JOLLYVILLE ROAD (COLUMBI 945 11950 JOLLYVILLE RO, AUSTIN 30.3486095 -97.7576507 TPH, CHLORINATED SOLVENTS 3/2/21799 08/L2 E TRAVIS REM/VC 5501 WEST PARMER LANE 2285 7748 HIGHWAY 290 W, AUSTIN 30.231944 -97.879722 METALS, VOCS, TPH 11/20/2009 08/L2 E TRAVIS REM/VC AUSTIN COMMUNITY COLLEE 2285 7748 HIGHWAY 290 W, AUSTIN 30.231944 -97.879722 METALS, VOCS, TPH 11/20/2009 08/L2 E TRAVIS REM/VC * AUSTIN COMMUNITY COLLEE 2285 7748 HIGHWAY 290 W, AUSTIN 30.231944 -97.879722 METALS, VOCS, TPH 11/20/2009 08/L2 E TRAVIS REM/VC * AUSTIN COMMUNITY COLLEEE<											
TRAVIS REM/PST TETCO STORE 77 116886 3324 NORTHLAND DR, AUSTIN 30.337569 -97.756654 GASOLINE 3/31/2006 2/L2 E,Q TRAVIS REM/PST TOP LIQUOR 120223 10814 US HIGHWAY 290 E, MANOR 30.43860954 -97.756657 GASOLINE 3/9/2017 2/L2 E,Q TRAVIS REM/VC 11950 JOLLYVILLE ROAD (COLUMBI 945 11950 JOLLYVILLE RD, AUSTIN 30.4251383 -97.7576567 TPH, CHLORINATED SOLVENTS 3/2/2019 0BL/2 E TRAVIS REM/VC AUSTIN COMMUNITY COLLEE 2539 5501 W PARMER LN, AUSTIN 30.231944 -97.879722 METALS, VOCS, PCBS, METALS, CHLORINATED SOLVENTS, TPH, VOCS CHLORINATED SOLVENTS, TPH, VOCS 0B/L2 E TRAVIS REM/VC AUSTIN COMMUNITY COLLEE 2285 7748 HIGHWAY 290 W, AUSTIN 30.231944 -97.879722 METALS, VOCS, TPH 11/20/2009 0B/L2 E TRAVIS REM/VC * AUSTIN COMMUNITY COLLEE 2285 7748 HIGHWAY 290 W, AUSTIN 30.231944 -97.879722 METALS, VOCS, TPH 11/20/2009 0B/L2 E TRAVIS REM/VC * AUSTIN COMMUNITY COL											
TRAVISREM/PSTTOP LIQUOR12022310814 US HIGHWAY 290 E, MANOR30.34860954-97.56098682DIESEL, GASOLINE3/9/20172/L2E,QTRAVISREM/VC11950 JOLLYVILLE ROAD (COLUMB)94511950 JOLLYVILLE RD, AUSTIN30.4251383-97.757657TPH, CHLORINATED SOLVENTS3/22/19990B/L2ETRAVISREM/VC5501 WEST PARMER LANE25395501 W PARMER LN, AUSTIN30.434008-97.734635SVOCS, PCBS, METALS, CHLORINATED SOLVENTS, TPH, VOCS11/27/20120B/L2ETRAVISREM/VCAUSTIN COMMUNITY COLLEE PINNACLE CAMPUS ANNEX22857748 HIGHWAY 290 W, AUSTIN30.231944-97.879722METALS, VOCS, TPH11/20/20090B/L2ETRAVISREM/VC*AUSTIN COMMUNITY COLLEE PINNACLE CAMPUS ANNEX22857748 HIGHWAY 290 W, AUSTIN30.231944-97.879722WETALS, VOCS, TPH11/20/20090B/L2ETRAVISREM/VC*AUSTIN COMMUNITY COLLEE PINNACLE CAMPUS ANNEX1713101 WEBBERVILLE RD, AUSTIN30.26626313-97.70251882VOCS, METALS12/1/20040B/L2E											
TRAVISREM/VC11950 JOLLYVILLE ROAD (COLUMBI PARMER LANE945 253911950 JOLLYVILLE RD, AUSTIN30.4251383 3501 W PARMER LN, AUSTIN-97.7576567 30.434008TPH, CHLORINATED SOLVENTS SVOCS, PCBS, METALS, OHLORINATED SOLVENTS, TPH, 11/27/20120B/L2 BB/L2ETRAVISREM/VCAUSTIN COMMUNITY COLLEE PINNACLE CAMPUS ANNEX22857748 HIGHWAY 290 W, AUSTIN30.231944-97.879722METALS, VOCS, TPH11/20/20090B/L2ETRAVISREM/VC* AUSTIN COMMUNITY COLLEE PINNACLE CAMPUS ANNEX1713101 WEBBERVILLE RD, AUSTIN30.26626313-97.70251882VOCS, METALS12/1/20040B/L2E											
TRAVISREM/VC5501 WEST PARMER LANE25395501 W PARMER LN, AUSTIN30.434008-97.734635SVOCS, PCBS, METALS, CHLORINATED SOLVENTS, TPH, VOCS11/27/20120B/L2ETRAVISREM/VCAUSTIN COMMUNITY COLLEE PINNACLE CAMPUS ANNEX22857748 HIGHWAY 290 W, AUSTIN30.231944-97.879722METALS, VOCS, TPH11/20/20090B/L2ETRAVISREM/VC*AUSTIN COMMUNITY COLLEGE17713101 WEBBERVILLE RD, AUSTIN30.2662631-97.70251882VOCS, METALS12/1/20040B/L2E											
TRAVIS REM/VC AUSTIN COMMUNITY COLLEE 2285 7748 HIGHWAY 290 W, AUSTIN 30.231944 -97.879722 METALS, VOCS, TPH 11/20/2009 OB/L2 E TRAVIS REM/VC * AUSTIN COMMUNITY COLLEGE 171 3101 WEBBERVILLE RD, AUSTIN 30.26626313 -97.70251882 VOCS, METALS 12/1/2004 OB/L2 E								SVOCS, PCBS, METALS,			
TRAVIS REM/VC * AUSTIN COMMUNITY COLLEGE 1771 3101 WEBBERVILLE RD, AUSTIN 30.26626313 -97.70251882 VOCS, METALS 12/1/2004 OB/L2 E	TRAVIS	REM/VC		2285	7748 HIGHWAY 290 W, AUSTIN	30.231944	-97.879722		11/20/2009	0B/L2	E
	TRAVIS	RFM/VC *		1771	3101 WEBBERVILLE RD AUSTIN	30.26626313	-97.70251882	VOCS. METALS	12/1/2004	0B/L2	F
		NEW/ VO	AGOTHA COMMINICIALLY COLLEGE	. / / 1		50.20020515	71.10231002	VOOD, WEITED	12/1/2004	00/12	L

				TEXAS COMMISSION ON ENVIRONMENTA	AL QUALITY						
COUNTY	NEW DIVISION CASE		FILE NUMBER	LOCATION	LATITUDE	LONGITUDE	CONTAMINATION DESCRIPTION	DATE	ENF/ACT STATUS	DATA QUALITY §	§5.236
TRAVIS	REM/VC	AUSTRON FACILITY	566	1915 KRAMER LN, AUSTIN	30.39028	-97.70972	CHLORINATED SOLVENTS	8/28/1997	0B/L2	E	
TRAVIS TRAVIS	REM/VC REM/VC	DOWNTOWN RAILYARD PROPERTY FORMER AIRPORT EXXON	2601 2672	800 E 4TH ST, AUSTIN 2511 HWY 71 E, DEL VALLE	30.26417621 30.213199	-97.73439763 -97.657925	TPH TPH, VOCS	9/11/2013 5/12/2014	0B/L2 0B/L2	E E	
TRAVIS	REM/VC REM/VC	FORMER AIRPORT EXXON FREESCALE SEMICONDUCTOR ED BLUESTEIN SITE	2529	3501 ED BLUESTEIN BLVD, AUSTIN		-97.664795	SVOCS, METALS, CHLORINATED SOLVENTS, VOCS, TPH	10/1/2012	0B/L2 0B/L2	E	
TRAVIS	REM/VC	HOLLY STREET POWER PLANT	1471	2401 HOLLY ST, AUSTIN	30.25	-97.719166	METALS, CHLORINATED SOLVENTS VOCS	6, 6/11/2002	0B/L2	E	
TRAVIS	REM/VC	JACK BROWN CLEANERS	1658	615 W MARTIN LUTHER KING JR BLVD, AUSTIN	30.282222	-97.744722	CHLORINATED SOLVENTS	11/10/2003	0B/L2	E	
TRAVIS	REM/VC	MABEL DAVIS PARK	1156	3400 PARKER LN, AUSTIN	30.2205757	-97.7429794	VOCS	3/8/2000	0B/L2	E	
TRAVIS	REM/VCIO	BLOCK 19	868	200 CONGRESS AVE, AUSTIN	30.26488376	-97.74476702	CARBAZOLE, CUMENE (ISOPROPYLBENZENE), CYMENE (ISOPROPYLTOLUENE), ANTHRACENE, BENZO-A- PYRENE, ACENAPHTHENE, BENZO-B-FLUORANTHENE, BENZO-G,H,I-PERYLENE, BIS (2-ETHYL-HEXYL) PHTHALATE, INDENO-1,2,3-CD-PYRENE, BENZENE, CHLOROFORM, ETHY BENZENE, CHLOROFORM, ETHY		-/L2	Ε	
TRAVIS	WPD/MSW	CITY OF AUSTIN LANDFILL (PRE- SUBTITLE D AND SUBTITLE D)	MSW00360A	3.5 MILES SE OF CITY LIMITS 1 MILE E FM 812 AND US 183 JUNCTION 3300 FEET SE OF BERGSTROM AIR FORCE BASE	30.1625	-97.67083	MW-8R: VOCS (CIS-1,2-DCE); MW 10, 11: NITRATE; MW-18: VOC (1,4-DICHLOROBENZENE; CIS- 1,2-DCE; TRANS-1,2-DCE)	S	2B/L2	E,Q,V2	
TRAVIS	WPD/MSW	SUNSET FARMS LANDFILL (PRE- SUBTITLE D AND SUBTITLE D)	MSW01447A	INTERSECTION OF GILES AND BLUE GOOSE RDS	30.34	-97.62	MW-36, 37: VOCS (1,1-DCA; CIS- 1,2-DCE	1/26/2006	2B/L2	E,Q,V2	
TRAVIS	WQD/WQAS	COLORADO RIVER HORNSBY BEND	WQ0003823000	0.9 MI NORTHWEST OF THE INTERSECTION OF FM 973 AND HWY 71 ON HORNSBY BEND EAST OF THE COLORADO RIVER	30.21889	-97.65417	NITRATE, AMMONIA	10/25/2005	3A/L2	E,Q	
TYLER	REM/PST	FORMER WOODVILLE SERVICE CENTER	118226	110 S MAGNOLIA ST, WOODVILLE	30.775165	-94.41507	UNKNOWN	11/17/2009	2/L2	E,Q	
TYLER	REM/PST *	RPM KWICK STOP 3	117180	539 N PINE ST, WOODVILLE	30.781802	-94.42053	UNKNOWN	2/3/2007	2/L2	E,Q	
TYLER	REM/PST	RPM KWICK STOP 3	118370	539 N PINE ST, WOODVILLE		-94.42073716	UNKNOWN	6/28/2010	2/L2	E,Q	
UPSHUR UPSHUR	REM/CA REM/CA	BIG SANDY TERMINAL ROBROY INDUSTRIES-TEXAS	31861 30448	HWY 155 AT SABINE RIVER, BIG SANDY 1100 US HIGHWAY 271 S, GILMER	32.567777	-95.136388 -94.94375016	PETROLEUM (BTEX) METALS, OTHER, VOCS	11/8/1988 5/30/1985	3C/L2 3C/L2	E E	
UPSHUR	REM/PST	AMERICAN STAR TRAVEL PLAZA	93321	HWY 271, GILMER	32.85743	-94.94375018	DIESEL	7/14/1989	2/L2	E,Q	
UPSHUR	REM/PST *	EXXON SMART MART 3	120376	100 S MAIN ST. ORE CITY		-94.72146902	GASOLINE	7/7/2017	2/L2 2/L2	E,Q	Y
UPSHUR	REM/PST *	HONEY STOP 27	115080	102 LOCH ST, GILMER	32.72856	-94.96258	GASOLINE	11/14/2000	5B/L2	E,Q	
UPTON	REM/PST	MIDKIFF GAS PLANT	105409	FM 2401, MIDKIFF	31.3731	-101.9271	WASTE OIL	11/9/1992	2D/L2	E,Q	
UVALDE	REM/CA	UNIFIRST HOLDINGS UVALDE	39914	HWY 90 W & TAYLOR SLOUGH, UVALDE	29.3569	-99.7612	CHLORINATED SOLVENTS	2/6/1986	3B/L2	E;Q	
UVALDE	REM/PST	MAX E MART 7	120193	742 W MAIN ST, UVALDE		-99.79953837	GASOLINE	3/1/2017	2/L2	E,Q	
UVALDE	REM/PST *	PARTNERS 3	120482	256 W MAIN ST, UVALDE		-99.79008452	UNKNOWN	2/12/2018	2/L2	E,Q	
VAL VERDE	REM/CA	LAUGHLIN AIR FORCE BASE DEL RIO	69007	251 4TH ST, DEL RIO	29.3607626	-100.7947123	VOCS, PETROLEUM (BTEX), CHLORINATED SOLVENTS, OTHER, PFAS, METALS	9/1/1994	3A/L2	E	
VAL VERDE	REM/PST	LAUGHLIN AFB SOUTHWINDS MARINA	116586	SPUR 349, LAUGHLIN AFB	29.36443	-100.7912	UNKNOWN	6/8/2005	2/L2	E,Q	
VAL VERDE	REM/PST *	STRIPES 2493	120453	1300 E GIBBS ST, DEL RIO		-100.88833771		11/20/2017	2/L2	E,Q	Y
VAL VERDE	REM/PST	TEJANO MART 601	118692	1303 E GIBBS ST, DEL RIO		-100.88882748		7/29/2011	2/L2	E,Q	
VAN ZANDT	REM/PST	CANTON MUFFLER SHOP	95687 115404	201 W DALLAS ST, CANTON	32.556594	-95.864412	GASOLINE	5/9/1990	2/L2	E,Q E,Q	
VAN ZANDT VAN ZANDT	REM/PST REM/PST	EZ MART 139 G W OIL CO	115494 97410	920 W GARLAND ST, GRAND SALINE 401 W DALLAS ST, CANTON	32.67398 32.556929	-95.72124 -95.86591	GASOLINE DIESEL	4/16/2002 11/6/1990	2/L2 5B/L2	E,Q E,Q	
VAN ZANDT	REM/PST	HUTCHINSON G B SELF SERVE	113535	207 NE COMMERCE ST, WILLS POINT	32.70821	-96.00681	GASOLINE, DIESEL	7/28/1998	5B/L2	E,Q	
VAN ZANDT	REM/PST *	JS FOOD MART	120335	207 W PINE ST, EDGEWOOD		-95.88898152	UNKNOWN	8/25/2017	1B/L2	E,Q	
VICTORIA	REM/CA	BJ SERVICES VICTORIA DISTRICT	31245	411A HARTMAN RD, VICTORIA	28.842755	-96.904608	TPH, PETROLEUM (BTEX)	9/13/2007	2A/L2	E	
VICTORIA	REM/CA *	CENTRAL POWER AND LIGHT VICTORIA	31188	VICTORIA	28.78788521		SVOCS, TPH	10/27/2006	0A/L2	E	
VICTORIA	REM/CA	CITGO PETROLEUM	31961	1708 N BEN JORDAN ST, VICTORIA	28.80639	-96.98028	PETROLEUM (BTEX)	4/7/1999	0A/L2	E	
VICTORIA	REM/CA * REM/CA	EQUALIZER FOSTER AIR FORCE BASE VICTORIA	T3422 T1624	PICKERING BASIN, VICTORIA VICTORIA		-96.97177778 -96.92001295	OTHER TPH, METALS, CHLORINATED	3/20/2018 9/20/2008	0A/L2 2A/L2	E E; Q; V3	
VICTORIA	REM/CA	INVISTA EI DUPONT DE NEMOURS	30079	2695 OLD BLOOMINGTON RD N, VICTORIA	28.67434304	-96.95491236	SOLVENTS CHLORINATED SOLVENTS, VOCS	4/24/1987	3A/L2	E; Q; V3	
VICTORIA	REM/DCRP REM/PST *	MODERN CLEANERS & LAUDRY 7-ELEVEN STORE 36551	DC0183 120202	3803 SAM HOUSTON DR 6490 FM 236, VICTORIA		-96.99844698 -97.1295135	CHLORINATED SOLVENTS GASOLINE	3/6/2009 2/24/2017	5B/L2 2/L2	E,Q	Y
	ILLIW/1 J1	, ELVEN STORE 30331	120202	TCFO - 62	20.04040700	//.1270100	GAGOEINE	212712011	2/ 62	L, Q	

	NEW	1		TEAAS COMMISSION ON ENVIRONMENTA	L QUILLIII				ENF/ACT	DATA
COUNTY	DIVISION CASE	FILE NAME	FILE NUMBER	LOCATION	LATITUDE	LONGITUDE	CONTAMINATION DESCRIPTION	DATE	STATUS	QUALITY §5.236
VICTORIA VICTORIA VICTORIA	REM/PST REM/VCIO WPD/MSW	SUPER STOP FOOD STORE CROSSROAD SHOPPING CENTER CITY OF VICTORIA LANDFILL (PRE- SUBTITLE D AND SUBTITLE D)	109268 973 MSW01522A	2006 N BEN WILSON ST, VICTORIA 2403 N BEN JORDAN ST, VICTORIA FM 1685 0.75 MI E OF INTERSECTION OF FM 1686 AND STATE HWY 404	28.80746 28.81353551 28.69	-96.97378 -96.98346799 -96.9	GASOLINE MTBE, BENZENE MW-18, 21: METALS (ARSENIC); VOCS (1,4-DICHLOROBENZENE CIS-1,2-DCE); MW-19, 20: METALS (ARSENIC); VOCS (CHLOROBENZENE; 1,1-DCA; CIS-1,2-DCE; 1,4-	3/3/1995 10/26/2015 12/31/2004	5B/L2 -/L2 2B/L2	E,Q E E,Q,V2
WALKER WALKER WALKER WALKER WALKER WALLER	REM/CA REM/DCRP REM/PST REM/PST * REM/PST REM/CA	TDCJ ESTELLE UNIT TOWN & COUNTRY CLEANERS GAINES GAINES GRO HEB 15 LEES TEXACO RAVAGO MANUF AMERICAS	83650 DC0246 117829 120518 112043 38906	264 FM 3478 RD, HUNTSVILLE 1715 11TH ST, HUNTSVILLE HWY 75, HUNTSVILLE 2304A SAM HOUSTON AVE, HUNTSVILLE 2792 S INTERSTATE 45, NEW WAVERLY 18314 MATHIS RD, WALLER	30.75451 30.70686655 30.5351	-95.485959 -95.56069954 -95.6496 -95.54963239 -95.49454 -95.90537377	DICHLOROBENZENE) SVOCS CHLORINATED SOLVENTS UNKNOWN UNKNOWN GASOLINE VOCS, TPH, CHLORINATED SOLVENTS	11/4/2005 2/14/2014 7/11/2008 5/2/2018 4/27/1998 2/1/2010	0A/L2 5B/L2 5B/L2 2/L2 2/L2 0A/L2	E E,Q E,Q E,Q E;Q
WALLER WALLER WALLER	REM/PST * REM/PST REM/SF	CHEVRON SERVICE STATION KROLCZYK MEATS SHERIDAN DISPOSAL SERVICES	117808 116838 SUP144	711 UNIVERSITY DR, PRAIRIE VIEW 45706 BUS HWY 290, HEMPSTEAD 9 MI NW OF HEMPSTEAD BOUNDED BY THE BRAZOS RIVER ON N & CLARK RD ON S, HEMPSTEAD	30.0995	-95.99031512 -96.0564 -96.13569999	UNKNOWN UNKNOWN VOC, TCE, ARSENIC, BENZENE	6/18/2008 11/14/2005 12/29/1988	2/L2 2/L2 4B/L2	E,Q E,Q E,Q,V3
WARD	REM/CA REM/CA	SCHLUMBERGER TECHNOLOGY MONAHANS FACILITY SCURLOCK PERMIAN MONAHANS	33584 52048	106 E 3RD ST, MONAHANS 4700 S LOOP ROAD 464, MONAHANS	31.5933 31.5425	-102.9191 -102.897778	VOCS VOCS, TPH	11/20/1985 5/1/1991	3A/L2 2B/L2	E; Q; V3 E
WARD WARD WARD WARD	REM/PST * REM/PST REM/PST	BORDER COWBOY TRUCK STOP F T MART SOUTHWEST MARKETERS BULK PLANT	109092 111499 112497	1-20 & SH 1219, WICKETT 802 E SEALY AVE, MONAHANS 504 W A ST, MONAHANS	31.56073 31.59644 31.59456	-102.897778 -102.99663 -102.88536 -102.89794	DIESEL GASOLINE GASOLINE	3/1/1991 1/10/1995 8/13/1996 7/23/1997	5B/L2 5B/L2 5B/L2 5B/L2	E E,Q E,Q E,Q
WASHINGTON WASHINGTON WASHINGTON WASHINGTON WASHINGTON	REM/CA * REM/PST REM/PST REM/PST WPD/IHW	QUEST BRENHAM PLANT BLUEBONNET PETROLEUM DEES LAKESIDE DRIVE INN FORMER FINKES EXXON CHESLEY INDUSTRIES INC	32810 118028 106999 103038 HWP50390	2001 E TOM GREEN ST, BRENHAM 4181 HIGHWAY 36 N, BRENHAM 506 W FIFTH ST, BRENHAM 318 S AUSTIN ST, BRENHAM 1709 HI 36 N, BRENHAM	30.16210222 30.20927 30.1585 30.16532 30.183	-96.37557453 -96.41759 -96.40114 -96.39958 -96.4188	CHLORINATED SOLVENTS UNKNOWN GASOLINE GASOLINE MH-6: METALS (NICKEL, THALLIUM)	4/26/2018 4/8/2009 7/29/1993 12/10/1991 7/1/2014	2A/L2 2/L2 2/L2 5B/L2 2A/L2	E E,Q E,Q E,Q E,Q,V2
WEBB WEBB WEBB WEBB WEBB WEBB WEBB WHARTON	REM/CA REM/PST REM/PST REM/PST REM/PST REM/PST REM/PST REM/CA	AI - FORMERLY ANZON LAREDO CENTRAL TEXACO DELLWOOD MINUTE MARKET FALCON BANK PROPERTY GET N GO 103 PILOT TRAVEL CENTERS 377 PUMP N SHOP 23 WEBB COUNTY RD BRIDGE DEPT TRANSCONTINENTAL GAS PIPELINE	31403 105734 108613 120414 112592 119804 117828 113839 37830	7418 FM 1472, LAREDO 901 MATAMOROS ST, LAREDO 1001 BRISTOL RD, LAREDO 801 MATAMOROS ST, LAREDO 401 MATAMOROS ST, LAREDO 1101 UNIROYAL DR, LAREDO 702 MARKET ST, LAREDO 7210 E SAUNDERS ST, LAREDO 2648 FM 2546 RD, EL CAMPO	27.58582 27.50621292 27.50616 27.68414985 27.503961 27.53426	-99.5041 -99.50482368 -99.51071 -99.50447506 -99.49996 -99.46179544 -99.489537 -99.4281 -96.28985129	ITALLIUM) METALS GASOLINE GASOLINE UNKNOWN GASOLINE DIESEL UNKNOWN GASOLINE, DIESEL PETROLEUM (BTEX)	1/1/1989 12/28/1992 9/13/1994 9/20/2016 9/5/1997 8/24/2015 7/10/2008 12/9/1998 12/28/2010	3B/L2 5B/L2 2/L2 5B/L2 5B/L2 2/L2 2/L2 2/L2 0A/L2	E E,Q E,Q E,Q E,Q E,Q E,Q E,Q E,Q
WHARTON WHARTON	REM/PST REM/VC	STATION 30 EL CAMPO LONE STAR AUTO TRADE DANEVANG RELEASE SITE	118522 2111	1902 N RICHMOND RD, WHARTON HWY 71 AND CR 426 0.40 MI SOUTH OF CR 426 ON WEST SIDE OF HWY 71, DANEVANG		-96.09570553 -96.20916608	UNKNOWN TPH, PETROLEUM (BTEX), METALS	1/14/2011 11/2/2007	1B/L2 0B/L2	E,Q E
WHARTON WHEELER WHEELER WHEELER WHEELER WHEELER WHEELER WHEELER WICHITA	REM/VC REM/PST REM/PST REM/PST REM/PST REM/PST REM/PST REM/CA	EL CAMPO ALUMINUM C H SUPPLY INC FORMER IRISH CITY TRUCK STOP KELTON ISD BUS BARN ROYCE CANTRELL CORP TAYLOR 6 TOWER BLDG CONOCOPHILLIPS WICHITA FALLS PRODUCTS TERMINAL	538 96883 115879 113722 97320 117274 115771 31762	903 GLADYS ST, EL CAMPO 1206 N MAIN ST, SHAMROCK 900 E 12TH ST, SHAMROCK BUS BARN, WHEELER 1400 N MAIN ST, SHAMROCK I 40, SHAMROCK 100 E 12TH ST, SHAMROCK 1214 N MLK JR BLVD BLDG A, WICHITA FALLS	35.4176 35.22917128	-96.28333 -100.248928 -100.2400716 -100.2229 -100.24879819 -100.24936982 -100.24936982 -100.24893 -98.499856	GASOLINE GASOLINE	5/30/1997 9/1/1990 11/18/2003 11/25/1998 11/19/1990 1/29/2007 7/24/2003 2/12/1998	0B/L2 5B/L2 5B/L2 2/L2 5B/L2 2/L2 5B/L2 0A/L2	E E,Q E,Q E,Q E,Q E,Q E,Q E,Q
WICHITA	REM/CA	PRIME EQUIPMENT PRIMECO	81877	1113 SHEPPARD ACCESS RD, WICHITA FALLS		-98.50829336	OTHER	8/21/2001	0B/L2	E
WICHITA WICHITA	REM/CA REM/CA	TRANTER WICHITA FALLS BULK FUELS TERMINAL	30386 34164	1900 OLD BURK HWY, WICHITA FALLS 301 SINCLAIR BLVD, WICHITA FALLS	33.937777 33.937159	-98.5075 -98.4907454	SVOCS, VOCS, METALS METALS, PETROLEUM (BTEX)	6/16/2014 1/28/1999	0A/L2 0A/L2	E; Q E; Q; V1; V2
WICHITA WICHITA WICHITA WICHITA	REM/DCRP REM/PST REM/PST * REM/PST	WYMAN'S ONE HOUR FIESTA MART FORMER CHESTER WOOD OIL CO HANDY FOOD STORE	DC0027 112659 118765 111211	3720 CALL FIELD RD, WICHITA FALLS 711 CENTRAL FWY, WICHITA FALLS 3500 KEMP BLVD, WICHITA FALLS 1817 HINES BLVD, WICHITA FALLS	33.87153005 33.922322 33.876654 33.89915	-98.53887198 -98.511196 -98.529925 -98.46533	CHLORINATED SOLVENTS GASOLINE UNKNOWN UNKNOWN	7/1/2004 9/26/1997 11/30/2011 6/14/1996	5B/L2 5B/L2 5B/L2 2/L2	E,Q E,Q E,Q

COUNTY	NEW DIVISION CASE		FILE NUMBER		-		CONTAMINATION DESCRIPTION	DATE	ENF/ACT	DATA QUALITY §!	5.236
WICHITA	REM/PST	HAPPY STOP 4	110761	2730 SOUTHWEST PKWY, WICHITA FALLS	33.85777	-98.53281	GASOLINE	4/1/1996	5B/L2	E,Q	
WICHITA	REM/PST	PARKER SQUARE BANK	109533	2714 SOUTHWEST PKWY, WICHITA FALLS	33.85816879	-98.53365382	UNKNOWN	5/27/1995	2/L2	E,Q	
WICHITA	REM/PST	QUICK STOP 25	113252	1510 OLD IOWA PARK RD, WICHITA FALLS	33.92704	-98.51199	UNKNOWN	6/10/1998	2/L2	E,Q	
WICHITA	REM/PST	TEXACO	97414	2700 SOUTHWEST PKWY, WICHITA FALLS	33.8577	-98.5305	GASOLINE	11/9/1990	2/L2	E,Q	
WICHITA	REM/VC *	FORMER FLEETWOOD HOMES OF TEXAS	2960	2400 BURKBURNETT RD, WICHITA FALLS	33.9415334	-98.5039627	CHLORINATED SOLVENTS	3/12/2018	0B/L2	E	
WICHITA	REM/VC	UNITED ELECTRIC - MAGIC AIR	232	501 GALVESTON ST, WICHITA FALLS	33.909444	-98.491111	CHLORINATED SOLVENTS	4/18/1996	0B/L2	E	
WICHITA	REM/VC	VINYL COATED FOAM MANUFACTURING	1547	908 N BEVERLY DR, WICHITA FALLS		-98.53274164	PETROLEUM (BTEX), TPH	12/12/2002	0B/L2	E	
WICHITA	REM/VC	WATER SPORTS PRODUCTS	1643	912 N BEVERLY DR, WICHITA FALLS		-98.53260532	CHLORINATED SOLVENTS, VOCS	9/29/2003	0B/L2	E	
WICHITA	WPD/MSW	BUFFALO CREEK LANDFILL (PRE- SUBTITLE D AND SUBTITLE D)	MSW01571A	APPROX 0.33 MI S OF WESTERN LIMIT OF IOWA PARK	33.95	-98.7	MW-36: VOCS (CHLOROFORM)	3/31/2011	2B/L2	E,Q,V2	
WILBARGER	REM/CA	ATLAS MISSILE SITE 7 VERNON	T1641	HWY 91 2000 FT W OF HWY 283 5.73 MIS E OF ODELL, VERNON	34.362129	-99.324167	VOCS, CHLORINATED SOLVENTS	2/1/2003	0A/L2	E; Q; V3	
WILBARGER	REM/PST	BAKERS CONOCO	111466	1801 FRONTAGE RD, VERNON		-99.28500413	GASOLINE	8/9/1996	5B/L2	E,Q	
WILBARGER WILBARGER	REM/PST REM/VC	WTU VERNON DIESEL POWER PLANT ELECTRA REFINERY	113118 1361	2800 FRONTAGE RD, VERNON 1700 DEAF SMITH ST, VERNON	34.1611	-99.2922 -98.95451558	UNKNOWN PETROLEUM (BTEX)	4/16/1998 6/21/2001	2/L2 0B/L2	E,Q E	
WILLACY	REM/PST	GET N GO 2	112653	858 E HIDALGO AVE, RAYMONDVILLE	26.48182	-98.95451558	GASOLINE	9/12/1997	5B/L2	E.Q	
WILLACY	REM/PST *	QUIROGA SERVICE STATION	113514	S BUS HWY 77, LYFORD		-97.79001524	UNKNOWN	10/14/1998	5B/L2	E,Q	
WILLIAMSON	REM/DCRP	JACK BROWN /ONE PRICE CLEANERS #89	DC0019	13058 RESEARCH BOULEVARD, AUSTIN		-97.77914298	CHLORINATED SOLVENTS	10/2/2002	5B/L2	2,4	
WILLIAMSON	REM/PST	7 ELEVEN STORE 35812	119423	409 W PALM VALLEY BLVD, ROUND ROCK	30.51638	-97.68667	UNKNOWN	8/26/2013	2/L2	E,Q	
WILLIAMSON	REM/PST	QUICK STOP TEXACO	119337	1740 N MAYS ST, ROUND ROCK		-97.68657438	UNKNOWN	6/27/2013	2/L2	E,Q	
WILLIAMSON	REM/PST	SW BELL ENVIRONMENTAL IMPACT	91815	500 TALBOT ST, TAYLOR		-97.410753	DIESEL	4/19/1988	5B/L2	E,Q	
WILLIAMSON	REM/PST *	THE STATION	119860	205 W 2ND ST, TAYLOR		-97.41101593	DIESEL, GASOLINE	2/1/2016	5B/L2	E,Q	
WILLIAMSON	REM/PST * REM/VC	TP 2527 AGRILIANCE BULK FERTILIZER TERMINAL TAYLOR	120309 2412	1100 GATTIS SCHOOL RD, ROUND ROCK 2604 E 4TH ST, TAYLOR		-97.66566934 -97.37946856	GASOLINE OTHER	6/1/2017 7/15/2011	2/L2 0B/L2	E,Q E	
WILLIAMSON	REM/VC	EMERALD IVY PROPERTY	2897	WEST ADJACENT TO US HWY 183 S OF MOURNING DOVE LN AND N OF WHITEWING DR, LEANDER	30.63540655	-97.86961553	METALS	11/7/2017	0B/L2	E	
WILLIAMSON	REM/VC *	HUTTO 315	2921	FM 1660 & CR 132, HUTTO		-97.55309252	METALS	12/27/2017	0B/L2	E	
WILSON	REM/PST *	BAUMANN MARKET	120584	110 CREWS, LA VERNIA		-98.11362712	UNKNOWN	8/28/2018	1B/L2	E,Q	
WILSON	REM/PST	CIRCLE K 2704063	119714	12945 US HIGHWAY 87 W, LA VERNIA		-98.11197386	UNKNOWN	5/22/2015	2/L2	E,Q	
WILSON WILSON	REM/PST REM/VC	FORMER WYATTS SUPER C KOCH PIPELINE - FLORESVILLE	112288 1482	13562 US HIGHWAY 87 W, LA VERNIA ONE MILE WEST OF SH 181 ON CR 775 PIPELINE SPILL FLORESVILLE TX 78114. FLORESVILLE	29.35715 29.2348	-98.12191 -98.2315	GASOLINE PETROLEUM (BTEX), TPH	4/28/1997 7/3/2002	2/L2 0B/L2	E,Q E	
WINKLER	REM/PST	WINKLER COUNTY BARN	113401	701 N PINE ST, KERMIT	31.86489	-103.0991	DIESEL	8/16/1998	5B/L2	E,Q	
WINKLER	REM/SF	HIGHWAY 18 GROUND WATER	SUP177	110 S TORNILLO ST, KERMIT	31.84958796	-103.09071489	VOCS (PCE AND TCE)	9/10/2014	5A/L2	E, Q, V3	
WISE	REM/PST	ALLSUPS 292	120005	490 W ROCK ISLAND AVE, BOYD		-97.573832	GASOLINE, DIESEL	6/7/2016	2/L2	E,Q	
WISE	REM/PST	FORMER B R GROCERY	112053	FM 455, SLIDELL	33.3597	-97.3913	GASOLINE	10/1/1996	5B/L2	E,Q	
WISE	REM/PST	GOLDEN EXPRESS TRUCK STOP	117882	8417 N US HIGHWAY 287, ALVORD	33.39307	-97.73011	UNKNOWN	7/1/2008	2/L2	E,Q	
WISE	REM/PST	GOLDEN EXPRESS TRUCK STOP	116502	8417 N US HIGHWAY 287, ALVORD	33.39307	-97.73011	UNKNOWN	3/29/2005	2/L2	E,Q	
WISE WOOD	REM/PST REM/PST *	WISE COUNTY OIL FUELING CENTER ARMADILLO COUNTRY STORE 6	116283 115123	1000 S HIGHWAY 287, DECATUR 400 W BROADWAY ST, WINNSBORO	33.226427 32.95829	-97.593145 -95.2942	UNKNOWN UNKNOWN	10/4/2004 1/26/2001	1B/L2 2/L2	E,Q E,Q	
WOOD	REM/PST ^	ARMADILLO COUNTRY STORE 6 ARMADILLO COUNTRY STORE 6	112229	400 W BROADWAY ST, WINNSBORO 400 W BROADWAY ST, WINNSBORO	32.95829	-95.2942 -95.2942	GASOLINE	4/2/1997	2/L2 2/L2	E,Q E,Q	
WOOD	REM/PST	FORMER MINEOLA BULK PLANT	112229	204 W FRONT ST, MINEOLA	32.66219	-95.2942	GASOLINE, DIESEL	12/21/1997	5B/L2	E,Q	
WOOD	REM/PST	J M WHITTIKER GROC	95591	5305 E HIGHWAY 154, WINNSBORO	32.7769544	-95.2141426	GASOLINE	4/30/1990	5B/L2	E,Q	
WOOD	REM/VC	CVS PHARMACY NO 10340	2736	SEC OF E BROAD ST AND HWY 69, MINEOLA	32.662761	-95.487904	CHLORINATED SOLVENTS, VOCS, PETROLEUM (BTEX)	5/12/2015	0B/L2	E	
YOAKUM	REM/PST	G G TONG RENTAL	115574	N SH 214, DENVER CITY	32.9881	-102.8116	UNKNOWN	11/18/2002	5B/L2	E,Q	
YOAKUM	REM/PST	UNITED FUEL ENERGY	115929	N SH 214, DENVER CITY	32.9881	-102.8116	GASOLINE	8/28/2003	5B/L2	E,Q	
YOAKUM	REM/PST	WEST TEXAS GAS	103399	102 ROSWELL RD, PLAINS	33.1936	-102.834	GASOLINE, WASTE OIL	5/11/1992	5B/L2	E,Q	
YOAKUM	REM/VC	AGRILIANCE DRY FERTILIZER TERMINAL PLAINS	2414	1571 US HWY 82 PLAINS TX, PLAINS		-102.84064337		5/3/2011	0B/L2	E	Y
YOUNG	REM/PST	GRAHAM PETROLEUM ALL STAR FUEL	118625	220 ELM ST, GRAHAM	33.111447	-98.589774	UNKNOWN	5/5/2011	2/L2	E,Q	

		oontanni	
Division/Program	Number of Cases	% OF TCEQ TOTAL	% OF REPORT TOTAL
REM/CA	606	22.0%	18.3%
REM/DCRP	234	8.5%	7.1%
REM/VCIOP	85	3.1%	2.6%
REM/PST	1,140	41.4%	34.5%
REM/SF	84	3.0%	2.5%
REM/SSDAP	5	0.2%	0.2%
REM/PASI	2	0.1%	0.1%
REM/VCP	525	19.0%	15.9%
RMD	4	0.1%	0.1%
ENF	1	0.0%	0.0%
WAD/GPAT	0	0.0%	0.0%
WQD/WQAS	15	0.5%	0.5%
WPD/IHW	1	0.0%	0.0%
WPD/MSW	54	2.0%	1.6%
WSD/PDW	0	0.0%	0.0%

Table 1a. Summary of TCEQ Groundwater Contamination Cases

Total Number Of Cases Regulated by TCEQ: Number Of **New Cases** Regulated by TCEQ: Number Of **Counties** With Cases Regulated by TCEQ:

2,756	100.0%	83.3%
339	12.3%	10.3%
202		

TCEQ - 65

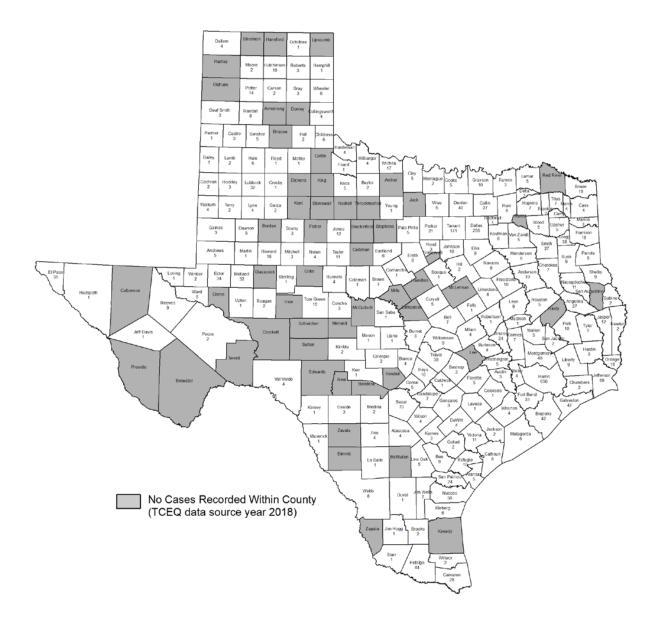
Figure 9. TCEQ Enforcement Status Summary

This figure shows a matrix chart with the number of contamination cases for the TCEQ that fall within each combination of enforcement status (column 1) and activity status (row 1) codes. If multiple Activity Status codes were indicated in Table 1 for a site, this matrix table includes the most recent status in assigning a grid for the site. Specifically, several sites have a 4 and 5 activity status, and this grid counts only the "5, Monitor Action." For additional information on these codes, refer to the Enforcement Status Matrix within the User's Guide (Section III) of this report.

	0	1	2	3	4	5	6
5	REM/DCRP (101)	REM/CA (1) REM/PST (13) REM/SF (1)	REM/CA (2) REM/DCRP (52) REM/PASI (2) REM/PST (253) REM/SF (22) REM/SSDAP (5)	REM/CA (1) REM/SF (6)	REM/DCRP (28) REM/PST (26) REM/SF (3)	REM/CA (6) REM/DCRP (35) REM/SF (26) REM/VC (1)	REM/CA (1) REM/DCRP (10) REM/PST (48) REM/SF (3)
A P	REM/CA (1)	0	REM/CA (1) REM/SF (2)	REM/SF (2)	REM/CA (4) REM/SF (3)	REM/CA (12) REM/SF (11) REM/VC (1)	0
UT STAJ v	REM/CA (19) WQD/WQAS (1)	0	REM/CA (6) WQD/WQAS (2)	REM/CA (6) WQD/WQAS (2)	REM/CA (12)	REM/CA (104) REM/SF (5) WQD/WQAS (7)	REM/CA (9)
ENFORCEMENT STATUS CODES:	REM/CA (29) WPD/MSW (1)	REM/CA (7) REM/PST (9)	REM/CA (32) REM/PST (439) RMD (1) WPD/MSW (33) WQD/WQAS (2)	REM/CA (13) WPD/MSW (1)	REM/CA (6) REM/PST (12) WQD/WQAS (1)	REM/CA (33) WPD/MSW (15)	REM/CA (17) REM/PST (222)
1	REM/CA (4)	REM/CA (19) REM/PST (111) REM/VC (1)	REM/CA (10)	REM/CA (3)	REM/CA (4)	REM/CA (16)	REM/CA (15)
0	REM/CA (41) REM/VC (41) REM/VCIO (1)	REM/CA (12) REM/VC (56)	REM/CA (28) REM/VC (95)	REM/CA (17) REM/VC (59)	REM/CA (18) REM/VC (48)	REM/CA (69) REM/VC (135)	REM/CA (33) REM/VC (88) REM/VCIO (1)

ACTIVITY STATUS CODES:

Figure 10. TCEQ County Contamination Map



Texas Commission on Environmental Quality



This map was generated by the Water Availability Division of the Texas Commission on Environmental Quality. This product is for informational purposes and may not have been prepared for or be suitable for legal, engineering, or surveying purposes. It does not represent an on-the-ground survey and represents only the approximate relative location of property boundaries. For more information concerning this map, contact the Water Availability Division at (512) 239-4691. Map created on May 2019

Table 2. RRC Groundwater Contamination Case Descriptions

EXPLANATION OF FIELDS /COLUMN HEADINGS

- COUNTY: THE COUNTY NAME IS THE FIRST ENTRY IN THE LEFT PORTION OF THE TABLE. IT IS LISTED ONLY ONCE FOR ALL OF THE CASES IN THAT COUNTY.
- DIVISION: THESE ARE THE SPECIFIC REGULATORY PROGRAMS WITHIN THE RAILROAD COMMISSION. DIVISIONS ARE LISTED ONLY ONCE FOR THEIR RESPECTIVE CASES IN EACH COUNTY.
- NEW CASES: AN ASTERISK (*) IS PLACED IN EACH RECORD THAT IS REPORTED AS NEW FOR THE YEAR.
- SITE NAME: SITE NAMES REFLECT RESPONSIBLE PARTIES OR GEOGRAPHIC LOCATION
- FILE NUMBER: FILE NUMBERS ARE ASSIGNED ACCORDING TO RRC DISTRICT COMPLIANT NUMBERING SYSTEMS. SOME DISTRICTS INCLUDE THE YEAR IN THE COMPLIANT NUMBER. SOME CASES HAVE NO NUMBERS BECAUSE THE CASE WAS INITIATED BY INSPECTION OR SOME OTHER MANNER. A FEW CASES ARE CODED ACCORDING TO A RRC HEARING DOCKET NUMBER. THE FIRST THREE LETTER REPRESENT THE PROGRAM: BRP BROWNFIELD RESPONSE PROGRAM; OCP OPERATOR CLEANUMP PROGRAM; VCP VOLUNTARY CLEANUP PROGRAM; AND CU STATE FUNDED CLEANUP PROGRAM.
- OPERATOR OR
- LOCATION: LOCATION DESCRIPTIONS VARY DEPENDING ON THE SCOPE OF THE INVESTIGATION AND WHETHER OR NOT THE COMPLAINANT'S PROPERTY IN ON AN OIL AND GAS LEASE. THE INVESTIGATIONS THAT ARE NARROWER IN GEOGRAPHIC SCOPE ARE DESCRIBED BY LATITUDE AND LONGITUDE.
- CONTAMINATION: CONSISTS OF A LISTING OF CONTAMINANTS OR GENERAL GROUP OF CONTAMINANTS. ABBREVIATIONS IN THIS COLUMN REFER TO VARIOUS CONTAMINANTS, INCLUDING: CL -CHLORIDE, BA - BARIUM, BTEX - BENZENE, TOLUENE, ETHYLBENZENE, AND XYLENE, HCL - HYDROCHLORIDE ACID, GW - GROUNDWATER, NACL- SODIUM CHLORIDE, NG- NATURAL GAS, PSH - PHASE SEPARATED HYDROCARBONS, TDS- TOTAL DISSOLVED SOLIDS, SW - SURFACE WATER. MOST CASES CITE SODIUM CHLORIDE AS CONTAMINATION. SOME CASES INVOLVE REFINED HYDROCARBONS, OTHERS CITE CHLORIDE BECAUSE CATIONS OTHER THAT SODIUM MAY BE PRESENTS IN HIGH CONCENTRATION.
- ENF STATUS / ACTIVITY STATUS:

ACTIONS AND NOTICES OF VIOLATIONS ARE TAKEN AT STAFF LEVEL AND MAY BE CONCURRENT. THE CLOSURE OR SHUT-IN OF FACILITIES AND PLUGGING OF WELLS MAY ALSO BE DIRECTED AT STAFF LEVEL. STAFF DIRECTIVES ARE IDENTIFIED AS ENFORCEMENT STATUS. ACTIONS MAY BE STEPPED UP TO A FORMAL ENFORCEMENT LEVEL WHICH CAN BE CATEGORIZED AS EXECUTIVE ACTION AND INCLUDE ADMINISTRATIVE PENALTIES AND ORDERS. IN SOME CASES, GROUNDWATER CONTAMINATION NAY BE DOCUMENTED BUT SPECIFIC SOURCE OR AN ACTUAL RESPONSIBLE PARTY CANNOT BE IDENTIFIED. ENFORCEMENT STATUS WOULD BE CATEGORIZED AS STAFF DISCOVERY. ACTIONS OF RESPONSIBLE PARTIES WHO DISCOVER AND REPORT GROUNDWATER CONTAMINATION ARE CATEGORIZED AS VOLUNTARY ACTIONS EVEN THOUGH INVESTIGATIVE OR REMEDIAL PLANS ARE REVIEWED AND APPROVED BY THE OIL AND GAS DIVISION.

DATA QUALITY: E - EPA APPROVED ANALYTICAL PROCEDURES

Q - QUALITY CONTROL PROGRAM ESTABLISHED FOR SAMPLING PROCEDURES

- V VERIFICATION OF CONTAMINATION THROUGH PROCEDURES LISTED BELOW:
 - 1. SPLITTING SAMPLES WITH REGULATED ENTITY OR OTHER AGENCY FOR COMPARISON OF ANALYSIS RESULTS
 - 2. RESAMPLING FOR VERIFICATION ANALYSIS RESULTS
 - 3. SUPERVISORY OR COMMITTEE REVIEW OF SAMPLING PROCEDURES AND ANALYSIS RESULTS

COUNTY	DIVISION	NEW CASES SITE NAME	FILE NUMBER	OPERATOR OR LOCATION	LAT	LONG	CONTAMINATION DESCRIPTION	ENF STATUS	ACTIVIT STATUS	Y DATA QUALITY
ANDERSON	O&G	INGRAMS TRINITY UNIT, RELIANT ENERGY SITE	OCP#1664	SOUTHWEST OPERATING INC	31.97288	-96.03877	CHLORIDE	0	2A	V2
ANDREWS	O&G	ANDREWS STATION	OCP#2208	EXXONMOBIL PIPELINE CO	32.2935	-102.5415	TPH, BTEX, PSH	0	4	V2
ANDREWS	O&G	ANDREWS-TNM-98-13 FORT STOCKTON	OCP#1693	PLAINS MARKETING, L.P. (FORMERLY LINK, EOTT)	32.2964	-102.6425	ТРН	0	5	V2
ANDREWS	O&G	DOLLARHIDE FACILITY	OCP#1048	CHEVRON USA INC. (FORMERLY PURE RESOURCES, PURE ENERGY)	32.14	-103.0511	TPH, CHLORIDE	0	5	V2
ANDREWS	O&G	FORMER MIDLAND FARMS GAS PLANT	OCP#1021	APACHE CORPORATION (FORMERLY AMOCO)	32.1459	-102.4229	TPH, BTEX	0	5	V2
ANDREWS	O&G	FULLERTON 4" GATHERING PIPELINE RELEASE	OCP#4468	OXY USA (FORMERLY CENTURION PIPELINE LP)	32.3439	-102.8001	TPH, BTEX, PSH	0	6C	E,Q,V2
ANDREWS	O&G	IRAAN 16"	OCP#3096	PLAINS MARKETING, L.P.	32.23306	-102.35694	BENZENE, PSH	0	4	V2
ANDREWS	O&G	MIDLAND FARMS DEEP UNIT	OCP#3109	OXY USA (FORMERLY OCCIDENTAL PERMIAN LTD.)	32.1495	-102.4404	TPH, BTEX, PSH, CHLORIDE	0	4	V2
ANDREWS	O&G	PRIDE PETROLEUM SERVICES	OTH#90007	ANDREWS SOUTH	32.300313		TPH, CHLORIDE	1C	3	V2
ANDREWS	O&G	SAN ANDRES STATION PERMITTED PITS	OCP#5038	ENTERPRISE PRODUCTS OPERATING LLC	32.1904	-102.4994	CHLORIDE	1B	3	V2
ANDREWS	O&G	* SHAFTER LAKE STATION LINK ENERGY LEAK #2001-10961	OCP#1899	PLAINS PIPELINE L.P. (FORMERLY LINK ENERGY, EOTT ENERGY)	32.3883	-102.6829	ТРН, ВТЕХ	0	5	V2
ANDREWS	O&G	UNIVERSITY ANDREWS TANK BATTERY 5321 EMBAR ELLINGBERGER FIELD	OCP#4290	CONOCOPHILLIPS	32.13066	-102.7177	ТРН, ВТЕХ	0	6C	E,Q,V2
ARANSAS	O&G	ST. CHARLES 79/99 FLOWLINE RELEASE	OCP#5131	HILCORP ENERGY COMPANY	28.208847	-96.91496	TPH, BTEX	0	4	V2
ARCHER	O&G	STEINBERGER TRUCK STATION	OCP#2427	PLAINS MARKETING, L.P.	33.7539	-98.6875	TPH	0	4	V2
ATASCOSA	O&G	FASHING GAS PLANT	OCP#3000	ETC FIELD SERVICES, LLC (FORMERLY REGENCY GAS SERVICES, BEAR CUB ENERGY) - TRANSFERRED FROM VCP	28.8048	-98.1781	BTEX	1B	4	V2
ATASCOSA	O&G	JOURDANTON WASHOUT PIT	CU#60275	FRAC TANK RENTAL	28.92861	-98.53891	CHLORIDE, AS	5	4	V2
AUSTIN	O&G	FENNER PROPERTY, NEW ULM	CU#70844	MAGNUM PROD & OPER CO, TEMA OIL & GAS CO, & SAMSON RESOURCES CO FORMERLY AMERICAN TRADING & PROD CO GAS PLANT	29.92933	-96.38175	TPH, VOCS, OTHER METALS, CHLORIDE	5	2A	V2
AUSTIN	O&G	RACOON BEND COMMON TANK BATTERY	OCP#3588	EXXONMOBIL CORPORATION	29.99682	-96.130461	PSH	0	4	V2
AUSTIN	O&G	WOODLEY SWD SYSTEM-RACOON BEND FIELD	OCP#1294	EXXON COMPANY, USA (MAY BE SOLD TO FUTURES ACQUISITION 1995 LTD.)	29.99167	-96.12111	BTEX, PSH, BA, CHLORIDE	2	5	V2
BASTROP	O&G	* EAST HOUSTON TO CRANE 18-INCH PIPELINE RELEASE (T4 PERMIT NO 05431)	OCP#5152	MAGELLAN CRUDE OIL PIPELINE COMPANY, LP	30.085883	-97.386189	PSH, BTEX	1B	4	V2
BEE	O&G	NORMANNA FIELD NATURAL GAS LIQUIDS PLANT	OCP#1804	CHEVRON USA INC. (FORMERLY TEXACO E&P, INC.)	28.532	-97.7755	BTEX	0	4	V2
BEE	O&G	SMITH PRODUCTION	OCP#1259	ENERGY TRANSFER (FORMERLY HPL/AEP/ENRON)	28.31139	-97.57861	TPH, BTEX	0	4	V2
BEE	O&G	TULETA GAS PLANT	OCP#1261	HPL/AEP (HOUSTON PIPE LINE CO./ENRON)	28.54538	-97.85775	TPH, NATURAL GAS	1C	4	V2
BEE	O&G	YOUGEEN DEHYDRATOR SITE	OCP#1944	ENERGY TRANSFER COMPANY (FORMERLY HPLC)	28.34778	-97.77417	TPH, BTEX	0	4	V2
BORDEN	O&G	CRMWD COMPLAINT (SOUTH SHORE)	COMP#4832	VINCENT NORTH (LAKE JB THOMAS)	32.57902	-101.20326	CHLORIDE	1C	4	V2
BORDEN	O&G	J.B. THOMAS (JBT) LAKE SEEP (VON ROEDER FIELD)		APACHE CORPORATION	32.60472	-101.205	CHLORIDE	1C	5	V2
BORDEN	O&G	JO MILL 8" GATHERING #1	OCP#3320	PLAINS PIPELINE L.P.	32.6367	-101.5082	TPH, BTEX, PSH	0	5	V2
BORDEN BORDEN	0&G 0&G	NORTH CHEYENNE PUMP STATION VEALMOOR/RATTLESNAKE NORTH	OCP#2615 OCP#1845	PLAINS MARKETING, L.P. PLAINS (FORMERLY LINK ENERGY, EOTT	32.62 32.5661	-101.5449 -101.5125	TPH, BTEX TPH	0 0	5 4	V2 V2
				ENERGY)						
BRAZORIA	O&G	BELCHER, W.T. "B" (10386) LEASE (MANVEL FIELD)	OCP#1635	DENBURY ONSHORE LLC (FORMERLY ARGENT ENERGY HOLDINGS, ENERGYQUEST, POGO PRODUCING, NORTH CENTRAL OIL CORP)	29.4911	-95.3344	CHLORIDE, OTHER METALS	2	3	V2
BRAZORIA	O&G	FLESSNER LEASE	CU#87604	NASH DOME	29.2467	-95.6531	BENZENE, AS, BA, CD, CHLORIDE	5	3	V2
BRAZORIA	O&G	* MANVEL CRUDE OIL STATION	OCP#5120	GENESIS CRUDE OIL, L.P.	29.501459	-95.344341	TPH, AS	1B	3	V2
BRAZORIA	O&G	MANVEL SALTWATER DISPOSAL	CU#60806	MANVEL FIELD	29.502384	-95.342157	TPH, BA, TDS	5	5	V2
BRAZORIA	O&G	O.F. EWING LEASE, MANVEL FIELD	OCP#2194	CHEVRONTEXACO	29.50917	-95.33639	TPH, AS, BA, CHLORIDE	2	4	V2
BRAZORIA	O&G	OLD OCEAN GAS PLANT	OCP#1081	ARROWHEAD PIPELINE (FORMERLY HILCORP)	29.04722	-95.7475	TPH, BTEX, PSH	1D	5	V2
BRAZORIA	O&G	PEARLAND ASSAULT BASEBALL CLUB	BRP#1301	PEARLAND ASSAULT BASEBALL CLUB	29.516928	-95.348286	CHLORIDE, BA	0	2B	V2
BRAZORIA	O&G	SEAWAY PIPELINE JONES CREEK 12 IN & 20 IN RELIEF LINE SPILL	OCP#4940	ENTERPRISE CRUDE PIPELINE, LLC	28.94034	-95.430744	ТРН, ВТЕХ	0	5	V2
BRAZORIA	O&G	STRATTON RIDGE FACILITY	OCP#1893	DOW CHEMICAL COMPANY	29.034612	-95.360411	CHLORIDE	1A	4	V2
				RRC - 3						

COUNTY	NEV DIVISION CAS		FILE NUMBER	OPERATOR OR LOCATION	LAT	LONG	CONTAMINATION DESCRIPTION	ENF STATUS	ACTIVITY STATUS	OATA
BRAZORIA BRAZORIA	O&G O&G	WEST COLUMBIA ELEMENTARY SCHOOL WEST COLUMBIA FORMER IMPOUNDMENTS SITE (FM 1301 NEAR COUNTY ROAD 943)	OCP#2193 OCP#1671	CHEVRONTEXACO CHEVRON (TEXACO INC.)	29.13583 29.14667	-95.64472 -95.67278	TPH, PSH TPH, PSH, AS, CHLORIDE	1B 1B	4 4	V2 V2
BRAZORIA BRAZORIA	O&G O&G	WEST COLUMBIA PIT WEST COLUMBIA STATION	OCP#4837 OCP#3003	EXXONMOBIL CORPORATION ENTERPRISE PRODUCTS OPERATING, LLC	29.153082 29.14563	-95.65099 -95.675469	TPH, BTEX, PSH, CHLORIDE TPH, PSH	1A 0	4 2A	V2 V2
BRAZORIA BROOKS	O&G O&G	WEST HASTINGS UNIT LEASE FALFURRIAS/BROOKS CO. (AKA,	OCP#3034 OCP#1487	(FORMERLY TEPPCO) TEXCAL ENERGY GP LLC KOCH PIPELINE CO., LP	29.48667 27.2275	-95.23889 -98.05667	CHLORIDE TPH, BTEX	0 0	2B 4	V3 V2
BROOKS	O&G	FALFURRIAS- HWY. 285) FORMER SANTA FE RANCH SEPARATION STATION	OCP#3564	SHELL EXPLORATION AND PRODUCTION COMPANY	26.82898	-98.08428	TPH, BTEX, CHLORIDE	1C	4	V2
BROOKS	O&G	KELSEY COMPRESSOR STATION	OCP#4403	OVERTON PARK OIL & GAS (FORMERLY EXXONMOBIL CORPORATION)	26.8005	-98.4191	TPH, BTEX, PSH, CHLORIDE	0	3	V2
BROOKS	O&G	KELSEY FIELD CENTRAL TANK BATTERY	OCP#4977	OVERTON PARK OIL & GAS (FORMERLY EXXONMOBIL CORPORATION)	26.8045	-98.4135	TPH, BTEX, OTHER METALS, CHLORIDE	0	4	V2
BROOKS	O&G	KELSEY FIELD METER STATION 2	OCP#3589	OVERTON PARK OIL & GAS (FORMERLY EXXONMOBIL CORPORATION)	26.8123	-98.4125	TPH, BTEX, CHLORIDE	1C	3	V2
BROOKS	O&G	KELSEY FIELD STATION B	OCP#4980	OVERTON PARK OIL & GAS (FORMERLY EXXONMOBIL CORPORATION)	26.784644	-98.411712	TPH, BTEX, OTHER METALS, CHLORIDE	0	4	V2
BROOKS	O&G	KELSEY FORMER TANK BATTERY #7	OCP#4998	OVERTON PARK OIL & GAS (FORMERLY EXXONMOBIL CORPORATION)	26.7859	-98.4027	TPH, BENZENE, CHLORIDE	0	5	V2
BROOKS	O&G	KELSEY MARSHALL SEPARATION STATION	OCP#4997	OVERTON PARK OIL & GAS (FORMERLY EXXONMOBIL CORPORATION)	26.8366	-98.4028	TPH, BENZENE, PSH, CHLORIDE	0	5	V2
BROOKS	O&G	KELSEY NORTH METER STATION BLOW	OCP#3541	OVERTON PARK OIL & GAS (FORMERLY EXXONMOBIL CORPORATION)	26.8211	-98.4011	TPH, BTEX	1C	3	V2
BROOKS	O&G	KELSEY STATION	OCP#2326	KINDER MORGAN (FORMERLY EL PASO TENESSEE PIPELINE CORPORATION)	26.79639	-98.38417	TPH, BTEX, PSH	0	4	V2
BROOKS	O&G	KELSEY STATION A 10" PIPELINE	OCP#4999	OVERTON PARK OIL & GAS (FORMERLY EXXONMOBIL CORPORATION)	26.7849	-98.4175	TPH, BENZENE, CHLORIDE	0	5	V2
BROOKS	O&G	KELSEY TANK BATTERY 4	OCP#3903	OVERTON PARK OIL & GAS (FORMERLY EXXONMOBIL CORPORATION)	26.8235	-98.40783	TPH, BTEX, CHLORIDE	0	3	V2
BROOKS	O&G	KING RANCH VIBORAS B FACILITY	OCP#4915	EXXONMOBIL CORPORATION	26.92278	-98.04481	TPH, BTEX, OTHER METALS	0	5	V2
BROOKS	O&G	KING RANCH VIBORAS COMPRESSOR FACILITY	OCP#3898	EXXONMOBIL CORPORATION	26.9517	-98.0363	TPH, BTEX	0	5	V2
BROOKS	O&G	KING RANCH ZACH PASTURE REMOTE	OCP#4917	EXXONMOBIL CORPORATION	26.9769	-98.0064	TPH, BTEX, OTHER METALS	0	5	V2
BROOKS	O&G	LOPEZ RANCH	OCP#3601	BOPCO, LP (FORMERLY BASS ENTERPRISES PRODUCTION CO.)	26.88238	-98.18895	TPH, BTEX, CHLORIDE	0	3	V2
BROOKS	O&G	MCGILL BROS. NCT-1 LEASE	OCP#4466	CHEVRON U.S.A., INC.	26.835763	-98.381156	TPH, BTEX, CHLORIDE	1C	3	V2
BROOKS	O&G	SANTA FE RANCH TOM EAST FIELD AOC 1	OCP#5142	TRINITY RIVER ENERGY OPERATING, LLC	26.813005	-98.071875	BTEX, CHLORIDE	0	4	V2
BROOKS	O&G	SANTA FE RANCH TOM EAST FIELD AOC 2	OCP#5143	TRINITY RIVER ENERGY OPERATING, LLC	26.815163	-98.068187	BTEX, CHLORIDE	0	4	V2
BROOKS	O&G	SANTA FE RANCH TOM EAST FIELD AOC 3	OCP#5144	TRINITY RIVER ENERGY OPERATING, LLC	26.81858	-98.064054	BTEX, CHLORIDE	0	4	V2
BROWN	O&G	PICKETT RANCH	COMP#7312	2 MILES SOUTHEAST OF CROSS CUT	32.0007	-99.0874	CHLORIDE	2	2B	V2
CALDWELL	O&G	CARTER, ROBERT WA-	OCP#4965	B-3 OIL COMPANY	29.72795	-97.621583	CHLORIDE	1C	4	V2
CALDWELL	O&G	R.W. CARTER PIT, SALT FLAT FIELD	CU#60292	CRYSTAL OIL & LAND CO.	29.73086	-97.61074	TPH	5	4	V2
CALLAHAN	O&G	JOHNSON WELL COMPLAINT	OCP#4176	WEST TEXAS GAS PROCESSING, LP.	32.1256	-99.5065	TPH TPH	1C 0	4	V2 V2
CARSON	O&G	WALT POLING RANCH WATER PANHANDLE WEST	OCP#1627	PHILLIPS PETROLEUM CO.	35.57833	-101.6228		0	7	
CASS CASS	O&G O&G	ATLANTA COMPRESSOR STATION LODI GAS PROCESSING PLANT	OCP#1035 CU#60742	TEXAS EASTERN PIPELINE CO. (PCB) RODESSA FIELD, 12 MILES S OF ATLANTA, TX	33.05187 32.90042	-94.07132 -94.14224	PCB TPH, BTEX	0 2	5 5	V2 V2
CHAMBERS	O&G	BARBERS HILL CRUDE OIL RELEASE	OCP#4177	SUNOCO PIPELINE, L.P.	29.8326	-94.885343	TPH, BTEX	1B	5	V2
CHAMBERS	0&G 0&G	* M. B. ENVIRONMENTAL, LLC	VCP#14008	SONOCO PIPELINE, L.P. SABINE ENVIRONMENTAL SERVICES, LLC	29.8326	-94.885343 -94.6947	CHLORIDES	0	5 4	V2 V2
CHAMBERS	0&G	STERLING, R.S. LEASE	OCP#14008	M.B. ENVIRONMENTAL SERVICES, LLC	29.8666	-94.6833	CHLORIDES CHLORIDE, NORM	2	4	V2 V2
CHAMBERS	O&G	TURTLE BAYOU SITE	BRP#1101	CHAMBERS-LIBERTY COUNTIES NAVIGATION DISTRICT	29.8333	-94.6708	BTEX, CHLORIDE	0	4 2B	V2 V2
CHAMBERS	O&G	WEST STORAGE BRINE POND 1 (PIT PERMIT NO. P005703)	OCP#4935	ENTERPRISE PRODUCTS TEXAS OP LP	29.851013	-94.905974	CHLORIDE	1B	5	V2
CHEROKEE	O&G	RUSK STATION	OCP#4064	CHEVRON ENVIRONMENTAL MANAGEMENT COMPANY	31.7025	-95.1486	TPH, BTEX	0	5	V2
COCHRAN	O&G	LEHMAN COMPRESSOR STATION	OCP#1611	OXY USA INC.	33.5483	-102.8214	ТРН	1D	4	V2
COKE	O&G	BRONTE CAPPS UNIT SALT WATER RELEASE	OCP#5051	MEMORIAL PRODUCTION OPERATIONS, LLC.	31.8698	-100.3125	TPH, BTEX, PAH, SVOCS, BA, HG, CHLORIDE	0	4	V2
COKE	O&G	JAMESON GAS PLANT	OCP#1553	WTG GAS PROCESSING, LP (FORMERLY DEVON GAS SERVICES, LP)	32.0487	-100.6823	TPH	1A	4	V2

COUNTY		ew Ases si	ITE NAME	FILE NUMBER	OPERATOR OR LOCATION	LAT	LONG	CONTAMINATION DESCRIPTION	ENF STATUS	ACTIVITY STATUS	ÓDATA QUALITY
COKE COKE	O&G O&G		MESON WELL COMPLAINT ENDKIRK OIL FIELD	OCP#3002 CU#60031	SUNOCO, INC. NONPOINT SOURCE INVESTIGATION &	32.0518 31.8502	-100.6756 -100.3866	TPH, BTEX CHLORIDE	1C 1B	4 4	V2 V2
COLORADO	O&G	FC	DRMER GROUND FLARE PIT, HOUSTON CENTRAL GAS PLANT	OCP#4968	REMEDIATION KINDER MORGAN, INC (FORMERLY KINDER MORGAN ENERGY PARTNERS, L.P.)	29.46972	-96.6222	TPH, BTEX, PAH, AS, BA, CHLORIDE	0	4	V2
COLORADO	O&G	KE	ENNETH OWENS PROPERTY FACILITY	OCP#4936	BOUNDARY VENTURES, INC.	29.550533	-96.458778	CHLORIDE, AS, BA	3	3	V2
COLORADO	O&G		EUENDORFF COMPLAINT	CU#64622	NORTH OF COLUMBUS	29.842556	-96.521294	CHLORIDE	1C	2B	V2
COMAL	O&G		EARNE PIPELINE RIGHT OF WAY	OCP#4833	CHEVRON ENVIRONMENTAL MANAGEMENT COMPANY	29.74369	-98.05136	TPH, BTEX	1D	4	V2
COMANCHE	O&G		OLDEN PEANUT FACILITY, ROUT 2 FM 1496, COMYN, TX	OCP#4816	EXXONMOBIL PIPELINE CO	32.0696	-98.4646	TPH, BTEX, PSH	1A	4	V2
COOKE	O&G	тс	DM DANGLEMYER COMPLAINT	CU#64790	DANGLE FIELD, 5 MILES SOUTH OF MUENSTER	33.579376	-97.356737	NATURAL GAS	2	3	V2
CRANE	O&G	BL	JTLER COMPLAINT	COMP#2793	LEA (SAN ANDRES) FIELD, 10 MILES WEST OF CRANE	31.41641	-102.534656	CHLORIDE	1C	2B	V2
CRANE	O&G		RANE STATION	OCP#1989	PLAINS MARKETING, L.P.	31.42434	-102.32729	TPH	0	5	V2
CRANE	O&G		ANDHILLS COMPRESSOR STATION	OCP#1456	KINDER MORGAN, INC	31.49306	-102.58028	TPH, BTEX, PAH, PSH	0	4	V2
CRANE	O&G		ANDHILLS FIELD FORMER GAS PLANT	OCP#1292	EXXONMOBIL CORP. (FORMERLY EXXON CO. USA)	31.4608	-102.6166	TPH, BTEX, GLYCOL	0	5	V2
CRANE	O&G		ANDHILLS GATHERING PIPELINE RELEASE	OCP#5078	PLAINS ALL AMERICAN PIPELINE	32.45363	-102.764214		1B	4	V2
CRANE	0&G		A. ESTES #100 WELL	OCP#2423	CHEVRONTEXACO EXPLORATION AND PRODUCTION, INC	31.4545	-102.76228	BTEX, CHLORIDE	2D	3	V2
CRANE CROCKETT	O&G O&G	PE		OCP#1842 OCP#2324	KINDER MORGAN, INC PLAINS PIPELINE L.P.	31.52472 30.8027	-102.44528 -101.8306	TPH, BTEX, PSH TPH	0 0	5 4	V2 V2
CROCKETT	O&G		12" PIPELINE) DUTHWEST OZONA GAS PLANT (7C-0022)	OCP#1210	DUKE ENERGY FIELD SERVICES (FORMERLY UPR)	30.4475	-101.4672	TPH, BTEX	0	4	V2
DAWSON	O&G	BF	REEDLOVE TO MUNGERVILLE #2 SITE, KLONDIKE, TX	OCP#2328	PLAINS ALL AMERICAN	32.56694	-101.93472	TPH, BTEX, PSH	0	5	V2
DEWITT	O&G		ROZIER TO H SISTERS - 6" GATHERING LINE RUPTURE	OCP#5029	BHP BILLITON	29.112682	-97.581128	PSH	1A	4	V2
DEWITT	O&G	DE	EWITT STATION CONDENSATE RELEASE	OCP#5139	KINDER MORGAN, INC.	29.065023	-97.368791	TPH, BTEX	0	4	V2
DEWITT	O&G		SISTERS 6" PIPELINE CONDENSATE RELEASE	OCP#5065	BHP BILLITON	29.09	-97.499444	TPH, BTEX, PSH, NATURAL GAS	0	4	V2
DEWITT	O&G		IMENHAUSER 6" PIPELINE CONDENSATE RELEASE	OCP#5066	BHP BILLITON	29.165163	-97.440332	PSH, TPH, BTEX	1B	5	V2
DEWITT DEWITT	O&G O&G		FEINMANN A1H 8-IN NATURAL GAS PL ERRYVILLE DEHYDRATOR STATION	OCP#5092 OCP#1169	BHP BILLITON SOUTHCROSS ENERGY (FORMERLY CROSS-	29.251788 29.1625	-97.300651 -97.0611	TPH, BTEX, PSH TPH, BTEX	1B 1A	3 4	V2 V2
DEWITT	O&G	ZE	ENGERLE #3 AND #4 BLOWOUT RESPONSE	OCP#3089	TEX ENERGY SERVICES) APACHE CORP.	28.980321	-97.289235	NATURAL GAS	2	4	V2
EASTLAND	O&G	CA	ARSON RANCH OIL SEEP	OCP#2179	CHEVRON ENVIRONMENTAL MANAGEMENT CO. (FORMERLY TEXAS CO.)	32.4994	-98.6539	ТРН	2	4	V2
EASTLAND	O&G		ANGER STATION	OCP#5000	MARATHON OIL CO	32.4364	-98.7164	TPH	0	3	V2
ECTOR	O&G		AST GOLDSMITH NATURAL GAS PLANT	OCP#1450	KINDER MORGAN	31.9904	-102.6175	TPH, BTEX, PSH, AMINE	0	4	V2
ECTOR	O&G		DRMER FOSTER NATURAL GAS PLANT	OCP#2452	AMERICAN CENTRAL GAS TECHNOLOGIES, INC.	31.8624	-102.4294	BTEX, PSH	0	4	V2
ECTOR	0&G			OCP#5074	MOMENTUM ENERGY CORPORATION (D.B.A. VIEJO ENERGY)	31.828985	-102.402593		1A 0	4	V2
ECTOR ECTOR	O&G O&G		CKNIGHT SECTIONS 7 & 8, BLOCK 41 ORTH COWDEN GAS PLANT	OCP#4969 OCP#1080	CHEVRON USA INC. APACHE CORPORATION (FORMERLY BP,	31.90091 32.0083	-102.32422 -102.51639	BTEX, CHLORIDE BTEX, PSH	0 0	4 5	V2 V2
ECTOR	O&G	~	DESSA PUMP STATION	OCP#5132	AMOCO) PHILLIPS 66 COMPANY	31.9514	-102.6048	TPH, BTEX	0	4	V2
ECTOR	O&G O&G			OCP#5132 OCP#5168	CENTURION PIPELINE, L.P.	31.9514 31.839612	-102.6048	TPH, BTEX TPH, BTEX, PSH, CHLORIDE	0 2C	4 2A	V2 V2
ECTOR	0&G 0&G		OUTH COWDEN UNIT TRACT 6 BATTERY	OCP#5168 OCP#4467	CONOCOPHILLIPS	31.7562833	-102.3223	CHLORIDE	20 10	2A 5	V2 V2
ECTOR	0&G		KL GAS PLANT	OCP#1656	SHELL WESTERN E & P	31.916693		TPH, BTEX	0	4	V2 V2
FISHER	O&G		ERCE WATER WELL COMPLAINT	CU#103764	UNIDENTIFIED	32.7544917	- 100.263441	PSH	2C	3	V2 V2
FORT BEND	O&G	F.	I. BOOTH LEASE (04099) THOMPSON FIELD	OCP#1691	DENBURY ONSHORE, LLC (FORMERLY EXXONMOBIL)	29.467079	7 -95.571055	BENZENE, CHLORIDE	0	4	V2
FORT BEND	O&G	FC	DRMER WELL NO. 6 SITE	OCP#5081	ATLAS OIL & GAS EXPLORATION, LLC	29.55758	-95.578869	TPH, BTEX, SVOCS	0	2B	V2
			ERITAGE COLONY DRIVE SITE	VCP#14003	LING FAMILY LIMITED PARTNERSHIP	29.55758	-95.57886	PSH, CHLORIDE	0	2D 4	V2 V2
							/0.0/000	OILONDE	<u> </u>	r .	· -
FORT BEND FORT BEND FORT BEND	O&G O&G		OWARD TRACT	VCP#15006	MERITAGE HOMES OF TEXAS, LLC	29.55665	-95.5905	CHLORIDE, AS	0	4	V2

COUNTY	DIVISION	NEW CASES	S SITE NAME	FILE NUMBER	OPERATOR OR LOCATION	LAT	LONG	CONTAMINATION DESCRIPTION	ENF STATUS	ACTIVITY STATUS	
FORT BEND FORT BEND	0&G 0&G	*	ROUEN RD CRUDE OIL RELEASE SEAWAY (S-1) FULSHEAR JUCTION RELEASE SITE	OCP#2620 VCP#14002	PLAINS MARKETING, L.P. BFH MINING, LTD.	29.5697 29.724917	-95.4744 -95.88417	TPH, PSH TPH, BTEX, PSH	0 0	5 4	V2 V2
FORT BEND	O&G		STE SEAWAY (S-1) FULSHEAR JUNCTION RELEASE	OCP#4841	ENTERPRISE CRUDE PIPELINE COMPANY	29.725	-95.8841	BTEX, PSH	0	4	V2
FORT BEND	O&G		SHOPS AT WOODCREEK	VCP#17001	SHOPS AT WOODCREEK, LTD.	29.76677	-95.83989	TPH, BTEX	1B	3	V2
FORT BEND	O&G	*	SUGAR LAND RANCH - SECTION 6 SLC	VCP#18002	HILLSBORO ESTATES LLC	29.5529	-95.5859	TPH, BTEX	1B	4	V3
FORT BEND	O&G		SUGAR LAND RANCH SECTION 6 EAST	VCP#16004	HILLSBORO ESTATES LLC	29.5529167	-95.584767	TPH, CHLORIDE	0	3	V2
FORT BEND	O&G		SUGAR LAND RANCH SECTION 6 WEST	VCP#16005	HILLSBORO ESTATES LLC	29.557067	-95.588067	TPH, CHLORIDE	0	3	V2
FRANKLIN	0&G		WINNSBORO STATION	OCP#3590	SHELL PIPELINE COMPANY LP	33.06389	-95.27	TPH, BTEX, PSH	4	4	V2 V2
FREESTONE	0&G		INGRAMS TRINITY UNIT, TPWD SITES 1 & 2	OCP#1663	SOUTHWEST OPERATING INC	31.9786	-96.0661	CHLORIDE	2	4	V2 V2
FRIO	O&G	*	LINK 8" PIPELINE RELEASE	OCP#5032	ETC TX PIPELINE, LTD, FORMERLY ENERGY TRANSFER COMPANY (FORMERLY REGENCY GAS, LLC)	28.732738	-99.324254	TPH, BTEX	0	6C	V2
FRIO	O&G		RECLAMATION PLANT-RIGGS SWD	CU#60276	1 MILE S PEARSALL	29.8699	-99.1015	TPH	5	4	V2
GAINES	O&G		ADAIR SAN ANDRES UNIT, WELL NO. 1208	OCP#4972	APACHE CORPORATION	32.9544	-102.2925	TPH, BTEX, CHLORIDE	0	2A	V2
GAINES	O&G		FLANAGAN CRUDE OIL PIPELINE RELEASE SITE	OCP#2428	EXXONMOBIL PIPELINE CO.	32.5492	-102.7041	TPH, BTEX	0	5	V2
GAINES	O&G		NORTH RILEY UNIT INJECTION WELL #104, #107, #289 BREAKOUT (API 42-165- 01027)	OCP#4989	CHEVRON USA INC.	32.6876	-102.8138	CHLORIDE	0	4	V2
GAINES	0&G		SEMINOLE TANK FARM RELEASE SITE AT 390 US HIGHWAY 385 SOUTH	OCP#1993	EXXONMOBIL CORPORATION	32.6885	-102.6501	TPH, BTEX, PSH	0	5	V2
GAINES	O&G		TOBE JOE PUMP 4-INCH (FORMERLY ANITA)	OCP#4946	PLAINS PIPELINE, LP	32.6579	-102.55754	TPH, BTEX	0	4	V2
GAINES	O&G		WARDSWELL DRAW NATURAL GAS DELINEATION PROJECT	OCP#5137	HESS CORPORATION	32.7312	-102.6937	NATURAL GAS	4	5	V2
GAINES	O&G		WOOD STATION-SEMINOLE, TX	OCP#1138	APACHE CORPORATION	32.756	-102.7195	TPH, BTEX, PSH	1A	5	V2
GALVESTON	O&G		APPROXIMATE 12.5 ACRE TRACT	VCP#15007	AFFINITY BAYVIEW I, LTD.	29.46461	-95.10526	CHLORIDE	0	4	V2
GALVESTON	O&G		DICKINSON INDEPENDENT SCHOOL DISTRICT	BRP#6001	DICKINSON INDEPENDENT SCHOOL DISTRICT	29.4424	-95.0346	CHLORIDE	0	2B	V2
GALVESTON	O&G	*	E.A. DEWITT FEE FORMER PIT AND TANK BATTERY (LEASE NO 05611)	OCP#5164	BP AMERICA PRODUCTION COMPANY	29.490838	-95.225137	TPH, BTEX, CHLORIDES	1B	3	V2
GALVESTON	O&G		LEAGUE CITY HISTORIC PITS	OCP#4970	CONOCO PHILLIPS	29.470736	-95.110444	TPH, BTEX, OTHER METALS, CHLORIDE	1C	3	V2
GARZA	O&G		DAVID BAEZA COMPLAINT	COMP#151	JUSTICEBURG, TEXAS	33.030745	-101.19857	CHLORIDE	2	2A	V2
GILLESPIE	0&G		FREDERICKSBURG PUMP STATION	OCP#1694	SHELL OIL PRODUCTS US (FORMERLY TEXAS-NEW MEXICO PIPE LINE)	30.2489	-99.1064	TPH, BTEX	0	4	V2
GLASSCOCK	O&G		BRUNSON TRENCH RELEASE	OCP#5058	PIONEER NATURAL RESOURCES	31.938725	-101.691069	TPH, BTEX	0	4	V2
GLASSCOCK	O&G		DRIVER SPRABERRY HISTORIC RELEASE	OCP#5148	PLAINS MARKETING, L.P.	31.9066	-101.7714	TPH, BTEX	0	4	V2
GOLIAD	O&G		MCCLELLAN WATER WELL COMPLAINT	CU#71688	WEST OF BETHKE RD. NEAR OILFIELD RD.	28.4565	-97.5112	CHLORIDE	5	3	V2
GRAY	O&G		LEFORS 10" CRUDE OIL PIPELINE (F.M.1321)	OCP#2327	PLAINS MARKETING, L.P.	35.42453	-100.72935	TPH, BTEX, PSH	0	4	V2
GRAY	0&G		LEFORS PLANT (T4 NO. 00109) NEED R3 NO	OCP#4010	ENERGY TRANSFER (FORMERLY REGENCY, EAGLE ROCK FIELD SERVICES)	35.43162	-100.76257	TPH, BTEX, PSH	0	4	V2
GRAY	O&G	*	MATT HINTON COMPLAINT	CU#61755	UNIDENTIFIED	35.48995	-100.941	BTEX	1C	2A	V3
GREGG	O&G		DOUGLAS FEE SWD	OCP#3899	KEY ENERGY SERVICES, INC.	32.430093	-94.938062	BTEX, VOCS, BA, CHLORIDE	0	4	V2
GREGG	0&G		EAST TEXAS GAS PLANT/JOHN MCCLENDON WATER WELL	OCP#5041	EXXONMOBIL (FORMERLY MOBIL PRODUCING TX & NM INC.)	32.4478	-94.8946	BENZENE	1C	1	V2
GREGG	O&G		FORMER GLADEWATER NATURAL GAS PROCESSING PLANT	OCP#4441	CHEVRON U.S.A. INC.	32.555702	-94.89625	TPH, BTEX, PSH	0	5	V2
GREGG	0&G		FORMER GREGG-TEX NATURAL GAS PROCESSING PLANT	OCP#4440	CHEVRON U.S.A. INC.	32.576944	-94.825278	TPH, BTEX, PSH, AS	0	5	V2
GREGG	O&G		FORMER SPEAR GAS PROCESSING PLANT	OCP#3304	CHEVRON U.S.A. INC.	32.37883	-94.88738	CHLORIDE, AS	0	5	V2
GREGG	0&G		WILLOW SPRINGS FACILITY	OCP#1172	XTO ENERGY (FORMERLY CROSS TIMBERS OPERATING CO.)	32.48111	-94.78	BTEX	0	4	V2
GREGG	O&G		WILLOW SPRINGS GAS DEHYDRATOR PLANT	OCP#4281	GULF SOUTH PIPELINE COMPANY, LP	32.515548	-94.771731	TPH, BTEX	0	5	V2
GREGG	O&G		ANDERSON COLLECTION CENTER PIT	OCP#5125	EAST TEXAS SALTWATER DISPOSAL	32.49504	-94.854498	BTEX, CHLORIDE	1C	4	V1
GUADALUPE	O&G		SAN MARCOS SEEP	OCP#1390	EXXONMOBIL CORPORATION	29.69694	-97.74361	TPH, CHLORIDE	5	5	V2
HARDEMAN	O&G		HARDEMAN GATHERING THRASH PIPELINE	OCP#4971	PLAINS MARKETING, LP	34.3566	-99.5603	TPH, BTEX, PSH	0	5	V2
HARDEMAN	O&G		HARDEMAN NORTH PIPELINE	OCP#3038	PLAINS ALL AMERICAN	34.3719	-99.57	TPH, BTEX, PSH	0	4	V2
HARDIN	O&G		SILSBEE GAS PLANT	OCP#1987	BP AMERICA PRODUCTION COMPANY	30.4411	-94.1671	BENZENE, AS, BA	0	3	V2
HARRIS	O&G			VCP#14009	CHANCELLOR INTERESTS, LP	29.670983	-95.417225	CHLORIDE, AS, BA	0	4	V2
HARRIS	O&G		11 ACRE FANNIN PROPERTY	VCP#70009	FANNIN 11-A	29.6626	-95.4025	CHLORIDE, AS	0	3	V2
HARRIS	O&G	*	412 MOONSHINE HILL RD	OCP#5130	SHELL OIL COMPANY	30.005132	-95.233771	TPH, CHLORIDE, PB, AS, CR	1B	3	V2
					RRC - 6						

COUNTY	DIVISION	NEW CASES	S SITE NAME	FILE NUMBER	OPERATOR OR LOCATION	LAT	LONG	CONTAMINATION DESCRIPTION	ENF STATUS	ACTIVITY STATUS	
HARRIS	O&G		BEN PETRICH LEASE (SHERMAN TRACT)	OCP#3049	EXXONMOBIL (FORMERLY HUMBLE OIL AND REFINING)	30.07383	-95.66008	TPH, CHLORIDE	0	4	V2
HARRIS HARRIS	0&G 0&G		BOUDREAUX/HOFFMAN ESTATES, TOMBALL BUFFALO POINTE - C-1	OCP#1861 VCP#17008	EXXONMOBIL REFINING & SUPPLY CO. BOARD OF REGENTS OF THE UNIVERSITY	30.05264 29.666028	-95.63693 -95.421167	BENZENE, CHLORIDE CHLORIDE	2 0	6C 3	V3 V2
HARRIS	O&G		BUFFALO POINTE - TRACT A AND TRACT A-1	VCP#17006	OF TEXAS SYSTEM BOARD OF REGENTS OF THE UNIVERSITY	29.667472	-95.428944	CHLORIDE	0	3	V2
HARRIS	O&G		BUFFALO POINTE - TRACT C- SOUTH	VCP#17005	OF TEXAS SYSTEM BOARD OF REGENTS OF THE UNIVERSITY	29.663667	-95.425056	CHLORIDE	1	3	V2
HARRIS	O&G		BUFFALO POINTE - TRACT D	VCP#17007	OF TEXAS SYSTEM BOARD OF REGENTS OF THE UNIVERSITY	29.665861	-95.417972	CHLORIDE	0	3	V2
HARRIS	O&G		BUFFALO POINTE TRACT B	VCP#17002	OF TEXAS SYSTEM THE UNIVERSITY OF TEXAS SYSTEM BOARD	29.66206	-95.427693	TPH, AS, BA, PB, SE,	0	3	V2
HARRIS	O&G		DEEP WATER-SOUTH HOUSTON ROW-WEST COLUMBIA RELEASE	VCP#14004	OF REGENTS CENTERPOINT ENERGY HOUSTON ELECTRIC LLC	29.715825	-95.22167	CHLORIDE TPH, BTEX. PSH	0	4	V2
HARRIS	O&G		EHRHARDT TANK BATTERY	OCP#4399	BRAMMER ENGINEERING, CATHEXIS, (FORMERLY EOG RESOURCES, INC)	29.989981	-95.454034	TPH, BTEX	0	5	V2
HARRIS	O&G		FORMER STEVE SIMON COMPLAINT, 97 ISAACKS RD SITE	OCP#2538	CHEVRON	29.99306	-95.25833	CHLORIDE	1C	4	V2
HARRIS	O&G		FORMER SUN HUMBLE PITS SITE (HUMBLE, TX) (RRC ORDER SITE)	OCP#1064	SUNOCO INC.	29.96306	-95.25694	TPH, PSH	3	4	V2
HARRIS	O&G		GOOSE CREEK	CU#63587	SIMMS-SWEET LEASE, BAYTOWN CITY LIMITS	29.7128	-94.9812	ТРН	1A	3	V2
HARRIS HARRIS	O&G O&G		HULDA MARTENS LEASE ISAACKS RD PROPERTIES, WESTERN VACANT LOT	OCP#1063 OCP#4820	TORTUGA OPERATING CO. CHEVRON ENVIRONMENTAL MANAGEMENT COMPANY	30.08288 29.99367	-95.649408 -95.260716	CHLORIDE CHLORIDE	2 1C	3 4	V2 V2
HARRIS	O&G		JJ SWEENEY LEASE WELL #1	VCP#11003	CALDWELL COMPANIES	29.9174	-95.69487	TPH, BTEX	0	6C	E,Q,V2
HARRIS	O&G	*	JLC 11755 W LITTLE YORK RD LLC	VCP#18001	JLC 11755 W LITTLE YORK RD LLC	29.865525	-95.584969	BA, CHLORIDE	0	4	V2
HARRIS	O&G		KINGS RIVER DEVELOPMENT SITE	OCP#1069	FRIENDSWOOD LAND DEVELOPMENT	30.011841	-95.171002	TPH, BENZENE	1C	5	V2
HARRIS	O&G		KMIEC TRACT EAST 25.25 ACRES TR 2D; ABST 372 J M HOOPER	OCP#4277	EXXONMOBIL CORPORATION	30.0726	-95.6546	CHLORIDE	0	4	V2
HARRIS	O&G		KMIEC TRACT WEST TR 2; 25.20 ACRES, ABST 372 J M HOOPER	OCP#4278	EXXONMOBIL CORPORATION	30.0726	-95.6527	CHLORIDE	0	4	V2
HARRIS	O&G		MEMORIAL GLEN SUBDIVISION (RRC ORDER SITE)	OCP#1680	CHEVRONTEXACO, INC.	29.98389	-95.25528	TPH, BA, CHLORIDE	1B	4	V2
HARRIS	O&G	*	MILAGRO DEHYDRATOR STATION	VCP#16002	MISCHER INVESTMENTS, INC	29.926204	-95.717681	TPH, BTEX	0	5	V2
HARRIS	O&G		MULTIPLE DESCENDANTS OF E.R. TAYLOR	BRP#5003	MULTIPLE DESCENDANTS OF E.R. TAYLOR	29.6446	-95.4023	TPH, BTEX, CHLORIDE	0	5	V2
HARRIS	0&G	*	OTH-13 PIPELINE CRUDE OIL RELEASE, T4- 08571	OCP#5171	ENTERPRISE HOUSTON SHIP CHANNEL, LP	29.706966	-95.238295	TPH, BTEX	1B	4	V2
HARRIS	O&G		PETRICH TRACT, 27.5 ACRE TELGE RD. TOMBALL TEXAS	OCP#4275	EXXONMOBIL CORPORATION	30.07266	-95.6602	CHLORIDE	0	4	V2
HARRIS	0&G		SCHMIDL-BROOKS #1, CROSBY BLOWOUT CRATER	OCP#2433	LOUISIANA GAS DEVELOPMENT CORPORATION	29.8869	-95.0152	BTEX, NATURAL GAS	2	4	V2
HARRIS HARRIS	O&G O&G		SCHNEIDER TRACT, TELGE ROAD SHAW STREET CRUDE OIL RELEASE (W	OCP#4402 OCP/VCP#4953/	EXXONMOBIL CORPORATION SHELL PIPELINE COMPANY LP	30.070421 29.71611	-95.659123 -95.221958	CHLORIDE, BA TPH, BTEX, PSH	0 0	4 4	V2 V2
HARRIS	O&G		COLUMBIA 16" TRANSMISSION PIPELINE) SNYDER LEASE TRACT- 27.5 ACRES, TELGE RD. TEXAS	14004 OCP#4276	EXXONMOBIL CORPORATION	30.07156	-95.65931	CHLORIDE	0	4	V2
HARRIS	O&G	*	SOWELL ATASCOCITA	VCP#18005	SOWELL INTEREST - ATASCOCITA, L.P.	29.97198	-95.23096	TPH, CHLORIDE	0	4	V2
HARRIS	0&G		THOMPSON, E.P.	CU#60145	HUMBLE FIELD, HIGGINS LEASE	29.9932	-95.241	TPH, PSH, CHLORIDE	5	5	V2
HARRIS	0&G		WHITE DEER LANE	OCP#2174	CHEVRON (FORMERLY TEXACO E&P, INC)	30.01917	-95.2225	TPH, BTEX, PSH	0	4	V2 V2
HARRIS	0&G		WILSON ROAD SITE (RRC ORDER SITE)	OCP#1685	CHEVRONTEXACO, INC.	29.97333	-95.25083	TPH, PSH	3	4	V2
HARRISON	O&G		EXCO RUDD NO. 33 AND J.M. BRYSON SALTWATER FACILITY	OCP#4686	EXCO RESOURCES, INC.	32.46015	-94.059261	BENZENE, CHLORIDE	0	5	V2
HARRISON	O&G		MILLER WATER WELL COMPLAINT	CU#75403	LONGWOOD FIELD	32.5314	-94.0467	CHLORIDE, PH	5	3	V2
HARRISON	O&G		RAY H. EUBANKS #1 SWD FACILITY	OCP#1171	XTO ENERGY (FORMERLY CROSS TIMBERS OPERATING CO.)	32.56194	-94.66861	BTEX	0	4	V2
HEMPHILL	O&G		LORA COMPRESSOR STATION (T4 04193)	OCP#2439	ENERGY TRANSFER (FORMERLY REGENCY, EAGLE ROCK FIELD SERVICES)	35.7362	-100.45142	TPH, BTEX, PSH	0	4	V2
HEMPHILL	O&G		WILLIAMS HOBART RANCH GAS PLANT	OCP#2211	WILLIAMS ENERGY SERVICES (FORMERLY ENBRIDGE PIPELINES - TEXAS GATHERING)	35.74799	-100.3979	BTEX	0	5	V2
HENDERSON	O&G	*	GRUBBS WATER WELL	OCP#5161	HUNT (FORMERLY VANGUARD OPERATING L.L.C.)	32.080947	-95.553634	CHLORIDE	2C	2A	V2
					RRC - 7						

COUNTY	DIVISION	NEW CASES	S SITE NAME	FILE NUMBER	OPERATOR OR LOCATION	LAT	LONG	CONTAMINATION DESCRIPTION	ENF STATUS	ACTIVITY STATUS	OATA
HIDALGO	O&G	*	A.E. GUERRA 104 FLOWLINE RELEASE	OCP#5165	HILCORP ENERGY COMPANY	26.57404	-98.23136	BTEX	0	5	V2
HIDALGO	O&G	*	EAST MCCOOK CENTRAL FACILITY, PIT PERMIT	OCP#5026	SHELL EXPLORATION AND PRODUCTION CO.	26.468892	-98.381008	TPH, BTEX	0	3	V2
HIDALGO	O&G	*	FORMER SHELL GAS WELL (1401 N. 16TH ST. MCALLEN)	OCP#5159	SHELL EXPLORATION AND PRODUCTION	26.217723	-98.235077	CHLORIDE, TDS, AS	0	6C	V2
HIDALGO	O&G		GANAWAY FACILITY	OCP#5008	MO-VAC SERVICE CO., INC.	26.38394	-98.29732	CHLORIDE	2	2A	V2
HIDALGO	O&G		HAMMAN COMPRESSOR STATION	OCP#5045	HILCORP ENERGY COMPANY (FORMERLY NEWFIELD EXPLORATION COMPANY)	26.44682	-98.28924	TPH, BTEX, PSH	0	4	V2
HIDALGO	O&G		MCALLEN RANCH	OCP#2613	HILCORP (FORMERLY FOREST OIL PRODUCTION)	26.60222	-98.26583	BENZENE, OTHER METALS	0	4	V2
HIDALGO	O&G		MONTE CHRISTO FI JOHNSON	OCP#4286	HILCORP ENERGY COMPANY (FORMERLY NEWFIELD EXPLORATION COMPANY, EXXONMOBIL)	26.463	-98.319	TPH, BENZENE, PSH, CHLORIDE	0	4	V2
HIDALGO	O&G		SHELL MCALLEN STATION (FORMER COASTAL STATES CRUDE GATHERING CO)	OCP#1837	KINDERMORGAN (FORMERLY EL PASO MERCHANT ENERGY-PETROLEUM CORP)	26.62167	-98.3169	TPH, BTEX, PSH	0	4	V2
HIDALGO	O&G		WARD FACILITY	OCP#4398	OCCIDENTAL (FORMERLY SHELL EXPLORATION & PRODUCTION)	26.202556	-98.205483	TPH, BTEX	0	3	V2
HIDALGO	O&G	*	SHOEMAKE, E.C., ET AL	CU#107043	WHITESANDS OPERATING, LLC	26.187738	-98.186536	PSH, MTBE, BTEX, TPH	0	2A	V2
HOCKLEY	O&G		BILLY CARTER COMPLAINT	COMP#4875	SUNDOWN NORTHWEST	33.40629	-102.44553	CHLORIDE	1C	1B	V2
HOCKLEY	O&G	*	ELLWOOD "A" LEASE (06169), WELL NO. 50W	OCP#5189	APACHE CORPORATION	33.639811		BTEX, CHLORIDE, TDS, LI, RA, SR, V	1C	4	V2
HOCKLEY	O&G		FARRIS SWD WELL FAILURE	OCP#4988	CHEVRON USA INC.	33.4403	-102.5238	TPH, BENZENE, CHLORIDE	0	4	V2
HOCKLEY	0&G		LEVELLAND GAS PLANT	OCP#1120	OXY PERMIAN LTD. (FORMERLY AMOCO PRODUCTION CO.)	33.5938	-102.4321	BTEX, CHLORIDE	0	5	V2
HOCKLEY	O&G		MALLET RANCH PIPELINE RELEASE	OCP#1556	CONOCOPHILLIPS (FORMERLY EXXONMOBIL, MOBIL E & P)	33.46806	-102.5944	ТРН	0	3	V2
HOCKLEY	O&G	*	RATLIFF SITE	OCP#5118	CHEVRON USA INC.	33.4237	-102.4731	CHLORIDE	0	4	V2
HOCKLEY	0&G	^	SCATES RESIDENCE WATER WELL COMPLAINT	OCP#5156		33.480246	-102.488296	BTEX, CHLORIDES	2C	2	V2
HOCKLEY	0&G		SLAUGHTER GAS PLANT	OCP#1121	OXY PERMIAN LTD. (FORMERLY AMOCO PRODUCTION CO.)	33.4697	-102.5592	TPH, BTEX	0	5	V2
HOOD	O&G	*		OCP#5150	EAGLERIDGE OPERATING, LLC	32.5195	-97.8485	TPH, BTEX, PSH, CHLORIDES	2C	4	V2
HOOD HOUSTON	O&G O&G		TOLAR PLANT EVAPORATION PIT, NAVARRO CROSSING FEE PROPERTY NOS. 95892/107580	OCP#3067 OCP#4458	DCP MIDSTREAM, LLC EXXONMOBIL CORPORATION	32.3433 31.435408	-97.8883 -95.70905	BENZENE CHLORIDE	0 0	4 4	V2 V2
HOUSTON	O&G		FORMER NAVARRO CROSSING SALTWATER STATION	OCP#3598	EXXONMOBIL CORPORATION	31.439696	-95.693506	BENZENE, PSH, AS	0	4	V2
HOWARD	O&G		ANDERSON SEEP	CU#64747	VEALMOOR FIELD	32.5121	-101.5856	BENZENE, CHLORIDE	1C	3	V2
HOWARD	O&G		HAMBY COMPLAINT	COMP#3015	6 MILES SOUTH OF I-20 ON SNYDER FIELD ROAD	32.22636	-101.23865	CHLORIDE	1C	2B	V3
HOWARD	O&G		HODNETT COMPLAINT (SFCU SITE)	CU#64754	2 MILES N OF VINCENT	32.49768	-101.2235	TPH	1C	5	V2
HOWARD	0&G		MCGREGOR ROAD FORMER PUMP STATION	OCP#2048	ONEOK (FORMERLY CHEVRON PIPE LINE COMPANY)	32.26028	-101.2761	TPH, BTEX, PSH	1C	2A	V2
HOWARD HOWARD	0&G 0&G		MCGREGOR ROAD SITE (COAHOMA AREA) O'DANIEL SEEP DRAINAGE ABATEMENT	OCP#1412 OCP#3095	FINA PIPELINE (COSDEN) MERIT ENERGY CO.	32.29889 32.2303	-101.2828 -101.2316	TPH CHLORIDE	0 1C	5	V2 V2
HOWARD	O&G		O'DANIEL SEEP DRAINAGE ABATEMENT TRENCH O'DANIEL SEEP RECOVERY SYSTEM	OCP#3095	LINN OPERATING, INC.	32.2303	-101.2316	BENZENE	1C 1A	4	V2 V2
HOWARD	0&G 0&G		O'RYAN SEEP	CU#64753	EAST HOWARD (IATAN) FIELD	32.23277	-101.2528	CHLORIDE	1A 1B	4 3	V2 V2
HOWARD	0&G		PHARAOH SEEP	CU#64752	EAST HOWARD (IATAN) FIELD	32.2742	-101.2464	BENZENE, CHLORIDE	1B	3	V2 V2
HOWARD	O&G		RANKIN SEEP	OCP#1880	MERIT ENERGY COMPANY (FORMERLY ANADARKO PETROLEUM CORP.)	32.2283	-101.2147	TPH, BENZENE, CHLORIDE	1A	5	V2
HOWARD	O&G		SNYDER FIELD SEEPS (SAHARA OPERATING CO.)	OCP#4174	SAHARA OPERATING COMPANY	32.2355	-101.2377	CHLORIDE	1C	4	V2
HOWARD	O&G		SNYDER FIELD SEEPS (WALSH & WATTS)	OCP#4173	WALSH AND WATTS, INC.	32.2327	-101.2395	CHLORIDE	1C	4	V2
HOWARD	O&G		SNYDER RUNDOWN	OCP#4964	PLAINS MARKETING L.P.	32.228458	-101.21495	TPH, BTEX, PSH	0	4	V2
HUTCHINSON	O&G	*	BORGER FACILITY (LEASE # P002561)	OCP#5154	PHILLIPS 66 PIPELINE, LLC	35.724075	-101.429275	CHLORIDE	0	4	V2
HUTCHINSON	O&G		CONOCO PHILLIPS JOHNSON TANK FARM	PIT#2561	CONOCO PHILLIPS COMPANY	35.7222	-101.4289	CHLORIDE	1B	3	V2
HUTCHINSON HUTCHINSON	0&G			OCP#5056 VCP#40014	KAT ENERGY CORP.	35.66113	-101.44266	TPH, BTEX, PSH TPH, BTEX, PSH	0	4	V2 V2
HUTCHINSON	0&G 0&G		PANHANDLE FIELD COMPRESSOR NO. 06 PATTON CREEK SITE	OCP#1430	PIONEER NATURAL RESOURCES USA, INC PHILLLIPS 66 COMPANY/GPM GAS CORP.	35.6322 35.69806	-101.6203 -101.38194	TPH, BTEX, PSH TPH	0	4 5	V2 V2
HUTCHINSON	0&G 0&G		SEC.89. BLK. Z, GC&SF RR SURVEY	CU#60331	C & C OIL PRODUCERS, HILL (01257) LEASE	35.7802	-101.38194	CHLORIDE	1A	4	V2 V2
JACK	0&G		C-18 LINE RELEASE (R14-177)	OCP#5083	ENTERPRISE CRUDE PIPELINE LLC	33.29701	-97.95649	TPH, BTEX	0	4	V2 V2

COUNTY	DIVISION	NEW CASES	S SITE NAME	FILE NUMBER	OPERATOR OR LOCATION	LAT	LONG	CONTAMINATION DESCRIPTION	ENF STATUS	ACTIVITY STATUS	Y DATA QUALITY
JACKSON	O&G		EDNA COMPRESSOR STATION - SOUTH LOCATION	OCP#4279	GULF SOUTH PIPELINE COMPANY, 4909 FM 1822	28.9123	-96.6274	TPH, BTEX, VOCS, NATURAL GAS	0	4	V2
JEFFERSON	O&G		BEAUMONT MARINE WEST, FORMERLY OILTANKING OPTION, SPINDLETOP FIELD	OCP#1432	ENTERPRISE PRODUCTS OPERATING LLC (FORMERLY OILTANKING BEAUMONT)	30.02167	-94.03917	PSH	1C	5	V2
JEFFERSON	O&G		BIG HILL BRINE PITS	OCP#1037	CHEVRON (FORMERLY UNOCAL)	29.7575	-94.24472	CHLORIDE	0	4	V2
JEFFERSON	O&G		CORDTS COMPLAINT, PL RELEASE, TEXAS HIGHWAY 347/MCFADDEN CREEK	OCP#1879	ATLANTIC RICHFIELD (A BP AFFILIATED COMPANY)	30.01639	-94.03944	PSH	1C	5	V2
JEFFERSON	O&G		SABINE DOCK LINES AOC 1	OCP#3032	MARATHON PETROLEUM COMPANY, LLC	29.7263	-93.90001	TPH, BTEX, PAH, TDS	0	4	V2
JEFFERSON	O&G	*	SABINE DOCK LINES AOC 11, 12	OCP#5117	MARATHON PETROLEUM COMPANY, LLC	29.7388	-93.8907	PSH	1B	4	V2
JEFFERSON	O&G		SABINE DOCK LINES AOC 7	OCP#5114	MARATHON PETROLEUM COMPANY, LLC	29.7319	-93.8955	TPH, BTEX	0	5	V2
JEFFERSON	O&G		SABINE DOCK LINES AOC 8	OCP#5115	MARATHON PETROLEUM COMPANY, LLC	29.7329	-93.8948	TPH, BTEX, PAH	0	3	V2
JEFFERSON	O&G		SABINE DOCK LINES AOC 9 AND 10	OCP#5116	MARATHON PETROLEUM COMPANY, LLC	29.735	-93.8933	TPH, BTEX, PAH	0	3	V2
JIM HOGG	O&G		AGUA NUEVA	OCP#2483	ENTERPRISE	26.933561	-98.583519	TPH, BTEX, PSH	0	4	V2
JIM WELLS	O&G		CANALES LEASE /LA CABRA RANCH (PIPELINE RELEASE, ZONE F GW CONTAMINATION)	OCP#2321	JETTA OPERATING COMPANY INC. (FORMERLY TRIAD ENERGY CORPORATION)	27.3866	-98.093101	BTEX, CHLORIDE	1C	4	V2
JIM WELLS	O&G		COMPRESSOR STATION #719	OCP#1829	DCP MIDSTREAM (FORMERLY DUKE ENERGY)	27.68722	-97.94194	TPH, BTEX, PSH	0	4	V2
JIM WELLS	O&G		ECO MUD DISPOSAL ENFORCEMENT DOCKET 04-0275496	OCP#5007	ECO MUD DISPOSAL	27.58608	-98.11304	TPH, BTEX, VOCS, SVOCS, CHLORIDE	0	3	V2
JIM WELLS	O&G		KING RANCH WEST STRATTON COMPRESSOR STATION	OCP#4916	EXXONMOBIL CORPORATION	27.6813	-97.9491	TPH, BTEX, OTHER METALS	0	5	V2
JIM WELLS	O&G		LA GLORIA GAS PLANT	OCP#1554	EXXONMOBIL (FORMERLY MOBIL NATURAL GAS INC.)	27.27583	-98.15488	TPH, BTEX, PSH, OTHER METALS	0	4	V2
JIM WELLS	O&G	*	SEELIGSON #2 TRUNK STATION	OCP#5177	FLINT HILLS RESOURCES, LC (FORMERLY KOCH PIPELINE COMPANY)	27.405455	-98.103823	TPH, BTEX	2B	4	V2
JIM WELLS	O&G		SEELIGSON MOBIL GAS PLANT	OCP#1555	EXXONMOBIL (FORMERLY MOBIL NATURAL GAS INC.)	27.410189	-98.113107	TPH, BTEX, PSH, OTHER METALS	0	4	V2
JIM WELLS	O&G		ZELAYA RANCH	OCP#5011	LOGAS ENERGY, LLC	27.265792	-98.179621	BTEX, CHLORIDE	0	3	V2
JONES	O&G		HAWLEY PIPELINE RELEASE	OCP#5106	SUNOCO LOGISTICS, L.P.	32.627112	-99.756131	TPH, BTEX	0	3	V2
JONES	O&G		HAWLEY-TO-HAMLIN 8 INCH PIPELINE RELEASE (EUGENE GRIFFITH)	OCP#2042	SUNOCO PIPELINE L.P.	32.631791	-99.881961	ТРН	0	4	V2
JONES	O&G		HOLLINGSWORTH PROPERTY	COMP#8230	5 MILES NORTH OF TRENT	32.5469	-100.0979	CHLORIDE	3	2A	V2
JONES	O&G		VINSON SITE. PROPERTY, MERKEL, TX	OCP#1761	CHEVRON (UNOCAL)	32.5568	-100.001	TPH	2	5	V2
KARNES	O&G		BEAM-MEYER TRUNKLINE RELEASE, LEASE NO. 09876	OCP#5087	MARATHON OIL EF LLC	28.837712	-98.039985	TPH, BTEX	0	4	V2
KARNES	O&G		MAURER MCFARLAND UNIT LEASE RELEASE	OCP#5141	MARATHON OIL EF LLC	28.90483	-98.021074	TPH, BTEX	1D	5	V2
KARNES	O&G		OPIELA COMPLAINT	OCP#4975	BLACKBRUSH OIL AND GAS, LLC	29.02712	-97.85914	CHLORIDE	1C	4	V2
KENEDY	O&G		EL PAISTLE #2 PRIMARY SEPARATOR STATION	OCP#5021	EXXONMOBIL CORPORATION	27.153	-97.7438	TPH, BTEX	0	5	V2
KENEDY	O&G		EL PAISTLE FIELD SEPTEMBER 2010 PIPELINE RELEASE	OCP#4582	EXXONMOBIL CORPORATION	27.164194	-97.758472	TPH, PSH	0	3	V2
KENEDY	O&G		EL PAISTLE J SEPARATION STATION	OCP#5020	EXXONMOBIL CORPORATION	27.15375	-97.7091	TPH, BTEX, PSH	0	4	V2
KENEDY	O&G		KING RANCH STILLMAN COMPRESSOR STATION	OCP#4911	EXXONMOBIL CORPORATION	26.6931	-97.9415	TPH, BTEX, OTHER METALS	0	5	V2
KENEDY	O&G		KING RANCH STILLMAN REMOTE 5	OCP#4925	EXXONMOBIL CORPORATION	26.6136	-97.9131	TPH, BTEX, OTHER METALS, CHLORIDE	0	5	V2
KENEDY	O&G		MIFFLIN SEPARATOR STATION	OCP#5022	EXXONMOBIL CORPORATION	27.1019	-97.7848	BTEX	0	4	V2
KENEDY	O&G		RITA #75 REMOTE HEADER	OCP#5024	EXXONMOBIL CORPORATION	26.9895	-97.8562	TPH, BTEX	0	5	V2
KENEDY	O&G		RITA COMPRESSOR STATION	OCP#5023	EXXONMOBIL CORPORATION	27.000361	-97.880917	TPH, BTEX	0	3	V2
KENEDY	O&G		RITA TANK BATTERY	OCP#5019	EXXONMOBIL CORPORATION	26.9953	-97.8715	TPH, BTEX	0	5	V2
KENEDY	O&G		SARITA COMPRESSOR STATION	OCP#4453	EXXONMOBIL CORPORATION	27.2522	-97.7353	TPH, BTEX, CHLORIDE	0	3	V2
KENEDY	O&G		SKE "B" CTB	OCP#4812	NEWFIELD EXPLORATION COMPANY	27.2485	-97.7246	TPH, BENZENE	0	3	V2
KLEBERG	O&G		KING RANCH - TRANQUITAS LAKE DAM AREA		EXXONMOBIL CORPORATION	27.5517	-97.9283	TPH	0	4	V2
KLEBERG	O&G		KING RANCH ALAZAN 205/207 (#3)	OCP#4921	EXXONMOBIL CORPORATION	27.4657	-97.6087	TPH, BTEX, OTHER METALS, CHLORIDE	0	5	V2
KLEBERG	O&G		KING RANCH ALAZAN 465 STATION	OCP#4900	EXXONMOBIL CORPORATION	27.39097	-97.56337	TPH, BTEX, OTHER METALS	0	5	V2
KLEBERG	O&G		KING RANCH ALAZAN CENTRAL TANK BATTERY	OCP#4585	EXXONMOBIL CORPORATION	27.4559	-97.5973	TPH, BENZENE, PSH, CHLORIDE	0	3	V2
KLEBERG	O&G		KING RANCH ALAZAN EAST REMOTE	OCP#4922	EXXONMOBIL CORPORATION	27.4575	-97.5942	TPH, BTEX, OTHER METALS, CHLORIDE	0	5	V2
KLEBERG	O&G		KING RANCH BORREGOS 10 INCH OOS GATHERING LINE	OCP#4924	EXXONMOBIL CORPORATION	27.4843	-98.0253	TPH, BTEX, OTHER METALS, CHLORIDE	0	5	V2

COUNTY	DIVISION	NEW CASES SITE NAME	FILE NUMBER	OPERATOR OR LOCATION	LAT	LONG	CONTAMINATION DESCRIPTION	ENF STATUS	ACTIVITY STATUS	
KLEBERG	O&G	KING RANCH BORREGOS CENTRAL METER	OCP#4901	EXXONMOBIL CORPORATION	27.4951	-98.0129	TPH, BTEX, OTHER METALS	0	5	V2
KLEBERG	O&G	STATION KING RANCH BORREGOS CENTRAL TANK BATTERY	OCP#4902	EXXONMOBIL CORPORATION	27.4966	-98.0061	TPH, BTEX, OTHER METALS	0	5	V2
KLEBERG KLEBERG	O&G O&G	* KING RANCH BORREGOS E-148 KING RANCH BORREGOS ME-54 REMOTE	OCP#5157 OCP#4919	EXXONMOBIL OIL CORPORATION EXXONMOBIL CORPORATION	27.430529 27.4313	-97.960761 -97.9595	TPH TPH, BTEX, HG, CHLORIDE	0 0	5 5	V2 V2
KLEBERG	O&G	HEADER STATION KING RANCH BORREGOS NORTH METER STATION	OCP#4903	EXXONMOBIL CORPORATION	27.5179	-97.9969	TPH, BTEX, OTHER METALS	0	5	V2
KLEBERG	O&G	KING RANCH BORREGOS SOUTH COMPRESSOR FACILITY	OCP#4904	EXXONMOBIL CORPORATION	27.4798	-98.0088	TPH, BTEX, OTHER METALS	0	5	V2
KLEBERG	O&G	KING RANCH BORREGOS SOUTHWEST COMPRESSOR STATION	OCP#4905	EXXONMOBIL CORPORATION	27.4872	-98.0439	TPH, BTEX, OTHER METALS	0	5	V2
KLEBERG	O&G	KING RANCH BORREGOS TANK BATTERY	OCP#4906	EXXONMOBIL CORPORATION	27.4726	-97.9743	TPH, BTEX, OTHER METALS	0	5	V2
KLEBERG	O&G	KING RANCH BORREGOS WEST COMPRESSOR STATION	OCP#4907	EXXONMOBIL CORPORATION	27.5094	-98.0234	TPH, BTEX, OTHER METALS	0	5	V2
KLEBERG	O&G	KING RANCH CANELO BOA	OCP#4908	EXXONMOBIL CORPORATION	27.2991	-97.9841	TPH, BTEX, OTHER METALS	0	5	V2
KLEBERG	O&G	KING RANCH GAS PLANT	OCP#4809	ENERGY TRANSFER COMPANY (FORMERLY EXXONMOBIL PRODUCTION COMPANY)	27.4685	-98.0558	TPH, BENZENE, CHLORIDE	0	3	V2
KLEBERG	O&G	KING RANCH MADERO 8 RELEASE	OCP#4923	EXXONMOBIL CORPORATION	27.4586	-97.6138	TPH, BTEX, OTHER METALS, CHLORIDE	0	5	V2
KLEBERG	O&G	KING RANCH MADERO METER STATION	OCP#4930	EXXONMOBIL CORPORATION	27.4635	-97.6348	TPH, BTEX, OTHER METALS, CHLORIDE	0	5	V2
KLEBERG	O&G	KING RANCH SEELIGSON CENTRAL TANK BATTERY	OCP#4909	EXXONMOBIL CORPORATION	27.4509	-98.0514	TPH, BTEX, OTHER METALS	0	5	V2
KLEBERG	O&G	KING RANCH SEELIGSON SEPERATION STATION#1	OCP#4918	EXXONMOBIL CORPORATION	27.3919	-98.0549	TPH, BTEX, OTHER METALS	0	5	V2
KLEBERG	0&G	KING RANCH SEELIGSON TANK BATTERY #6	OCP#4910	EXXONMOBIL CORPORATION	27.45067	-98.03071	TPH, BTEX, OTHER METALS	0	5	V2
KLEBERG	O&G	KING RANCH STRATTON BATTERY 3	OCP#4926		27.5779	-97.9089	TPH, BTEX, OTHER METALS, CHLORIDE	0	5	V2
KLEBERG	O&G	KING RANCH STRATTON COMSTOCK COMPRESSOR STATION	OCP#4913		27.5753	-97.9361	TPH, BTEX, OTHER METALS	0	5	V2
KLEBERG	O&G	KING RANCH TCB 100 LB GATHERING LINE	OCP#4928	EXXONMOBIL CORPORATION	27.3482	-98.0323	TPH, BTEX, OTHER METALS, CHLORIDE	0	5	V2
KLEBERG	O&G	KING RANCH TCB CENTRAL TANK BATTERY	OCP#4914	EXXONMOBIL CORPORATION	27.3759	-98.0471	TPH, BTEX, OTHER METALS	0	5	V2
KLEBERG	O&G	KING RANCH TCB CTB VRU DISCHARGE LINE #3		EXXONMOBIL CORPORATION	27.3761	-98.0513	TPH, BTEX, OTHER METALS, CHLORIDE	0	5	V2
KLEBERG	0&G	KING RANCH TCB STATION 2	OCP#4808	EXXONMOBIL CORPORATION	27.3596	-98.0493	TPH, BTEX, PSH, CHLORIDE	0	5	V2
KLEBERG	0&G	KING RANCH TCB, 38 REMOTE ROW	OCP#4810	EXXONMOBIL CORPORATION	27.3768	-98.0011	TPH, BENZENE, CHLORIDE	0	5	V2
KLEBERG	0&G	MAY FIELD COMPRESSOR STATION	OCP#3072	EL PASO E&P COMPANY, LP	27.318	-97.744	BENZENE	0	4	V2
KLEBERG	O&G	SULLIVAN RANCH DEHYDRATION UNIT (RIO PAISANO)	OCP#1260	ENERGY TRANSFER (FORMERLY ENRON/FLORIDA GAS TRANSMISSION)	27.256723	-97.937193	BTEX	1C	4	V2
LA SALLE	O&G	ARN EF TANK BATTERY	OCP#5025	SILVERBOW RESOURCES OPERATING, LLC FORMERLY SWIFT ENERGY OPERATING, LLC	28.264583	-99.296083	BENZENE	1B	4	V2
LAVACA	O&G	GEORGIA MAE GRAHMANN GU #2, TANK BATTERY	OCP#4179	PIONEER NATURAL RESOURCES USA, INC	29.45634	-96.882825	TPH, BTEX	0	4	V2
LAVACA	O&G	STINGRAY PLANT	OCP#5086	PIONEER NATURAL RESOURCES	29.3056	-97.0387	TPH, BTEX, PSH	0	2A	V2
LIBERTY	O&G	CLEVELAND CREST NO. 1	OCP#4846	RESACA RESOURCES, LLC	30.2736	-95.0451	BTEX	1C	4	V2
LIBERTY	O&G	FINLEY NO. 1 AND NO. 2	OCP#4848	FINLEY RESOURCES, INC	30.2728	-95.0356	BTEX	1C	3	V2
LIBERTY	O&G	FOOTHILLS COMPRESSOR STATION	OCP#4847	FOOTHILLS TEXAS, INC.	30.2935	-95.0446	CHLORIDE	1C	5	V2
LIBERTY	O&G	NATURAL GAS SEEP, ESPERSON MOORES BLUFF A LEASE	OCP#4182	JAY MANAGEMENT COMPANY, LLC	29.97726	-94.9622	BTEX, NATURAL GAS, CHLORIDE	0	4	V2
LIBERTY	O&G	ROELING VACUUM	CU#61654	6 MILES NE OF LIBERTY	30.1558	-94.6563	CHLORIDE	1A	3	V2
LIMESTONE	O&G	OLETHA STATION	OCP#1699	LUMINANT/ENERGY FUTURE HOLDINGS	31.4122	-96.4086	TPH, BTEX, PSH, CHLORIDE	0	3	V2
LIVE OAK	O&G	CLAYTON YARD	OCP#1859	KINDER MORGAN TEXAS PIPELINE, LP	28.32056	-98.27556	TPH, BTEX, CHLORIDE	0	4	V2
LIVE OAK	O&G	GEORGE WEST 6" PIPELINE RELEASE	OCP#4954	PLAINS MARKETING, L.P.	28.37391	-98.164642	TPH, BTEX	0	4	V2
LIVE OAK	O&G	KARON FIELD FACILITY	OCP#4824	COLUMBUS ENERGY, LLC	28.48318	-98.01433	TPH, BTEX, VOCS, PSH, AS, BA, HG, PCB, CHLORIDE	1A	3	V2
LIVE OAK	O&G	LIVE OAK COMPRESSOR STATION (T4#06544)	OCP#5124	COPANO FIELD SERVICES/SOUTH TEXAS	28.327302	-98.2065	TPH, BTEX	0	5	V2
LIVE OAK	O&G	THREE RIVERS SWD	OCP#5006	PIONEER NATURAL RESOURCES	28.543287	-98.192019	CHLORIDE	0	4	V2
LUBBOCK	O&G	STEVE ALTMAN COMPLAINT	COMP#326	ANTON-IRISH FIELD, LEASE #00304	33.8213	-102.0093	CHLORIDE	2	2A	V2
LUBBOCK	O&G	RUSSELL RAY COMPLAINT	COMP#5639	CITY OF LUBBOCK RRC - 10	33.6075	-101.7841	CHLORIDE	2	2A	V2
				KKC - 10						

COUNTY	DIVISION	NEW CASES	S SITE NAME	FILE NUMBER	OPERATOR OR LOCATION	LAT	LONG	CONTAMINATION DESCRIPTION	ENF STATUS	ACTIVITY STATUS	OATA
MARTIN	O&G		GUY Z	OCP#5001	PIONEER NATURAL RESOURCES	32.211332	-102.051393		1A	4	V2
MARTIN	O&G		HOLT RANCH, GUY TO MABEE PIPELINE	OCP#2196	PLAINS MARKETING, L.P.	32.31611	-102.135	ТРН	0	5	V2
MARTIN	O&G		SPILL 1 HOLT RANCH, GUY TO MABEE PIPELINE SPILL 2	OCP#2197	PLAINS MARKETING, L.P.	32.30417	-102.1375	TPH, BTEX	1C	4	V2
MARTIN	O&G		SPILL 2 PIONEER TO MABEE 6-INCH DISCHARGE SITE	OCP#4948	PLAINS PIPELINE L.P.	32.2204	-102.08881	BTEX, CHLORIDE	0	4	V2
MARTIN	O&G		RK GATHERING	OCP#5102	PLAINS MARKETING, L.P.	32.358108	-101.972208	TPH, BTEX, PAH	0	4	V2
MARTIN	O&G		SALE RANCH GAS PLANT	OCP#1089	LOUISVILLE GAS & ELECTRIC, LLC	32.2107	-101.9357	TPH, BTEX, PSH	0	4	V2
MARTIN	O&G		SCHARBAUER RANCH 6" CRUDE OIL PIPELINE RELEASE SITE	OCP#4818	ASHLAND, INC.	32.295928	-102.1374	TPH, BENZENE, PSH	0	6C	E,Q,V2
MARTIN	O&G		TARZAN BOOSTER STATION	VCP#16006	NAVITAS MIDSTREAM PARTNERS, LLC	32.268243	-101.970207		0	3	V2
MATAGORDA	O&G		ANGELINA SPENCER LEASE	OCP#1605	DEVON ENERGY (FORMERLY OCEAN ENERGY INC., UMC)	29.06652	-95.82784	CHLORIDE, AS, OTHER METALS	3	5	V2
MATAGORDA	O&G	*	MARKHAM GAS PLANT AND ASSOCIATED PROPERTY	OCP#5067	MARATHON OIL COMPANY	29.00861	-96.053473	BTEX, HG, AS	1B	5	V2
MATAGORDA	O&G		SALLIE JOHNSON (09472) BAY CITY FIELD	OCP#1129	URBAN OIL & GAS GROUP LLC (FORMERLY APACHE CORP.)	29.0415	-95.9431	CHLORIDE	2	5	V2
MATAGORDA	O&G		VERNON BRIGGS SW DISPOSAL	CU#60124	4.5 MILES EAST OF BAY CITY	28.9571	-95.8735	CHLORIDE	1A	4	V2
MIDLAND	O&G		4" SPRABERRY <trend area=""> GATHERING RELS</trend>	OTH#90003	CENTURION PIPELINE, L. P.	31.82411	-101.79462	TPH, PSH	0	4	V2
MIDLAND	O&G		BUCHANAN A BOOSTER	OCP#5003	PIONEER NATURAL RESOURCES	31.951806		TPH, BTEX, CHLORIDE	0	4	V2
MIDLAND	O&G		CITY VIEW ACRES SITE	OCP#3324	PLAINS PIPELINE L.P.	31.9915	-102.0463	TPH, BENZENE	0	5	V2
MIDLAND	O&G		COLLINS D TANK BATTERY	OCP#5004	PIONEER NATURAL RESOURCES	31.914868	-102.01814	TPH, BTEX, CHLORIDE	0	4	V2
MIDLAND	O&G	*	DORA TO TOWER 8" LEAK SITE	OCP#1992	PLAINS MARKETING (FORMERLY LINK ENERGY, EOTT ENERGY)	31.82639	-102.2211	TPH	0	5	V2
MIDLAND	O&G	*	ET O'DANIEL WELL NO. 36	OCP#5110	PIONEER NATURAL RESOURCES	31.94018	-101.82786	BTEX	0	5	V2
MIDLAND MIDLAND	0&G 0&G		G.R. JACKSON COMPLAINT, CRUDE OIL LINE GOOD WATER WELL INVESTIGATION	OCP#4464 OCP#4991	CHEVRON PIPE LINE COMPANY ENERGEN RESOURCES CORP.	31.750878 32.0445	-102.164564 -101.8873	CHLORIDE	1C 1C	4 5	V2 V2
MIDLAND	O&G O&G	*	MIDLAND STATION TANK 5611 RELEASE	OCP#4991 OCP#5163	ENERGEN RESOURCES CORP. ENTERPRISE CRUDE PIPELINE, LLC	32.0445 32.023281		TPH, BTEX, PSH	0	5 4	V2 V2
		^	SITE						0	4	
MIDLAND	O&G			OCP#2206	ENTERPRISE PRODUCTS LLC (FORMERLY ENTERPRISE, TEPPCO)	32.01639	-102.0156	TPH, BTEX, PSH	-	4 5	V2
MIDLAND	O&G O&G		MIDLAND TO CRANE 8" RELEASE SITE MUNGLO-LANKFORD (BRANDT) PROPERTY	OCP#1271 OCP#1948	PLAINS PIPELINE L.P. (FORMERLY LINK ENERGY, EOTT ENERGY) PLAINS PIPELINE, L.P. (FORMERLY LINK	32.00278 32.0575	-102.01917 -102.03472	ТРН, ВТЕХ ТРН	0	5	V2 V2
MIDLAND	O&G		PARKS (BOOSTER) COMPRESSOR STATION	OCP#1948	ENERGY, EOTT ENERGY) EXXONMOBIL (FORMERLY MOBIL BUSINESS	31.83472	-102.03472	PSH	0	5	V2 V2
MIDLAND	O&G				RESOURCES CORP.) EXXONMOBIL CORPORATION	31.6616	-102.138	ТРН	1D	5	V2 V2
MIDLAND	O&G		SYSTEM [WATER WELL] PMT 16 INCH CRUDE OIL RELEASE	OCP#1371	PLAINS MARKETING, L.P.	32.01202	-102.01668	TPH, BTEX	0	4	V2 V2
MIDLAND	0&G		POWELL WATER WELL COMPLAINT	COMP#1383	LOBLEY, G.D. LEASE	32.0681	-102.0323	CHLORIDE	2	4 2A	V2 V1
MIDLAND	O&G		ROBERTS RANCH GAS PLANT	OCP#1206	DCP MIDSTREAM, LLC (FORMERLY DUKE ENERGY FIELD SERVICES)	31.7829	-102.2479	BTEX	0	5	V2
MIDLAND	O&G		TEPPCO 10 IN HISTORICAL TEPPCO RELEASE	OCP#3315	PLAINS ALL AMERICAN PIPELINE, L.P.	32.0211	-102.018	BTEX, PSH	0	4	V2
MIDLAND	O&G		TEPPCO TANK FARM (FM 1150 AND FM 80)	OCP#1895	PLAINS ALL AMERICAN (FORMERLY LINK ENERGY, EOTT ENERGY)	32.01579	-102.01609	TPH, BTEX, PSH	1B	5	V2
MIDLAND	O&G		TEXACO E FLOWLINE	OCP#5005	PIONEER NATURAL RESOURCES	32.063995		TPH, CHLORIDE	0	4	V2
MIDLAND	O&G		ET O'DANIEL NO. 6	OCP#5057	PIONEER NATURAL RESOURCES	31.940446	-101.839652		1A	4	V2
MONTAGUE	O&G		DAVIS NATURAL GAS PLANT (BOWIE, TX)	OCP#1771	WEST TEXAS GAS, INC.	33.5835	-97.8031	ТРН	3	3	V2
MONTAGUE	O&G		JACK GRACE HILL	CU#65181	1.8 MILES NW OF BOWIE	33.567747	-97.879694	NATURAL GAS, CHLORIDE	5	2A	V2
MONTAGUE	O&G		MONTAGUE SALT-WATER DISPOSAL PITS	OCP#2430	MULTIPLE OPERATORS	33.9514	-97.6805	CHLORIDE	1C	2A	V2
MONTGOMERY MONTGOMERY	O&G O&G	*	12" LINE SITE # 35, CONROE FIELD BISHOP TRACT, BRINE RELEASE	OCP#2621 OCP/VCP#4294/	SEMGREEN (FORMERLY SEMPIPE) GEOSOUTHERN ENERGY CORP.	30.25556 30.114859	-95.37056 -95.447053	TPH, BTEX, PSH TPH, BTEX, CHLORIDES,	0 0	4 5	V2 V2
MONTGOMERY	O&G		BISHOP TRACT, MARY LOUISE FITCH WELL	14014 OCP#4448	GEOSOUTHERN ENERGY CORPORATION	30.114765	-95.443654	PSH TPH, BTEX	1B	5	V2
MONTCOMEDY	0.00		NO. 3 TANK BATTERY	VCD#14014	S.V. TEYAS	20 114750	05 44707		0	4	V2
MONTGOMERY MONTGOMERY	O&G O&G		BRINE RELSEASE AREA - BISHOP TRACT CONROE GAS PLANT	VCP#14014 OCP#1192	S.V. TEXAS SOUTHCROSS ENERGY, LLC (FORMERLY CROSSTEX ENERGY, DEFS, UPR)	30.114758 30.2793	-95.44707 -95.3658	TPH, PSH, CHLORIDE TPH, BENZENE, VOCS, PSH	0	4 6C	V2 E,Q,V2
MONTGOMERY	O&G		CONROE GAS PLANT, CONROE FIELD UNIT LEASE (TEXACO ROAD)	OCP#1965	DENBURY (FORMERLY WAPITI OPERATING, EXXON MOBIL CORPORATION)	30.26706	-95.37361	BENZENE, CHLORIDE	2	4	V2

COUNTY	DIVISION	NEW CASES S		FILE NUMBER	OPERATOR OR LOCATION	LAT	LONG	CONTAMINATION DESCRIPTION	ENF STATUS	ACTIVITY STATUS	Y DATA QUALITY
MONTGOMERY	O&G	С	CONROE SITE 3	OCP#1485	EXXONMOBIL (FORMERLY KOCH PIPELINE CO., LP)	30.27778	-95.35944	BTEX, CHLORIDE	1A	5	V2
MONTGOMERY	O&G	FI	EE NO. 199640001 (TOWNSITE BATTERY)	OCP#4069	EXXONMOBIL CORPORATION	30.29849	-95.469503	TPH, BENZENE, AS, BA, CD, PB, SE	0	4	V2
MONTGOMERY	O&G	F	ORMER CENTRAL TANK BATTERY - BISHOP TRACT	VCP#14015	S.V.TEXAS	30.112586	-95.443579	TPH, PSH	0	4	V2
MONTGOMERY	O&G	0	DLD HUMBLE 4 IN PIPELINE	OCP#4460	DENBURY ONSHORE, LLC	30.2421	-95.3851	TPH, BTEX, PSH, CHLORIDE	0	4	V2
MONTGOMERY	O&G	Р	PINEHURST TANKS	OCP#5015	DEVON ENERGY PRODUCTION LP	30.206382	-95.680739	TPH, BTEX	1C	3	V2
MOORE	O&G	В	BIVINS NATURAL GAS PLANT & COMPRESSOR STATION	OCP#1165	EL PASO NATURAL GAS (FORMERLY CIG)	35.64028	-101.95972	BENZENE, CHLORIDE	0	4	V2
MOORE	O&G		DUMAS COMPRESSOR STATION CHROMIUM	OCP#5040	KINDER MORGAN INC.	35.8141	-102.0341	TPH	0	4	V2
MOORE	O&G		ANHANDLE FIELD COMPRESSOR 15	VCP#30015	PIONEER NATURAL RESOURCES USA, INC	35.6363	-101.7172	BTEX, PSH	0	4	V2
MOORE	O&G		ANHANDLE FIELD COMPRESSOR NO.10	VCP#40012	PIONEER NATURAL RESOURCES USA, INC	35.6352	-101.8224	TPH, BTEX, PSH	1B	4	V2
NAVARRO	O&G	P	PIPELINE RELEASE SOUTH-PELHAM VALVE SITE SOUTHEAST OF FARM ROAD 744	OCP#1151	SUNOCO PIPELINE, LP (ORIGINALLY OPERATED BY CHEVRON)	31.94694	-96.79528	TPH, BTEX, PSH	0	5	V2
NOLAN	O&G	L	AKE TRAMMEL UNIT PIT	OCP#5107	MERIT ENERGY COMPANY	32.34357	-100.44914	TPH, BTEX, CHLORIDE	0	3	V2
NOLAN	O&G	V	VESTLAKE GAS PLANT	OCP#1609	KERR MCGEE (FORMERLY ORYX ENERGY CORP.)	32.29083	-100.4528	CHLORIDE, PSH	0	4	V2
NUECES	O&G		5.217 ACRE TRACT	VCP#17010	FOREFRONT HOSPITALITY, LTD.	27.676556	-97.298056	TPH, CHLORIDE	0	4	V2
NUECES	O&G		BANQUETE RELEASE SITE	OCP#2477	KOCH PIPELINE COMPANY	27.87376	-97.8191	TPH, BTEX, PAH, SVOCS	0	4	V2
NUECES	O&G		COASTAL COMPRESSOR STATION, BISHOP	OCP#1190	DCP MIDSTREAM	27.74639	-97.845	BENZENE, PSH	0	5	V2
NUECES	O&G		DRISCOLL #3 SITE	OCP#4178	EXXONMOBIL ENVIRONMENTAL SERVICES	27.688142	-97.718261	TPH, BTEX, PAH, VOCS, CHLORIDE	0	3	V2
NUECES	O&G	* FI	HR SOUTH CRUDE SYSTEM PIPELINE (T4 NO. 00140)	OCP#5183	FLINT HILLS RESOURCES, LC	27.7011961	-97.8985906	TPH, BTEX	0	4	V2
NUECES	O&G	FI	LOUR BLUFF PARCEL D	OCP#3532	EXXONMOBIL CORPORATION	27.65915	-97.27791	TPH, BTEX, PAH	0	3	V2
NUECES	O&G	FI	M 1889, ROBSTOWN PIPELINE RELEASE SITE	OCP#2330	KINDER MORGAN /EL PASO MERCHANT ENERGY PETROLEUM COMPANY	27.82444	-97.66389	TPH, BTEX	0	5	V2
NUECES	O&G	F	ORMER BANQUETE STATION	OCP#3102	KINDER MORGAN ENERGY INC. (FORMERLY EL PASO MERCHANT ENERGY)	27.8127	-97.7761	TPH, BTEX	0	5	V2
NUECES	O&G	G	GPL-42	OCP#3073	DCP MIDSTREAM, LP (FORMERLÝ DUKE ENERGY)	27.74376	-97.85541	PSH	0	4	V2
NUECES	O&G	Н	HEB CC18 SOUTH WALDRON RD & KNICKERBROCKER ST	VCP#10002	HEB GROCERY COMPANY, LP	27.66542	-97.2815	TPH, BTEX	0	5	V2
NUECES	O&G	к	KING RANCH TO VIOLA 8 INCH BUTANE PIPELINE RELEASE SITE - 1.1 MILES NORTH OF FM665	OCP#2320	EXXONMOBIL REFINING & SUPPLY-GLOBAL REMEDIATION	27.68472	-97.69611	TPH, BTEX, OTHER METALS	1C	3	V2
NUECES	O&G	* M	/USTANG ISLAND PRODUCTION/SPERARATION FACILITY	OCP#5166	TRANSCONTINENTAL GAS P.L. CO, LLC - THE WILLIAMS COMPANIES	27.617374	-97.31408	TPH, BTEX	0	5	V2
NUECES	O&G	S	SHOUP GAS PLANT	OCP#1094	KINDER MORGAN (FORMERLY EL PASO ENERGY CORP, PG&E GAS TRANSMISSION)	27.79833	-97.56472	BTEX, PSH	0	4	V2
NUECES	O&G	V	VARDNER #3 COMPRESSOR STATION, BISHOP	OCP#1800	DCP MIDSTREAM (FORMERLY DUKE ENERGY)	27.68972	-97.93	TPH, BENZENE, PSH	0	5	V2
NUECES	O&G		VARDNER COMPRESSOR STATION, BISHOP	OCP#1211	DCP MIDSTREAM	27.64583	-97.91417	BENZENE, PSH, BA	0	5	V2
NUECES	O&G		VILSON STATE TRACT	OCP#3579	SAMURAI OPERATING COMPANY, LLC	27.904017	-97.71908	TPH, BTEX	0	3	V2
OCHILTREE	O&G	P	PERRYTON-BARLOW COMPRESSOR STATION	OCP#3321	DCP MIDSTREAM, LP	36.361705	-100.727418	TPH, BTEX	0	4	V2
OCHILTREE	O&G		SPEARMAN PLANT	OCP#2562	NORTHERN NATURAL GAS CO.	36.0866	-101.0518	BTEX	0	5	V2
OCHILTREE	O&G		G- 27801 PIPELINE RELEASE SITE	OCP#5071	DCP MIDSTREAM, LP	36.2708	-100.5492	BTEX, CHLORIDE	1A	4	V2
PALO PINTO	O&G		ACK MARTIN COMPLAINT	COMP#10798	2.4 MILES SOUTHEAST OF METCALF GAP	32.67863	-98.42767	TPH, BTEX, PSH, CHLORIDE	1C	2A	V2
PALO PINTO	O&G	* M	AILE POST 51.9	OCP#5176	ONEOK PERMIAN NGL OPERATING COMPANY L.L.C.	32.603229	-98.114767	TPH, BTEX	1A	5	V2
PALO PINTO	O&G		/INGUS STATION	OCP#2173	PLAINS MARKETING L.P.	32.54778	-98.43472	BTEX	0	4	V2
PALO PINTO	O&G		JNIDENTIFIED STUART HEIRS	CU#60323	OIL SEEP IONI CREEK	32.652	-98.558	TPH	0	5	V2
PANOLA	O&G		ALLISON LEASE	OCP#4844	BP AMERICA PRODUCTION COMPANY	32.1600087	-94.378452	BENZENE, NATURAL GAS, CHLORIDE	0	4	V2
PANOLA	O&G		BEASLEY 3 LEASE, WELL #5	OCP#5187	CONOCOPHILLIPS COMPANY	32.05051	-94.29041	BTEX, CHLORIDE, TDS	0	5	V2
PANOLA	O&G	C	CARTHAGE COMPRESSOR STATION (FORMER GAS PLANT)	OCP#1610	OXY USA	32.08621	-94.38359	TPH, BENZENE	0	5	V2
PANOLA	O&G	C	CARTHAGE GÁS UNIT (CCU) COMPRESSOR STATION	OCP#4829	MEMORIAL PRODUCTION OPERATING, LLC (FORMERLY WILDHORSE RESOURCES, LLC)	32.193258	-94.253672	CHLORIDE, OTHER METALS	0	5	V2

COUNTY		EW ASES SITE NAME	FILE NUMBER	OPERATOR OR LOCATION	LAT	LONG	CONTAMINATION DESCRIPTION	ENF STATUS	ACTIVIT) STATUS	Y DATA QUALITY
PANOLA	O&G	CE MOORE COMPRESSOR STATION	OCP#3593	CCI EAST TEXAS UPSTREAM, LLC (FORMERLY ANADARKO PETROLEUM CORP.)	32.12856	-94.2723	BTEX	1C	4	V2
PANOLA	O&G	CTI INVESCO, LLC (CTI SWD#1)	OTH#14331	CARTHAGE FIELD, 6 MILES SOUTH OF CARTHAGE	32.050246	-94.290805	CHLORIDE	1C	4	V2
PANOLA	O&G	D COMPRESSOR STATION	OCP#1871	DCP MIDSTREAM L.P (FORMERLY DUKE ENERGY FIELD SERVICES)	32.20528	-94.29417	BTEX	0	5	V2
PANOLA	O&G	D.C. BRANNON WELL NO. 1	OCP#1659	DEVON (FORMERLY SNYDER OIL CORP.)	32.0594	-94.52306	BTEX	0	5	V2
PANOLA	O&G	* DAVIS #1 SWD	OCP#5153	KEY ENERGY SERVICES, LLC	32.354543	-94.189135	CHLORIDE	0	3	V2
PANOLA	O&G	DEBERRY FACILITY	OCP#4815	SELECT ENERGY SERVICES, LLC	32.3639	-94.067	BENZENE, CHLORIDE	0	4	V2
PANOLA	O&G	DELRAY COMPRESSOR STATION	OCP#4825	MEMORIAL PRODUCTION OPER. LLC	32.152806	-94.449283	CHLORIDE	0	5	V2
PANOLA	O&G	EAST TEXAS GAS PLANT	OCP#1194	DCP (FOMERLY DUKE ENERGY FIELD SERVICES, UPR)	32.18744	-94.26233	ТРН	0	4	V2
PANOLA	O&G	GCU 20 WELL #24	OCP#5119	CCI EAST TEXAS UPSTREAM LLC (FORMERLY ANADARKO E&P ONSHORE)	32.1768	-94.4051	BTEX, CHLORIDE	1C	4	V2
PANOLA	O&G	MITCHELL AND HALL SWD (BETHANY NE, LIME 3850)	OCP#2202	BASIC ENERGY SERVICES	32.31527	-94.04746	CHLORIDE, BA, NORM	1C	3	V2
PARKER	O&G	PHIL BRADBURY WASTE DISPOSAL LINE RELEASE INCIDENT	OCP#3581	XTO ENERGY INC, BARNETT GATHERING	32.7066	-97.9322	CHLORIDE	0	5	V2
PARKER	O&G	SPRINGTOWN GAS PLANT	OCP#2537	ENBRIDGE GATHERING L.P.	32.9842	-97.6834	TPH, BTEX	2	5	V2
PECOS	O&G	GOMEZ GAS PLANT & COMPRESSOR STATION DIAMOND Y	OCP#1572	ENERGY TRANSFER (FORMERLY REGENCY, ANADARKO, NORTHERN NAT. GAS, HOOVER, & WESTERN NAT GAS)	30.99611	-102.9228	PSH	0	5	V2
PECOS	O&G	ROLLINS WATER WELL	OTH#90004	EMMONS LEASE (04187), VAQUERO OPERATING	30.99033	-102.96705	CHLORIDE	2	4	V2
PECOS	O&G	SANTA ROSA GAS PLANT	OCP#1092	KINDER MORGAN, INC	31.2389	-102.8886	TPH, BTEX, PSH	0	5	V2
PECOS	O&G	SCHUYLER WIGHT COMPLAINT	COMP#5437	3 MILES SOUTH OF GRANDFALLS	31.29059	-102.85384	TPH, PSH, CHLORIDE	2	2A	V2
POTTER	O&G	FAIN GAS PLANT (10-0059) PIT	OCP#4938	PIONEER NATURAL RESOURCES USA, INC.	35.53672	-101.89508	TPH, BTEX	0	5	V2
POTTER	O&G	PIONEER TANK BATTERY #2	OCP#1776	WILLIAMS ENERGY SERVICES INC	35.5389	-101.8885	TPH, BTEX	0	5	V2
POTTER	O&G	TURKEY CREEK PLANT	OCP#1461	CABOT CORPORATION	35.543579	-101.639989	BTEX	0	4	V2
REAGAN	O&G	FORMER KEMPER STATION NORTH	OCP#4843	EXXONMOBIL CORPORATION	31.1891	-101.5389	TPH, BTEX, PAH, VOCS, SVOCS, PSH, BA, CHLORIDE	0	4	V2
REAGAN	O&G	FORMER ROCKER B GAS PLANT	OCP#1118	AMAX OIL & GAS, INC./UNION PACIFIC CORPORATION/ANADARKO PETROLEUM	31.39778	-101.3033	TPH, BTEX	0	5	V2
REAGAN	O&G	ROCKER BB TO PATTERSON	OCP#4285	PLAINS MARKETING, L.P.	31.42803	-101.54546	TPH, BTEX, PSH	0	4	V2
REAGAN	O&G	STILES 4" GATHERING LINE	OCP#3535	PLAINS MARKETING, L.P.	31.41266	-101.3287	ТРН	0	5	V2
REFUGIO	O&G	* FM 136 WOODSBORO RELEASE SITE	OCP#5172	FLINT HILLS RESOURCES, L.P.	28.1905045	-97.284268	TPH, BTEX, PSH	0	4	V2
REFUGIO	O&G	G-7 SWD LAMBERT "G" GATHERING FACILITY	OCP#2203	DEVON ENERGY OPERATING CO., L.P.	28.3427861	-97.1752917	CHLORIDE	1A	4	V2
REFUGIO	O&G	HEARD RANCH PIG RECEIVER 18 IN LINE	OCP#5122	HOUSTON PIPE LINE COMPANY, L.P.	28.32892	-97.18055	TPH, BTEX	0	5	V2
REFUGIO	O&G	NEW QUINTANA TO REFUGIO 12" PIPELINE	OCP#2446	KOCH PIPELINE COMPANY	28.32472	-97.21361	TPH, BTEX	0	4	V2
REFUGIO	O&G	TOM O'CONNOR GAS PLANT	OCP#1293	EXXONMOBIL CORPORATION	28.37561	-97.16807	BTEX, PAH	0	4	V2
REFUGIO	O&G	TOWN OF REFUGIO	BRP#7003	TOWN OF REFUGIO	28.2945	-97.27	CHLORIDE	5	1A	V2
RUNNELS	O&G	BALLINGER SEEP	CU#60330	NONPOINT SOURCE INVESTIGATION & REMEDEDIATION	31.7284	-99.9283	CHLORIDE	1A	4	V2
RUSK	O&G	ENVIROPAVE RECLAMATION PLANT	CU#88043	KILGORE	32.3339	-94.9171	BENZENE, CHLORIDE	5	3	V2
RUSK	O&G	GRAY GAS UNIT LEASE WELL#7 GAS BREAKOUT	OCP#5149	ROCKCLIFF FORMERLY SAMSON LONE STAR, LLC	32.31075	-94.66635	NATURAL GAS, CHLORIDE	1C	4	V2
RUSK	O&G	INLAND RECLAMATION PLANT	CU#79844	KILGORE	32.3679	-94.8924	BENZENE, CHLORIDE	5	3	V2
RUSK	O&G	* LAKE MURVAUL COMPRESSOR STATION	OCP#5178	ENABLE MIDSTREAM PARTNERS	32.059378	-94.627166	BTEX	0	3	V2
RUSK	O&G	OAKHILL 2712 COMPRESSOR STATION	OCP#3215	CCI EAST TEXAS UPSTREAM, LLC (FORMERLY ANADARKO PETROLEUM CORPORATION)	32.36803	-94.57528	TPH, BTEX	0	4	V2
SAN PATRICIO	O&G	CHILTIPIN CREEK SEEP SITE	CU#62390	SINTON CITY LIMITS	28.0422	-97.5111	ТРН	5	4	V2
SAN PATRICIO	O&G	HOSKINSON WELL NO. A4	OCP#1974	CHEVRON ENVIRON. MANAGEMENT CO. (FORMERLY PURE RESOURCES, INC.)	27.91878	-97.36175	BENZENE, PSH	0	4	V2
SAN PATRICIO	O&G	INGLESIDE CRUDE OIL TERMINAL	OCP#4822	EXXONMOBIL CORPORATION	27.87277	-97.22349	TPH, BENZENE, PSH	0	4	V2
SAN PATRICIO	O&G	LA QUINTA RD RATTLESNAKE LINE RELEASE	OCP#5140	KOCH PIPELINE	27.903501	-97.283812	TPH, BTEX	1D	3	V2
SAN PATRICIO	O&G	NARCISCO CANTU WELL 2R SWD FACILITY	OCP#5052	B & D DISPOSAL, LTD	28.053164	-97.524874	BTEX, CHLORIDE	2	2A	V2
SAN PATRICIO	O&G	PONTAP STATION	OCP#1274	PLAINS MARKETING (FORMERLY LINK ENERGY, EOTT ENERGY)	27.93879	-97.42902	TPH, BTEX, PSH	0	4	V2
SAN PATRICIO	O&G	 * RATTLESNAKE JHSB07 (T4 NO. 05382) 	OCP#5181	KOCH MIDSTREAM SERVICES CO., LLC	27.894422	-97.266166	PSH	0	6C	V2
SAN PATRICIO	O&G	TAFT BLASCHKE-MAYO TANK BATTERY	OCP#3066	CHEVRON USA, INC.	28.0554	-97.3705	BENZENE, CHLORIDE	0	3	V2
SAN PATRICIO	O&G	TAFT OIL FIELD - GAS LIFT PLANT	OCP#3041	CHEVRON U. S. A. INC.	28.03269	-97.382536	CHLORIDE	0	3	V2
				RRC - 13						

COUNTY	DIVISION	NEW CASES	SITE NAME	FILE NUMBER	OPERATOR OR LOCATION	LAT	LONG	CONTAMINATION DESCRIPTION	ENF STATUS	ACTIVITY STATUS	
SAN PATRICIO	O&G		TAFT OIL FIELD - GODWIN TANK BATTERY	OCP#3048	CHEVRON U. S. A. INC.	28.0313	-97.373	TPH, CHLORIDE	0	3	V2
SAN PATRICIO	O&G		TAFT OIL FIELD - MAYO CENTRAL TANK BATTERY	OCP#3030	CHEVRON	28.031105	-97.378125	TPH, CHLORIDE	0	3	V2 V2
SAN PATRICIO	O&G		TAFT OIL FIELD - SATELLITE STATION #1	OCP#3047	CHEVRON U. S. A. INC.	28.038	-97.3854	TPH, CHLORIDE	0	3	V2
SAN PATRICIO	O&G		TAFT OIL FIELD - SATELLITE STATION #2	OCP#3043	CHEVRON U. S. A. INC.	28.032012	-97.383095	CHLORIDE	0	3	V2
SAN PATRICIO	O&G		TAFT WELL NO. 45	OCP#4470	CHEVRON	28.031802	-97.384565	CHLORIDE	0	4	V2
SCHLEICHER	O&G		HULLDALE GAS PLANT	OCP#1201	DAVIS GAS PROCESSING, INC. (FORMERLY DEFS, UPR)	31.0004	-100.5171	ТРН	0	4	V2
SCURRY	O&G		COLORADO CITY STATION	OCP#4852	PLAINS PIPELINE L.P.	32.5304	-100.8356	BTEX, PSH	0	5	V2
SCURRY	O&G		COLORADO CITY STATION - CHINA GROVE CRUDE OIL PIPELINE RELEASE	OCP#3705	CENTURION PIPELINE, L.P.	32.5307	-100.8452	TPH, BENZENE	0	5	V2
SCURRY	O&G		DIAMOND "M" PLANT	OCP#1291	KINDER MORGAN PRODUCTION CO. LP (FORMERLY EXXON CO. USA)	32.6736	-101.0883	ТРН	3	4	V2
SCURRY	O&G		FULLER GAS PLANT	OCP#1676	CHEVRON USA INC. (FORMERLY TEXACO E&P, INC.)	32.9441	-100.8905	TPH, BTEX	1C	4	V2
SCURRY	O&G		GINA JACKSON AC MILLS RELEASE	OCP#5063	ENTERPRISE CRUDE PIPELINE LLC	32.528685	-100.935995	TPH, BTEX, PAH	0	4	V2
SCURRY	O&G		NORTH SNYDER STATION	OCP#4457	KINDER MORGAN	32.8412	-100.9214	TPH, PSH	0	4	V2
SCURRY	O&G		SACROC UNIT DEEP BURIAL PITS	OCP#5093	KINDER MORGAN PRODUCTION COMPANY, LLC	32.8363	-100.9273	TPH, CHLORIDE	0	4	V2
SCURRY	O&G		SACROC UNIT, TRACT 216	OCP#4459	KINDER MORGAN PRODUCTION COMPANY	32.7359	-100.9953	TPH, PSH	0	4	V2
SCURRY	O&G		SACROC WELL SITE 213, #2A	OCP#1863	KINDER MORGAN	32.7416	-100.9816	TPH	1B	4	V2
SHACKELFORD	O&G	*	BAKER RANCH SEEP	CU#60296	UNIDENTIFIED	32.4492	-99.3662	TPH, BTEX, PSH	2C	4	V2
SHACKELFORD	O&G		PETTY SEEP	CU#60199	SHACKELFORD COUNTY REG, PETTY PROPERTY	32.9418	-99.5443	CHLORIDE	5	5	V2
SMITH	O&G		TAYLOR LEASE DISPOSAL STATION	OCP#5080	BASIC ENERGY SERVICES, L.P.	32.332847	-95.102077	TPH, BTEX, AS, SE, CHLORIDE	0	3	V2
STARR	O&G		ALVAREZ AND KERR MCGEE SITE LAGLORIA, TX	OCP#1214	KERR-MCGEE OIL AND GAS CO LLC (FORMERLY KOCH)	26.71972	-98.50056	TPH, BTEX, PSH	1C	6C	E,Q,V2
STARR	O&G		C.V. DE LOPEZ 'A' LEASE	OCP#3599	DEWEY BELLOWS OPERATING COMPANY, LTD	26.669469	-98.428317	TPH, BTEX	0	3	V2
STARR	O&G		DELMITA GAS PLANT	OCP#2871	ENTERPRISE HYDROCARBONS (EPCO)	26.6579	-98.4819	TPH, BTEX	0	3	V2
STARR	O&G		DELMITA GATHERING -PIPELINE #508 RELEASE	OCP#4579	ENTERPRISE PRODUCTS OPERATING LLC	26.615444	-98.540472	TPH, BENZENE	0	3	V2
STARR	O&G		KELSEY FIELD - MCGILL BROS. METER SITE 3	OCP#4292	OVERTON PARK OIL & GAS (FORMERLY EXXONMOBIL CORPORATION)	26.782791	-98.41947	TPH, BTEX, CHLORIDE	0	3	V2
STARR	O&G		KELSEY FIELD - SOUTHEAST SEPARATION STATION	OCP#4293	OVERTON PARK OIL & GAS (FORMERLY EXXONMOBIL CORPORATION)	26.77512	-98.34419	TPH, BTEX, CHLORIDE	0	3	V2
STARR	O&G		KELSEY FIELD METER SITE 9	OCP#4978	OVERTON PARK OIL & GAS (FORMERLY EXXONMOBIL CORPORATION)	26.770377	-98.398612	TPH, BTEX, OTHER METALS, CHLORIDE	0	4	V2
STARR	O&G		KELSEY FIELD SOUTHEAST REMOTE STATION	OCP#4979	OVERTON PARK OIL & GAS (FORMERLY EXXONMOBIL CORPORATION)	26.769566	-98.36266	TPH, BTEX, OTHER METALS, CHLORIDE	0	4	V2
STARR	O&G		KELSEY FIELD STATION C	OCP#4981	OVERTON PARK OIL & GAS (FORMERLY EXXONMOBIL CORPORATION)	26.784644	-98.38846	TPH, BTEX, OTHER METALS, CHLORIDE	0	4	V2
STARR	O&G		LA REFORMA GUERRA F.B. "B" LEASE WELL NO. 15 FLOWLINE RELEASE	OCP#4996	WHITE OAK OPERATING COMPANY, LLC (FORMERLY MILAGRO EXPLORATION, LLC)	26.65706	-98.39803	TPH, BTEX	0	4	V2
STARR	O&G		MARIO DURAN COMPLAINT (AKA DURAN AND LONGORIA PROPERTIES)	OCP#1070	KOCH PIPELINE COMPANY, LP	26.71667	-98.52528	TPH, BTEX, PSH	1C	4	V2
STARR	O&G	*	THOMPSON PROPERTY DELMITA PIPELINE #508	OCP#5042	ENTERPRISE HYDROCARBONS LP	26.637512	-98.488328	TPH, BTEX	0	3	V2
STEPHENS	O&G		BRECKENRIDGE GAS PLANT	OCP#2557	HANLON (FORMERLY DYNEGY)	32.72527	-98.8811	TPH, BTEX, PAH, VOCS, SVOCS	0	3	V2
TAYLOR	O&G		BILBREY WATER WELL	OCP#5012	VENTEX OPERATING CORP.	32.50816	-100.06433	TPH, BTEX, CHLORIDE	2	3	V2
TAYLOR	0&G		BOONE PROPERTY	COMP#7743	5 MILES NORTHWEST OF TYE	32.5205	-99.9087	CHLORIDE	2	4	V2
TAYLOR	O&G		MERKEL GATHERING	OCP#3081	PLAINS PIPELINE, L.P.	32.3744	-99.8392	TPH	0	4	V2
TERRY	O&G		ADAIR CO2 INJECTION FACILITY	OCP#5061	APACHE CORPORATION	32.964	-102.302	TPH, BTEX, VOCS, SVOCS	0	3	V2
TERRY	0&G		SPUWCD COMPLAINT (TEXACO E&P)	COMP#3344	NYSTEL LEASE, 8 MILES NW OF WELCH	32.97076	-102.18995	CHLORIDE	1C	2A	V2
TOM GREEN	O&G		MANDI-INJECTO	CU#60204	BUBENIK (STRAWN) FIELD, 6.5 MILES SW SAN ANGELO	31.3679	-100.6147	CHLORIDE	1A	4	V2
UPSHUR	O&G		BARBEE GAS UNIT NO. 1, WELL #4 (176408)	OCP#1540	MCBEE OPERATING CO.	32.77722	-95.02833	TPH, BTEX	1C	4	V2
UPSHUR	0&G	*	EVERETT LAKE SWD LEASE	OCP#5151	EAST TEXAS SALT WATER DISPOSAL CO.	32.56059	-94.93697	BTEX, TDS, CHLORIDE	0	5	V2
UPTON	O&G		BENEDUM GAS PLANT	OCP#1036	WTG (WEST TEXAS GAS) BENEDUM JOINT VENTURE	31.3622	-101.7791	TPH, HG	0	4	V2
UPTON	O&G		BENEDUM STATION	OCP#4942	PLAINS PIPELINE L.P.	31.3593	-101.7862	TPH, BTEX	0	4	V2
					RRC - 14						

COUNTY	DIVISION	NEW CASES	SITE NAME	FILE NUMBER	OPERATOR OR LOCATION	LAT	LONG	CONTAMINATION DESCRIPTION	ENF STATUS	ACTIVITY STATUS	DATA QUALITY
UPTON	O&G		CTB COMPRESSOR STATION	OCP#1325	EXXONMOBIL CORPORATION	31.6362	-102.1475	ТРН	0	5	V2
UPTON	O&G		MCCAMEY 6" HISTORICAL	OCP#5101	PLAINS PIPELINE L.P.	31.136868	-102.192539	TPH, BTEX	0	4	V2
UPTON	O&G		WILSHIRE GATHERING LINE	OCP#4284	PLAINS MARKETING, L.P.	31.3953	-102.2151	TPH, BTEX	0	4	V2
UPTON	O&G		WILSHIRE LEAK - OIL GATHERING SYSTEM	OCP#1278	PLAINS MARKETING, L.P. (FORMERLY LINK ENERGY, EOTT ENERGY)	31.40194	-102.2436	TPH, BTEX, PSH	0	4	V2
UPTON	O&G		WILSHIRE PLANT	OCP#1246	WTG (WEST TEXAS GAS) BENEDUM JOINT VENTURE	31.4431	-102.1881	TPH	0	4	V2
VAN ZANDT	O&G		ENAS PIT SITE	OCP#1872	CHEVRON (FORMERLY UNOCAL, PURE RESOURCES)	32.50972	-95.63361	TPH, BENZENE, CHLORIDE	0	5	V2
VAN ZANDT	O&G		FORMER EDGEWOOD GAS PLANT (R3 05- 1423)	OCP#1772	ANADARKO PETROLEUM CORP (FORMERLY WESTERN GAS RESOURCES INC)	32.69278	-95.83306	BTEX, PH	0	5	V2
VAN ZANDT	O&G		PETTY 39 LEASE DIRT FARM	OCP#5034	CHEVRON ENVIRONMENTAL SERVICES COMPANY FORMER UNOCAL	32.53358	-95.65383	TPH, BTEX, BA	0	3	V2
VICTORIA	O&G	*	FLINT ENERGY SERVICES YARD	VCP#14005	JANET S. MILLER	28.77569	-96.9703	CHLORIDE	0	4	V2
VICTORIA	O&G		PLACEDO RANCH	OCP#2195	ACOCK/ANAQUA OPERATING CO., LP	28.72194	-96.79	BTEX, CHLORIDE	2	3	V2
VICTORIA	O&G		SAN PATRICIO FIELD DEHYDRATOR	OCP#1090	AURORA RESOURCES CORPORATION (FORMERLY HPL/AEP/ENRON/ET)	28.640853	-96.84881	TPH, BTEX	0	4	V2
WARD	O&G		CRMWD WELL NO. D2	COMP#5482	8 MILES NORTHEAST OF PYOTE	31.6409	-103.0643	BENZENE	2	1B	V2
WARD	O&G		L.A. WATSON CONSOLIDATED	OCP#3042	L.A. WATSON OPERATOR GROUP	31.47	-103.07	TPH, BTEX, PSH	0	5	V2
WARD	O&G		MONAHANS STATION	OCP#3586	PLAINS PIPELINE, L.P.	31.6126	-102.944	BENZENE, PSH	0	4	V2
WARD WARD	0&G 0&G		QUITO GATHERING (LINK REF: 2001-10968) SEALY SMITH GP-COMPRESSOR STATION	OCP#2191 OCP#1457	PLAINS (FORMERLY LINK ENERGY) EL PASO NATURAL GAS CO. (FORMERLY KINDER MORGAN)	31.55142 31.6369	-103.37917 -102.8933	ТРН ТРН	0 0	5 4	V2 V2
WEBB	O&G	*	PETTY A2 DISCHARGE 8" NATURAL GAS GATHERING PIPELINE	OCP#5104	TRADER WORKSAW ETC TX PIPELINE, LTD, FORMERLY ENERGY TRANSFER COMPANY FIELD SERVICES, LLC (FORMERLY REGENCY FIELD SERVICES, LLC)	28.14861	-99.83057	ТРН, ВТЕХ	0	4	V2
WEBB	O&G		PETTY RANCH LEASE, TANK BATTERY A-2	OCP#2190	WHITE OAK ENERGY (FORMERLY KERNS OIL AND GAS, ST. MARY LAND & EXPLORATION)	28.10972	-99.84944	TPH, BTEX	1A	4	V2
WEBB	O&G	*	STANLEY RANCH RELEASE	OCP#5160	ANADARKO (FORMERLY SN EF MAVERICK, LLC)	28.1359	-99.6811	BTEX, PSH, TDS, CHLORIDE	0	4	V2
WHARTON	O&G		COCKBURN, H.C. LEASE	OCP#1980	EXXONMOBIL CORPORATION	29.14083	-96.04	CHLORIDE	1C	5	V2
WHARTON	O&G		COLORADO RIVER SEEP, H.C. COCKBURN LEASE, STATE TRACT 8B, WHARTON COUNTY	OCP#2213	BP ARCO	29.135	-96.04167	TPH, PSH	1C	2A	V2
WHARTON	O&G		WINTERMAN LEASE, BONUS FIELD	OCP#2425	WHITE OAK OPERATING COMPANY, LLC (FORMERLY MILAGRO EXPLORATION, TEXCAL AKA VENOCO, POGO PRODUCING COMPANY)	29.47194	-96.28111	TPH, BTEX, PSH	0	4	V2
WHEELER	O&G		APACHE STILES 3 #803	OCP#5069	TAPSTONE ENERGY, LLC	35.44932	-100.040701	TPH, BTEX	0	4	V2
WHEELER	O&G		MILLS RANCH #2-97 TANK BATTERY (LEASE NO. 195531)	OCP#5002	ENERQUEST OPERATING, LLC (FORMERLY BRIGHAM OIL & GAS, L.P.)	35.2913	-100.0731	TPH, BTEX	0	4	V2
WHEELER	O&G		VAN ZANDT WELL	OCP#4288	MULTIPLE OPERATORS (CHEVRON USA)	35.47872	-100.40347	TPH, BTEX	1C	3	V2
WICHITA WICHITA	O&G O&G		JONES PAYNE LEASE WICHITA RIVER RELEASE 2, KADANE	OCP#2447 OCP#2178	CHEVRON USA ENTERPRISE PIPELINE COMPANY	33.8709 33.879272	-98.6096 -98.808218	CHLORIDE TPH	1A 0	6C 4	E,Q,V2 V2
WILLACY	0&G		GATHERING SYSTEM SPILL #09-0198 KING RANCH STILLMAN REMOTE METER SITE		EXXONMOBIL CORPORATION	26.5898	-97.9067	TPH, BTEX, OTHER METALS	0	5	V2
WILLACY	0&G		#18 KING RANCH TORDILLA COMPRESSOR	OCP#4920	EXXONMOBIL CORPORATION	26.57534	-97.89488	TPH, BTEX, OTHER METALS	0	5	V2
WINKLER	O&G		STATION CRITTENDON FIELD (CITY OF MIDLAND)	OCP#4175	HERITAGE STANDARD CORPORATION	31.9526	-103.2995	CHLORIDE	1C	4	V2
			TUBB 1- A								
WINKLER	O&G		HALLEY GAS PLANT	OCP#4933	ENERGY TRANSFER COMPANY (FORMERLY REGENCY ENERGY PARTNERS, TRANSWESTERN PL CO. SOUTHERN UNION GAS)	31.73039	-102.9934	BENZENE, PSH	0	4	V2
WINKLER	O&G		NORTH 16-INCH PIPELINE RELEASE	OCP#3584	PLAINS PIPELINE, L.P.	31.764	-103.17547	PSH	0	4	V2
WINKLER	O&G		NORTHERN NATURAL GAS KERMIT COMPRESSOR STATION	OCP#5088	NORTHERN NATURAL GAS	31.8103694	-103.073975	TPH, BTEX, NATURAL GAS	0	4	V2
WINKLER	O&G		SOUTH KERMIT GAS PLANT	OCP#1684	CHEVRON (FORMERLY TEXACO E&P, INC.)	31.8825	-103.05667	BTEX, PSH	1A	4	V2
WINKLER	O&G		VEST-PIGMON RANCH PROJECT	OCP#4987	CHEVRON ENVIRONMENTAL MANAGEMENT COMPANY	31.7646145	-103.065039	CHLORIDE, TDS	1C	4	V2
WINKLER	O&G		WALTON PLANT	OCP#1117	CABOT CORPORATION	31.89667	-103.1425	TPH, BTEX, PSH	0	4	V2
					RRC - 15						

COUNTY	DIVISION	NEW CASES SITE NAME	FILE NUMBER	OPERATOR OR LOCATION	LAT	LONG	CONTAMINATION DESCRIPTION	ENF STATUS	ACTIVITY STATUS	Y DATA QUALITY
WINKLER	O&G	WHEELER PUMP STATION	OCP#1053	SHELL PIPELINE COMPANY, LP (FORMERLY GLOBAL SOLUTIONS, EQUILON PIPELINE)	31.8472	-102.8025	TPH, BTEX, PSH, CHLORIDE	0	5	V2
WINKLER	O&G	WINK NORTH 24-INCH PIPELINE RELEASE	OCP#3585	PLAINS PIPELINE, L.P.	31.764	-103.1754722	BTEX, PSH	0	4	V2
WISE	O&G	BRIDGEPORT GAS PLANT	OCP#1548	DEVON GAS SERVICES LP	33.1958	-97.8034	ТРН	0	6C	E,Q,V2
WISE	O&G	CHICO GATHERING SYSTEM ALLEN COMPLAINT	OCP#4839	TARGA NORTH TEXAS, LP	33.22671	-97.40027	TPH, BTEX, PSH, NATURAL GAS	1C	3	V2
WISE	O&G	CHICO STATION CRUDE OIL RELEASE	OCP#4811	ENTERPRISE CRUDE PIPELINE, LLC (RED RIVER CRUDE PIPELINE LLC)	33.3067	-97.8476	ТРН	0	4	V2
WOOD	O&G	CRAWFORD LEASE	OCP#1044	ENERGY PRODUCTION CO.	32.705994	-95.345623	CHLORIDE	1C	4	V2
WOOD	O&G	FORMER VAN FOLGER PROPERTY , UNIT- GREER COBB LEASE	OCP#1677	APACHE CORPORATION	32.57833	-95.19472	TPH, CHLORIDE	1C	5	V2
WOOD	O&G	HAWKINS GAS PLANT	OCP#4994	XTO ENERGY INC. (FORMERLY EXXONMOBIL)	32.6105	-95.1953	TPH, AS	0	5	V2
WOOD	O&G	JAMES WILSON COMPLAINT	COMP#2754	OAK GROVE	32.8024	-95.3984	CHLORIDE	1C	4	V2
WOOD	0&G	MARIGALE SWD DISPOSAL	CU#60116	B&N TRUCKING	32.80965	-95.3847	BENZENE, CHLORIDE	5	5	V2
WOOD	O&G	* QUITMAN STATION	OCP#4009	ENERGY TRANSFER COMPANY (FORMERLY REGENCY, EAGLE ROCK)	32.83611	-95.48778	TPH, BTEX	0	4	V2
WOOD	O&G	WEST YANTIS GAS PLANT	OCP#1122	BP (FORMERLY AMOCO PRODUCTION CO.)	32.955	-95.63194	TPH, BTEX, CHLORIDE	0	5	V2
YOAKUM	O&G	DENVER CITY RELEASE SITE	OCP#2484	OXY USA (FORMERLY ARCO (BP PIPELINES))	32.9591	-102.8433	TPH, BTEX, PSH	1C	3	V2
YOAKUM	O&G	EDDIE EARNEST COMPLAINT	OCP#4976	OCCIDENTAL PERMIAN LTD	33.1734	-102.6988	BTEX	1C	2A	V2
YOAKUM	O&G	PRENTICE BOOSTER STATION	OCP#1087	OXY USA (FORMERLY AMOCO)	33.2724	-102.5972	TPH, BTEX, PSH	0	4	V2
YOAKUM	O&G	ROBERTS UNIT LEASE (RAY MARION COMPLAINT)	OCP#1131	APACHE CORPORATION	33.0072	-102.9583	BENZENE, CHLORIDE	1C	5	V2
YOAKUM	O&G	SAWYER LEASE	OCP#5028	ROBERTSON RESOURCES, INC.	33.0569	-102.8593	CHLORIDE	1C	4	V2
YOAKUM	O&G	SHELL DENVER CITY PLANT	COMP#139	WASSON FIELD, 3 MILES NORTH OF DENVER CITY	32.997432	-102.817472	CHLORIDE	0	4	V2
YOAKUM	O&G	SLUGWD COMPLAINT, DENVER CITY SANDY LAND AREA	COMP#4087	OCCIDENTAL PERMIAN, LTD	32.95923	-102.84402	NATURAL GAS	1C	5	V2
YOAKUM	O&G	WASSON GAS PLANT	OCP#3427	OXY USA (FORMERLY OCCIDENTAL PERMIAN LTD)	33.0061	-102.8097	TPH, BTEX, PSH, CHLORIDE	0	4	V2

Table 2a. Summary of RRC Groundwater Contamination Cases

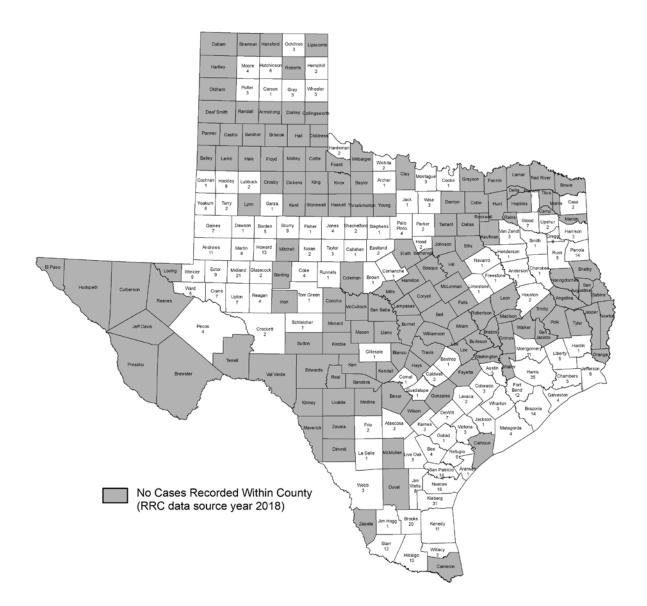
DIVISION/PROGRAM	% OF RRC TOTAL	% OF REPORT TOTAL		
O&G/BRP	4	1%	0%	
O&G/OCP	458	83%	14%	
O&G/VCP	31	6%	1%	
O&G/CU	34	6%	1%	
O&G/COMP	23	4%	1%	
SURFACE MINING	0			
Total Number Of Cases Regulated by the RRC:	551	100%	17%	
Number Of New Cases Regulated by the RRC:	50	9.1%	1.5%	
Number Of Counties With Cases:	114			

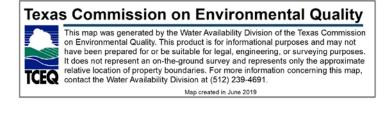
Figure 11. RRC Enforcement Status Summary

This figure shows a matrix chart with the number of contamination cases for the TCEQ that fall within each combination of enforcement status (column 1) and activity status (row 1) codes. For additional information on these codes, refer to the <u>Enforcement Status Matrix</u> within the <u>User's Guide (Section III)</u> of this report.

Enforcement Status Codes		1	2	3	4	5	6
"5" - FORMAL ACTION - State oilfield cleanup funds and/or federal funds expended.	5	1	2	5	4	5	0
"4" - FORMAL ACTION - Judiciary court or attorney general referral.	4	0	0	0	1	1	0
"3" - FORMAL ACTION - Legal enforcement action or show-cause hearing referral.	3	1	1	2	3	1	0
"2" - STAFF ACTION – District Office initiated action."2D" Referred to another agency	2	1	11	7	12	5	1
 "1" - DISCOVERY – "1A" by routine inspection, "1B" by data review, "1C" initiated by complaint, or "1D" referred by other agency 	1	2	10	27	64	25	2
"0" - DISCOVERY – Self-reported by operator	0	12	10	50	170	119	9
		fully investigated		Action Planning: Corrective action		<i>"5" - Action Monitoring</i> Corrective action is periodically observed for effectiveness.	 "6" - Action Complete; no further action required. "6A" Remediation completed. "6B" Source eliminated. "6C" Institutional or engineering controls in effect.

Figure 12. RRC County Contamination Map





VI. APPENDICES

<u>Appendix 1.</u>	Members and Representatives of the TGPC
<u>Appendix 2.</u>	Texas Groundwater Protection Policy
<u>Appendix 3.</u>	Groundwater Classification System
<u>Appendix 4.</u>	Rules of the Texas Groundwater Protection Committee
<u>Appendix 5.</u>	TCEQ Rules on Spill Prevention and Control
<u>Appendix 6.</u>	District and Regional Offices
<u>Appendix 7.</u>	Contacts for Agencies and Programs
<u>Appendix 8.</u>	Inactive /Closed Cases

Appendix 1. Members and Representatives of the TGPC

	Chair—Texas Commission on Environmental Quality									
Toby Baker, Executive Director MC-109 Texas Commission on Environmental Quality P.O. Box 13087 Austin TX 78711-3087 Phone: (512) 239-3900; Fax: (512) 239-3939	Designated Chairman: Cary L. Betz, P.G., Manager Permit Support, Compliance and Groundwater Section TCEQ Office of Water, Water Availability Division MC-160 P.O. Box 13087 Austin TX 78711-3087 Phone: (512) 239-4506; Fax: (512) 239-2214 E-mail: <u>cary.betz@tceq.texas.gov</u>									
Vice-Chair—Texas	Water Development Board									
Jeff Walker, Executive Administrator Texas Water Development Board P.O. Box 13231 Austin TX 78711-3231 Phone: (512) 463-7847; Fax: (512) 475-2053	Designated Vice-Chairman: Larry French, PG, Director Groundwater Division Texas Water Development Board P.O. Box 13231; Austin TX 78711-3231 Phone: (512) 463-5067; Fax: (512) 936-0816 E-mail: <u>larry.french@twdb.texas.gov</u>									
Railroad C	ommission of Texas									
Wei Wang, Executive Director Railroad Commission of Texas P.O. Box 12967 Austin TX 78711-2967 Phone: (512) 463-7158 /(877) 228-5740 Fax: (512) 463-7161	Designated Representative: James Harcourt, P.G. Site Remediation, Oil and Gas Division Railroad Commission of Texas P.O. Box 12967 Austin TX 78711-2967 Phone: (512) 463-6550; Fax: (512) 463-2388									
Texas State Soil an	E-mail: <u>ashley.correll@rrc.texas.gov</u> d Water Conservation Board									
Rex Isom, Executive Director Texas State Soil and Water Conservation Board 1497 Country View Lane Temple TX 76504 Phone: (254) 773-2250 /(800) 792-3485 Fax: (254) 773-3311	Designated Representative: T.J. Helton, Coordinator Nonpoint Source Program Texas State Soil and Water Conservation Board 1497 Country View Lane Temple TX 76504 Phone: (254) 773-2250, ext. 234 Fax: (254) 773-3311 E-mail: <u>thelton@tsswcb.texas.gov</u>									
Texas Depa	Texas Department of Agriculture									
Jason Fearneyhough, Deputy Commissioner Texas Department of Agriculture P.O. Box 12847 Austin TX 78711-2847 Phone: (512) 463-1408; Fax: (888) 223-8861	Designated Representative: David Villarreal, PhD Environmental Specialist Texas Department of Agriculture P.O. Box 12847 Austin TX 78711-2847 Phone: (512) 463-7481; Fax: (888) 216-9834 E-mail: david.villarreal@texasagriculture.gov									

Texas Department of State Health Services									
John William Hellerstedt, MD, Commissioner of Health Texas Department of State Health Services P.O. Box 149347 Austin TX 78714-9347 Phone: (512) 776-7363; Fax: (512) 776-7477	Designated Representative: Evelyn Reátegui-Zirena, Ph. D., Toxicologist Health Assessment & Toxicology Program Texas Department of State Health Services PO Box 149347, MC-1964 Austin TX 78714-9347 Phone: (512) 776-6379; Fax: (512) 776-7222 E-mail: Evelyn.Reategui-Zirena@dshs.texas.gov								
Texas Department	of Licensing and Regulation								
David Gunn Texas Department of Licensing and Regulation Well Driller/Pump Installer/Abandoned Well Referral Program PO Box 12157 Austin TX 78711 Phone: (512) 334-5539; Fax: (512) 463-8616	<i>Designated Representative:</i> Same								
E-mail: <u>david.gunn@tdlr.texas.gov</u>									
Texas Alliance	of Groundwater Districts								
Dirk Aaron, President, TAGD General Manager, Clearwater Underground Water Conservation District P.O. Box 1989 Belton, TX 76513	<i>Designated Representative:</i> David A. Van Dresar General Manager, Fayette County GCD 255 Svoboda Lane, Room 115 La Grange, TX 78945								
Phone: (254) 933-0120; Fax: (254) 933-8396	Phone: (979) 968-3135; Fax: (979) 968-3194 E-mail: <u>david@fayettecountygroundwater.com</u>								
Texas A&M	M AgriLife Research								
Patrick J. Stover, Director Texas A&M AgriLife Research Mail Stop: 2142 TAMU College Station TX 77843 Phone: (979) 845-8486; Fax: (979) 458-4765	Designated Representative John C. Tracy, Ph.D., Director Texas Water Resources Institute 2118 TAMU College Station TX 77843-2118 Phone: (979) 862-7221; Fax: 979-845-8554 E-mail: john.tracy@ag.tamu.edu								
Bureau of Economic Geology	y of The University of Texas at Austin								
Scott Tinker, Ph.D., Director Bureau of Economic Geology The University of Texas at Austin University Station, Box X Austin TX 78713-8924 Phone: (512) 471-0209; Fax: (512) 471-0140	Designated Representative Bridget R. Scanlon, Ph.D., Senior Research Scientist Bureau of Economic Geology The University of Texas at Austin University Station, Box X Austin TX 78713-8924 Phone: (512) 471-8241; Fax: (512) 471-0140 E-mail: <u>bridget.scanlon@beg.utexas.edu</u>								

*Web sites for each TGPC member may be accessed on the TGPC website: <u>https://tgpc.texas.gov/</u>

Appendix 2. Texas Groundwater Protection Policy

Texas Water Code, Subchapter J (Groundwater Protection), <u>§26.401</u> (Legislative Findings), effective September 1, 1989

- a) "The legislature finds that:
 - 1) in order to safeguard present and future groundwater supplies, usable and potentially usable groundwater must be protected and maintained;
 - 2) protection of the environment and public health and welfare requires that groundwater be kept reasonably free of contaminants that interfere with present and potential uses of groundwater;
 - 3) groundwater contamination may result from many sources, including current and past oil and gas production and related practices, agricultural activities, industrial and manufacturing processes, commercial and business endeavors, domestic activities, and natural sources that may be influenced by or may result from human activities;
 - 4) the various existing and potential uses are important to the state economy; and,
 - 5) aquifers vary both in their potential for beneficial use and in their susceptibility to contamination.
- b) The legislature determines that consistent with the protection of the public health and welfare, the propagation and protection of terrestrial and aquatic life, the protection of the environment, the operation of existing industries, and the maintenance and enhancement of the long-term economic health of the state, it is the goal of groundwater policy in this state that the existing quality of groundwater not be degraded. This goal of nondegradation does not mean zero-contaminant discharge.
- c) It is the policy of this state that:
 - 1) discharges of pollutants, disposal of wastes, or other activities subject to regulation by state agencies be conducted in a manner that will maintain present uses and not impair potential uses of groundwater or pose a public health hazard; and
 - 2) the quality of groundwater be restored if feasible.
- d) The legislature recognizes the important role of the use of the best professional judgment of the responsible state agencies in attaining the groundwater goal and policy of this state."

Source: Texas Constitution and Statutes website <<u>http://www.statutes.legis.state.tx.us/Docs/WA/htm/WA.26.htm#26.401</u>>

Appendix 3. Groundwater Classification System

<u>Purpose</u>

The Texas Groundwater Protection Committee and its member agencies recognize that groundwater classification is an important tool to be used in the implementation of the groundwater policy contained in TWC, §26.401. Through classification, the groundwaters in the state can be categorized and protection or restoration measures can then be specified by member agencies according to the quality and present or potential use of the groundwater.

There are four basic classes of groundwater, each defined based on general quality as determined by the total dissolved solids concentration (Figure 13). The names and concentration ranges are based on traditional nomenclature associated with each class. Quality also determines usability; however, it is implicit in this classification that a water-bearing zone must be able to produce sufficient quantities of water to meet its intended use. The examples of use are intended to describe some of the common uses of these classes and are not meant to be exclusive of other uses which might arise due to unusual circumstances or application of new technology such as desalinization.

Applications

This groundwater classification system applies to all groundwaters in the state. In assigning a classification, the member agencies shall endeavor to use the natural quality of the groundwater that is unaffected by discharges of pollutants from human activities.

All usable and potentially usable groundwaters are subject to the same protection afforded the nondegradation policy goal of the TWC, §26.401. This section further states that nondegradation does not mean zero-contaminant discharge. Starting with this nondegradation policy goal, protection or restoration measures can be varied according to the response level set by the classification and guidance of this narrative so long as the following conditions are met:

- a) Current groundwater uses are not impaired;
- b) Potential groundwater uses are not impaired;
- c) A public health hazard is not created; and
- d) The quality of groundwater is restored if feasible.

In determining protection or restoration measures, the member agencies should consider all beneficial uses to which groundwater of a given quality can currently or potentially be put. Generally, the use of groundwater requiring the highest degree of protection or restoration is human consumption as drinking water. Protection for this use will also be protective of all other current or potential uses in almost all circumstances. The suitability of a zone for use as a human drinking water supply can be based on the quality and quantity of the water it contains as well as its ability to produce enough water to meet its intended use. These considerations facilitate defining two response levels for assigning protection or restoration measures that are commensurate with the potential to impact human health and the environment.

- **Level I** response for the fresh, slightly saline and moderately saline classes should be based on the current or potential use as a human drinking water supply.
- **Level II** response for the very saline to brine class should be based on indirect exposure (i.e., by means other than drinking) or no human consumption.

Evaluations

In specifying a protection or restoration measure, member agencies must apply best professional judgement on a case-by-case basis. Evaluations to be made include but are not limited to such factors as yield, the availability of alternate sources of water, any background concentrations of naturally occurring constituents, the effects of constituents on usability, traditional and potential beneficial uses of the water, economic and technical feasibility of treatment and projected needs for and types of impacts on these groundwaters. In instances where there is a likelihood of hydrologic interconnection with resultant potential for contaminant movement from a given groundwater zone to a surface water body or other groundwater zones, protection and restoration measures for that zone should be determined by the quality and current and potential use of the receiving waters.

Additional Function

This classification system is intended to be implemented by member agencies as an integral part of their groundwater quality programs. In addition to its response setting function, the classification system can also serve as a common basis among the various programs to foster consistency. It can also be used as a mapping tool to delineate specific areas in need of more detailed groundwater quality management. The Committee recognizes the important contributions of all agencies that compile such data and supports the continuing efforts to enhance the statewide database.

Figure 13. Groundwater Classification System of the TGPC

CLASS	QUALITY (TDS concentration)*	EXAMPLES OF USE	AGENCY RESPONSE		
Fresh	0 - 1,000 mg/l	Drinking and all other uses.	Level I: Protection or restoration measures based on current use as a human drinking water supply.		
Slightly Saline	>1,000 - 3,000 mg/l	Drinking if fresh water is unavailable, livestock watering, irrigation, industrial, mineral extraction, oil and gas production.	Level I		
Moderately Saline	>3,000 - 10,000 mg/l	Potential/future drinking and limited livestock watering and irrigation if fresh or slightly saline water is unavailable; industrial, mineral extraction, oil and gas production.	Level I		
Very Saline to Brine	>10,000 mg/l	Mineral extraction, oil and gas production.	Level II: Protection or restoration measures based on indirect exposure or no human consumption.		

*"Quality" refers to the concentration range of total dissolved solids (TDS) in milligrams per liter (mg/l) of water.

Appendix 4. Rules of the TGPC

Title 31. NATURAL RESOURCES AND CONSERVATION, Part 18. TEXAS GROUNDWATER PROTECTION COMMITTEE

Chapter 601. GROUNDWATER CONTAMINATION REPORT

Subchapter A. GENERAL PROVISIONS RELATING TO PUBLIC FILES AND JOINT REPORT

§601.1. Purposes of Rules, adopted to be effective March 29, 1991, and amended to be effective August 16, 2006.

"The purposes of this chapter are:

- (1) to implement duties and responsibilities assigned to the committee under Texas Water Code, §26.406, concerning the maintenance by member agencies of public files containing documented cases of groundwater contamination and the publication by the committee, in conjunction with the commission, of annual groundwater monitoring and contamination reports;
- (2) to establish general policies of the committee to guide that implementation; and
- (3) to specify the form and content of the notice of groundwater contamination required under <u>Texas</u> <u>Water Code, §26.408</u>."
- **§601.2.** Applicability, adopted to be effective March 29, 1991, and amended to be effective September 13, 1998, July 28, 2002, August 16, 2006, and August 10, 2014.
- "This chapter specifically applies to each state agency or organization having membership on the committee. The committee is composed of:
- (1) the Texas Commission on Environmental Quality;
- (2) the Texas Department of State Health Services;
- (3) the Texas Department of Agriculture;
- (4) the Railroad Commission of Texas;
- (5) the Texas Water Development Board;
- (6) the Texas Alliance of Groundwater Districts;
- (7) the Texas A&M AgriLife Research;
- (8) the Bureau of Economic Geology of the University of Texas at Austin;
- (9) the Texas State Soil and Water Conservation Board; and
- (10) the Water Well Drillers and Water Well Pump Installers Program of the Texas Department of Licensing and Regulation."
- **§601.3. Definitions**, adopted to be effective March 29, 1991, and amended to be effective September 13, 1998, July 28, 2002, and August 16, 2006.

"The following words and terms, when used in this chapter, have the following meanings.

- (1) Act House Bill 1458 (71st Legislature, 1989) codified, with amendments, as <u>Texas Water Code</u>, <u>§§26.401 26.408</u>.
- (2) Commission Texas Commission on Environmental Quality.
- (3) Committee Texas Groundwater Protection Committee.
- (4) Documented groundwater contamination A case of groundwater contamination in which a member agency has an established procedure for making a determination based on the quality of groundwater

and the information pertinent to making the determination is maintained by that member agency under §601.4(b) of this title (relating to Public Files).

- (5) Enforcement action Any action of the member agencies, identified in §601.2 of this title (relating to Applicability), that accomplishes or requires the identification, documentation, monitoring, assessing, or remediation of groundwater contamination.
- (6) Groundwater Water below the land surface in a zone of saturation.
- (7) Groundwater contamination The detrimental alteration of the naturally occurring physical, thermal, chemical, or biological quality of groundwater. Except for an underground source of drinking water granted an aquifer exemption by the commission with concurrence from the United States Environmental Protection Agency in accordance with 40 Code of Federal Regulations Parts 144 146, and 30 TAC Chapter 331 (relating to Underground Injection Control), groundwater contamination, for purposes of inclusion of cases in the public files and the joint groundwater monitoring and contamination report, is limited to contamination reasonably suspected of having been caused by activities or by entities under the jurisdiction of the member agencies identified in §601.2 of this title (relating to Applicability) and affecting groundwater that contains a concentration of:
 - (A) less than or equal to 10,000 milligrams per liter (mg/liter) of dissolved solids; or
 - (B) greater than 10,000 mg/liter of dissolved solids if it is:
 - (i) currently extracted for beneficial use such as domestic, industrial, or agricultural purposes; or
 - (ii) hydrologically connected with, and with the potential for contaminant movement to, a surface water body or another zone of groundwater that has a concentration of less than or equal to 10,000 mg/liter of dissolved solids.
- (8) Member agency A state agency or organization designated by law under Texas Water Code, §26.403(c), to serve on the committee and be subject to its rules. Member agencies are listed in §601.2 of this title (relating to Applicability). Member agencies having responsibilities related to protection of groundwater include the commission, the Department of Agriculture, the Railroad Commission of Texas, and the State Soil and Water Conservation Board."
- **§601.4. Public Files**, adopted to be effective March 29, 1991, and amended to be effective September 13, 1998 and August 16, 2006.
- (a) "Subject to the limitations provided by the <u>Texas Water Code</u>, <u>§§26.401-26.408</u> (the Act), and the Texas Public Information Act, Texas Government Code, Chapter 552, information collected, assembled, or maintained by the committee and the member agencies having responsibilities related to protection of groundwater under the Act is a public record open to inspection and copying during regular business hours.
- (b) Each member agency having the responsibilities related to the protection of groundwater under the Act shall maintain a public file of all documented cases of groundwater contamination that are reasonably suspected of having been caused by activities regulated by the member agency."
- **§601.5. Joint Groundwater Monitoring and Contamination Report**, adopted to be effective March 29, 1991, and amended to be effective September 13, 1998, July 28, 2002, and August 16, 2006.

"In conjunction with the commission, the committee shall publish not later than April 1 of each year a joint groundwater monitoring and contamination report covering the activities and findings of the committee made during the previous calendar year. The report must:

(1) describe the current status of groundwater monitoring programs conducted by or required by each member agency at regulated facilities or in connection with regulated facilities;

- (2) contain a description of each case of groundwater contamination documented during the previous calendar year and of each case of groundwater contamination documented during previous years for which enforcement action was incomplete at the time of issuance of the preceding report; and
- (3) indicate the status of enforcement action for each case of groundwater contamination that is included in the report."

Subchapter B. NOTICE OF GROUNDWATER CONTAMINATION

§601.10. Form and Content of Groundwater Contamination Notice, effective November 12, 2003

"When notice of groundwater contamination, as defined in §601.3(7) of this title (relating to Definitions), is provided under <u>Texas Water Code</u>, <u>§26.408</u> to the owner of a private drinking water well that may be affected by the contamination and to each applicable groundwater conservation district, the notice shall:

- (1) be in writing; and
- (2) contain, at a minimum, the following information;
 - a) the name of the contaminant or contaminants;
 - b) the range of analytical results for the contaminant or contaminants measured in the area or well to date;
 - c) possible health effects of the contaminant or contaminants;
 - d) possible source or sources for this type of contamination;
 - e) suggested actions and precautions potentially impacted well owners could take; and
 - f) who to contact for more information."

Source: Texas Secretary of State website, Texas Administrative Code <<u>http://texreg.sos.state.tx.us/public/readtac\$ext.ViewTAC?tac_view=4&ti=31&pt=18&ch=601</u>>

Appendix 5. TCEQ Rules on Spill Prevention and Control

The TCEQ adopted <u>30 TAC §§327.1-327.5</u> (*"Spill Prevention and Control"*), effective on May 23, 1996. 30 TAC, §327.1 (Applicability) was amended with effective dates of December 26, 1996 and June 2, 2016; and §327.5 (Actions Required) was amended with effective dates of December 26, 1999 and September 23, 1999. In addition, §327.32, related to Reporting Requirements for Certain Accidental Discharges or Spills of Treated or Untreated Wastewater at Wastewater Treatment Facilities or Collection Systems, was adopted with an effective date of June 2, 2016.

A reportable discharge or spill is an unauthorized discharge or spill of oil, petroleum product, used oil, hazardous waste, industrial solid waste, or other substances into the environment in a quantity equal to or greater than a reportable quantity (RQ) listed in Figure 14:

Figure 14. Spill Response Reportable Quantities Adapted From 30 TAC, §327.4

Type of Material Spilled	Released Onto Land	Released Into Water
Hazardous substances	Refer to specific substances as listed in Title 40, CFR §302.4, ("Designation of Hazardous Substances). The RQ is included in Table 302.4, the column marked "Final RQ."	See the "Final RQ" in Table 302.4 in 40 CFR, §302.4; however, if the final RQ is >100 pounds in Table 302.4, then the RQ is 100 pounds.
Crude oil and oil other than that defined as petroleum product or used oil	210 gallons (five barrels)	quantity sufficient to create a sheen
Petroleum product and used oil	25 gallons; except for petroleum storage tank exempted facilities, the RQ is 210 gallons (five barrels)	quantity sufficient to create a sheen
Industrial solid waste or other substances		100 pounds

¹ CFR means the Code of Federal Regulations

Notification Requirements

According to 30 TAC, §327.3, upon determining that a reportable discharge or spill has occurred, the responsible person must notify the TCEQ as soon as possible but no later than 24 hours after its discovery. The responsible person must notify one of the following entities:

- 1. For all spills other than petroleum industry spills, either of the following:
 - a. the State Emergency Response Commission (SERC) via the State of Texas 24-Hour Spill-Reporting Hotline at **1-800-832-8224**; or

- b. between 8:00 and 5:00 p.m. weekdays, the TCEQ Regional Office in which the discharge or spill occurred. TCEQ's Regional Office telephone numbers are included in <u>Appendix 6</u>.
- 2. For petroleum industry spills: the Texas RRC, at (512) 463-6788.

The initial notification must contain, to the extent known, the following information:

- 1. the name, address, and telephone number of the person making the telephone report;
- 2. the date, time, and location of the discharge or spill;
- 3. a specific description or identification of the substances discharged or spilled;
- 4. an estimate of the quantity discharged or spilled;
- 5. the duration of the incident;
- 6. the name of the surface water or a description of the waters in the state affected or threatened by the discharge or spill;
- 7. the source of the discharge or spill;
- 8. a description of the extent of actual or potential water pollution or harmful impacts to the environment and an indication of any environmentally sensitive areas or natural resources at risk;
- 9. if other than the person making the telephone report, the names, addresses, and telephone numbers of the responsible person and the contact person at the location of the discharge or spill;
- 10. a description of any actions that have been taken, are being taken, and will be taken to contain and respond to the discharge or spill;
- 11. any known or anticipated health risks;
- 12. the identity of any governmental representatives, including local authorities or third parties, responding to the discharge or spill; and
- 13. any other information that may be significant to the response action.

If the discharge or spill creates an imminent health threat, the responsible person (RP) must immediately notify and cooperate with local emergency authorities in providing support to implement appropriate notification and response actions (e.g., the fire department, fire marshal, law enforcement authority, health authority, or Local Emergency Planning Committee as appropriate). The local emergency authority must implement (as necessary) its emergency management plan, which may include notifying and evacuating affected persons. In the absence of a local emergency authority, the RP must take reasonable measures to notify potentially affected persons of the imminent health threat.

The RP must immediately abate and contain the discharge or spill and must cooperate fully with the TCEQ and local emergency authorities. The RP must also begin reasonable response actions, which may include:

- 1. arrival of the responsible party or response personnel hired by the RP to the site of the discharge or spill,
- 2. attempting to stop the discharge or spill,
- 3. minimizing the impact to the public health and the environment,
- 4. neutralizing the effects of the incident,
- 5. removing the discharged or spilled substances, or
- 6. managing the wastes.

Within 30 working days of the discovery of the discharge or spill, the RP must submit written information to the appropriate TCEQ Regional Manager describing the details of the discharge or spill and supporting the adequacy of the response action. A report is not required for spills occurring during the normal course of transportation which are reported to the U.S. Department of Transportation under 49 CFR, §171.16. If a spill cannot be cleaned up within 180 days of the date it was reported, the RP is required to clean up the spill in accordance with the TCEQ's risk-based corrective action rules.

<u>Applicability</u>

The TCEQ's Spill Prevention and Control Rules apply to discharges or spills that result in a release to the environment within the territorial limits of the state, including the coastal waters of the state. The rules do not apply to the following:

- 1. Discharges or spills of oil that enter or threaten to enter the coastal waters of the state. Except for spills of oil of 240 barrels or less for which the Railroad Commission of Texas (RRC) is the on-scene coordinator, such discharges or spills are regulated by the Texas General Land Office under the Oil Spill Prevention and Response Act of 1991, the Texas Natural Resources Code, Chapter 40, Subchapters C, D, E, F, and G;
- 2. Discharges or spills from activities subject to the jurisdiction of the RRC under TWC, §26.131;
- 3. Releases only to air;
- 4. The lawful placement of waste or accidental discharge of material into a solid waste management unit registered or permitted under 30 TAC Chapter 335, Subchapter A (relating to Industrial Solid Waste and Municipal Hazardous Waste in General);
- 5. Units and activities regulated under the authority of the TWC, Chapter 26, Subchapter I (relating to Underground and Aboveground Storage Tanks);
- 6. The lawful application of materials, including but not limited to fertilizers and pesticides, to land or water;
- 7. Discharges that are authorized by a permit, order, or rule issued under federal law or any other law of the state, provided, that discharges not so authorized are reported under the Spill Prevention and Control Rules unless the permit, order, or other TCEQ rule provides an applicable reporting requirement;
- 8. Discharges or spills that are continuous and stable in nature, and are reported to the U.S. Environmental Protection Agency under 40 CFR, §302.8; or
- 9. Discharges or spills occurring during the normal course of rail transportation about which carriers are required to give notice and report in accordance with 49 CFR, §§171.15 and 171.16.
- 10. Accidental discharges or spills of treated or untreated wastewater that are reported in accordance with 30 TAC §305.132 (relating to Special Conditions for Certain Wastewater Discharges).

Wastewater Spills and Accidental Discharges

Additionally, the TCEQ adopted 30 TAC §§319.302.1-302.3 (Public Notice of Spills or Accidental Discharges from Wastewater Facilities Owned or Operated by Local Governments), which became effective December 30, 1999. These rules require:

1. The owner of a facility must designate a responsible individual to comply with the rules. For the purposes of these requirements, "owner" may refer to this responsible individual designated by the owner.

- 2. In addition to the noncompliance notification to the TCEQ required by 30 TAC, §305.125(9) (relating to Standard Permit Conditions) and any notification required under 30 TAC, Chapter 327 (relating to Spill Prevention and Control), the owner must notify appropriate local government officials and the local media whenever one of the following types of spills occurs:
 - a. a spill that the facility owner knows or has reason to know, will adversely affect a public or private source of drinking water (regardless of volume);
 - b. a spill with a volume of 50,000 gallons or more where one or more of the following conditions also exists:
 - i. the spill occurs within ½-mile of a public or private source of drinking water;
 - ii. the spill occurs within ½-mile of a private drinking water well and that private well is located within ½-mile of a public water supply well;
 - iii. the spill occurs within ½-mile up-gradient of a surface water intake for a drinking water source;
 - iv. the spill occurs in an active groundwater recharge area;
 - v. the spill occurs up-gradient and within ½-mile of a karst terrain or shallow alluvial well that is a source of drinking water; or
 - c. a spill of 100,000 gallons or more.
- 3. The owner must issue the notice using a TCEQ approved form as provided in 30 TAC, §319.303 as quickly as possible, but not later than 24 hours after becoming aware of the spill. The notice must be delivered in an expeditious manner, either by hand-delivery, facsimile, e-mail, or by phone with follow-up written notice.
- 4. Immediately after giving notice to appropriate local government officials and local media, the owner must report to the appropriate TCEQ regional office that it made the required notice.

Reporting of Certain Spills at Facilities Owned or Operated by Local Government

Senate Bill (SB 912), passed by the 84th Texas Legislature, 2015, amended the TWC, §26.039 to allow individuals to report certain accidental discharges or spills of treated or untreated wastewater on a monthly basis from wastewater treatment facilities or collection systems owned or operated by a local government. The legislation also required TCEQ to establish standard methods for calculating the volume of accidental discharges or spills of treated or untreated or untreated wastewater related to this section; to consider compliance history of the individual; and to establish procedures for formatting and submitting a monthly summary. To implement this legislation, TCEQ amended 30 TAC, Chapter 327 to add §327.32, effective June 2, 2016.

In order to qualify for the monthly reporting option under the new rules, each individual accidental discharge or spill must meet the following characteristics:

- (1) Have a volume of no more than 1,000 gallons
- (2) Not be associated with another simultaneous accidental discharge or spill of treated or untreated wastewater;
- (3) Is controlled or removed before it enters water in the state or adversely affects a public or private source of drinking water; and
- (4) Is not otherwise subject to local regulatory control and reporting requirements.

In addition, the monthly reporting is only available if the TCEQ has not required more frequent reporting based on the RP's history of noncompliance.

If the above requirements are met, the RP must submit a monthly summary by the 20th day of the month for each accidental discharge or spill that occurred during the previous month. The summary must include, at a minimum:

- (1) the location, volume, and content of the accidental discharge or spill;
- (2) a description of the accidental discharge or spill;
- (3) the cause of the accidental discharge or spill;
- (4) dates and times of the accidental discharge or spill; and
- (5) steps taken to reduce, eliminate, and prevent recurrence of the accidental discharge or spill.

Records of all accidental discharges or spills of treated or untreated wastewater under these rules must be kept on-site for at least three years.

This rule amendment at 30 TAC, §327.32(e) also provides methods to determine the volume of an accidental discharge or spill, including:

- (1) *Visual estimate.* If the accidental discharge or spill is less than 55 gallons, then using a standard five-gallon bucket for reference, first estimate the number of buckets that the discharge/spill would fill, then multiply the result by five to obtain the number of gallons. If the discharge/spill is larger than 55 gallons, then using a standard 55 gallon barrel for reference, estimate the number of barrels that would be filled and then multiply by 55 to estimate the number of gallons.
- (2) *Measured volume.* Identify the length, width, and depth of the contained accidental discharge or spill in feet and calculate the volume by multiplying length by width by depth by 7.5 (the conversion factor from cubic feet to gallons).
- (3) *Duration and flow rate.* Identify separate estimates for the duration and the flow rate of the accidental discharge or spill. The estimated volume is calculated by multiplying the duration (hours or days) by the flow rate (gallons/hour or gallons/day).
- (4) *Other methods.* The RP may use other volumetric calculation methodologies, so long as such methodologies include procedures to identify a duration, flow rate, depth, affected area, and total quantity of each spill (including, as appropriate, reference to estimation tools such as barrels, for example), and such methodology is consistent with standard and accepted industry practices. Such alternative methodologies must be identified in the monthly report.

Additional information on spills is available on TCEQ's web site: https://www.tceq.texas.gov/response/spills.

Appendix 6. District and Regional Offices

Texas Commission on Environmental Quality

Railroad Commission of Texas

Groundwater Conservation Districts



AREA & REGIONAL OFFICES

COASTAL AND EAST TEXAS

Area Director: Jonathan Walling, MC 172 P.O. Box 13087 • Austin, TX 78711-3087

12100 Park 35 Circle • Austin, TX 78753 512-239-2295 • FAX: 512-239-4390

NORTH CENTRAL AND WEST TEXAS

Region 4, Dallas/Fort Worth • Region 8, San Angelo

Area Director: Randy J. Ammons

Region 1, Amarillo • Region 2, Lubbock • Region 3, Abilene

5012 50th St, Ste. 100 • Lubbock, TX 79414-3426 806-796-7092 • FAX: 806-796-7107

TCEQ AREA OFFICES

BORDER AND PERMIAN BASIN

Region 6, El Paso • Region 7, Midland Region 15, Harlingen • Region 16, Laredo Area Director: David A. Ramirez 1804 W. Jefferson Ave. • Harlingen, TX 78550-5247 956-425-6010 • FAX: 956-412-5059

CENTRAL TEXAS

Region 9, Waco • Region 11, Austin • Region 13, San Antonio Area Director: Susan Jablonski, P.E., MC 172 P.O. Box 13087 • Austin, TX 78711-3087 12100 Park 35 Circle • Austin, TX 78753 512-239-6731 • FAX: 512-239-4390

1 - AMARILLO

Regional Director: Brad Jones 3918 Canyon Dr. Amarillo, TX 79109-4933 806-353-9251 • FAX: 806-358-9545

2 – LUBBOCK Regional Director: Gary Shipp, P.G. 5012 50th St., Ste. 100 Lubbock, TX 79414-3426 806-796-7092 • FAX: 806-796-7107

3 - ABILENE

Regional Director: Winona Henry, P.E. 1977 Industrial Blvd. Abilene, TX 79602-7833 325-698-9674 • FAX: 325-692-5869

4 - DALLAS/FORT WORTH

Regional Director: Tony Walker 2309 Gravel Dr. Fort Worth, TX 76118-6951 817-588-5800 • FAX: 817-588-5700

Stephenville Office

(Concentrated Animal Feeding Operations) 580 W. Lingleville Rd., Ste. D Stephenville, TX 76401-2209 254-552-1900 or 800-687-7078

5 - TYLER

Regional Director: Leroy Biggers 2916 Teague Dr. Tyler, TX 75701-3734 903-535-5100 • FAX: 903-595-1562

6 - EL PASO

Regional Director: Lorinda Gardner 401 E. Franklin Ave., Ste. 560 El Paso, TX 79901-1212 915-834-4949 • FAX: 915-834-4940

7 - MIDLAND

Regional Director: Lorinda Gardner 9900 W. IH-20, Ste. 100 Midland, TX 79706 432-570-1359 • FAX: 432-561-5512 8 – SAN ANGELO Regional Director: Winona Henry, P.E. 622 S. Oakes, Ste. K San Angelo, TX 76903-7035 325-655-9479 • FAX: 325-658-5431

TCEQ REGIONAL AND WATERMASTER OFFICES

9 – WACO

Regional Director: David Van Soest 6801 Sanger Ave., Ste. 2500 Waco, TX 76710-7826 254-751-0335 • FAX: 254-772-9241

10 - BEAUMONT

Regional Director: Kathryn Sauceda 3870 Eastex Fwy. Beaumont, TX 77703-1830 409-898-3838 • FAX: 409-892-2119

11 - AUSTIN

Regional Director: David Van Soest P.O. Box 13087 • Austin, TX 78711-3087 12100 Park 35 Circle • Austin, TX 78753 512-339-2929 • FAX: 512-339-3795

12 - HOUSTON

Regional Director: Nicole Bealle 5425 Polk St., Ste. H Houston, TX 77023-1452 713-767-3500 • FAX: 713-767-3520

13 – SAN ANTONIO

Regional Director: Joel Anderson 14250 Judson Rd. San Antonio, TX 78233-4480 210-490-3096 • FAX: 210-545-4329

14 - CORPUS CHRISTI

Regional Director: Susan Clewis NRC Bldg., Ste. 1200, 6300 Ocean Dr., Unit 5839 Corpus Christi, TX 78412-5839 361-825-3100 • FAX: 361-825-3101 15 – HARLINGEN Regional Director: Jaime A. Garza 1804 W. Jefferson Ave. Harlingen, TX 78550-5247 956-425-6010 • FAX: 956-412-5059

Region 5, Tyler • Region 10, Beaumont • Region 12, Houston • Region 14, Corpus Christi

16 – LAREDO Regional Director: Jaime A. Garza 707 E. Calton Rd., Ste. 304 Laredo, TX 78041-3887 956-791-6611 • FAX: 956-791-6716

TEXAS WATERMASTERS

Brazos Watermaster: Molly Mohler 6801 Sanger Ave., Ste. 2500 Waco, TX 76710-7826 254-761-3006 • FAX: 254-761-3067

Concho Watermaster: Iliana Delgado 622 S. Oakes, Ste. K San Angelo, TX 76903-7035 325-481-8069 or 866-314-4894 FAX: 325-658-5431

Rio Grande Watermaster: Jose Luna

Eagle Pass Office P.O. Box 1185 • Eagle Pass, TX 78853-1185 1152 Ferry St., Ste. E & F Eagle Pass, TX 78852-4367 830-773-5059 • 800-609-1219 FAX: 830-773-4103

Harlingen Office 1804 W. Jefferson Ave. Harlingen, TX 78550-5247 956-430-6056 or 800-609-1219 FAX: 956-430-6052

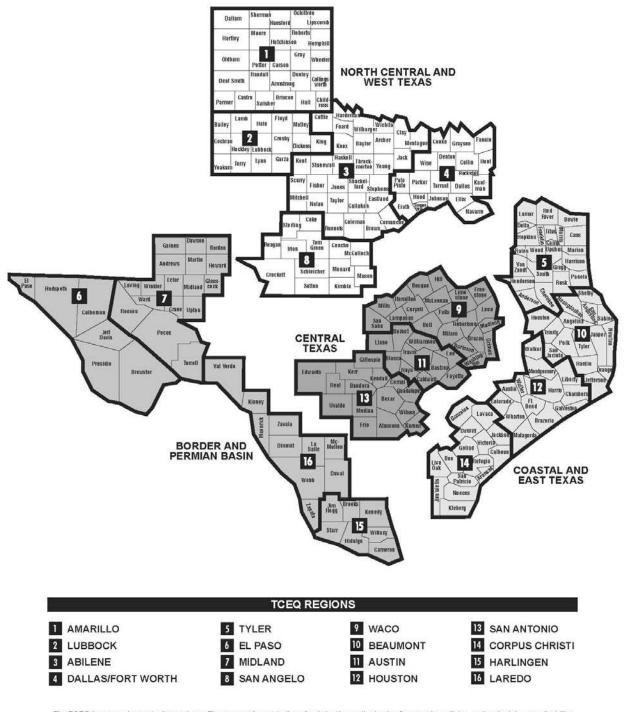
South Texas Watermaster: Iliana Delgado 14250 Judson Rd. San Antonio, TX 78233-4480 210-490-3096 or 800-733-2733 FAX: 210-545-4329

TCEQ rules, publications, agendas and highlights of commission meetings, and other environmental information are available on the TCEQ website at <<</td>Additional region information is available at <</td>www.tceq.texas.gov/goto/regions>.

TCEQ Central Office: P.O. Box 13087, Austin, Texas 78711-3087, 512-239-1000

GI-002 (Rev. 12/3/18)

TCEQ AREAS & REGIONS



The TCEQ is an equal opportunity employer. The agency does not allow discrimination on the basis of race, color, religion, national origin, sex, disability, age, sexual orientation or veteran status. In compliance with the Americans with Disabilities Act, this document may be requested in alternate formats by contacting the TCEQ at 512-239-0010 or 1-800-RELAY-TX (TDD), or by writing PO Box 13087, Austin, TX 78711-3087.

How is our customer service? Fill out our online survey at <www.tceq.texas.gov/customersurvey>.

Railroad Commission of Texas District Offices

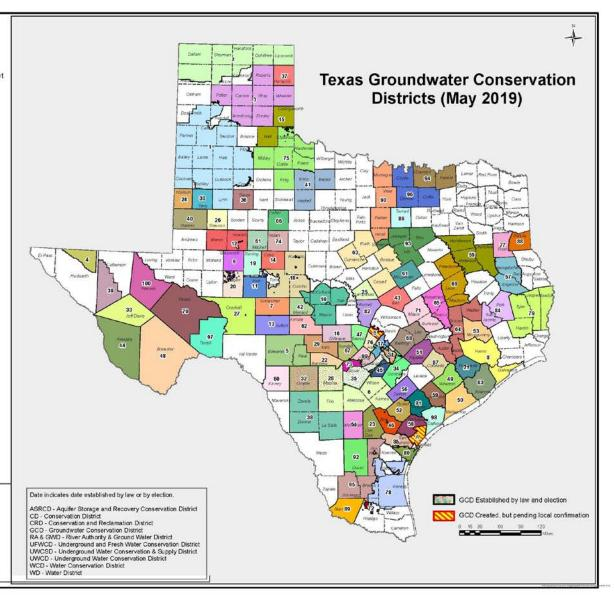
District	City	Address	Phone /FAX
1	San Antonio	112 E. Pecan Street, Suite 705 <u>(map)</u> San Antonio, TX 78205	(210) 227-1313 (210) 227-4822
2	San Antonio	112 E. Pecan Street, Suite 705 <u>(map)</u> San Antonio, TX 78205	(210) 227-1313 (210) 227-4822
3	Houston	1919 N Loop West, Suite 620 (<u>map</u>) Houston, TX 77008	(713) 869-5001 (713) 869-9621
4	Corpus Christi	10320 I-37 (<u>map</u>) Corpus Christi, TX 78410	(361) 242-3113 (361) 242-9613
5	Kilgore	2005 North State Highway 42 (<u>map</u>) Kilgore, TX 75662	(903) 984-3026 (903) 983-3413
6	Kilgore	2005 North State Highway 42 (<u>map</u>) Kilgore, TX 75662	(903) 984-3026 (903) 983-3413
7B	Abilene	3444 North First St, Suite 600 (<u>map</u>) Abilene, TX 79603	(325) 677-3545 (325) 677-7122
7C	San Angelo	622 South Oakes St, Suite J (<u>map</u>) San Angelo, TX 76903	(325) 657-7450 (325) 657-7455
8	Midland	10 Desta Dr, Suite 500 E (<u>map</u>) Midland, TX 79705	(432) 684-5581 (432) 684-6005
8A	Abilene	3444 North First St, Suite 600 (<u>map</u>) Abilene, TX 79603	(325) 677-3545 (325) 677-7122
9	Wichita Falls	5800 Kell Blvd, Suite 300 (<u>map</u>) Wichita Falls, TX 76310	(940) 723-2153 (940) 723-5088
10	Pampa	200 West Foster, Room 300 (<u>map</u>) Pampa, TX 79065	(806) 665-1653 (806) 665-4217

Current office locations may also be found on the RRC web site: <<u>http://www.rrc.state.tx.us/about-us/organization-activities/rrc-locations/></u>

Groundwater Conservation Districts

High Plains UWCD No.1 - 9/29/1951 North Plains GCD - 1/2/1955 Panhandle GCD - 1/21/1956 Hudspeth County UWCD No. 1 - 10/5/1957 Real-Edwards C and R District - 5/30/1959 Evergreen UWCD -8/30/1965 Plateau UWC and Supply District - 3/4/1974 Harris-Galveston Subsidence District- 4/23/1975 8 Glasscock GCD - 8/22/1981 9 10 Hickory UWCD No. 1 - 8/14/1982 11 Irion County WCD - 8/2/1985 12 Permian Basin UWCD - 9/21/1985 13 Sutton County UWCD - 4/5/1986 14 Coke County UWCD - 11/4/1986 15 Mesquite GCD - 11/4/1986 16 Hill Country UWCD - 8/8/1987 17 Barton Springs/Edwards Aquifer CD - 8/13/1987 18 Lipan-Kickapoo WCD - 11/3/1987 19 Sterling County UWCD - 11/3/1987 20 Santa Rita UWCD - 8/19/1989 21 Fort Bend Subsidence District - 8/28/1989 22 Bandera County RA & GWD - 11/7/1989 23 Live Oak UWCD - 11/7/1989 24 Sandy Land UWCD - 11/7/1989 25 Saratoga UWCD - 11/7/1989 26 Mesa UWCD - 1/20/1990 27 Crockett County GCD - 1/26/1991 28 Medina County GCD - 8/26/1991 29 Headwaters UWCD - 11/5/1991 30 South Plains UWCD - 2/8/1992 31 Plum Creek CD - 5/1/1993 32 Uvalde County UWCD - 9/1/1993 33 Jeff Davis County UWCD - 11/2/1993 34 Gonzales County UWCD - 11/2/1994 35 Edwards Aquifer Authority - 7/28/1996 36 Garza County UWCD - 11/5/1996 37 Hemphill County UWCD - 11/4/1997 38 Wintergarden GCD - 1/17/1998 39 Culberson County GCD - 5/2/1998 40 Llano Estacado UWCD - 11/3/1998 41 Rolling Plains GCD - 1/26/1999 42 Menard County UWCD - 8/14/1999 43 Clearwater UWCD - 8/21/1999 44 Presidio County UWCD - 8/31/1999 45 Guadalupe County GCD - 11/14/1999 46 Bee GCD - 1/20/2001 47 Blanco-Pedernales GCD - 1/23/2001 48 Brewster County GCD - 11/6/2001 49 Coastal Bend GCD - 11/6/2001 50 Coastal Plains GCD - 11/6/2001 51 Fayette County GCD - 11/6/2001

52 Goliad County GCD - 11/6/2001 Lone Star GCD - 11/6/2001 53 54 McMullen GCD - 11/6/2001 55 Neches & Trinity Valleys GCD -11/6/2001 56 Pecan Valley GCD - 11/6/2001 57 Pineywoods GCD - 11/6/2001 58 Refugio GCD - 11/6/2001 59 Texana GCD - 11/6/2001 60 Kinney County GCD - 1/12/2002 Lone Wolf GCD - 2/2/2002 61 62 Kimble County GCD - 5/3/2002 63 Middle Trinity GCD - 5/4/2002 64 Bluebonnet GCD - 11/5/2002 65 Brazos Valley GCD - 11/5/2002 66 Clear Fork GCD - 11/5/2002 67 Cow Creek GCD - 11/5/2002 68 Lost Pines GCD - 11/5/2002 69 Mid-East Texas GCD - 11/5/2002 70 Middle Pecos GCD - 11/5/2002 Post Oak Savannah GCD - 11/5/2002 71 72 Red Sands GCD - 11/5/2002 73 Trinity Glen Rose GCD - 11/5/2002 74 Wes-Tex GCD - 11/5/2002 75 Gateway GCD - 5/3/2003 76 Hays Trinity GCD - 5/3/2003 Rusk County GCD - 6/5/2004 77 78 Kenedy County GCD - 11/2/2004 79 Southeast Texas GCD - 11/2/2004 80 Corpus Christi ASRCD - 6/17/2005 81 Victoria County GCD - 8/5/2005 82 Central Texas GCD - 9/24/2005 83 Brazoria County GCD - 11/8/2005 84 Lower Trinity GCD - 11/7/2006 85 San Patricio County GCD - 5/12/2007 86 Northern Trinity GCD - 5/15/2007 87 Colorado County GCD - 11/6/2007 88 Panola County GCD - 11/8/2007 89 Starr County GCD - 11/6/2007 90 Upper Trinity GCD - 11/6/2007 Southern Trinity GCD - 6/19/2009 91 92 Duval County GCD - 7/25/2009 93 Prairielands GCD - 9/1/2009 94 Red River GCD - 9/1/2009 95 Brush Country GCD - 11/3/2009 96 North Texas GCD - 12/1/2009 97 Terrell County GCD - 11/6/2012 98 Calhoun County GCD - 11/4/2014 99 Comal Trinity GCD - 6/17/2015 100 Reeves County GCD - 11/3/2015 Pending Confirmation A - Aransas County GCD B- Southwestern Travis County GCD



Texas Commission on Environmental Quality



This map was generated by the Water Availability Division of the Texas Commission on Environmental Quality. This product is for informational purposes and may not have been prepared for or be suitable for legal, engineering, or surveying purposes. It does not represent an on-the-ground survey and represents only the approximate relative location of property boundaries. For more information concerning this map, contact the Water Availability Division at (512) 239-4691.

Map printed May 1, 2019.

Appendix 7. Contacts for Agency Programs

The following persons may be contacted for further information regarding individual programs or for guidance on specific groundwater contamination cases listed under their program's jurisdiction. The file number will be needed in order to obtain more information about a specific groundwater contamination case.

TEXAS COMMISSION ON ENVIRONMENTAL QUALITY

Office of Compliance and Enforcement

Enforcement Division: Rebecca Boyett, Work Leader, Order Compliance Team	512-239-2503
Regional Offices: Tom Heitman, Program Support Section	512-239-3257
Office of Waste	
Waste Permits Division: Arten Avakian, P.G., Municipal Solid Waste Permits Section	512-239-4419
Remediation Division: Kelly Peavler, Special Assistant	512-239-1352
Permitting & Registration Support Division: Ivan Messer, Ph.D., Occupational Licensing Section	512-239-6133
Radioactive Materials Division: Brad Broussard, Technical Specialist	512-239-6380
Office of Water	
Water Quality Division: April Hoh, P.G., Team Leader, Water Quality Assessment Team	512-239-3567
Water Supply Division: Gary Regner, Public Drinking Water Section	512-239-4528
Water Availability Division: Cindy Hooper, P.G., Groundwater Planning & Assessment Team	210-403-4080
Water Quality Planning Division: Kerry Niemann, Manager, Planning & Implementation Section	512-239-0483
BUREAU OF ECONOMIC GEOLOGY	
Center for Sustainable Water Resources: Bridget R. Scanlon, Ph.D.	512-471-8241
DEPARTMENT OF STATE HEALTH SERVICES	
Environmental Surveillance and Toxicology Branch: Emily Hall, MPH, Manager	512-776-2652
RAILROAD COMMISSION OF TEXAS	
Oil and Gas Division: Leslie Bruce, VCP/Brownfields Program Coordinator	512-463-3384
TEXAS DEPARTMENT OF AGRICULTURE	
Environmental & Biosecurity Program: David Villarreal, Ph.D.	512-463-7481
TEXAS A&M AGRILIFE RESEARCH	
Texas Water Resources Institute: John C. Tracy, Director	979-862-7221
TEXAS STATE SOIL AND WATER CONSERVATION BOARD	
Nonpoint Source Program: T.J. Helton, Coordinator	254-773-2250 ext. 234

TEXAS WATER DEVELOPMENT BOARD

Groundwater Monitoring Section: Cody Bjornson	512-936-0841
TEXAS DEPARTMENT OF LICENSING AND REGULATION	
Well Driller/Pump Installer/Abandoned Well Referral Program: David Gunn	512-334-5539
TEXAS ALLIANCE OF GROUNDWATER DISTRICTS	
Dirk Aaron, President	254-933-0120

Appendix 8. Inactive Cases

Table 3, "Inactive Groundwater Contamination Cases, 1994-2017" lists 1,206 cases from the joint reports of 1994 through 2017 that have been closed by a program area or agency, and have been listed in previous reports with an Activity Status Code of 6C, 6D, or 6E. As described in <u>Figure 6b</u>, these codes refer to sites in which agency action is final, though contamination that requires certain controls may still exist at the site.

While enforcement actions may be closed on these cases, the Activity Status Code descriptions allow that groundwater contamination may still be present at the site, and may therefore be of interest to regulatory agencies and the general public.

This list is not a comprehensive inventory. The Activity Status Codes "6D" and "6E" were first implemented in 1995, which is the primary reason that closed case data prior to 1994 was not included in this table. Additionally, an agency or agency program area may have closed an enforcement case in any previous report without providing details on the closure, and groundwater local to the site may still be impacted by contamination. Finally, closed cases will not be reflected in this table for instances where groundwater was determined to have been impacted, but analysis indicated that the contamination was below regulatory action levels and the case was "closed" during the investigation stage.

The codes used in this table are the same as those in the active agency tables (<u>Section</u> <u>V</u>, <u>GROUNDWATER CONTAMINATION CASE DESCRIPTION TABLES</u>)</u>, with the addition of a code indicating the agency originally responsible for the case in Column 2. This table also includes a column indicating the calendar year of the last report in which the cases were listed.

Additional information regarding these cases may be obtained from the agencies listed in the table, and contact information for agency staff members is listed in <u>Appendix 7</u>.

 Table 3. Inactive Groundwater Contamination Cases, 1994-2017

EXPLANATIONS OF FIELDS

COUNTY:	THE COUNTY NAME IS THE FIRST ENTRY IN THE LEFT PORTION OF THE TABLE. IT IS LISTED ONLY ONCE FOR EACH OF THE CASES IN THAT COUNTY.
AGENCY:	TCEQ - TEXAS COMMISSION ON ENVIRONMENTAL QUALITY, OR PREDECESSOR AGENCIES RRC - RAILROAD COMMISSION OF TEXAS TAGD - TEXAS ALLIANCE OF GROUNDWATER DISTRICTS
DIVISION:	DIVISIONS ARE LISTED ONLY ONCE WITH THEIR RESPECTIVE CASES FOR EACH COUNTY. ENF - ENFORCEMENT DIVISION, TCEQ FO - FIELD OPERATIONS, TCEQ RMD : RADIOACTIVE MATTERIALS DIVISION, TCEQ REM/CA - REMEDIATION DIVISION/CORRECTIVE ACTION SECTION, TCEQ REM/CA - REMEDIATION DIVISION/DRY CLEARNERS PROGRAM, TCEQ REM/SF - REMEDIATION DIVISION/DETROLEUM STORAGE TANK PROGRAM, TCEQ REM/SF - REMEDIATION DIVISION/SUPERFUND PROGRAM, TCEQ REM/SF - REMEDIATION DIVISION/SUPERFUND PROGRAM, TCEQ REM/SF - REMEDIATION DIVISION/VOLUNTARY CLEANUP PROGRAM, TCEQ REM/VC - REMEDIATION DIVISION/VOLUNTARY CLEAN UP/INNOCENT OWNER, TCEQ REM/VCO - REMEDIATION DIVISION/VOLUNTARY CLEAN UP/INNOCENT OWNER, TCEQ REM/VCO - REMEDIATION DIVISION/VOLUNTARY CLEAN UP/INNOCENT OWNER, TCEQ REM/VCBA - REMEDIATION DIVISION/NUNICIPAL SOLID WASTE SECTION, TCEQ WPD/MSW - WASTE PERMITS DIVISION/INDUSTRIAL AND HAZARDOUS WASTE SECTION, TCEQ WDD/IHW - WASTE PERMITS DIVISION/INDUSTRIAL AND HAZARDOUS WASTE SECTION, TCEQ WDD/WQAS - WATER QUALITY DIVISION/MATER QUALITY ASSESSMENT SECTION, TCEQ WDD/WQAS - WASTE PERMITS DIVISION/INDUSTRIAL AND HAZARDOUS WASTE SECTION, TCEQ WDD/WQAS - WASTE PERMITS DIVISION/INDUSTRIAL AND HAZARDOUS MASTE SECTION, TCEQ WDD/WQAS - WASTE PERMITS DIVISION/INDUSTRIAL AND HAZARDOUS MASTE SECTION, TCEQ WDD/WQAS - WASTE PERMITS DIVISION/ROUSDATER QUALITY ASSESSMENT SECTION, TCEQ WDD/WQAS - WASTE RAULITY DIVISION/GROUNDWATER PLANNING AND ASSESSMENT TEAM, TCEQ WAD/CPAT - WATER AVAILABILTY DIVISION/GROUNDWATER PLANNING AND ASSESSMENT TEAM, TCEQ WAD/CPAT - WATER AVAILABILTY DIVISION/RCOUNDWATER PLANNING AND ASSESSMENT TEAM, TCEQ WAD/CPAT - WATER AVAILABILTY DIVISION/RCOUNDWATER PLANNING AND ASSESSMENT TEAM, TCEQ WAD/CPAT - WATER AVAILABILTY DIVISION/RCOUNDWATER PLANNING AND ASSESSMENT TEAM, TCEQ WAD/CPAT - WATER AVAILABILTY DIVISION/RCOUNDWATER PLANNING AND ASSESSMENT TEAM, TCEQ UL & GAS OIL AND GAS DIVISION, RCC
SECTION:	PROGRAM AREA WITHIN DIVISION OF AGENCY RESPONSIBLE FOR CASE, IF APPLICABLE
FILE NAME:	FILE NAMES REFLECT RESPONSIBLE PARTIES OR GEOGRAPHIC LOCATION
FILE NUMBER:	FILE NUMBERS ARE ASSIGNED ACCORDING TO THE RESPECTIVE DIVISION NUMBERING SYSTEM. FILE NUMBER IS USED TO LOCATE FILE IN TCEQ RECORDS.
LOCATION:	LOCATIONS ARE GIVEN AS ADDRESSES OR GEOGRAPHIC LOCATION DESCRIPTIONS.
LAT / LONG:	GEOGRAPHIC COORDINATES DESCRIBING THE LOCATION OF THE SITE.
CONTAMINATION DESCRIPTION:	AS - ARSENIC; BTEX - BENZENE, TOLUENE, ETHYLBENZENE, AND XYLENES; CARBON TET - CARBON TETRACHLORIDE; CR - CHROMIUM; DCA - DICHLOROETHANE; DCE - DICHLOROETHENE/ETHYLENE; MEK - METHYL ETHYL KETONE; MTBE - METHYL-TERT(IARY)-BUTYL-ETHER; NO3 - NITRATE; ORG - ORGANIC CHEMICALS; PAH - POLYCYCLIC AROMATIC (POLYAROMATIC) HYDROCARBONS; PB - LEAD; PCB - POLYCHLORINATED BIPHENYLS; PCE - TETRACHLOROETHENE/-ETHYLENE; PCP - POLYCHLORINATED PHENYLS; SO4 - SULFATE; TCA - TRICHLOROETHANE; TCE - TRICHLOROETHENE/-ETHYLENE; TDS - TOTAL DISSOLVED SOLIDS; TOC - TOTAL ORGANIC COMPOUNDS; TPH - TOTAL PETROLEUM HYDROCARBONS; VOC - VOLATILE ORGANIC COMPOUNDS. <i>*THE MAJORITY OF CASES INVOLVE PETROLEUM CONTAMINATION.</i>
YEAR:	THE CALENDAR YEAR THAT THE CASE WAS DROPPED FROM THE ACTIVE REPORT (TABLES 1 OR 2)
ENFORCEMENT STATUS:	THE FIRST ENTRY IN THIS FIELD INDICATES THE LEVEL OF AGENCY RESPONSE, THE SECOND INDICATES THE SITE ACTIVITY STATUS. SOME CASES DO NOT HAVE COMPLETE ENFORCEMENT STATUS CODES BECAUSE OF INSUFFICIENT DATA. STATUS CODES MAY BE BORDER-LINE BETWEEN TWO LEVELS ON THE ENFORCEMENT STATUS MATRIX AND ARE ENTERED AS A COMBINATION OF ENFORCEMENT STATUS CODES, E.G., "3A,B" OR "4,5." SEE <u>THE "ENFORCEMENT STATUS CODES" SECTION OF THIS REPORT</u> FOR A DESCRIPTION OF THESE CODES.

County	Agency	Division	Section	File Name	File Number	Location	Lat	Long	Contamination Description	Enf Status	Activity Status	Year Deleted
ANDREWS	RRC	OIL & GAS	08	GRUY 6" #2	OCP#3908	PLAINS PIPELINE LP	32.4678	-102.279	BENZENE, PSH	0	6C	2016
ANDREWS	TCEQ	REM	VC	HALLIBURTON ENERGY SERVICES - ANDREWS	1250	1420 N US HIGHWAY 385 SOUTH, ANDREWS	32.29661	-102.54015	VOCS, METALS, TPH	OB	6D	2015
ANGELINA	TCEQ	REM	VC	HOT TRANSPORT	2432	670 FM 2021, LUFKIN	31.37639	-94.7	PETROLEUM (BTEX)	OB	6C	2017
ARANSAS	TCEQ	REM	SSDAP	KINGSBURY SQUARE	FILED BY SITE NAME	4125 HIGHWAY 35 NORTH	28.074573	-97.04059	NONE	6C	6C	2000
ARCHER	RRC	OIL & GAS	9	TEPPCO/CHOLLA PETROLEUM	OCP#1042	7 MILES N OF ARCHER CITY, SCOTLAND FIELD	33.693001	-98.548516	CRUDE OIL	1C	6C	2005
ATASCOSA	RRC	O&G		TOM SOUTH GATHERING CRUDE LINE RELEASE	OCP#5100	MURPHY EXPLORATION AND PRODUCTION COMPANY	28.7554583	-98.2749083	TPH, BTEX, CHLORIDE	0	6C	2017
AUSTIN	TCEQ	REM	VC/VCP	CRABAR BUSINESS SYSTEMS	477	1402 EAST HACIENDA ROAD, BELLVILLE	29.9325	-96.24528	TPH, CHLORINATED SOLVENTS	0	6C	2001
BASTROP	TCEQ	REM	VCIO	OLD CITY CAFE	993	19 N MAIN ST, ELGIN	30.3480107 9	-97.37027072	TETRACHLOROETHYLENE, TRICHLOROETHYLENE		6C	2017
BAYLOR	TCEQ	WSD	PDW	BAYLOR WSC	G0120004?	? OF 9 WELLS	33.55843	-99.180733	BROMACIL	2D	6C	2002
BEE	RRC	OIL & GAS	2	EXXON MOBIL CORPORATION	OCP#1285		28.402	-97.749	BTEX IN GROUNDWATER	1C	6C	2006
BELL	TCEQ	REM	CA	ROCKWOOL INDUSTRIES	30086	1741 E 6TH STREET, BELTON	31.05028	-97.44028	ARSENIC, SELENIUM	3A, 3D	6C	1997
BELL	TCEQ	REM	SF	MINERAL WOOL INSULATION MFG CO	SUP088	SHAW ROAD NEAR HIGHWAY 190 AT THE NORTHWEST CORNER OF THE CITY LIMITS OF ROGERS	30.944265	-97.240411	ANTIMONY, ARSENIC, COBALT, LEAD, VANADIUM	5B	6C	2016
BEXAR	TCEQ	REM	CA	EXXON USA SAN ANTONIO QUINTANA SITE	37962	8411 QUINTANA RD, SAN ANTONIO	29.3436	-98.5853		2A	6C	2017
BEXAR	TCEQ	REM	CA	STANDARD INDUSTRIES	31653	NELSON RD AT RELIABLE DR, SAN ANTONIO	29.33167	-98.65944	NITRATES	3A,B	6C	1997
BEXAR	TCEQ	REM	DCRP	NORTH SALADO VILLAGE - SA FIVE STAR CLEANERS #8	DC0149	2387 NORTHWEST MILITARY HIGHWAY	29.543097	-98.52763	CHLORINATED SOLVENTS	1B, 2B	6C	2011
BEXAR	TCEQ	REM	DCRP	SA 5 STAR DRY CLEANERS	DC0005	2414 BABCOCK ROAD, SAN ANTONIO	29.5052	-98.5855	CHLORINATED SOLVENTS	2B, 4A, 5B	6C	2011
BEXAR	TCEQ	REM	SSDAP	ASTRO-PLATING	FILED BY SITE NAME	915 ROOSEVELT AVENUE, SAN ANTONIO, TX	29.234356	-98.291503	CHROMIUM	5B	6C	2015
BEXAR	TCEQ	REM	VC	VESTAL TANK SITE	2257	111 WEST VESTAL PLACE, SAN ANTONIO	29.20488	-98.30166	SVOCS, METALS, CHLORINATED SOLVENTS, TPH	OB	6D	2015
BEXAR	TCEQ	REM	VC/IOP	WINNS SITE	46	3505 PLEASANTON ROAD, SAN ANTONIO	29.34389	-98.50472	VOCS	0	6D	2000
BEXAR	TCEQ	REM	VC/VCP	6544 ALAMO HEIGHTS, SAN ANTONIO SITE	1108	435-445 WEST SUNSET ROAD, SAN ANTONIO	29.5075	-98.475	LEAD, VOCS	0	6C	2002
BEXAR	TCEQ	REM	VC/VCP	FORMER WINNS STORES DISTRIBUTION CENTER	987	4342 PAN AM EXPRESSWAY, SAN ANTONIO	29.46111	-98.40611	TPH, VOCS, METALS		6D	
BEXAR	TCEQ	REM	VC/VCP	HISTORIC GARDENS PHASE II	1099	S CHERRY, NEVADA, S MESQUITE, MLK, SAN ANTONIO	29.4368	-98.4628	LEAD, METALS	0	6C	2000
BEXAR	TCEQ	REM	VC/VCP	INDUSTRIAL LUBRICANTS - QUAKER STATE	582	434 RIVERSIDE DRIVE, SAN ANTONIO	29.376823	-98.47937	ТРН	0	6C	2000
BEXAR	TCEQ	REM	VC/VCP	KWIK N NEAT CLEANERS	1441	12525 NACOGDOCHES, SAN ANTONIO	29.554271	-98.40334	CHLORINATED SOLVENTS		6C	
BEXAR	TCEQ	REM	VC/VCP	OAK PARK CLEANERS - COLONIES NORTH	1551	10002 WURZBACH ROAD, SAN ANTONIO	29.532601	-98.559995	VOCS, CHLORINATED SOLVENTS		6C	
BEXAR	TCEQ	REM	VC/VCP	REAGAN DAVIS SAN PEDRO PROPERTY	1255	115 SAN PEDRO AVENUE, SAN ANTONIO	29.433875	-98.494448	VOCS, METALS, TPH	0	6C	2002
BEXAR	TCEQ	REM	VC/VCP	WINDSOR PARK SHOPPING CENTER	923	4915 WALZEM ROAD, SAN ANTONIO	29.510664	-98.393989	VOCS	0	6C	2001
BEXAR	TCEQ	WAD	GPAT	USGS FREON PLUME STUDY		11 WELLS IN BEXAR COUNTY (68-27-515, 68-28-703, 68-28- 801, 68-28-911, 68-29-109, 68-29-702, 68-35-102, 68-35- 904, 68-36-102, 68-37-104, & 68-37-701)	29.557778	98.675	CCL3F (FREON)	1	6C	2006
BEXAR	TCEQ	WAD	GPAT	WEST AVENUE LANDFILL		SAN ANTONIO, BEXAR COUNTY, "CASTLE HILLS" 7 1/2 MINUTE USGS TOPOGRAPHIC SHEET	29.541667	98.510834	ORGANIC COMPOUNDS, TCE	2D	6C	2006
BEXAR BEXAR	TCEQ TCEQ	WSD WSD	PDW PDW	BMWD HILL COUNTRY BMWD LEON SPRINGS MOBILE	G0150054D G0150120A	7-108 ASPEN LN-FRONT 1-BREWER	29.5668424 29.6763896	-98.4840627 -98.625556946	TETRACHLOROETHENE TETRACHLOROETHENE	2D 2D	6C 6C	2002 2002
BEXAR	TCEQ	WSD	PDW	VILLA BMWD LEON SPRINGS MOBILE VILLA	G0150120B	2- FAHRANTH OLD	94 29.6766662 6	-98.631668091	TETRACHLOROETHENE	2D	6C	2002
							3					

County	Agency	Division	Section	File Name	File Number	Location	Lat	Long	Contamination Description	Enf Status	Activity Status	Year Deleted
BEXAR	TCEQ	WSD	PDW	BMWD LEON SPRINGS MOBILE VILLA	G0150120C	3- FAHRANTH OLD	29.6763896 94	-98.632499695	TETRACHLOROETHENE, TRI CHLOROETHENE	2D	6C	2002
BEXAR	TCEQ	WSD	PDW	CAMP STANLEY	0150117	WELL 16 (G0150117E) - N END OF MOYER ROAD	29.711111	-98.614166	TRICHLOROETHENE, CIS & TRANS 1,2- BICHLOROETHENE, TETRACHLOROETHENE	2C	6E	1998
BEXAR	TCEQ	WSD	PDW	CAMP STANLEY	G0150117E	16-N MOYER RD	29.7111110 69	-98.61416626	TRICHLOROETHENE, CIS & TRANS 1,2- BICHLOROETHENE, TETRACHLOROETHENE		6E	2000
BEXAR	TCEQ	WSD	PDW	RANDOLPH AIR FORCE BASE	G0150115A	IN PIT BY BLDG 1025	29.5425796 51	-98.289802551	OIL	х	6E	2002
BEXAR BEXAR	TCEQ TCEQ	WSD WSD	PDW PDW	SAN ANTONIO WATER SYSTEM SAN ANTONIO WATER SYSTEM	0150018 G0150018BJ	BARBET 1	29.422461 29.5033302 31	-98.488397 -98.5415802	TETRACHLOROETHENE TETRACHLOROETHENE		6C 6C	1999 2000
BEXAR	TCEQ	WSD	PDW	SAN ANTONIO WATER SYSTEM	G0150018CR	DREAMHILL	29.5007305 15	-98.579627991	TETRACHLOROETHENE		6C	2000
BEXAR	TCEQ	WSD	PDW	SOUTHWEST TEXAS METHODIST HOSPITAL	G0150180A	7700 FLOYD CURL DR,SAN ANTONIO	29.507896	-98.571663	TETRACHLOROETHYLENE	2C	6C	2015
BOWIE	TCEQ	REM	SF	KOPPERS CO INC - TEXARKANA PLANT	SUP122	W THIRD ST 1 MI W OF DOWNTOWN, TEXARKANA	33.41668	-94.065008	POLYAROMATIC HYDROCARBONS (PAH)	3B	6E	2013
BOWIE	TCEQ	WPD	MSW	LONE STAR ARMY AMMUNITION PLANT LANDFILL	MSW01898	LONE STAR ARMY AMMUNITION PLANT 11 MILES W OF TEXARKANA CITY LIMIT	33.46	-94.3		2B	6C	2012
BOWIE	TCEQ	WPD	MSW	NEW BOSTON LANDFILL (PRE- SUBTITLE D AND SUBTITLE D)	MSW00576C	1.7 MILES W OF INTERSTATE HWY 30 AND STATE HWY 8 INTERSECTION	33.467777	-94.436666			6C	2017
BOWIE	TCEQ	WPD	MSW	US ARMY RED RIVER DEPOT LANDFILL	MSW01313	2.5 MILES OF HOOKS CITY LIMITS, 3 MILES E OF NEW BOSTON CITY LIMITS	33.44	-94.29	MW-31A & 32A: 1,4- DIOXANE	2B	6C	2007
BRAZORIA	RRC	O&G		4000 TECHNOLOGY DRIVE	VCP#12001	RULICA/ANGLETON, LTD	29.2085	-95.4436	TPH, BENZENE	0	6C	2017
BRAZORIA BRAZORIA	RRC TCEQ	OIL & GAS REM	CA	ROHAN COMPLAINT BASF CORP	3-5755 30024	2 1/2 MILES SE OF PEARLAND 602 COPPER RD, FREEPORT	29.527 29.001388	-95.226 -95.408611	NATURAL GAS PHENOL	2 3A	6C 6C	2002 2006
BRAZORIA	TCEQ	REM	CA	NALCO CHEM CO - FREEPORT	30707	77541 COUNTY ROAD 229, FREEPORT	28.962222	-95.342777	LEAD SOLVENTS, CHLORIDES	2A	6C	2000
BRAZORIA	TCEQ	REM	SF	JAMES BARR FACILITY	SUP074	3300 INDUSTRIAL DR, PEARLAND	29.530235	-95.261477	BARIUM, ARSENIC, LEAD, PENTACHLOROPHENOL	5B	6D	2016
BRAZORIA	TCEQ	REM	VC	BENCHMARK ELECTRONICS	1972	807 BRAZOS PARK DRIVE, CLUTE	29.0551	-95.2562	VOCS	OB	6C	2015
BRAZORIA	TCEQ	REM	VC/BSA	BLANCHARD AUTO SALES	G016	EAST BRAZOS, WEST COLUMBIA	29.143223	-95.643311	PETROLEUM HYDROCARBONS	0	6D	2000
BRAZORIA	TCEQ	REM	VCIO	C&W INVESTMENTS - ANGLETON	1035	1500 BLOCK OF E CEDAR ST, ANGLETON	29.1682831 3	-95.41181912	DICHLOROETHYLENE, 1,1-, DICHLOROETHANE, 1-1, VINYL CHLORIDE,		6C	2017
BRAZORIA	TCEQ	WPD	MSW	PEARLAND-MANVEL LANDFILL (PRE-SUBTITLE D ONLY)	MSWONone	4.5 MI SW OF PEARLAND, ON BEDYNEK RD BETWEEN AMERICAN CANAL AND COUNTY RD 100 (BAHLER RD)	29.52	-95.35	DICHLOROETHANE 1,2- MW-1A, 5A, 6A, 7A: VOCS (BROMOBENZENE; CHLOROBENZENE; 1,2- DICHLOROBENZENE; 1,3- DICHLOROBENZENE; 1,4- DICHLOROBENZENE); RADIONUCLIDES (AMERICIUM-241)	2B	6C	2014
BRAZORIA	TCEQ	WPD	MSW	SEABREEZE ENVIRONMENTAL LANDFILL	MSW01539A	1.7 MILES SE INTERSECTION FM 523 AND FM 2004 ADJACENT E SIDE FM 523	29.08	-95.35		2B	6C	2009
BRAZORIA	TCEQ	WSD	PDW	AUTUMN SHADOWS MOBILE HOME PARK	G0200435A	1 - HWY 35 /FM 1459	29.095886	-95.688826	1,1-DICHLOROETHYLENE	2C	6C	2016
BRAZORIA	TCEQ	WSD	PDW	CONOCO PHILLIPS COMPANY SWEENEY PLANT	G0200237B	14 WITHIN PLANT	29.0805549 62	-95.74055481	MTBE	2C	6C	2008
BRAZORIA	TCEQ	WSD	PDW	DOW CHEM COMPANY - PLANT B	0200232		28.998988	-95.401951	TRICHLOROETHENE		6E	1999
BRAZORIA	TCEQ	WSD	PDW	DOW CHEM COMPANY - PLANT B	G0200232B		28.9952507	-95.3881073	TRICHLOROETHENE		6E	2000

County	Agency	Division	Section	File Name	File Number	Location	Lat	Long	Contamination Description	Enf Status	Activity Status	Year Deleted
BRAZOS	TCEQ	REM	DCRP	BRIARCREST CLEANERS /PARK	DC0038	2501 SOUTH TEXAS AVE,	30.607222	-96.308888	CHLORINATED SOLVENTS	5B	6C	2015
BRAZOS BRAZOS BRAZOS	TCEQ TCEQ TCEQ	REM REM REM	DCRP VC/VCP VCIO	PLACE PLAZA HALLMARK CLEANERS - BRYAN OMC INDUSTRIES INC STERLING A&M HIGH RISE	DC0140 1022 1011	COLLEGE STATION 800 E VILLA MARIA RD #1 BRONZE WEST, BRYAN 707 AND 711 UNIVERSITY DR, COLLEGE STATION	30.64627 30.636318 30.6210996 7	-96.3473 -96.381514 -96.34340159	CHLORINATED SOLVENTS METALS, PCE BUTYLBENZENE, SEC-, ETHYL BENZENE, NAPTHALENE, BENZENE, TRIMETHYLBENZENE, 1,2,4-, TRIMETHYLBENZENE, 1,3,5-, TPH, TX1005, C6-	0B,2B,5B 0	6C 6C 6C	2010 2001 2017
BROOKS	RRC	O&G		FORMER KELSEY BASS	OCP#3900	KOCH PIPELINE COMPANY	26.8027	-98.4133	C12 TPH, BTEX	1C	6C	2017
				STATION (T4 NO. 140)								
BROOKS	RRC	OIL & GAS	4	HILCORP ENERGY CORPORATION	OCP#2043	GLORIA GARCIA LOPEZ #1	27.032	-98.219	BENZENE	0	6C	2006
BROOKS	RRC	OIL & GAS		KOCH PIPELINE CO LP	OCP#1491	LAT 27.1886 LONG -98.0543 (MARIPOSA RANCH ROAD)	27.1886	-98.0543	TPH, BTEX, PSH	0	6C	2008
BROWN	RRC	OIL & GAS		UNIDENTIFIED	7B-6376	12 MILES NORTH OF BROWNWOOD	31.50225	-99.03994	CL IN WATER WELL	5	6C	2003
BROWN	TCEQ	WPD	MSW	REGIONAL LANDFILL OF BROWNWOOD	MSW01562A	2 MILES S OF BROWNWOOD 1.5 MILES S OF INDIAN CREEK	31.64	-98.97		2B	6C	2008
BURNET	TCEQ	REM	SSDAP	SOUTHWESTERN GRAPHITE CO		ROAD & FM 45 INTERSECTION 2046 CR 115 BURNET TEXAS	30.783889	-98.3575	BERYLLIUM, CADMIUM,	5A,4N,3N	6C	2010
BURNET	TCEQ	WSD	PDW	GRANITE SHOALS KINGSWOOD	NAME G0270107B	WELL 2/KINGSWOOD SUB	30.5970478	-98.354667664	VANADIUM MTBE	,2B,1A Z	6C	2003
BURNET	TCEQ	WSD	PDW	NORTHRIDGE COMM IND SITES	G0270091A	1-W OF US 281	06 30.6370105	-98.26573944	1,1 DICHLOROETHYLENE	Z	6E	2001
CALDWELL	TCEQ	WPD	MSW	CITY OF SAN MARCOS: MW- 103	MSW00640	ON THE GARY JOBS CORPS TRAINING CTR, 1 MI SE OF ST HWY 21 AND 1.6 MI SW OF FM 1966, SAN MARCOS	7 29.89167	-97.84833	TCE AND VINYLCHLORIDE	2B	6C	1995
CALDWELL	TCEQ	WSD	PDW	MARTINDALE WSC	G0280013B	WELL 2- 300FT FROM RIVER	29.8408908 84	-97.845169067	ATRAZINE	2C	6C	2001
CALDWELL	TCEQ	WSD	PDW	MARTINDALE WSC	G0280013C	WELL 3-NEW WELL	29.8406524	-97.845344543	ATRAZINE	2C	6C	2001
CALHOUN	RRC	OIL & GAS		KOCH VIRGINIA STREET STATION	OCP#1500	PORT LAVACA	66 28.6246	-96.6342	CRUDE OIL, BTEX, TPH	1C	6C	2010
CALHOUN	TCEQ	REM	CA	FORMOSA PLASTICS CORP	31945	NORTH OF SH 38 AND FM 1593	28.6888	-96.5472	ETHYLENEDICHLORIDE	3D	6C	1997
CAMERON CAMERON	TCEQ TCEQ	REM REM	SF VC/BSA	NIAGARA CHEMICAL LOS FRESNOS BUSINESS	SUP131 G039	IN POINT COMFORT 421 N C ST, HARLINGEN 110/112/120 WEST OCEAN	26.196256 26.071833	-97.701806 -97.476402	ARSENIC LEAD	3B 0	6C 6D	2013 2001
CAMERON	TCEQ	REM	VC/VCP	INCUBATOR SOUTHERN PACIFIC RAILYARD	1274	BOULEVAR D, LOS FRESNOS EAST 6TH, TYLER, EAST 7TH	25.910038	-97.4961	LEAD		6C	
CAMERON	TCEQ	WPD	MSW	- AOC NO 2 CITY OF BROWNSVILLE LANDFILL (PRE-SUBTITLE D	MSW01273A	AND HARRISON, BROWNSVILLE 1.3 MI NE SH 4 & FM 511 2 MI NE AIRPORT .8 MI S	25.940555	-97.386944			6C	2017
CASTRO	TCEQ	WSD	PDW	AND SUBTITLE D) DIMMITT MUNICIPAL WATER	0350001	WAREHOUSE RD	34.547372	-102.307069	ATRAZINE, TRIAZINES		6C	1999
CASTRO	TCEQ	WSD	PDW	SYSTEM DIMMITT MUNICIPAL WATER	G0350001P	N-3/S OF CITY	34.4822235	-102.29582977	ATRAZINE, TRIAZINES		6C	2000
CASTRO	TCEQ	WSD	PDW	SYSTEM DIMMITT MUNICIPAL WATER	G0350001M	S-4/S OF CITY	11 34.448716	-102.292102	ATRAZINE, TRIAZINES		6C	2000
CASTRO	TCEQ	WSD	PDW	SYSTEM DIMMITT MUNICIPAL WATER	G03500011	9-3RD & SO ST	34.5422210	-102.30944824	ATRAZINE, TRIAZINES		6C	2000
CASTRO	TCEQ	WSD	PDW	SYSTEM DIMMITT MUNICIPAL WATER	G0350001K	S-2/S OF CITY	69 34.449564	-102.299255	ATRAZINE, TRIAZINES		6C	2000
CASTRO	TCEQ	WSD	PDW	SYSTEM DIMMITT MUNICIPAL WATER	G0350001L	S-3/S OF CITY	34.448314	-102.295073	ATRAZINE, TRIAZINES		6C	2000
CASTRO CHAMBERS	TCEQ RRC	WSD O&G	PDW	SYSTEM HART MUNICIPAL WATER SYST BAY TEN BUSINESS PARK -	G0350002C VCP#15003	3 - 7TH /AVE E GRAND PARKWAY /KILGORE	34.387058 29.801674	-102.116798 -94.865489	BENZENE CHLORIDE	2C 0	6C 6C	2012 2016
COCHRAN	RRC	OIL & GAS	8A	TRACTS 6,7, AND 8 DUB ETHEREDGE COMPLAINT		PARKWAY, L.P. LEHMAN AREA, LEVELLAND FIELD	33.604	-102.828	WATER WELL SALTY	1C	6C	2005

County	Agency	Division	Section	File Name	File Number	Location	Lat	Long	Contamination Description	Enf Status	Activity Status	Year Deleted
COCHRAN	RRC	OIL & GAS	8A	JAY ADAMS COMPLAINT (EXXONMOBIL)	8A-4484	NORTH LEVELLAND UNIT	33.604	-102.828	CHLORIDES	1C	6C	2003
COCHRAN	RRC	OIL & GAS	8A	LARRY BESEDA COMPLAINT	8A-0840	3 MILES WEST OF WHITEFACE	33.601	-102.666	CL	2	6C	1994
COCHRAN	TCEQ	WSD	PDW	MORTON PUBLIC WATER SUPPLY	0400001	WELL 1 (G0400001A) - SE OF JEFFERSON AVE AND 1ST ST	33.727056	-102.757783	BENZENE	2C	6E	1998
COCHRAN	TCEQ	WSD	PDW	MORTON PUBLIC WATER SUPPLY	G0400001A	1- 1ST/JEFFERSON	33.7268409 7	-102.7571411	BENZENE		6E	2000
COKE	RRC	OIL & GAS	7C	ORYX ENERGY CORPORATION		JAMESON FIELD	, 31.887	-100.53	CHLORIDES	1A	6C	2002
COKE	TCEQ	WSD	PDW	WEST TEXAS UTILITIES OAK CREEK PLA	G0410013A	1-200FT NE OF PLANT	32.0476837 16	-100.29259491	PROMETON, BROMACIL	2C	6C	2001
COLLIN	TCEQ	REM	CA	GNB TECHNOLOGIES INC	30516	7471 S 5TH ST, FRISCO 75034	33.140365	-96.828105	LEAD, CADMIUM, PH	ЗA	6E	2002
COLLIN	TCEQ	REM	CA	MCKINNEY METALS	F0074	341 E VIRGINIA ST, MCKINNEY	33.1994	-96.6117	TPH, VOCS	3B	6C	2017
COLLIN	TCEQ	REM	DCRP	CUFF AND COLLAR CLEANERS	DC0156	1405 JUPITER ROAD	33.018541	-96.684752	CHLORINATED SOLVENTS	0B, 2B	6C	2011
COLLIN	TCEQ	REM	DCRP	FMR? USA CLEANERS - PLANO	DC0120	2912 LEGACY DRIVE	33.0716	-96.7488	CHLORINATED SOLVENTS	5B, 2B	6C	2010
COLLIN	TCEQ	REM	DCRP	SUMMERSIDE CLEANERS	DC0101	17475 PRESTON ROAD, DALLAS	32.990833	-96.802222	CLORINATED SOLVENTS	2B, 5B	6C	2011
COLLIN	TCEQ	REM	DCRP	TOWN AND COUNTRY CLEANERS - PLANO	DC0189	2070 W SPRING PKWY, STE 346	33.05731	-96.72907	CHLORINATED SOLVENTS	2B, 5B	6C	2012
COLLIN	TCEQ	REM	DCRP	VILLAGE CREEK SHOPPING CENTER FORMER PLANO CLEANER	DC0059	6150 INDEPENDENCE PARKWAY, PLANO	33.059999	-96.748611	CHLORINATED SOLVENTS	2B	6C	2009
COLLIN	TCEQ	REM	VC	BENT TREE SHOPPING CENTER	747	17610 MIDWAY ROAD, DALLAS	32.98968	-96.84317	CHLORINATED SOLVENTS	OB	6C	2015
COLLIN	TCEQ	REM	VC	PRAIRIE CREEK VILLAGE SHOPPING CENTER	2606	2963 WEST 15TH STREET, PLANO	33.0205	-96.7517	VOCS, CHLORINATED SOLVENTS	OB	6D	2015
COLLIN	TCEQ	REM	VC/VCP	BERKELEY SQUARE SHOPPING CENTER	1399	4621 WEST PARK BLVD, PLANO	33.02806	-96.788048	CHLORINATED SOLVENTS	0	6C	2001
COLLIN	TCEQ	REM	VC/VCP	BERKELEY SQUARE SHOPPING CENTER	537	4622 WEST PARK BLVD, PLANO	33.02806	-96.788048	CHLORINATED SOLVENTS	0	6C	2001
COLLIN	TCEQ	REM	VC/VCP	PARK PAVILLION SHOPPING CENTER	772	2001 COIT ROAD, PLANO	33.02639	-96.76972	VOCS		6D	2004
COLLIN	TCEQ	REM	VC/VCP	PARKWOOD SQUARE SHOPPING CENTER	918	300 CUSTER ROAD, PLANO	33.04056	-96.73306	CHLORINATED SOLVENTS	0	6C	2002
COLLIN	TCEQ	REM	VC/VCP	PITTMAN CORNERS	915	SWC 15TH AND CUSTER ROAD, PLANO	33.018441	-96.73539	CHLORINATED SOLVENTS	0	6C	2001
COLLIN	TCEQ	REM	VC/VCP	SEC FM 720 AND PRESTON ROAD (FRISCO)	660	SEC FM 720 & PRESTON ROAD, FRISCO	33.152566	-96.803058	TPH, BTEX	0	6C	2000
COLLIN	TCEQ	REM	VC/VCP	SECURITY STORAGE	501	1919 WEST 15TH STREET, PLANO	33.020102	-96.732357	ТРН		6C	
COLLIN	TCEQ	REM	VCIO	SASKAWAY FACILITY	999	910 10TH ST, PLANO	33.0122388 8	-96.70234649	VINYL CHLORIDE, TRICHLOROETHYLENE, DICHLOROETHYLENE, CIS- 1,2-, DICHLOROETHYLENE, TRANS-1,2-		6C	2017
COLLIN	TCEQ	WPD	MSW	121 REGIONAL DISPOSAL LANDFILL	MSW02294	CITY OF ANNA IS N AND CITY OF MELISSA IS W; THE RDF IS NOT WITHIN CITY LIMITS OF EITHER	33.44567	-96.85378	MW-4: NICKEL, ZINC	2B	6C	2010
COLLIN	TCEQ	WPD	MSW	CITY OF WYLIE: MW-12 AND 13	MSW00712	0.5 MI SE OF INTERSECTION OF STATE HWY 78 & FM 2514, WYLIF	32.99417	-96.55	VOCS (TOLUENE)	2A	6C	1998
COLLIN	TCEQ	WPD	MSW	NORTH TEXAS MUNICPAL WATER DISTRICT LANDFILL	MSW00568A	500 OLD MILL RD MCKINNEY TX 75069	33.1692	-96.615		2B	6C	2012
COLORADO	RRC	OIL & GAS	3	LESLIE HEINSOHN COMPLAINT	03-5007	8 MILES NW OF COLUMBUS	29.785	-96.645	SODIUM CHLORIDE	1C	6C	2000
COLORADO	TCEQ	WPD	MSW	ALTAIR DISPOSAL SERVICES LLC LANDFILL (PRE-SUBTITLE D AND SUBTITLE D)	MSW00203A	2 MILES N OF ALTAIR ON W SIDE OF STATE HIGHWAY 71	29.59	-96.49			6C	2015
COMAL	TCEQ	WAD	GPAT	USGS FREON PLUME STUDY		5 WELLS (68-22-801, 68-22- 805, 68-23-304, 68-30-215, & 68-30-312) AND 2 SPRINGS (68-15-901 & 68-23-304) IN COMAL COUNTY	29.662778	98.315278	CCL3F (FREON)	1	6C	2006
COMANCH F	RRC	OIL & GAS	7B	UNIDENTIFIED	7B-7401	5 MILES NORTHWEST OF DUSTER	32.158	-98.74	BENZENE IN GW WELL	5	6C	2003
	RRC	OIL & GAS		EXXONMOBILE REFINING AND SUPPLY CO	OCP#3033	FORMER DELEON STATION	32.18	-98.54	BTEX, TPH	0	6C	2013
COMANCH E	TCEQ	WAD	GPAT	TDA PESTICIDE SURVEY	4105505	WELL NO 41-05-505 (SAMPLE 1171-91-003) "COMANCHE 31"	31.953611	-98.430278	METOLACHLOR	2D	6C	2006

County	Agency	Division	Section	File Name	File Number	Location	Lat	Long	Contamination Description	Enf Status	Activity Status	Year Deleted
COMANCH E	TCEQ	WAD	GPAT	TDA PESTICIDE SURVEY	4105508	WELL NO 41-05-508 (SAMPLE REP 2) "COMANCHE 9"	31.922222	-98.419722	2,4,5-T	2D	6C	2006
COOKE	RRC	OIL & GAS	9	CREED COMPLAINT	OCP#1675	4 MILES NW OF MUENSTER, COOKE COUNTY	33.69047	-97.43994	NACL	5	6C	2005
COOKE	TCEQ	REM	VC	SOUTHLAND PAINT COMPANY	904	1101 SOUTHLAND DRIVE, GAINESVILLE	33.63634	-97.15783	VOCS, SVOCS, CHLORINATED SOLVENTS, TPH	OB	6D	2015
COOKE	TCEQ	REM	VC/VCP	GAINESVILL E MUNICIPAL AIRPORT - 2	758	2300 BONNAVILLA, ROUTE 2, BOX 3416, GAINESVILLE	33.64944	-97.195	ТРН	0	6C	1999
COOKE	TCEQ	WPD	MSW	CITY OF GAINESVILL E: MW-8A AND MW-9	MSW00302	ON FM 902, 2.5 MI E OF FM 372, GAINESVILLE	33.59333	-97.0675	TDS, CL, VOCS	2A	6C	1996
COOKE	TCEQ	WPD	MSW	CITY OF GAINESVILLE LANDFILL	MSW00302	N OF FM 902 2.5 MILE E OF FM 902 AND FM 373 INTERSECTION IN COOKE COUNTY	33.59333	-97.0675	MW-2: VOCS (CHLOROBENZENE); MW- 3R: VOCS (1,4- DICHROLOBENZENE)		6C	2013
CORYELL	TCEQ	WPD	MSW	FORT HOOD LANDFILL	MSW01866	WEST ON HWY 90 (W FT HOOD EXIT), RIGHT ON CLARK RD, AT DEAD END OF CLARK RD	31.15833	-97.83333	MW-8: 1,1- DICHLOROETHANE	2B	6C	2010
CRANE	RRC	O&G		BLOCK 31 GAS PLANT	OCP#1132	OXY USA (FORMERLY BP, ATLANTIC RICHFIELD	31.4414	-102.4609	TPH, BTEX, PSH, PCB	0	6C	2017
CRANE	RRC	O&G		CRANE GATHERING STATION	OCP#4823	COMPANY, ARCO PERMIAN) ENTERPRISE PL, (FORMERLY CRANE GATHERING STATION GROUP)	31.4335	-102.4384	ТРН	0	6C	2017
CRANE	RRC	OIL & GAS	8	EDWARDS RANCH WATER FIELD		10 MILES SE OF MONAHANS	31.504	-102.763	NACL	0	6C	1998
CRANE	RRC	OIL & GAS		SHELL PIPELINE COMPANY	OCP#1052	PENWELL PUMP STATION, 15 MI S OF PENWELL	31.6422	-102.5652	CRUDE	0	6C	2011
CROCKETT	RRC	OIL & GAS	7C	BELVAN GAS PLANT - MONITORING WELL	7C-1756	20 MILES NW OF OZONA	30.911	-101.444	OIL	1C	6C	1995
CROCKETT	RRC	OIL & GAS	7C	EMERALD UNDERGROUND WATER DIST	7C-1961	25 MILES WEST OF OZONA	30.71	-101.622	CRUDE OIL	1C	6C	2000
CROCKETT	RRC	OIL & GAS	7C	KOCH MIDSTREAM SERVICES (SID RICHARDSON)	OCP#1474	6 MILES SOUTH OF MCCAMEY	31.037222	-102.2225	BTEX	0	6C	2003
CROCKETT	RRC	OIL & GAS		DUKE ENERGY (FORMERLY UPRC)	OCP#1203	OZONA GAS PLANT, 1 MI S OF OZONA	30.6825	-101.2167	HYDROCARBONS	0	6C	2011
CROSBY CROSBY	RRC RRC	OIL & GAS OIL & GAS	8A 8A	PRICE THOMAS COMPLAINT RIVERA COMPLAINT	8A-3475	5 MILES SOUTH OF CAP ROCK 20 MILES NORTH OF POST	33.418 33.482	-101.398 -101.378	CHLORIDES CHLORIDES	1C 1C	6C 6C	1999 1998
CROSBY	TCEQ	WAD	GPAT	COOP TNRCC/TWDB	2313606	WELL NO 23-13-606 (SAMPLE NO 2313606) (2313606)[CONE WSC]	33.7975	-101.386944	ATRAZINE	1B	6C	2006
CULBERSO N	TCEQ	WSD	PDW	GMNP - PINE SPRINGS	0550014		31.896031	-104.828213	ALKANES, BTEX, BENZENES, BUTANES, HEXANES, HYDROCAR BONS, PENTANES, TOLUENE		6C	1999
CULBERSO N	TCEQ	WSD	PDW	GMNP - PINE SPRINGS	G0550014A	1- CAMPGROUND	31.8963222 5	-104.82788849	ALKANES, BTEX, BENZENES, BUTANES, HEXANES, HYDROCAR BONS, PENTANES, TOLUENE		6E	2000
DALLAM	TCEQ	WSD	PDW	DALHART MUNICIPAL WATER SYSTEM	G0560001F	21- TRINIDAD /AMARILLO ST	36.0680084 23	-102.52731323	BTEX, MTBE, BENZENES, BUTANES, PENTANES, PROPANES		6C	2000
DALLAM	TCEQ	WSD	PDW	DALHART MUNICIPAL WATER SYSTEM	0560001		36.064282	-102.527244	BTEX, MTBE, BENZENES, BUTANES, PENTANES, PROPANES		6C	1999
DALLAM	TCEQ	WSD	PDW	DALHART MUNICIPAL WATER SYSTEM	G0560001B	17 - EAST CEMETERY	36.0678	-102.5314	BENZENE, XYLENES, MTBE, TICS	2C	6C	2010
DALLAM	TCEQ	WSD	PDW	DALHART MUNICIPAL WATER SYSTEM	G0560001D	19 - W 5TH ST	36.06255	-102.530968	BENZENE	2C	6C	2016
DALLAS	TCEQ	ENF	ENF	GNB INC - FARMERS BRANCH	31697	1880 VALLEY VIEW RD, FARMERS BRANCH	32.9210211 78	-96.916555627	CONTAMINATION NOT	4B	6C	1997
DALLAS	TCEQ	REM	CA	AVIALL SERVICES INC	30430	6114 FOREST PARK RD, DALLAS 75235	32.82349	-96.842002	JET FUEL, TCE, HALOCARBONS	0	6D	2002
DALLAS	TCEQ	REM	CA	BUCKLEY OIL DALLAS	33423	1809 ROCK ISLAND ST, DALLAS	32.76667	-96.8	VOCS	3B	6C	2017

County	Agency	Division	Section	File Name	File Number	Location	Lat	Long	Contamination Description	Enf Status	Activity Status	Year Deleted
DALLAS	TCEQ	REM	CA	DAL- CHROME COMPANY INC	65246	3044 MORRELL ST, DALLAS	32.74402	-96.78246	NICKEL, CHROMIUM	0	6D	2001
DALLAS	TCEQ	REM	CA	FORMER ALTEON FLIGHT TRNG FAC	T2336	75216 2201 W AIRFIELD DR, DALLAS	32.8935398	-97.061176	CHLORINATED SOLVENTS	OA	6C	2017
DALLAS	TCEQ	REM	CA	OCCIDENTAL CHEMICAL DALLAS	30914	8800 S CENTRAL EXPY, DALLAS	32.6947691 6	-96.7399196	METALS, OTHER	3C	6C	2017
DALLAS	TCEQ	REM	CA	RATHON (DIVERSEY CHEM CO - DUBOIS)	92719	CENTRAL FREEWAY @ RIVER OAKS, DALLAS	32.697249	-96.742143	VOC	C3	6C	2000
DALLAS	TCEQ	REM	DCRP	BELL CLEANERS	DC0053	9215 MIDWAY ROAD, DALLAS	32.135	-96.134	CHLORINATED SOLVENTS/HYDROCARBON S	5B	6C	2011
DALLAS	TCEQ	REM	DCRP	DIAMOND CLEANERS	DC0222	1438 ACTON AVE, DUNCANVILLE	32.634231	-96.900318	CHLORINATED SOLVENTS	5B	6C	2016
DALLAS	TCEQ	REM	DCRP	FAST QUALITY CLEANERS	DC0100	1544 S BUCKNE	32.739382	-96.682432	CHLORINATED SOLVENTS	5B	6C	2013
DALLAS	TCEQ	REM	DCRP	FISHBURNS CLEANERS	DC0122	6029-6041 FOREST LANE	32.9094	-96.8027	CHLORINATED SOLVENTS	2B	6C	2009
DALLAS	TCEQ	REM	DCRP	FMR DAISY ONE HOUR CLEANER	DC0228	819 W ARAPAHO RD STE 52, RICHARDSON	32.9613478 5	-96.75066016	CHLORINATED SOLVENTS	5B	6C	2017
DALLAS	TCEQ	REM	DCRP	FMR DRY CLEANER	DC0193	708 W SPRING VALLEY RD	32.562581	96.445044	CHLORINATED SOLVENTS	5B	6C	2015
DALLAS	TCEQ	REM	DCRP	GALAXY CLEANERS	DC0164	1403 N BELT LINE RD	32.828843	-96.995345	CHLORINATED SOLVENTS	5B	6C	2014
DALLAS	TCEQ	REM	DCRP	JOYCE CLEANERS	DC0086	2503 VALLEY VIEW LANE, FARMERS BRANCH	32.9413	-96.8964	CHLORINATED SOLVENTS	2B, 5B	6C	2012
DALLAS DALLAS	TCEQ TCEQ	REM REM	DCRP DCRP	TOWN CLEANERS US CLEANERS	DC0201 DC0239	1957 E BELT LINE ROAD 3112 N JUPITER RD, STE 312, GARLAND	32.954915 32.9456358	-96.888986 -96.67840622	CHLORINATED SOLVENTS CHLORINATED SOLVENTS	2B, 5B 5B	6C 6C	2012 2017
DALLAS	TCEQ	REM	DCRP	USA CLEANERS	DC0072	7808 SPRING VALLEY ROAD, DALLAS	32.9395	-96.7715	CHLORINATED SOLVENTS	5B, 2B	6C	2011
DALLAS	TCEQ	REM	SF	LONE STAR CLEANERS	DC0046	14999 PRESTON ROAD, DALLAS	32.952331	-96.803863	CHLORINATED SOLVENTS	5B	6C	2008
DALLAS	TCEQ	REM	VC	1312 1316 SLOCUM STREET AND 1300 1500 INSPIRATION DRIVE	2809	1312 1316 SLOCUM ST AND 1300 1500 INSPIRATION DR, DALLAS	32.7908167 2	-96.8166613	CHLORINATED SOLVENTS, CHLORINATED SOLVENTS	OB	6C	2017
DALLAS	TCEQ	REM	VC	1860 RYAN ROAD	2772	1860 RYAN RD, DALLAS	32.8749234 8	-96.91749292	METALS, VOCS, TPH	OB	6C	2017
DALLAS	TCEQ	REM	VC	2.3 ACRES VACANT LAND	2640	SWQ OF ROY ORR BOULEVARD AND ROCK ISLAND ROAD, GRAND PRAIRIE	32.812858	-97.033565	VOCS, CHLORINATED SOLVENTS	OB	6D	2015
DALLAS	TCEQ	REM	VC	400 S HALL STREET	2846	400 S HALL ST, DALLAS	32.7810153 6	-96.77870982	CHLORINATED SOLVENTS	OB	6C	2017
DALLAS	TCEQ	REM	VC	9999 W TECHNOLOGY	2630	9999 TECHNOLOGY BLVD W, DALLAS	32.857873	-96.896424	METALS	OB	6C	2017
DALLAS	TCEQ	REM	VC	ASSURED SELF STORAGE	2739	503 S HASKELL AVE, DALLAS	32.786024	-96.768449	CHLORINATED SOLVENTS, VOCS	OB	6C	2017
DALLAS	TCEQ	REM	VC	AT SYSTEMS SOUTHWEST INCORPORATED	2207	2311 MOTOR STREET, DALLAS	32.485	-96.49505	VOCS, METALS, CHLORINATED SOLVENTS	OB	6D	2015
DALLAS	TCEQ	REM	VC	CAMPBELL TAGGART BAKERY RESEARCH FACILITY	551	6211 LEMMON AVENUE, DALLAS	32.83381	-96.82978	SOLVENTS, METALS	OB	6C	2012
DALLAS	TCEQ	REM	VC	COMMERICIAL BUILDING OFFICES WAREHOUSE	2476	10760 SHADY TRL, DALLAS	32.8743142 2	-96.88970122	METALS, CHLORINATED SOLVENTS	OB	6C	2017
DALLAS	TCEQ	REM	VC	DART NWROF	2056	9717 ABERNATHY AVE, DALLAS	2 32.87111	-96.87833	CHLORINATED SOLVENTS, TPH, PETROLEUM (BTEX)	OB	6C	2017
DALLAS	TCEQ	REM	VC	FORMER ALTEON FLIGHT TRAINING CENTER	2501	2201 WEST AIRFIELD DRIVE, DALLAS	32.90438	-97.06574	VOCS, METALS, TPH	OB	6D	2015
DALLAS	TCEQ	REM	VC	FORMER MAXIM SEMICONDUCTOR PROPERTY	2557	DALLAS 15050 EAST BELTWOOD PARKWAY, ADDISON	32.95218	-96.8318	METALS	OB	6D	2015
DALLAS	TCEQ	REM	VC	FORMER RENFRO SPECIAL COATINGS	2307	2434 S HARWOOD ST, DALLAS	32.7683870 2	-96.77986554	METALS	OB	6C	2017
DALLAS	TCEQ	REM	VC	JONES BLAIR	308	2728 EMPIRE CENTRAL, DALLAS	2 32.8325	-96.845555	VOCS, CHLORINATED SOLVENTS, TPH	OB	6C	2017
DALLAS	TCEQ	REM	VC	PETULA VCP PROPERTIES AT	1453	4040 PIPESTONE RD, DALLAS	32.7748	-96.8831	SOLVENTS, TPH SVOCS, VOCS, TPH, METALS	OB	6C	2017
DALLAS	TCEQ	REM	VC	PLAZA OF THE AMERICAS	2470	600 AND 700 NORTH PEARL STREET, DALLAS	32.4713	-96.7954	METALS SVOCS, VOCS, CHLORINATED SOLVENTS, TPH	OB	6D	2015
DALLAS	TCEQ	REM	VC	ROSS AVE & HARDWOOD ST PARKING LOT	2364	820 NORTH HARWOOD STREET, DALLAS	32.47126	-96.47538	SVOCS, METALS	OB	6D	2015

County	Agency	Division	Section	File Name	File Number	Location	Lat	Long	Contamination Description	Enf Status	Activity Status	Year Deleted
DALLAS	TCEQ	REM	VC	ROSS HASKELL ASSEMBLAGE	2829	3902, 3906, 3910, 3914, 4000, 4004, 4008, 4012, 4016 ROSELAND AVE, 1720 CADDO ST, 3917, 4001, 4017 ROSS AVE, AND ALLEYWAYS, DALLAS	32.8001211 7	-96.78478572	VOCS	OB	6C	2017
DALLAS	TCEQ	REM	VC	SLATE WEST COMMERCE	2802	218 W COMMERCE ST, DALLAS	32.7740437	-96.82439524	CHLORINATED SOLVENTS	OB	6C	2017
DALLAS	TCEQ	REM	VC	SMU COMMERCE STREET PROPERTY	1480	399 WEST COMMERCE STREET, DALLAS	32.46	-96.49	VOCS, CHLORINATED SOLVENTS	OB	6D	2015
DALLAS	TCEQ	REM	VC	TEXAS DELIVERY SERVICE	2118	840 SOUTH LAMAR, DALLAS	32.46293	-96.47549	METALS, CHLORINATED SOLVENTS, TPH	OB	6D	2015
DALLAS	TCEQ	REM	VC	THERMALLOY, INC.	1245	2021 WEST VALLEY VIEW LANE, FARMERS BRANCH	32.92176	-96.91497	PETROLEUM HYDROCARBONS, TPH, VOCS	OB	6D	2015
DALLAS	TCEQ	REM	VC	TRIPLE S DYNAMICS	2492	1031 SOUTH HASKELL AVENUE, DALLAS	32.7835	-97.76154	VOCS, TPH ,CHLORINATED SOLVENTS	OB	6D	2015
DALLAS	TCEQ	REM	VC	TURNPIKES1 2 5 7 7A AND 8	2792	3510 AND 3702 LA REUNION PKWY 3530 3609 3613 3615 PIPESTONE RD AND 2104 FRENCH SETTLEMENT RD, DALLAS	32.7701069 5	-96.88210551	SECURIS	OB	6C	2017
DALLAS	TCEQ	REM	VC	TWO RETAIL BUILDINGS	2659	2400 - 2416 MCKINNEY AVENUE, DALLAS	32.794754	-96.801922	BENZENE	OB	6D	2015
DALLAS	TCEQ	REM	VC	WESTDALE ASSET MANAGEMENT	2193	ELM-N TRUNK-MAIN-HALL, DALLAS	32.785362	-96.778128	VOCS, METALS, TPH	OB	6D	2015
DALLAS	TCEQ	REM	VC	WOODLAWN PROPERTY	2573	3819 MAPLE AVENUE, DALLAS	32.80432	-96.81578	METALS, CHLORINATED SOLVENTS, PAHS	OB	6D	2015
DALLAS	TCEQ	REM	VC/BSA	2306 MOTOR STREET	G071	2306 MOTOR STREET, DALLAS	32.813884	-96.830886	VOCS, METALS, CHLORINATED SOLVENTS		6C	2004
DALLAS DALLAS	TCEQ TCEQ	REM REM	VC/BSA VC/BSA	3100 ROSS AVENUE EAGLE FORD TRACT	G086 G077	3100 ROSS AVENUE, DALLAS 3400 - 3800 BLOCK OF NORWICH LANE, DALLAS	32.793306 32.7877	-96.791393 -96.886126	VOCS, SVOCS, TPH VOCS, SVOCS, METALS		6C 6D	2005 2005
DALLAS	TCEQ	REM	VC/BSA	FISHBURN CLEANERS	G078	3208 ROSS AVENUE, DALLAS	32.794597	-96.789481	VOCS, SVOCS, CHLORINATED SOLVENTS		6C	2005
DALLAS	TCEQ	REM	VC/BSA	PROPOSED FIRE STATION NO 3	G052	NEC HUTTON DRIVE AND VALLEY VIEW LANE, FARMERS BRANCH	32.924239	-96.894436	VOCS, METALS, CHLORINATED SOLVENTS		6DE	
DALLAS	TCEQ	REM	VC/IOP	STEMMONS 5 WAREHOUSE	60	10601 - 10649 KING WILLIAM DRIVE, DALLAS	32.869707	-96.900338	BENZENE	0	6D	2000
DALLAS DALLAS	TCEQ TCEQ	REM REM	VC/IOP VC/IOP	TRUSSWAY - DALLAS VALLEY VIEW TECH CENTER II	80 49	10545 DORIC STREET, DALLAS NEC VALLEY BRANCH AND SPRINGLAKE ROAD, FARMERS BRANCH	32.870948 32.92306	-96.879719 -96.90556	VOCS PETROLEUM	0 0	6D 6D	2000 2000
DALLAS	TCEQ	REM	VC/VCP	1280 AND 1300 GREENVILLE AVENUE	216	COLLINS ROAD AND GREENVILLE AVE, RICHARDSON	32.96667	-96.71556	SOLVENTS	0	6C	1997
DALLAS	TCEQ	REM	VC/VCP	16-STORY OFFICE BUILDING /GARAGE - ELM BUILDING	786	1505 ELM STREET, DALLAS	32.781707	-96.799579	SOLVENTS	0	6C	1998
DALLAS	TCEQ	REM	VC/VCP	18.466 ACRE TRACT OF LAND (CENTENNIAL PLAZA)	454	NEC OF IH-35 AND WEST NW HIGHWAY, DALLAS	32.865248	-96.893416	METALS/CHLORINATED SOLVENT/TPH	0	6D	2000
DALLAS	TCEQ	REM	VC/VCP	23.64 ACRE TRACT OF LAND/SHILOH @ BELT LINE	475	NWC SHILOH ROAD & BELT LINE ROAD, GARLAND	32.95	-96.66667	BTEX, SOLVENTS, METALS	0	6C	2000
DALLAS	TCEQ	REM	VC/VCP	7777 HINES PLACE	1331	7777 HINES PLACE	32.83086	-96.860871	VOCS		6C	
DALLAS	TCEQ	REM	VC/VCP	AIRCONDEX	380	2674 FREEWOOD, DALLAS	32.870088	-96.884393	METALS	0	6C	2001
DALLAS	TCEQ	REM	VC/VCP	ALCATEL USA SOURCING LP	1215	1220 AND 1225 ALMA ROAD, RICHARDSON	32.9666	-96.7166	VOCS	0	6C	2001
DALLAS	TCEQ	REM	VC/VCP	AUTOHAUS PROPERTY	496	14185 NORTH DALLAS PARKWAY, FARMERS BRANCH	32.939074	-96.822426	TPH, METALS	0	6C	1998
DALLAS	TCEQ	REM	VC/VCP	BELL HELICOPTER TEXTRON INC, PLANT 5	18	1700 NORTH HIGHWAY 360, GRAND PRAIRIE	32.831214	-96.885102	CHLORINATED SOLVENTS	0	6C	2000
DALLAS	TCEQ	REM	VC/VCP	BROOMFIELD NORTH PROPERTY	739	SCW OLIN WELLBORN AND ALAMO, DALLAS	32.789192	-96.809228	PETROLEUM HYDROCARBONS	0	6C	2000
DALLAS	TCEQ	REM	VC/VCP	CAMELOT SHOPPING CENTER	1158	580 WEST ARAPAHO ROAD, RICHARDSON	32.965	-96.73417	CHLORINATED SOLVENTS	0	6D	2000
DALLAS	TCEQ	REM	VC/VCP	CHEVRON TRACT /ANA PROPERTIES	1027	SWC KNOX STREET AND CENTRAL EXPRESSWAY, DALLAS	32.822322	-96.786724	TPH, BTEX, CHLORINATED SOLVENTS		6C	

County	Agency	Division	Section	File Name	File Number	Location	Lat	Long	Contamination Description	Enf Status	Activity Status	Year Deleted
DALLAS	TCEQ	REM	VC/VCP	CITY OF DALLAS FIRE STATION NO 34	1139	7604 LAKE JUNE ROAD, DALLAS	32.73333	-96.69111	LEAD, BTEX	0	6C	2002
DALLAS	TCEQ	REM	VC/VCP	CLYDE LANE PROPERTY	530	CLYDE LANE @ MCKINNEY AVE AND OAK GROVE, DALLAS	32.7655	-96.7766	ORGANICS, METALS		6C	
DALLAS	TCEQ	REM	VC/VCP	COWBOY CLEANERS	1229	3991 NORTH BELT LINE ROAD, IRVING	32.86667	-97	PCE, TCE, DCE		6E	2005
DALLAS	TCEQ	REM	VC/VCP	CRASH RESCUE EQUIPMENT (3.4 ACRE TRACT)	1304	11122 MORRISON LANE, DALLAS	32.88583	-96.89861	VOCS, METALS	0	6C	2002
DALLAS	TCEQ	REM	VC/VCP	CVS PHARMACY	1704	15111 PRESTON ROAD, DALLAS	32.954086	-96.804196	CHLORINATED SOLVENTS, TPH		6D	2005
DALLAS	TCEQ	REM	VC/VCP	DALLAS GAS AND FUEL COMPANY	165	NWC OF ROSS AND RECORD STREET, DALLAS	32.781271	-96.807712	VOCS	0	6C	1999
DALLAS	TCEQ	REM	VC/VCP	DALLAS STEAM ELECTRIC STATION	163	2727 FLYNN STREET, DALLAS	32.781957	-96.798096	TPH, SVOCS	0	6C	1999
DALLAS	TCEQ	REM	VC/VCP	DEEP ELLUM PROJECT	1220	INDIANA STREET AND MALCOLM X BOULEVARD, DALLAS	32.96667	-96.72583	PETROLEUM HYDROCARBONS, METALS	0	6C	2001
DALLAS	TCEQ	REM	VC/VCP	DOVER ELEVATOR COMPANY	455	7017 CARPENTER FREEWAY, DALLAS	32.81444	-96.86778	TPH, VOCS	0	6D	2001
DALLAS	TCEQ	REM	VC/VCP	EXIDE CORPORATION	322	2040 MOTOR STREET, DALLAS	32.8102	-96.8342	METALS, TPH		6C	
DALLAS	TCEQ	REM	VC/VCP	EXIDE CORPORATION VCP NO 322	1496	2040 MOTOR STREET, DALLAS	32.8102	-96.8342	VOCS, METALS		6C	2003
DALLAS	TCEQ	REM	VC/VCP	FORMER GENERAL PORTLAND CEMENT - 58.8 ACRES	1260	3333 FORT WORTH AVENUE, DALLAS	32.752537	-96.875215	LEAD		6C	
DALLAS	TCEQ	REM	VC/VCP	FORMER ROACH PAINT FACILITY	175	NW CORNER OF FIELD AND WOODALL ROGERS FR, DALLAS	32.91222	-96.73556	VOCS, SVOCS, METALS	1	6C	1997
DALLAS DALLAS	TCEQ TCEQ	REM REM	VC/VCP VC/VCP	G H HENSLEY LANDFILL GEENVILLE JUNCTION SHOPPING CENTER	502 55	2108 JOE FIELD ROAD, DALLAS 5111 GREENVILLE AVENUE, DALLAS	32.88861 32.849684	-96.88694 -96.770845	METALS, METHANE SOLVENTS	0	6D 6E	2000 2005
DALLAS	TCEQ	REM	VC/VCP	HABITAT FOR HUMANITY	1735	3020 BRYAN STREET, DALLAS	32.791316	-96.787902	VOCS, METALS, TPH		6C	2005
DALLAS	TCEQ	REM	VC/VCP	HAMPTON COURT BUILDING	972	4311 OAK LAWN AVENUE, DALLAS	32.82083	-96.80194	CHLORINATED SOLVENTS	0	6C	2002
DALLAS	TCEQ	REM	VC/VCP	HEATH COMPANY - 4703 BENGAL STREET	1175	4703 BENGAL STREET, DALLAS	32.869061	-97.098792	METALS		6C	
DALLAS	TCEQ	REM	VC/VCP	HERTZ EQUIPMENT RENTAL	1495	11010 HARRY HINES BOULEVARD , DALLAS	32.88156	-96.88511	CHLORINATED SOLVENTS		6C	
DALLAS	TCEQ	REM	VC/VCP	HITACHI U1 FACILITY	1106	1505 WALNUT HILL LANE, IRVING	32.881167	-96.976151	VOCS, PETROLEUM HYDROCARBONS, LEAD	0	6C	2000
DALLAS	TCEQ	REM	VC/VCP	J Y TAYLOR MANUFACTURING	884	101 WEST AVENUE D, GARLAND	32.909597	-96.631786	SOLVENTS	0	6C	1998
DALLAS	TCEQ	REM	VC/VCP	JOHN EAGLE LINCOLN MERCURY DEALERSHIP	410	6102, 6110, 6116, 6120 LEMMON AVENUE, DALLAS	32.83111	-96.82667	TPH, VOC, METALS	0	6C	2000
DALLAS	TCEQ	REM	VC/VCP	LAKE HIGHLANDS SHOPPING CENTER	1088	9661 AUDELIA ROAD, DALLAS	32.87861	-96.71861	CHLORINATED SOLVENTS	0	6C	2001
DALLAS	TCEQ	REM	VC/VCP	LAKELAND CLEANERS	1192	2602 LAKELAND DRIVE, DALLAS	32.81417	-96.7	CHLORINATED SOLVENTS		6C	
DALLAS	TCEQ	REM	VC/VCP	LAWS STREET LOTS (2201 - 2225)	1036	2201, 2213, 2217, 2221, - LAWS STREET, DALLAS	32.785	-96.8075	VOCS, SVOCS, METALS	0	6C	2000
DALLAS	TCEQ	REM	VC/VCP	LONE STAR CLEANERS PRESTON FOREST VILLAGE	1280	11661 PRESTON ROAD, DALLAS	32.908113	-96.805412	VOCS, CHLORINATED SOLVENTS	0	6C	2002
DALLAS DALLAS	TCEQ TCEQ	REM REM	VC/VCP VC/VCP	MARC CORPORATION MDJ BRYAN STREET BUILDINGS	1580 1191	920 PROFIT DRIVE, GARLAND 3015/3029 BRYAN STREET, DALLAS	32.91972 32.79167	-96.62972 -96.78806	METALS, TPH PETROLEUM HYDROCARBONS, PESTICIDES, PCE		6C 6E	2003
DALLAS	TCEQ	REM	VC/VCP	MIDWAY PLAZA	562	12801 MIDWAY ROAD, DALLAS	32.923424	-96.838655	SOLVENTS	0	6C	1999
DALLAS	TCEQ	REM	VC/VCP	MONTFORT ELEGANT CLEANERS		13235 MONTFORT DRIVE, DALLAS	32.9282	-96.81116	CHLORINATED SOLVENTS	2	6C	2004
DALLAS	TCEQ	REM	VC/VCP	NORTHPARK EAST BUILDING 1	1600	8950 NORTH CENTRAL EXPRESSWAY, DALLAS	32.871419	-96.769808	ТРН		6C	2004
DALLAS	TCEQ	REM	VC/VCP	PARK FOREST SHOPPING CENTER	608	3701 - 3878 FOREST LANE, DALLAS	32.91028	-96.85389	CHLORINATED SOLVENTS		6D	2004
DALLAS	TCEQ	REM	VC/VCP	PAVILLION II SHOPPING CENTER	751	7512 - 7632 CAMPBELL ROAD, DALLAS	32.9775	-96.76917	CHLORINATED SOLVENTS/PETROLEUM HYDROCARBONS	0	6D	2000
DALLAS	TCEQ	REM	VC/VCP	PLAZA RIOS SHOPPING CENTER	377	8602-8698 SKILLMAN STREET, DALLAS	32.9	-96.71667	CHLORINATED SOLVENTS	0	6C	2000

County	Agency	Division	Section	File Name	File Number	Location	Lat	Long	Contamination Description	Enf Status	Activity Status	Year Deleted
DALLAS	TCEQ	REM	VC/VCP	PRESTONWOOD VILLAGE II /SPECIALTY CLEANERS	420	15203 KNOLL TRAIL DRIVE,	32.96139	-96.81694	CHLORINATED SOLVENTS	0	6C	2000
DALLAS	TCEQ	REM	VC/VCP	PYRAMID CLEANERS	1559	DALLAS 3220 GUS THOMASSON ROAD, MESQUITE	32.8091	-96.6338	VOCS		6C	2003
DALLAS	TCEQ	REM	VC/VCP	R F MONOLITHICS	1341	4441-4445 SIGMA ROAD	32.937489	-96.834533	VOCS, METALS, CHLORINATED SOLVENTS	0	6C	2002
DALLAS	TCEQ	REM	VC/VCP	RICHWOOD SHOPPING CENTER	917	2000 - 2171 BUCKINGHAM ROAD, RICHARDSON	32.93139	-96.68583	CHLORINATED SOLVENTS	0	6C	2002
DALLAS	TCEQ	REM	VC/VCP	RODGER MEIER CADILLAC	1187	4707 LBJ FREEWAY, FARMERS BRANCH	32.92806	-96.82806	PETROLEUM HYDROCAR BONS	0	6D	2002
DALLAS	TCEQ	REM	VC/VCP	SIGMOND PROPERTY	692	NWC SUMMER STREET AND BROOM STREET, DALLAS	32.66861	-96.81	TPH, METALS	0	6C	2000
DALLAS	TCEQ	REM	VC/VCP	STANDARD MANUFACTURING	1118	4012 WEST ILLINOIS AVENUE, DALLAS	32.72	-96.88556	LEAD, TPH, VOCS	0	6C	2000
DALLAS	TCEQ	REM	VC/VCP	THREE TRACTS - FLORA, LEONARD AND ROSS	147	SEC FLORA & LEONARD/23 01- 2318 ROSS, DALLAS	32.789161	-96.797252	VOCS, SVOCS, METALS, TPH	0	6D	2000
DALLAS	TCEQ	REM	VC/VCP	TURTLE CREEK SITE	510	SWC LEMMON AVE AND CARLISLE STREET, DALLAS	32.80694	-96.8	VOCS, TPH, METALS	0	6C	1999
DALLAS	TCEQ	REM	VC/VCP	TXU TERMINATION PROPERTY	1084	WEST OF WICHITA AND ALAMO STREETS, DALLAS	32.78972	-96.80917	TPH, PAHS	0	6C	1999
DALLAS	TCEQ	REM	VC/VCP	UP SOUTH PROPERTY	743	NORTH OF CONTINENTAL AND EAST OF HOUSTON, DALLAS	32.78472	-96.81028	PETROLEUM HYDROCARBONS	0	6C	1999
DALLAS	TCEQ	REM	VC/VCP	VACANT MAX STORE	438	11455 GARLAND ROAD, DALLAS	32.85111	-96.68194	HYDROCARBON	0	6C	1997
DALLAS	TCEQ	REM	VC/VCP	VACANT TRACT IN ROWLETT, TEXAS	426	HIGHWAY 66/0.5 MI EAST OF LIBERTY GROVE, ROWLETT	32.9077	-96.5508	BTEX		6C	
DALLAS	TCEQ	REM	VC/VCP	VACANT TRACT OF LAND/ARAP AHO AND QUORUM	204	SWC ARAPAHOE AND QUORUM, ADDISON	32.959565	-96.8253	TPH, PETROLEUM HYDROCARBONS		6C	
DALLAS	TCEQ	REM	VC/VCP	VALUE \$1.25 CLEANERS (RICHLAND VILLAGE)	729	1320 EAST BELT LINE ROAD, RICHARDSON	32.944944	-96.70104	VOCS		6C	
DALLAS	TCEQ	REM	VC/VCP	VICTORY NORTH RESIDENTIAL PROPERTY	1431	NORTH OF WICHITA/HARRY HINES/IH-35, DALLAS	32.4723	-96.4839	VOCS, METALS, TPH, PAH	0	6C	2002
DALLAS	TCEQ	REM	VC/VCP	VIRGINIA KMP CORPORATION	189	4100 PLATINUM WAY, DALLAS	32.68139	-96.88583	TPH, VOCS, SVOCS, METALS, PCBS	0	6C	2000
DALLAS	TCEQ	REM	VC/VCP	VISTA FIBERS PROPERTY - DALLAS	938	2722 ALAMO STREET, DALLAS	32.79306	-96.81111	TPH, METALS, PAH	0	6C	1999
DALLAS	TCEQ	REM	VC/VCP	WALT-BELT CLEANERS	1195	4070 NORTH BELT LINE ROAD, SUITE 154, IRVING	32.86444	-96.99083	CHLORINATED SOLVENTS		6C	
DALLAS	TCEQ	REM	VC/VCP	WICHITA STREET REMNANT PROPERTY	1263	ADJACENT TO TU NORTH A PROPERTY, DALLAS	32	-96	TPH	0	6C	2001
DALLAS	TCEQ	REM	VC/VCP	WILLIAMSON PROPERTY	1034	INTERSECTION RIVER AND GRIFFIN STREETS, DALLAS	32.78556	-96.80833	PAHS, METALS	0	6C	2000
DALLAS	ΤCEQ	REM	VCIO	1600 CESAR CHAVEZ BOULEVARD	1021	1600 S CESAR CHAVEZ, DALLAS	32.7753052 8	-96.78422352	TETRACHLOROETHYLENE, TRICHLOROETHYLENE, DICHLOROETHYLENE, CIS- 1,2-, TETRACHLOROETHANE, 1,1,1,2-, TRICHLOROETHANE, 1,1,1- , METHYLENE BROMIDE (DIBROMOMETHANE), ETHYLENE DIBROMIDE (DIBROMOETHANE, 1,2-), CHLOROFORM		6C	2017
DALLAS	TCEQ	REM	VCIO	2917 2921 2923 FAIRMOUNT STREET	1040	2917 2921 2923 FAIRMOUNT ST, DALLAS	32.7982384 3	-96.80637513	TETRACHLOROETHYLENE, DICHLOROETHYLENE, CIS- 1,2-, TRICHLOROETHYLENE		6C	2017
DALLAS	TCEQ	REM	VCIO	CHASE TOWER	1034	2200 ROSS AVE, DALLAS	32.7881281 8	-96.79683864	TETRACHLOROETHYLENE		6C	2017
DALLAS	TCEQ	REM	VCIO	INTERNATIONAL PLAZA	1049	2415, 2435, 2445 W NW HWY, DALLAS	32.8607343 4	-96.88188194	VOCS, CHLORINATED SOLVENTS		6C	2017
DALLAS	TCEQ	REM	VCIO	PGH BRONZE PROPERTIES	1063	4927 AND 5005 SAN JACINTO ST, DALLAS	32.8061524 3	-96.77455821	TOLUENE, ETHYL BENZENE, TPH, TX1005, C6-C12, TPH, TX1005, >C12-C28, BENZENE, XYLENES		6C	2017

DALLASTCEQDALLASTCEQDALLASTCEQDALLASTCEQDALLASTCEQDALLASTCEQDALLASTCEQDALLASRCEDAWSONRRC	Division	Section	File Name	File Number	Location	Lat	Long	Contamination Description	Enf Status	Activity Status	Year Deleted
DALLAS TCEQ DALLAS TCEQ DALLAS TCEQ DALLAS TCEQ DALLAS TCEQ DAUSON RRC DAWSON RRC	WPD	MSW	BFI/HUTCHINS: SEVERAL MONITORING WELLS	MSW01236A	0.8 MI SE OF I-20, 1.5 MI NE OF I-45 ON CLEVELAND RD, DALLAS	32.667593	-96.693377	TCE, VINYLCHLORIDE, PCE, AND BENZENE	2B	6C	1995
DALLAS TCEQ DALLAS TCEQ DALLAS TCEQ DALLAS TCEQ DAUSON RRC DAWSON RRC	WPD	MSW	GARLAND HINTON LANDFILL	MSW01895A	400 FT NW OF INTERSECTION OF PRINCETON RD AND YEAGER RD IN NORTHEAST DALLAS COUNTY	32.95	-96.54		2B	6C	2008
DALLAS TCEQ DALLAS TCEQ DAWSON RRC DAWSON RRC	WPD WPD	MSW MSW	HUNTER FERRELL LANDFILL MCCOMMAS BLUFF LANDFILL (PRE-SUBTITLE D AND SUBTITLE D)	MSW01394A MSW00062	SOUTH SIDE OF HUNTER FERR 5100 YOUNGBLOOD ROAD AND MCCOMMAS BLUFF	32.78333 32.68417	-96.94167 -96.71833	MW-4: VOCS (ACETONE)	2B	6C 6C	2010 2017
DALLAS TCEQ DAWSON RRC DAWSON RRC	WPD	MSW	TRINITY OAKS LANDFILL	MSW00556	7 MILES S OF MESQUITE 0.5 MILE SE OF INTERSECTION OF INTERSTATE HIGHWAY 635	32.68083	-96.63		2B	6C	2008
DAWSON RRC DAWSON RRC	WPD	MSW	TRINITY OAKS LANDFILL (PRE- SUBTITLE D ONLY)	MSW00556	AND US HGHWAY 175 7 MI S OF MESQUITE, 0.5 MI SE OF INTERSECTION OF INTERSTATE HWY 635 AND US HWY 175	32.68083	-96.63			6C	2016
DAWSON RRC	WSD	PDW	D BAR B MOBILE HOME RANCH	G0570082A	1-SOUTH SIDE OF MHP	32.6533203 13	-96.673950195	TETRACHLOROETHENE		6C	2000
	OIL & GAS	8A	JOHN WRIGHT (REOPENED MELVIN SMITH COMPLAINT)	8A-3078,8A- 1336	6 MILES SE OF O'DONNELL	32.901	-101.762	CHLORIDES	1C	6C	1995
	OIL & GAS		PLAINS PIPELINE LP	OCP#2426	SAN STATION HISTORICAL LEAK NO 2002-10254	32.7230555 6	-102.1627778	ТРН	0	6C	2015
DAWSON TCEQ	WPD	MSW	CITY OF LAMESA LANDFILL (PRE-SUBTITLE D AND SUBTITLE D)	MSW00517A	1 MILE S INTERSECTION OF FM 827 AND US HIGHWAY 87 ON COURT C STREET	32.704	-101.9375			6C	2017
DAWSON TCEQ	WSD	PDW	KLONDIKE HIGH SCHOOL	G0580025A	1-EAST OF SCHOOL	32.5661506 65	-101.95823669	MTBE	2C	6C	2006
DEAF TCEQ SMITH	WAD	GPAT	COOP TNRCC/TWDB	1004202	WELL NO 10-04-202 (SAMPLE NO DS711013) (1004202)[WH JONES]	34.998333	-102.559167	ATRAZINE	1B	6C	2006
DEAF TCEQ SMITH	WAD	GPAT	COOP TNRCC/TWDB	1006302	WELL NO 10-06-302 (SAMPLE NO DS711011) (1006302)[HAROLD DILLEHAY]	34.986111	-102.255833	ATRAZINE	1B	6C	2006
DEAF TCEQ SMITH	WSD	PDW	DEAF SMITH COUNTY FWSD 1	G0590002A	1 2 BLOCKS E OF GRD STO	34.8025016 8	-102.4102783	ATRAZINE	2D	6C	2002
DEAF TCEQ SMITH	WSD	PDW	HEREFORD MUNICIPAL WATER SUPPLY	0590001	WELL 3 (G0590001B) - SE OF MCKINLEY AVE AND NEW YORK AVE	34.815	-102.393333	BTEX, 1,2- DICHLOROETHANE, METHYL CYCLOHEXANE, METHYL PENTANES, BUTANE, METHYLCYCLOPENTANE ET AL	2D	6E	1998
DEAF TCEQ SMITH	WSD	PDW	HEREFORD MUNICIPAL WATER SUPPLY	G0590001AN	37- VETERANS PARK	34.8136596 7	-102.3838196	1,2- DICHLOROETHANE, ATRAZINE, BTEX, BUTANE, CYCLOHEXANE, METHYL CYCLOPENTANE, METHYL PENTANES		6C	2000
DEAF TCEQ SMITH	WSD	PDW	HEREFORD MUNICIPAL WATER SUPPLY	G0590001AR	41-CAUSEY & AUSTIN	34.8064472 2	-102.3756583	1,2- DICHLOROETHANE, ATRAZINE, BTEX, BUTANE, CYCLOHEX ANE, METHYL CYCLOPENTANE, METHYL PENTANES		6C	2000
DENTON TCEQ	REM	DCRP	FORMER COTTAGE CLEANERS	DC0067	2636 FRANKFORD ROAD, DALLAS	32.999166	-96.869999	CHLORINATED SOLVENTS	2B, 5B	6C	2009
DENTON TCEQ	REM	VC	100 & 306 N LOOP 288	2694	100 & 306 NORTH LOOP 288, DENTON	33.213055	-98.09	MTBE, TOLUENE, BARIUM, ARSENIC, CHROMIUM, MERCURY, LEAD, M,P-	OB	6D	2015
DENTON TCEQ	REM	VC	CLEM'S YE OLDE HOMESTEAD FARMS, LTD.	2294	1639 PARKER ROAD, CARROLLTON	33.0449	-96.885	XYLENE CHLORINATED SOLVENTS,TPH	OB	6D	2015
DENTON TCEQ	REM	VC	FLOWER MOUND CROSSING	2363	2608 FLOWER MOUND ROAD, FLOWER MOUND	33.0149	-97.06925	VOCS, TPH	OB	6D	2015

County	Agency	Division	Section	File Name	File Number	Location	Lat	Long	Contamination Description	Enf Status	Activity Status	Year Deleted
DENTON	TCEQ	REM	VC	FORMER GASOLINE/AUTOMOTIVE	2605	111 MAIN STREET, LITTLE ELM	33.162902	-96.936093	VOCS, METALS, PESTICIDES	OB	6D	2015
DENTON	TCEQ	REM	VC/BSA	SERVICE STATION FREEDOM OIL PROPERTY	G045	NWC HENRIETTA CREEK RD AND HIGHWAY 377, ROANOKE	32.994109	-97.23474	TPH, PCBS		6C	
DENTON	TCEQ	REM	VC/IOP	WILLOW RIDGE APARTMENTS	112	797 SOUTH OLD ORCHARD, LEWISVILLE	33.039064	-97.025857	CHLORINATED SOLVENTS, MTBE	0	6D	2000
DENTON	TCEQ	REM	VC/VCP	HENRIETTA CREEK ROAD SITE	519	5800-5900 BLOCK OF HENRIETTA CREEK ROAD,ROANOKE	32.99167	-97.2375	VOCS	0	6C	2000
DENTON	TCEQ	REM	VC/VCP	SACK N SAVE	473	1500 IH 35E @ AVENUE C, DENTON	33.20417	-97.15139	TPH, BTEX, METALS	0	6C	2002
DENTON	TCEQ	REM	VC/VCP	SNAZZY DRY CLEANERS	1472	1228 WEST MAIN STREET SUITE 238, LEWISVILLE	33.041654	-97.024455	CHLORINATED SOLVENTS		6D	2004
DENTON	TCEQ	REM	VC/VCP	TEXAS NEW MEXICO POWER COMPANY	668	792 EAST MAIN STREET, LEWISVIL LE	33.043484	-96.982159	TPH, VOCS, SVOCS, PHENOLS		6C	2004
DENTON	TCEQ	REM	VC/VCP	THE DENTON- RECORD CHRONICLE	1286	314 EAST HICKORY STREET, DENTON	33.21399	-97.129461	VOCS, SVOCS, CHLORINATED SOLVENTS	0	6C	2001
DENTON	TCEQ	REM	VC/VCP	VALLEY SQUARE SHOPPING CENTER	803	724 WEST MAIN STREET, LEWISVILLE	33.045071	-97.011421	CHLORINATED SOLVENTS		6C	
DENTON	TCEQ	REM	VC/VCP	WOODLAKE VILLAGE SHOPPING CENTER	836	3065 NORTH JOSEY LANE, CARROLLTON	32.998198	-96.887334	SOLVENTS	0	6D	2001
DENTON	TCEQ	REM	VCIO	FUTURE ARGYLE BROOKSHIRE STORE SITE	881	SEC HWY 377/COUNTRY CLUB DRIVE; E SIDE OF HWY 377 APPROX 260 FT N OF VILLAGE WAY	33.125812	-97.181474	TRICHLOROETHYLENE, TETRACHLOROETHYLENE		6C	2017
DENTON	TCEQ	WPD	MSW	CAMELOT LANDFILL (CITY OF FARMERS BRANCH)	MSW01312A	0.8 MI S OF SH 121, N OF ELM FORK TRINITY RIVER, 1.5 MI W OF FM 2281, HEBRON	33.043611	-96.945	MW-10: VOCS (CIS- 1,2- DICHLOROETHYLENE; TRICHLORO ETHYLENE; VINYL CHLORIDE)	2A	6C	1999
DEWITT	RRC	OIL & GAS	02	DAGG 2 FIELD DEHYDRATOR	OCP#1254	ENERGY TRANSFER COMPANY (FORMERLY HPL/AEP/ENRON)	29.1186	-96.9939	TPH, BTEX	0	6C	2016
DEWITT	RRC	OIL & GAS	2	PG & E GAS TRANSMISSION	OCP#1612	ARMSTRONG GAS PLANT	29.082	-97.357	HYDROCARBONS	0	6C	2003
DUVAL	RRC	OIL & GAS		EL PASO MERCHANT ENERGY	OCP#2443	SAN DIEGO STATION LOCATED AT W NORTH AVE AND N ST JAMES ST SAN DIEGO	27.77	-98.24	ТРН	0	6C	2015
EASTLAND	RRC	OIL & GAS		DEVON GAS SERVICES LP	OCP#3105	HAMBY PROPERTY	32.1	-99.057	TPH, BTEX, PSH	0	6C	2014
EASTLAND	RRC	OIL & GAS		SCURLOCK PERMIAN		1.5 MILES NORTHWEST OF GORMAN	32.232	-98.686	CRUDE OIL	2	6C	1998
EASTLAND	RRC	OIL & GAS		SCURLOCK PERMIAN PIPELINE	7B-4494	1.5 MILES NW OF GORMAN	32.232	-98.686	CRUDE OIL	1C	6C	1996
EASTLAND EASTLAND	RRC RRC	OIL & GAS OIL & GAS		UNIDENTIFIED UNIDENTIFIED /PIONEER CITY	7B-7595 7B-4986	1 MILE EAST OF NIMROD DOMESTIC WELLS IN/AROUND	32.274087 32.112	-99.028135 -99.088	SW IN WATER WELL NACL	2 5	6C 6C	2004 2005
EASTLAND	RRC	OIL & GAS		BP RANGER STATION	OCP#2198	CITY OF PIONEER LAT 32.4375 LONG -98.7125 (COUNTY ROAD 465)	32.4375	-98.7125	HYDROCARBONS	0	6C	2009
EASTLAND	TCEQ	WSD	PDW	CITY OF RISING STAR	G0670005?	? OF 9 WELLS	32.096511	-98.971094	PROMETON	2C	6C	2001
EASTLAND	TCEQ	WSD	PDW	RISING STAR ISD	G0670029A	1-HIGH SCHOOL	32.1052780 15	-98.964996338	PROMETON	2C	6C	2001
ECTOR	RRC	O&G		FORMER HEADLEE GAS PROCESS PLANT	OCP#1683	BP, SECOR (FORMERLY TEXACO E&P, INC).	31.9065	-102.3118	CHLORIDE, CR	0	6C	2017
ECTOR ECTOR	RRC TCEQ	OIL & GAS REM	8 CA	TEXACO EXPL & PROD BJ SERVICES COMPANY USA	OCP#1802 32316	MCKNIGHT 2505 W 2ND ST, ODESSA 79763	31.888 31.83189	-102.381 -102.39417	PSH ON GROUNDWATER TPH, BTEX	1C 2B	6C 6D	2003 2004
ECTOR ECTOR	TCEQ TCEQ	REM REM	CA SSDAP	MONARCH ROD SERVICE EAST 57TH STREET GROUNDWATER	2585 FILED BY SITE NAME	153 MOSS AVENUE, ODESSA 409 E 57TH STREET, ODESSA	31.809315 31.899163	-102.486719 -102.383405	NAPHTHA, LEAD ARSENIC, VANADIUM, 1,2- DICHLOROETHANE	3 5A	6C 6C	2000 2013
ECTOR	TCEQ	REM	SSDAP	OLD RELIABLE PLATING SHOP		2035 W 2ND STREET, ODESSA, TX	31.834378	-102.388772	ARSENIC, BARIUM	5B	6C	2015
ECTOR	TCEQ	RMD	SSDAP	RELIABLE MACHINE AND SUPPLY		2125 W 2ND STREET, ODESSA	31.833828	-102.390639	ALUMINUM, ARSENIC, CHROMIUM, VANADIUM	5B	6C	2014
ECTOR	TCEQ	WSD	PDW	CANYON DAM MOBILE HOME PARK	G0680051?	EP001 WITH 2 WELLS	31.911434	-102.383802	BROMACIL	2D	6C	2002
ECTOR	TCEQ	WSD	PDW	CENTRIFLO PUMP & MACHINE CO	G0680202A	1 SOUTHWEST OF SHOP	31.852777	-102.338058	BROMACIL, PROMETON	2C	6C	2001

EEGA TEO WSD POW COMPANY COMPANY COMPANY ECO COMPANY ECO FILE ECO	County	Agency	Division	Section	File Name	File Number	Location	Lat	Long	Contamination Description	Enf Status	Activity Status	Year Deleted
ECTOR TECD WSD PDW CENTRING PUMP & MORTING 668202 J.I. BC/LINGE J.I. BC/LIN	ECTOR	TCEQ	WSD	PDW		G0680202A	1 SOUTHWEST OF SHOP		-102.33805847			6C	2000
FETOR TECD WAD PADW HUMPR CAMPRENE STATES Combinisman 2WEST OF PARK 31 00.2016 110.2007/2018 PROMULI 0.0 6.C 1 EETOR TECD WSD PROW PROMULIE HOME Combinisman Combinisman 1.02.2007/2018 PROMUTIN 20 6.C 1 EETOR TECD WSD PROW PROMULIE HOME Combinisman Combinisman 1.02.2007/201 1.02.2007/201 PROMUTIN 20 6.C 1 EETOR TECD WSD PROW PROMUTIN MORELINE HOME Combinisman 0.0555A 110005027 -102.2082049 TTERACH COMDETHANE Combinisman Combin	ECTOR	TCEQ	WSD	PDW	CENTRIFLO PUMP & MACHINE	0680202			-102.338058	1,1- DICHLOROETHENE,		6C	1999
ECTOR USD POW MORTHAGE MOBILE HOME GOMBORIZ MULTIPLE WELL LOCATIONS 31.000/00 -103.3836 PROMETON 20 6.C ECTOR TEGD WSD POW MARCHAGE MOBILE HOME GOBBORIZ -16.357 OF OFFICE 31.900/97 -103.3836 PROMETON Z 6.C S ECTOR TEGD WSD POW MARCHAGE MOBILE HOME GOBBORIZ -16.057 OFFICE 31.900/97 -102.38336 TETRACHLOROCTHENE Z 6.C S ECTOR TEGD WSD POW MARCHAGE MOBILE HOME GOBBORIZ -10.057 OFFICE 31.900/97 -102.38336 TETRACHLOROCTHENE Z 6.C S ECTOR TEGD WSD POW MARCHAGE MOBILE HOME GOBBORIZA 1-460TFCFE 31.900/97 -102.382409 TETRACHLOROCTHENE Z 6.C S ECTOR TEGD WSD POW MARCHAGE COURT GOBBORIZA 1-400THONEXTO PARA 31.977769 -102.416284 HETRACHLOROCTHENE Z 6.C Z <td>ECTOR</td> <td>TCEQ</td> <td>WSD</td> <td>PDW</td> <td></td> <td>G0680163B</td> <td>2-WEST OF PARK</td> <td></td> <td>-102.40978241</td> <td></td> <td>2D</td> <td>6C</td> <td>2001</td>	ECTOR	TCEQ	WSD	PDW		G0680163B	2-WEST OF PARK		-102.40978241		2D	6C	2001
FEGTOR CECD WSD POW PARK 1 PARK 1 PARK 1 PARK 1 PARK 1 CONSTRUCT MOBILE HOME GO0800130 4-CENTER OF PARK 21 31 900502 FID2 38314167 PROMETON 20 6-C 3 ECTOR TCE0 WSD POW PARK N01 G06800138 2- MORTHWEST OF PARK 31 900525 102 3834017 TETRACHLOROCTHENE Z 6-C 3 ECTOR TCE0 WSD POW NORTHWAT MOBILE HOME G06800138 2- MORTHWEST OF PARK 31 900527 -102 3834017 TETRACHLOROCTHENE Z 6-C 3 ECTOR TCE0 WSD POW MILLIAMS TRAILER COURT G06801248 2-WEST OF VELL 1 31 877790 -102 436241 -12-DICHLOROCTHANE 20 6-C 3 EEPASO TCE0 WSD POW WILLIAMS TRAILER COURT G66801248 2-WEST OF WELL 1 31 87779 -102 416214 -10-2-3284 -2-DICHLOROCTHANE 20 6-C 3 EPASO TCE0 REM CA BORDER STELL MILLS LEPASO 100 MOV WINTO NATH	ECTOR	TCEQ	WSD	PDW		G0680013?	MULTIPLE WELL LOCATIONS		-102.38336	PROMETON	2D	6C	2003
ECTOR TEO WSD PDW NORTH-CAT MOBILE HOME NORTH-CAT MOBILE HOME (NORTH-CAT MOBILE HOME (NORTH-CAT MOBILE HOME) CORRECT (NORTH-CAT MOBILE HOME) CORRECT (NORTH-C	ECTOR	TCEQ	WSD	PDW		G0680013A	1-EAST OF OFFICE		-102.3826639	PROMETON	Z	6C	2002
ECTOR TCE WSD POW NORTHEATE MOBILE HOME ODESSA 31.90999 -102.333.6 TETRACHCORDETHANE 6C 1 ECTOR TCE WSD POW NORTHEATE MOBILE HOME G068013B 2.NORTHWEST OF PARK 31.900625 -102.332.64 TETRACHCORDETHANE Z C 3 ECTOR TCEO WSD POW MICHAINST TRAILER COURT G068012A 1-ESTO OF TICE 31.8776790 -102.4166314 1.2-210FLICRORDETHANE 20 C <td>ECTOR</td> <td>TCEQ</td> <td>WSD</td> <td>PDW</td> <td>NORTHGATE MOBILE HOME</td> <td>G0680013D</td> <td>4-CENTER OF PARK</td> <td>31.9005027</td> <td>-102.38314167</td> <td>PROMETON</td> <td>2D</td> <td>6C</td> <td>2002</td>	ECTOR	TCEQ	WSD	PDW	NORTHGATE MOBILE HOME	G0680013D	4-CENTER OF PARK	31.9005027	-102.38314167	PROMETON	2D	6C	2002
ECTOR TEG WSD PW NORTHGATE MOBILE HOME RAK NO 1 ANARK NO 1 Colsenous 2 (colsenous 2) 102.384297 TERACHLORGETHERE Z 6C Z ECTOR TCE0 WSD POW MORTHGATE MOBILE HOME NORTHGATE MOBILE HOME G6600134 1-ALST OF OFFICE 31.8996722 102.3826639 TERACHLORGETHARE CC Z 6C Z ECTOR TCE0 WSD POW WILLMAST RALER COURT G680126A 1-BHND (WEST) OF OFFICE 31.877708 102.4166324 1.2-DICHLORGETHARE 20 6C Z EDWARDS RRC OLS & GAS 1 SUTTON WARDLAW WATER 1-04-2998 22.MILES WMN OF 30.111 -100.421824 MICHASTA GAL 6C Z A A	ECTOR	TCEQ	WSD	PDW	NORTHGATE MOBILE HOME	0680013	ODESSA		-102.38336	TETRACHLOROETHENE		6C	1999
ECTOR TCEQ WSD POW NORTHCATE MBILE HOME PARK NO 1 CoG88013A 1-EAST OFFICE 1.899722 1.02.382639 TETRACHLOROFTHAME CoC C ECTOR TCEQ WSD POW WILLIAMS TRAILER COURT G6680126A 1-BHND (WEST) OF OFFICE 31.877794 1-02.4160014 1,2-DICHLOROFTHAME 2D 6C C ECTOR TCEQ WSD POW WILLIAMS TRAILER COURT G6680126A 2-WEST OF WELL 31.877794 -102.4163284 1,2-DICHLOROFTHAME 2D 6C C	ECTOR	TCEQ	WSD	PDW	NORTHGATE MOBILE HOME	G0680013B	2- NORTHWEST OF PARK	31.900625	-102.3842917	TETRACHLOROETHENE	Z	6C	2001
ECTOR TCEQ WSD PDW WILLIAMS TRAILER COURT GG680126A 1-BIND (WEST) OF OFFICE 31.877790 -102.416614 1.2-DICHLOROETHANE 2D 6C 3 ECTOR TCEQ WSD PDW WILLIAMS TRAILER COURT GG680126A 2-WEST OF WELL 1 31.877679 -102.4163284 1.2-DICHLOROETHANE 2D 6C 3 EDWARDS RCG OIL & GAS 1 SUTTON WARDLAW WATER 1-04-2998 22 MILTS WINO CAD 31.877619 -100.5484 MICLOROETHANE 0A 6C 3 EL PASO TCEQ REM CA FOOT BLISS 63033 FOOT BLISS 31.877617 -106.576693 BENZENE, TPH, TCE 2A 6CC 3 EL PASO TCEQ REM SSDAP FUED BYSTE INTERSECTION OF VISCOUNT 31.779444 -106.437824 YOCS 0.1A, 1D 6C 3 EL PASO TCEQ REM SSDAP FUED BYSTE INTERSECTION OF VISCOUNT 31.779444 -106.3837213 DICHOSONETHANE 0.0 0.0	ECTOR	TCEQ	WSD	PDW	NORTHGATE MOBILE HOME	G0680013A	1-EAST OF OFFICE		-102.3826639	TETRACHLOROETHENE		6C	2000
ECTOR VECO WSD PUW WILLIAMS TRAILER COURT G06801268 2-WEST OF WELL 1 137.877679 -102.4163284 1.2-DICHLOROETHANE 20 6C EDWARDS RRC OIL & GAS 1 SUTTON WARDLAW WATER WELL 1-04-298 22 MEST OF WELL 1 31.877679 -102.4163284 1.2-DICHLOROETHANE 10 6C 2 EL PASO TCEQ REM CA BODER STELL MILLS EL PASO 31.07 110.0100000000000000000000000000000000	ECTOR	TCEQ	WSD	PDW		G0680126A	1-BHND (WEST) OF OFFICE	31.8777904	-102.4160614	1,2-DICHLOROETHANE	2D	6C	2004
EDWARDS RRC OL & GAS 1 JUTON WARDLAW WATER 1-04-299 ZEM WARD S 30.111 -100.56 CRUDE OLI 1 1 0 6 1 EL PASD TCEO REM CA BORDER STELL MILLS EL PASO 3120 HIAD NUMTON ROAD, EL PASO 31.9652 -106.5844 METALS MATLS 0A 6C 3 EL PASO TCEO REM CA FORT BLISS EL PASO 31.87617 -106.427824 WOCS 30.87610 A 6C 3 EL PASO TCEO REM CA FORT BLISS EL PASO MATER UTILITIES FORT BLISS EL PASO VARTE UTILITIES FORT PASO VARTE UTI	ECTOR	TCEQ	WSD	PDW	WILLIAMS TRAILER COURT	G0680126B	2-WEST OF WELL 1	31.8776798	-102.4163284	1,2-DICHLOROETHANE	2D	6C	2004
EL PASO TCEO REM CA BORDER STEEL MILLS EL PASO 31209 HI OAND VINTON ROAD, EL PASO 31.952 -106.5844 METALS DA 6C 31.81 EL PASO TCEO REM CA FORT ELISS 63003 FORT ELISS, EL PASO 31.81741 -106.57649 BEVZENE, TPH, TCE 3A 60, 6E 31.81741 -106.427824 VOC'S SA 60, 6E 31.81741 -106.37649 BEVZENE, TPH, TCE 3A 60, 6E 31.81741 -106.38311 ARSENIC AND 1,2- 0, 1A, 1D 6C 31.81741 -106.5161 MUTOROTHANE 0101.0000 THANE 1000 SUBSET RULE MUTON 10.6511 MUTOROTHANE 10.6511 MUTOROTHANE 10.6511 MUTOROTHANE 10.6511 MUTOROTHANE 10.65011 MU	EDWARDS	RRC	OIL & GAS	1		1-04-2998		-	-100.56	CRUDE OIL	1C	6C	2004
LE LASO LE LASO LE LASOTCEQ TEEQREM REMCA CA SUMINEST EIN BLISS EL PASOGORT BLISS SCA SUMINEST EIN BLISS, EL PASO 7991631.817617 31.85044-106.437824 -106.576693VOCS BENZENE, TH, TCE3A A CA AC6D, 6C31.817617 CCS-106.4578693VOCS BENZENE, TH, TCE3A CA CA CA CA CCSAD CCS	EL PASO	TCEQ	REM	CA		31209	IH 10 AND VINTON ROAD, EL	31.9652	-106.5844	METALS	OA	6C	2017
EL PASO TCEO REM SSDAP EL PASO WATER UTILITIES PUBLIC SERVICE BOARD MAME FILED BY SITE INTERSECTION OF VISCOUNT 31.797444 -106.383611 ARSENIC AND 1.2- DICHOROTHANE 0, 1A, 1D 6C 31.70 EL PASO TCEQ WPD HW BORDER STEEL IHWS0119 IH-10 AND VINTON EXIT, IHWTON 31.757 -106.5161 MM-10, 11: CHROMIUM, NM-10, 11: CHROMIUM, CIS-1, 2 2C 6C 31.757 EL PASO WSD PDW EL PASO WATER UTILITIES PUBLIC SER G0710002N 405- AMECA /PAR RA 77 31.752075 -106.493289 PERCHLOROTHENE, TERACHLOROETHENE, TE					SOUTHWEST ERN BELL		FORT BLISS, EL PASO 79916						2002 2000
EL PASO TCEQ WPD IHW BORDER STEEL IHW50119 IH-10 AND VINTON EXIT, VINTON 31.7575 -106.5161 MW-10, 11: CHROMIUM, PROMISER 2A 6C 31.7575 EL PASO TCEQ WSD PDW EL PASO WATER UTILITIES PUBLIC SER G0710002N 405- AMECA /PAR RA 31.790139 -106.38172913 CIS.1.2- DICHLORORETHENE, TERCHLORORETHENE, TERCHCHOROETHENE, TRUCKHOROETHENE, TERCHCHOROETHENE, TARKIN PRODUCTS COC POLICE CCC COC COC COC CCC COC COC COC COC COC <t< td=""><td>EL PASO</td><td>TCEQ</td><td>REM</td><td>SSDAP</td><td>EL PASO WATER UTILITIES</td><td></td><td>INTERSECTION OF VISCOUNT</td><td>31.779444</td><td>-106.383611</td><td></td><td>0, 1A, 1D</td><td>6C</td><td>2010</td></t<>	EL PASO	TCEQ	REM	SSDAP	EL PASO WATER UTILITIES		INTERSECTION OF VISCOUNT	31.779444	-106.383611		0, 1A, 1D	6C	2010
EL PASO TCEQ WSD PDW EL PASO WATER UTILITIES G071002N 405- AMECA /PAR RA 31.7940139 -106.38172913 CIS-1.2- DI-COPTHENE, TETRACHLOROETHENE, TETRACHLOROETHENE 22 6C 5 EL PASO TCEQ WSD PDW EL PASO WATER UTILITIES S071002A 1-SURFACE 31.752075 -106.493289 PERCHLORATE 20 6C 5 EL PASO TCEQ WSD PDW EL PASO WATER UTILITIES S0710022 ENTRY POINT 007 WITH 2 31.794593 -106.493289 PERCHLORATE 20 6C 5 EL PASO TCEQ WSD PDW EL PASO WATER UTILITIES G0710022 ENTRY POINT 007 WITH 2 31.794593 -106.402077 PERCHLORATE Z 6C 5 EL PASO TCEQ WSD PDW UNTON HILLS SUBDIVISION G071072A 1-8025 A P RAMIREZ RD 31.9599437 -106.59674072 1.2-DICHLOROPROPANE 2C 6C 5 ELLIS TCEQ REM DCRP OVILLA ROAD CLEAMERS DC0121 132 EAST OVILLA ROAD 32.5167 -96.69417 SOLVENTS 2A, 5B 6C 5 <	EL PASO	TCEQ	WPD	IHW				31.7575	-106.5161	MW-10, 11: CHROMIUM,	2A	6C	2007
EL PASOTCEQWSDPDW<	EL PASO	TCEQ	WSD	PDW		G0710002N			-106.38172913	CIS-1,2- DICHLOROETHENE TETRACHLOROETHENE,	2C	6C	2002
EL PASO TCEQ WSD PDW EL PASO WATER UTILITIES PUBLIC SER G071002? ENTRY POINT 007 WITH 2 WELLS 31.794593 -106.402077 PERCHLORATE Z 6C C EL PASO TCEQ WSD PDW VINTON HILLS SUBDIVISION G0710722 1.201000077 1.2010000000000000000000000000000000000	EL PASO	TCEQ	WSD	PDW		S0710002A	1-SURFACE	31.752075	-106.493289	PERCHLORATE	2D	6C	2003
EL PASO TCEQ WSD PDW VINTON HILLS SUBDIVISION G0710172A 1-8025 A P RAMIREZ RD 31.9599437 -106.59674072 1,2-DICHLOROPROPANE 2C 6C 57 ELLIS TCEQ REM DCRP OVILLA ROAD CLEANERS DC0121 132 EAST OVILLA ROAD 32.53167 -96.8575 CHLORINATED SOLVENTS 2A, 5B 6C 56 ELLIS TCEQ REM VC/VCP LARKIN PRODUCTS 156 BUSINESS HIGHWAY 287 EAST, WAXAHACHIE 32.825 -96.84417 SOLVENTS 0 6C 56 ELLIS TCEQ WPD MSW CS CDISPOSAL AND LANDFILL MSW01209B 0.6 MILE NE OF INTERSECTION OF HIGHWAY 34 AND FM 55, AVALON 32.547222 -96.79 2B 6C 57 ELLIS TCEQ WPD MSW SKYLINE LANDFILL & RECYCLING FACILITY (PRE- SUBTITLE D AND SUBTITLE D) MSW00042D 1201 N CENTRAL ST FERRIS, TX 75125-2101 (ELLIS AND 32.3469505 -98.02339172 BENZENE, TOLUENE, PROPANES, BUTANES, PROPANES, BUTANES, PROPANES, BUTANES, SUTANES, HEXANES Z 6C 2 FAYETTE TCEQ REM VC/VCP TUBOSCOPE SCHULENBURG SITE 558 HIGH HILL ROAD, SCHUENBURG	EL PASO	TCEQ	WSD	PDW	EL PASO WATER UTILITIES	G0710002?		31.794593	-106.402077	PERCHLORATE	Z	6C	2003
ELLIS ELLISTCEQ TCEQREM REMDCRP VC/VCPOVILLA ROAD CLEANERS LARKIN PRODUCTS INDUSTRIAL TRACTSDC0121 156132 EAST OVILLA ROAD BUSINESS HIGHWAY 287 EAST, WAXAHACHIE32.53167 32.825-96.8575 -96.84417CHLORINATED SOLVENTS SOLVENTS2A, 5B 06C6CELLISTCEQWPDMSWCSC DISPOSAL AND LANDFILL NSWMSW01209B0.6 MILE NE OF INTERSECTION OF HIGHWAY 34 AND FM 55, AVALON32.22-96.792B2B6C2ELLISTCEQWPDMSWSKYLINE LANDFILL & RECYCLING FACILITY (PRE- SUBTITLE D AND SUBTITLE D)MSW00209B0.6 MILE NE OF INTERSECTION OF HIGHWAY 34 AND FM 55, AVALON32.22-96.673611-96.8751CHLORINATED SOLVENTS SOLVENTS2B6C2ERATHTCEQWPDMSWSKYLINE LANDFILL & RECYCLING FACILITY (PRE- SUBTITLE D AND SUBTITLE D)G0720036A1 - THE WELL /639 FM 2481 SOLUX32.3469505 3-98.02339172 SOLVENTSBENZENE, TOLUENE, PROPANES, BUTANES, PROPANES, BUTANES, PROPANES, BUTANES, PENTANES, HEXANESC-FAYETTETCEQWADGPATCOOP TNRCC/TWDB558 SOLVENHIGH HILL ROAD, SCHULENBURG29.68 SOLVENS-96.93METALS, VOC06C2FLOYDTCEQWADGPATCOOP TNRCC/TWDB1144903WELL NO 11-44-903 (SAMPLE34.282778 34.282778-101.540556ATRAZINE1B6C2	EL PASO	TCEQ	WSD	PDW		G0710172A			-106.59674072	1,2-DICHLOROPROPANE	2C	6C	2006
ELLIS TCEQ WPD MSW CSC DISPOSAL AND LANDFILL MSW01209B 0.6 MILE NE OF INTERSECTION 32.22 -96.79 2B 6C 22 ELLIS TCEQ WPD MSW SKYLINE LANDFILL & RECYCLING FACILITY (PRE- SUBTITLE D AND SUBTITLE D) MSW00042D 1201 N CENTRAL ST FERRIS, TX 75125-2101 (ELLIS AND 32.547222 -96.673611 6C					LARKIN PRODUCTS		BUSINESS HIGHWAY 287 EAST,	32.53167					2010 1997
ELLIS TCEQ WPD MSW SKYLINE LANDFILL & RECYCLING FACILITY (PRE- SUBTITLE D AND SUBTITLE D ND SUBTITLE D AND SUBTITLE D BLUFF DALE WSC MSW00042D 1201 N CENTRAL ST FERRIS, TX 75125-2101 (ELLIS AND DALLAS COUNTIES) 32.547222 -96.673611 -96.073611 6C -96.073611 ERATH TCEQ WSD PDW BLUFF DALE WSC 6720036A 1 - THE WELL /639 FM 2481 32.3469505 3 -98.02339172 BENZENE, TOLUENE, PROPANES, BUTANES, BUTANES, PENTANES, HEXANES 2 6C -96.073011 FAYETTE TCEQ REM VC/VCP TUBOSCOPE SCHULENBURG SITE 558 HIGH HILL ROAD, SCHULENBURG -96.68 -96.93 METALS, VOC 0 6C -96.07 FLOYD TCEQ WAD GPAT COOP TNRCC/TWDB 1144903 WELL NO 11-44-903 (SAMPLE 34.282778 -101.540556 ATRAZINE 1B 6C -96.07	ELLIS	TCEQ	WPD	MSW		MSW01209B	0.6 MILE NE OF INTERSECTION OF HIGHWAY 34 AND FM 55,	32.22	-96.79		2B	6C	2008
ERATH TCEQ WSD PDW BLUFF DALE WSC G0720036A 1 - THE WELL /639 FM 2481 32.3469505 -98.02339172 BENZENE, TOLUENE, TOLU	ELLIS	TCEQ	WPD	MSW	RECYCLING FACILITY (PRE-	MSW00042D	1201 N CENTRAL ST FERRIS, TX 75125-2101 (ELLIS AND	32.547222	-96.673611			6C	2016
FAYETTE TCEQ REM VC/VCP TUBOSCOPE SCHULENBURG 558 HIGH HILL ROAD, 29.68 -96.93 METALS, VOC 0 6C 20 FLOYD TCEQ WAD GPAT COOP TNRCC/TWDB 1144903 WELL NO 11-44-903 (SAMPLE 34.282778 -101.540556 ATRAZINE 1B 6C 20	ERATH	TCEQ	WSD	PDW		G0720036A			-98.02339172	PROPANES, BUTANES,	Z	6C	2005
FLOYD TCEQ WAD GPAT COOP TNRCC/TWDB 1144903 WELL NO 11-44-903 (SAMPLE 34.282778 -101.540556 ATRAZINE 1B 6C	AYETTE	TCEQ	REM	VC/VCP		558		29.68	-96.93		0	6C	2000
& WARREN MATHIS]	LOYD	TCEQ	WAD	GPAT	* · · =	1144903	WELL NO 11-44-903 (SAMPLE NO F712011) (1144903)[MIKE	34.282778	-101.540556	ATRAZINE	1B	6C	2006
FLOYD TCEQ WAD GPAT COOP TNRCC/TWDB 1146701 WELL NO 11-46-701 (SAMPLE 34.285833 -101.364167 ATRAZINE 1B 6C 2 NO F712012) (1146701)[LAVARNA VINYARD	FLOYD	TCEQ	WAD	GPAT	COOP TNRCC/TWDB	1146701	WELL NO 11-46-701 (SAMPLE NO F712012) (1146701)[LAVARNA VINYARD	34.285833	-101.364167	ATRAZINE	1B	6C	2006
AND, LANDERS] FLOYD TCEQ WSD PDW CITY OF LOCKNEY G0770002C 3 - SHURBERT/W 9TH 34.11771 -101.4516 BENZENE 2C 6C 2	LOYD	TCEQ	WSD	PDW	CITY OF LOCKNEY	G0770002C		34.11771	-101.4516	BENZENE	2C	6C	2010

County	Agency	Division	Section	File Name	File Number	Location	Lat	Long	Contamination Description	Enf Status	Activity Status	Year Deleted
FORT	RRC	OIL & GAS	3	GRAND MISSION PLANNED	VCP#30005	LATITUDE 29.7020 LONGITUDE	29.702	-95.7181	DCA, TCE, BENZENE, CL	0	6D	2006
BEND FORT	RRC	Oil & Gas	03	COMMUNITY SEMPIPE	OCP#2622	-95.7181 (NAD83) TUSCANY LAKES, MCHARD RD	29.57	-95.481	TPH, BENZENE, PSH	0	6C	2014
BEND FORT BEND	RRC	OIL & GAS		SUGAR LAND RANCH DEVELOPMENT LLC	VCP#3-60006	SUGAR LAND RANCH SECTION 1 SOUTH	29.5481	-95.5786	CHLORIDE	0	6C	2010
FORT	RRC	OIL & GAS		SUGAR LAND RANCH DEVELOPMENT LLC	VCP#90006	SUGAR LAND RANCH SECTION 3 EAST	29.55	-95.59	TPH, LNAPL, CHLORIDE, PSH	0	6C	2015
FORT	TCEQ	REM	DCRP	AB CLEANERS	DC0073	3695 HIGHWAY 6 SOUTH, SUGARLAND	29.590328	-95.596733	CHLORINATED SOLVENTS	0B, 2B, 5B	6C	2011
FORT	TCEQ	REM	DCRP	COOKS CLEANERS	DC0002	1100 THIRD STREET, ROSENBERG	29.5569	-95.8163	CHLORINATED SOLVENTS	2B, 5B	6C	2007
FORT	TCEQ	REM	DCRP	KRISTIS CLEANERS	DC0257	1730 WILLIAMS TRACE BLVD STE A, SUGAR LAND	29.601336	-95.608276	CHLORINATED SOLVENTS	5B	6C	2016
FORT	TCEQ	REM	DCRP	QUAIL VALLEY DRY CLEANERS	DC0089	1300 TURTLE CREEK DRIVE, MISSOURI CITY	29.579564	-95.522122	CHLORINATED SOLVENTS	0B, 2B & 5B	6C	2011
FORT	TCEQ	REM	VC	COOPER CAMERON VALVES FACILITY	1219	16500 SOUTH MAIN, MISSOURI CITY	29.6237	-95.52644	SOLVENTS	OB	6D	2015
FORT	TCEQ	REM	VC	IMPERIAL-FORMER IMPERIAL SUGAR COMPANY SITE	2447	198 KEMPNER ST, SUGAR LAND	29.621111	-95.636666	VOCS, METALS	OB	6C	2017
FORT	TCEQ	REM	VC	STAFFORD MAINTENANCE	2289	13115 SOUTHWEST FWY, SUGAR LAND	29.6266689	-95.5921454	PETROLEUM (BTEX), CHLORINATED SOLVENTS	OB	6C	2017
FORT BEND	TCEQ	REM	VC	SUGAR REFINERY PARCEL - EAST	2522	198 KEMPNER STREET, SUGAR LAND	29.622139	-95.636029	CHLORINATED SOLVENTS	OB	6D	2015
FORT	TCEQ	REM	VC/IOP	KIRKWOOD TECH CENTRE	70	12705 SOUTH KIRKWOOD, STAFFORD	29.63502	-95.580151	TPH, VOCS	0	6C	1999
FORT	TCEQ	REM	VC/VCP	FOUNTAINS PROPERTY	584	EXECUTIVE DRIVE, STAFFORD	29.636535	-95.595506	CHLORINATED SOLVENTS	0	6C	2000
FORT BEND	TCEQ	WPD	MSW	SPRINT FORT BEND COUNTY LANDFILL	MSW01797A	0.5 MILE W OF STATE HIGHWAY 6 1800 FEET S OF BOSS GASTON ROAD 1.2 MILE	29.66	-95.67		2B	6C	2011
FREESTON E	TCEQ	REM	SSDAT	D & D CENTRAL TEXAS CONSTRUCTION CO	FILED BY SITE NAME	NW OF SUGARLAND ROUTE 1, TEAGUE	31.65054	-96.306029	PCB'S	6C	6C	2000
FRIO GAINES	TCEQ RRC	WAD O&G	GPAT	PEDECO, INC TPL 96-07 RELEASE SITE - SPILL	OCP#1689	SE OF PEARSALL SHELL PIPELINE CO LP (FORMERLY EQUILON PIPELINE- 253312, TEXAS-NM PL CO- 846680)	28.883 32.6891	-99.0838 -102.6407	CRUDE OIL TPH, BTEX, PSH	1B 0	6C 6C	2017 2017
GAINES	TCEQ	WSD	PDW	CITY OF SEAGRAVES	G0830001G	HENNY PENNY	32.9437408 45	-102.56561279	1,2-DICHLOROETHANE	2C	6C	2008
GALVESTO N	RRC	Oil & Gas	03	EXXONMOBIL PIPELINE CO	OCP#1884	FRIENDSWOOD METER SITE 22	29.56	-95.168	BTEX, PSH	0	6C	2014
GALVESTO N	RRC	OIL & GAS		DMA DEVELOPMENT LLC	VCP#3-90004	NW CORNER OF FM 646 AND 11TH ST, SANTA FE	29.3755	-95.0905	CHLORIDE	0	6C	2010
GALVESTO	RRC	OIL & GAS		REEF EXPLORATION	OCP#2214	RESERVE PITS AT FORMER TEPPCO WELL (TEXAS NO 3)	29.26	-95.02	BENZENE, BARIUM, CHLORIDE	0	6C	2015
GALVESTO N	TCEQ	REM	CA	GALVESTON NO 1 TERMINAL	T1574	1300 COASTWIDE DR, GALVESTON	29.3246257 4	-94.78710537	METALS, TPH	1A	6C	2017
GALVESTO	TCEQ	REM	CA	LEAGUE CITY SPECIALTY SHOPPING CENTER	122	101-199 GULF FREEWAY SOUTH, LEAGUE CITY	29.502246	-95.114791	VOC, TPH	0	6C	1995
GALVESTO N	TCEQ	REM	CA	TINSE CHEMICAL CO	38465	1145 DOCK RD, TEXAS CITY	29.37505	-94.90424	METALS	1B	6D	1999
GALVESTO N	TCEQ	REM	CA	TINSE CHEMICAL COMPANY - TEXAS CITY (OR DOCK ROAD)	38465	1145 DOCK ROAD, TEXAS CITY	29.37505	-94.90424	METALS	1B	6D	1998
GALVESTO N	TCEQ	REM	DCRP	DRY CLEAN PLUS	DC0190	108 W EDGEGWOOD DR, STE G, FRIENDSWOOD	29.5333960 5	-95.20795898	CHLORINATED SOLVENTS	5B	6C	2017
GALVESTO N	TCEQ	REM	DCRP	SOUTH SHORE CLEANERS	DC0255	2951 MARINA BAY DR STE 120, LEAGUE CITY	5 29.539122	-95.063136	CHLORINATED SOLVENTS	5B	6C	2016
GALVESTO	TCEQ	REM	VC/VCP	AMOCO CHEMICAL COMPANY	220	2800 FM 519 EAST, TEXAS CITY	29.3329	-94.8019	METALS	0	6D	2000
N GALVESTO N	TCEQ	REM	VC/VCP	CHEVRON BULK PLANT #60165535	509	1802 WATER STREET,	29.30167	-94.78417	HYDROCARBONS	0	6C	1999
N GALVESTO N	TCEQ	REM	VC/VCP	#60165535 DIAMOND SHAMROCK NO 199	856	GALVESTON 6302 STEWART STREET, GALVESTON	29.274663	-94.833126	ТРН	0	6D	2000

ALCESTO TCCD REAL VUMP COMMUNITY CASENTIFIERE/INFORCEMENTY 377 Operation State State State State	County	Agency	Division	Section	File Name	File Number	Location	Lat	Long	Contamination Description	Enf Status	Activity Status	Year Deleted
ALACKED 10 FEED	GALVESTO	TCEQ	REM	VC/VCP		416		29.290825	-94.788092	SVOC, METALS	0	6DE	2002
ALVESTO TCC0 REM VC/V07 INDRE CENT TRACT. 14.34 CECE II-14-8 AND ADD STIT STRETT. 272 45.8510 VCCS. SUCCES, UEXALS. 6C ALVESTO TCR0 REM VCV07 INDRE CENT TRACT. 10.34 PAIL STATURE CENT STATURE CE	GALVESTO	TCEQ	REM	VC/VCP		337	33RD STREET AND CHURCH	29.30083	-94.80611	PCB, TPH, METALS	0	6C	2002
And Section TERD REM VEX Description Tools 299 PM 1726 RD, LA MARCHE 94.977/1607 PREEMATINENT Section 6 2017 Marker D REG OIL & 65.5 DA CPT ENERGY PRELINC D GREZA STATION PL SPLL STIT 33 10 -101 200 PREEMATINENT 0 6 2001 MARARD DUT OF TERERGY PRELINC D GREZA STATION PL SPLL STIT 33 10 -101 200 PREEMATINENT 0 6 2001 MARARD DI COMMAN EFF PREDMITINE DEFENSION GREZA STATION PL SPLL STIT 33 10 -101 200 PREEMATINENT 0 6 2001 MARARD DI COMMAN EFF PRESO COM PRESO PRESO DAMEE COMPARIZATE 30 3111 -101 200 PRESO DAMEE COMPARIZATE 20 6 2014 2001 2011	GALVESTO N	TCEQ	REM	VC/VCP		1434	NEC IH-45 AND 65TH STREET,	29.1729	-95.5031			6C	
J S Mathematical Matrix Active Activ	GALVESTO N	TCEQ	REM	VC/VCP		995	101 FIRST STREET, KEMAH	29.548611	-95.021389	METALS, PAHS		6C	
RRC WIRD NRC WIRD MAXIMARD OIL COMPANY WIRD SLAUGHTER TH COMPANY 33.18 (CMPC COMPANY) (CMPC COMPANY ENDANCE 33.18 (CMPC COMPANY ENDANCE 0.10.29 (CMPC COMPANY ENDANCE MITICATES 0 6C 2017 JILLESHI TCEC WIPD MSW LUCHT OF FREEDENCOSEURC MSW0000 0 MSW0000 MSW00000 MSW00000 MSW0	GALVESTO N				U STOR OF TEXAS CITY	1006		5		METHYLNAPHTHÅLENE, 2-, NAPHTHALENE, METHYLNAPHTHALENE, 1-			
ILLESPIC TECL WAD GPAT STATUROB UP1905000 LOWER CARADPLE ROADS A.1.11 98.843 INTERTS D.0 C.0 D.01 ILLESPIC TEG WPA MSW ChUP ERPORTAGE/MILLESPICE MSW0.000 SPEC FEARLESPICE 3.1.11 98.83 MITEATES D.0 C.0 D.0													
ILLESPIE TCED WPD MSW CITY OF FREEERICKSSURG (MATS) MSW00040 (MATS) D.91/LESC/TY -98.38 MW-3: VOCS (CLICORDERIVER) S. C. Old C. C. <thc.< th=""> C. C. <</thc.<>	GARZA GILLESPIE					EF9105007	LOWER CRABAPPLE ROAD,						
Instructure Instructure production Spectra pr		TOFO		MCM		1000010		20.07	00.00		20	(0	2014
RRV RR OL. & GAS 10 EDUILON PIEUNE CO (LEFORS 0.5 MILES EAST OF LEGORS 3.5 d. 0 -100.717 BTEX 0 6.C 2004 RRV RRC OL. & GAS 10 RAV RRC OL. & GAS 10 RAV RC OL. & GAS 10 RC OL. & GAS 10 RC CHOOPEE 10 6.C 2006 RRAV TECO VISD MANUM LAMASTILL OCP#1085 2 MILES SUN OF PARPA 35.516.28 1010.0009 RC CHOOPEE 10 6.C 2000 RRAV TECO WED MANUM LAMASTILL WESD 2010 5.507781 35.507781 100.00003 MELLS SUN OF PARPA 35.507781 100.00003 MELLS SUN OF PARPA 2000 2007 20070 2007	GILLESPIE	ICEQ	WPD	MSW	LANDFILL (PRE-SUBTITLE D	MSW00040		30.27	-98.83	(CHLOROBENZENE; CIS- 1,2-DICHLOROETHYLENE;	28	60	2014
BRAY RRY RRY RRY RRY RRY RRY RRY RRY RRY	GONZALEZ												
RRV RRV RRV RC C ULA IS ARARKETING LP VED DEAL INSTANCE LAN LANDEFILL DCP#256 (100 7 P FAMPLAN LANDEFILL NEW 228 NO RES NORTHESX OF LES NORTHESX OF LOS 71 FEL TH CTUTO F PAMPLAN LANDEFILL DCP#256 (100 7 P FAMPLAN LANDEFILL NEW 228 NO RES NORTHESX OF LES NORTHESX OF LANDEFILL STUTO F FAMPLAN LANDEFILL DCP#256 (100 7 P FAMPLAN LANDEFILL NEW 228 NO RES NORTHESX OF LANDEFILL Stud 228 No RES NORTHESX OF LANDEFILL NEW 228 NO RES NORTHESX OF LANDEFILL NEW 228 NO RES NORTHESX OF LANDEFILL Stud 228 No RES NORTHESX OF LANDEFILL NEW 228 NO RES NORTHESX OF LANDEFILL Stud 221 No RES NORTHESX OF LANDEFILL NEW 228 NO RES NO R	GRAY							35.436		BTEX			
RAY TCO WPD MSW CITY OF PAMPA LANDFILL MSW22ab 0.5 MILE NORTHEAST OF THE STATUME CANNOT OF CANADA 35.57 1.00.9333 MW-3: VOCS 2B 6C 2007 RAY TCEO WSD POW I-R-I INTERNATIONAL G0000012A 5-1/2 MILE NOF OFFICE 35.577 1.01.040009 TETRACHLOROETHYLEND 6C 2000 RAYSON TCEO REM CA TETMART TANK AND OLIFLIC 72.115 51.717 MILE NE SHERMAN NO.055 MILE 33.67744 -96.71333 METALS, TPH 0B 6C 2000 RAYSON TCEO REM MSW RETATER TEXTOMUTULITY AUTHORITY LANDFILL MSW00628 7 MILE NE SHERMAN N.7509 9907 33.85833 -96.53667 METALS, TPH 0C 20 6C 2009 SRAYSON TCEO WSD POW TANGEWOOD ON TEXOMA G09100527 CAMBRIDGE 4.222 CASTLE DE 2.010 FL 33.85830 -96.53667 MTEALS METALS 0C 20 6C 2009 SRAYSON TCEO WSD POW TANGEWOOD ON TEXOMA G0910				10									
BRAY CED WSD PDW IA-1 INTERNATIONAL CONVOLT CITY OF PLAY MLE RAWG CACULITY 35,507770 TO1.040000 FITERACHLOROPETIH/LEND T C 000 GRAYSON TCEQ REM CA STEWART TANK AND OLF IELD T2215 37,711 W.US HIGHWAY 82, SHERMAN 35,507778 10.1040000 METALS, TPH 08 6C 2017 SRAYSON TCEQ WPD MSW STEWART TANK AND OLF IELD T2215 37,711 W.US HIGHWAY 82, SHERMAN 33,69744 -96,49 WMC+3,57,78,11,12; CILCOROFETH/LEND 82 6C 2010 SRAYSON TCEQ WPD MSW HILLSIDE LANDFILL AND RECVCING CENTER MSW00523B RR 7 SHERMAN TX 75090 9007 33,58783 -96,53667 METAL (MERCURE) 6C 2013 SRAYSON TCEQ WPD MSW HULSIDE LANDFILL AND MSW00523B RR 7 SHERMAN TX 75090 9007 33,58763 -96,7204060 MTEB 2C 6C 2013 SRAYSON TCEQ WPD MSW TANLEWOD ON TEXDMA G9100527 CAMBRIDGE 4-222 CASTEE DR (S TO F RUE) (MERCURE) 33,817470 -96,7204060 MTEB 2C 6C 2004 SRAYSON TCEQ REG GR GR GR GR GR GR													
RAY TEG WSD PDW I-R-I INTERNATIONAL G090012A 5-1/2 MILE INV OF OFFICE 35.50777B I-101.400000 TETRACHLOROETHENE 6C 2000 RRAYSON TEG REM CA STEXMET TANK AND OLIFLED 72215 37.471 ML USHIGHWAY 82, SHE MAAN 33.679444 -96.713333 METALS, TPH 0B 6C 2010 SRAYSON TEG WPD MSW PRAFTER TEXNOM UTILITY AUTHONITY LANDFILL MSW00648 7 MILE NE SHERMAN 0.75 MI 33.679444 -96.49 APLALS, TPH 0B 6C 2010 SRAYSON TEG WPD MSW PRAFTER TEXNOM UTILITY AUTHONITY LANDFILL AND MSW00528 RR 7 SHERMAN 0.75 MI 33.5863 -96.53667 MTEACHLOROETHANE, MMTE SWOOD CONTEXNOM 6C 2010 SRAYSON TEG WSD PDW TANGLEWOOD ON TEXOMA G09100527 CAMBRIDGE 2- 222 CASTLE DR 5.10 T8, BLK 1 33.874705 -96.72046641 MTEE 2C 6C 2009 SRAYSON TEG WSD PDW TANGLEWOOD ON TEXOMA G09100527 CAMBRIDGE 2 - 2222 CASTLE DR	SRAY	ICEQ	WPD	MSW	CITY OF PAMPA LANDFILL	MSW2238		35.575	-100.93333		2B	6C	2007
IRAYSON TEG REM CA STEWART TANK AND OLFIELD 12215 2174 (WS) HIGHWAY 82, SIGA 7944 -96,713333 METALS, TPH 0B 6C 2171 IRAYSON TEG WPD MSW MSW GREATER TEXDMA UTILITY (WITHER TEXDMA UTILITY MSW0064B 7 MILE NE SHERMAN 0.75 MI 33.697 -96.49 MW-1, 3, 5, 7, 8, 11, 12; 1, 10; 10; 1000000 20 2019 IRAYSON TEGO WPD MSW HILLSIDE LANDFILL AND ECYCLING CENTER MSW00523B RR 7 SHERMAN X 75090 9007 33.58563 -96.53667 MW-1, 3, 5, 7, 8, 11, 21; 1, 10; 10; 1000000 CMMERIDE 2 CC 2019 IRAYSON TEGO WSD PDW TANGLEWODD ON TEXDMA G09100527 CAMBRIDGE 4 - 222 CASTLE DR SIG MB RICH 2 - 222 CASTLE DR SIG MB RICH 2 - 222 CASTLE DR SIG MART STORE #572-02 ZMB RICH 2 - 222 CASTLE DR SIG MART STORE #572-02 ZMMERIDE 2 - 222 CASTLE DR SIG MART STORE #572-02 ZMMERIDE 2 - 222 CASTLE DR SIG MART STORE #572-02 ZMART STORE #572-02 ZMART STORE #572-02 ZMART STORE #576 MART STORE #570-70 ZMART STORE #576 MART STORE #576	RAY	TCEQ	WSD	PDW	I-R-I INTERNATIONAL	G0900012A			-101.0400009			6C	2000
BRAYSON TCED WPD MSW GREATER TEXMANUTILITY MSW00648 7 MILE NE SHERMAN 0.75 MI 33.69 -96.49 MW-1.3, 5, 7, 8, 11, 12; VOCS (ENCHORDENTARE, 1-1-DICHLOROTTYLIANDELLANDETLIANDET	GRAYSON	TCEQ	REM	CA		T2215		,	-96.713333	METALS, TPH	OB	6C	2017
RR4YSON TCEQ WPD MSW MILLSIDE LANDFILL AND RECVCING CENTER MSW00523B RR 7 SHERMAN TX 75090 9807 33.58583 -96.53667 MM-18: VOCS (BENZENE: CHLORDBUZENE): MM- 084: ARSENIC OLA: ARSENIC OLA: ARSENIC C C C 2009 gRAYSON TCEQ WSD PDW TANGLEWODD ON TEXOMA G0910052V CAMBRIDGE 4 - 222 CASTLE DR 33.8107820 -96.72046611 MTBE 2C 6C 2009 gRAYSON TCEQ WSD PDW TANGLEWODD ON TEXOMA G0910052V CAMBRIDGE 2 - 222 CASTLE DR 33.8107820 -96.72046611 MTBE 2C 6C 2009 gRAGG RRC OIL & GAS 6 SCURLOCK PERMIAN PIPELINE WAL-MART STORE #572-02 VC#0-2000 IN LONGVIEW -94.711 CRUBE OIL 2D 6C 1994 gREGG TCEQ REM CA GARLAND CROSOTING 2215 GARLAND ROAD NEAR SH 149, 2075 32.442208 -94.711625 CROSOTE CONSTITUENTS 5 6C 1997 gREGG TCEQ REM VC FORMER HAINES GULF 2452 607 STATE HIGHWAY 135 32.38502 -94.85564 VOCS, METALS 0B 6D 2	GRAYSON	TCEQ	WPD	MSW	GREATER TEXOMA UTILITY	MSW00648		33.69	-96.49	VOCS (CHLOROBENZENE, 1,1-DICHLOROETHANE, 1,1-DICHLOROETHYLENE,	2B	6C	2010
RRAYSON TCEQ WSD PDW TANGLEWOOD ON TEXOMA G0910052V CAMBRIDGE 4 - 222 CASTLE DR 3.8.174705 -96.72046661 MTBE 2C 6C 2009 gRAYSON TCEQ WSD PDW TANGLEWOOD ON TEXOMA G0910052T CAMBRIDGE 2 - 222 CASTLE DR 3.8.174705 -96.72815704 MTBE 2C 6C 2009 gREGG RRC OIL & GAS 6 SCURLOCK PERMIAN PIPELINE VCP#6-2000 IN LONGVIEW 22.501 -94.711 CRUDE OIL 2D 6C 1994 gREGG RCC OIL & GAS 6 SCURLOCK PERMIAN PIPELINE VCP#6-2000 IN LONGVIEW 33.5865 -97.8016 MERCURY 0 6D 2006 gREGG TCEQ REM CA GARLAND CREOSOTING 3215 CARLAND ROAD NEAR SH 149, 32.442208 -94.711625 CREOSOTE CONSTITUENTS 5 6C 1997 gREGG TCEQ REM VC FORMER HAINES GULF 2452 607 STATE HIGHWAY 135 32.38502 -94.85564 VOCS, METALS 0B 6D 2015 gREGG TCEQ REM	GRAYSON	TCEQ	WPD	MSW		MSW00523B	RR 7 SHERMAN TX 75090 9807	33.58583	-96.53667	CHLOROBENZENE); MW-		6C	2013
REGG SREGGNRCNIL & GAS OIL & GAS & GASSCURLOCK PERMIAN PIPELINE WAL-MART STORE #572-02VCP#6-2000 VCP#6-20001IN LONGVIEW ALTTITUDE 35.86594.741 32.501CRUDE OIL MERCURY2D6C1994 2006SREGGTCEQREMCAGARLAND CREOSOTING32915IN LONGVIEW GARLAND ROAD NEAR SH 149, LONGVIEW32.442208-94.711CRUDE OIL 33.5865-97.8016MERCURY06D2006SREGGTCEQREMVCFORMER HAINES GULF2452607 STATE HIGHWAY 135 NORTH, KILGORE ON STATION32.38502-94.88566VOCS, METALS0B6D2015SREGGTCEQREMVCFORMER HONEY STOP FOOD MART 126753127 ESTES PARKWAY, DINGTHW32.447266BTEX, POLYCYCLIC AROMATIC HOROCARBONS0B6C2017SREGGTCEQREMVC/VCPLOTS 5 6 7 8 11 AND 12 ENERGY DRIVE ENERGY DRIVE ENERGY DRIVE2566LOTS 5 6 7 8 11 & 12 ENERGY DRIVIEW32.400488-94.855244VOCS0B6C2017SREGGTCEQREMVC/VCPBOWEN TOOLS FACILITY - ENERGY DRIVE ENERGY DRIVE ENERGY DRIVE ENERGY DRIVE69828.01 W 135 NORTH, KILGORE DRI KILGORE32.405807-94.80TDS, CL, AND TOC2A6C1995SREGGTCEQWPDMSWDINN L HARDIN: MW-1 AND 2NSW07470.5 MI SW OF FM 1845, 0.5 MI 1.0 MI SS CO FTH LONGVIEW32.405807-94.7617TDC AND COD2A6C1995SREGGTCEQ	GRAYSON	TCEQ	WSD	PDW	TANGLEWOOD ON TEXOMA	G0910052V			-96.72046661		2C	6C	2009
RREG RRC OIL & GAS 6 WAL-MART STORE #572-02 VCP#6-2000 LONG ITUDE 33,5865 J3.5865 -97.8016 MERCURY 0 6D 2006 SREGG TCEQ REM CA GARLAND CREOSOTING 32915 GARLAND ROAD NEAR SH 149, LONG VIEW 32.442208 -94.711625 CREOSOTE CONSTITUENTS 5 6C 1997 SREGG TCEQ REM VC FORMER HAINES GULF 2452 607 STATE HIGHWAY 135 NORTH, KILGORE 32.38502 -94.88566 VOCS, METALS 0B 6D 2015 SREGG TCEQ REM VC FORMER HONEY STOP FOOD MART 1 2566 LOTS 5 6 7 8 11 AND 122 2566 LOTS 5 6 7 8 11 AND 12 2660 LOTS 5 6 7 8 11 AND 12 2660 LOTS 5 6 7 8 11 AND 12 2660 LOTS 5 6 7 8 11 AND 12 2600 HWY 135 NORTH, KILGORE 32.405807 -94.855244 VOCSC ARBONS 0B 6C 2017 SREGG TCEQ REM VC/VCP BOWEN TOOLS FACILITY - ENERGY DRIVE //CHEROKEE 698 200 HWY 135 NORTH, KILGORE 32.405807 -94.902057 TPH 6C 1995 SREGG TCEQ WPD MSW CIT	GRAYSON	TCEQ	WSD	PDW	TANGLEWOOD ON TEXOMA	G0910052T	CAMBRIDGE 2 - 222 CASTLE DR		-96.72815704	MTBE	2C	6C	2009
SREGG TCEQ REM CA GARLAND CREOSOTING 32915 GARLAND ROAD NEAR SH 149, J2.442208 -94.711625 CREOSOTE CONSTITUENTS 5 6C 1997 SREGG TCEQ REM VC FORMER HAINES GULF 2452 607 STATE HIGHWAY 135 32.38502 -94.88566 VOCS, METALS 0B 6D 2015 SREGG TCEQ REM VC FORMER HONEY STOP FOOD 2675 127 ESTES PARKWAY, LONGVIEW 32.44728 -94.722668 BTEX, POLYCYCLIC AROMATIC AR	GREGG GREGG					VCP#6-20000							
SREGG TCEQ REM VC FORMER HAINES GULF 2452 607 STATE HIGHWAY 135 NORTH, KILGORE 32.38502 -94.88566 VOCS, METALS 0B 6D 2015 SREGG TCEQ REM VC FORMER HONEY STOP FOOD MART 1 2650 312 ESTES PARKWAY, LONGVIEW 32.447786 -94.88566 VOCS, METALS 0B 6D 2015 SREGG TCEQ REM VC FORMER HONEY STOP FOOD MART 1 2566 LOTS 5 6 7 8 11 & 12 ENERGY LONGVIEW 32.447786 -94.855244 VOCS 0B 6C 2017 SREGG TCEQ REM VC LOTS 5 6 7 8 11 AND 12 ENERGY DRIVE ENERGY DRIVE 2566 LOTS 5 6 7 8 11 & 12 ENERGY DR, KILGORE 32.400488 -94.855244 VOCS 0B 6C 2017 SREGG TCEQ REM VC/VCP BOWEN TOOLS FACILITY - KILGORE 698 280 HWY 135 NORTH, KILGORE 32.405807 -94.802057 TPH 6C 1995 SREGG TCEQ WPD MSW CITY OF LONGVIEW /FM 1845 MSW00727 1.5 MI SW OF FM 1845, 0.5 MI 32.4725 -94.8 TDS, CL, AND TOC 2A 6C 1995	GREGG	TCEQ	REM	CA	GARLAND CREOSOTING	32915	GARLAND ROAD NEAR SH 149,	32.442208	-94.711625	CREOSOTE CONSTITUENTS	5	6C	1997
SREGG TCEQ REM VC FORMER HONEY STOP FOOD MART 1 2675 3127 ESTES PARKWAY, LONGVIEW 32.447786 -94.722668 BTEX, POLYCYCLIC ACMATIC 0B 6D 2015 SREGG TCEQ REM VC LOTS 5 6 7 8 11 AND 12 ENERGY DRIVE 2566 LOTS 5 6 7 8 11 & 12 ENERGY DR, KILGORE 32.400488 -94.855244 VOCS 0B 6C 2017 SREGG TCEQ REM VC/VCP BOWEN TOOLS FACILITY - ENERGY DRIVE 698 280 HWY 135 NORTH, KILGORE 32.405807 -94.902057 TPH 6C 1995 SREGG TCEQ WPD MSW CITY OF LONGVIEW /CHEROKEE LANDFILL: MW-1 MSW00742 0.5 MI SW OF FM 1845, 0.5 MI SE OF FM 2087, LONGVIEW 32.405807 -94.8 TDS, CL, AND TOC 2A 6C 1995 SREGG TCEQ WPD MSW CITY OF LONGVIEW /FM 1845 LANDFILL: MW-1 MSW00267 1.0 MI S-SE OF THE SE OF FM 2087, LONGVIEW 32.46167 -94.76417 TOC AND COD 2A 6C 1995 SREGG TCEQ WPD MSW JOHN L HARDIN: MW-1 AND 2 MSW01527 1.3 MI W OF FM 1845 AND 1.0, MI W OF FM 1845 AND 1.0, MI W W OF FM 1845 AND 1.0, MI W W OF FM 1845	GREGG	TCEQ	REM	VC		2452	607 STATE HIGHWAY 135	32.38502	-94.88566	VOCS, METALS	OB	6D	2015
SREGG TCEQ REM VC LOTS 5 6 7 8 11 AND 12 ENERGY DRIVE 2566 LOTS 5 6 7 8 11 &12 ENERGY DR, KILGORE 32.400488 -94.855244 VOCS OB 6C 2017 SREGG TCEQ REM VC/VCP BOWEN TOOLS FACILITY - KILGORE 698 280 HWY 135 NORTH, KILGORE 32.405807 -94.902057 TPH 6C SREGG TCEQ WPD MSW CITY OF LONGVIEW /CHEROKEE LANDFILL: MW-1 MSW00742 0.5 MI SW OF FM 1845, 0.5 MI SE OF FM 2087, LONGVIEW 32.4725 -94.8 TDS, CL, AND TOC 2A 6C 1995 SREGG TCEQ WPD MSW CITY OF LONGVIEW /CHEROKEE LANDFILL: MW-1 MSW00267 1.0 MI S-SE OF THE INTERSECTION OF FM 1845/2206 AND CHEROKEE ST, LONGVIEW 32.46167 -94.76417 TOC AND COD 2A 6C 1995 SREGG TCEQ WPD MSW JOHN L HARDIN: MW-1 AND 2 MSW01527 1.0 MI S-SE OF THE INTERSECTION OF FM 1845/2206 AND CHEROKEE ST, LONGVIEW 32.46167 -94.76417 TOC AND COD 2A 6C 1995 SREGG TCEQ WPD MSW JOHN L HARDIN: MW-1 AND 2 MSW01527 1.0 MI S-SE OF FM 1845 AND 1.0 NI NW OF US 259, LONGVIEW	GREGG	TCEQ	REM	VC	FORMER HONEY STOP FOOD	2675	3127 ESTES PARKWAY,	32.447786	-94.722668	AROMATIC	OB	6D	2015
SREGG TCEQ REM VC/VCP BOWEN TOOLS FACILITY - 698 280 HWY 135 NORTH, KILGORE 32.405807 -94.902057 TPH 6C SREGG TCEQ WPD MSW CITY OF LONGVIEW /CHEROKEE MSW00742 0.5 MI SW OF FM 1845, 0.5 MI 32.4725 -94.8 TDS, CL, AND TOC 2A 6C 1995 SREGG TCEQ WPD MSW CITY OF LONGVIEW /CHEROKEE MSW00267 1.0 MI S-SE OF FM 2087, LONGVIEW 32.46167 -94.76417 TOC AND COD 2A 6C 1995 SREGG TCEQ WPD MSW JOHN L HARDIN: MW-1 AND 2 MSW01527 1.3 MI W OF FM 1845 AND 1.0 32.48 -94.79 TOC 2B 6C 1997 SREGG TCEQ WPD MSW JOHN L HARDIN: MW-1 AND 2 MSW01527 1.3 MI W OF FW 259, LONGVIEW 32.48 -94.79 TOC 2B 6C 1997	GREGG	TCEQ	REM	VC		2566		32.400488	-94.855244		OB	6C	2017
SREGG TCEQ WPD MSW CITY OF LONGVIEW /CHEROKEE MSW00742 0.5 MI SW OF FM 1845, 0.5 MI 32.4725 -94.8 TDS, CL, AND TOC 2A 6C 1995 SREGG TCEQ WPD MSW CITY OF LONGVIEW /FM 1845 MSW00267 1.0 MI S-SE OF THE 32.46167 -94.76417 TOC AND COD 2A 6C 1995 SREGG TCEQ WPD MSW CITY OF LONGVIEW /FM 1845 MSW0267 1.0 MI S-SE OF THE 32.46167 -94.76417 TOC AND COD 2A 6C 1995 SREGG TCEQ WPD MSW JOHN L HARDIN: MW-1 AND 2 MSW01527 1.3 MI W OF FM 1845 AND 1.0 32.48 -94.79 TOC 2B 6C 1997 SREGG TCEQ WPD MSW JOHN L HARDIN: MW-1 AND 2 MSW01527 1.3 MI W OF FW 1845 AND 1.0 32.48 -94.79 TOC 2B 6C 1997	GREGG	TCEQ	REM	VC/VCP	BOWEN TOOLS FACILITY -	698		32.405807	-94.902057	ТРН		6C	
SREGG TCEQ WPD MSW CITY OF LONGVIEW /FM 1845 MSW00267 1.0 MI S-SE OF THE 32.46167 -94.76417 TOC AND COD 2A 6C 1995 INTERSECTION OF FM INTERSECTION OF FM </td <td>GREGG</td> <td>TCEQ</td> <td>WPD</td> <td>MSW</td> <td>CITY OF LONGVIEW /CHEROKEE</td> <td>MSW00742</td> <td></td> <td>32.4725</td> <td>-94.8</td> <td>TDS, CL, AND TOC</td> <td>2A</td> <td>6C</td> <td>1995</td>	GREGG	TCEQ	WPD	MSW	CITY OF LONGVIEW /CHEROKEE	MSW00742		32.4725	-94.8	TDS, CL, AND TOC	2A	6C	1995
SREGG TCEQ WPD MSW JOHN L HARDIN: MW-1 AND 2 MSW01527 1.3 MI W OF FM 1845 AND 1.0 32.48 -94.79 TOC 2B 6C 1997 MI NW OF US 259, LONGVIEW MI NW OF US 259, LONGVIEW -94.79 TOC 2B 6C 1997	GREGG	TCEQ	WPD	MSW	CITY OF LONGVIEW /FM 1845	MSW00267	1.0 MI S-SE OF THE INTERSECTION OF FM 1845/2206 AND CHEROKEE ST,	32.46167	-94.76417	TOC AND COD	2A	6C	1995
	GREGG	TCEQ	WPD	MSW	JOHN L HARDIN: MW-1 AND 2	MSW01527	1.3 MI W OF FM 1845 AND 1.0	32.48	-94.79	TOC	2B	6C	1997
jregg i ceu wsd pdw e j water company 0920023 32.387988 -94.894476 BENZENE 6C 1999	GREGG	TCEQ	WSD	PDW	E J WATER COMPANY	0920023		32.387988	-94.894476	BENZENE		6C	1999

County	Agency	Division	Section	File Name	File Number	Location	Lat	Long	Contamination Description	Enf Status	Activity Status	Year Deleted
GREGG	TCEQ	WSD	PDW	E J WATER COMPANY	G0920023C	3-ADDIE DR	32.3855361 94	-94.899833679	BENZENE, PROPANE, BUTANE	2C	6C	2006
GREGG	TCEQ	WSD	PDW	E J WATER COMPANY	G0920023D	4-OLD OIL CNTR AREA	32.3900944 44	-94.906075	BENZENE		6C	2000
GUADALUP F	TCEQ	REM	VC/VCP	XERXES CORPORATION	1206	2001 PROFORM ROAD, SEGUIN	29.591666	-98.002222	ACETONE		6C	
HALE	TCEQ	WAD	GPAT	COOP TNRCC/TWDB	1143704	WELL NO 11-43-704 (SAMPLE NO H712018) (1143704)[CITY OF KRESS, WELL #5]	34.28	-101.715833	ATRAZINE	1B	6C	2006
HALE	TCEQ	WAD	GPAT	COOP TNRCC/TWDB	1149512	WELL NO 11-49-512 (SAMPLE NO 1230212) (1149512)[HALFWAY WATER SUPPLY, WELL #2]	34.187778	101.961112	ATRAZINE	1B	6C	2006
HALE	TCEQ	WAD	GPAT	HIGH PLAINS UWCD NO 1 SAMPLING PROGRAM	2303201	WELL NO 23-03-201 (SAMPLE 189-1-2)	33.977778	-101.700278	2,4-D	1D,1B	6C	2006
HALE	TCEQ	WAD	GPAT	HIGH PLAINS UWCD NO 1 SAMPLING PROGRAM	2303802	WELL NO 23-03-802 (SAMPLE 189-1-1)	33.879167	-101.700278	2,4-D	1D,1B	6C	2006
HALE	TCEQ	WAD	GPAT	PANHANDLE COOP TNRCC/TWDB	1152208	WELL NO 11-52-208 (SAMPLE NO H7120110) (1152208)	34.238333	-101.574444	ATRAZINE, METOLACHLOR	1B	6C	2006
HALE HALE	TCEQ TCEQ	WSD WSD	PDW PDW	CITY OF EDMONSON EBELING WSC	G0950015? G0950064A	EP001 WITH 2 WELLS 1-7000 W 13TH	34.280675 34.1934555	-101.900705 -101.78795556	BROMACIL TETRACHLOROETHENE	2D 2D	6C 6C	2004 2002
HALE	TCEQ	WSD	PDW	PIONEER HI BRED	G0950057B	B-FRONT OF WAREHOUSE	56 34.2347221	-101.6988907	ATRAZINE	2D	6C	2001
HALE	TCEQ	WSD	PDW	INTERNATIONAL PIONEER PLANVIEW PLANT	G0950057A	1 - 100' NE OF OFFICE	4 34.2350006	-101.7002792	DBCP	2C	6C	2009
HALE HALE HALE	TCEQ TCEQ TCEQ	WSD WSD WSD	PDW PDW PDW	PLAINVIEW MUNICIPAL WATER PLAINVIEW MUNICIPAL WATER PLAINVIEW MUNICIPAL WATER SYSTEM	G0950004R G0950004K 0950004	21 - 1400 W 2ND 15-7TH & ELM ST WELL #9 (G0950004E) - 2300 KOKOMO, PLAINVIEW	34.181356 34.187309 34.204445	-101.719661 -101.696274 -101.716667	TETRACHLOROETHYLENE TRICHLOROETHYLENE 1,2- DICHLOROETHANE, ATRAZINE, BROMACIL, BTEX, PROPAZINE, TDIAZINES	2C 2C	6C 6C 6C	2012 2012 1999
HALE	TCEQ	WSD	PDW	PLAINVIEW MUNICIPAL WATER SYSTEM	G0950004K	15-7TH & ELM ST	34.1873092 7	-101.6962738	TRIAZINES 1,2- DICHLOROETHANE, ATRAZINE, BROMACIL, BTEX, PROPAZINE, TRIAZINES		6C	2000
HALE	TCEQ	WSD	PDW	PLAINVIEW MUNICIPAL WATER SYSTEM	G0950004L	16-SW 3RD & COLUMBIA ST	34.1757011 4	-101.7092133	1,2- DICHLOROETHANE, ATRAZINE, BROMACIL, BTEX, PROPAZINE, TRIAZINES		6C	2000
HALE	TCEQ	WSD	PDW	PLAINVIEW MUNICIPAL WATER SYSTEM	G0950004Q	20-1910 E 5TH ST	34.1835403 4	-101.6768799	CARBON TETRACHLORIDE	2D	6C	2004
HALE	TCEQ	WSD	PDW	PLAINVIEW, CITY OF	0950004	WELL 9 (G0950004E) - 2300 KOKOMO AT INTERSECTION WITH 23RD ST	34.204445	-101.716667	BTEX	2C	6E	1998
HAMILTON	TCEQ	WSD	PDW	HAMILTON INN	G0970008A	1-INN	31.6765638 89	-98.134333333	MTBE	2C	6C	2008
HARDIN	RRC	OIL & GAS	03	NONA STATION	OCP#4061	CHEVRON ENVIRONMENTAL MANAGEMENT COMPANY	30.3001	-94.2867	BENZENE	0	6C	2016
HARDIN	TCEQ	WPD	MSW	HARDIN COUNTY	MSW01114	3.25 MI SW OF KOUNTZE ON FM 770	30.34	-94.36	P-103: VOCS (CHLOROBENZENE)	2A	6C	1999
HARRIS HARRIS	RRC RRC	O&G O&G		8 ACRE FANNIN PROPERTY BUFFALO LAKES 35 ACRE	VCP#70011 VCP#14001	WHARTON RETAIL LTD. BUFFALO LAKES, LTD. C/O	29.6635 29.66739	-95.4049 -95.42375	CHLORIDE CHLORIDE, AS, PB	0 0	6C 6C	2017 2017
HARRIS	RRC	O&G		TRACT FAIRBANKS NORTH HOUSTON	VCP#16003	TERRAMARK VENTURES ADOLPH O. SUSHOLTZ FAMILY	29.889462	-95.523875	TPH, AS, CHLORIDE	0	6C	2017
HARRIS	RRC	O&G		HARRIS COUNTY FLOOD CONTROL DISTRICT	BRP#8001	TRUST HARRIS COUNTY FLOOD CONTROL DISTRICT	29.6358	-95.1225	BA	0	6C	2016
HARRIS	RRC	O&G		PIERCE JUNCTION	VCP#10001	PIERCE JUNCTION PROPERTIES,	29.66365	-95.38625	CHLORIDE, AS, BA	0	6C	2017
HARRIS HARRIS	RRC RRC	0&G 0&G		SHAW ACRES VACANT WILLOWBEND PROPERTY	OCP#5072 VCP#15005	EXXONMOBIL CORPORATION BAR-DEV, LLC	30.042281 29.66495	-95.632738 -95.433836	BTEX, CHLORIDE TPH, BENZENE, AS	1C 1B	6C 6C	2017 2017
HARRIS HARRIS	RRC RRC	O&G OIL & GAS	3	WATERHAVEN 2.7 ACRE TRACT	VCP#13002 VCP#3-30008	WATERHAVEN, LTD. LATITUDE 29.9797 LONGITUDE -95.2185 (NAD83)	29.99775 29.9797	-95.14319 -95.2185	TPH BENZENE	0 0	6C 6D	2016 2006

County	Agency	Division	Section	File Name	File Number	Location	Lat	Long	Contamination Description	Enf Status	Activity Status	Year Deleted
HARRIS	RRC	OIL & GAS	3	ANDREW GEORGE	03-4537	0.5 MILE SOUTH OF CYPRESS	29.969	-95.678	NATURAL GAS	2	6C	1995
HARRIS	RRC	OIL & GAS	3	BAYBROOK COMMONS COMMERCIAL RESERVE A	VCP#3-80001	145 S, 0.25 MI S OF BAR AREA BLVD, WEBSTER	29.53	-95.14	CL, BA	0	6C	2007
HARRIS	RRC	OIL & GAS	3	BAYBROOK SQUARE SHOPPING CENTER	VCP#40003	LATITUDE 29.5382 LONGITUDE -95.1434 (NAD83)	29.5382	-95.1434	CL, BA	1B	6D	2006
HARRIS	RRC	Oil & Gas	03	DIAMOND S OIL COMPANY	OCP#4575	2015 ACRÈS, HIGHWAY 290	29.91	-95.695	TPH, BENZENE	0	6C	2014
HARRIS	RRC	OIL & GAS	3	HARRINGTON & TODD	03-4478	AND BARKER CYPRESS 10 MILES NE OF HOUSTON	29.851	-95.24	NACL & TDS	1C	6C	1995
HARRIS	RRC	OIL & GAS	3	COMPLAINT HARRINGTON & TODD	3-4478	10 MILES NE OF HOUSTON	29.851	-95.24	NACL & TDS	1C	6C	2006
HARRIS	RRC	OIL & GAS	03	COMPLAINT HUBBELL FEE PROPERTY, 2100 W. MOUNT HOUSTON RD.	OCP#1964	CHEVRON ENVIRONMENTAL MANAGEMENT ON BEHALF OF TEXACO E&P	29.8969	-95.4386	CHLORIDE, BA	0	6C	2016
HARRIS	RRC	OIL & GAS	3	JOHN CURRIER JR COMPLAINT	03-4297	IN TOMBALL	30.096	-95.617	CHLORIDES, TDS	1C	6C	1994
HARRIS	RRC	Oil & Gas	03	MILAGRO EXPLORATION LLC	OCP#4819	JOSEY RANCH DEHYDRATION	29.92	-95.717	TPH, BTEX	1C	6C	2014
HARRIS	RRC	OIL & GAS		AUSTOFIELD PARTNERS NO 1	VCP#3-80006	BETWEEN FM 1960 & WILL CLAYTON PKWY, HUMBLE	29.98444	-95.2208	CHLORIDE	0	6C	2010
HARRIS	RRC	OIL & GAS		CHEVRON BERRY HILL COURT	OCP#1149	BERRY HILL COURT, HOUSTON	29.1722	-95.2596	CRUDE OIL	0	6C	2011
HARRIS	RRC	OIL & GAS		CLEAR DORADO LAND ASSOCIATES LP	VCP#3-80004	EL DORADO AT CLEAR LAKE BLVD, HOUSTON	29.6133	-95.1256	CHLORIDE	0	6C	2010
HARRIS	RRC	OIL & GAS		CVS PHARMACY STORE #4706	VCP#30002	12601 STATE HWY 249, HOUSTON	29.91	-95.48	CHLORIDE, ARSENIC, BARIUM	0	6C	2013
HARRIS	RRC	OIL & GAS		EXXONMOBIL ENVIRONMENTAL SERVICES	OCP#5010	6000 HEATHERBROOK DRIVE	29.62	-95.47	TPH, BENZENE, LNAPL, CHLORIDE, PSH, MTBE		6C	2015
HARRIS	RRC	OIL & GAS		IMPERIAL TRACE DETENTION	VCP#60008	92 ACRES SW OF BAMMEL RD & HARDY TOLL RD	29.55	-95.58	CHLORIDE	0	6C	2013
HARRIS	TCEQ	REM	CA		30314	10701 BAY AREA BLVD, PASADENA 77507	29.6105	-95.0511	VOC'S	3B	6C	2002
HARRIS	TCEQ	REM	CA	INTERCONTINENTAL TERMINALS CO	30966	1943 BATTLEGROUND, DEER PARK	29.72717	-95.091573	MTBE	2B	6C	1997
HARRIS	TCEQ	REM	CA	METROPOLITAN TRANSIT AUTHORITY	71247	5700 POLK ST, HOUSTON 77023	29.7326	-95.3154	ТРН	OA	6D	2002
HARRIS	TCEQ	REM	CA	METROPOLITAN TRANSIT AUTHORITY HOUSTON	71247	5700 POLK ST, HOUSTON	29.7326	-95.3154	VOCS	OB	6C	2017
HARRIS	TCEQ	REM	CA	MILLENNIUM PETROCHEMICALS INC (FMR QUANTUM)	30049	11603 STRANG RD, LAPORTE 77571	29.713055	-95.065	METALS	3A,3C	6C	2001
HARRIS	TCEQ	REM	CA	RESCAR CHANNELVIEW FACILITY	30779	407 W BRENTWOOD ST, CHANNELVIEW	29.777222	-95.148611	METALS, CHLORINATED SOLVENTS	OA	6C	2017
HARRIS	TCEQ	REM	CA	RHODIA INC	31019	8615 MANCHESTER RD, HOUSTON 77012	29.71844	-95.26925	FE, NAPTHALENE, CO, NI, ZN	ЗA	6C	2002
HARRIS	TCEQ	REM	CA	ROLLINS ENVR SERVICES	50089	2027 BATTLEGROUND ROAD, DEER PARK	29.727637	-95.094697	CHLOROBENZENE, TCE, 1,2	ЗA	6C	1997
HARRIS	TCEQ	REM	DCRP	DAPPER DAN CLEANERS	DC0232	7731 W BELLFORT ST, HOUSTON	29.6549359 8	-95.51282812	CHLORINATED SOLVENTS	5B	6C	2017
HARRIS	TCEQ	REM	DCRP	FORMER CRAIG'S CLEANERS	DC0018	5795 WOODWAY, HOUSTON	o 29.76302	-95.47969	CHLORINATED SOLVENTS	5B	6C	2016
HARRIS	TCEQ	REM	DCRP	FORMER LOVE DRY CLEANERS	DC0227	14557 MEMORIAL DRIVE, HOUSTON	29.769738	-95.605408	CHLORINATED SOLVENTS	2B, 5B	6C	2012
HARRIS	TCEQ	REM	DCRP	JB CLEANERS	DC0179	2865 S RICHEY	29,40239	-95,1346	CHLORINATED SOLVENTS	5B	6C	2013
HARRIS	TCEQ	REM	DCRP	NORTH JUNCTION PLAZA	DC0102	124-156 FM 1960 ROAD,	30.001677	-95.155402	CHLORINATED SOLVENTS	2A, 5B	6C	2013
						HOUSTON				,		
HARRIS	TCEQ	REM	DCRP	SOUTHWEST CLEAN & LAUNDRY	DC0116	9706 BUFFALO SPEEDWAY, HOUSTON	29.68322	-95.42199	CHLORINATED SOLVENTS	0B, 5B, 2B	6C	2010
HARRIS	TCEQ	REM	DCRP	SWANS CLEANERS	DC0216	16333 STUEBNER AIRLINE RD, SPRING	30.0156035 1	-95.51908304	CHLORINATED SOLVENTS	5B	6C	2017
HARRIS	TCEQ	REM	DCRP	USA CLEANER	DC0158	5833 W GULF BANK ROAD	29.88403	-95.47518	CHLORINATED SOLVENTS	5B, 2A	6C	2010
HARRIS	TCEQ	REM	SF	MANY DIVERSIFIED INTERESTS INC	FILED BY SITE NAME	APPROXIMATELY 0.25 MILE S OF INTERSTATE HIGHWAY 10 & 2 MILES E OF DOWNTOWN HOUSTON	29.767778	-95.331667		5A, 4B, 3D	6D	2008

County	Agency	Division	Section	File Name	File Number	Location	Lat	Long	Contamination Description	Enf Status	Activity Status	Year Deleted
HARRIS	TCEQ	REM	SF	SIKES DISPOSAL PITS	SUP034	OLD US HIGHWAY 90 ON THE E BANK OF THE SAN JACINTO RIVER, CROSBY	29.880809	-95.087387	PHENOLS, BENZENE, TOLUENE, 1-1-2 TCA, VINYL CHLORIDE, BERYLLIUM,	5B, 3D, 2B	6D 6E	2009
HARRIS	TCEQ	REM	SSDAP	DELROC OIL REFINERY (WOODWIND LAKES SUBDIVISION)	FILED BY SITE NAME	7714 CADENZA CT, HOUSTON	29.885297	-94.467589	TRICHLOROETHYLENE BENZENE, TOLUENE, XYLENE	5B	6c	2010
HARRIS	TCEQ	REM	SSDAP	WINKLER AVE DRUMS SITE	FILED BY SITE NAME	INTERSECTION OF WINKLER AND MAIN, HALF MILE NORTH OF I-45	29.669806	-95.25008	1,1-DICHLOROETHENE	5A	6C	2013
HARRIS	TCEQ	REM	VC	1 CLEANERS	2612	7547 WESTHEIMER RD, HOUSTON	29.736475	-95.502478	CHLORINATED SOLVENTS, CHLORINATED SOLVENTS	OB	6C	2017
HARRIS	TCEQ	REM	VC	299 WEST GRAY PROPERTY	2799	299 W GRAY ST, HOUSTON	29.7530445 9	-95.38528802	PETROLEUM (BTEX), TPH	OB	6C	2017
HARRIS	TCEQ	REM	VC	CENTRIMARC	795	11845 ORMANDY ST, HOUSTON	29.65139	-95.505	CHLORINATED SOLVENTS, VOCS, TPH	OB	6C	2017
HARRIS	TCEQ	REM	VC	EAST END CORRIDOR HUGHES UNDERPASS	2594	5900 THRU 6600 BLOCKS HARRISBURG BOULEVARD, HOUSTON	29.7390638	-95.3132416	VOCS, SVOCS, METALS, TPH	OB	6C	2015
HARRIS HARRIS	TCEQ TCEQ	REM REM	VC VC	EXXON LAND DEVELOPMENT FLAGSHIP KINGWOOD CAR WASH	528 1892	22231 EASTEX FWY, HOUSTON 22515 LOOP 494, KINGWOOD	30.037753 30.0377	-95.25725 -95.2341	METALS, VOCS VOCS, SVOCS, TPH, CHLORINATED SOLVENTS	OB OB	6C 6C	2017 2015
HARRIS	TCEQ	REM	VC	FORMER AUTOMOBILE DEALERSHIP	2639	1404 LEELAND STREET, HOUSTON	29.749776	-95.36489	VOCS, TPH	OB	6D	2015
HARRIS	TCEQ	REM	VC	FORMER LEROYS AUTO PARTS	2648	5430 WASHINGTON AVENUE, HOUSTON	29.771388	-95.416944	METALS	OB	6D	2015
HARRIS	TCEQ	REM	VC	FORMER SEATEX CORPORATION PROPERTY	2343	6325 HURST STREET, HOUSTON	29.78679	-95.25376	CHLORINATED SOLVENTS	OB	6D	2015
HARRIS	TCEQ	REM	VC	GILLETTE STREET PROPERTY	2503	801 GILLETTE STREET, HOUSTON	29.75942	-95.38249	METALS	OB	6D	2015
HARRIS	TCEQ	REM	VC	HEART HOME HEALTH CARE AGENCY	2076	7405 ALMEDA ROAD, HOUSTON	29.41323	-95.23204	BTEX	OB	6D	2015
HARRIS	TCEQ	REM	VC	KOENIG/KING WINCH	2053	2902 WEST 12TH STREET, HOUSTON	29.4732	-95.255	METALS, TPH	OB	6D	2015
HARRIS	TCEQ	REM	VC	KVAEMER OILFIELD - EAST PLUME	1982	1255 NORTH POST OAK DRIVE, HOUSTON	29.4718	-95.2727	VOCS, METALS, CHLORINATED SOLVENTS	OB	6D	2015
HARRIS	TCEQ	REM	VC	LANDMARK SHOPPING CENTER	1673	5858 SOUTH GESSNER DRIVE, HOUSTON	29.72	-95.54	VOCS, METALS, TPH	OB	6D	2015
HARRIS	TCEQ	REM	VC	LDG HOLDINGS SITE	2587	402 YALE, HOUSTON	29.777777	-95.2354	VOCS, TPH	OB	6D	2015
HARRIS	TCEQ	REM	VC	MERFISH SUPPLY	1801	1902 WASHINGTON AVENUE, HOUSTON	29.4605	-95.2238	CHLORINATED SOLVENTS	OB	6D	2015
HARRIS	TCEQ	REM	VC	MORTGAGE RECOVERY FUND 3939 LTD PROPERTY	2604	3939 MONTROSE BOULEVARD, HOUSTON	29.7374	-95.3907	VOCS, CHLORINATED SOLVENTS	OB	6D	2015
HARRIS HARRIS	TCEQ TCEQ	REM REM	VC VC	NORTHWEST PIPE PROTHERM SERVICES GROUP	2665 1079	6307 TOLEDO ST, HOUSTON 218 NORTH PRESTON ROAD,	29.78583 29.71468	-95.43083 -95.17141	CHLORINATED SOLVENTS TCE	OB OB	6C 6D	2017 2015
HARRIS	TCEQ	REM	VC	R.R. DONNELLEY FACILITY	2610	PASADENA 1015 SOUTH SHEPHERD DRIVE, HOUSTON	29.7565	-95.408056	CHLORINATED SOLVENTS	OB	6D	2015
HARRIS	TCEQ	REM	VC	SIERRA CLEANERS	2287	10823 JONES ROAD, HOUSTON	29.55438	-95.35114	ТРН	OB	6C	2015
HARRIS	TCEQ	REM	VC	TRIPLE D UNIFORM SUPPLY	1967	1216 HOUSTON AVENUE, HOUSTON	29.33438	-95.22199	METALS	OB	6D	2015
HARRIS	TCEQ	REM	VC	VILLAGE AT PALM CENTER	2654	5110 GRIGGS ROAD, HOUSTON	29.698381	-95.33897	VOCS, SVOCS, CHLORINATED SOLVENTS, TPH	OB	6D	2015
HARRIS	TCEQ	REM	VC	WEB DEVICES	2354	6601 HARRISBURG BLVD, HOUSTON	29.73806	-95.31028	VOCS	OB	6C	2017
HARRIS HARRIS	TCEQ TCEQ	REM REM	VC/BSA VC/BSA	LATINO LEARNING CENTER MILBY STREET BUS BARN	G003 G004	117 EASTWOOD, HOUSTON MILBY STREET, HOUSTON	29.74707 29.748199	-95.330062 -95.337354	TPH, BTEX, METALS TPH, BTEX, SOLVENTS, METALS	0 0	6D 6D	2000 1999
HARRIS	TCEQ	REM	VC/BSA	TONY MARRON PARK	G068	808 NORTH YORK STREET, HOUSTON	29.75917	-95.32982	VOCS, SVOCS, METALS, CHLORINATED SOLVENTS, TP		6C	2003
HARRIS	TCEQ	REM	VC/IOP	LAF WESLAYAN LTD	136	3745 WESTHEIMER ROAD, HOUSTON	29.741061	-95.44071	CHLORINATED SOLVENTS	0	6D	2000

County	Agency	Division	Section	File Name	File Number	Location	Lat	Long	Contamination Description	Enf Status	Activity Status	Year Deleted
HARRIS	TCEQ	REM	VC/IOP	PROPOSED LOWES HOME IMPROVEMENT	103	ELLA BOULEVARD AND NORTH	29.811702	-95.428593	TPH, BTEX	0	6D	2000
HARRIS	TCEQ	REM	VC/IOP	THIRD CHURCH OF CHRIST, SCIENTIST	87	LOOP 610 WEST, HOUSTON 5516 ALMEDA ROAD, HOUSTON	29.720888	-95.379415	BTEX, TPH, VOCS	0	6D	2000
HARRIS	TCEQ	REM	VC/IOP	UNION PACIFIC RAILROAD	92	6715, 6101 EUREKA/740 0 WASHINGTON, HOUSTON	29.78461	-95.43275	CHLORINATED SOLVENTS	0	6D	2000
HARRIS	TCEQ	REM	VC/IOP	WEINGARTEN REALTY INVESTORS	89	4100 - 4100 ALMEDA/160 2 EAGLE STREET, HOUSTON	29.731819	-95.376275	BTEX, TPH	0	6D	2000
HARRIS	TCEQ	REM	VC/VCP	1720 FEDERAL ROAD	680	1720 FEDERAL ROAD, GALENA PARK	29.757999	-95.213346	BTEX, TPH, VOC, METALS	0	6C	1998
HARRIS HARRIS	TCEQ TCEQ	REM REM	VC/VCP VC/VCP	219 WEST GRAY PROPERTY 2520 ROBINHOOD STREET	1362 1104	219 WEST GRAY AVENUE 2520 ROBINHOOD STREET, HOUSTON	29.753065 29.72106	-95.382656 -95.417508	VOCS, METALS, TPH METALS, VOCS	0	6C 6C	1999
HARRIS	TCEQ	REM	VC/VCP	6.227 ACRE WAREHOUSE PROPERTY	1334	2410 COMMERCE STREET	29.756581	-95.349032	ТРН		6C	2004
HARRIS	TCEQ	REM	VC/VCP	700 MCKEE STREET	902	700 MCKEE STREET, HOUSTON	29.766732	-95.352067	HYDROCARBONS, METALS, WASTE		6C	
HARRIS	TCEQ	REM	VC/VCP	7100 GRAND AVENUE	1489	7100 GRAND BOULEVARD, HOUSTON	29.6955	-95.3837	VOCS, TPH, PAH	0	6C	2002
HARRIS	TCEQ	REM	VC/VCP	922 HOLMES ROAD	630	922 HOLMES ROAD, HOUSTON	29.659378	-95.425625	LEAD	0	6C	2002
HARRIS	TCEQ	REM	VC/VCP	ACCUFLEET INTERNATIONAL	992	16511 HEDGECROFT DRIVE, SUITES 210 - 230, HOUSTON	29.95	-95.4	CHLORINATED SOLVENTS	0	6C	1999
HARRIS	TCEQ	REM	VC/VCP	AL PARKER BUICK COMPANY	166	11666 OLD KATY ROAD, HOUSTON	29.785604	-95.589503	PETROLEUM HYDROCARBONS		6C	2005
HARRIS	TCEQ	REM	VC/VCP	ATASCOCIT A TEXACO	1521	10910 WILL CLAYTON PARKWAY, HUMBLE	29.979	-95.2173	VOCS		6C	
HARRIS	TCEQ	REM	VC/VCP	AZTEC MANUFACTURING (HOUSTON)	326	12433 OLD BEAUMONT HIGHWAY, HOUSTON	29.834728	-95.215082	METAL, SVOCS, VOCS	0	6C	2000
HARRIS	TCEQ	REM	VC/VCP	BENJAMIN MOORE & COMPANY	1596	1300 NATIONAL STREET, HOUSTON	29.771154	-95.387601	METALS, CHLORINATED SOLVENTS, TPH		6C	2004
HARRIS	TCEQ	REM	VC/VCP	BLAND CADILLAC PARKING AND FUELING FACILITY	1342	1900 BALDWIN STREET	29.753774	-95.376309	VOCS, TPH	0	6C	2001
HARRIS	TCEQ	REM	VC/VCP	BLOCK 129/5 HOUSTON CENTER	1358	LABRANCH, MCKINNEY, AUSTIN, WALKER STS	29.452	-95.2142	METALS, PCBS	0	6C	2001
HARRIS	TCEQ	REM	VC/VCP	BLOCK 75, WRBAKER SSBB, FOURTH WARD	1261	BLOCK 75, WR BAKER SSBB, HOUSTON	29.76806	-95.38194	CHLORINATED SOLVENTS		6C	
HARRIS	TCEQ	REM	VC/VCP	BLOCKS 97 AND 129	1213	AUSTIN /MCKINNEY /LAB RANCH /RUSK STREETS, HOUSTON	29.75472	-95.36139	METALS, PETROLEUM HYDROCARBONS	0	6C	2001
HARRIS	TCEQ	REM	VC/VCP	BOWTO INC	226	2429 CROCKETT STREET, HOUSTON	29.773425	-95.384188	TPH, PAH, BTEX, METALS	0	6E	2002
HARRIS	TCEQ	REM	VC/VCP	CAMERON - KATY ROAD FACILITY	221	1000 SILBER ROAD, HOUSTON	29.787572	-95.464837	VOCS	0	6C	2000
HARRIS	TCEQ	REM	VC/VCP	CAMERON IRON WORKS	1408	1060 AND 1062 SILBER ROAD	29.788688	-95.467418	VOCS, METALS, CHLORINATED SOLVENTS		6D	2005
HARRIS	TCEQ	REM	VC/VCP	COURTLAND T SQUARE	1450	3300 SMITH STREET, HOUSTON	29.743238	-95.380239	VOCS, METALS, TPH		6C	2004
HARRIS	TCEQ	REM	VC/VCP	CRP BALMORAL INC	1585	1902 RANKIN ROAD, HOUSTON	29.964185	-95.36957	NA	~	6C	2005
HARRIS	TCEQ	REM	VC/VCP	CULLEN MAINTENANCE FACILITY	628	7440 CULLEN BOULEVARD, HOUSTON	29.67583	-95.35833	ТРН	0	6C	2000
HARRIS	TCEQ	REM	VC/VCP	DOUG'S AUTO SERVICE CENTER	1508	1749 SUNSET BOULEVARD, HOUSTON	29.722967	-95.40202	VOCS	2	6C	2022
HARRIS	TCEQ	REM	VC/VCP	ECHO LANE SHOPPING CENTER		9309 - 9363 KATY FREEWAY, HOUSTON	29.78361	-95.52139	CHLORINATED SOLVENTS	0	6C	2000
HARRIS	TCEQ	REM	VC/VCP	ENTERPRISE AIR CENTER	478	8850 WEST MONROE ROAD, HOUSTON	29.640882	-95.267605	TPH, CHLORINATED SOLVENTS	0	6C	2002
HARRIS	TCEQ	REM	VC/VCP	ENTERRA OILFIELD RENTAL FACILITY	570	11315 WEST LITTLE YORK, HOUSTON	29.864184	-95.577311	METALS, TPH	0	6C	2000
HARRIS	TCEQ	REM	VC/VCP	FORMER MONARCH CLEANERS	1117	2815 SOUTH SHEPHERD DRIVE,HOUSTON	29.740203	-95.410474	SOLVENTS, TPH	0	6C	2002
HARRIS	TCEQ	REM	VC/VCP	FORMER SHELL PROPERTY	1541	5802 AND 5804 NAVIGATION BOULEVARD, HOUSTON	29.747545	-95.315259	VOCS, SVOCS, METALS, SOLVENTS, TPH		6C	2004
HARRIS	TCEQ	REM	VC/VCP	GAS PATH TECHNOLOGY	662	8301 WEST MONROE, HOUSTON	29.649139	-95.26611	METALS, VOCS, TPH	0	6C	2000
HARRIS HARRIS	TCEQ TCEQ	REM REM	VC/VCP VC/VCP	HARGEST COLLEGE HI-PORT INCORPORATED	1291 547	2800 MAIN STREET, HOUSTON 409 EAST WALLISVILLE ROAD,	29.743791 29.818252	-95.374969 -95.050296	VOCS, METALS, PCBS TPH, SVOCS, PESTICIDES	0 0	6C 6C	2001 2000

County	Agency	Division	Section	File Name	File Number	Location	Lat	Long	Contamination Description	Enf Status	Activity Status	Year Deleted
HARRIS	TCEQ	REM	VC/VCP	HISD FUTURE ELEMENTARY	1244	5927 WALTRIP, HOUSTON	29.68667	-95.30472	VOCS, TPH	0	6C	2000
HARRIS	TCEQ	REM	VC/VCP	SCHOOL HOUSTON PLANT - II	878	7600 SOUTH SANTAFE, HOUSTON	29.641421	-95.307909	CHLORINATED SOLVENTS		6C	
HARRIS	TCEQ	REM	VC/VCP	HURRICANE STEEL INDUSTRIES	1064	9600 OLD KATY ROAD, HOUSTON	29.784547	-95.498431	METALS	0	6C	2002
HARRIS	TCEQ	REM	VC/VCP	JJ'S FASTRAC CONVENIENCE STORE	1113	NWC BELTWAY 8 AND TANNER ROAD, HOUSTON	29.84972	-95.52361	VOCS, METALS	0	6C	2002
HARRIS	TCEQ	REM	VC/VCP	LAFARGE - YORK STREET	1045	501 NORTH YORK STREET, HOUSTON	29.75722	-95.33333	METALS	0	6C	2001
HARRIS	TCEQ	REM	VC/VCP	LAKESIDE SHOPPING VILLAGE	316	10900 BLOCK OF WESTHEIMER/WILCREST , HOUSTON	29.737501	-95.570127	CHLORINATED SOLVENTS		6C	
HARRIS	TCEQ	REM	VC/VCP	LATINO LEARNING CENTER (WESTHEIMER RIGGING)	G03	HOUSTON	29.74707	-95.330062	TPH, BTEX, METALS	0	6C	1998
HARRIS	TCEQ	REM	VC/VCP	LIBERTY YARD	1130	6519 LIBERTY YARD, HOUSTON	29.794166	-95.301388	TPH, SOLVENTS, MTBE		6E	2004
HARRIS	TCEQ	REM	VC/VCP	LSS - LONE STAR - HOUSTON INC	559	24131 HARDY, SPRING	30.058016	-95.41292	TPH, METALS		6C	
HARRIS	TCEQ	REM	VC/VCP	MAT CHEMICALS (ROBIN BOULEVARD DRUMS)	1230	12233 ROBIN BOULEVARD, HOUSTON	29.63333	-95.40694	ТРН	0	6C	2001
HARRIS	TCEQ	REM	VC/VCP	MEMORIAL HEIGHTS APARTMENTS/SURROUNDING LAND	243	201 SOUTH HEIGHTS BOULEVARD, HOUSTON	29.767581	-95.394691	METALS, VOCS	0	6D	2000
HARRIS	TCEQ	REM	VC/VCP	METRO SHARPTOWN BUS OPERATING FACILITY - 1	130	6890 SOUTHWEST FREEWAY, HOUSTON	29.711994	-95.506211	TPH, BTEX, LEAD	0	6C	2000
HARRIS	TCEQ	REM	VC/VCP	MID-WEST METALLIC	445	7301 FAIRVIEW ROAD, HOUSTON	29.883333	-95.595833	TPH, METALS	0	6C	2000
HARRIS	TCEQ	REM	VC/VCP	MILBY STREET BUS BARN	G04	HOUSTON	29.748199	-95.337354	TPH, BTEX, SOLVENTS, METALS	0	6C	1998
HARRIS	TCEQ	REM	VC/VCP	NORTHSIDE WASTEWATER TREATMENT PLANT	131	100 JAPHET STREET, HOUSTON	29.76313	-95.32185	TPH, METALS, PCB		6C	
HARRIS	TCEQ	REM	VC/VCP	OFFICE DEPOT	181	6869 OLD KATY ROAD, HOUSTON	29.780002	-95.439344	METALS, SVOCS, VOCS	0	6C	1999
HARRIS	TCEQ	REM	VC/VCP	OXFORD APARTMENTS AND SURROUNDING PROPERTY	329	10909 GULF FREEWAY, HOUSTON	29.6375	-95.23583	HYDROCARBONS	0	6C	1999
HARRIS	TCEQ	REM	VC/VCP	PARKING FACILITY (POLK, MILAM, TRAVIS)	1148	INTERSECTION POLK, MILAM AND TRAVIS, HOUSTON	29.755333	-96.360808	BTEX	0	6C	2001
HARRIS	TCEQ	REM	VC/VCP	PASADENA CITIZEN	542	102 SOUTH SHAVER, PASADENA	29.711929	-95.211939	TPH, BTEX	0	6D	1999
HARRIS	TCEQ	REM	VC/VCP	PENTRON INCORPORATED	281	323 AVENUE J, HOUSTON	29.75	-95.32056	PETROLEUM HYDROCARBONS	0	6C	2000
HARRIS	TCEQ	REM	VC/VCP	PILGRIM CLEANERS - CHIMNEY ROCK	61	6701 CHIMNEY ROCK, HOUSTON	29.707232	-95.475891	PCE		6D	
HARRIS	TCEQ	REM	VC/VCP	PILGRIM CLEANERS - FONDREN	116	11322 FONDREN , HOUSTON	29.654763	-95.509198	PERC AND OTHER CHLORINATED ORGANICS		6E	2004
HARRIS	TCEQ	REM	VC/VCP	PILGRIM CLEANERS - JONES ROAD	48	10154 JONES ROAD, HOUSTON	29.920558	-95.58422	PERC		6E	2005
HARRIS	TCEQ	REM	VC/VCP	ROAD PILGRIM CLEANERS - KUYKEN DAHL	115	15386 KUYKEN DAHL, HOUSTON	30.002001	-95.459351	PERC AND OTHER CHLORINATED ORGANICS		6E	2004
HARRIS	TCEQ	REM	VC/VCP	PILGRIM CLEANERS - MASON	113	1775 MASON ROAD, HOUSTON	29.752726	-95.38488	PERC AND OTHER		6C	
HARRIS	TCEQ	REM	VC/VCP	ROAD PILGRIM CLEANERS - STELLA	117	6723 STELLA LINK, HOUSTON	29.706972	-95.439963	CHLORINATED ORGANICS PCE		6E	2004
HARRIS	TCEQ	REM	VC/VCP	LINK PILGRIM CLEANERS - WEST	62	10816 WEST BELLFORT,	29.655505	-95.569846	PCE		6C	
HARRIS	TCEQ	REM	VC/VCP	BELLFORT PINE FOREST #23	529	HOUSTON 447 WEST 38TH STREET,	29.819541	-95.403131	ТРН	0	6C	1999
HARRIS	TCEQ	REM	VC/VCP	PORT OF HOUSTON AUTHORITY	579	HOUSTON 9887 LAWNDALE, HOUSTON	29.709095	-95.250486	VOC, SVOC, TPH, METALS		6E	2005
HARRIS	TCEQ	REM	VC/VCP	- SIMS BAYOU PROPOSED LAMONS GASKET PROPERTY	624	INTERSECTION AIRPORT BLVD/TEWANTIN DRIVE,	29.65278	-95.29306	VOCS	0	6C	1998
HARRIS	TCEQ	REM	VC/VCP	PRUDENTIAL RESOURCE	642	HOUSTON 7026 OLD KATY ROAD,	29.786496	-95.445451	METALS, CHLORINATED	0	6C	1999
HARRIS	TCEQ	REM	VC/VCP	CENTER SAN JACINTO STREET/BLOCK 95	1282	HOUSTON 801/819 SAN JACINTO STREET, HOUSTON	29.76111	-95.36972	SOLVENTS VOCS, TPH, METALS	0	6C	2000

County	Agency	Division	Section	File Name	File Number	Location	Lat	Long	Contamination Description	Enf Status	Activity Status	Year Deleted
HARRIS	TCEQ	REM	VC/VCP	SHEPHERD LAUNDRY FACILITY	682	2460 LOUISIANA STREET, HOUSTON	29.747969	-95.376368	HYDROCARBONS	0	6C	2001
HARRIS	TCEQ	REM	VC/VCP	SILVERS PROPERTY	503	BROGDEN AND IH-10, HOUSTON	29.78333	-95.50611	HYDROCARBONS	0	6C	1997
HARRIS	TCEQ	REM	VC/VCP	TENNECO TECHNOLOGY CENTER	661	5510 SOUTH RICE AVENUE, HOUSTON	29.72333	-95.47028	CHLORINATED SOLVENTS	0	6C	2000
HARRIS	TCEQ	REM	VC/VCP	THE RECTORSEAL CORPORATION - PRODUCE ROW	590	2830 PRODUCE ROW, HOUSTON	29.70881	-95.33022	SOLVENTS	0	6C	2000
HARRIS	TCEQ	REM	VC/VCP	THREE FOUNTAINS SQUARE SHOPPING CENTER	290	1808-1940 FOUNTAINVIE W, HOUSTON	29.748918	-95.486499	ТРН		6E	2005
HARRIS	TCEQ	REM	VC/VCP	TIME WARNER COMMUNIC	1060	6015 ROYALTON STREET, HOUSTON	29.71556	-95.47194	TPH, BTEX	0	6C	2000
HARRIS	TCEQ	REM	VC/VCP	TOWN AND COUNTRY SHOPPING CENTER	126	1000 WEST SAM HOUSTON PARKWAY, HOUSTON	29.788771	-95.56193	METALS	0	6C	1997
HARRIS	TCEQ	REM	VC/VCP	WAREHOUSE /TURBINE CHROME SERVICES	784	15 DRENNAN STREET, HOUSTON	29.74917	-95.33389	METALS, TPH, SOLVENTS	0	6C	2002
HARRIS	TCEQ	REM	VC/VCP	WESLAYAN PLAZA SHOPPING CENTER - WEST SIDE	621	WESLAYANAT BISSONNET, HOUSTON	29.72278	-95.44056	CHLORINATED SOLVENTS		6E	2005
HARRIS	TCEQ	REM	VCIO	EL AHORRO PROPERTIES	1047	10341 PALESTINE ST., JACINTO	29.766938	-95.24573707	TPH		6c	2017
HARRIS	TCEQ	REM	VCIO	FORMTEX PLASTICS	974	6817 WYNNWOOD LN, HOUSTON	29.7936250 5	-95.43924581	TRICHLOROETHYLENE, VINYL CHLORIDE, DICHLOROETHYLENE, 1,1-, DICHLOROETHYLENE, CIS- 1,2-, DICHLOROETHANE, 1,1-		6C	2017
HARRIS	TCEQ	REM	VCIO	FORNEY WAREHOUSE	1065	5607 FORNEY DR, HOUSTON	29.721742	-95.502274	DICHLOROETHYLENE, 1,1-, VINYL CHLORIDE, TRICHLOROETHYLENE, DICHLOROETHYLENE, CIS- 1,2-, DICHLOROETHANE, 1,1-, DICHLOROETHYLENE, TRANS-1,2-		6C	2017
HARRIS	TCEQ	REM	VCIO	HAMMERLY WALK APARTMENTS	1055	8787 HAMMERLY BLVD, HOUSTON	29.8096398 5	-95.50545164	XYLENES, ETHYL BENZENE, MTBE (METHYL TERT- BUTYL ETHER), BENZENE, TOLUENE		6C	2017
HARRIS	TCEQ	REM	VCIO	LAS PALMAS HOLDINGS	1029	7170 PARKER RD, HOUSTON	29.8564812 3	-95.29930367	PROPYLBENZENE, N-, CYMENE (ISOPROPYLTOLUENE), BUTYLBENZENE, N-, XYLENES, DICHLOROETHYLENE, 1,1-, DICHLOROETHYLENE, CIS- 1,2-, DICHLOROETHYLENE, TRANS-1,2-, ETHYL BENZENE, MTBE (METHYL TERT-BUTYL ETHER), NAPHTHALENE, TETRACHLOROETHYLENE, TOLUENE, TRICHLOROE		6C	2017

County	Agency	Division	Section	File Name	File Number	Location	Lat	Long	Contamination Description	Enf Status	Activity Status	Year Deleted
HARRIS	TCEQ	REM	VCIO	LAW OFFICES	966	1225 W 34TH ST, HOUSTON	29.8167954 9	-95.42154678	ETHYL BENZENE, TRICHLOROETHYLENE, TETRACHLOROETHYLENE, DICHLOROETHANE 1,2-, BROMODICHLOROMETHAN E, BENZENE, DICHLOROETHYLENE, 1,1-, MTBE (METHYL TERT- BUTYL ETHER), DIBROMOCHLOROMETHAN		26 26	2017
HARRIS	TCEQ	REM	VCIO	WAREHOUSE OPEN LAND	979	3201 POLK ST, HOUSTON	29.743572	-95.34715364	E (CHLORODIBROMOMETHAN E), TOLUENE, STYRENE, DICHLOROETHYLENE, TRANS-1,2-, TRICHLOROETHYLENE, DICHLOROETHYLENE, CIS- 1,2-		6C	2017
HARRIS	TCEQ	WPD	MSW	BLUE RIDGE LANDFILL	MSW01505	SOUTH/SOUTHWEST OF THE INTERSECTION OF FM 2234 & FM 521	29.561944	-95.450277		2A	6C	2008
HARRIS	TCEQ	WSD	PDW	ALBURY MANOR UTILITY COMPANY	G1012052A	1-11219 ALBURY PARK LN	30.0679798 1	-95.58856201	BENZENE, TOLUENE	2C	6C	2007
HARRIS	TCEQ	WSD	PDW	BAMMEL FOREST UTILITY COMPANY	G1010096A	1-16113 KUYKENDAHL	30.0109939 58	-95.467201233	PROPANE, BUTANES, PENTANE	2C	6C	2006
HARRIS	TCEQ	WSD	PDW	BAMMEL FOREST UTILITY COMPANY	G1010096B	2-16113 KUYKENDAHL	30.0108890 53	-95.467498779	PROPANE, BUTANE, ASSORTED GASES	2C	6C	2006
HARRIS	TCEQ	WSD	PDW	CITY OF HOUSTON PUBLIC WORKS DEPT	G1010013SO	DIST 76 #1 - 12500 FRAZIER RIVER DR	29.9050833 33	-95.295530556	BENZENE	Z	6C	2005
HARRIS	TCEQ	WSD	PDW	CITY OF HOUSTON PUBLIC WORKS DEPT	G1010013?	ENTRY POINT 078 WITH 6 WELLS	29.623579	-95.474118	PERCHLORATE	2D	6C	2003
HARRIS HARRIS	TCEQ TCEQ	WSD WSD	PDW PDW	CITY OF JACINTO CITY CITY OF JACINTO CITY	1010015 G1010015B	4 10525 LA CROSS	29.76872 29.7724208 8	-95.243966 -95.24201202	BENZENE BENZENE		6C 6C	1999 2000
HARRIS	TCEQ	WSD	PDW	CITY OF TOMBALL	G1010026F	802 S PINE ST #2	8 30.0900192 26	-95.615081787	BUTANE, ISOBUTANE, CARBON DISULFIDE, ASSORTED GASES	2C	6C	2008
HARRIS	TCEQ	WSD	PDW	COILING TECHNOLOGIES INC	G1013214A	1 - 7777 WRIGHT RD	29.89006	-95.589684	CARBON TETRACHLORIDE, CHLOROFORM	2C	6C	2012
HARRIS	TCEQ	WSD	PDW	CYPRESS CREEK UTILITY DISTRICT	G1010430C	3 - GRAND RD /COPELAND	29.9659527 78	-95.579663889	GASES	2C	6C	2009
HARRIS	TCEQ	WSD	PDW	FINCH GYMNASTICS	G1012358A	WELL 1- 10903 TOWER OAK	29.9391	-95.582536111	CIS-1,2- DICHLOROETHENE; TETRACHLOROETHENE	3B	6E	2001
HARRIS	TCEQ	WSD	PDW	FOUNTAINHEAD MUNICIPAL UTIL DIST	G1010435B	2 12706 MIDDLESBROUGH	29.9664777 78	-95.490327778	BENZENE, ETHYL BENZENE, ALKANES, CYCLOHEXANAE, CYCLOPROPANE, PROPANE, XYLENES		6E	2000
HARRIS	TCEQ	WSD	PDW	HARRIS COUNTY MUD 16	G1011705A	1-WALTERS & CORNERSTONE	29.9869689 94	-95.479438782	PROPANE, BUTANE,	2D	6C	2002
HARRIS	TCEQ	WSD	PDW	HARRIS COUNTY MUD 233	G1012498A	16450 NORTHGATE FOREST	94 30.0084629	-95.47943115	PENTANE BUTANES, HEXANES, PENTANES, PROPANE	2D	6C	2002
HARRIS	TCEQ	WSD	PDW	HARRIS COUNTY MUD 44	G1010718A	1-16200 TC JESTER	30.0126333 3	-95.49214167	PENTANES, PROPANE PROPANE, BUTANE, PENTANES, HEXANES	2D	6C	2001
HARRIS	TCEQ	WSD	PDW	HARRIS COUNTY MUD 58	G1011704A	1-15703 BAMMEL VILLAGE	3 30.0024472 22	-95.465519444	PROPANE, BUTANE, PENTANES, HEXANES, HEXENE	2D	6C	2002
HARRIS	TCEQ	WSD	PDW	HARRIS COUNTY MUD 58	G1011704B	2-15602 KIPPERS LANE	30.0019111 11	-95.46625	MIXED GASES	2D	6C	2002
HARRIS	TCEQ	WSD	PDW	HARRIS COUNTY MUD NO 217	G1011983A	1-2535 SPEARS RD	11 29.9641138 89	-95.462008333	BENZENE, CYCLOHEXANE, METHYL CYCLOHEXANE, 2- METHYL PROPANE, 2- METHYL BUTANE, BUTANE		6E	2000

County	Agency	Division	Section	File Name	File Number	Location	Lat	Long	Contamination Description	Enf Status	Activity Status	Year Deleted
HARRIS	TCEQ	WSD	PDW	HCO FACILITY & PROPERTY MGMT	G1010799D	4-2340 ATASSOCITA	29.9570805	-95.224677778	BENZENE	2D	6C	2000
HARRIS	TCEQ	WSD	PDW	HCO MUD NO 150	G1011250C	3-11919 LOVELAND PASS	56 29.9590892 8	-95.46951294	BENZENE, BROMOMETHANE, BUTANE, CHLOROETHANE, ETHYLBENZENE, HEXANES, HEPTANES, ISOBUTANE, METHYLCY CLOHEXANE, PENTANES, PROPANES, T		6E	2000
HARRIS	TCEQ	WSD	PDW	HCO MUD NO 150	G1011250D	4-12010 ANTOINE DR	29.9582595 8	-95.4814682	PENTIANES, PROPANES, T BENZENE, BROMOMETHANE, BUTANE, CHLOROETHANE, CHLOROME THANE, ETHYLBENZENE, HEXANES, HEPTANES, ISOBUTANE, METHYLCY CLOHEXANE, PENTANES, PROPANES, T		6E	2000
HARRIS	TCEQ	WSD	PDW	HCO MUD NO 150	1011250		29.95918	-95.469266	BENZENE, BROMOMETHANE, BUTANE, CHLOROETHANE, CHLOROETHANE, ETHYLBENZ ENE, HEXANES, HEPTANES, ISOBUTANE, METHYLCY CLOHEXANE, PENTANES, PROPANES, T		60	1999
HARRIS	TCEQ	WSD	PDW	HCO MUD NO 304	1012941		29.969687	-95.462134	BENZENE, BUTANES, PENTANES, HEXANES, PROPANE		6C	1999
HARRIS	TCEQ	WSD	PDW	HCO MUD NO 304	G1012941A	1-12402 HAMILLCREST	29.9697799 68	-95.462272644	BENZENE, BUTANES, PENTANES, HEXANES, PROPANE		6E	2000
HARRIS	TCEQ	WSD	PDW	HEATHERLOCH MUD	G1010548B	2-END OF MARBLEGATE AT MA	29.9976806 6	-95.51580048	BTEX, PROPANES, BUTANES, PENTANES, HEXANES, HYDROCARBONS	3B	6E	2002
HARRIS	TCEQ	WSD	PDW	HEATHERLOCH MUNICIPAL UTILITY DISTRICT	G1010548B	2- @DEADEND OF MARBLEGATE	29.9976806 6	-95.51580048	ETHYLBENZENE, TOLUENE, XYLENES, PROPANES, BUTANES, PENTANES, HEXANES, HYDROCARBONS	2D	6C	2000
HARRIS HARRIS	TCEQ TCEQ	WSD WSD	PDW PDW	HERON LAKES ESTATES HTTL CYPRESS CENTER	G1013089C G1012252A	3-GOLF COURSE 1-BEHIND SHOPPING CTR	29.93444 29.9421361 11	-95.53889 -95.583797222	GASES TETRACHLOROETHENE, CIS-1,2- DICHLOROETHENE, TOLUENE	2C 2C	6C 6C	2010 2007
HARRIS	TCEQ	WSD	PDW	JONES COURT RETAIL CENTER	G1011702A	1-11528 JONES RD (END OF PARKING LOT)	29.9413888 89	-95.58444444	TETRACHLOROETHENE, CIS-1,2-DICHLOROETHENE	2C	6C	2007
HARRIS	TCEQ	WSD	PDW	KITZWOOD	G1011536A	1-END OF CAMELIA LN	30.0438880 92	-95.673614502	BENZENE, XYLENES, ETHYLBENZENE, CYCLOHEXANE, DICHLOROMETHANE, BROMOMETHANE		6E	2000
HARRIS	TCEQ	WSD	PDW	KLEIN SPRING MONTESSORI SCHOOL	G1013014A	1-18026 STRACK ROAD	30.0342197 4	-95.4895401	PENTANES, CYCLOHEXANES, BUTANES, HYDROCARBONS	2C	6C	2002
HARRIS	TCEQ	WSD	PDW	LAKE FOREST UTILITY DISTRICT	G1010494A	WELL 1-13815 CEDAR POINT	29.9795093 54	-95.602828979	BUTANE, PENTANE, PROPANE, ASSORTED GASES	2C	6C	2008
HARRIS	TCEQ	WSD	PDW	NORTHWEST HARRIS CNTY MUD 23	G1011746A	1- WICKSTONE & SABLE	29.9725	-95.482083333	PROPANES, BUTANES, PENTANES, HEXANES, PENTANOL, HEPTANOL, NONANOL	2C	6C	2000

County	Agency	Division	Section	File Name	File Number	Location	Lat	Long	Contamination Description	Enf Status	Activity Status	Year Deleted
HARRIS	TCEQ	WSD	PDW	NORTHWEST HARRIS COUNTY MUD 20	G1011998A	1-TERRACE OAKS /FM 1960	30.0006599 43	-95.480964661	BUTANE, ISOBUTANE, PROPANE, ASSORTED GASES	2C	6C	2008
HARRIS	TCEQ	WSD	PDW	NORTHWEST HARRIS COUNTY MUD 21	G1011744A	1-TREBORWAY	29.9890899 66	-95.48664093	PROPANES, BUTANES, PENTANES, HEXANES, CYCLOPENTANES, CYCLOHEXANES	2D	6C	2003
HARRIS	TCEQ	WSD	PDW	NORTHWEST HARRIS COUNTY MUD 23	G1011746A	1-WICKSTONE & SABLE	29.9725	-95.482083333	BENZENE, TOLUENE, PROPANES, BUTANES, PENTANES, HEXANES, PENTANOL, HEPTANOL, NONANOL	2C	6C	2004
HARRIS	TCEQ	WSD	PDW	NORTHWEST HCO MUD NO 22	G1011745A	1- NORTHVALE & TORREY	29.9842300 42	-95.483848572	BENZENE, BTEX, BUTANES, ETHYLBENZENE, HEXANES, PENTANES, PROPANES, XYLENE		6E	2000
HARRIS	TCEQ	WSD	PDW	NORTHWEST HCO MUD NO 22	1011745		29.984201	-95.483742	BENZENE, BTEX, BUTANES, ETHYLBENZENE, HEXANES, PENTANES, PROPANES, XYLENE		6C	1999
HARRIS	TCEQ	WSD	PDW	POWDER MILL ESTATES	1012986	TOMBALL	30.097437	-95.658576	BENZENE, BUTANES, HEXANES, PENTANES, PROPANES, TOLUENE		6C	1999
HARRIS	TCEQ	WSD	PDW	POWDER MILL ESTATES	G1012986B	2-15506 BROWN ROAD	30.0974597 9	-95.6585083	BENZENE, BUTANES, HEXANES, PENTANES, PROPANES, TOLUENE		6E	2000
HARRIS	TCEQ	WSD	PDW	QUAIL OAK SUBDIVISION	G1013138B	2-2901 QUAIL OAK DR	29.9698600 77	-95.471138	NAPHTHALENE, ISOPROPYLBENZENE, TERT-BUTYLBENZENE, SEC-BUTYLBENZENE, ASST GASES	2C	6C	2008
HARRIS	TCEQ	WSD	PDW	QUAILWOOD WATER SYSTEM	G1011475A	1-2919 QUAILWOOD	29.9691027 78	-95.470897222	N-PROPYLBENZENE, ISOPROPYLBENZENE, ASSORTED GASES	2C	6C	2008
HARRIS	TCEQ	WSD	PDW	SALEM LUTHERAN SCHOOL	1012745	22601 LUTHERAN CHURCH ROAD, TOMBALL	30.091731	-95.673931	BENZENE, TO LUENE, XYLENE, HEXANES, UNIDENTIFIED HYDROCARBONS		6C	1999
HARRIS	TCEQ	WSD	PDW	SALEM LUTHERAN SCHOOL	G1012745A	1-22607 LUTHER CHURCH RD	30.0914115 9	-95.67249298	BENZENE, TO LUENE, XYLENE, HEXANES, UNIDENTIFIED HYDROCARBONS		6C	2000
HARRIS	TCEQ	WSD	PDW	SPELL WELL MONTESSORI SCHOOL	G1012670A	1-17502 W STRACK DR	30.0275001 53	-95.487503052	BUTANES, PENTANES, HEXANES, UNIDENTIFIED	2C	6C	2000
HARRIS	TCEQ	WSD	PDW	TALLOWS MOBILE HOME PARK	G1010863B	2-MIDDLE OF MHP	29.9033203 13	-95.365058899	METOLACHLOR	2C	6C	2009
HARRIS	TCEQ	WSD	PDW	TEXAS MOLECULAR	G1012699A	1 - 2525 BATTLEGROUND RD	29.7367610 9	-95.09218597	MTBE	2C	6C	2009
HARRIS	TCEQ	WSD	PDW	THE MARKET AT MEYER PARK	G1013166A	1-FRONT OF STORE	30.0106868 7	-95.51519012	BENZENE; ETHYLBENZENE; XYLENES; 1,3,5- TRIMETHYLBENZENE; ISOPROPYLBENZENE; PROPANE; BUTANES; PENTANES; HEXANES; PENTENE	3B	6E	2002
HARRIS	TCEQ	WSD	PDW	THREE LAKES MUD NO 1	1011908	WELL 1 (G1011908A) - NW OF AMISTAD ST, ESE OF HYW 249 AND BOUDREAUX RD	30.051666	-95.599442	BENZENE, CYCLOHEXANE, METHYL CYCLOHEXANE, METHYL CYCLOPENTANE, PROPANE, 2- METHYL BUTANE	2C	6E	1998
HARRIS	TCEQ	WSD	PDW	THREE LAKES MUD NO 1	G1011908A	1	30.0516662 6	-95.599441528	BENZENE, CYCLOHEXANE, METHYL CYCLOHEXANE, METHYL CYCLOPENTANE, PROPANE, 2- METHYL BUTANE		6E	2000

County	Agency	Division	Section	File Name	File Number	Location	Lat	Long	Contamination Description	Enf Status	Activity Status	Year Deleted
HARRIS	TCEQ	WSD	PDW	TRAIL OF THE LAKES MUD	1010617		29.97551	-95.201466	BENZENE,ETHYLBENZENE,P ROPANES,BUTANES,HEXAN FS		6C	1999
HARRIS	TCEQ	WSD	PDW	TRAIL OF THE LAKES MUD	G1010617B	2-17314 WOODLAND HILLS	29.9748277 78	-95.211502778	ES BENZENE,ETHYLBENZENE,P ROPANES,BUTANES,HEXAN ES		6C	2000
HARRIS	TCEQ	WSD	PDW	TREICHEL WOODS ESTATES	G1012397A	1-MIDDLE OF TREICHEL RD	30.0811805 73	-95.657096863	BENZENE, PROPANE, BUTANES, PENTANES, HEXANES, UNKNOWN	2D	6C	2001
HARRIS	TCEQ	WSD	PDW	VOPAK NORTH AMERICA INC	G1010580B	2-2759 BATTLEGROUND RD	29.7388666 67	-95.090408333	MTBE	2C	6C	2009
HARRIS	TCEQ	WSD	PDW	WARREN AUTO PARTS	1012935		87 29.902473	-95.400934	TRICHLOROETHENE, CIS-		6C	1999
HARRIS	TCEQ	WSD	PDW	WARREN AUTO PARTS	G1012935A	1-10033 AIRLINE DR	32.262009	-96.149323	1,2- DICHLOROETHENE TRICHLOROETHENE, CIS- 1,2- DICHLOROETHENE		6C	2000
HARRISON HARRISON	RRC TCEQ	OIL & GAS REM	6 CA	NATURAL GAS PIPELINE WITCO CHEMICAL CORP	-0- 30997	10 MILES N OF LONGVIEW 710 BUSSEY RD, MARSHALL	32.643 32.606944	-94.742 -94.354166	CONDENSATE ORGANIC CHEMICALS	2 3A,B	6C 6D	1996 2002
HARRISON	TCEQ	REM	VC	DPC INDUSTRIES, INC.	749	75670 HIGHWAY 149 SOUTH, LONGVIEW	32.48323	-94.70436	METALS	OB	6C	2015
HARRISON	TCEQ	REM	VC/VCP	FORMER GENERAL TIRE	1281	300 EAST MARSHALL, LONGVIEW	32.500181	-94.735349	VOCS, TPH		6C	2004
HARRISON HASKELL	TCEQ RRC	REM OIL & GAS	VC/VCP 7B	MARSHALL POTTERY PLANT PLAINS PIPELINE LP	629 OCP#2536	1400 LAKE ST, MARSHALL MCCAMEY RED RIVER (SAGERTON)	32.5575 33.05	-94.36194 -99.944	TPH, SVOCS, VOCS TPH, BTEX, PSH	0 0	6C 6C	2002 2014
HASKELL	RRC	OIL & GAS		PLAINS PIPELINE (FORMERLY	OCP#2172	MCCAMEY 10" LINE, 2.5 MI NE	33.22	-99.69	CRUDE OIL ON GW	2	6C	2013
HASKELL	TCEQ	WAD	GPAT	LINK ENERGY) TDA PESTICIDE SURVEY	2147407	OF HASKELL WELL NO 21-47-407 (SAMPLES REP 1 & REP 2) "HASKELL 5"	33.305555	99.987777	ATRAZINE	2D	6C	2006
HASKELL	TCEQ	WAD	GPAT	TDA PESTICIDE SURVEY	2150650	WELL NO 21-50-650 (SAMPLE REP 1) "HASKELL 2"	33.186111	-99.754722	DICAMBA	2D	6C	2006
HAYS	TCEQ	REM	VC/VCP	KYLE GASOLINE SERVICE STATION	1569	INTERSECTION IH-35 AND RM 150, KYLE	29.987777	-97.879722	VOCS, TPH		6C	2003
HAYS	TCEQ	WAD	GPAT	USGS FREON PLUME STUDY		1 WELL (67-09-111) AND 1 SPRING (67-01-801) IN HAYS COUNTY	29.8938301 4	97.9302828	CCL3F (FREON)	1	6C	2006
HENDERSO N	TCEQ	REM	SF	HARVEY INDUSTRIES INC	FIELD BY SITE NAME	SW CORNER OF THE INTERSECECTION OF FM 2495	32.21	-95.83	CADMIUM	1A,2B,3C, 4N, 5B	6C	2010
HENDERSO N	TCEQ	REM	VC	SEISMIC ENERGY PRODUCTS	2525	& HWY 31, ATHENS 518 PROGRESS WAY, ATHENS	32.209128	-95.812658	VOCS	OB	6C	2017
HENDERSO	TCEQ	WSD	PDW	BETHEL ASH WSC - BETHEL PLANT	G1070034B	2 - OTT, FM 1803 /CR 3507	32.339344	-95.719158	BENZENE	2C	6C	2016
HENDERSO	TCEQ	WSD	PDW	WEST CEDAR CREEK MUD	S1070190A	TOOL PLANT 1-4	32.262009	-96.149323	PERCHLORATE	Z	6C	2003
HIDALGO	RRC	OIL & GAS	04	PENITAS COMPRESSOR STATION	OCP#4931	ENTERPRISE PRODUCTS	26.2316	-98.4592	BENZENE	0	6C	2016
HIDALGO	TCEQ	REM	CA	GUARANTY FEDERAL BANK	T0514	1802 N JACKSON RD, PHARR	26.214427	-98.201545	METALS	1B	6C	2002
HIDALGO	TCEQ	REM	VC	FORMER AZIZ STORE #31	2528	1301 SOUTH CAGE BOULEVARD, PHARR	26.180259	-98.185941	NITRATE, AMMONIA	OB	6D	2015
HIDALGO	TCEQ	REM	VC/VCP	ANGLO IRON AND METAL COMPANY - MCALLEN	196	2 SOUTH 21ST STREET, MCALLEN	26.20278	-98.23778	TPH, TOTAL METALS, PCB	0	6C	2000
HIDALGO	TCEQ	REM	VC/VCP	COMPANY - MCALLEN CLARK KNAPP MOTOR COMPANY	1107	MCALLEN 801 WEST BUSINESS 83, MCALLEN	26.196382	-98.193892	TPH, METALS	0	6C	2002
HIDALGO	TCEQ	REM	VC/VCP	KNAPP- SHERRILL DONNA - TAORMINA SITE	360	MCALLEN 307 SOUTH 12TH STREET, DONNA	26.16722	-98.04389	BETX, TPH, METALS	0	6C	2000
HILL HOCKLEY	TCEQ TCEQ	WPD WSD	MSW PDW	ITASCA LANDFILL CITY OF ANTON	MSW00241C G1100001G	APPROXIMATELY 0.8 MILES N 7-W 9TH & IGOE	32.2 33.8162040 71	-97.11667 -102.16152191	MW-4: VOCS (ACETONE) TETRACHLOROETHENE	2B 2D	6C 6C	2010 2002
HOCKLEY	TCEQ	WSD	PDW	CITY OF LEVELLAND	G1100002B	6-210 AVE G	33.5908966 06	-102.37717438	BENZENE, 1,2- DICHLOROETHANE	2D	6C	2003
HOCKLEY	TCEQ	WSD	PDW	CITY OF SUNDOWN	1100003	WELL #1 (1100003A), WELL #4	33.452677	-102.48676	1,2- DICHLOROETHANE		6C	1999
HOCKLEY	TCEQ	WSD	PDW	CITY OF SUNDOWN	G1100003A	(1100003C), SUNDOWN 1-PUMP STATION 1	33.4526786 8	-102.486763	1,2- DICHLOROETHANE		6C	2000

County	Agency	Division	Section	File Name	File Number	Location	Lat	Long	Contamination Description	Enf Status	Activity Status	Year Deleted
HOCKLEY	TCEQ	WSD	PDW	FRIENDS CONVENIENCE STORE #215	1100035	WELL 1 (G1100035A) - NW CORNER OF US HWY 84 AND TX HWY 597	32.397778	-97.78611	BTEX, METHYL- TERT- BUTYLETHER	2D	6E	1998
HOCKLEY	TCEQ	WSD	PDW	FRIENDS CONVENIENCE STORE #215	G1100035A	1 SW CORNER OF PROPERTY	33.8074989 32	-102.16611481	BTEX, METHYL- TERT- BUTYLETHER		6D	2000
HOOD	TCEQ	WSD	PDW	LAKE COUNTRY ACRES	G1110059C	2-N SIDE OF PS /YARD	32 32.5626258 85	-97.76914978	PROPANE, BUTANE, PENTANES, HEXANES, HEXENE	2D	6C	2001
HOOD	TCEQ	WSD	PDW	LAKE COUNTRY ACRES	G1110059D	3-E/SE OF PS & YARD	32.5612792 97	-97.768264771	TOLUENE; PROPANE, BUTANES, PENTANES, HEXANES, PENTENES, HEXENES, UNIDENTIFIED	2D	6C	2001
HOOD	TCEQ	WSD	PDW	MESA GRANDE WSC	G1110018B	163 BARCELONA	32.4744911 2	-97.77877045	PROPANE, BUTANE, PENTAN E, ISOBUTANE, METHYL- BUTANE&PENTANE	2D	6C	2004
HOOD	TCEQ	WSD	PDW	SUNSET CANYON WATER MOORE ESTATES	G1110102A	1 - RANDY CT PS	32.5015444 44	-97.820933333	SIMAZINE, METOLACHLOR	2C	6C	2009
HOPKINS	TCEQ	REM	VC/BSA	CANNON CRAFT COMPANY	G011	109 MIDDLE STREET, SULPHUR SPRINGS	33.145019	-95.597859	VOCS, CHLORINATED SOLVENTS		6C	2004
HOUSTON	RRC	OIL & GAS	06	BRUTON STATION	OCP#4060	CHEVRON ENVIRONMENTAL MANAGEMENT COMPANY	31.0702	-95.6425	BENZENE	0	6C	2016
HOWARD	RRC	OIL & GAS	8	ATOFINA PETROCHEMICALS	OCP#1834	IATAN REED "C," PL ROW	32.306	-101.435	TPH	0	6C	2006
HOWARD	RRC	OIL & GAS	8	AUBREY LANKFORD COMPLAINT	08-3052	6 MILES NW OF LUTHER	32.477973	-101.53652	NACL	1C	6C	1995
HOWARD	RRC	OIL & GAS		HUBERT ROWDEN COMPLAINT	8-4572	SOUTHEAST OF COAHOMA	32.260745	-101.276383	CRUDE OIL	1C	6C	2006
HOWARD	TCEQ	WAD	GPAT	TDA PESTICIDE SURVEY	2835906	WELL NO 28-35-906 (SAMPLE REP 1) "HOWARD 9"	32.398056	-101.663333	BROMACIL, ARSENIC	2D	6C	2006
HOWARD	TCEQ	WAD	GPAT	TDA PESTICIDE SURVEY		KNOTT AREA #1; 13 WELLS IN HOWARD COUNTY (28-35-805, 806, 807, 808, 811, 812, 818, 819, 903, 904, & 907; 28-43- 204 & 301)	32.383	-101.6891	ARSENIC	2D	6C	2017
HOWARD	TCEQ	WPD	MSW	CITY OF BIG SPRING LANDFILL	MSW00288A	IN CITY LIMITS SE OF IH 20 AND FM 700 INTERSECTION	32.26083	-101.42083	MW-5, 6, 7, 10 - 14: VOCS (ETHYLBENZENE; BENZENE; 1,2-DCA; CIS- 1,2-DICHLOROETHYLENE)		6C	2013
HOWARD	TCEQ	WSD	PDW	SID RICHARDSON CARBON CO	G1140032J	17-EASON	32.2784767 15	-101.37350464	TETRACHLOROETHENE	2C	6C	2007
HOWARD HUNT	TCEQ TCEQ	WSD REM	PDW VC	SID RICHARDSON CARBON CO MCDONALDS GREENVILLE	G1140032? 2794	? OF 11 WELLS 4705 MOULTON ST, GREENVILLE	32.278694 33.1215348	-101.408237 -96.0984092	TETRACHLOROETHENE METALS	2C OB	6C 6C	2001 2017
HUNT	TCEQ	REM	VC/VCP	FINA "GREENVILLE" TERMINAL	452	I-30 AND FM 1903, CADDO	33.041378	-96.179727	TPH, VOCS, SVOCS	0	6C	2001
HUNT	TCEQ	REM	VC/VCP	#1755 WALKER MCDONALD	245	MILLS 7101 INTERSTATE HIGHWAY 30, GREENVILLE	33.08889	-96.10444	METALS, VOCS	0	6C	2000
HUNT	TCEQ	WPD	MSW	MANUFACTURING INC REPUBLIC MALOY LANDFILL	MSW01195A	2811 FM 1568 CAMPBELL TX 75422 2239	33.174167	-95.870833	MW-2: VOCS (1,1- DICHLOROETHANE; CIS- 1,2-DICHLOROETHYLENE; TRICHLOROETHYLENE)		6C	2013
HUTCHINS ON	RRC	0&G		SANFORD STATION	OCP#1091	PANHANDLE PRODUCING COMPANY/MUSTANG	35.6985	-101.5358	TPH, BENZENE	0	6C	2017
HUTCHINS	RRC	OIL & GAS	10	RANGER GATHERING CORP (CANADIAN RIVER SITE)		1 MILE E OF LAKE MEREDITH REC	35.707	-101.528	NAT GAS CONDENSATE	2	6C	2002
HUTCHINS	RRC	OIL & GAS	10	SANFORD COMPRESSOR STATION	OCP#1891	EL PASO CORP	35.6956	-101.5375	TPH, BTEX	0	6C	2016
HUTCHINS	TCEQ	WPD	IHW	CONOCO-PHILLIPS	IHW50078	2 MI NORTH OF BORGER TX ON STATE SPUR 119 N	35.6925	-101.37056	TOTAL ORGANIC CARBON	2B	6C	2010
IRION	RRC RRC	OIL & GAS OIL & GAS		BP AMOCO PIPELINE COMPANY CONOCO INC	7C-7492 OCP#1166	10 MILES NORTH OF MERTZON 25 MILES SOUTH OF STERLING	31.404 31.474	-100.817 -100.99	HYDROCARBON HYDROCARBON	0 0	6C 6C	2003 2003
IRION	RRC	OIL & GAS		DAMRON & BROWN (STEVE	7C# 2260	CITY 20 MILES NE OF MERTZON	31.517833	-100.769333	HYDROCARBONS	1C	6C	2006
IRION	RRC	OIL & GAS		STEVENS RANCH) HARLIN	7C-2105	2.4 MILES SE OF MERTZON	31.235117	-100.80215	HYDROCARBONS/HIGHCHO	10 1C	6C	2000
JACK	RRC	OIL & GAS		TEXAS UTILITIES FUEL CO	OCP#1698	4 MILES SOUTH OF BRYSON, BRYSON COMP STA	33.094	-98.432	TRIETHYLENE GLYC	0	6C	2001

County	Agency	Division	Section	File Name	File Number	Location	Lat	Long	Contamination Description	Enf Status	Activity Status	Year Deleted
IACKSON	RRC	OIL & GAS	2	ALCOA		FRANCITAS GAS COMPRESSOR STATION	28.956	-96.579	CONDENSATE	0	6C	2003
ACKSON	RRC	OIL & GAS	2	LEE HAMONS		2 MILES SW OF GANADO	29.023	-96.54	BRINE (CL, TDS)	1D	6C	1998
ACKSON	TCEQ	WSD	PDW	JACKSON COUNTY WCID 2	G1200004A	2-S END OF GARCITAS ST	28.8192634 6	-96.61443329	ASSORTED GASES	2C	6C	2006
ASPER	RRC	OIL & GAS		REGENCY FIELD SERVICES, FORMERLY EAGLE ROCK ENERGY (FORMERLY DEFS)	OCP#1183	BROOKELAND GAS PLANT - GROUNDWATER CONTAMINATION SITE	31.06	-93.96	BTEX	0	6C	2015
EFFERSON	RRC	O&G		FANNETT STATION	OCP#4851	ENTERPRISE PRODUCTS OPERATING, LLC	29.888474	-94.276382	TPH, BTEX	0	6C	2017
FFERSON	RRC	OIL & GAS	3	BC VENTURES	01007	GUINN LEASE NO 12006	29.884	-94.169	LNAPL (CRUDE OIL)	1B	6C	2003
FFERSON	TCEQ	REM	CA	HUNTSMAN PETROCHEMICAL PORT ARTHUR PLANT	31907	4241 SAVANNAH AVE # GATE24, PORT ARTHUR	29.897655	-93.958769	ТРН	3A	6C	2017
EFFERSON	TCEQ	REM	SF	STATE MARINE OF PORT ARTHUR	FILED BY SITE NAME	OLD YACHT CLUB ROAD AKA OLAD FERRY ROAD, PORT ARTHUR	29.95833	-93.866667	PENTACHLOROPHENOL, ARSENIC, BARIUM, LEAD, MANGANESE, ANTIMONY, BERYLLIUM, SILVER, THALLIUM	5A, 2B&D,	6D	2008
FFERSON	TCEQ	REM	VC	PROPOSED CHICK-FIL-A RESTAURANT 3312	2683	3825 COLLEGE STREET, BEAUMONT	30.068	-94.133	POLYCYCLIC AROMATIC HYDROCARBONS	OB	6C	2015
FFERSON	TCEQ	WPD	IHW	UNOCAL	IHW50157	HWY 366 AT HWY 347, NEDERLAND	29.9936	-93.9875		2B	6C	2008
EFFERSON	TCEQ	WPD	MSW	CITY OF PORT ARTHUR LANDFILL	MSW01815A	N OF HIGHWAY 73 2 MILES W	29.87	-94.07	MW-2: 1,1- DICHLOROETHYLENE; CIS- 1,2-DICHLOROETHENE; TRICHLOROETHENE, TETRACHLOROETHENE	2B	6C	2010
M WELLS	RRC	OIL & GAS		КОСН	OCP#2201	FORMER SEELIGSON TRUNK STATION #1	27.4053	-98.0958	BTEX, TPH, PSH	0	6C	2012
M WELLS	TCEQ	REM	VC/VCP	BOWEN TOOLS FACILITY - ALICE	691	124 EAST COMMERCE, ALICE	27.76667	-98.06667	ТРН	0	6C	2002
DHNSON	TCEQ	REM	DCRP	BARKERS COMET CLEANERS	DC0048	676 SW WILSHIRE BLVD, BURLESON, TX	32.3425	-97.3525	CHLORINATED SOLVENTS	5B	6C	2011
DHNSON DHNSON	TCEQ TCEQ	REM REM	VC VC/VCP	GOEX INTERNATIONAL, INC. ATSF RAILYARD CAR PAINTING AREA	393 1275	423 W VAUGHN RD, CLEBURNE 101 PARK STREET, CLEBURNE	32.402777 32.356442	-97.396944 -97.380398	PETROLEUM (BTEX), TPH	OB	6C 6DE	2017
DHNSON	TCEQ	REM	VC/VCP	GUNDERSON LEASE PROPERTY/A TSF RAILYARD	386	101 PARK STREET, CLEBURNE	32.3583	-97.3833	METALS, VOCS, SVOCS, TPH		6C	
ONES ONES	RRC RRC	OIL & GAS OIL & GAS	7B	TREY EXPLORATION PRIDE REFINING	7B-4587 OCP#2044	1.5 MILES NW OF HAMLIN EARLES PROPERTY, 4 MI NE OF ANSON	32.902 32.8636	-100.142 -99.8167	NACL CRUDE OIL ON GW	1C 2	6C 6C	1995 2010
ENDALL	TCEQ	WSD	PDW	JAMES AVERY CRAFTSMAN INC	1300017	WELL 1 (G1300017A) SE SIDE OF FACILITY	29.987439	-98.901169	1,1,1- TRICHLOROETHANE, 1,1- DICHLOROETHENE, TETRACHLOROETHENE	3B	6E	1998
ENDALL	TCEQ	WSD	PDW	JAMES AVERY CRAFTSMAN INC	G1300017A	1 S E SIDE OF FACILITY	29.9874992 37	-98.900558472	1,1,1- TRICHLOROETHANE, 1,1- DICHLOROETHENE, TETRACHLOROETHENE		6C	2000
ENT ERR	TCEQ TCEQ	WSD WSD	PDW PDW	CITY OF JAYTON CENTER POINT - TAYLOR SYSTEM	G1320001A 1330010	1-KENT CO GOLF COURSE-3 M WELL 2 (G1330010B) BEHIND LOVES STORE	33.245012 29.944166	-100.621331 -99.037498	PERCHLORATE TETRACHLOROETHENE	2D 3B	6C 6E	2003 1998
ERR	TCEQ	WSD	PDW	CENTER POINT - TAYLOR SYSTEM	G1330010B	2-BEHIND LOVES STORE	29.9441661 8	-99.03749847	TETRACHLOROETHENE		6E	2000
RR	TCEQ	WSD	PDW	CENTER POINT TAYLOR SYSTEM	G1330010A	1 - KELLY ST	29.9433326 7	-99.03555298	MTBE	2C	6C	2006
RR	TCEQ	WSD	PDW	LOMA VISTA WATER SYSTEM	G1330041C	6 - RIM ROCK	, 30.0356101 99	-99.149429321	MTBE	2C	6C	2009
ERR	TCEQ	WSD	PDW	ROYAL OAKS WATER	G1330013B	WELL 2-IN WOODS N OF PLANT	30.0243611 11	-99.145361111	MTBE	2C	6C	2002
LEBERG	RRC	OIL & GAS		EXXONMOBIL	OCP#2183	KING RANCH- SANTA GERTRUDIS CREEK #1	27.5335	-97.95533	BTEX	1C	6C	2012
LEBERG	RRC	OIL & GAS		KOCH PIPELINE (EXXON, COASTAL STATES)	OCP#1348	LAT 27.5321 LONG -97.9571 (SH 141 & SANTA GERTRUDIS CRK)	27.5321	-97.9571	BTEX	0	6C	2008

County	Agency	Division	Section	File Name	File Number	Location	Lat	Long	Contamination Description	Enf Status	Activity Status	Year Deleted
KLEBERG	TCEQ	WPD	MSW	CITY OF KINGSVILLE LANDFILL	MSW00235B	1.7 MILES SE OF KINGSVILLE 1.5 MILES N OF INTERSECTION FM 2619 AND FM 1118	27.44583	-97.82	MW-28: BARIUM; MW-13, 28: ARSENIC; MW-28: VOCS (BENZENE; ETHYLBENZENE)		6C	2013
KLEBERG	TCEQ	WSD	PDW	CITY OF KINGSVILLE	G1370001B	14-WEST KENEDY ST	27.512475	-97.88345	PERCHLORATE	Z	6C	2002
KLEBERG	TCEQ	WSD	PDW	CITY OF KINGSVILLE	G1370001D	19-6TH & LEG ST	27.5188	-97.868108	PERCHLORATE	Z	6C	2002
KNOX	TCEQ	WAD	GPAT	TDA PESTICIDE SURVEY	2134547	WELL NO 21-34-547 (SAMPLE 4761-91-025) "KNOX 4"	33.439167	-99.805556	PROMETON	2D	6C	2006
KNOX	TCEQ	WAD	GPAT	TDA PESTICIDE SURVEY	2134854	WELL NO 21-34-854 (SAMPLE 0686-91-019) "KNOX 59"	33.407778	-99.821667	PROMETON	2D	6C	2006
KNOX	TCEQ	WAD	GPAT	TDA PESTICIDE SURVEY	2134647	WELL NO 21-34-647 (SAMPLE 4761-91-026) "KNOX 55"	33.457222	-99.789722	PROMETON	2D	6C	2006
KNOX	TCEQ	WAD	GPAT	TDA PESTICIDE SURVEY	2134548	WELL NO 21-34-548 (SAMPLE 4761-91-027) "KNOX 43"	33.442499	99.818333	PROPAZINE, ATRAZINE	2D	6C	2006
KNOX	TCEQ	WAD	GPAT	TDA PESTICIDE SURVEY	2134549	WELL NO 21-34-549 (SAMPLE 4761-91-044) "KNOX 58"	33.453333	-99.813056	ATRAZINE	2D	6C	2006
KNOX	TCEQ	WAD	GPAT	TDA PESTICIDE SURVEY	2134522	WELL NO 21-34-522 (SAMPLES REP 1 & REP 2) "KNOX 1"	33.436389	-99.813056	PROMETON	2D	6C	2006
KNOX	TCEQ	WAD	GPAT	TDA PESTICIDE SURVEY	2134403	WELL NO 21-34-403 (SAMPLE 4761-91-037) "KNOX 52"	33.444444	-99.834722	PROMETON	2D	6C	2006
KNOX	TCEQ	WAD	GPAT	TDA PESTICIDE SURVEY	2134225	WELL NO 21-34-225 (SAMPLES	33.473056	-99.811944	PROMETON	2D	6C	2006
KNOX	TCEQ	WAD	GPAT	TDA PESTICIDE SURVEY	2134220	REP 1 & REP 2) "KNOX 5" WELL NO 21-34-220 (SAMPLES	33.470278	-99.833611	PROMETON	2D	6C	2006
KNOX	TCEQ	WAD	GPAT	TDA PESTICIDE SURVEY	2134213	REP 1 & REP 2) "KNOX 21" WELL NO 21-34-213 (SAMPLE	33.467778	-99.820278	PROMETON	2D	6C	2006
KNOX	TCEQ	WAD	GPAT	TDA PESTICIDE SURVEY	2134516	4761-91-005) "KNOX 35" WELL NO 21-34-516 (SAMPLE	33.436388	99.813055	PROMETON	2D	6C	2006
KNOX	TCEQ	WAD	GPAT	TDA PESTICIDE SURVEY	2134104	4761-91-012) "KNOX 41" WELL NO 21-34-104 (SAMPLES	33.469999	99.836666	ATRAZINE	2D	6C	2005
KNOX	TCEQ	WAD	GPAT	TDA PESTICIDE SURVEY	2134102	REP 1 & REP 2) "KNOX 7" WELL NO 21-34-102 (SAMPLE	33.47	-99.842778	PROMETON	2D	6C	2006
KNOX	TCEQ	WAD	GPAT	TDA PESTICIDE SURVEY	2134550	4761-91-030) "KNOX 36" WELL NO 21-34-550 (SAMPLE	33.456111	-99.8225	PROMETON	2D	6C	2006
KNOX	TCEQ	WAD	GPAT	TDA PESTICIDE SURVEY	2134402	4761-91-043) "KNOX 64" WELL NO 21-34-402 (SAMPLE 4761-91-038) "KNOX 53"	33.445	-99.834722	PROMETON	2D	6C	2006
LAMAR	TCEQ	WPD	MSW	PARIS LANDFILL	MSW01454B	4.4 MILES N OF PARIS TEXAS CITY LIMITS ON US HIGHWAY 271	33.78	-95.56	MW-13: VOCS (1,2- DICHLOROETHYLENE)	2B	6C	2007
LAMAR	TCEQ	WPD	MSW	PARIS LANDFILL (PRE- SUBTITLE D AND SUBTITLE D)	MSW01454B	4.4 MI N OF PARIS CITY LIMITS ON US HWY 271 33900 CR, POWDERLY 75473	33.7755	-95.535	MW-12, 24: VOCS (1,1- DICHLOROETHANE)	2B	6C	2014
LAMB	TCEQ	WAD	GPAT	HIGH PLAINS UWCD NO 1 SAMPLING PROGRAM	1054205	WELL NO 10-54-205 (SAMPLE 279-3-8)	34.234722	-102.314167		1D,1B	6C	2006
LAMB	TCEQ	WSD	PDW	CITY OF EARTH	G1400002B	2 - 3RD /DATE	34.236857	-102.406579	ETHYLENE DIBROMIDE	2C	6C	2013
LAMB	TCEQ	WSD	PDW	CITY OF EARTH	G1400002B	2-3RD & DATE	34.236875	-102.406525	CARBON TETRACHLORIDE		6C	2000
LAMB LAVACA	TCEQ RRC	WSD OIL & GAS	PDW	CITY OF EARTH AEP GAS MARKETING LP	1400002 OCP#1055	FRANKS #1 FIELD	34.237014 29.12	-102.406531 -96.98	CARBON TETRACHLORIDE BTEX	0	6C 6C	1999 2013
LAVACA	RRC	OIL & GAS		ENERGY TRANSFER COMPANY	OCP#1253	DEHYDRATOR DAGG 1 FIELD DEHYDRATOR	29.13	-96.99	BTEX	0	6C	2015
LAVACA	TCEQ	WSD	PDW	(FORMERLY HPL/AEP/ENRON) CITY OF HALLETTSVILLE	G1430001D	8-NORTH RIDGE ST	29.4524993	-96.936386108	BENZENE	z	6C	2005
LIBERTY	TCEQ	REM	VC/VCP	ALLIED TUBE & CONDUIT,	247	FM 3361, LIBERTY	9 30.1844	-94.7991	TPH, LEAD, METALS, PCBS	0	6D	2000
LIBERTY	TCEQ	WSD	PDW	LIBERTY FACILITY RIVERBOAT BEND TRAILER	G1460088?	? OF 3 WELLS	30.096438	-94.832865	BROMACIL	2D	6C	2002
LIMESTON	RRC	OIL & GAS	5	PARK ARCO OIL AND GAS INC	OCP#1137	TEAGUE COMPRESSOR	31.546	-96.581	BTEX	0	6C	2007
E LIMESTON	TCEQ	WPD	MSW	MEXIA LANDFILL	MSW01558A	STATION SW OF MEXIA W ADJACENT	31.61	-96.5		2B	6C	2008
E	1022					TO COUNTY ROAD 460 1.2 MILE E SE STATE HIGHWAY 14 AND FM 2705	51.01	20.0		20	00	2000
LIPSCOMB	RRC	OIL & GAS		NORTHERN NATURAL GAS	OCP#3106	LIPSCOMB COMPRESSOR STATION NO 1	33.33	-100.53	BTEX, TPH	0	6C	2013

County	Agency	Division	Section	File Name	File Number	Location	Lat	Long	Contamination Description	Enf Status	Activity Status	Year Deleted
LIVE OAK	RRC	OIL & GAS	02	FORMER NUECES RIVER GAS PROCESSING PLANT	OCP#1133	BP FORMERLY ARCO OIL & GAS CO.	28.3411	-98.1225	TPH, BTEX, PSH	0	6C	2016
LIVE OAK	RRC	OIL & GAS	02	GEORGE WEST SCRUBBER STATION	OCP#4397	ENERGY TRANSFER COMPANY	28.3403	-98.123	TPH, BTEX	0	6C	2016
LIVE OAK	TCEQ	WSD	PDW	CHOKE CANYON WATER SYSTEM	1490025		28.443611	-98.508057	BENZENE, BROMOMETHANE, BUTANE, CHLOROETHANE, INDANS, HYDROCARBONS C11-C24 (20 PKS), ISOBUTANE, PENTANE, PROPANE, TOLUENE		6C	1999
LIVE OAK	TCEQ	WSD	PDW	CHOKE CANYON WATER SYSTEM	G1490025C	WOODWARD /E OF HWY 72	28.4458332 06	-98.39805603	BENZENE, BROMOMETHANE, BUTANE, CHLOROMETHANE, INDANS, HYDROCARBONS C11-C24 (20 PKS), ISOBUTANE, PENTANE, PROPANE, TOLUENE		6E	2000
LLANO	TCEQ	WSD	PDW	VILLAGE AT KINGSLAND, THE	1500100	WELL 2 (G1500100B) - AT THE FIRE STATION W. OF INTERSECTION OF HWYS 2900 AND 1431	30.659166	-98.445	TRICHLOROETHENE, TETRACHLOROETHENE, CIS 1,2- DICHLOROETHENE	3B	6E	1998
LLANO	TCEQ	WSD	PDW	VILLAGE AT KINGSLAND, THE	G1500100B	2	30.6591663 36	-98.444725037	TRICHLOROETHENE, TETRACHLOROETHENE, CIS 1,2- DICHLOROETHENE		6D	2000
LOVING	RRC	OIL & GAS	8	OASIS PIPELINE CO		TEXACO DAM	31.85	-103.58	DPH IN GW	0	6C	2002
LUBBOCK	RRC	OIL & GAS		CITY OF LUBBOCK	8A-0690	1 MILE NORTH OF LUBBOCK	33.599	-101.845	NACL	2	6C	1998
LUBBOCK	TCEQ	REM	SSDAP	COUNTY ROAD 2850 AND COUNTY ROAD 6540 GROUND WATER (CABANISS RENTALS)	FILED BY SITE NAME	5405 E COUNTY ROAD 6540	33.600372	-101.755358	1,1-DICHLOROETHENE	1A&B, 2C, 5A	6C	2010
LUBBOCK	TCEQ	WAD	GPAT	COOP TNRCC/TWDB	2326611	WELL NO 23-26-611 (SAMPLE NO 2326611) (2326611)[CITY OF LUBBOCK /LAS, #5]	33.562222	-101.782778	ATRAZINE	1B	6C	2006
LUBBOCK	TCEQ	WAD	GPAT	HIGH PLAINS UWCD NO 1 SAMPLING PROGRAM	2327904	WELL NO 23-27-904 (SAMPLE 303-1-3)	33.531944	-101.649444	DIURON	1D,1B	6C	2006
LUBBOCK	TCEQ	WSD	PDW	114TH STREET MOBILE HOME PARK	1520067		33.491513	-101.859229	TETRACHLOROETHENE		6C	1999
LUBBOCK	TCEQ	WSD	PDW	114TH STREET MOBILE HOME PARK	G1520067A	1-CENTER OF MHP	33.4913902 28	-101.85888672	TETRACHLOROETHENE		6C	2000
LUBBOCK	TCEQ	WSD	PDW	BIG Q MOBILE HOME ESTATES	G1520009?	MULTIPLE WELL LOCATIONS	33.510834	-101.856667	PROMETON	2D	6C	2003
LUBBOCK	TCEQ	WSD	PDW	CABANISS RENTALS	G1520257B	WELL 2	33.6002	-101.7543	1,1-DICHLOROETHENE	2C	6C	2007
LUBBOCK	TCEQ	WSD	PDW	CENTRAL FREIGHT LINES	G1520231A	1-NE SIDE AT TERMINAL	33.5184555 56	-101.8359	PROMETON	Z	6C	2001
LUBBOCK	TCEQ	WSD	PDW	CITY OF SHALLOWATER	G1520003A	1-7TH & TEXAS	33.6883316 04	-101.99500275	1,2 DICHLOROETHANE, ETHYLENEDIBROMIDE		6E	2000
LUBBOCK	TCEQ	WSD	PDW	CITY OF SHALLOWATER	1520003	WELL 1 (G1520003A) - 7TH AND TEXAS, WELL 2 (G1520003B) - E COMMUNIT Y C, WELL 4 (G1520003D) - W END 0F 9TH	33.68837	-101.995557	1,2 DICHLOROETHANE, ETHYLENEDIBROMIDE	2C	6E	1998
LUBBOCK	TCEQ	WSD	PDW	COUNTRY SQUIRE MHP 1	G1520142B	EP002 W/WELL 2-SE OF MHP	33.475375	-101.84897778	BROMACIL	2D	6C	2002
LUBBOCK	TCEQ	WSD	PDW	COUNTRY SQUIRE MHP 1	G1520142B	WELL 2-SE OF MHP	33.475375	-101.84897778	1,2-DICHLOROBENZENE	2C	6C	2007
LUBBOCK	TCEQ	WSD	PDW	FORT JACKSON MOBILE ESTATES	G1520064A	1-SE CORNER OF MHP	33.4884414 67	-101.87067413	BROMACIL, PROMETON	2C	6C	2000
LUBBOCK	TCEQ	WSD	PDW	FRANKLIN ESTATES SOUTH	G1520080H	7-SOUTH OF MHP	33.6176972 22	-101.76176389	TETRACHLOROETHENE		6C	2000
LUBBOCK LUBBOCK	TCEQ TCEQ	WSD WSD	PDW PDW	FRANKLIN ESTATES SOUTH FRANKLIN ESTATES SOUTH	1520080 G1520080B	1-S OF RAYNOE DOOR CO	33.616882 33.6168861 39	-101.768182 -101.76815796	TETRACHLOROETHENE PROMETON	2D	6C 6C	1999 2000
LUBBOCK	TCEQ	WSD	PDW	IDALOU CITY OF	G1520001D	4-W6TH & HICKORY	39 33.6627006 53	-101.69164276	1,1-DICHLOROETHENE, 1,1,1-TRICHLOROETHANE, TRICHLOROETHENE	Z	6E	1995
LUBBOCK	TCEQ	WSD	PDW	KELSO WATER SYSTEM INC 3	G1520080E	4-OPPOSITE OSBURN HOUSE	33.6193199 16	-101.76405334	TETRACHLOROETHENE	2D	6C	2004

County	Agency	Division	Section	File Name	File Number	Location	Lat	Long	Contamination Description	Enf Status	Activity Status	Year Deleted
LUBBOCK	TCEQ	WSD	PDW	KELSO WATER SYSTEM INC 3	G1520080C	3-IN ALLEY	33.6189842	-101.76473236	TETRACHLOROETHENE	2D	6C	2004
LUBBOCK	TCEQ	WSD	PDW	LIBERTY CO-OP GIN	1520111	WELL 1 (G1520111A) - 280 FT S OF FM 1294; 4 MILES E OF I- 27; S OF GIN OFFICE IN LIBERTY	22 33.693054	-101.764999	BTEX	2C	6E	1998
LUBBOCK	TCEQ	WSD	PDW	LIBERTY CO-OP GIN	G1520111A	1	33.6930541 99	-101.76499939	BTEX		6D	2000
LUBBOCK	TCEQ	WSD	PDW	MANAGED CARE CENTER FOR ADDICTIVE AND OT	G1520241A	1 - 150' N OF KITCHEN	33.617168	-102.009888	TRICHLOROETHYLENE	2C	6C	2013
LUBBOCK	TCEQ	WSD	PDW	ADDICTIVE AND OT MANAGED CARE CENTER FOR ADDICTIVE AND OT	G1520241B	2 -150' W OF 1	33.616901	-102.011002	TRICHLOROETHYLENE	2C	6C	2013
LUBBOCK	TCEQ	WSD	PDW	STAHL NO 1	G1520116A	1-CENTER OF AREA SERVED	33.5905265 81	-101.75131989	TETRACHLOROETHENE	х	6D	2003
LUBBOCK	TCEQ	WSD	PDW	STAHL NO 1	1520116		81 33.590526	-101.751319	TETRACHLOROETHENE		6C	1999
LUBBOCK	TCEQ	WSD	PDW	TAYLORS PETROLEUM CO 61	G1520229A	1 - SE CORNER OF PROPERTY	33.4765277 78	-101.84536458	BENZENE	2C	6C	2007
LUBBOCK	TCEQ	WSD	PDW	TERRELLS MOBILE HOME PARK	G1520192?	MULTIPLE WELL LOCATIONS	33.518606	-101.832656	BROMACIL	Z	6C	2003
LUBBOCK	TCEQ	WSD	PDW	TEXIN ENTERPRISES WATER SYSTEM	G1520211A	1-W SIDE OF SUBDIVISION	33.4946517 94	-101.73590851	MTBE	2D	6C	2003
LYNN	TCEQ	WAD	GPAT	TDA PESTICIDE SURVEY	2456601	WELL NO 24-56-601 (SAMPLES REP 1, REP 2) "LYNN 1"	33.169444	-102.040833	PICLORAM	2D	6C	2006
LYNN	TCEQ	WSD	PDW	CITY OF NEW HOME	G1530004A	1-300FT N OF PUMP STATION	33.3257484 44	-101.91034698	BENZENE	Z	6C	2005
LYNN	TCEQ	WSD	PDW	CITY OF NEW HOME	G1530004B	2-N END OF PS YARD	33.3250808 72	-101.9105835	BENZENE	Z	6C	2005
LYNN	TCEQ	WSD	PDW	CITY OF WILSON	1530003	WELL 4 (G1530003C) - SW OF WELLHAUSE N AVE. & NW OF HWY 440, WELL 7 (G1530003F) - NW OF HWY 440 AT SW EDGE OF CITY OF WILSON	33.31857	-101.723789	CARBONTETRACHLORIDE	2C	6E	1998
LYNN	TCEQ	WSD	PDW	CITY OF WILSON	G1530003C	4-NORTH OF GIN YARD	33.31857	-101.723789	CARBONTETRACHLORIDE		6E	2000
LYNN	TCEQ	WSD	PDW	CITY OF WILSON	1530003		33.31857	-101.723789	CARBONTETRACHLORIDE		6E	1999
MADISON MARTIN	RRC RRC	OIL & GAS OIL & GAS	03 8	MADISONVILLE STATION PERM BASIN UNDERGR WATER	OCP#4063 08-3168	CHEVRON PIPELINE COMPANY 5 MILES SE OF TARZAN	30.9767 32.25211	-95.8539 -101.915885	BENZENE NACL	0 1C	6C 6C	2016 1998
MARTIN	TCEQ	WAD	GPAT	DIST COMPL PERMIAN BASIN (MARTIN CO)	2841201	WELL NO 28-41-201 (SAMPLE	32.33	-101.6891	HEPTACHLOR EPOXIDE	1D,1B	6C	2017
MARTIN	TCEQ	WAD	GPAT	UWCD SAMPLING PROGRAM	2835701	GW 01919) WELL NO 28-35-701 (NO	32.383056	-101.728333	TRICLOPYR, ARSENIC	2D	6C	2006
MARTIN	TCEQ	WAD	GPAT	TDA PESTICIDE SURVEY	2000701	SAMPLE NO GIVEN) "MARTIN 3" KNOTT AREA #2; 10 WELLS IN	32.387	-101.8438	ARSENIC	2D	6C	2017
WARTIN	ICEQ	WAD				MARTIN COUNTY (28-34-701; 28-35-503, 504, 505, 804, 813, & 814; 28-42-301; 28-43- 202 & 203)	32.307	-101.0430	AKSENIO	20	00	2017
MARTIN	TCEQ	WSD	PDW	GRADY INDEPENDENT SCHOOL DISTRICT	1590007	LENORAH	32.308873	-101.929251	MTBE		6C	1999
MARTIN	TCEQ	WSD	PDW	GRADY INDEPENDENT SCHOOL DISTRICT	G1590007A	A-1	32.3086361 11	-101.92917778	MTBE		6C	2000
MATAGOR DA	RRC	OIL & GAS	3	ANDERSON COMPLAINT	3-5805	1.5 MILES SOUTH OF CLEMVILLE	28.974	-96.143	SODIUM CHLORIDE	1C	6C	2006
MATAGOR	RRC	OIL & GAS	3	HENRY SEIFERT COMPLAINT	3-4782	7 MILES NW OF MARKHAM	29.031	-96.147	NACL, TDS	1C	6C	2006
MATAGOR DA	TCEQ	WSD	PDW	CITY OF BAY CITY	G1610001F	10 - GRACE ST /MOORE AVE	28.992349	-95.977799	BENZENE	2C	6C	2016
MAVERICK	TCEQ	REM	VC/IOP	RANCHO MERCADO GROCERY STORE	66	2323 MAIN STREET, EAGLE PASS	28.70917	-100.48306	BTEX	0	6D	2000
MCLENNAN	TCEQ	REM	CA	MAACO AUTO PAINTING & BODYWORK	66190	1010 FRANKLIN AVE, WACO	31.5516153	-97.1358035		2A	6C	2017
MCLENNAN	TCEQ	REM	VC	1212 LASALLE AVENUE	2378	1212 LASALLE AVENUE, WACO	31.32025	-98.07073	VOCS, VOCS,CHLORINATED	OB	6C	2015
MCLENNAN	TCEQ	REM	VC	WACO RIVERFRONT PROPERTY	2818	414 S UNIVERSITY PARKS DR, WACO	31.5576169 3	-97.12421044	SOLVENTS, PESTICIDES METALS	OB	6C	2017
MCLENNAN	TCEQ	REM	VC/VCP	19.58 ACRE TRACT, BLOCKER ADDITION	573	UNIVERSITY PARKS DR. AND LASALLE AVENUE, WACO	3 31.5	-97.125	METHANE	0	6C	2000

MCLENNAN TCEQ REM VC/VCP MARATHON POWER 839 8301 IMPERIAL DRIVE, WACO 31.49167 -97.20833 METALS, VOCS, SVOCS MCLENNAN TCEQ REM VC/VCP PACKLESS METAL HOSE, INC 8401 IMPERIAL DRIVE, WACO 31.49164 -97.20833 METALS, VOCS, SVOCS CO MCLENNAN TCEQ REM VC/VCP Y-INN BBO 685 155 NORTH LEAGUE RANCH 31.630253 -97.02653 TPHADEX TCEQ MCLENNAN TCEQ WPD MSW LACY-LAKEVIEW RECVCIME MSW0164A 0.6 MILES SOUTH AND SE DEVIDE 31.60255 -97.02653 TPHADEX TCEQ MEDINA RRC OIL & GAS MIDLAND SUBTITLE D AND SUBTITLE D OCP#3431 SOUTH LITUE STATION 29.21 -98.84 LNAPL CO MIDLAND RRC OIL & GAS 8 ADA OLIVAS COMPLAINT 8-4515 OCP#108 SOUTH AND SEXT 32.01361 -102.02189 TCHUE OIL IN GW 11 MIDLAND RRC OIL & GAS 8 ADA OLIVAS COMPLAINT 8-4515 31.6235 </th <th>0 6D 6C 0 6C 0 6C 0 6C</th> <th>2000 2000 2001</th>	0 6D 6C 0 6C 0 6C 0 6C	2000 2000 2001
MCLENNAN TCEQ REM VC/VCP MARATHON POWER (EHNOLOGIES) 839 8301 IMPERIAL DRIVE, WACO 31.49167 -97.20833 METALS, VOCS, SVOCS MCLENNAN TCEQ REM VC/VCP PACKLESS METAL HOSE, INC ALSS METAL HOSE, INC MCLENNAN 4801 IMPERIAL DRIVE, WACO 31.491647 -97.20833 METALS, VOCS, SVOCS THAS 0 MCLENNAN TCEQ REM VC/VCP PACKLESS METAL HOSE, INC ALSS METAL HOSE, INC ALSS METAL HOSE, INC AND DISPOSAL FACILITY (PRE- SUBTITLE D AND SUBTITLE D SUBTITLE STATION 29.21 -98.84 LNAPL CD MIDLAND RRC OL& GAS ADA OLIVAS COMPLAINT 8-4515 SOUTH AND EAST 32.01361 -102.0175 THH CD MIDLAND MIDLAND RRC OL& GAS 8 ADA OLIVAS COMPLAINT 8-4515 SUDIA TON MONTORING 31.60256 -102.020189 CRUDE OIL IN GW TH	06 06 06 06 0	2000
MCLENNAN TCEQ REM VC/VCP Y-INB BO 685 155 NORTH LEAGUE RANCH ROAD, WACO 31.630253 -97.022653 TPH/BTEX C MCLENNAN TCEQ WPD MSW LACY-LAKEVIEW RECYCLING AND DISPOSAL FACILITY (PR- SUBTITLE D AND SUBTITLE D) MSW01646A 0.6 MILES SOUTH AND SE OF HIGHWAY 84 AND SELBY LANE 31.605556 -97.056944 LNAPL C MEDINA RRC OIL & GAS KOCH MIDSTREAM SERVICES MIDLAND TANK FARM OCP#3431 SOUTH LYTLE STATION 29.21 -98.84 LNAPL C MIDLAND RRC OIL & GAS S ADA OLIVAS COMPLAINT 8-4515 MIDLAND FENVERIONNENTAL REMEDIATION (FORMERLY UNOCAL) 32.01201 -102.020189 CRUDE OIL IN GW 1 MIDLAND RRC OIL & GAS 8 ADA OLIVAS COMPLAINT 8-4515 MIDLAND FENELP, 3 MILES EAST OF MIDLAND 32.012068 -101.032397 HC IN GW, MONITORING C MIDLAND RRC OIL & GAS 08 PLAINS MARKETING LP OCP#1075 3 MILES EAST OF MIDLAND 32.044 -103.12 TPH, BENZENE C MIDLAN	0 6C	
MCLENNANTCEQWPDMSWLACY-LAKEVIEW RECYCLING AND DISPOSAL FACILITY (PRE- SUBTTLE D AND SUBTITLE D)MSW01646A0.6 MILES SOUTH AND SE OF INTERSCTION OF US31.605556-97.056944MEDINA MIDLANDRRCOIL & GASKOCH MIDSTREAM SERVICES MIDLAND TANK FARMOCP#1098CHEVRON ENVIRONMENTAL REMEDIATION (FORMERLY UNOCAL)29.21-98.84LNAPLOCMIDLAND MIDLANDRRCOIL & GAS8ADA OLIVAS COMPLAINT DORA ROBERTS 6" SITEOCP#1098CHEVRON ENVIRONMENTAL REMEDIATION (FORMERLY UNOCAL)32.01361-102.02175TPHCMIDLAND MIDLAND MIDLAND RRCOIL & GAS8ADA OLIVAS COMPLAINT DORA ROBERTS 6" SITE8-4515MIDLAND EAST OCP#428232.02078-102.020189CRUDE OIL IN GW11MIDLAND MIDLAND RRCOIL & GAS8PLAINS MARKETING LP OCP#10SOCP#4282PLAINS PIPELINE LP. PLAINS PIPELINE LP.31.8235-102.02048TPH, BENZENE OCP#10SCMIDLAND MIDLAND RRCOIL & GAS08PLAINS MARKETING LP OCP#10SOCP#10S31.012 SAMRETING TPHTPH, BENZENE OCP#17523.012068-101.032377HC IN GW 32.012.02420MIDLAND MIDLAND RRCOIL & GAS08PLAINS MARKETING LP OCP#10SOCP#10S32.017-102.09784662DICHLOROFORM, CARBONTETRAMIDLAND MIDLAND MIDLANDTCEQENFRED SNAPPER REAMERS395082700 WEST FRANCIS, MIDLAND TEXAS NEW MEXICO PIPE LINE TEXAS NEW MEXICO PIPE LINE TEXAS NEW MEXICO PIPE L		2001
MEDINA MIDLAND RRC OIL & GAS SUBTILE D AND SUBTILE D SUBTILE D AND SUBTILE D NOCH MIDSTREAM SERVICES MIDLAND TANK FARM OCP#3431 OCP#3431 SOUTH LYTLE STATION 29.21 -98.84 LNAPL OC MIDLAND RRC OL & GAS SOUTH LYTLE STATION 29.21 -98.84 LNAPL OC MIDLAND RRC OL & GAS 8 ADA OLIVAS COMPLAINT 8-4515 MIDLAND EAST 32.02078 -102.020189 CRUDE OIL IN GW 1 MIDLAND RRC OIL & GAS 8 DORA ROBERTS 6" SITE OCP#4282 PLAINS PIPELINE L.P. 31.8235 -102.020189 CRUDE OIL IN GW 1 MIDLAND RRC OIL & GAS 8 MIDLAND FARM- OCP#4282 PLAINS PIPELINE L.P. 31.8235 -102.020189 CRUDE OIL IN GW 1 MIDLAND RRC OIL & GAS 8 MIDLAND FARM- OCP#4282 PLAINS PIPELINE L.P. 31.8235 -102.020189 FNH SCN CRUDE OIL IN GW 1 MIDLAND RRC OIL & GAS 8 PLAINS MARKETING L.P OCP#1978 SILESE FAST OF MIDLAND 32.010 -101.032397 HC IN GW, MONITORING CRUDE OIL IN GW 1 MIDLAND RRC OIL & GAS 8 SHELL FIPELINE L.P OCP#1978 SILESE	6C	
MIDLAND RRC Q&G MIDLAND TANK FARM QCP#1098 CHEVRON ENVIRONMENTAL REMEDIATION (FORMERLY UNOCAL) 32.01361 -102.0175 TPH C MIDLAND RRC OIL & GAS 8 ADA OLIVAS COMPLAINT 8-4515 MIDLAND EAST 32.02078 -102.020189 CRUDE OIL IN GW 1 MIDLAND RRC OIL & GAS 8 DORA ROBERTS 6" SITE OCP#4282 PLAINS PIPELINE L.P. 31.823 -102.2529 TPH, BENZENE, PSH C MIDLAND RRC OIL & GAS 8 MIDLAND TANK FARM- CHEVRON 3 3MILES EAST OF MIDLAND 32.012068 -101.032397 HC IN GW, MONITORING C MIDLAND RRC OIL & GAS 8 PLAINS MARKETING LP OCP#175 3 MILES EAST OF MIDLAND 32.01 -102.024 PSH IN GW 22 MIDLAND RRC OIL & GAS 8 SHELL PIPELINE LP OCP#1277 PLAINS MARKETING 32.001 -102.024 PSH IN GW 22 MIDLAND RCC OIL & GAS 8 SHELL PIPELINE LP OCP#1277		2015
MIDLAND RRC OIL & GAS 8 ADA OLIVAS COMPLAINT 8-4515 MIDLAND EAST 32.02078 -102.020189 CRUDE OIL IN GW 11 MIDLAND RRC OIL & GAS 8 DORA ROBERTS 6" SITE OCP#4282 PLAINS PIPELINE L.P. 31.8235 -102.020189 CRUDE OIL IN GW 11 MIDLAND RRC OIL & GAS 8 DORA ROBERTS 6" SITE OCP#4282 PLAINS PIPELINE L.P. 31.8235 -102.02189 CRUDE OIL IN GW 11 MIDLAND RRC OIL & GAS 8 MIDLAND TANK FARM- 3 MILES EAST OF MIDLAND 32.012068 -101.032397 HC IN GW, MONITORING CD MIDLAND RRC OIL & GAS 08 PLAINS MARKETING LP OCP#1983 FLOYD STATION 32.44 -103.12 TPH, BENZENE CM MIDLAND RRC OIL & GAS 08 SHEL PIPELINE LP OCP#1075 3 MILES EAST OF MIDLAND 32.0525 -102.0453 TPH 10 MIDLAND RRC OIL & GAS 08 TODD ROAD LEAK OCP#1077 PLAINS MARKETING 32.0525 -102.0453 TPH 12 CRULOROCTHANE, CRUCROTHONE<	0 6C	2013
MIDLAND MIDLAND MIDLANDRRCOIL & GAS08DORA ROBERTS 6" SITE MIDLAND TANK FARM- CHEVRONOCP#4282 APLAINS PIPELINE L.P. A31.8235 32.012068-102.2529 -101.032397TPH, BENZENE, PSH HC IN GW, MONITORINGOCPMIDLAND MIDLANDRRCOIL & GAS8MIDLAND TANK FARM- CHEVRONOCP#1983 OCP#1075FLOYD STATION A MILES EAST OF MIDLAND32.44 32.001-103.12 -102.024TPH, BENZENE, PSH HC IN GW, MONITORINGOCPMIDLAND MIDLAND RRCOIL & GAS8SHELL PIPELINE LP DOD ROAD LEAK SITE/KNIFFEN ESTATESOCP#1975 OCP#12773 MILES EAST OF MIDLAND PLAINS MARKETING OCP#127732.001 -102.024-102.024 -102.0453PSH IN GW PSH IN GW21 -102.0453MIDLAND MIDLANDRRCOIL & GAS08SHELL PIPELINE LP OCP#1277OCP#1277 PLAINS MARKETING PLAINS MARKETING (FORMERLY LINK) ORIGINALLY TEXAS NEW MEXICO PIPE LINE-102.0978462 -102.0453DICHLOROETHANE, CHLOROFORM, CARBONTETRA21 -102.0978462MIDLAND MIDLANDTCEQREMCA3-B RATTLESNAKE (WICKETT) -600 BLOCK WEST WALL STREET36030 -15641ST & MONAHANS, WICKETT -102.07846-103.007018 -102.07846VOLATILES -102.0784631.997768 -102.07846-102.07846 -102.07846VOLATILES -102.0784631.997768 -102.07846-102.043456CHLORINATED SOLVENTSOCPMIDLANDTCEQREMVC/VCPSMITH INTERNATIONAL /DRILCO COMPLEX4333100 GARDEN CITY HIGHWAY, 	0 6C	2017
MIDLAND RRC OIL & GAS 8 MIDLAND TANK FARM- CHEVRON 3 MILES EAST OF MIDLAND 32.012068 -101.032397 HC IN GW, MONITORING C MIDLAND RRC OIL & GAS 08 PLAINS MARKETING LP OCP#1983 FLOYD STATION 32.44 -103.12 TPH, BENZENE TPH, BENZENE C MIDLAND RRC OIL & GAS 8 SHELL PIPELINE LP OCP#1075 3 MILES EAST OF MIDLAND 32.001 -102.024 PSH IN GW 22 MIDLAND RRC OIL & GAS 8 SHELL PIPELINE LP OCP#1075 3 MILES EAST OF MIDLAND 32.001 -102.024 PSH IN GW 22 MIDLAND RRC OIL & GAS 8 TODD ROAD LEAK OCP#1277 PLAINS MARKETING 32.0525 -102.0453 TPH 14 MIDLAND TCEQ ENF RED SNAPPER REAMERS 39508 2700 WEST FRANCIS, MIDLAND 31.9769569 -102.09784662 DICHLOROETHANE, CHLOROFORM,	1C 6C	2004
MIDLAND MIDLAND MIDLAND RCCHE VRONCHE VRON32.44-103.12TPH, BENZENE 	0 6C	2016
MIDLAND RRC OIL & GAS 8 SHELL PIPELINE LP OCP#1075 3 MILES EAST OF MIDLAND 32.001 -102.024 PSH IN GW 21 MIDLAND RRC OIL & GAS 08 TODD ROAD LEAK OCP#1075 3 MILES EAST OF MIDLAND 32.001 -102.024 PSH IN GW 21 MIDLAND RRC OIL & GAS 08 TODD ROAD LEAK OCP#1277 PLAINS MARKETING 32.0525 -102.0453 TPH 14 MIDLAND TCEQ ENF RED SNAPPER REAMERS 39508 2700 WEST FRANCIS, MIDLAND 31.9769569 -102.09784662 DICHLOROETHANE, CHLOROFORM,	0 6C	2002
MIDLAND RRC OIL & GAS 08 TODD ROAD LEAK SITE/KNIFFEN ESTATES OCP#1277 PLAINS MARKETING (FORMERLY LINK) ORIGINALLY TEXAS NEW MEXICO PIPE LINE 32.0525 -102.0453 TPH 14 MIDLAND TCEQ ENF RED SNAPPER REAMERS 39508 2700 WEST FRANCIS, MIDLAND 31.9769569 -102.09784662 DICHLOROETHANE, CHLOROFORM, CARBONTETRA 200 MIDLAND TCEQ REM CA 3-B RATTLESNAKE (WICKETT) 36030 1ST & MONAHANS, WICKETT 31.563594 -103.007018 VOLATILES 33 MIDLAND TCEQ REM CA WAL MART, 96704 T1954 I-20/RANKIN HWY, MIDLAND 31.974889 -102.070358 TPH, BTEX, METALS 00 MIDLAND TCEQ REM VC 600 BLOCK WEST WALL STREET 2564 600 BLOCK WEST WALL 31.97768 -102.073466 VOCS, TPH 00 MIDLAND TCEQ REM VC/VCP SMITH INTERNATIONAL 433 3100 GARDEN CITY HIGHWAY, 31.983586 -102.043456 CHLORINATED SOLVENTS	0 6C	2014
MIDLAND TCEQ ENF RED SNAPPER REAMERS 39508 2700 WEST FRANCIS, MIDLAND 31.9769569 -102.09784662 DICHLOROETHANE, CHLOROFORM, CHLOROFORM, CARBONTETRA 21 MIDLAND TCEQ REM CA 3-B RATTLESNAKE (WICKETT) 36030 15T & MONAHANS, WICKETT 31.563594 -103.007018 VOLATILES 33 31 76 CARBONTETRA 31	2D 6C 1C 6C	2004 2016
MIDLAND TCEQ ENF RED SNAPPER REAMERS 39508 2700 WEST FRANCIS, MIDLAND 31.9769569 -102.09784662 DICHLOROETHANE, CLOROFORM, CALOROFORM, CARBONTETRA 21 MIDLAND TCEQ REM CA 3-B RATTLESNAKE (WICKETT) 36030 1ST & MONAHANS, WICKETT 31.563594 -103.007018 VOLATILES 3 MIDLAND TCEQ REM CA WAL MART, 96704 T1954 I-20/RANKIN HWY, MIDLAND 31.974889 -102.070358 TPH, BTEX, METALS 0. MIDLAND TCEQ REM VC 600 BLOCK WEST WALL STREET 2564 600 BLOCK WEST WALL 31.997768 -102.073466 VOCS, TPH 0 MIDLAND TCEQ REM VC/VCP SMITH INTERNATIONAL 433 3100 GARDEN CITY HIGHWAY, 31.983586 -102.043456 CHLORINATED SOLVENTS CR		2010
MIDLAND TCEQ REM CA 3-B RATTLESNAKE (WICKETT) 36030 1ST & MONAHANS, WICKETT 31.563594 -103.007018 VOLATILES 33 MIDLAND TCEQ REM CA WAL MART, 96704 T1954 I-20/RANKIN HWY, MIDLAND 31.974889 -102.070358 TPH, BTEX, METALS 04 MIDLAND TCEQ REM VC 600 BLOCK WEST WALL STREET 2564 600 BLOCK WEST WALL 31.997768 -102.07846 VOCS, TPH 04 MIDLAND TCEQ REM VC/VCP SMITH INTERNATIONAL 433 3100 GARDEN CITY HIGHWAY, 31.983586 -102.043456 CHLORINATED SOLVENTS	2B 6C	2000
MIDLAND TCEQ REM VC 600 BLOCK WEST WALL STREET 2564 600 BLOCK WEST WALL 31.997768 -102.07846 VOCS, TPH 00 MIDLAND TCEQ REM VC/VCP SMITH INTERNATIONAL 433 3100 GARDEN CITY HIGHWAY, 31.983586 -102.043456 CHLORINATED SOLVENTS 00 MIDLAND TCEQ REM VC/VCP SMITH INTERNATIONAL 433 3100 GARDEN CITY HIGHWAY, 31.983586 -102.043456 CHLORINATED SOLVENTS 00	3B 6C	2000
MIDLAND TCEQ REM VC/VCP SMITH INTERNATIONAL 433 STREET, MIDLAND /DRILCO COMPLEX STREET, MIDLAND 3100 GARDEN CITY HIGHWAY, 31.983586 -102.043456 CHLORINATED SOLVENTS C	0A 6C	2006
/DRILCO COMPLEX MIDLAND	OB 6D	2015
	0 6E	1999
MIDLAND TCEQ WSD PDW JOHNS MOBILE HOME PARK G1650043A 1-N OF PARK 31.9552402 -102.08429718 1,1- DICHLOROETHENE 2 5	Z 6C	2001
MIDLAND TCEQ WSD PDW MIDESSA OILPATCH RV PARK G1650029A 1 100 FT SW OF PARK 31.9062388 -102.23459722 1,1-DICHLOROETHENE, 20 89 TETRACHLOROETHENE, TRICHLOROETHENE, 1,1- DICHLOROETHANE	2C 6C	2006
MIDLAND TCEQ WSD PDW MIDESSA OILPATCH RV PARK G1650029B 2 MIDDLE OF PARK 31.9074388 -102.23407222 1,1-DICHLOROETHENE, 24 89 CIS-1,2- DICHLOROETHENE, TETRACHLOROETHENE, 1,1- DICHLOROETHENE, 1,1- DICHLOROETHENE, 1,1- DICHLOROETHENE, 1,1-	2C 6C	2006
MIDLAND TCEQ WSD PDW MIDLAND INTERNATIONAL 1650002 31.937406 -102.210817 TETRACHLOROETHENE, AIRPORT 1,1- DICHLOROETHENE	6C	1999
	2C 6C	2001
MIDLAND TCEQ WSD PDW MIDLAND INTERNATIONAL G1650002H 14-7300FT NNW OF TANK 31.9553138 -102.22061389 TETRACHLOROETHENE, AIRPORT 89 1.1- DICHLOROETHENE	6C	2000
	2C 6C	2012
	2D 6C	2000
	0 6C	1999
MILAM TCEQ WSD PDW MINERVA WSC G1660010B 2-0.25 MI E OF 1 - PLANT 30.76016 -96.98175 GASES 24	2C 6C	2010
MILLS TCEQ WSD PDW MULLIN ISD G1670013A WELL 1 BEHIND ADMIN BLDG 31.5557722 -98.670933333 BROMACIL 22	X 6E	2001
	0 6C	2016
MITCHELL TCEQ REM SF ROGERS DELINTED SUP142 NEAR THE INTERSECTION OF 32.411728 -100.866794 ALUMINUM, ARSENIC, 5: COTTONSEED COMPANY - IH 20 AND STATE HWY 208, BARIUM, MANGANESE COLORADO CITY COLORADO CITY		
MONTAGUE RRC OIL & GAS 9 KOCH PLANT - PAINE RANCH OCP#1519 2 MILES WEST OF NOCONA 33.787 -97.762 CRUDE OIL 2	5B 6C	2016

County	Agency	Division	Section	File Name	File Number	Location	Lat	Long	Contamination Description	Enf Status	Activity Status	Year Deleted
MONTAGUE	RRC	OIL & GAS		TEPPCO - BOWIE STATION	OCP#2028	BOWIE STATION, 1 MI WEST	33.5632	-97.8701	CRUDE OIL IN GW	0	6C	2012
MONTGOM ERY	RRC	O&G		COCKFIELD TRACT	OCP#2450	OF BOWIE DENBURY RESOURCES (FORMERLY EXXONMOBIL	30.2271	-95.3897	BENZENE, CHLORIDE	0	6C	2017
MONTGOM ERY	RRC	OIL & GAS	3	JOHN PATTERSON COMPLAINT	03-3639	CONROE UNIT) 4 1/2 MILES SSE OF CONROE	30.251	-95.431	NACL	1C	6C	1994
MONTGOM	RRC	OIL & GAS	3	LINCOLN NAT RES (FORMERLY ASHBY JAMES LEASE)	VCP#40005	LATITUDE 30.2247 LONGITUDE -95.3414 (NAD83)	30.2247	-95.3414	CL	1B	6D	2006
MONTGOM	RRC	OIL & GAS		CONROE SITE #1	OCP#1515	EAST OF SANDY BRANCH, SE OF CONROE	30.2611111 1	-95.39888889	PSH, TPH, BTEX	1A	6C	2012
MONTGOM ERY	RRC	OIL & GAS		KEYSTONE NATURAL RESOURCES INC	VCP#3-60010	GULF COAST ROAD, CONROE	30.2258	-95.3525	CHLORIDE, BENZENE, ARSENIC	0	6C	2010
MONTGOM ERY	RRC	OIL & GAS		WAPITI ENERGY LLC	OCP#2563	RE SMITH LEASE, 6 MI SE FROM CONROE	30.2258	-95.3525	BENZENE, CHLORIDE	0	6C	2010
MONTGOM	TCEQ	REM	DCRP	FORMER PREMIER CLEANERS	DC0167	1403 N LOOP 336 W	30.332458	-95.479983	CHLORINATED SOLVENTS	2B, 5B	6C	2011
MONTGOM ERY	TCEQ	REM	VC/VCP	NESBITS CLEANER ALDEN RIDGE VILLAGE	1581	8000 RESEARCH FOREST DRIVE, THE WOODLANDS	30.210833	-95.527777	NA		6C	2003
MONTGOM ERY	TCEQ	REM	VCIO	CONROE TOP FOOD	1023	703 W DAVIS ST, CONROE	30.3118794	-95.46314819	DICHLOROETHYLENE, CIS- 1,2-, TRICHLOROETHYLENE, TETRACHLOROETHYLENE, DICHLOROPROPANE, 1,2-		6C	2017
MONTGOM ERY	TCEQ	REM		CITY OF WILLIS: MW-7 AND 8	MSW00706 & 1901	NE OF WILLIS, APPROX 1 MI NE OF CITY CENTER, ADJ TO AND ON THE NW SIDE OF MT ZION RD, WILLIS	30.43667	-95.46667	TOTAL DISSOLVED SOLIDS, CHLORIDE	2A	6C	1998
MONTGOM ERY	TCEQ	WPD	MSW	CITY OF CONROE: MW-9	MSW00081A	LOOP 336, 2 MI NE OF CONROE; 1.3 MI FROM LOOP 336 AND SH 105 INTERSECTION	30.34	-95.4075	VOCS (1,1- DICHLOROETHANE, TCE, AND BTEX COMPOUNDS	2B	6C	1997
MONTGOM ERY	TCEQ	WPD	MSW	WESTERN WASTE OF TEXAS LLC	MSW00081A	4.5 MILES EAST OF INTERSTATE 45 ON NORTH LOOP 336 EAST	30.34	-95.4075		2B	6C	2012
MONTGOM ERY	TCEQ	WSD	PDW	CASEY RIDGE GROCERY	G1700726A	27630 FM 1485	30.1468696 6	-95.13840485	MTBE	2C	6C	2008
MONTGOM ERY	TCEQ	WSD	PDW	EXXON CONROE	1700181	WELL 1 (G1700181B), WELL 3 (G1700181C)- EXXON CONROE GAS PLANT 6 MILES SE OF CONROE	30.268333	-95.373886	METHYL-T- BUTYLETHER, TOLUENE, ACETONE	2C	6C	1998
MONTGOM ERY	TCEQ	WSD	PDW	EXXON CONROE	G1700181B	2	30.2683334 35	-95.373886108	METHYL-T-BUTYLETHER, TOLUENE, ACETONE		6E	2000
MOORE	RRC	OIL & GAS		PIONEER NATURAL RESOURCES USA	VCP#50002	PAN FLD COMP #2, 31 MI N AMARILLO	35.69	-101.92	BTEX	0	6C	2013
MOORE	TCEQ	WPD	IHW	DIAMOND SHAMROCK REFINING CO LLC	IHW50229	NORTH SIDE OF FM 119 AND FM 1284, SUNRAY TX	35.95167	-101.87333		3A	6C	2009
MOORE	TCEQ	WSD	PDW	DUMAS MUNICIPAL UTILITY DISTRICT	1710001		35.851247	-101.983172	ATRAZINE		6C	1999
MOORE	TCEQ	WSD	PDW	DUMAS MUNICIPAL UTILITY DISTRICT	G1710001E	11-OLD MARTIN F	35.9305572 51	-101.96499634	ATRAZINE		6C	2000
MOORE	TCEQ	WSD	PDW	DUMAS MUNICIPAL UTILITY DISTRICT	G1710001F	12-OLD MARTIN F	35.9272232 06	-101.96833038	ATRAZINE		6C	2000
MOORE	TCEQ	WSD	PDW	DUMAS MUNICIPAL UTILITY DISTRICT	G1710001G	13-VFW LOT	35.9205551 15	-101.96833038	ATRAZINE		6C	2000
MORRIS	TCEQ	WSD	PDW	CITY OF NAPLES	G1720003D	5-PAHERSON /HEL E	15 33.1951111 11	-94.673222222	HEPTANES, DIMETHYL CYCLOPENTANE, METHYLCYCLOHEXANE	2D	6C	2003
NACOGDO CHES	TCEQ	REM	VC/IOP	BURNS, MORRIS & STEWART, LP - CITY	118	1124 BENNETT CLARK ROAD, NACOGDOCHES	31.583258	-94.651286	NITRATES	0	6D	2000
NACOGDO	TCEQ	WSD	PDW	CITY OF NACOGDOCHES	G1740003?	ENTRY POINT 002 WITH 2 WELLS	31.610661	-94.66526	PERCHLORATE	2D	6C	2003
NAVARRO	TCEQ	REM	VC/VCP	ANCHOR GLASS FACILITY	844	IH-45 AND US HIGHWAY 287, CORSICANA	32.063	-96.4721	METALS, TPH	0	6C	1999
NOLAN	TCEQ	WSD	PDW	HIGHLAND ISD	G1770006A	1-BEHIND SCHOOL	32.3364833 3	-100.5069972	PROMETON	2C	6C	2001

County	Agency	Division	Section	File Name	File Number	Location	Lat	Long	Contamination Description	Enf Status	Activity Status	Year Deleted
NOLAN	TCEQ	WSD	PDW	ROSCOE CITY OF	G1770001E	5-ASH ST PS	32.4388885 5	-100.5386124	CARBON TETRACHLORIDE	2D	6C	2000
NOLAN	TCEQ	WSD	PDW	ROSCOE CITY OF	G1770001F	6-OAK & 3RD/4TH	32.4424861 11	-100.54236944	TETRACHLOROETHENE, CARBONTETRACHLORIDE, 1,2- DICHLOROETHANE	2D	6C	2000
NUECES	RRC	O&G		JOE ADAME AND ASSOCIATES, INC.	VCP#40019	JOE ADAME AND ASSOCIATES, INC	27.6656	-97.2833	TPH, BENZENE	0	6C	2010
NUECES	RRC	O&G		MAGNOLIA CITY GAS PLANT	OCP#1258	HPL/AEP (HOUSTON PIPE LINE CO./ENRON)	27.7434	-97.8579	BENZENE, PSH	0	6C	2017
NUECES	RRC	OIL & GAS	4	23.41 ACRE TRACT, HEB CC18	VCP#4-50001	LATITUDE 27.6639 LONGITUDE -97.2833 (NAD83)	27.6639	-97.2833	BENZENE	0	6D	2006
NUECES	RRC	OIL & GAS	4	CITGO REFINING & CHEM (REF TO TCEQ)	OCP#1107	WEST PLANT	27.728	-97.613	REFINED PRODUCT	1C	6C	2003
NUECES NUECES	RRC RRC	Oil & Gas Oil & Gas	04 04	DCP MIDSTREAM EXXONMOBIL PIPELINE COMPANY (FORMER EXXON PIPELINE COMPANY)	OCP#1199 OCP#2329	HARLAN TANK FARM, BISHOP HARBOR ISLAND STATION	27.68 27.84	-97.833 -97.071	TPH, BENZENE, TOLUENE TPH, PSH	0 0	6C 6C	2014 2014
NUECES	RRC	OIL & GAS	04	GULF PLAINS GAS PLANT, BISHOP	OCP#1198	DUKE ENERGY FIELD SERVICES	27.6864	-97.9047	ТРН	0	6C	2016
NUECES	RRC	OIL & GAS		KOCH PIPELINE CO LP	OCP#1475	AGUA DULCE, TX	27.71	-97.92	TPH, BTEX	0	6C	2007
NUECES	RRC	OIL & GAS	4	KOCH PIPELINE CO LP	OCP#1502	WEST REFINERY; VIOLA STATION	27.728	-97.613	BTEX	0	6C	2003
NUECES	RRC	OIL & GAS	4	PITTENCRIEFF AMERICAN INC	OCP#1634	FORMER WASTE OIL TANK BATERY & SWD	27.6577777 8	-97.28416667	BTEX	0	6C	2003
NUECES	RRC	OIL & GAS	4	SOUTHERN GAS PIPELINE	OCP#1662	BRADSHAW COMPRESSOR STATION	27.728	-97.613	BENZENE	0	6C	2003
NUECES	RRC	OIL & GAS		EL PASO CORPORATION - MERCHANT ENERGY	OCP#2421	FORMER COASTAL CRUDE BARGE TERMINAL	27.8175	-97.39533	TPH, BTEX	0	6C	2012
NUECES	RRC	OIL & GAS		KOCH PIPELINE CO	OCP#1483	818 NAVIGATION BLVD, CORPUS CHRISTI	27.801	-97.45183	PSH, TPH, BTEX	0	6C	2012
NUECES NUECES	RRC TCEQ	OIL & GAS REM	CA	KOCH PIPELINE COMPANY CHEMICAL WASTE MANAGEMENT INC - CORPUS CHRISTI	OCP#3111 32325	LOGO MATERIALS SITE 6901 GREENWOOD RD, CORPUS CHRISTI	27.720708 27.71333	-97.577635 -97.46139	TPH & BENZENE PHENOL, CHLOROFORM, CARBONTETRACHLORIDE, TOLUENE, ETHYLBENZENE, TCE	0 3A	6C 6C	2010 1997
NUECES	TCEQ	REM	CA	DIAMOND SHAMROCK REFINING & MARKETING CO	81094	NAVIGATION BLVD, CORPUS CHRISTI 78401	27.81524	-97.40297	ZINC	2C	6D	2001
NUECES	TCEQ	REM	CA	HALLIBURT ON ENERGY SERVICES INC	32968	5338 LEOPARD ST, CORPUS CHRISTI 78408	27.79754	-97.45889	METALS	OA	6C	2001
NUECES	TCEQ	REM	DCRP	CENTENNIAL PLAZA FORMER DRY CLEANERS	DC0069	SW CORNER OF ELIZABETH AND THIRD STREETS, CORPUS CHRISTI	27.777853	-97.396112	CHLORINATED SOLVENTS	2B, 5B	6C	2012
NUECES NUECES	TCEQ TCEQ	REM REM	DCRP DCRP	COMET CLEANERS FMR KEMP CLEANERS - LAS PALMAS RETAIL SHOPPING CENTER	DC0166 DC0137	6833 WEBER ROAD 6009 WEBER	27.710086 27.707	-97.406514 -97.408339	CHLORINATED SOLVENTS CHLORINATED SOLVENTS	5B 5B, 2B	6C 6C	2013 2011
NUECES NUECES	TCEQ TCEQ	REM REM	DCRP VC/VCP	HISTORICAL DRY CLEANERS HELDENFELS /FORDYCE PROPERTY	DC0109 252	712 ELIZABETH STREET PORT CORPUS CHRISTI INDUSTRIAL DISTRICT, CORPUS CHRISTI	27.7775 27.814327	-97.3966 -97.4575	CHLORINATED SOLVENTS TPH	2B 0	6C 6C	2009 2000
NUECES	TCEQ	REM	VC/VCP	KOCH PIPELINE	1375	940 NAVIGATION BLVD, CORPUS CHRISTI	27.818316	-97.399934	PETROLEUM HYDROCARBONS		6D	2005
NUECES	TCEQ	REM	VC/VCP	MAGILL PROPERTY	1336	1316 - 1336 SOUTH STAPLES STREET	27.7784	-97.4013	VOCS, TPH	0	6C	2001
NUECES	TCEQ	REM	VC/VCP	SHEETS PROPERTIES INC	1268	802 - 804 CLARKWOO D ROAD, CORPUS CHRISTI	27.79683	-97.534778	METALS, LEAD		6C	
OLDHAM	TCEQ	WSD	PDW	WILDORADO WSC	G1800004A	1-2 MI SE OF CITY, WILDORADO	35.1673916 67	-102.16732778	ATRAZINE, DI-N- BUTYLPHTHALATE	2D	6C	2002
ORANGE	RRC	OIL & GAS		GULF STATES PIPELINE	OCP#1823	LAT 30.175 LONG -94.056 (1.5 MILES NORTHWEST OF VIDOR)	30.175	-94.056	PSH, BTEX	0	6C	2009
ORANGE	tceq	REM	SF	TRIANGLE CHEMICAL CO	FILED BY SITE NAME		30.6	-93.81	BENZINE, ETHYLBENZENE, CHLOROBENZENE, 1-1 & 1- 2 DICHLOROETHENE, METHYLENE CHLORIDE, TOLUENE, VINYL C	5B, 3D, 2B	6D 6E	2009

County	Agency	Division	Section	File Name	File Number	Location	Lat	Long	Contamination Description	Enf Status	Activity Status	Year Deleted
PALO PINTO	TCEQ	REM	CA	FORT JACOB WOLTERS MINERAL WELLS	T1622	EASTERN EDGE OF THE CITY OF MINERAL WELLS, MINERAL	32.7587	-98.3191	METALS, VOCS, SVOCS, PAHS	2B	6C	2017
PALO PINTO	TCEQ	WSD	PDW	CITY OF MINERAL WELLS	G1820001?	WELLS ENTRY POINT 001 WITH 2 WELLS	32.707815	-98.105744	PERCHLORATE	Z	6C	2003
PARKER	RRC	OIL & GAS	7B	WESTERN RESERVES CORPORATION	7B-4199	3.5 MILES SOUTH OF MILLSAP	32.696	-98.01	NACL	1C	6C	2004
PARKER	TCEQ	REM	VC/VCP	ALEDO PIPELINE DIESEL SPILL	1077	3724 TIN TOP ROAD, WEATHERFORD	32.68028	-97.78917	TPH, DIESEL FUEL	0	6C	2002
PARKER	TCEQ	REM	VC/VCP	FORMER LEVELS FOOD STORE	500	SOUTH MAIN AND EAST LEE STREET, WEATHERFORD	32.7767	-97.8029	TPH, BTEX	0	6C	1997
PARKER	TCEQ	REM	VC/VCP	LEVEL'S FOOD STORE	500	SOUTH MAIN AND EAST LEE STREET, WEATHERFORD	32.7767	-97.8029	TPH, BTEX	0	6C	1998
PARKER	TCEQ	WPD	MSW	CITY OF WEATHERFORD	MSW00047A	2 MILES SW OF CITY LIMITS AND SOUTH OF OLD BROCK ROAD	32.71667	-97.8575		2B	6C	2008
PARKER	TCEQ	WSD	PDW	B F E WATER	G1840132A	1-N END OF RUNWAY, WEST SIDE	32.5855243 94	-97.593172135	GASES	2C	6C	2009
PARKER	TCEQ	WSD	PDW	CATFISH CABIN - BETHEL RD	G1840155A	1- 7914 BETHEL RD - BEHIND CATFISH CABIN	32.5973396 3	-97.813987732	MTBE	2C	6C	2006
PARKER	TCEQ	WSD	PDW	CODYS MARKET	G1840144A	WELL NO 1 BEHIND RESTAURANT	32.5967407 2	-97.81278992	MTBE	2C	6C	2006
PARKER	TCEQ	WSD	PDW	MAR LYNN SUBDIVISIO N	G1840103A	1-ROBIN ROAD	- 32.8586120 6	-97.60666656	BROMACIL	2D	6C	2001
PARKER	TCEQ	WSD	PDW	WILLOW PARK MUNICIPAL SYSTEM	G1840027U	20-PS 2 WILLOW SPRINGS OA	32.7441673 3	-97.67861176	TRICHLOROETHENE	2D	6C	2003
PARKER	TCEQ	WSD	PDW	WILLOW SPRINGS OAKS WATER SYSTEM	G1840093C	3-P	32.7441673 28	-97.678611755	TRICHLOROETHENE		6E	2000
PARKER	TCEQ	WSD	PDW	WILLOW SPRINGS OAKS WATER SYSTEM	1840093		32.744167	-97.678612	TRICHLOROETHENE		6C	1999
PARMER	TCEQ	WSD	PDW	FRIONA MUNICIPAL WATER SYSTEM	1850003	WELL 4 (G1850003A) 7TH & PIERCE, WELL 9 (G1850003F) 3RD/CLEVELAND, AND WELL 10 (G1850003G) 1ST/HWY 214	34.637301	-102.715498	ATRAZINE	2C	6E	1998
PARMER	TCEQ	WSD	PDW	FRIONA MUNICIPAL WATER SYSTEM	G1850003A	4-7TH & PIERCE	34.636909	-102.714916	ATRAZINE		6C	2000
PARMER	TCEQ	WSD	PDW	FRIONA MUNICIPAL WATER SYSTEM	G1850003A	4-7TH & PIERCE	34.636909	-102.714916	BENZENE, 1,2- DICHLOROETHANE	2C	6C	2007
PARMER	TCEQ	WSD	PDW	FRIONA MUNICIPAL WATER SYSTEM	G1850003T	19-S OF WELL #9	34.6328697 2	-102.7223587	ATRAZINE	2D	6C	2001
PECOS	RRC	O&G		GOMEZ RELEASE, LEON CREEK RELEASE, FORT STOCKTON	OCP#1270	PLAINS PIPELINE, L.P. FORMERLY LINK ENERGY, EOTT ENERGY TEXASNEWMEXICO)	30.99611	-102.95028	TPH, BTEX	0	6C	2017
PECOS	RRC	OIL & GAS	8	IMPERIAL SPILL SITE - EQUILON PLANT			30.784	-102.722	HYDROCARBONS	0	6C	2001
PECOS PECOS	RRC RRC	OIL & GAS OIL & GAS		MONTE DUDLEY COMPLAINT WILLIAMS RANCH	08-3585 08-3592	5 MILES N OF FT STOCKTON 10 MILES SW OF FT STOCKTON	30.981894 30.874079	-102.940585 -103.032753	CRUDE OIL SULFATES	1C 1C	6C 6C	1998 1999
PECOS	RRC	OIL & GAS	0	LINK {EOTT (PREV - TEXAS - NM PIPELINE CO)}	OCP#1270	GOMEZ FLD (DIAMOND Y SPRGS) 5N FT STOCKTON	30.9961	-102.9503	CRUDE OIL	0	6C	2011
POTTER	TCEQ	REM	VCIO	BNSF - AMARILLO NORTH	715	83 S PIERCE ST, AMARILLO	35.2132016 5	-101.83108743	CARBON TETRACHLORIDE, TRICHLOROETHYLENE, TRICHLOROETHANE, 1,1,1-		6C	2017
									, DICHLOROETHANE, 1,1-, DICHLOROETHYLENE, 1,1-			
POTTER	TCEQ	REM	VCIO	HASTINGS ENTERTAINMENT	1004	2020 S GEORGIA ST, AMARILLO	35.1920048 2	-101.86726187	TPH, TOLUENE, XYLENE, ETHYL BENZENE, BENZENE		6C	2017
RANDALL	TCEQ	WAD	GPAT	HIGH PLAINS UWCD NO 1 SAMPLING PROGRAM	1109806	WELL NO 11-09-806 (SAMPLE 381-2-4)	34.758611	-101.9375	ATRAZINE	1D,1B	6C	2006
RANDALL	TCEQ	WSD	PDW	COUNTRY ESTATES MOBILE HOME PARK	G1910005C	4 PS 3	35.1279638 89	-101.92588889	TETRACHLOROETHENE	х	6E	
RANDALL	TCEQ	WSD	PDW	WESTERN MOBILE HOME PARK	1910010	WELL 1 (G1910010A) - O.1 MI W OF WESTEN AVE AND O.2 MI N OF HOLLYWOOD RD	35.120556	-101.885002	TETRACHLOROETHENE	2C	6C	1998
RANDALL	TCEQ	WSD	PDW	WESTERN MOBILE HOME PARK	G1910010A	1	35.1205558 78	-101.88500214	TETRACHLOROETHENE		6D	2000

County	Agency	Division	Section	File Name	File Number	Location	Lat	Long	Contamination Description	Enf Status	Activity Status	Year Deleted
REAGAN	RRC	OIL & GAS	7C	PARKER & PARSLEY DEVELOPMENT LP	7C-1788	35 MI N OF BIG LAKE HWY 137	31.591906	-101.613533	SALT WATER	1C	6C	1997
REAGAN	RRC	OIL & GAS	7C	ROCKER B GAS PLANT	7C-0038	18 MILES NW OF BIG LAKE	31.371	-101.69	CONDENSATE	1	6C	1999
REAGAN	RRC	OIL & GAS	7C	SANTA RITA WATER DISTRICT	7C-1910	42 MILES NW OF BIG LAKE	31.330899	-101.75856	NATURAL GAS	1D	6C	2000
EAGAN	RRC	OIL & GAS	7C	SHELL PIPELINE CO	7C-0010	33 MILES NW OF BIG LAKE	31.535	-101.862	CRUDE OIL	1C	6C	1999
	RRC	OIL & GAS	7C 7C		7C-1613				CHLORIDES	5	6C	1999
REAGAN			70	VINSON COMPLAINT		13 MILES NORTH OF BIG LAKE	31.330899	-101.75856		5 0		
REAGAN	RRC	OIL & GAS		DUKE ENERGY FIELD SERVICES (BEST PUMP STA)		10 MILES WEST OF BIG LAKE	31.82333	-101.86833	CRUDE OIL	0	6C	2011
REAGAN	RRC	OIL & GAS		EXXONMOBIL PIPELINE CO	OCP#1290	KEMPER STATION, 4 MI W OF BIG LAKE	31.18	-101.54	CRUDE OIL		6C	2013
RED RIVER	TCEQ	REM	VC/VCP	MCDONALDS (FORMER HARDEES RESTAURANT)	1236	506 WEST MAIN, CLARKESVILLE	33.61694	-95.05528	BTEX, MTBE, TPH	0	6C	2002
REEVES	RRC	OIL & GAS	8	OASIS PIPELINE CO		ARCO TREES	31.328	-103.692	BTEX IN GW	0	6C	2001
EEVES	TCEQ	FOD		DICK PATILLO - OWNER OF	8708250101	WAYNE FEED STORE - NEAR	31.424472	-103.501764	DDT, DIELDRIN, METHYL	2D	6C	2002
	TOLL	100		WAYNE FEEDS	0700200101	INTERSECTION OF 2ND AND PLUM, PECOS	011121112	1001001701	PARATHION	20		2002
REFUGIO	RRC	OIL & GAS	2	КОСН	OCP#1488	ARANSAS RIVER AREA 1	28.328	-97.166	BENZENE IN GW	0	6C	2003
REFUGIO	RRC	OIL & GAS		KOCH (ARANSAS RIVER AREA 2)	OCP#1476		28.1716666 7	-97.355	CRUDE OIL	0	6D	2006
REFUGIO	RRC	OIL & GAS		КОСН	OCP#1471	REFUGIO NATURAL GAS STATION	28.2792	-97.2942	PSH, BTEX	1C	6C	2010
REFUGIO	RRC	OIL & GAS			OCP#2533	HEARD TANK FARM	28.275	-97.2967	CRUDE LNAPL & BTEX	0	6C	2010
REFUGIO	TCEQ	REM	CA	TANK FARM KOCH PIPELINE BRIAN P HEARD	T1791	REFUGIO	28.307	-97.1517	ТРН	0A	6C	2017
	TOFO	WCD		PROPERTY	C10/0001D		20 200110	07 070045	BENZENE	20	10	2012
REFUGIO	TCEQ	WSD	PDW	CITY OF REFUGIO	G1960001D	6-PLASUELA ST/PLANT 2	28.298118	-97.272245	BENZENE	2C	6C	2012
ROBERTS	TCEQ	WSD	PDW	CITY OF MIAMI	1970002	SANTA FE WELL (G1970002B) -	35.691666	-100.639168	BENZENE, 1,2-	2C	6E	1998
						RAILROAD AND BIRGE ST (FORMERLY CONSOLIDATED UTILITIES WELL 2)			DICHLOROETHANE, XYLENES			
ROBERTS	TCEQ	WSD	PDW	CITY OF MIAMI	G1970002B	2	35.6916656	-100.6391678	BENZENE, 1,2-		6E	2000
ODERTO	TOEQ	1130	100		017700020	2	5	100.0071070	DICHLOROETHANE, XYLENES		0E	2000
ROBERTSO	TCEQ	REM	VC/VCP	FORMER NOVASADS GROCERY	993	708 BROWN STREET, HEARNE	30.87333	-96.5975	TPH	0	6C	2002
ROCKWALL	TCEQ	REM	DCRP	DAN-CAT DBA PARK AVENUE CLEANERS	DC0165	2910 RIDGE ROAD, ROCKWALL	32.53	-96.28	CHLORINATED SOLVENTS	2B, 5B	6C	2011
ROCKWALL	TCEQ	REM	VC/VCP	RIDGE ROAD SHOPPING CENTER	596	1102 - 1209 RIDGE ROAD, ROCKWALL	32.91667	-96.46	CHLORINATED SOLVENTS	0	6D	1999
ROCKWALL	TCEQ	REM	VCIO	8800 LAKEVIEW PARKWAY	977	8800 LAKEVIEW PKWY, ROWLETT	32.9169303 6	-96.51541676	MTBE (METHYL TERT- BUTYL ETHER)		6C	2017
RUNNELS	RRC	OIL & GAS	7C	DESANA CORP BLOWOUT PROBL BAKER LSE		3 MILES SOUTH OF WINTERS	31.914	-99.964	NAT GAS, CRUDE, SW	5	6C	2001
RUNNELS	RRC	OIL & GAS	7C	LEO EUBANKS CONPLAINT	7C-2185	5 MILES SOUTHWEST OF	31.940868	-100.034385	HYDROCARBON	1C	6C	2003
RUNNELS	RRC	OIL & GAS	7C	RICK MINZENMAYER	7C-1414	WINTERS 3 MILES N OF BALLINGER	31.783	-99.947	NACL	5	6C	2000
	550		70	COMPLAINT			04 (07	100.0/0			10	
RUNNELS	RRC	OIL & GAS	7C	SUNOCO PIPELINE		10 MILES SW OF BALLINGER	31.637	-100.068	HYDROCARBON	0	6C	2004
RUNNELS	RRC	OIL & GAS	7C	TRACER ENERGY INC		1/2 MILE W OF BALLINGER	31.74	-99.956	HIGH CHLORIDES	0	6C	2001
RUNNELS	RRC	OIL & GAS	7C	WORKMAN COMPLAINT	7C-1432	1/4 MILE E HATCHEL	31.85	-99.946	NACL	5	6C	2000
RUNNELS	TCEQ	REM	VC	BALLINGER STATE HIGHWAY 67	2647	HIGHWAY 67 S, BALLINGER	31.715887	-99.96449	VOCS	OB	6C	2015
RUNNELS	TCEQ	REM	VCIO	1010 NORTH MAIN STREET	1026	1010 N MAIN ST, WINTERS	31.9696594 1	-99.96185606	BENZENE, TPH, TX1005, C6-C12, ETHYL BENZENE, NAPHTHALENE, TPH, TX1005, c12, C12, C22,		6C	2017
DUCK	DDC		,	ANCON JONES WATER WELL			22.24/	04 700	TX1005, >C12-C28	05	10	1000
RUSK	RRC	OIL & GAS		ANSON JONES WATER WELL		8 MILES ESE OF KILGORE	32.346	-94.739	HYDROCARBONS	2D	6C	1999
RUSK	RRC	OIL & GAS		HARRIS COMPLAINT	06-1107	1 MILE NE OF OVERTON	32.285	-94.966	NACL	1C	6C	2000
RUSK	RRC	OIL & GAS	6	SUN PIPELINE /BRADFORD STATION	-0-	3 MILES SE OF NEW LONDON	32.213	-94.901	TPH/BTEX	0	6C	1996
RUSK	RRC	OIL & GAS		SHELL OIL PRODUCTS, KILGORE SITE #2	OCP#2039	STATE HWY 84, 5.8 MI N OF REKLAW	31.8774	-94.8839	BENZENE	0	6C	2010
SABINE	RRC	OIL & GAS		KOCH GATEWAY	OCP#1470	MAGASCO-COMPRESSOR STATION	31.2841277 8	-93.97691944	PCB'S (EPA CD)	0	6C	2011
SAN	RRC	OIL & GAS	4	BENNIE CRAFT COMPLAINT	OCP#1106	5 MI N OF CORPUS CHRISTI	8 27.9072222	-97.65611111	CRUDE OIL, PAHS, METALS	0	6D	2006

County	Agency	Division	Section	File Name	File Number	Location	Lat	Long	Contamination Description	Enf Status	Activity Status	Year Deleted
SAN PATRICIO	RRC	OIL & GAS	4	KOCH PIPELINE CO	OCP#1489	INGLESIDE MARINE TERMINAL	27.82	-97.19	CRUDE OIL	0	6C	2007
SAN	RRC	OIL & GAS	4	KOCH PIPELINE CO /TEJAS GAS PIPELINE	OCP#1493	RATTLESNAKE LINE - LA QUINTA	28.009	-97.52	VOC, TPH, PAH	0	6C	2003
SAN PATRICIO	RRC	OIL & GAS	4	KOCH PIPELINE CO /TEJAS GAS PIPELINE	OCP#1495	RATTLESNAKE LINE - CR 78	28.009	-97.52	VOC, TPH, PAH	0	6C	2003
SAN PATRICIO	RRC	OIL & GAS	4	KOCH PIPELINE CO /TEJAS GAS PIPELINE	OCP#1876	RATTLESNAKE LINE - CR 41	28.009	-97.52	VOC, TPH, PAH	0	6C	2003
SAN PATRICIO	RRC	Oil & Gas	04	MARATHON OIL CO	OCP#1538	WELDER GAS PLANT	28.08	-97.379	TPH, PSH	0	6C	2014
SAN PATRICIO	RRC	OIL & GAS	4	MARATHON OIL COMPANY	OCP#1536	CENTRAL FACILITY	28.009	-97.52	HYDROCARBONS	0	6C	2005
SAN PATRICIO	RRC	OIL & GAS	04	RATTLESNAKE LINE @ CR78 ALCALDE RD, TAFT, TX	OCP#1496	KOCH PIPELINE CO., LP /TEJAS GAS PIPELINE	27.9644	-97.4033	TPH, BTEX, PSH	1D	6C	2016
SAN PATRICIO	RRC	OIL & GAS		KOCH PIPELINE COMPANY	OCP#1522	SAN PATRICIO CORP @ CR2200	27.8818	-97.4268	PSH	0	6C	2011
SAN PATRICIO	RRC	OIL & GAS			OCP#1523	LAT 28.0241 LONG -97.519 (SINTON PIG TRAP)	28.02416	-97.519	TPH, BTEX	0	6C 6C	2009
SAN PATRICIO	RRC	OIL & GAS		NUECES BAY SEEP	OCP#1839	LAT 27.8724 LONG -97.4333 (NUECES BAY STATE TRACT 707)	27.8724	-97.43333	CRUDE OIL	0	6C	2009
SAN PATRICIO	TCEQ	REM	CA	DUPONT - INGLESIDE	30018	HWÝ 361, 3 MI EAST OF GREGORY	27.883265	-97.24198	TCE, CARBON TETRACHLORIDE, ARSENIC, CHLORIDES, CHLOROFORM	2	6C	1997
SAN PATRICIO	TCEQ	REM		UNDEVELOPED LAND - NEW PUBLIC SAFETY FACILITY	150	8TH STREET AND STATE HIGHWAY 1069, INGLESIDE	27.867204	-97.215327	PETROLEUM	0	6C	1995
SCURRY	RRC	OIL & GAS		BURL BELEW COMPLAINT	8A-0843	1/2 MILE WEST OF FLUVANNA	32.887	-101.158	CRUDE OIL	3	6C	1998
SCURRY	RRC	OIL & GAS		JACK MARTIN COMPLAINT	8A-3277	8 MILES NORTH OF SNYDER	32.833	-100.918	NACL	1C	6C	2002
SCURRY	RRC RRC	OIL & GAS		UNKNOWN OPERATOR	CU (COMP)	3 MILES NORTHWEST OF SNYDER	32.748 32.718	-100.954	BENZENE & CL IN GW	1A 2	6C 6C	2006 1994
SCURRY	TCEQ	REM	8A SSDAP	SNYDER LAUNDRY, DRY CLEANING AND LINEN SUPPLY INC	8A-1398 FILED BY SITE NAME	1 MILE WEST OF SNYDER 1401 26TH STREET, SNYDER	32.716111	-100.935 -100.9125	CHLORIDES TCE, PCE, VINYL CHLORIDE, CIS-1,2- DICHLOROETHENE, TRANS- 1,2-DICHLOROETHENE	5A	6C	2013
SCURRY	TCEQ	WPD	MSW	CITY OF SNYDER LANDFILL (PRE-SUBTITLE D AND SUBTITLE D)	MSW01463B	3621 S FM 1673, SNYDER TX 79549 0539	32.67	-100.81			6C	2015
SCURRY	TCEQ	WSD	PDW	COLORADO RVR MWD - SNYDER WELL FIELD	2080022		32.713683	-100.917197	TETRACHLOROETHENE		6C	1999
SCURRY	TCEQ	WSD	PDW	COLORADO RVR MWD - SNYDER WELL FIELD	G2080022L	WELL4	32.7172722 22	-100.913675	TETRACHLOROETHENE		6E	2000
SCURRY	TCEQ	WSD	PDW	COLORADO RVR MWD - SNYDER WELL FIELD	G2080022D	29 - 26TH & AVE R	32.7136833 33	-100.91719722	TETRACHLOROETHENE	2D	6C	2000
SCURRY	TCEQ	WSD	PDW	COLORADO RVR MWD - SNYDER WELL FIELD	G2080022F	14 - 25TH & AVE E	32.7172388 89	-100.90103333	ATRAZINE, BROMACIL	х	6E	2002
SHELBY SHELBY	RRC TCEQ	OIL & GAS WPD	6 MSW	JOAQUIN FIELD BLOWOUT CITY OF CENTER	MSW00409	1/4 MILE EAST OF JOAQUIN END OF MAXWELL ST, CENTER	31.966 31.78333	-94.051 -94.1575	NATURAL GAS P-2S, 5S: VOCS	5 2B	6C 6C	1997 1999
SMITH	RRC	OIL & GAS	6	KERR- MCGEE	-0-	10 MILES EAST OF TYLER	32.349	-95.123	(CHLOROBENZENE) HYDROCARBONS	0	6C	1996
SMITH	RRC	OIL & GAS	6	SUN PIPELINE CO	-0-	7 MILES E OF TROUP	32.145	-95.001	TPH & BENZENE IN GW	0	6C	1996
SMITH	TCEQ	REM	CA	TXDOT NEW FRANKSTON	F1492	3305 NEW FRANKSTON HWY	32.313128	-95.331216	BENZENE, BIS-2 PHTHALATE	0A	6C	2006
SMITH	TCEQ	REM	VC/IOP	ABC AUTO PARTS	138	100 EAST MAIN, WHITEHOUSE	32.226559	-95.226123	BTEX, TPH	0	6C	1999
SMITH	TCEQ	REM	VC/VCP	KELLER INDUSTRIES PLANT	344	HIGHWAY 69 NORTH, WOODVILLE	30.7975	-94.42694	TPH, ALUMINUM	0	6C	2000
SMITH	TCEQ	WPD	MSW	CITY OF TYLER	MSW0069-0	1.0 MI W OF INT FM 2908 AND FM 2767, ON S SIDE OF FM 2767, TYLER	32.36667	-95.23333	MW-1, 2, 5, 6, B2: VOCS (CIS-1,2- DICHLOR OETHYLENE; TRICHLOROETHYLENE; VINYLCHLORIDE)	2A	6C	2003
SMITH	TCEQ	WPD	MSW	GREENWOOD FARMS LANDFILL	MSW01972A	SS FM 2767 @ 4.8 MI E OF LOOP 323	32.371111	-95.194444	IMW-2-I: VOCS (CIS-1,2- DICHLOROETHENE)		6C	2013
SMITH	TCEQ	WPD	MSW	GREENWOOD LANDFILL TX LP	MSW01972A	SS FM 2767, 4.8 MI E OF LOOP 323	32.37	-95.18		2B	6C	2008

County	Agency	Division	Section	File Name	File Number	Location	Lat	Long	Contamination Description	Enf Status	Activity Status	Year Deleted
SMITH	TCEQ	WSD	PDW	JACKSON WSC	G2120016A	1 - CR 21 /S OF SH 31	32.3727760	-95.106666565	BUTANE	2C	6C	2009
SMITH	TCEQ	WSD	PDW	WRIGHT CITY WATER SUPPLY CORP	G2120027C	3-PLT 2 ON FM 15	31 32.2052764 89	-94.997497559	BENZENE, BUTANES, PROPANE		6C	2000
SMITH	TCEQ	WSD	PDW	WRIGHT CITY WATER SUPPLY CORP	2120027	WELL #3 (2120027C) AT EP	32.201513	-94.994049	BENZENE, BUTANES, PROPANE		6C	1999
SOMERVEL	TCEQ	WSD	PDW	CITY OF GLEN ROSE	G2130001E	PS 6 - NEAR PALUXY SUMMIT	32.2481575 01	-97.732582092	BUTANE, PENTANE	2C	6C	2009
SOMERVEL L	TCEQ	WSD	PDW	GREENFIELDS ON SQUAW CREEK	G2130036A	WELL	32.2809861 11	-97.742588889	PROPANE	Z	6C	2005
STARR	TCEQ	REM	VC/BSA	FORDYCE TRACT 2	G073	FM 3167 AND US HIGHWA Y 83, RIO GRANDE CITY	26.368696	-98.852991	PESTICIDES		6C	2004
STARR	TCEQ	WSD	PDW	1017 CAFE	G2140030A	1-E OF RESTAURANT	26.7157573 7	-98.452079773	MTBE	2C	6C	2009
STEPHENS	RRC	OIL & GAS	7B	FIRST NATIONAL BANK OF ABILENE		13 MILES NE OF BRECKENRIDGE	32.887	-98.741	HYDROCARB CONDENSATE	1C	6C	1998
STEPHENS	RRC	OIL & GAS	7B	UNIDENTIFIED OPERATOR	7B-5991	9 MILES SE OF BRECKENRIDGE	32.664	-98.792	CHLORIDE	5	6C	1999
STEPHENS STEPHENS	RRC RRC	OIL & GAS OIL & GAS	7B	WES-MOR DRILLING INC BRECKENRIDGE STATION	7B-5293 OCP#1976	5 MILES NE OF IVAN LAT 32.767 LONG -98.8966 (W BRECKENRIDGE INDUST ADDIT. FM RD 287)	32.925 32.767	-98.672 -98.8966	NACL BTEX	5 0	6C 6C	1999 2008
STERLING STERLING	RRC RRC	OIL & GAS OIL & GAS	8	STERLING COUNTY WD COMP PIONEER NATURAL RESOURCES USA	08-3917 OCP#1616	STERLING CITY AREA LAT 31.8548 LONG -101.1117 (STERLING CITY GP, 15 MI W OF STERLING CITY)	31.80914 31.8548	-101.1666 -101.1117	WATER WELL SALTY CONDENSATE IN GW	1C 0	6C 6C	2006 2009
STERLING	RRC	OIL & GAS		PIONEER NATURAL RESOURCES USA INC	OCP#1616	FORMER STERLING CITY GAS PLANT FACILITY	31.84	-101.16	BTEX	0	6C	2015
STONEWAL	RRC	OIL & GAS	7B	BOBCAT OPERATING	7B-5519	8 MILES NORTH OF OLD GLORY	33.247	-100.055	NACL	5	6C	1999
STONEWAL	RRC	OIL & GAS	7B	FORMER HAMLIN STATION	OCP#2177	SHELL OIL/EQUIVA SERVICES	32.9725	-100.1555	ТРН	0	6C	2016
STONEWAL	RRC	OIL & GAS		KINDER MORGAN	OCP#3052	KATZ TANK BATTERY	33.39	-100	TPH, BTEX	0	6C	2015
STONEWAL L	TCEQ	WAD	GPAT	TDA PESTICIDE SURVEY	2141406	WELL NO 21-41-406 (SAMPLE NO 0686-91-026) "STONEWALL 1"	33.308611	-99.993333	ATRAZINE, PROMETON	2D	6C	2006
STONEWAL L	TCEQ	WAD	GPAT	TDA PESTICIDE SURVEY	2141426	WELL NO 21-41-426 (SAMPLE NO 0686-91-027) "STONEWALL 4"	33.308611	-99.996667	PROMETON	2D	6C	2006
SUTTON SUTTON	RRC RRC	OIL & GAS OIL & GAS		DUKE ENERGY SONORA I GAS PLANT	OCP#1209 OCP#1208	5.5 MILES SE OF SONORA DUKE ENERGY FIELD SERVICES (FORMERLY UPR)	30.511 30.5064	-100.578 -100.5883	BTEX HYDROCARBONS TPH, BTEX	0 0	6C 6C	2004 2016
SUTTON	RRC	OIL & GAS	7C	WL WHITEHEAD (BUD) COMPLAINT	CU-52714	14 MILES SW OF SONORA	30.424	-100.81	HYDROCARBONS	1C	6C	2006
SUTTON SUTTON	TCEQ TCEQ	WSD WSD	PDW PDW	SONORA INDUSTRIAL PARK SONORA INDUSTRIAL PARK	2180004 G2180004A	WELL 1 (2180004A) 1-50 YDS E OF OFFICE	30.53998 30.5399799 3	-100.670471 -100.6704712	TETRACHLOROETHENE TETRACHLOROETHENE		6C 6C	1999 2000
SWISHER	TCEQ	WAD	GPAT	PANHANDLE COOP TNRCC/TWDB	1117807	WELL NO 11-17-807 (SAMPLE NO S711016) (1117807)	34.631944	-101.955278	ATRAZINE	1B	6C	2006
SWISHER	TCEQ	WAD	GPAT	PANHANDLE COOP TNRCC/TWDB	1143112	WELL NO 11-43-112 (SAMPLE NO S712011) (1143112)	34.365556	-101.749444	ATRAZINE	1B	6C	2006
SWISHER	TCEQ	WSD	PDW	KRESS MUNICIPAL WATER SYSTEM	G2190002B	3-HWY 87 & FM 145	34.370159	-101.75071	CARBON TETRACHLORIDE	Z	6C	2002
SWISHER	TCEQ	WSD	PDW	KRESS MUNICIPAL WATER SYSTEM	G2190002B	3-HWY 87/FM 145	34.370159	-101.75071	ATRAZINE	2C	6C	2001
SWISHER	TCEQ	WSD	PDW	KRESS MUNICIPAL WATER SYSTEM	G2190002A	1-ELEVATED STRG	34.3657112 1	-101.7496414	ATRAZINE, BROMACIL, NAPHTHALENE	2C	6C	2001
SWISHER	TCEQ	WSD	PDW	KRESS MUNICIPAL WATER SYSTEM	G2190002A	1-ADJACENT TO ELEVATED ST	1 34.3657112 1	-101.7496414	BENZENE; CARBON TETRACHLORIDE; 1,2- DICHLOROETHANE;	Z	6C	2002
SWISHER	TCEQ	WSD	PDW	KRESS MUNICIPAL WATER SYSTEM	G2190002B	3 - HWY 87 /FM 145	34.370159	-101.75071	ETHYLBENZENE; XYLENES CARBON TETRACHLORIDE, MTBE		6E	2014

County	Agency	Division	Section	File Name	File Number	Location	Lat	Long	Contamination Description	Enf Status	Activity Status	Year Deleted
SWISHER	TCEQ	WSD	PDW	TULIA MUNICIPAL WATER SYSTEM	2190003	WELL 7 (G2190003F), WELL 8 (G2190003G), WELL 9 (G2190003H), WELL 10 (G2190003H), AND WELL 14 (G2190003L)	34.515152	-101.762139	ATRAZINE	2C	6E	1998
SWISHER	TCEQ	WSD	PDW	TULIA MUNICIPAL WATER	G2190003F	(G2190003L) 7- WELLFIELD NEAR PS 3	34.5151361 11	-101.76019444	ATRAZINE		6C	2000
TARRANT	TCEQ	ENF		SYSTEM BELL HELICOPTER /TEXTRON	32248	HWY 360 & AVE K, GRAND	32.773554	-97.061787	SOLVENT STORAGE TANKS	1	6C	2000
TARRANT	TCEQ	REM	CA	(PLANT 5) BORDEN CHEMICAL	31260	PRAIRIE 3221 E RANDOL MILL RD,	32.74904	-97.05126	BENZENE, TOLUENE	ЗA	6D	2000
TARRANT	TCEQ	REM	CA	MORTEX PRODUCT DBA SUMMIT MFG FT W	81897	ARLINGTON 76011 1200 MAXINE ST, FORT WORTH	32.777398	-97.277344	CHLORINATED SOLVENTS	OA	6C	2017
TARRANT	TCEQ	REM	DCRP	COMET 1-HOUR CLEANERS	DC0013	2107 D PIONEER PARKWAY, ARLINGTON	32.712	-97.07359	CHLORINATED SOLVENTS	5B, 2B	6C	2010
TARRANT	TCEQ	REM	DCRP	KELL CLEANERS	DC0289	6609 E LANCASTER AVE, FORT WORTH	32.7326826 9	-97.21777876	CHLORINATED SOLVENTS	5B	6C	2017
TARRANT	TCEQ	REM	DCRP	MIDCITY CLEANERS	DC0226	2816 CENTRAL DR, BEDFORD	32.8515	-97.1294	CHLORINATED SOLVENTS	5B	6C	2015
TARRANT	TCEQ	REM	DCRP	PARK AVENUE CLEANERS #2	DC0181	5206 RUFE SNOW DRIVE	32.504159	-97.141727	CHLORINATED SOLVENTS	0B, 2B, 5B	6C	2011
TARRANT	TCEQ	REM	DCRP	QUALITY DRY CLEANERS	DC0099	4610 WESTERN BLVD, SUITE 102, HALTOM CITY	32.8605	-97.2865	CHLORINATED SOLVENTS	5B	6C	2016
TARRANT	TCEQ	REM	VC	1301 NORTH COLLINS	2712	1301 COLLINS ST, ARLINGTON	32.451353	-97.054806	BTEX, 1,2- DICHLOROETHANE, TPH	OB	6D	2015
TARRANT	TCEQ	REM	VC	8TH AVENUE SHOPPING PLACE	2825	2603 8TH AVE, FORT WORTH	32.7137599 6	-97.34343241	TPH, VOCS	OB	6C	2017
TARRANT	TCEQ	REM	VC	ANADITE MANUFACTURING FACILITY	823	711 W HURST BLVD, HURST	32.80722	-97.18278	CHLORINATED SOLVENTS, TPH, VOCS, CHLORINATED SOLVENTS, METALS	OB	6C	2017
TARRANT	TCEQ	REM	VC	ARLINGTON BLOCK LOT R1 AND LOT R3	2671	912 - 934 NORTH COLLINS, ARLINGTON	32.7494	-97.098	CHLORINATED SOLVENTS	OB	6D	2015
TARRANT	TCEQ	REM	VC	CVS PHARMACY NO 10489	2666	8601 BOAT CLUB ROAD, FORT WORTH	32.880179	-97.426264	VINYL CHLORIDE	OB	6D	2015
TARRANT	TCEQ	REM	VC	FORMER ATMOS ENERGY BUILDING	2569	106 STADIUM DRIVE, ARLINGTON	32.738427	-97.083697	VOCS, SVOCS, METALS, TPH	OB	6D	2015
TARRANT	TCEQ	REM	VC	FORT WORTH CAN PLANT - MILLER	260	6600 WILL ROGERS BLVD, FORT WORTH	32.649166	-97.304166	CHLORINATED SOLVENTS	OB	6C	2017
TARRANT	TCEQ	REM	VC/IOP	FORMER PIONEER CONCRETE	47	617 EAST DALLAS ROAD, GRAPEVINE	32.93333	-97.07194	CHLORINATED HYDROCARBONS, METALS	0	6D	2000
TARRANT	TCEQ	REM	VC/VCP	1400 BERRY COMPANY LC	1170	3120 YUMA AVENUE, FT WORTH	32.70556	-97.30694	VOCS, PETROLEUM HYDROCARBONS	0	6C	2001
TARRANT	TCEQ	REM	VC/VCP	315 NORTH GREAT SOUTHWEST PARKWAY	1625	315 NORTH GREAT SOUTHWEST PARKWAY, ARLINGTON	32.7425	-97.046666	VOCS, METALS, TPH		6C	2003
TARRANT	TCEQ	REM	VC/VCP	ALBERTSON S NO 4181	1587	SWC RUFE SNOW AND GRAPEVINE HIGHWAY, RICHLAND HILLS	32.814722	-97.238333	VOCS, METALS, TPH		6C	2004
TARRANT	TCEQ	REM	VC/VCP	ALTA MESA/MC CART SHOPPING CENTER	1301	3504-3520 ALTA MESA BOULEVARD, FORT WORTH	32.650874	-97.367921	VOCS		6D	2005
TARRANT	TCEQ	REM	VC/VCP	ARMSTRONG HUGHES PROPERTY	321	12000 SOUTH PIPELINE ROAD, FORT WORTH	32.82111	-97.10694	TPH/METALS	0	6C	2000
TARRANT	TCEQ	REM	VC/VCP	BROOKS CROSSING SHOPPING CENTER	1201	6245 RUFE SNOW DRIVE, SUITE 750, WATAUGA	32.858449	-97.239119	CHLORINATED SOLVENTS	0	6C	2001
TARRANT	TCEQ	REM	VC/VCP	CHILL AIR OF TEXAS	1562	214 NW 25TH STREET, GRAND PRAIRIE	32.742042	-97.042397	CHLORIN ATED SOLVENTS		6C	2003
TARRANT	TCEQ	REM	VC/VCP	FORT WORTH CAN PLANT - MILLER BREWING	260	6600 WILL ROGERS BOULEVARD, FORT WORTH	32.649166	-97.304166	SOLVENTS	0	6D	1999
TARRANT	TCEQ	REM	VC/VCP	FREEMAN PONTIAC	1092	701 NORTHEAST LOOP 820,	32.822389	-97.206953	PETROLEUM	0	6C	2001
TARRANT	TCEQ	REM	VC/VCP	HARWOOD CENTRAL VILLAGE	541	HURST 2101-2113 HARWOOD ROAD,	32.85333	-97.13306	HYDROCARBON CHLORINATED SOLVENTS	0	6D	2001
TARRANT	TCEQ	REM	VC/VCP	SHOPPING CENTER MAYFIELD VILLAGE SHOPPING	132	BEDFORD 2501 MAYFIELD ROAD,	32.691967	-97.064699	CHLORINATED SOLVENTS	0	6C	2000
TARRANT	TCEQ	REM	VC/VCP	CENTER OVERLAND STAGE SHOPPING CENTER	1128	ARLINGTON 5705 - 5791 SOUTHWEST GREEN OAKS BLVD, ARLINGTON	32.67389	-97.19361	CHLORINATED SOLVENTS		6C	2005

County	Agency	Division	Section	File Name	File Number	Location	Lat	Long	Contamination Description	Enf Status	Activity Status	Year Deleted
TARRANT	TCEQ	REM	VC/VCP	TELITHA AKERS SURVEY	1042	745 AND 785 GRAPEVINE	32.85861	-97.18194	VOCS	0	6C	1999
TARRANT	TCEQ	REM	VC/VCP	THE INK COMPANY	1355	HIGHWAY, HURST 1139 NORTH CARRIER PARKWAY	32.826946	-96.858103	TPH		6C	
TARRANT	TCEQ	REM	VC/VCP	VANDERGRIFF ACURA DEALERSHIP	555	1333 EAST IH 20, ARLINGTON	32.677165	-97.084669	TPH, BTEX	0	6C	2000
TARRANT	TCEQ	REM	VC/VCP	W J HOLLAND SURVEY	168	SE CORNER US HWY 377/WALL-PRICE KELLER, KELLER	32.7699	-97.2901	METALS	0	6C	1998
TARRANT	TCEQ	REM	VCIO	1170 107TH STREET	1048	1170 107TH ST, GRAND PRAIRIE	32.7654880 6	-97.05744349	ETHYL BENZENE, XYLENE, BENZENE, TOLUENE		6C	2017
TARRANT	TCEQ	REM	VCIO	205 WEST HURST BLVD	1030	205 W HURST BLVD, HURST	32.8074060 7	-97.17201115	TETRACHLOROETHYLENE		6C	2017
TARRANT	TCEQ	REM	VCIO	AUTO IMPROVEMENTS	279	1018 W NORTHWEST HWY, GRAPEVINE	32.941	-97.088	TPH, ETHYL BENZENE, XYLENE, TOLUENE, BENZENE, LNAPL		6C	2017
TARRANT	TCEQ	WPD	MSW	ALLIED /MILL CREEK	MSW0020-8A	SOUTH OF FM 1886 & SILVER CREEK RD, 3.5 MI W SH 199	32.825	-97.525555	MW-3B: ARSENIC	2A	6C	2003
TARRANT	TCEQ	WPD	MSW	LAIDLAW /CITY OF FORT WORTH	MSW00464A	BETW LITTLE FOSSIL AND BIG FOSSIL CREEKS, S OF MIDWAY RD & ROCK ISLAND RR, 300 FT S OF SH 121, AND 0.4 MI N OF ELLIOT READERS RD, FORT WORTH	32.7866	-97.2433	MW-9, 103: VOCS (ACETONE; BENZENE; CHLOROBENZENE; 1,4- DICHLOROBENZENE)	2B	6C	1999
TARRANT	TCEQ	WPD	MSW	WASTE MANAGEMENT CITY OF FORT WORTH EASTSIDE LANDFILL	MSW01004C	S OF E 1ST STREET BETWEEN WEST FORK OF TRINITY RIVER AND RANDOL MILL RD	32.76	-97.27	MW-1R, 7: ARSENIC	2B	6C	2007
TARRANT	TCEQ	WSD	PDW	BENBROOK VILLAGE MOBILE HOME PARK	G2200293A	1	32.6096166 7	-97.53751944	PROPANE, BUTANES, PENTANES, HEXANES	2C	6C	2001
TARRANT	TCEQ	WSD	PDW	PELICAN BAY	G2200164M	AT ENTRY POINT 001	, 32.9210999 9	-97.5221305	TRICHLOROETHENE	х	6E	2001
TARRANT	TCEQ	WSD	PDW	PELICAN BAY	G2200164L	AT ENTRY POINT 001	, 32.9215666 7	-97.52227222	TRICHLOROETHENE	х	6E	2001
TARRANT TARRANT	TCEQ TCEQ	WSD WSD	PDW PDW	PELICAN BAY PELICAN BAY	G2200164? G2200164J	10-92 ACRES 10-92 ACRES	32.930397 32.9303972 22	-97.522708 -97.522708333	TRICHLOROETHENE TRICHLOROETHENE	Z 2D	6C 6C	2005 2000
TARRANT	TCEQ	WSD	PDW	SAMANTHA SPRINGS	G2200327B	SPRING 2 1800 BLOCK OF OTTINGER RD	32.9666527 78	-97.211780556	CIS-1,2- DICHLOROETHENE, 1,1- DICHLOROETHANE, 2- CHLOROPROPANE	2C	6C	2008
TARRANT	TCEQ	WSD	PDW	SAMANTHA SPRINGS	G2200327E	WELL 3	32.9563027 8	-97.22055833	MTBE	2C	6C	2009
TAYLOR TAYLOR	RRC RRC	OIL & GAS OIL & GAS		FISHER-WEBB INC LINDA HERMAN COMPLAINT	7B-5953 7B-5797	5 MILES SW OF TUSCOLA 4 MILES NORTH OF MERKEL	32.158 32.529	-99.857 -100.013	CHLORIDE NACL	2 5	6C 6C	1999 1999
TAYLOR	RRC	OIL & GAS	7B	UNIDENTIFIED	7B-7107	2 MILES SOUTH OF OVALO	32.145	-99.809	SALTWATER IN WATER WELL	2	6C	2001
TAYLOR	RRC	OIL & GAS	7B	UNIDENTIFIED	7B-8081	MERKEL TOWN LOT	32.302	-99.89	REFINED/WASTE OIL IN WELL	2D	6C	2006
TAYLOR	RRC	OIL & GAS		BML CRUDE OIL MARKETING	OCP#4442	BML 8 INCH CRUDE RELEASE	32.3879	-99.7169	CRUDE OIL	1C	6C	2012
TAYLOR TAYLOR	RRC TCEQ	OIL & GAS REM	DCRP	TEPPCO CRUDE OIL LLC FORMER KC CLEANERS	OCP#2331 DC0017	MERKEL STATION 254 SOUTH PIONEER DRIVE, ABILENE	32.45 32.2702	-100.08 -99.4644	BTEX, TPH CHLORINATED SOLVENTS	0 5B	6C 6C	2013 2014
TAYLOR TERRY	TCEQ TCEQ	REM WSD	VC/VCP PDW	VICTOR EQUIPMENT COMPANY CITY OF BROWNFIELD	1563 2230001	3501 MAPLE STREET, ABILENE	32.406875 33.185941	-99.723355 -102.271182	VOCS CARBON TETRACHLORIDE		6C 6C	2003 1999
TERRY	TCEQ	WSD	PDW	CITY OF BROWNFIELD	G2230001H	8-WEST STORY STREET	33.1858329 77	-102.27861023	CARBON TETRACHLORIDE		6E	2000
TITUS	TCEQ	WPD	MSW	PLEASANT OAKS LANDFILL	MSW00797A	3.8 MILES SW OF TITUS COUNTY, 1467 FEET S OF INTERSECTION OF FM 127 AND CR	33.1175	-95.00833	MW-3: VOCS (1,1- DICHLOROETHANE, CIS- 1,2-DICHLOROETHYLENE; VINYL CHLORIDE)	2B	6C	2010
TOM GREEN	RRC	OIL & GAS	7C	BOB BERRIE LANDOWNER	7C-2096	1.1 MILES NORTH OF HARRIET	31.557409	-100.317085	HYDROCARBONS	1C	6C	2000
TOM GREEN	RRC	OIL & GAS	7C	STUART SEIDEL COMPLAINT	7C-2183	2 MILES NORTH OF CHRISTOVAL	31.219	-100.497	HIGH CHLORIDES	1C	6C	2006

County	Agency	Division	Section	File Name	File Number	Location	Lat	Long	Contamination Description	Enf Status	Activity Status	Year Deleted
TOM GREEN	TCEQ	REM	CA	B & W FOUNDRY & MANUFACTURING	30537	512 UPTON STREET, SAN ANGELO	31.472216	-100.428349	LEAD, CHROMIUM	3	6C	2000
TOM GREEN	TCEQ	REM	CA	TEXAS DEPT OF TRANSPORTATION SAN ANGELO	98841	LOOP 306 & KNICKERBOCKER ROAD, SAN ANGELO	31.41406	-100.47445	METHYLENE, CHLORIDE, FORMALDEHYDE, BTEX	3B	6C	2000
TRAVIS	TAGD	BS/EACD	GCD	USGS TARGET MW	58-50-216	USGS (TARGET) MONITOR WELL-2300 W BEN WHITE	30.2322222	-97.7927778	DISSOLVED LEAD, CU, ZN, AI	1A	6C	2005
TRAVIS	TAGD	BS/EACD		COLD SPRINGS		COLORADO RIVER	30.28	-97.78	FECAL COLIFORM	1B,2D	6	2001
TRAVIS	TAGD	BS/EACD		MAIN BARTON SPRING		ZILKER PARK	30.263612	-97.771111	SEDIMENT, BACTERIA	1B	6	2001
TRAVIS	TCEQ	ENF		SOUTHWESTERN MOTOR REBUILDERS	52018	502 EAST BEN WHITE BOULEVARD	30.2200712 25	-97.75744882	LEAD	3	6C	2000
TRAVIS	TCEQ	REM	CA	COASTAL STATES CRUDE GATHERING CO	83388	AUSTIN	30.32498	-97.77229	BETX, TPH	2B	6D	2000
TRAVIS	TCEQ	REM	CA	GAVLON INDUSTRIES INC	30498	9808 S INTERREGIONAL HWY 35, AUSTIN 78745	30.1584	-97.79056	PAINT SOLVENTS, BENZENE	4	6D	2000
TRAVIS	TCEQ	REM	CA	HUNTSMAN PETROCHEMICAL CORP	30688	7114 N LAMAR BLVD AUSTIN 78752	30.339106	-97.719037	VOLATILE ORGANICS, METALS	2B	6C	2002
TRAVIS	TCEQ	REM	DCRP	AMERICAN CLEANERS	DC0097	309 W 5TH STREET, AUSTIN, TX	30.1604	-97.4447	CHLORINATED SOLVENTS	0B, 2B, 5B	6C	2011
TRAVIS	TCEQ	REM	DCRP	JACK BROWN BALCONES WOODS	DC0008	5114 BALCONES WOODS, AUSTIN	30.24	-97.45	CHLORINATED SOLVENTS	5B	6C	2015
TRAVIS	TCEQ	REM	DCRP	JACK BROWN CLEANERS	DC0088	3415 NORTHLAND	30.2	-97.47	CHLORINATED SOLVENTS	5B	6C	2013
TRAVIS	TCEQ	REM	DCRP	RICK'S CLEANERS - CAMERON	DC0203	5325 CAMERON ROAD	30.184043	-97.422631	CHLORINATED SOLVENTS	2B, 5B	6C	2012
TRAVIS	TCEQ	REM	DCRP	TIP TOP CLEANERS	DC0272	8315 BURNET RD, AUSTIN	30.363989	-97.728333	CHLORINATED SOLVENTS	5B	6C	2017
TRAVIS	TCEQ	REM	SSDAP	MARTINE SPRINGS - SLAUGHTER CREEK		10019 SOUTH IH-35, AUSTIN	30.153986	-97.786934	CHLOROFORM, TRICHLOROETHYLENE	1A&B, 2C, 3N,	6C	2010
TRAVIS	TCEQ	REM	SSDAT	GROUNDWATER PLUME LINCOLN PROPERTIES	FILED BY SITE NAME	CONGRESS AVENUE, AUSTIN	30.264082	-97.744798	HYROCARB ONS	4N, 5B 6C	6C	2000
TRAVIS	TCEQ	REM	VC/BSA	THE MARY LEE COMMUNITY	G034	1339 LAMAR SQUARE DRIVE, AUSTIN	30.254676	-97.764071	CHLORINATED SOLVENTS	0	6D	2001
TRAVIS	TCEQ	REM	VC/VCP	AMERICAN CLEANERS FACILITY	188	309-11 WEST 5TH STREET, AUSTIN	29.693415	-95.376461	SOLVENTS	0	6C	2000
TRAVIS	TCEQ	REM	VC/VCP	AUSTIN EXECUTIVE AIRPARK	941	811 HOWARD LANE, AUSTIN	30.41667	-97.66667	VOCS, SVOCS	0	6C	1999
TRAVIS	TCEQ	REM	VC/VCP	BLOCK 4, 100 COLORADO STREET	1110	100 COLORADO STREET, AUSTIN	30.263995	-97.746014	PAH, BTEX, TPH	0	6C	1999
TRAVIS	TCEQ	REM	VC/VCP	CHAMPION TRACT (BULL CREEK SHOOTING RANGE)	881	FM 2222 @ LOOP 360, AUSTIN	30.36667	-97.79167	METALS	0	6C	2002
TRAVIS	TCEQ	REM	VC/VCP	CHAMPIONS PROPERTY	1257	FM 2222 NEAR LOOP 360, AUSTIN	30.36528	-97.79528	LEAD	0	6E	2002
TRAVIS	TCEQ	REM	VC/VCP	GULF SERVICE STATION /AM	1568	1221 SOUTH IH- 35, AUSTIN	30.2455	-97.7343	VOCS, TPH		6C	2004
TRAVIS	TCEQ	REM	VC/VCP	HENSEL PHELPS CONSTRUCTION COMPANY INC	338	16021 NORTH IH 35, PFLUGERVIL LE	30.459078	-97.665176	TPH, METALS	0	6C	2000
TRAVIS	TCEQ	REM	VC/VCP	LITTLEFIELD PARKING GARAGE	673	508 BRAZOS STREET, AUSTIN	30.2675	-97.74139	ТРН	0	6C	2000
TRAVIS	TCEQ	REM	VC/VCP	PHILLIPS BUILDING	690	103 EAST 5TH STREET, AUSTIN	30.26639	-97.74222	TPH/SOLVEN TS	Ō	6C	1998
TRAVIS	TCEQ	REM	VC/VCP	RAILROAD TRACT 3	1379	1601 - 1613 EAST 5TH STREET, AUSTIN	30.261518	-97.725887	VOCS, SVOCS, METALS, TPH	0	6C	2002
TRAVIS	TCEQ	REM	VC/VCP	RAILROAD TRACT 4	1380	1912 EAST 5TH STREET, AUSTIN	30.260027	-97.722085	VOCS, SVOCS, METALS, TPH	0	6C	2002
TRAVIS	TCEQ	REM	VC/VCP	RAILROAD TRACT 5	1381	2305 - 1415 EAST 5TH STREET, AUSTIN	30.258623	-97.717712	VOCS, SVOCS, METALS, TPH	0	6C	2002
TRAVIS	TCEQ	REM	VC/VCP	TEXAS ELECTRIC COOPERATIVES INC	994	8140 BURNET ROAD, AUSTIN	30.360649	-97.729653	PCBS, TPH, VOCS, METALS	0	6C	2001
TRAVIS	TCEQ	REM	VCIO	METRIC 7 WAREHOUSE	1043	9715 BURNET RD BLDG 7, AUSTIN	30.3814171 1	-97.72295507	DICHLOROETHYLENE, 1,1-, DICHLOROETHANE, 1-1, ACETONE (2-PROPANONE), TRICHLOROETHYLENE, CHLOROFORM		6C	2017
TRAVIS	TCEQ	REM	VCIO	THINK EAST DEVELOPMENT SITE	1042	SHADY LN AND JAIN LN, AUSTIN	30.2619859 9	-97.68921551	TPH, TX1005, >C12-C28, TPH, TX1005, C6-C12		6C	2017

County	Agency	Division	Section	File Name	File Number	Location	Lat	Long	Contamination Description	Enf Status	Activity Status	Year Deleted
TRAVIS	TCEQ	REM	VCIO	TWO STORY OFFICE BUILDING	995	1165 AIRPORT BLVD, AUSTIN	30.2747726 9	-97.69798986	PROPYLBENZENE, N-, NAPHTHALENE, ACENAPHTHYLENE, ACENAPHTHENE, TRIMETHYLBENZENE, 1,2,4-, ANTHRACENE, BENZO-A-NTHRACENE, BENZO-A-PYRENE, BENZO- B-FLUORANTHENE, BENZO- G,H,I-PERYLENE, BENZO- FLUORANTHENE, CHRYSENE, DIBENZ-A,H- ANTHRACENE, FLUORANTHENE, FLUOREN		6C	2017
TRAVIS	TCEQ	REM		TRAVIS CTY/HWY 183 (FORMER IBM SITE): MW-10	N/A	ON S SIDE OF LITTLE WALNUT CREEK AND E SIDE OF US 183, AUSTIN	30.293637	97.660281	RADIUM 228, GROSS ALPHA RADIOACTIVITY	0	6C	1998
TRAVIS	TCEQ	WPD	MSW	CITY OF AUSTIN (FORMER MW- 4)	MSW00360A	SE OF BERGSTROM AFB, ALONG THE W SIDE OF FM 973, BETW FM 812 AND ONION	30.324982	-97.772293	VOCS (TCE, CIS-1,2- DICHLOROETHENE, 1,4- DICHLOROBENZENE,	2B	6C	1997
TRAVIS	TCEQ	WPD	MSW	TRAVIS COUNTY /HWY 290	MSW00684	CREEK, AUSTIN, TX 0.3 MI W OF GILES RD ON N SIDE OF US 290E, AUSTIN	30.3333	-97.6325	ACETONE, AND BENZENE) TOTAL ORGANIC CARBON, VOCS (CHLOROBENZENE; 1,4- DICHLOROBENZENE)	2B	6C	2000
FRAVIS	TCEQ	WPD	MSW	WASTE MANAGEMENT OF TEXAS AUSTIN COMMUNITY RECYCLING AND DISPOSAL FACILITY	MSW00249D	9900 GILES RD, AUSTIN TX 78754 9747	30.3375	-97.621388	MW-21: VOCS (CIS-1,2- DICHLOROETHYLENE)		6C	2013
RAVIS	TCEQ	WSD	PDW	HILL COUNTRY SPRINGS	S2270326A	1 - AT SPRING	30.1539833 33	-97.789641667	TRICHLOROETHENE	2C	6C	2007
JPTON	RRC	OIL & GAS	7C	EXXONMOBIL	OCP#1846	20 MILES NORTH OF RANKIN, SEC.3	31.515	-101.941	HYDROCARBON	1D	6C	2003
JPTON	RRC	OIL & GAS	7C	RAIDER O & G (NICKELL COMPLAINT)	7C-7214	10 MILES NE OF MCCAMEY	31.204713	-102.299108	HYDROCARBON	1C	6C	2006
JPTON JPTON	RRC RRC	OIL & GAS OIL & GAS		SHELL PIPELINE CO TRANSWESTERN/NORTHERN NATURAL		17 MILES N OF RANKIN 17 MILES NE OF RANKIN	31.471 31.397	-101.94 -101.735	BTEX, HYDROCARBS PCB	0 0	6C 6C	1999 1999
/AN ZANDT	TCEQ	REM	DCRP	TRADER'S SQUARE SHOPPING CENTER	DC0144	301 E HWY 243	32.545408	-95.864141	CHLORINATED SOLVENTS	5B	6C	2015
'AN ANDT	TCEQ	REM	SF	JCS COMPANY	SUP012	STATE HIGHWAY 198, CANTON	32.459279	-95.980115	ARSENIC	5B	6C	2013
ICTORIA	RRC	OIL & GAS	2	AURORA RESOURCES (PREV AEP GAS MKTG)	OCP#1101		28.798	-96.971	BTEX	0	6C	2006
/ICTORIA	RRC	OIL & GAS		CHARBULA	02-94-2377	4 MILES SE OF INEZ	28.866144	-96.733523	CHLORIDES	1C	6C	1994
/ICTORIA /ICTORIA	RRC TCEQ	OIL & GAS REM	2 VC/VCP	JEANSONNE COMPLAINT HALLIBURTON ENERGY SERVICES - VICTORIA	2-97-2748 1429	1 1/2 MILES WSW PLACEDO 101 HOLT ROAD, VICTORIA	28.683 28.841622	-96.851 -96.908074	CHLORIDE, TDS VOCS, SVOCS, METALS, TPH	1C	6C 6C	1997 2004
ICTORIA	TCEQ	REM	VC/VCP	ONE O'CONNOR PLAZA	1028	101 WEST GOODWIN STREET, VICTORIA	28.80056	-97.00583	BTEX, TPH	0	6C	1999
/ICTORIA	TCEQ	WSD	PDW	VICTORIA COUNTY WCID 1	G2350001B	5-HATCHET & COMMERCE	28.6473827 36	-96.89516449	BENZENE	2D	6C	2004
WALKER	TCEQ	REM	VC	FORMER J&W MINIT MART 5	2621	2423 SAM HOUSTON AVENUE, HUNTSVILLE	30.707374	-95.547084	VOCS, CHLORINATED SOLVENTS, TPH	OB	6D	2015
WALKER	TCEQ	REM	VC	FORMER MAGIC WASH WASHATERIA	2622	865 SOUTH SAM HOUSTON AVENUE - CURRENTLY 2433 SAM HOUSTON AVENUE, HUNTSVILLE	30.707148	-95.547067	VOCS, CHLORINATED SOLVENTS, TPH	OB	6D	2015
WALLER	TCEQ	REM	VC/VCP	PAVESTONE COMPANY, LP	1233	30001 KATY BROOKSH IRE ROAD, KATY	29.78535	-95.871247	VOCS, METALS		6D	2005
WALLER	TCEQ	REM	VC/VCP	PROGRESSIVE METALS PROPERTY	185	19814 G H CIRCLE, WALLER	30.05	-95.95	METALS	0	6C	1998
WARD	RRC	O&G		FORMER ESTES NATURAL GAS PLANT (UT LANDS)	OCP#1116	KINDER MORGAN, INC	31.5319	-102.9903	TPH, BTEX, PSH	0	6C	2017
WARD	RRC	OIL & GAS	8	NORTH CRAWAR- TRANSWESTERN PLANT	OCP#1750	SE OF MONAHANS	31.5336111 1	-102.7716667	HYDROCARBONS	0	6C	2006

County	Agency	Division	Section	File Name	File Number	Location	Lat	Long	Contamination Description	Enf Status	Activity Status	Year Deleted
WARD	RRC	Oil & Gas	08	NORTHERN NATURAL GAS (FORMERLY ENRON,	OCP#1257	LOCKRIDGE GAS PLANT	31.44	-103.05	ТРН	0	6C	2014
WARD	RRC	OIL & GAS		TRANSWESTERN PIPELINE) BLOCK 16 COMMON POINT	OCP#2990	3 MILES SOUTH OF PYOTE	31.4898	-103.1078	COND. IN GW	0	6C	2012
WASHINGT ON	TCEQ	WPD	MSW	(MULTI OPER.) CITY OF BRENHAM LANDFILL	MSW01230	BETWEEN JUNCTION OF COUNTY ROAD 81 AND COUNTY ROAD 82 3 MILES NE OF BRENHAM CITY LMTS	30.2	-96.34		2A	6C	2009
WEBB	RRC	OIL & GAS	04	FREER 44 COMPRESSOR STATION	OCP#2186	EL PASO CORP	27.9425	-98.8739	TPH, BTEX, PSH	0	6C	2016
WEBB	RRC	Oil & Gas	04	NAVARRO MIDSTREAM, FORMERLY HPL/AEP/CERRITO GATHERING CO	OCP#1256	LAS TIENDAS METER STATION	27.89	-99.654	TPH, BTEX	0	6C	2014
WEBB	RRC	OIL & GAS		KOCH	OCP#1517	LAT 27.6631 LONG -98.8141 (LOPEZ RANCH)	27.6631	-98.8141	BTEX, PSH	0	6C	2008
WEBB	TCEQ	REM	CA	LAREDO AIR FORCE BASE LAREDO	T1612	LAREDO TX, LAREDO	27.53278	-99.472046	METALS	1A	6C	2017
WEBB	TCEQ	WPD	MSW	CITY OF LAREDO LANDFILL	MSW01693A	2 MI E OF INTX OF LOOP 20 & US HWY 359. 6912 TX HWY 359 LAREDO TX 78044	27.49	-99.41		2A	6C	2009
WHARTON	RRC	OIL & GAS	3	JIMMY KAINEN COMPLAINT	03-5334	1 MILE NE OF EL CAMPO	29.228	-96.276	CHLORIDE, TDS	1C	6C	2000
WHARTON	RRC	OIL & GAS	3	MOERS COMPLAINT	3-5090	3 1/2 MILES S. OF WHARTON	29.27	-96.1	NACL, TDS	1C	6C	1997
WHARTON	RRC	OIL & GAS	3	TREYBIG COMPLAINT	3-5617	3 MILES SW OF LANE CITY	29.186	-96.062	NACL	1C	6C	2006
WICHITA	RRC	OIL & GAS		CONOCO INC/MITCHELL ROAD	OCP#1168	WICHITA COUNTY REG, 5 MI W OF IOWA PARK	33.9228	-98.7916	CRUDE OIL	1A	6C	2011
WICHITA	TCEQ	REM	CA	BURGESS MANNING	69765	1011 VERMONT ST, WICHITA FALLS	33.925672	-98.510556	CHLORINATED SOLVENTS	OB	6C	2017
WICHITA	TCEQ	REM	CA	SHEPPARD ACCESS ROAD	81877	1100 SHEPPARD ACCESS, WICHITA FALLS	33.928412	-98.508293	BTEX, SVOC	2C	6C	2000
WICHITA	TCEQ	REM	VC/VCP	SOUTHWEST PLAZA SHOPPING CENTER	1382	4701 SOUTHWEST PARKWAY, SUITE 24	33.857283	-98.563368	CHLORINATED SOLVENTS		6E	2005
WILLACY	TCEQ	REM		CITY OF RAYMONDVILLE: MW- 13, 14, AND 16	MSW00189	2.8 MI W OF US 77, 3.9 MI N OF SH 186, RAYMONDVILLE	26.540833	97.85	CHLORIDE, TOTAL ORGANIC CARBON	2A	6C	1998
WILLIAMS ON	TCEQ	REM	CA	ALAMO CONCRETE PRODUCTS	T1978	FM 2243, GEORGETOWN	30.607445	-97.715199	PERCHLORATE	1A	6C	2006
WILLIAMS	TCEQ	REM	CA	TEXAS CRUSHED STONE	T2058	5300 S IH 35, GEORGETOWN	30.576111	-97.696666	PERCHLORATE	1A	6C	2006
WILLIAMS ON	TCEQ	REM	VC/VCP	BASLER ELECTRIC CIRCUITS	412	204 HIGHLAND DRIVE, TAYLOR	30.56667	-97.38333	METALS		6C	
WILLIAMS	TCEQ	WSD	PDW	BRUSHY CREEK MUNICIPAL UTILITY DISTRICT	G2460061B	2	30.5225305 56	-97.704794444	RAW SEWAGE		6E	2000
WILLIAMS	TCEQ	WSD	PDW	CITY OF GEORGETOWN	G2460001F	10-S SIDE PLNT	30.61978	-97.681396	PERCHLORATE	Z	6C	2003
WILLIAMS	TCEQ	WSD	PDW	CITY OF GEORGETOWN	G2460001G	11-S SIDE PLNT	30.61974	-97.681541	PERCHLORATE	Z	6C	2003
WILLIAMS	TCEQ	WSD	PDW	CITY OF GEORGETOWN	G2460001C	5-SAN GABRIEL P	30.650021	-97.668922	PERCHLORATE	Z	6C	2003
WILLIAMS ON	TCEQ	WSD	PDW	CITY OF GEORGETOWN	G2460001B	2-DOWNTOWN PLT	30.635981	-97.679543	PERCHLORATE	Z	6C	2003
WILLIAMS	TCEQ	WSD	PDW	CITY OF GEORGETOWN	G2460001A	1-DOWNTOWN PLT	30.635839	-97.679832	PERCHLORATE	2D	6C	2003
WILLIAMS	TCEQ	WSD	PDW	CITY OF GEORGETOWN	G2460001J	9-SAN GABRIEL P	30.650009	-97.670288	PERCHLORATE	Z	6C	2003
WILLIAMS ON	TCEQ	WSD	PDW	CITY OF ROUND ROCK	G2460003G	7-SPRING STREET	30.5128002 17	-97.674911499	MERCURY	Z	6A	2003
WILLIAMS	TCEQ	WSD	PDW	CITY OF ROUND ROCK	G2460003K	11-S WESTINGHOU	30.578846	-97.687439	PERCHLORATE	Z	6C	2003
WILLIAMS ON	TCEQ	WSD	PDW	CITY OF THRALL	G2460015B	2-NW WELL	30.5922203 1	-97.30071259	ATRAZINE	2C	6C	2002
WILLIAMS	TCEQ	WSD	PDW	CITY OF THRALL	G2460015C	3-E WELL	30.5922203 1	-97.3004303	ATRAZINE, METOLACHLOR	2C	6C	2002
WINKLER	TCEQ	WSD	PDW	CITY OF KERMIT	G2480001H	TEXAS & KERMIT	31.8472156 52	-103.10248566	TRICHLORO ETHENE		6C	2000
WINKLER	TCEQ	WSD	PDW	CITY OF KERMIT	G2480001I	SANTA ROSA 4 @ CAMPBELL &	52 31.8546676 64	-103.08792114	TETRACHLOROETHENE	2D	6C	2002

County	Agency	Division	Section	File Name	File Number	Location	Lat	Long	Contamination Description	Enf Status	Activity Status	Year Deleted
WINKLER WINKLER	TCEQ TCEQ	WSD WSD	PDW PDW	CITY OF KERMIT CITY OF KERMIT	2480001 G2480001J	WALTON 1 @ CAMPBELL & B,	31.846748 31.8539695 74	-103.09653 -103.0879364	TRICHLOROETHENE TETRACHLOROETHENE	2D	6C 6C	1999 2002
WINKLER	TCEQ	WSD	PDW	CITY OF KERMIT	G2480001F	SANTA ROSA 1 @ OAKLAWN &	31.8518409 73	-103.08970642	TETRACHLOROETHENE	2D	6C	2002
WISE	RRC	OIL & GAS	09	DECATUR COMPRESSOR STATION FACILITY	OCP#1046	TARGA RESOURCES(FORMER DYNEGY /TRIDENT USA/OXY USA/)	33.2667	-97.6208	ТРН	0	6C	2016
WISE	RRC	OIL & GAS	9	MEC BUSEY UNIT	OCP#1549	5 MILES E OF BRIDGEPORT	33.211	-97.673	CONDENSATE	0	6C	2006
WISE	TCEQ	WSD	PDW	CITY OF CHICO EAST	G2490004L	4 - 42 ACRE	33.3006095 9	-97.78914642	BENZENE	2D	6C	2003
WISE	TCEQ	WSD	PDW	CITY OF CHICO EAST	G2490004M	5 - 42 ACRE	33.2996788	-97.78941345	BENZENE	2D	6C	2003
WOOD	RRC	OIL & GAS	-	AMOCO - WEST YANTIS PLANT	-0-	4 MILES NW OF YANTIS	32.97	-95.623	HYDROCARBONS & NACL	0	6C	1996
WOOD	RRC	OIL & GAS		KURILECZ COMPLAINT	06-7699	EARL LEE UNIT	32.685951	-95.250751	NACL	1C	6C	1996
YOAKUM	RRC	OIL & GAS		JOE DEATON COMPLAINT		7 MILES NNW OF DENVER CITY	33.058	-102.878	WATER WELL SALTY	1C	6C	2000
YOAKUM	RRC	OIL & GAS	8A	SANDYLAND UNDERGROUND WATER CONSERVATION DISTRICT	8A-0957	5 MILES NW OF TOKIO	33.233	-102.646	CHLORIDES	2	6C	1994
YOAKUM	RRC	OIL & GAS		SANDYLAND UWCD COMPLAINT		1 MILE SW OF DENVER CITY	32.954	-102.842	METHANE/GAS IN GW, CO	2	6C	2001
YOAKUM	RRC	OIL & GAS	8A	VULCAN CHEMICALS COMPANY	OCP#1103	2.5 MILES EAST OF DENVER CITY	32.9683	-102.8031	BRINE	2D	6C	2006
YOAKUM	RRC	OIL & GAS	8A	WESTERN FRONT COMPLAINT	8A-3197	DENVER CITY	32.964	-102.83	NACL	1C	6C	1997
YOAKUM	TAGD	SLUWCD		TONY WINN	24-58-503	NW4 SECTION 675 - JOHN H. GIBSON SURVEY	33.077222	-102.797777	CHLORIDE	1	6C	1995
YOAKUM	TCEQ	REM	VC/BSA	DELUXE CLEANERS BUILDING	G041	416 NORTH MAIN, DENVER CITY	32.968124	-102.829245	CHLORINATED SOLVENTS		6C	
YOAKUM	TCEQ	WSD	PDW	DENVER CITY, CITY OF	2510001	WELL 11 (G2510001F) - SW END OF E-W AIRPORT RUNWAY, NW OF DENVER CITY	32.975706	-102.851017	ALKANES, PROPANES, CYCLOPENTANE, THIPOPHENE, SEC-BUTYL BENZENE	2C	6E	1998
YOAKUM	TCEQ	WSD	PDW	DENVER CITY, CITY OF	G2510001F	11-1/2 MI W OF WELL 10	32.9757055 56	-102.85101667	ALKANES, PROPANES, CYCLOPENTANE, THIPOPHENE, SEC-BUTYL BENZENE		6E	2000
YOUNG	RRC	OIL & GAS		SEMINOLE	OCP#1646	SOUTH BEND STATION	33.0012	-98.6845	CRUDE OIL	0	6C	2011