
UTSA PHASE IV HOUSING

Recharge Zone Exception Request



UTSA PHASE IV HOUSING

Recharge Zone Exception Request

April 2023







April 5, 2023

Ms. Lillian Butler Texas Commission on Environmental Quality (TCEQ) Region 13 14250 Judson Road San Antonio, Texas 78233-4480

Re: UTSA Phase IV Housing Recharge Zone Exception Application

Dear Ms. Butler:

Please find included herein the UTSA Phase IV Housing Recharge Zone Exception Application. This Recharge Zone Exception Application has been prepared in accordance with the Texas Administrative Code (30 TAC 213) and current policies for development over the Edwards Aquifer Recharge Zone.

This Recharge Zone Exception Application applies to an approximate 1.33-acre site as identified by the project limits. Please review the plan information for the items it is intended to address. If acceptable, please provide a written approval of the plan in order that construction may begin at the earliest opportunity.

Appropriate review fees (\$500) and fee application are included. If you have questions or require additional information, please do not hesitate to contact me at your earliest convenience.

Sincerely, Pape-Dawson Engineers, Inc.

T. Diamon

ason T. Diamond, P.E. Vice President

Attachments

P:\74\91\55\Word\Reports\Exception\230403a1.docx

Transportation | Water Resources | Land Development | Surveying | Environmental

EDWARDS AQUIFER APPLICATION COVER PAGE (TCEQ-20705)

Texas Commission on Environmental Quality Edwards Aquifer Application Cover Page

Our Review of Your Application

The Edwards Aquifer Program staff conducts an administrative and technical review of all applications. The turnaround time for administrative review can be up to 30 days as outlined in 30 TAC 213.4(e). Generally administrative completeness is determined during the intake meeting or within a few days of receipt. The turnaround time for technical review of an administratively complete Edwards Aquifer application is 90 days as outlined in 30 TAC 213.4(e). Please know that the review and approval time is directly impacted by the quality and completeness of the initial application that is received. In order to conduct a timely review, it is imperative that the information provided in an Edwards Aquifer application include final plans, be accurate, complete, and in compliance with <u>30 TAC 213</u>.

Administrative Review

1. <u>Edwards Aquifer applications</u> must be deemed administratively complete before a technical review can begin. To be considered administratively complete, the application must contain completed forms and attachments, provide the requested information, and meet all the site plan requirements. The submitted application and plan sheets should be final plans. Please submit one full-size set of plan sheets with the original application, and half-size sets with the additional copies.

To ensure that all applicable documents are included in the application, the program has developed tools to guide you and web pages to provide all forms, checklists, and guidance. Please visit the below website for assistance: <u>http://www.tceq.texas.gov/field/eapp</u>.

- 2. This Edwards Aquifer Application Cover Page form (certified by the applicant or agent) must be included in the application and brought to the administrative review meeting.
- 3. Administrative reviews are scheduled with program staff who will conduct the review. Applicants or their authorized agent should call the appropriate regional office, according to the county in which the project is located, to schedule a review. The average meeting time is one hour.
- 4. In the meeting, the application is examined for administrative completeness. Deficiencies will be noted by staff and emailed or faxed to the applicant and authorized agent at the end of the meeting, or shortly after. Administrative deficiencies will cause the application to be deemed incomplete and returned.

An appointment should be made to resubmit the application. The application is re-examined to ensure all deficiencies are resolved. The application will only be deemed administratively complete when all administrative deficiencies are addressed.

- 5. If an application is received by mail, courier service, or otherwise submitted without a review meeting, the administrative review will be conducted within 30 days. The applicant and agent will be contacted with the results of the administrative review. If the application is found to be administratively incomplete, it can be retrieved from the regional office or returned by regular mail. If returned by mail, the regional office may require arrangements for return shipping.
- 6. If the geologic assessment was completed before October 1, 2004 and the site contains "possibly sensitive" features, the assessment must be updated in accordance with the *Instructions to Geologists* (TCEQ-0585 Instructions).

Technical Review

- 1. When an application is deemed administratively complete, the technical review period begins. The regional office will distribute copies of the application to the identified affected city, county, and groundwater conservation district whose jurisdiction includes the subject site. These entities and the public have 30 days to provide comments on the application to the regional office. All comments received are reviewed by TCEQ.
- 2. A site assessment is usually conducted as part of the technical review, to evaluate the geologic assessment and observe existing site conditions. The site must be accessible to our staff. The site boundaries should be

clearly marked, features identified in the geologic assessment should be flagged, roadways marked and the alignment of the Sewage Collection System and manholes should be staked at the time the application is submitted. If the site is not marked the application may be returned.

- 3. We evaluate the application for technical completeness and contact the applicant and agent via Notice of Deficiency (NOD) to request additional information and identify technical deficiencies. There are two deficiency response periods available to the applicant. There are 14 days to resolve deficiencies noted in the first NOD. If a second NOD is issued, there is an additional 14 days to resolve deficiencies. If the response to the second notice is not received, is incomplete or inadequate, or provides new information that is incomplete or inadequate, the application must be withdrawn or will be denied. Please note that because the technical review is underway, whether the application is withdrawn or denied **the application fee will be forfeited**.
- 4. The program has 90 calendar days to complete the technical review of the application. If the application is technically adequate, such that it complies with the Edwards Aquifer rules, and is protective of the Edwards Aquifer during and after construction, an approval letter will be issued. Construction or other regulated activity may not begin until an approval is issued.

Mid-Review Modifications

It is important to have final site plans prior to beginning the permitting process with TCEQ to avoid delays.

Occasionally, circumstances arise where you may have significant design and/or site plan changes after your Edwards Aquifer application has been deemed administratively complete by TCEQ. This is considered a "Mid-Review Modification". Mid-Review Modifications may require redistribution of an application that includes the proposed modifications for public comment.

If you are proposing a Mid-Review Modification, two options are available:

- If the technical review has begun your application can be denied/withdrawn, your fees will be forfeited, and the plan will have to be resubmitted.
- TCEQ can continue the technical review of the application as it was submitted, and a modification application can be submitted at a later time.

If the application is denied/withdrawn, the resubmitted application will be subject to the administrative and technical review processes and will be treated as a new application. The application will be redistributed to the affected jurisdictions.

Please contact the regional office if you have questions. If your project is located in Williamson, Travis, or Hays County, contact TCEQ's Austin Regional Office at 512-339-2929. If your project is in Comal, Bexar, Medina, Uvalde, or Kinney County, contact TCEQ's San Antonio Regional Office at 210-490-3096

Please fill out all required fields below and submit with your application.

1. Regulated Entity N			2. Regulated Entity No.:								
3. Customer Name:							4. Customer No.:				
5. Project Type: (Please circle/check one)	New		Modification			Exter	nsion	Exception			
6. Plan Type: (Please circle/check one)	WPAP CZP		SCS	UST	AST	EXP	EXT	Technical Clarification	Optional Enhanced Measures		
7. Land Use: (Please circle/check one)	Resider	ntial	Non-r	residen	itial)	8. Sit	e (acres):			
9. Application Fee:			10. P	ermai	nent I	BMP(s):				
11. SCS (Linear Ft.):			12. As	ST/US	ST (N	o. Tar	nks):				
13. County:			14. W	aters	hed:						

Application Distribution

Instructions: Use the table below to determine the number of applications required. One original and one copy of the application, plus additional copies (as needed) for each affected incorporated city, county, and groundwater conservation district are required. Linear projects or large projects, which cross into multiple jurisdictions, can require additional copies. Refer to the "Texas Groundwater Conservation Districts within the EAPP Boundaries" map found at:

http://www.tceq.texas.gov/assets/public/compliance/field_ops/eapp/EAPP%20GWCD%20map.pdf

For more detailed boundaries, please contact the conservation district directly.

	Austin	Region	
County:	Hays	Travis	Williamson
Original (1 req.)			
Region (1 req.)			
County(ies)			
Groundwater Conservation District(s)	Edwards Aquifer Authority Barton Springs/ Edwards Aquifer Hays Trinity Plum Creek	Barton Springs/ Edwards Aquifer	NA
City(ies) Jurisdiction	Austin Buda Dripping Springs Kyle Mountain City San Marcos Wimberley Woodcreek	Austin Bee Cave Pflugerville Rollingwood Round Rock Sunset Valley West Lake Hills	Austin Cedar Park Florence Georgetown Jerrell Leander Liberty Hill Pflugerville Round Rock

	Sa	an Antonio Region			
County:	Bexar	Comal	Kinney	Medina	Uvalde
Original (1 req.)					
Region (1 req.)					
County(ies)			_		
Groundwater Conservation District(s)	Edwards Aquifer Authority Trinity-Glen Rose	Edwards Aquifer Authority	Kinney	EAA Medina	EAA Uvalde
City(ies) Jurisdiction	Castle Hills Fair Oaks Ranch Helotes Hill Country Village Hollywood Park San Antonio (SAWS) Shavano Park	Bulverde Fair Oaks Ranch Garden Ridge New Braunfels Schertz	NA	San Antonio ETJ (SAWS)	NA

O:\Public\WORD\Reports-Covers-Dividers\TCEQ\CZP\f-20705_Edwards_Aquifer_application_cover.pdf

I certify that to the best of my knowledge, that the application is complete and accurate. This application is hereby submitted to TCEQ for administrative review and technical review.

Print Name of Customer/Authorized Agent

04/05/2023 Date

FOR TCEQ INTERNAL USE ONL	.Y					
Date(s)Reviewed:		Date Administratively Complete:				
Received From:		Correct Number of Copies:				
Received By:		Distribut	ion Date:			
EAPP File Number:		Complex:				
Admin. Review(s) (No.):		No. AR Rounds:				
Delinquent Fees (Y/N):		Review Time Spent:				
Lat./Long. Verified:		SOS Cust	omer Verification:			
Agent Authorization Complete/Notarized (Y/N):		Fee	Payable to TCEQ (Y/N):			
Core Data Form Complete (Y/N):		Signed (Y/N):				
Core Data Form Incomplete Nos.:		Less than 90 days ol				

GENERAL INFORMATION FORM (TCEQ-0587)

General Information Form

Texas Commission on Environmental Quality

For Regulated Activities on the Edwards Aquifer Recharge and Transition Zones and Relating to 30 TAC §213.4(b) & §213.5(b)(2)(A), (B) Effective June 1, 1999

To ensure that the application is administratively complete, confirm that all fields in the form are complete, verify that all requested information is provided, consistently reference the same site and contact person in all forms in the application, and ensure forms are signed by the appropriate party.

Note: Including all the information requested in the form and attachments contributes to more streamlined technical reviews.

Signature

To the best of my knowledge, the responses to this form accurately reflect all information requested concerning the proposed regulated activities and methods to protect the Edwards Aquifer. This **General Information Form** is hereby submitted for TCEQ review. The application was prepared by:

Print Name of Customer/Agent: Jason T. Diamond, P.E.

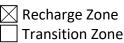
Date: 04/05/2023

Signature of Customer/Agent:

ason T. Siamon

Project Information

- 1. Regulated Entity Name: UTSA Phase IV Housing
- 2. County: Bexar
- 3. Stream Basin: Leon Creek
- 4. Groundwater Conservation District (If applicable): Edawards Auifer Authority
- 5. Edwards Aquifer Zone:



6. Plan Type:

WPAP
SCS

Modification
AST

🗌 UST

Exception Request

7. Customer (Applicant):

Contact Person: <u>Corrina Green</u> Entity: <u>University of Texas at San Antonio</u> Mailing Address: <u>One UTSA Circle</u> City, State: <u>San Antonio, TX</u> Telephone: <u>(210) 458-8072</u> Email Address: <u>corrina.green@utsa.edu</u>

Zip: <u>78249</u> FAX: _____

8. Agent/Representative (If any):

Contact Person: Jason T. Diamond, P.E.Entity: Pape-Dawson Engineers, Inc.Mailing Address: 2000 NW Loop 410City, State: San Antonio, TexasTelephone: (210) 375-9000Email Address: Jdiamond@pape-dawson.com

Zip: <u>78213</u> FAX: <u>(210) 375-9010</u>

9. Project Location:

The project site is located inside the city limits of <u>San Antonio</u>.

- The project site is located outside the city limits but inside the ETJ (extra-territorial jurisdiction) of ______.
- The project site is not located within any city's limits or ETJ.
- 10. The location of the project site is described below. The description provides sufficient detail and clarity so that the TCEQ's Regional staff can easily locate the project and site boundaries for a field investigation.
 - <u>From TCEQ's Regional office, head north on Judson Road approximately 2.5 miles to</u> <u>Loop 1604. Turn left onto 1604 and travel west approximately 14.3 miles to La</u> <u>Cantera Pakway and turn left. Travel south onto UTSA campus. Site is loacted 500 ft</u> <u>south east of Margaret Tobin Ave and Barshop Blvd intersection.</u>
- 11. Attachment A Road Map. A road map showing directions to and the location of the project site is attached. The project location and site boundaries are clearly shown on the map.
- 12. Attachment B USGS / Edwards Recharge Zone Map. A copy of the official 7 ½ minute USGS Quadrangle Map (Scale: 1" = 2000') of the Edwards Recharge Zone is attached. The map(s) clearly show:
 - Project site boundaries.
 - USGS Quadrangle Name(s).
 - Boundaries of the Recharge Zone (and Transition Zone, if applicable).
 - 🛛 Drainage path from the project site to the boundary of the Recharge Zone.

- 13. The TCEQ must be able to inspect the project site or the application will be returned. Sufficient survey staking is provided on the project to allow TCEQ regional staff to locate the boundaries and alignment of the regulated activities and the geologic or manmade features noted in the Geologic Assessment.
 - Survey staking will be completed by this date: when advised by TCEQ of site visit
- 14. Attachment C Project Description. Attached at the end of this form is a detailed narrative description of the proposed project. The project description is consistent throughout the application and contains, at a minimum, the following details:
 - 🛛 Area of the site
 - ____Offsite areas
 - Impervious cover
 - Permanent BMP(s)
 - Proposed site use
 - Site history
 - Previous development
 - 🔀 Area(s) to be demolished
- 15. Existing project site conditions are noted below:
 - Existing commercial site
 - Existing industrial site
 - Existing residential site
 - Existing paved and/or unpaved roads
 - Undeveloped (Cleared)
 - Undeveloped (Undisturbed/Uncleared)
 - Other: <u>sensitive feature buffer</u>

Prohibited Activities

- 16. I am aware that the following activities are prohibited on the Recharge Zone and are not proposed for this project:
 - (1) Waste disposal wells regulated under 30 TAC Chapter 331 of this title (relating to Underground Injection Control);
 - (2) New feedlot/concentrated animal feeding operations, as defined in 30 TAC §213.3;
 - (3) Land disposal of Class I wastes, as defined in 30 TAC §335.1;
 - (4) The use of sewage holding tanks as parts of organized collection systems; and
 - (5) New municipal solid waste landfill facilities required to meet and comply with Type I standards which are defined in §330.41(b), (c), and (d) of this title (relating to Types of Municipal Solid Waste Facilities).
 - (6) New municipal and industrial wastewater discharges into or adjacent to water in the state that would create additional pollutant loading.

- 17. I am aware that the following activities are prohibited on the Transition Zone and are not proposed for this project:
 - (1) Waste disposal wells regulated under 30 TAC Chapter 331 (relating to Underground Injection Control);
 - (2) Land disposal of Class I wastes, as defined in 30 TAC §335.1; and
 - (3) New municipal solid waste landfill facilities required to meet and comply with Type I standards which are defined in §330.41 (b), (c), and (d) of this title.

Administrative Information

18. The fee for the plan(s) is based on:

- For a Water Pollution Abatement Plan or Modification, the total acreage of the site where regulated activities will occur.
- For an Organized Sewage Collection System Plan or Modification, the total linear footage of all collection system lines.
- For a UST Facility Plan or Modification or an AST Facility Plan or Modification, the total number of tanks or piping systems.
- A request for an exception to any substantive portion of the regulations related to the protection of water quality.
- A request for an extension to a previously approved plan.
- 19. Application fees are due and payable at the time the application is filed. If the correct fee is not submitted, the TCEQ is not required to consider the application until the correct fee is submitted. Both the fee and the Edwards Aquifer Fee Form have been sent to the Commission's:

TCEQ cashier

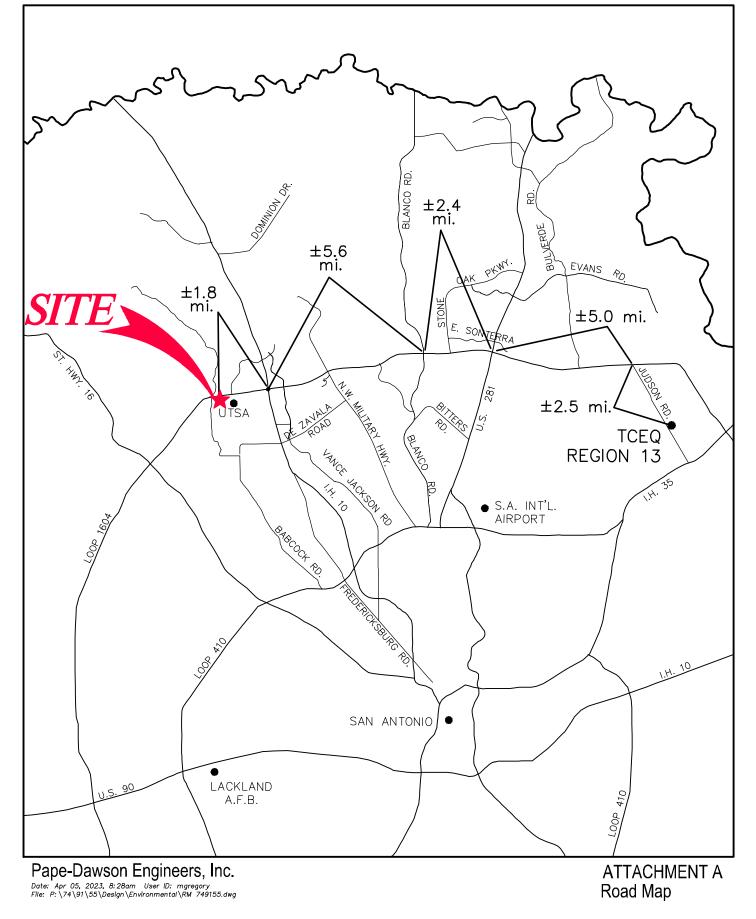
 Austin Regional Office (for projects in Hays, Travis, and Williamson Counties)
 San Antonio Regional Office (for projects in Bexar, Comal, Kinney, Medina, and Uvalde Counties)

- 20. Submit one (1) original and one (1) copy of the application, plus additional copies as needed for each affected incorporated city, groundwater conservation district, and county in which the project will be located. The TCEQ will distribute the additional copies to these jurisdictions. The copies must be submitted to the appropriate regional office.
- 21. \square No person shall commence any regulated activity until the Edwards Aquifer Protection Plan(s) for the activity has been filed with and approved by the Executive Director.

ATTACHMENT A

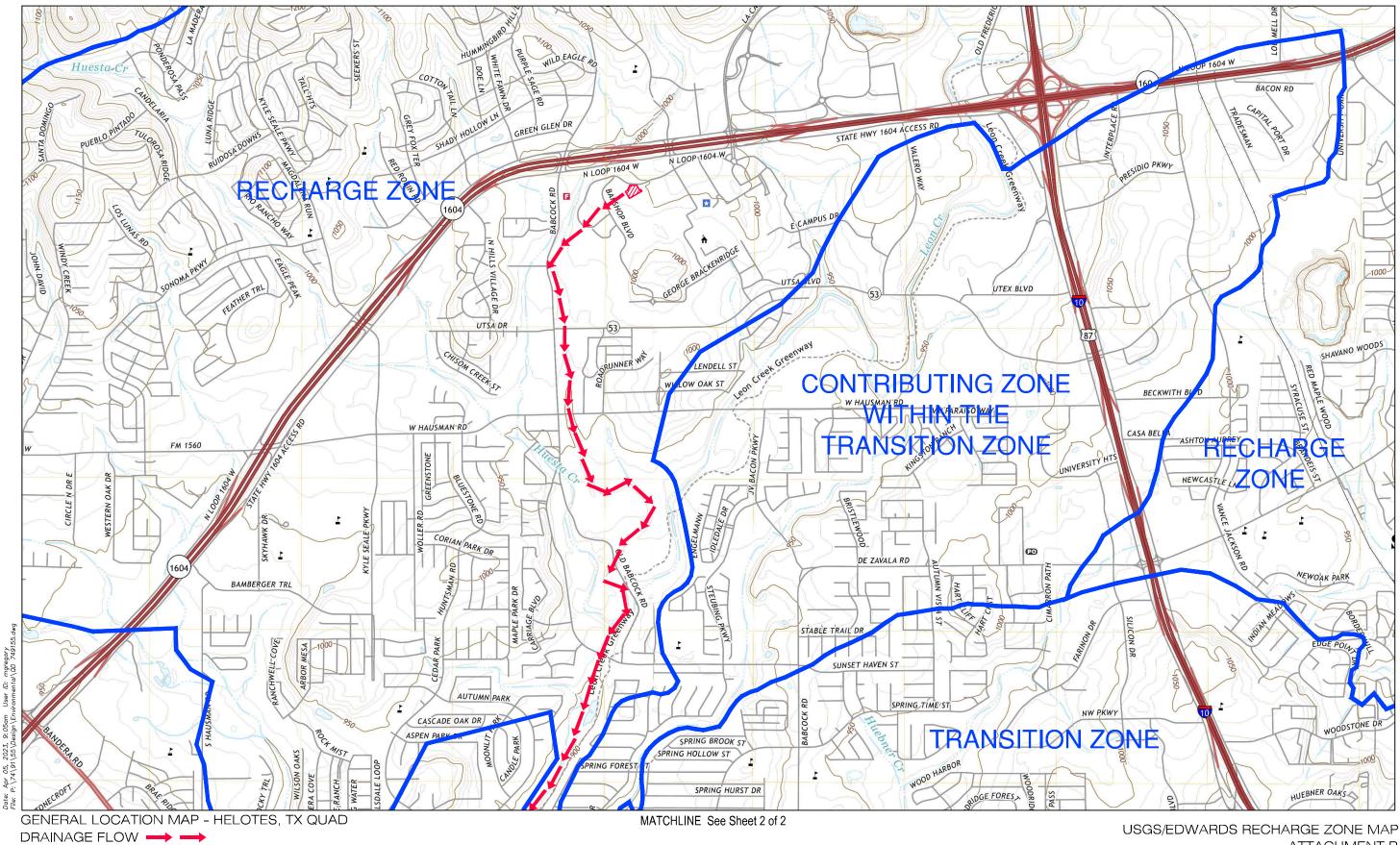
UTSA PHASE IV HOUSING Recharge Zone Exception Request





ATTACHMENT B

UTSA PHASE IV HOUSING Recharge Zone Exception Request

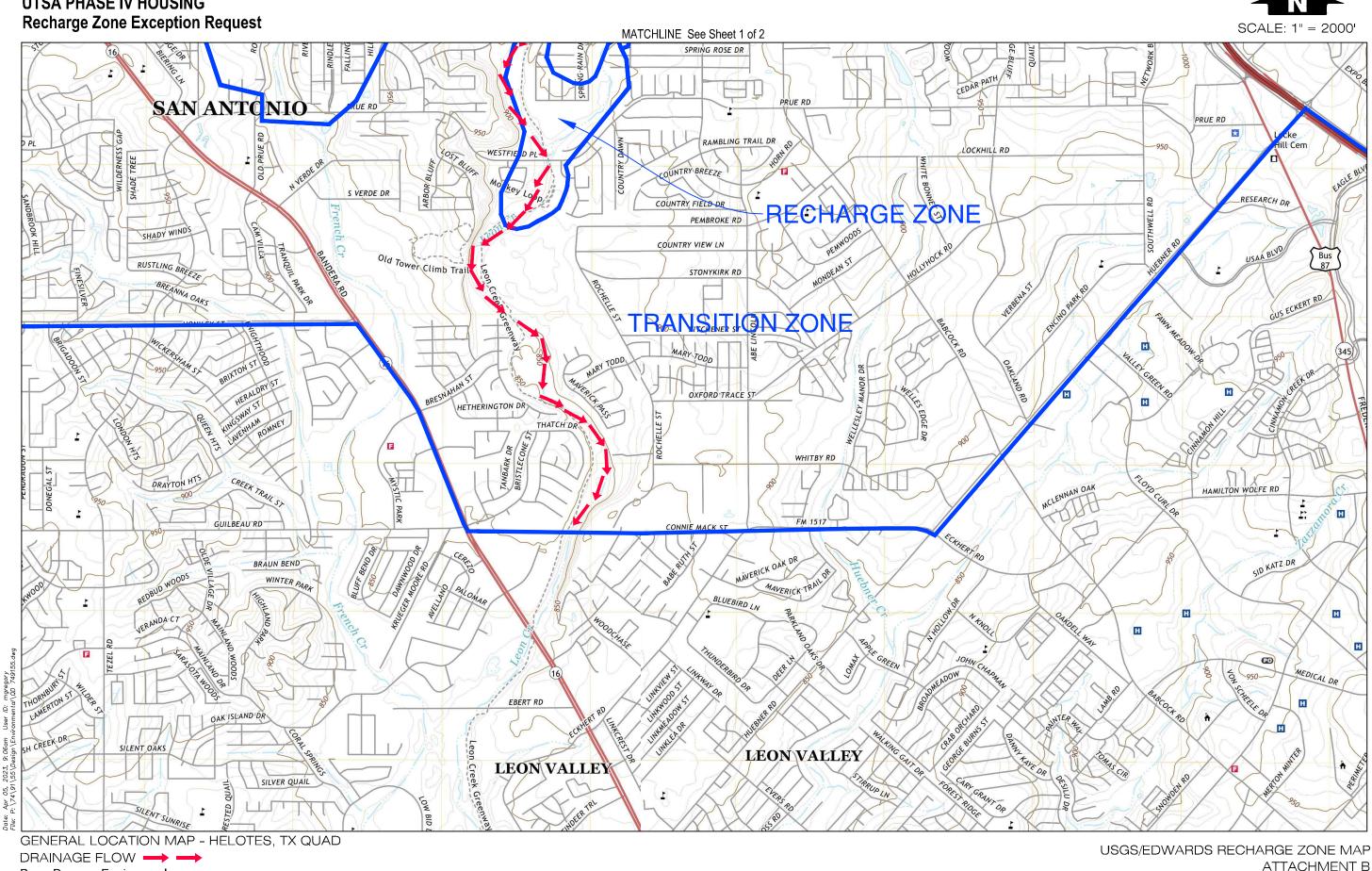


Pape-Dawson Engineers, Inc.



ATTACHMENT B

UTSA PHASE IV HOUSING



Pape-Dawson Engineers, Inc.

ATTACHMENT B

ATTACHMENT C

UTSA PHASE IV HOUSING Recharge Zone_Exception Request

Attachment C – Project Description

The UTSA Phase IV Housing is a 1.33-ac project site located within the existing University of Texas at San Antonio campus. The location is approx. 500 ft southeast of Barshop Blvd and Margaret Tobin Ave in the northwest area of campus. The project limits contain grandfathered impervious cover with adjacent unpaved areas of disturbance and has ongoing construction in accordance with the approved UTSA Masterplan – 2020 WPAP MOD (EAPP ID 13001257). There is one naturally occurring sensitive feature on the project site which has an existing feature buffer. A geologic assessment was completed and included with this application for re-evaluation of the feature buffer area.

This exception request is being submitted to approve the reduced buffer area around feature F-21. The buffer area will still allow for natural stormwater flow to the feature and maintain equivalent protection by the realigned buffer area totaling 0.334 ac. A minimum of 50' radius will be maintained with additional adjacent buffer areas in its natural state. The configuration of the buffer area has been reduced due to recent investigation based on detailed ground survey to confirm the actual onsite drainage areas, existing underground utilities, and disturbed areas which predate the TCEQ rules.

There are adjacent areas that were disturbed prior to the TCEQ rules being effective that contain existing utilities that enter and exit the central plant near the Student Activity center and existing grandfathered impervious cover. These areas are proposed to be paved for soil stabilization to avoid stormwater runoff from going into the sensitive feature. Please refer to included exhibit for additional details.

Regulated activities proposed in this application are limited demolition of existing grandfathered parking and driveway to allow for construction of a fire lane to serve a future dorm to be located west of the project limits. Additional paving of existing, grandfathered disturbed areas for emergency access and sidewalk widening are proposed within the project limits as part of the future dorm project to the west. There will be no increase in impervious cover and no proposed changes to the watersheds or approved onsite PBMPs.

This site will not generate wastewater or require any potable water.



GEOLOGIC ASSESSMENT FORM (TCEQ-0585)



January 30, 2023

Ms. Monica Reyes Texas Commission on Environmental Quality Region 13 14250 Judson Road San Antonio, Texas 78233-4480

Re: University of Texas at San Antonio (UTSA) Master Plan WPAP RN102841897; Additional ID No. 13-14093001 Feature F-21 Assessment

Dear Ms. Reyes:

Pape-Dawson Engineers, Inc. (Pape-Dawson) conducted a geologic feature assessment of a feature located on the main campus of The University of Texas at San Antonio (UTSA). The feature, designated as F-21, is located approximately 500 feet southeast of the intersection of Barshop Boulevard and Margaret Tobin Avenue. The feature location is depicted and provided on Exhibit 1.

Background

In a Geologic Assessment (GA), conducted by SWCA, dated January 22, 2003, for the Undeveloped Portion of the 568.36-Acre UTSA Campus, F-21 was initially assessed according to Instructions to Geologists for Geologic Assessments on the Edwards Aquifer Recharge/Transition Zones (Revised 5/1/02). F-21 was described in that GA and is detailed below:

"[F-21] consists of a sinkhole measuring approximately 100'x80'x2.5'. It is located immediately northwest of the eastern end of Chisolm Hall dormitory. No excavation was attempted due to the size of the feature. Standing water in the sinkhole was observed during the course of the investigations of other nearby features following heavy overnight rains. A roughly 20'x30'x0.3' deep puddle diminished in volume by roughly half in 1 hour."

F-21 received a relative infiltration rate of 40, with total sensitivity ranking of 60, and with a catchment area less than 1.6 acres. A buffer was established based on existing low resolution topographic data.

In a GA dated July 6, 2020, conducted by Pape-Dawson, for *University of Texas at San Antonio*, F-21 was re-evaluated. F-21 was described in that GA and is detailed below:

"[F-21] is a sinkhole. It is located immediately northwest of the eastern end of Chisolm Hall dormitory. No excavation was attempted due to the size of the feature. Standing water in the sinkhole was observed during the course of investigations of other nearby features following heavy overnight rains. Standing water in the feature diminished faster than the background rate of dissipation. Therefore, the probability of rapid infiltration is high."

Ms. Monica Reyes UTSA Master Plan WPAP (RN102841897), Feature Assessment January 30, 2023 Page 2 of 2

The sensitivity of F-21 as documented in the 2020 GA remained in concurrence with the 2003 GA. The established buffer was not changed in the 2020 GA.

On November 28, 2022, a high-resolution ground surface topographic survey was completed for the area around and including F-21 in preparation for proposed site improvements. On January 12, 2023, Pape-Dawson received a request from TCEQ that F-21 be re-evaluated by a Professional Geoscientist, prior to submitting an exception request for proposed site improvements in the vicinity of the feature.

Feature Assessment

Pape-Dawson assessed Feature F-21 on January 17, 2023. In accordance with *Instructions to Geologists* (*i.e., Form TCEQ-0585-Instructions, Revised 10/01/04*), the total feature sensitivity of 60 remains unchanged from previous assessments. A Geologic Assessment table, *TCEQ-0585-Table (Rev. 10-01-10),* is provided as Attachment A. Surface drainage to the feature was calculated based on the November 28, 2022 topographic survey. The topographic survey was determined to be consistent with the visual observation of the surface drainage to the feature by a Pape-Dawson Professional Geoscientist.

The previously established buffer area is approximately 0.9264 acres. This buffer includes surface drainage that does not drain to F-21. The proposed revised buffer area has been reduced to approximately 0.7261 acres, but it includes surface drainage to the F-21 that was not previously included in the buffer area. Based on the increased resolution of the surface topography and surface drainage to the feature, the previously established buffer should be revised as calculated and described herein. The updated contours, surface drainage, and previously established buffer are depicted on Exhibit 2.

Closing

Pending your review of the information provided herein, we respectfully request approval of our assessment findings. Please do not hesitate to contact our office if you have further questions or require additional information.

Sincerely, Pape-Dawson Engineers, Inc.

huson

Heather D. Johnson (/ Senior Environmental Manager

Attachments

P:\74\91\55\ENV\Feature Assessment\Feature Assessment Letter.docx

Henry E. Stultz III, P.G. Project Geoscientist





GEOLOGIC ASSESSMENT TABLE PROJECT NAME: Feature F-21 - UTSA Main Campus																				
	LOCATIO	N	FEAT					ATURE CHARACTERISTICS							EVALUATION			PHYSICAL SETTING		
1A	1B *	10*	2A	2B	3		4		5	5A	6	7	8A	8B	9		10		1	12
FEATURE ID	LATITUDE	LONGITUDE	FEATURE TYPE	POINTS	FORMATION	DIME	NSIONS (FE	ET)	TREND (DEGREES)	DOM	DENSITY (NO/FT)	APERTURE (FEET)	INFILLING	RELATIVE INFILTRATION RATE	TOTAL	SEI	NSITIVITY	CATCHMI (ACI	ENT AREA RES)	TOPOGRAPHY
	N	w				x	Ŷ	z		10						<40	240	<1.6	≥1.£	
F-21	29.58535	-98.62632	SH	20	Kep	90	70	0.7					F	40	60		60	X		Hilltop

** DATUM: NAD 83

Note: Only those geologic and man-made features within the area of the assessment are included. Therefore, the features may not be numbered sequentially.

2A TYPE	TYPE	2B POINTS		8A INFILLING
с	Cave	30	N	None, exposed bedrock
SC	Solution cavity	20	C	Coarse - cobbles, breakdown, sand, gravel
SF	Solution-enlarged fracture(s)	20	0	Loose or soft mud or soil, organics, leaves, sticks, dark colors
F	Fault	20	F	Fines, compacted clay-rich sediment, soil profile, gray or red colors
0	Other natural bedrock features	5	V	Vegetation. Give details in narrative description
MB	Manmade feature in bedrock	30	FS	S Flowstone, cements, cave deposits
SW	Swallow hole	30	X	Other materials
SH	Sinkhole	20		
CD	Non-karst closed depression	5		12 TOPOGRAPHY
z	Zone, clustered or aligned features	30	CI	liff, Hilltop, Hillside, Drainage, Floodplain, Streambed

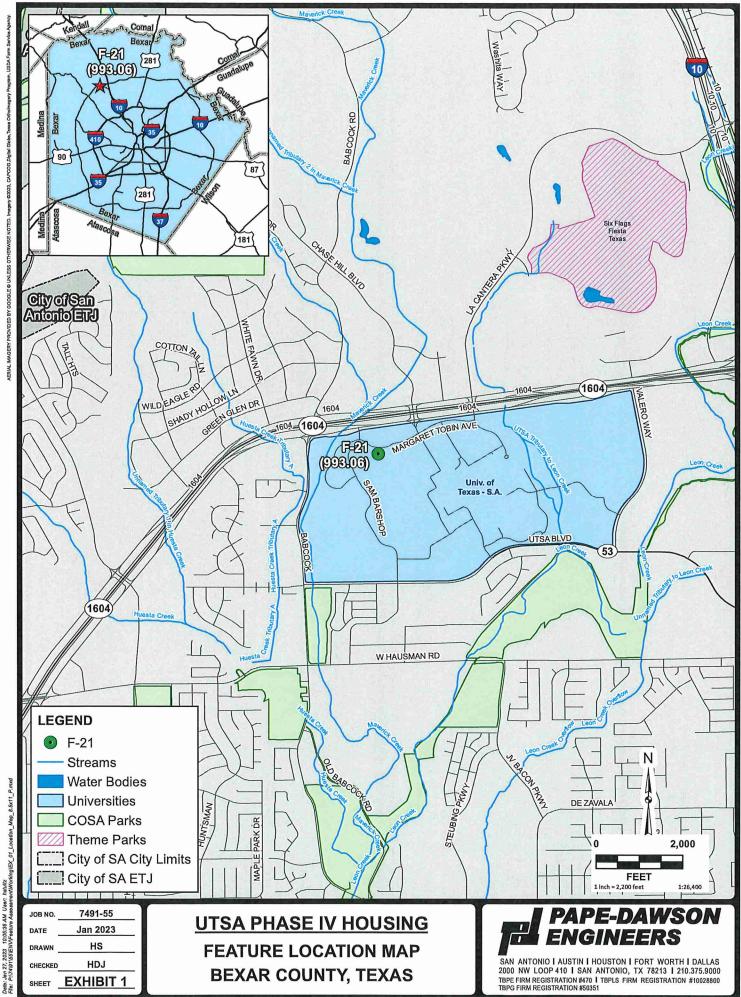
HENRY STULTZ III THENRY STULTZ III THENRY STULTZ III TO GEOLOGY 12121 CENSE CONAL COE TCEQ-0585-Table (Rev. 10-01-10)

I have read, I understood, and I have followed the Texas Commission on Environmental Quality's Instructions to Geologists. The information presented here complies with that document and is a true representation of the conditions observed in the field. My signature certifies that I am qualified as a geologist as defined by 30 TAC Chapter 213.

Date January 30, 2023

Sheet 1 of 1 ATTACHMENT A

P:\74\91\55\ENV\Feature Assessment\AttA_Table_749155.doc



NAD 1983

FIPS 4204 Fee

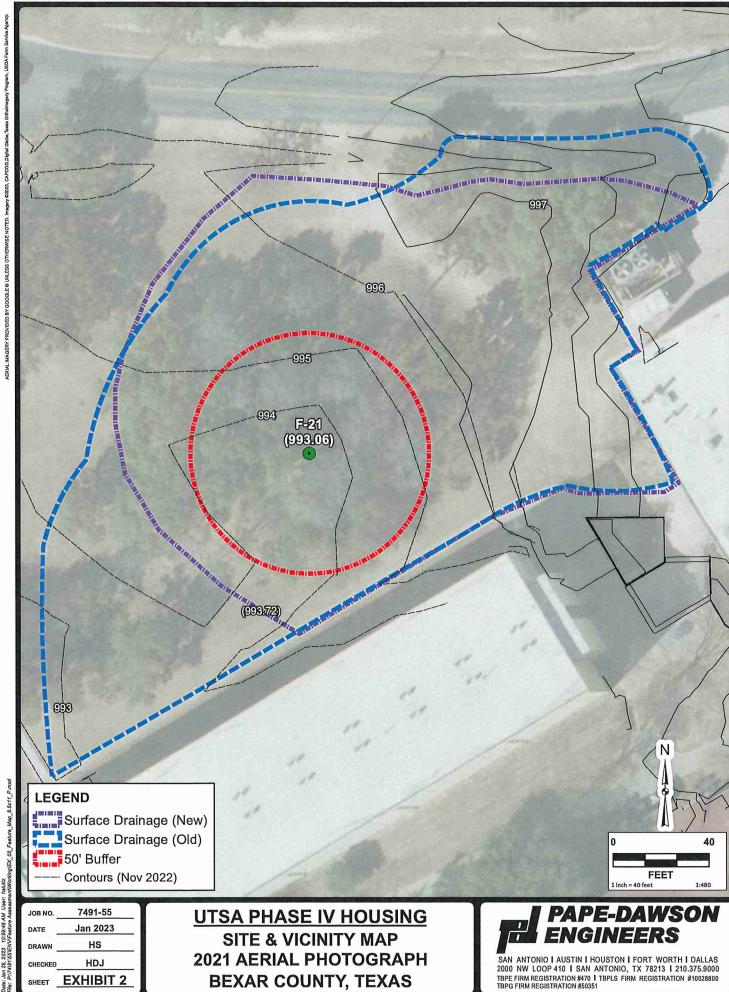
hstultz

Usor:

RI World Str

eet Map & ESRI World Topographic Map (2021)

THIS DOCUMENT HAS BEEN PRODUCED FROM MATERIAL THAT WAS STORED AND/OR TRANSMITTED ELECTRONICALLY AND MAY HAVE BEEN IMD/VERTENTLY ALTERED. RELY ONLY ON FINAL HARDCOPY MATERIALS BEARING THE CONSULTANT'S ORIGINAL SIGNATURE AND SEAL



Source: ESRI World Street Map & ESRI World Topographic Map (2021)

02 Feature hatultz 10:59:48 AM User: 2023 : Jan 26,

THIS DOCUMENT HAS BEEN PRODUCED FROM MATERIAL THAT WAS STO

RECHARGE AND TRANSITION ZONE EXCEPTION REQUEST FORM (TCEQ-0628)

Recharge and Transition Zone Exception Request Form

Texas Commission on Environmental Quality

30 TAC §213.9 Effective June 1, 1999

To ensure that the application is administratively complete, confirm that all fields in the form are complete, verify that all requested information is provided, consistently reference the same site and contact person in all forms in the application, and ensure forms are signed by the appropriate party.

Note: Including all the information requested in the form and attachments contributes to more streamlined technical reviews.

Signature

To the best of my knowledge, the responses to this form accurately reflect all information requested concerning the proposed regulated activities and methods to protect the Edwards Aquifer. This **Recharge and Transition Zone Exception Request Form** is hereby submitted for TCEQ review and executive director approval. The request was prepared by:

Print Name of Customer/Agent: <u>Jason T. Diamond, P.E.</u> Date: <u>04/0</u>5/2023 Signature of Customer/Agent:

Son

Regulated Entity Name: UTSA Phase IV Housing

Exception Request

- 1. Attachment A Nature of Exception. A narrative description of the nature of each exception requested is attached. All provisions of 30 TAC §213 Subchapter A for which an exception is being requested have been identified in the description.
- 2. X Attachment B Documentation of Equivalent Water Quality Protection. Documentation demonstrating equivalent water quality protection for the Edwards Aquifer is attached.

Administrative Information

- 3. Submit one (1) original and one (1) copy of the application, plus additional copies as needed for each affected incorporated city, groundwater conservation district, and county in which the project will be located. The TCEQ will distribute the additional copies to these jurisdictions. The copies must be submitted to the appropriate regional office.
- 4. The applicant understands that no exception will be granted for a prohibited activity in Chapter 213.
- 5. The applicant understands that prior approval under this section must be obtained from the executive director for the exception to be authorized.

ATTACHMENT A

UTSA PHASE IV HOUSING Recharge Zone_Exception Request

Attachment A – Nature of Exception

The UTSA Phase IV Housing is a 1.33-ac project site located within the existing University of Texas at San Antonio campus. The location is approx. 500 ft southeast of Barshop Blvd and Margaret Tobin Ave in the northwest area of campus. The project limits contain grandfathered impervious cover with adjacent unpaved areas of disturbance and has ongoing construction in accordance with the approved UTSA Masterplan – 2020 WPAP MOD (EAPP ID 13001257). There is one naturally occurring sensitive feature on the project site which has an existing feature buffer. A geologic assessment was completed and included with this application for re-evaluation of the feature buffer area.

This exception request is being submitted to approve the reduced buffer area around feature F-21. The buffer area will still allow for natural stormwater flow to the feature and maintain equivalent protection by the realigned buffer area totaling 0.334 ac. A minimum of 50' radius will be maintained with additional adjacent buffer areas in its natural state. The configuration of the buffer area has been reduced due to recent investigation based on detailed ground survey to confirm the actual onsite drainage areas, existing underground utilities, and disturbed areas which predate the TCEQ rules.

There are adjacent areas that were disturbed prior to the TCEQ rules being effective that contain existing utilities that enter and exit the central plant near the Student Activity center and existing grandfathered impervious cover. These areas are proposed to be paved for soil stabilization to avoid stormwater runoff from going into the sensitive feature. Please refer to included exhibit for additional details.

Regulated activities proposed in this application are limited demolition of existing grandfathered parking and driveway to allow for construction of a fire lane to serve a future dorm to be located west of the project limits. Additional paving of existing, grandfathered disturbed areas for emergency access and sidewalk widening are proposed within the project limits as part of the future dorm project to the west. There will be no increase in impervious cover and no proposed changes to the watersheds or approved onsite PBMPs.

1

This site will not generate wastewater or require any potable water.



ATTACHMENT B

UTSA PHASE IV HOUSING Recharge Zone_Exception Request

Attachment B – Documentation of Equivalent Water Quality Protection

This exception request is being submitted to approve the reduced buffer area around feature F-21. The buffer area will still allow for natural stormwater flow to the feature and maintain equivalent protection by the realigned buffer area totaling 0.334 ac. A minimum of 50' radius will be maintained with additional adjacent buffer areas in its natural state. The configuration of the buffer area has been reduced due to recent investigation based on detailed ground survey to confirm the actual onsite drainage areas, existing underground utilities, and disturbed areas which predate the TCEQ rules.

There are adjacent areas that were disturbed prior to the TCEQ rules being effective that contain existing utilities that enter and exit the central plant near the Student Activity center and existing grandfathered impervious cover. These areas are proposed to be paved for soil stabilization to avoid stormwater runoff from going into the sensitive feature. Please refer to included exhibit for additional details.

Regulated activities proposed in this application are limited demolition of existing grandfathered parking and driveway to allow for construction of a fire lane to serve a future dorm to be located west of the project limits. Additional paving of existing, grandfathered disturbed areas for emergency access and sidewalk widening are proposed within the project limits as part of the future dorm project to the west. There will be no increase in impervious cover and no proposed changes to the watersheds or approved onsite PBMPs therefore equivalent protection is satisfied.

1



TEMPORARY STORMWATER SECTION (TCEQ-0602)

Temporary Stormwater Section

Texas Commission on Environmental Quality

for Regulated Activities on the Edwards Aquifer Recharge Zone and Relating to 30 TAC §213.5(b)(4)(A), (B), (D)(I) and (G); Effective June 1, 1999

To ensure that the application is administratively complete, confirm that all fields in the form are complete, verify that all requested information is provided, consistently reference the same site and contact person in all forms in the application, and ensure forms are signed by the appropriate party.

Note: Including all the information requested in the form and attachments contributes to more streamlined technical reviews.

Signature

To the best of my knowledge, the responses to this form accurately reflect all information requested concerning the proposed regulated activities and methods to protect the Edwards Aquifer. This **Temporary Stormwater Section** is hereby submitted for TCEQ review and executive director approval. The application was prepared by:

Print Name of Customer/Agent: Jason T. Diamond, P.E.

Date: <u>04/0</u>5/2023

Signature of Customer/Agent:

Regulated Entity Name: UTSA Phase IV Housing

Project Information

Potential Sources of Contamination

Examples: Fuel storage and use, chemical storage and use, use of asphaltic products, construction vehicles tracking onto public roads, and existing solid waste.

1. Fuels for construction equipment and hazardous substances which will be used during construction:

The following fuels and/or hazardous substances will be stored on the site: _____

These fuels and/or hazardous substances will be stored in:

Aboveground storage tanks with a cumulative storage capacity of less than 250 gallons will be stored on the site for less than one (1) year.

Aboveground storage tanks with a cumulative storage capacity between 250 gallons and 499 gallons will be stored on the site for less than one (1) year.

- Aboveground storage tanks with a cumulative storage capacity of 500 gallons or more will be stored on the site. An Aboveground Storage Tank Facility Plan application must be submitted to the appropriate regional office of the TCEQ prior to moving the tanks onto the project.
- Fuels and hazardous substances will not be stored on the site.
- 2. Attachment A Spill Response Actions. A site specific description of the measures to be taken to contain any spill of hydrocarbons or hazardous substances is attached.
- 3. Temporary aboveground storage tank systems of 250 gallons or more cumulative storage capacity must be located a minimum horizontal distance of 150 feet from any domestic, industrial, irrigation, or public water supply well, or other sensitive feature.
- 4. Attachment B Potential Sources of Contamination. A description of any activities or processes which may be a potential source of contamination affecting surface water quality is attached.

Sequence of Construction

5. Attachment C - Sequence of Major Activities. A description of the sequence of major activities which will disturb soils for major portions of the site (grubbing, excavation, grading, utilities, and infrastructure installation) is attached.

For each activity described, an estimate (in acres) of the total area of the site to be disturbed by each activity is given.

- For each activity described, include a description of appropriate temporary control measures and the general timing (or sequence) during the construction process that the measures will be implemented.
- 6. Name the receiving water(s) at or near the site which will be disturbed or which will receive discharges from disturbed areas of the project: <u>Leon Creek</u>

Temporary Best Management Practices (TBMPs)

Erosion control examples: tree protection, interceptor swales, level spreaders, outlet stabilization, blankets or matting, mulch, and sod. Sediment control examples: stabilized construction exit, silt fence, filter dikes, rock berms, buffer strips, sediment traps, and sediment basins. Please refer to the Technical Guidance Manual for guidelines and specifications. All structural BMPs must be shown on the site plan.

7. Attachment D – Temporary Best Management Practices and Measures. TBMPs and measures will prevent pollution of surface water, groundwater, and stormwater. The construction-phase BMPs for erosion and sediment controls have been designed to retain sediment on site to the extent practicable. The following information is attached:

		A description of how BMPs and measures will prevent pollution of surface water, groundwater or stormwater that originates upgradient from the site and flows across the site.
		A description of how BMPs and measures will prevent pollution of surface water or groundwater that originates on-site or flows off site, including pollution caused by contaminated stormwater runoff from the site.
		A description of how BMPs and measures will prevent pollutants from entering surface streams, sensitive features, or the aquifer.
		A description of how, to the maximum extent practicable, BMPs and measures will maintain flow to naturally-occurring sensitive features identified in either the geologic assessment, TCEQ inspections, or during excavation, blasting, or construction.
8.		The temporary sealing of a naturally-occurring sensitive feature which accepts recharge to the Edwards Aquifer as a temporary pollution abatement measure during active construction should be avoided.
		 Attachment E - Request to Temporarily Seal a Feature. A request to temporarily seal a feature is attached. The request includes justification as to why no reasonable and practicable alternative exists for each feature. There will be no temporary sealing of naturally-occurring sensitive features on the site.
9.		Attachment F - Structural Practices. A description of the structural practices that will be used to divert flows away from exposed soils, to store flows, or to otherwise limit runoff discharge of pollutants from exposed areas of the site is attached. Placement of structural practices in floodplains has been avoided.
10.	\boxtimes	Attachment G - Drainage Area Map. A drainage area map supporting the following requirements is attached:
		 For areas that will have more than 10 acres within a common drainage area disturbed at one time, a sediment basin will be provided. For areas that will have more than 10 acres within a common drainage area disturbed at one time, a smaller sediment basin and (or sediment trans) will be
		 disturbed at one time, a smaller sediment basin and/or sediment trap(s) will be used. For areas that will have more than 10 acres within a common drainage area disturbed at one time, a sediment basin or other equivalent controls are not attainable, but other TBMPs and measures will be used in combination to protect down slope and side slope boundaries of the construction area.
		There are no areas greater than 10 acres within a common drainage area that will be disturbed at one time. A smaller sediment basin and/or sediment trap(s) will be used in combination with other erosion and sediment controls within each disturbed drainage area.

There are no areas greater than 10 acres within a common drainage area that will be disturbed at one time. Erosion and sediment controls other than sediment basins or sediment traps within each disturbed drainage area will be used.

- 11. Attachment H Temporary Sediment Pond(s) Plans and Calculations. Temporary sediment pond or basin construction plans and design calculations for a proposed temporary BMP or measure have been prepared by or under the direct supervision of a Texas Licensed Professional Engineer. All construction plans and design information must be signed, sealed, and dated by the Texas Licensed Professional Engineer. Construction plans for the proposed temporary BMPs and measures are attached.
 - N/A
- 12. Attachment I Inspection and Maintenance for BMPs. A plan for the inspection of each temporary BMP(s) and measure(s) and for their timely maintenance, repairs, and, if necessary, retrofit is attached. A description of the documentation procedures, recordkeeping practices, and inspection frequency are included in the plan and are specific to the site and/or BMP.
- 13. All control measures must be properly selected, installed, and maintained in accordance with the manufacturer's specifications and good engineering practices. If periodic inspections by the applicant or the executive director, or other information indicate a control has been used inappropriately, or incorrectly, the applicant must replace or modify the control for site situations.
- 14. If sediment escapes the construction site, off-site accumulations of sediment must be removed at a frequency sufficient to minimize offsite impacts to water quality (e.g., fugitive sediment in street being washed into surface streams or sensitive features by the next rain).
- 15. Sediment must be removed from sediment traps or sedimentation ponds not later than when design capacity has been reduced by 50%. A permanent stake will be provided that can indicate when the sediment occupies 50% of the basin volume.
- 16. 🖂 Litter, construction debris, and construction chemicals exposed to stormwater shall be prevented from becoming a pollutant source for stormwater discharges (e.g., screening outfalls, picked up daily).

Soil Stabilization Practices

Examples: establishment of temporary vegetation, establishment of permanent vegetation, mulching, geotextiles, sod stabilization, vegetative buffer strips, protection of trees, or preservation of mature vegetation.

17. Attachment J - Schedule of Interim and Permanent Soil Stabilization Practices. A schedule of the interim and permanent soil stabilization practices for the site is attached.

- 18. Records must be kept at the site of the dates when major grading activities occur, the dates when construction activities temporarily or permanently cease on a portion of the site, and the dates when stabilization measures are initiated.
- 19. Stabilization practices must be initiated as soon as practicable where construction activities have temporarily or permanently ceased.

Administrative Information

- 20. \square All structural controls will be inspected and maintained according to the submitted and approved operation and maintenance plan for the project.
- 21. If any geologic or manmade features, such as caves, faults, sinkholes, etc., are discovered, all regulated activities near the feature will be immediately suspended. The appropriate TCEQ Regional Office shall be immediately notified. Regulated activities must cease and not continue until the TCEQ has reviewed and approved the methods proposed to protect the aquifer from any adverse impacts.
- 22. Silt fences, diversion berms, and other temporary erosion and sediment controls will be constructed and maintained as appropriate to prevent pollutants from entering sensitive features discovered during construction.

ATTACHMENT A

Attachment A – Spill Response Actions

In the event of an accidental leak or spill:

- Spill must be contained and cleaned up immediately.
- Spills will not be merely buried or washed with water.
- Contractor shall take action to contain spill. Contractor may use sand or other absorbent material stockpiled on site to absorb spill. Absorbent material should be spread over the spill area to absorb the spilled product.
- In the event of an uncontained discharge the contractor shall utilize onsite equipment to construct berms downgradient of the spill with sand or other absorbent material to contain and absorb the spilled product.
- Spill containment/absorbent materials along with impacted media must be collected and stored in such a way so as not to continue to affect additional media (soil/water). Once the spill has been contained, collected material should be placed on poly or plastic sheeting until removed from the site. The impacted media and cleanup materials should be covered with plastic sheeting and the edges weighed down with paving bricks or other similarly dense objects as the material is being accumulated. This will prevent the impacted media and cleanup materials from becoming airborne in windy conditions or impacting runoff during a rain event. The stockpiled materials should not be located within an area of concentrated runoff such as along a curb line or within a swale.
- Contaminated soils and cleanup materials will be sampled for waste characterization. When the analysis results are known the contaminated soils and cleanup materials will be removed from the site and disposed in a permitted landfill in accordance with applicable regulations.
- The contractor will be required to notify the owner, who will in turn contact TCEQ to notify them in the event of a significant hazardous/reportable quantity spill. Additional notifications as required by the type and amount of spill will be conducted by owner or owner's representative.

In the event of an accidental significant or hazardous spill:

The contractor will be required to report significant or hazardous spills in reportable quantities to:

- Notify the TCEQ by telephone as soon as possible and within 24 hours at 512-339-2929 (Austin) or 210-490-3096 (San Antonio) between 8 AM and 5 PM. After hours, contact the Environmental Release Hotline at 1-800-832-8224. It is the contractor's responsibility to have all emergency phone numbers at the construction site. https://www.tceq.texas.gov/response/spills/spill_rq.html
- For spills of federal reportable quantities, in conformance with the requirements in 40 CFR parts 110,119, and 302, the contractor should notify the National Response Center at (800) 424-8802.



- Notification should first be made by telephone and followed up with a written report.
- The services of a spills contractor or a Haz-Mat team should be obtained immediately. Construction personnel should not attempt to clean up until the appropriate and qualified staffs have arrived at the job site.
- Other agencies which may need to be consulted include, but are not limited to, the City Police Department, County Sheriff Office, Fire Departments, etc.
- Contaminated soils will be sampled for waste characterization. When the analysis results are known the contaminated soils will be removed from the site and disposed in a permitted landfill in accordance with applicable regulations.

Additional guidance can be obtained from TCEQ's Technical Guidance Manual (TGM) RG-348 (2005) Section 1.4.16. Contractor shall review this section.

ATTACHMENT B

Attachment B – Potential Sources of Contamination

other potential sources of cont Potential Source Preventative Measure	 Asphalt products used on this project. After placement of asphalt, emulsion or coatings, the contractor will be responsible for immediate cleanup should an unexpected rain occur. For the duration of the asphalt product curing time, the contractor will maintain standby personnel and equipment to contain any asphalt wash-off should an unexpected rain occur. The contractor will be instructed not to place asphalt products on the ground within 48 hours of a forecasted rain.
Potential Source •	Oil, grease, fuel and hydraulic fluid contamination from construction equipment and vehicle dripping.
Preventative Measure	 Vehicle maintenance when possible will be performed within the construction staging area. Construction vehicles and equipment shall be checked regularly for leaks and repaired immediately.
Potential Source •	Accidental leaks or spills of oil, petroleum products and substances listed under 40 CFR parts 110, 117, and 302 used or stored temporarily on site.
Preventative Measure	 Contractor to incorporate into regular safety meetings, a discussion of spill prevention and appropriate disposal procedures. Contractor's superintendent or representative overseer shall enforce proper spill prevention and control measures. Hazardous materials and wastes shall be stored in covered containers and protected from vandalism. A stockpile of spill cleanup materials shall be stored on site where it will be readily accessible.
Potential Source •	Miscellaneous trash and litter from construction workers and material wrappings.
Preventive Measure	Trash containers will be placed throughout the site to encourage proper trash disposal.
Potential Source • Preventive Measure	 Construction debris. Construction debris will be monitored daily by contractor. Debris will be collected weekly and placed in disposal bins. Situations requiring immediate attention will be addressed on a case by case basis.

- Potential Source •
- Preventative Measure

Spills/Overflow of waste from portable toilets

- Portable toilets will be placed away from high traffic vehicular areas and storm drain inlets.
- Portable toilets will be placed on a level ground surface.
- Portable toilets will be inspected regularly for leaks and will be serviced and sanitized at time intervals that will maintain sanitary conditions.

ATTACHMENT C

Attachment C – Sequence of Major Activities

The sequence of major activities which disturb soil during construction on this site will be divided into two stages. The first is site preparation that will include installation of TBMPs, demo, and grubbing of vegetation where applicable. This will disturb approximately 0.33_acres of the 1.33-ac project site. The second is construction that will include construction of new pavement area, landscaping and site cleanup. This will disturb approximately 1.33 acres.



ATTACHMENT D

Attachment D – Temporary Best Management Practices and Measures

A description of how BMPs and measures will prevent pollution of surface water, groundwater or stormwater that originates upgradient from the site and flows across the site.

No offsite upgradient water will cross the site. All TBMPs are adequate for the drainage areas they serve.

b. A description of how BMPs and measures will prevent pollution of surface water or groundwater that originates on-site or flows off site, including pollution caused by contaminated stormwater runoff from the site.

Site preparation, which is the initiation of all activity on the project, will disturb the largest amount of soil. Therefore, before any of this work can begin, the clearing and grading contractor will be responsible for the installation of all on-site control measures. The methodology for pollution prevention of on-site stormwater will include: (1) installation of filter dikes and sediment control rolls along the downgradient boundary of construction activities for temporary erosion and sedimentation controls, (2) installation of rock berms with silt fencing downgradient from areas of concentrated stormwater flow for temporary erosion control, (3) installation of stabilized construction entrance/exit(s) to reduce the dispersion of sediment from the site, and (4) installation of construction staging area(s).

Prior to the initiation of construction, all previously installed control measures will be repaired or reestablished for their designed or intended purpose. This work, which is the remainder of all activity on the project, may also disturb additional soil. The construction contractor will be responsible for the installation of all remaining on-site control measures that includes installation of the concrete truck washout pit(s), as construction phasing warrants.

Temporary measures are intended to provide a method of slowing the flow of runoff from the construction site in order to allow sediment and suspended solids to settle out of the runoff. By containing the sediment and solids within the site, they will not enter surface streams and/or sensitive features.

c. A description of how BMPs and measures will prevent pollutants from entering surface streams, sensitive features, or the aquifer.

One sensitive feature is located within the project limits. Construction personnel will be educated to be aware of the features and their respective buffers. Absolutely no disturbance of any kind will take place within the proposed buffers as noted on the plan sheets. Proposed Temporary BMPs are intended to protect the feature buffer and are adequate for the drainage areas served.

Temporary measures are intended to provide a method of slowing the flow of runoff from the construction site in order to allow sediment and suspended solids to settle out of the runoff. By containing the sediment and solids within the site, they will not enter surface streams and/or sensitive features.

d. A description of how, to the maximum extent practicable, BMPs and measures will maintain flow to naturally-occurring sensitive features identified in either the geologic assessment, TCEQ inspections, or during excavation, blasting, or construction.

One sensitive feature is located within the project limits. Construction personnel will be educated to be aware of the features and their respective buffers. Absolutely no disturbance of any kind will take place within the proposed buffers as noted on the plan sheets. Proposed Temporary BMPs are intended to protect the feature buffer and are adequate for the drainage areas served.

BMP measures utilized in this plan are intended to allow stormwater to continue downstream after passing through the BMPs. This will allow stormwater runoff to continue downgradient to streams or features that may exist downstream of the site.



ATTACHMENT F

Attachment F – Structural Practices

The following structural measures will be installed prior to the initiation of site preparation activities:

- Erection of sediment control rolls and triangular filter dikes along the downgradient boundary of construction activities and rock berms with silt fence for protection of drainage culvert, as located on Exhibit 2 and illustrated in Exhibit 3.
- Installation of stabilized construction entrance/exit(s) and construction staging area(s), will be field located as part of the overall site development.

The following structural measures will be installed at the initiation of construction activities or as appropriate based on the construction sequencing:

- Installation of concrete truck washout pit(s), will be field located as part of the overall site development.
- •

ATTACHMENT G

Attachment G – Drainage Area Map

No more than ten (10) acres will be disturbed for the proposed improvements. All TBMPs utilized are adequate for the drainage areas served.



ATTACHMENT I

INSPECTIONS

Designated and qualified person(s) shall inspect Pollution Control Measures weekly and within 24 hours after a storm event. An inspection report that summarizes the scope of the inspection, names and qualifications of personnel conducting the inspection, date of the inspection, major observations, and actions taken as a result of the inspection shall be recorded and maintained as part of Storm Water TPDES data for a period of three years after the Notice of Termination (NOT) has been filed. A copy of the Inspection Report Form is provided in this Storm Water Pollution Prevention Plan.

As a minimum, the inspector shall observe: (1) significant disturbed areas for evidence of erosion, (2) storage areas for evidence of leakage from the exposed stored materials, (3) structural controls (rock berm outlets, silt fences, drainage swales, etc.) for evidence of failure or excess siltation (over 6 inches deep), (4) vehicle exit point for evidence of off-site sediment tracking, (5) vehicle storage areas for signs of leaking equipment or spills, (6) concrete truck rinse-out pit for signs of potential failure, (7) embankment, spillways, and outlet of sediment basin (where applicable) for erosion damage, and (8) sediment basins (where applicable) for evidence that basin has accumulated 50% of its volume in silt. Deficiencies noted during the inspection will be corrected and documented within seven calendar days following the inspection or before the next anticipated storm event if practicable.

Contractor shall review Sections 1.3 and 1.4 of TCEQ's Technical Guidance Manual for additional BMP inspection and maintenance requirements.



Pollution	. <u>=</u>	Corrective Action Required		
Prevention Measure	Inspected ir Compliance	Description (use additional sheet if necessary)	Date Completed	
Best Management Practices				
Natural vegetation buffer strips				
Temporary vegetation				
Permanent vegetation				
Sediment control basin				
Silt fences				
Rock berms				
Gravel filter bags				
Drain inlet protection				
Other structural controls				
Vehicle exits (off-site tracking)				
Material storage areas (leakage)				
Equipment areas (leaks, spills)				
Concrete washout pit (leaks, failure)				
General site cleanliness				
Trash receptacles				
Evidence of Erosion				
Site preparation				
Roadway or parking lot construction				
Utility construction				
Drainage construction				
Building construction				
Major Observations				
Sediment discharges from site				
BMPs requiring maintenance				
BMPs requiring modification				
Additional BMPs required				

_ A brief statement describing the qualifications of the inspector is included in this SWP3.

"I certify under penalty of law that this document and all attachments were prepared under my direction or supervision in accordance with a system designed to assure that qualified personnel properly gather and evaluate the information submitted. Based on my inquiry of the person or persons who manage the system, or those persons directly responsible for gathering the information, the information submitted is, to the best of my knowledge and belief, true, accurate, and complete. I am aware there are significant penalties for submitting false information, including the possibility of fine and imprisonment for knowing violations."

"I further certify I am an authorized signatory in accordance with the provisions of 30 TAC §305.128."

Inspector's Name

Inspector's Signature

Date

PROJECT MILESTONE DATES

Date when major site grading activities begin:	
Construction Activity	Date
Installation of BMPs	
Dates when construction activities temporarily or permanent	ly cease on all or a portion of the project:
Construction Activity	Date
Dates when stabilization measures are initiated:	
Stabilization Activity	Date
Removal of BMPs	



ATTACHMENT J

Attachment J - Schedule of Interim and Permanent Soil Stabilization Practices

Interim on-site stabilization measures, which are continuous, will include minimizing soil disturbances by exposing the smallest practical area of land required for the shortest period of time and maximizing use of natural vegetation. As soon as practical, all disturbed soil will be stabilized as per project specifications in accordance with pages 1-35 to 1-60 of TCEQ's Technical Guidance Manual (TGM) RG-348 (2005). Mulching, netting, erosion blankets and seeding are acceptable.

Stabilization measures will be initiated as soon as practicable in portions of the site where construction activities have temporarily or permanently ceased, and except as provided below, will be initiated no more than fourteen (14) days after the construction activity in that portion of the site has temporarily or permanently ceased. Where construction activity on a portion of the site is temporarily ceased, and earth disturbing activities will be resumed within twenty-one (21) days, temporary stabilization measures do not have to be initiated on that portion of site. In areas experiencing droughts where the initiation of stabilization measures by the 14th day after construction activity has temporarily or permanently ceased is precluded by seasonably arid conditions, stabilization measures must be initiated as soon as practicable.



AGENT AUTHORIZATION FORM (TCEQ-0599)

Agent Authorization Form For Required Signature Edwards Aquifer Protection Program Relating to 30 TAC Chapter 213 Effective June 1, 1999 Corrina Green Print Name Director of Major Capital Projects & Real Estate Title - Owner/President/Other of ______ The University of Texas at San Antonio ______, Corporation/Partnership/Entity Name have authorized Pape-Dawson Engineers, Inc. Print Name of Agent/Engineer of _____ Pape-<u>Dawson Engineers, Inc.</u> Print Name of Firm

to represent and act on the behalf of the above named Corporation, Partnership, or Entity for the purpose of preparing and submitting this plan application to the Texas Commission on Environmental Quality (TCEQ) for the review and approval consideration of regulated activities.

I also understand that:

- 1. The applicant is responsible for compliance with 30 Texas Administrative Code Chapter 213 and any condition of the TCEQ's approval letter. The TCEQ is authorized to assess administrative penalties of up to \$10,000 per day per violation.
- 2. For those submitting an application who are not the property owner, but who have the right to control and possess the property, additional authorization is required from the owner.
- 3. Application fees are due and payable at the time the application is submitted. The application fee must be sent to the TCEQ cashier or to the appropriate regional office. The application will not be considered until the correct fee is received by the commission.
- 4. A notarized copy of the Agent Authorization Form must be provided for the person preparing the application, and this form must accompany the completed application.
- 5. No person shall commence any regulated activity on the Edwards Aquifer Recharge Zone, Contributing Zone or Transition Zone until the appropriate application for the activity has been filed with and approved by the Executive Director.

pplicant's Signature

21 23 Date

THE STATE OF 1/ § County of Beyer §

BEFORE ME, the undersigned authority, on this day personally appeared <u>Drinn</u> known to me to be the person whose name is subscribed to the foregoing instrument, and acknowledged to me that (s)he executed same for the purpose and consideration therein expressed.

GIVEN under my hand and seal of office on this and day of Mark , 2023	
NOTARYPUBLIC	
Typed of Plinted Name of#Notary Wy Commission Expires October 23, 2023	
MY COMMISSION EXPIRES:	

APPLICATION FEE FORM (TCEQ-0574)

Application Fee Form

Texas Commission on Environmental Quality

Name of Proposed Regulated Entity: <u>UTSA Phase IV Housing</u> Regulated Entity Location: <u>Approx. 500 ft southeast of Barshop Blvd and Margaret Tobin Ave</u> Name of Customer: <u>The University of Texas at San Antonio</u> Contact Person: <u>Corrina Green</u> Phone: <u>(210) 458-4201</u> Customer Reference Number (if issued):CN <u>603531864</u> Regulated Entity Reference Number (if issued):RN <u>102841897</u>

Austin Regional Office (3373)

Hays	Travis	Williamson				
San Antonio Regional Office (336	52)	_				
🔀 Bexar	Medina	Uvalde				
Comal	Kinney					
	uality. Your canceled	k, or money order, payable to the Texas d check will serve as your receipt. This s payment is being submitted to:				
Austin Regional Office] San Antonio Regional Office				
Mailed to: TCEQ - Cashier	\boxtimes	Overnight Delivery to: TCEQ - Cashier				
Revenues Section		12100 Park 35 Circle				
Mail Code 214		Building A, 3rd Floor				
P.O. Box 13088		Austin, TX 78753				
Austin, TX 78711-3088		(512)239-0357				
Site Location (Check All That Apply):						
Recharge Zone	Contributing 7 or	ne Transition Zone				

Recharge Zone Contributing Zone		ion Zone
Type of Plan	Size	Fee Due
Water Pollution Abatement Plan, Contributing Zone		
Plan: One Single Family Residential Dwelling	Acres	\$
Water Pollution Abatement Plan, Contributing Zone		
Plan: Multiple Single Family Residential and Parks	Acres	\$
Water Pollution Abatement Plan, Contributing Zone		
Plan: Non-residential	Acres	\$
Sewage Collection System	L.F.	\$
Lift Stations without sewer lines	Acres	\$
Underground or Aboveground Storage Tank Facility	Tanks	\$
Piping System(s)(only)	Each	\$
Exception	1 Each	\$ 500
Extension of Time	Each	\$



Signature: <u>Jason T. Diamond</u> Date: <u>04/0</u>5/2023 Application Fee Schedule

Texas Commission on Environmental Quality

Edwards Aquifer Protection Program 30 TAC Chapter 213 (effective 05/01/2008)

Water Pollution Abatement Plans and Modifications **Contributing Zone Plans and Modifications**

	Project Area in	_
Project	Acres	Fee
One Single Family Residential Dwelling	< 5	\$650
Multiple Single Family Residential and Parks	< 5	\$1,500
	5 < 10	\$3,000
	10 < 40	\$4,000
	40 < 100	\$6,500
	100 < 500	\$8,000
	≥ 500	\$10,000
Non-residential (Commercial, industrial,	< 1	\$3,000
institutional, multi-family residential, schools, and	1 < 5	\$4,000
other sites where regulated activities will occur)	5 < 10	\$5 <i>,</i> 000
	10 < 40	\$6,500
	40 < 100	\$8,000
	≥ 100	\$10,000

Organized Sewage Collection Systems and Modifications

Project	Cost per Linear Foot	Minimum Fee- Maximum Fee
Sewage Collection Systems	\$0.50	\$650 - \$6,500

Underground and Aboveground Storage Tank System Facility Plans and Modifications

Project	Cost per Tank or Piping System	Minimum Fee- Maximum Fee
Underground and Aboveground Storage Tank Facility	\$650	\$650 - \$6,500

Exception Requests

Project	Fee			
Exception Request	\$500			

Extension of Time Requests

Project	Fee			
Extension of Time Request	\$150			

CORE DATA FORM (TCEQ-10400)



TCEQ Core Data Form

For detailed instructions regarding completion of this form, please read the Core Data Form Instructions or call 512-239-5175.

SECTION I: General Info	<u>rmation</u>							
1. Reason for Submission (If other	is checked please	describe in	space prov	ided.,)			
New Permit, Registration or Author	orization (Core Dat	ta Form shou	uld be subi	nitted	with the	program applicatio	n.)	
Renewal (Core Data Form shoul	d be submitted wi	ith the renew	al form)] Other			
2. Customer Reference Number (if is	ssued)		link to searc		3. Regula	ted Entity Refere	nce Numbe	er (if issued)
CN for CN or RN numbers in Central Registry** RN								
SECTION II: Customer In	nformation							
4. General Customer Information	5. Effective D	ate for Cust	tomer Info	rmati	on Updat	es (mm/dd/yyyy)		
New Customer	Up	odate to Cust	tomer Infor	matio	n	Change in	Regulated I	Entity Ownership
Change in Legal Name (Verifiable w	vith the Texas Sec	cretary of Sta	ate or Texa	s Cor	nptroller o	of Public Accounts)		
The Customer Name submitte	d here may be	e updated	automat	icall	y based	l on what is cu	rrent and	active with the
Texas Secretary of State (SOS) or Texas Co	mptroller	of Public	c Ace	counts	(CPA).		
6. Customer Legal Name (If an individu	ual, print last name f	first: eg: Doe,	John)		<u>If new Cι</u>	ıstomer, enter previ	ous Custom	er below:
7. TX SOS/CPA Filing Number	8. TX State Ta	av ID (11 digita			9 Fodor	al Tax ID (9 digits)		S Number (if applicable)
7. TX 000/01 A Timing Number	0. TA Otale Ta		>)		J. I CUCI		IU. DOIN	
11. Type of Customer: Corpora			ndividual			Irtnership: 🔲 Gener	al 🔝 Limited	
Government: City County Federal	State Other		Sole Proprie	etorsh] Other:		
12. Number of Employees	251-500	501 an	d higher		13. Inde	pendently Owned	and Opera	ted?
14. Customer Role (Proposed or Actual				on this			following:	
							ionowing.	
	onsible Party	_	vner & Ope Juntary Cle		Applicant	: Other:		
				unup	/ ppiloan			
15. Mailing								
Address:		- r r						1
City		State		ZIF	>		ZIP + 4	
16. Country Mailing Information (if ou	tside USA)		17.	E-Ma	il Addres	S (if applicable)		
18. Telephone Number	1	19. Extensio	n or Code			20. Fax Numbe	r (if applicat	ole)
() - () -								

SECTION III: Regulated Entity Information

21. General Regulated Entity Information (If 'New Regulated Entity' is selected below this form should be accompanied by a permit application) New Regulated Entity Update to Regulated Entity Name Update to Regulated Entity Information The Regulated Entity Name submitted may be updated in order to meet TCEQ Agency Data Standards (removal of organizational endings such as Inc, LP, or LLC.)

22. Regulated Entity Name (Enter name of the site where the regulated action is taking place.)

23. Street Address of									
the Regulated Entity: (No PO Boxes)									
(NO FO BOXES)	City		State		ZIP		ZIP +	4	
24. County									
	Ent	ter Physical Loc	cation Description	if no stre	et address is	provided.			
25. Description to Physical Location:	25. Description to								
26. Nearest City						State		Nearest ZIP Code	
27. Latitude (N) In Deci	mal:			28.	Longitude (W) In Decima	d:		
Degrees	Minutes		Seconds	Degi	ees	Minutes		Seconds	
29. Primary SIC Code (4 d	igits) 30.	Secondary SIC	Code (4 digits)	31. Prima (5 or 6 digit	ary NAICS Co		Secondary	NAICS Code	
					5)	(0.0			
33. What is the Primary E	Business of t	his entity?	o not repeat the SIC or N	IAICS descr	intion)				
					puom				
34. Mailing									
Address:	011		.		715		710		
	City		State		ZIP		ZIP -	• 4	
35. E-Mail Address:									
36. Telepho	one Number		37. Extension or Code 38. Fax N			umber (if applicable)			
()	-					() -		
39. TCEQ Programs and ID Numbers Check all Programs and write in the permits/registration numbers that will be affected by the updates submitted on this form. See the Core Data Form instructions for additional guidance.									
Dam Safety Districts			Edwards Aquifer		Emissions Inventory Air		Industrial Hazardous Waste		
Municipal Solid Waste	Waste New Source Review Air		OSSF	OSSF Detroleur		roleum Storage Tank		νWS	
Sludge	Storm W	ater	Title V Air		Tires		Used O	il	
		latar		aulture .					
Voluntary Cleanup	U Waste W	ater	Wastewater Agric	culture	Water Right	5	Other:		

SECTION IV: Preparer Information

40. Name:			41. Title:	
42. Telephone Number	43. Ext./Code	44. Fax Number	45. E-Mail /	Address
() -		() -		

SECTION V: Authorized Signature

46. By my signature below, I certify, to the best of my knowledge, that the information provided in this form is true and complete, and that I have signature authority to submit this form on behalf of the entity specified in Section II, Field 6 and/or as required for the updates to the ID numbers identified in field 39.

Company:		Job Title:		
Name(In Print) :			Phone:	() -
Signature:			Date:	04/0/2023
	Jason 1. Dramond			



Jon Niermann, *Chairman* Emily Lindley, *Commissioner* Bobby Janecka, *Commissioner* Toby Baker, *Executive Director*



TEXAS COMMISSION ON ENVIRONMENTAL QUALITY

Protecting Texas by Reducing and Preventing Pollution

February 4, 2021

Mr. Paul Goodman The University of Texas at San Antonio One UTSA Circle San Antonio, Texas 78249

Re: Edwards Aquifer, Bexar County

NAME OF PROJECT: University of Texas at San Antonio – 2020 Master Plan; Located at 6900 N Loop 1604 W; San Antonio, Texas

TYPE OF PLAN: Request for Modification of an Approved Water Pollution Abatement Plan (WPAP); 30 Texas Administrative Code (TAC) Chapter 213 Edwards Aquifer

Regulated Entity No. RN102841897; Additional ID No.: 13001257

Dear Mr. Goodman:

The Texas Commission on Environmental Quality (TCEQ) has completed its review of the WPAP application for the above-referenced project submitted to the San Antonio Regional Office by Pape Dawson Engineering, Inc. on behalf of the University of Texas at San Antonio (UTSA) on November 13, 2020. Final review of the WPAP was completed after additional material was received on January 28, 2021. As presented to the TCEQ, the Temporary and Permanent Best Management Practices (BMPs) were selected and construction plans were prepared by a Texas Licensed Professional Engineer to be in general compliance with the requirements of 30 TAC Chapter 213. These planning materials were sealed, signed and dated by a Texas Licensed Professional Engineer. Therefore, based on the engineer's concurrence of compliance, the planning materials for construction of the proposed project and pollution abatement measures are hereby approved subject to applicable state rules and the conditions in this letter. The applicant or a person affected may file with the chief clerk a motion for reconsideration of the executive director's final action on this Edwards Aquifer Protection Plan. A motion for reconsideration must be filed no later than 23 days after the date of this approval letter. This approval expires two (2) years from the date of this letter unless, prior to the expiration date, more than 10 percent of the construction has commenced on the project or an extension of time has been requested.

BACKGROUND

The UTSA 600-acre campus is an existing commercial development that has been under construction since the early 1970s. The following applications have been submitted and approved with the Edwards Aquifer Protection Program. The background does not include numerous site plan updates, exception requests and WPAP approvals dated before 2015. Details are available in each applicable approval letter.

March 16, 2015, UTSA Master Plan (13-14093001) WPAP MOD, was approved for demolition, new construction, and proposed a long-term impervious cover (IC) limit. The permanent best

TCEQ Region 13 • 14250 Judson Rd. • San Antonio, Texas 78233-4480 • 210-490-3096 • Fax 210-545-4329

Austin Headquarters: 512-239-1000 • tceq.texas.gov • How is our customer service? tceq.texas.gov/customersurvey

Mr. Paul Goodman Page 2 February 4, 2021

management practices (BMPs) included existing sedimentation filtration basins, numerous vegetative filter strips (VFS), and six natural buffer zones for sensitive features.

March 28, 2018, UTSA East Campus Parking Lot and Office Building (13000609) WPAP MOD was approved for new IC and new permanent BMPs. The permanent BMPs included bioretention basins, engineered VFS and an existing natural VFS.

April 9, 2019, UTSA (13000845) WPAP MOD was approved for demolition, new IC, and the installation of rainwater harvesting treatment systems to treat previously untreated grandfathered impervious cover. The permanent BMPs included two new bioretention basins with a grassy channel.

April 16, 2019, UTSA Resident Lot 5 (13000863) WPAP MOD was approved for new IC and a new permanent BMP. The permanent BMPs included a Jellyfish Filtration System and existing sedimentation filtration basin.

October 24, 2019, San Antonio Roadrunner Athletic Center of Excellence RACE (13000976) WPAP MOD was approved for demolition, new impervious cover, and alteration of watersheds. The permanent BMPs included existing sedimentation filtration basins and one new batch detention.

PROJECT DESCRIPTION

The UTSA 2020 Master Plan is an existing commercial project within the 600-acre university campus located over the Edwards Aquifer Recharge Zone and Contributing Zone within the Transition Zone. This modification proposes demolition, clearing and grubbing of vegetation, construction of buildings, streets, associated parking, drives, sidewalks, hardscapes, and landscaping. The proposed IC will result in an overall 251.94 acres (42-percent); 137.06 acres of pre-existing (grandfathered) IC. The modification also consists of revisions to permanent BMPs, to include a previously approved sedimentation filtration basin to be updated to a proposed batch detention basin, two (2) new additional batch detention basins, and an update that all previously approved vegetative filter strips will no longer provide treatment to stormwater runoff. Project wastewater will be disposed of by conveyance to the existing Leon Creek Water Recycling Center owned by San Antonio Water System (SAWS).

PERMANENT POLLUTION ABATEMENT MEASURES

To prevent the pollution of stormwater runoff originating on-site or upgradient of the site and potentially flowing across and off the site after construction, four (4) existing water quality basins, three (3) existing bio-retention basins, one (1) existing jellyfish filtration system, one (1) existing Vortech system, two (2) proposed batch detention basins, and one (1) existing sand filter basin modified to a batch detention basin, designed using the TCEQ technical guidance document, <u>Complying with the Edwards Aquifer Rules: Technical Guidance on Best Management Practices (2005)</u>, will be constructed/implemented to treat stormwater runoff. The required total suspended solids (TSS) treatment for this project is 93,742 pounds of TSS generated from the 114.88 acres of impervious cover. The approved measures meet the required 80 percent removal of the increased load in TSS caused by the project.

<u>GEOLOGY</u>

According to the geologic assessment included with the application, the 600-acre project site lies on the Person Formation, the Buda Limestone, the Del Rio Clay and the Georgetown Formation. The project site has approximately eighty-nine (89) documented features onsite (manmade and geologic). Twenty-one (21) geologic features and six (6) manmade features are rated as sensitive by the project geologist. The buffer areas for sensitive features were reviewed and approved under different approvals. All buffer areas are illustrated in the geologic map and will not be altered with this modification. The TCEQ site assessment conducted on January 15, 2021 revealed that the site was generally as described in the application. Mr. Paul Goodman Page 3 February 4, 2021

SPECIAL CONDITIONS

- I. This modification will supersede the March 16, 2015 UTSA Master plan, excluding the buffer zones described in the approval letter.
- II. This modification is subject to all Special and Standard Conditions listed in the WPAP approval letters dated March 28, 2018, April 9, 2019, April 16, 2019, and October 24, 2019.
- III. All permanent pollution abatement measures shall be operational prior to occupancy of the facility.
- IV. All sediment and/or media removed from the permanent best management practices during maintenance activities shall be properly disposed of according to 30 TAC 330 or 30 TAC 335, as applicable.

STANDARD CONDITIONS

- 1. Pursuant to Chapter 7 Subchapter C of the Texas Water Code, any violations of the requirements in 30 TAC Chapter 213 may result in administrative penalties.
- 2. The holder of the approved Edwards Aquifer protection plan must comply with all provisions of 30 TAC Chapter 213 and all best management practices and measures contained in the approved plan. Additional and separate approvals, permits, registrations and/or authorizations from other TCEQ Programs (i.e., Stormwater, Water Rights, UIC) can be required depending on the specifics of the plan.
- 3. In addition to the rules of the Commission, the applicant may also be required to comply with state and local ordinances and regulations providing for the protection of water quality.

Prior to Commencement of Construction:

- 4. Within 60 days of receiving written approval of an Edwards Aquifer Protection Plan, the applicant must submit to the San Antonio Regional Office, proof of recordation of notice in the county deed records, with the volume and page number(s) of the county deed records of the county in which the property is located. A description of the property boundaries shall be included in the deed recordation in the county deed records. A suggested form (Deed Recordation Affidavit, TCEQ-0625) that you may use to deed record the approved WPAP is enclosed.
- 5. All contractors conducting regulated activities at the referenced project location shall be provided a copy of this notice of approval. At least one complete copy of the approved WPAP and this notice of approval shall be maintained at the project location until all regulated activities are completed.
- 6. Modification to the activities described in the referenced WPAP application following the date of approval may require the submittal of a plan to modify this approval, including the payment of appropriate fees and all information necessary for its review and approval prior to initiating construction of the modifications.
- 7. The applicant must provide written notification of intent to commence construction, replacement, or rehabilitation of the referenced project. Notification must be submitted to the San Antonio Regional Office no later than 48 hours prior to commencement of the regulated activity. Written notification must include the date on which the regulated activity will commence, the name of the approved plan and program ID number for the regulated activity, and the name of the prime contractor with the name and telephone number of the contact person. The executive director will use the notification to determine if the approved plan is eligible for an extension.
- 8. Temporary erosion and sedimentation (E&S) controls, i.e., silt fences, rock berms, stabilized construction entrances, or other controls described in the approved WPAP, must be installed prior to construction and maintained during construction. Temporary E&S

Mr. Paul Goodman Page 4 February 4, 2021

> controls may be removed when vegetation is established, and the construction area is stabilized. If a water quality pond is proposed, it shall be used as a sedimentation basin during construction. The TCEQ may monitor stormwater discharges from the site to evaluate the adequacy of temporary E&S control measures. Additional controls may be necessary if excessive solids are being discharged from the site.

9. All borings with depths greater than or equal to 20 feet must be plugged with non-shrink grout from the bottom of the hole to within three (3) feet of the surface. The remainder of the hole must be backfilled with cuttings from the boring. All borings less than 20 feet must be backfilled with cuttings from the boring. All borings must be backfilled or plugged within four (4) days of completion of the drilling operation. Voids may be filled with gravel.

During Construction:

- 10. During the course of regulated activities related to this project, the applicant or agent shall comply with all applicable provisions of 30 TAC Chapter 213, Edwards Aquifer. The applicant shall remain responsible for the provisions and conditions of this approval until such responsibility is legally transferred to another person or entity.
- 11. This approval does not authorize the installation of temporary aboveground storage tanks on this project. If the contractor desires to install a temporary aboveground storage tank for use during construction, an application to modify this approval must be submitted and approved prior to installation. The application must include information related to tank location and spill containment. Refer to Standard Condition No. 6, above.
- 12. If any sensitive feature (caves, solution cavities, sink holes, etc.) is discovered during construction, all regulated activities near the feature must be suspended immediately. The applicant or his agent must immediately notify the San Antonio Regional Office of the discovery of the feature. Regulated activities near the feature may not proceed until the executive director has reviewed and approved the methods proposed to protect the feature and the aquifer from potentially adverse impacts to water quality. The plan must be sealed, signed, and dated by a Texas Licensed Professional Engineer.
- 13. One well exists on site. All water wells, including injection, dewatering, and monitoring wells must be in compliance with the requirements of the Texas Department of Licensing and Regulation under Title 16 TAC Chapter 76 (relating to Water Well Drillers and Pump Installers) and all other locally applicable rules, as appropriate.
- 14. If sediment escapes the construction site, the sediment must be removed at a frequency sufficient to minimize offsite impacts to water quality (e.g., fugitive sediment in street being washed into surface streams or sensitive features by the next rain). Sediment must be removed from sediment traps or sedimentation ponds not later than when design capacity has been reduced by 50 percent. Litter, construction debris, and construction chemicals shall be prevented from becoming stormwater discharge pollutants.
- 15. Intentional discharges of sediment laden water are not allowed. If dewatering becomes necessary, the discharge will be filtered through appropriately selected best management practices. These may include vegetated filter strips, sediment traps, rock berms, silt fence rings, etc.
- 16. The following records shall be maintained and made available to the executive director upon request: the dates when major grading activities occur, the dates when construction activities temporarily or permanently cease on a portion of the site, and the dates when stabilization measures are initiated.
- 17. Stabilization measures shall be initiated as soon as practicable in portions of the site where construction activities have temporarily or permanently ceased, and construction activities will not resume within 21 days. When the initiation of stabilization measures by the 14th day is precluded by weather conditions, stabilization measures shall be initiated as soon as practicable.

After Completion of Construction:

- 18. A Texas Licensed Professional Engineer must certify in writing that the permanent BMPs or measures were constructed as designed. The certification letter must be submitted to the San Antonio Regional Office within 30 days of site completion.
- 19. The applicant shall be responsible for maintaining the permanent BMPs after construction until such time as the maintenance obligation is either assumed in writing by another entity having ownership or control of the property (such as without limitation, an owner's association, a new property owner or lessee, a district, or municipality) or the ownership of the property is transferred to the entity. The regulated entity shall then be responsible for maintenance until another entity assumes such obligations in writing or ownership is transferred. A copy of the transfer of responsibility must be filed with the executive director through San Antonio Regional Office within 30 days of the transfer. A copy of the transfer form (TCEQ-10263) is enclosed.
- 20. Upon legal transfer of this property, the new owner(s) is required to comply with all terms of the approved Edwards Aquifer protection plan. If the new owner intends to commence any new regulated activity on the site, a new Edwards Aquifer protection plan that specifically addresses the new activity must be submitted to the executive director. Approval of the plan for the new regulated activity by the executive director is required prior to commencement of the new regulated activity.
- 21. An Edwards Aquifer protection plan approval or extension will expire, and no extension will be granted if more than 50 percent of the total construction has not been completed within ten years from the initial approval of a plan. A new Edwards Aquifer protection plan must be submitted to the San Antonio Regional Office with the appropriate fees for review and approval by the executive director prior to commencing any additional regulated activities.
- 22. At project locations where construction is initiated and abandoned, or not completed, the site shall be returned to a condition such that the aquifer is protected from potential contamination.

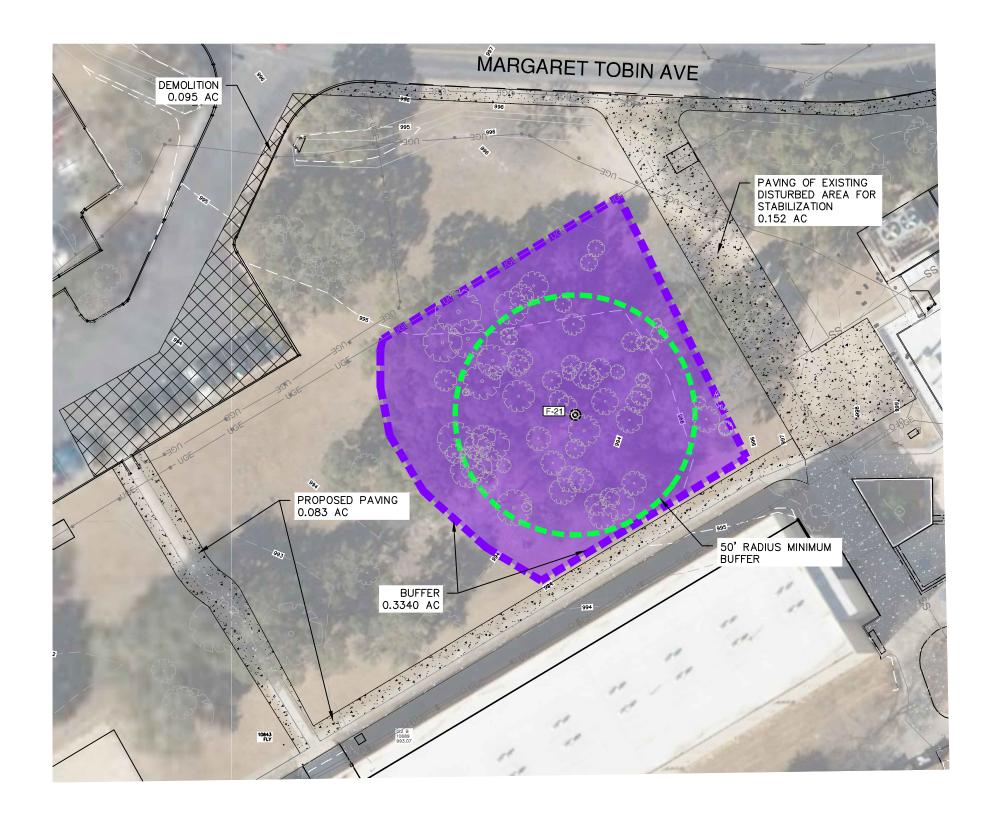
This action is taken under authority delegated by the Executive Director of the Texas Commission on Environmental Quality. If you have any questions or require additional information, please contact Ms. Lillian Butler of the Edwards Aquifer Protection Program of the San Antonio Regional Office at (210)490-3096.

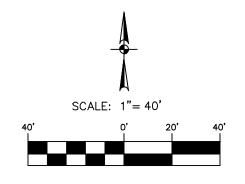
sincerely

Robert Sadlier, Section Manager Edwards Aquifer Protection Program Texas Commission on Environmental Quality

RCS/lb

- Enclosures: Deed Recordation Affidavit, Form TCEQ-0625 Change in Responsibility for Maintenance of Permanent BMPs, Form TCEQ-10263
- cc: Mr. Jason T. Diamond, PE, Pape-Dawson Engineers, Inc. Ms. Renee Green, PE, Bexar County Public Works Mr. Scott Halty, San Antonio Water System Mr. Roland Ruiz, Edwards Aquifer Authority






PAPE-DAWSON ENGINEERS

LEGEND

F-21 🔞	SENSITIVE FEATURE
	50' MINIMUM FEATURE BUFFER
	PROPOSED BUFFER
	PROPOSED BUFFER AREA (0.3340 AC)
	PROPOSED PAVING (0.083 AC)
b *	EXISTING SIDEWALK
	PROPOSED DEMOLITION AREA (0.095 AC)

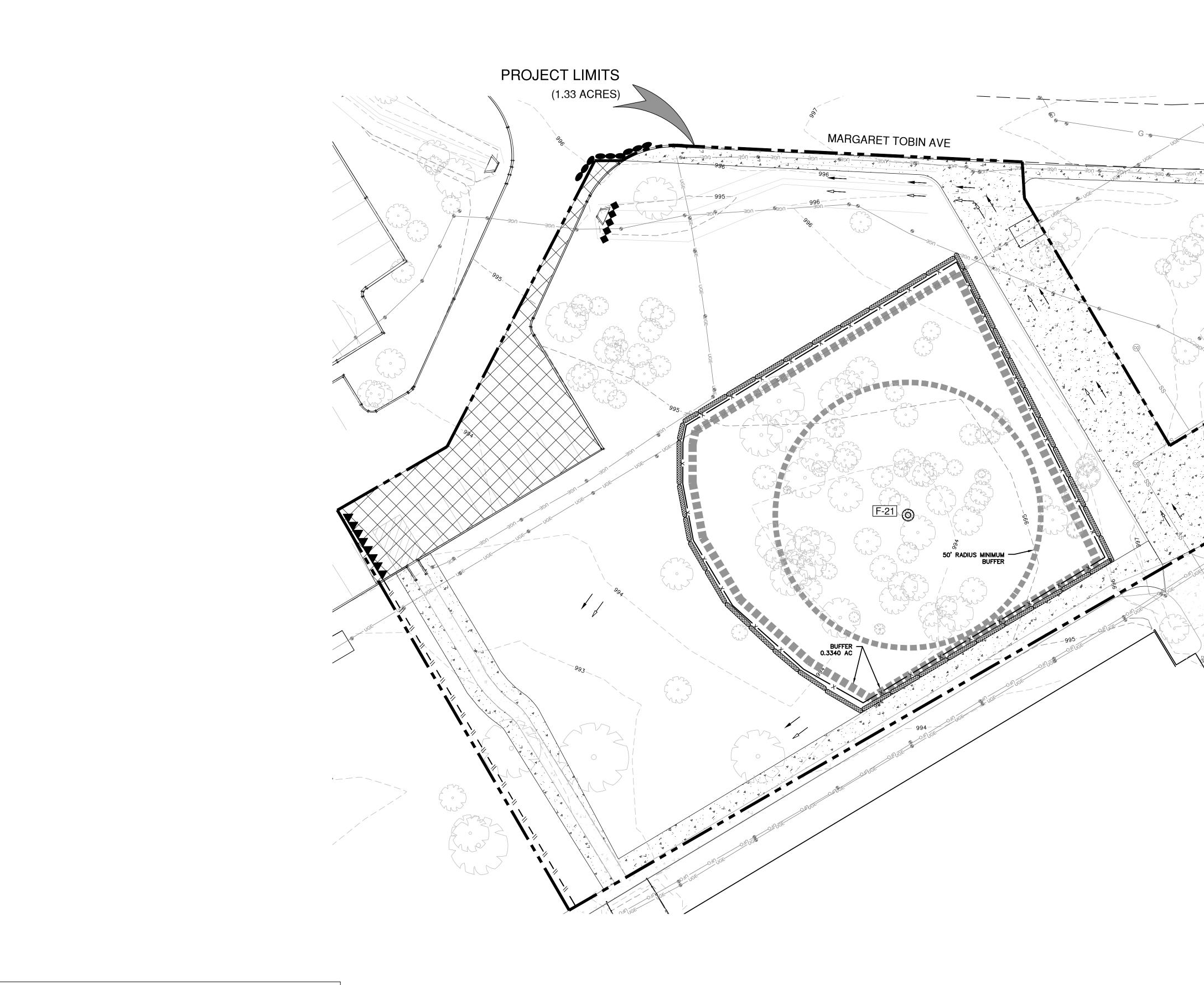


JOB NO. <u>7491–55</u> DATE <u>APRIL 2023</u> DESIGNER <u>JA</u> CHECKED <u>JA</u> DRAWN <u>MG</u> SHEET <u>1 Of 1</u>

UTSA PHASE IV HOUSING

SAN ANTONIO, TEXAS

BUFFER EXHIBIT



SWP3 MODIFICATIONS DATE SIGNATURE DESCRIPTION

SCALE: LEGEND PROJECT LIMITS TING)

MÉCHANICAL YARD

- DCE-

STUDENT ACTIVITY CENTER

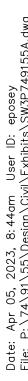
976	EXISTING CONTOUR
970 —	PROPOSED CONTOUR
	FLOW ARROW (EXISTING)
	FLOW ARROW (PROPOSED)
<u> </u>	SILT FENCE
<u> </u>	TEMPORARY CONSTRUCTION FENCE
***	ROCK BERM
•••	GRAVEL FILTER BAGS
• • • •	GRATE INLET PROTECTION
«»»»»»	SEDIMENT CONTROL ROLLS
	TRI-DIKE
	LIMITS OF DISTURBED AREA
	STABILIZED CONSTRUCTION ENTRANCE/EXIT (FIELD LOCATE)
	CONSTRUCTION EQUIPMENT, VEHICLE & MATERIALS STORAGE AREA (FIELD LOCATE)
	CONCRETE TRUCK WASH-OUT PIT (FIELD LOCATE)
	50' NATURAL VEGETATIVE BUFFER
$\times \times \times \times$	ASPHALT TO BE DEMOLISHED
	TREE TO REMAIN
GENERAL NOTES 1. DO NOT DISTURB VEGETATED ETC.) ANY MORE THAN NECESSARY	AREAS (TREES, GRASS, WEEDS, BRUSH,
2. CONSTRUCTION ENTRANCE/EXIT AND CONSTRUCTION EQUIPMENT	LOCATION, CONCRETE WASH-OUT PIT, AND MATERIAL STORAGE YARD TO BE

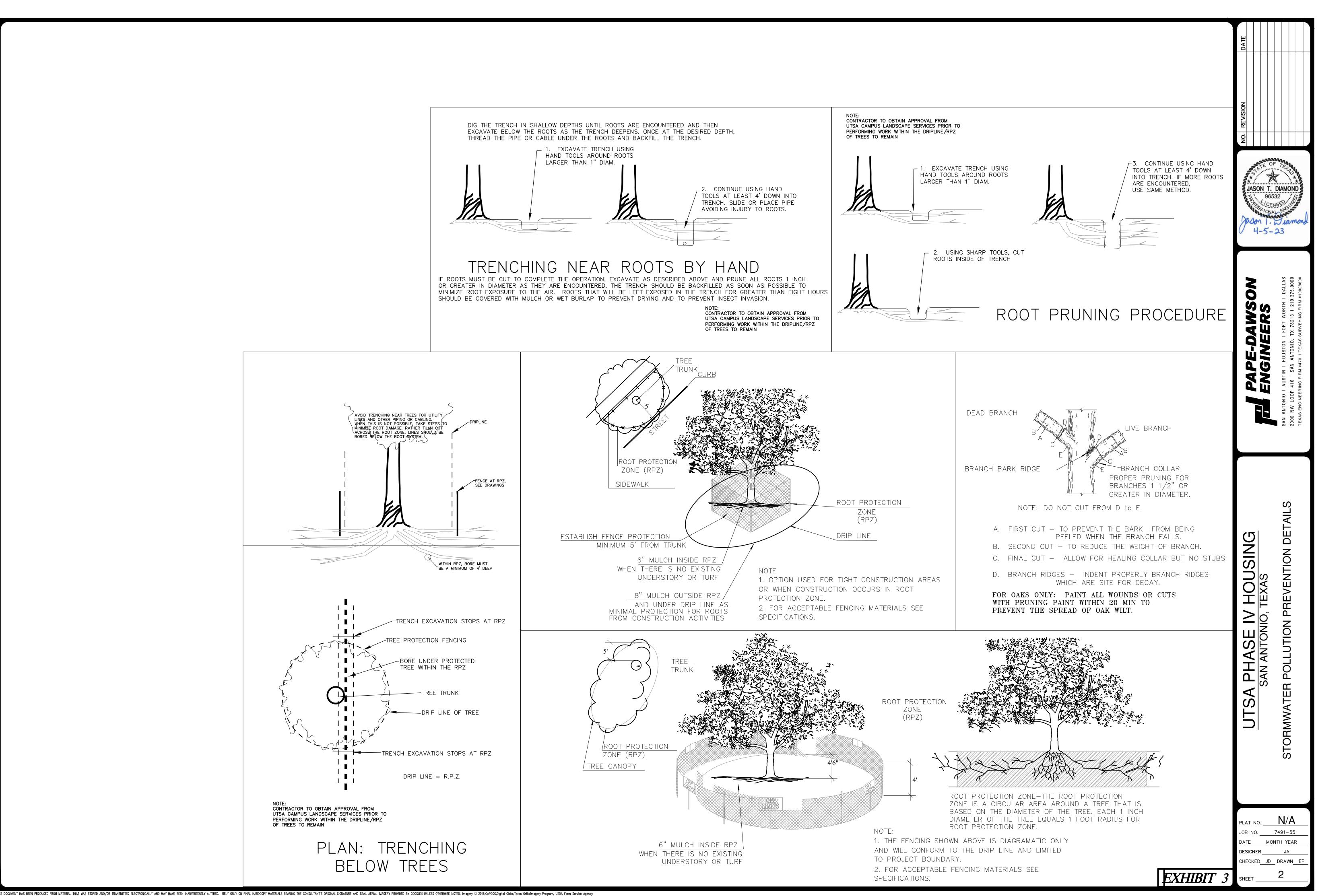
EQUIPMENT AND MATERIAL STORAGE YARD TO BE AND CONSTRUCTION DETERMINED IN THE FIELD. 3. STORM WATER POLLUTION PREVENTION CONTROLS MAY NEED TO BE MODIFIED IN THE FIELD TO ACCOMPLISH THE DESIRED EFFECT. ALL MODIFICATIONS ARE TO BE NOTED ON THIS EXHIBIT AND SIGNED AND DATED BY THE RESPONSIBLE PARTY. 4. RESTRICT ENTRY/EXIT TO THE PROJECT SITE TO DESIGNATED LOCATIONS BY USE OF ADEQUATE FENCING, IF NECESSARY. 5. ALL STORM WATER POLLUTION PREVENTION CONTROLS ARE TO BE MAINTAINED AND IN WORKING CONDITIONS AT ALL TIMES. 6. FOR A COMPLETE LISTING OF TEMPORARY STORM WATER POLLUTION PREVENTION CONTROLS REFER TO THE TPDES STORM WATER POLLUTION PREVENTION PLAN. 7. STORM WATER POLLUTION PREVENTION STRUCTURES SHOULD BE CONSTRUCTED WITHIN THE SITE BOUNDARIES. SOME OF THESE FEATURES MAY BE SHOWN OUTSIDE THE SITE BOUNDARIES ON THIS PLAN FOR VISUAL CLARITY. 8. AS SOON AS PRACTICAL, ALL DISTURBED SOIL THAT WILL NOT BE COVERED BY IMPERVIOUS COVER SUCH AS PARKWAY AREAS, EASEMENT AREAS, EMBANKMENT SLOPES, ETC. WILL BE STABILIZED PER APPLICABLE PROJECT SPECIFICATIONS. 9. BEST MANAGEMENT PRACTICES MAY BE INSTALLED IN STAGES TO COINCIDE WITH THE DISTURBANCE OF UPGRADIENT AREAS. 10. BEST MANAGEMENT PRACTICES MAY BE REMOVED IN STAGES ONCE THE WATERSHED FOR THAT PORTION CONTROLLED BY THE BEST MANAGEMENT PRACTICES HAS BEEN STABILIZED IN ACCORDANCE WITH TPDES REQUIREMENTS. 11. UPON COMPLETION OF THE PROJECT, INCLUDING SITE STABILIZATION, AND BEFORE FINAL PAYMENT IS ISSUED, CONTRACTOR SHALL REMOVE ALL SEDIMENT AND EROSION CONTROL MEASURES, PAYING SPECIAL ATTENTION TO ROCK BERMS IN DRAINAGE FEATURES. 12. WHERE VEGETATED FILTER STRIPS ARE INDICATED, CONTRACTOR SHALL VERIFY THAT SUFFICIENT VEGETATION EXISTS, OTHERWISE CONTRACTOR SHALL PLACE SILT FENCING IN LIEU OF VEGETATED FILTER STRIP. 13. PRIOR TO BEGINNING CONSTRUCTION, CONTRACTOR SHALL COORDINATE PLACEMENT OF TEMPORARY BEST MANAGEMENT PRACTICES WITHIN TXDOT RIGHT-OF-WAY WITH TXDOT. 14. CPS ENERGY MAY FUNCTION AS A SECONDARY OPERATOR ON THIS PROJECT AND MAY BE INSTALLING ELECTRIC UTILITIES FOR ON-SITE

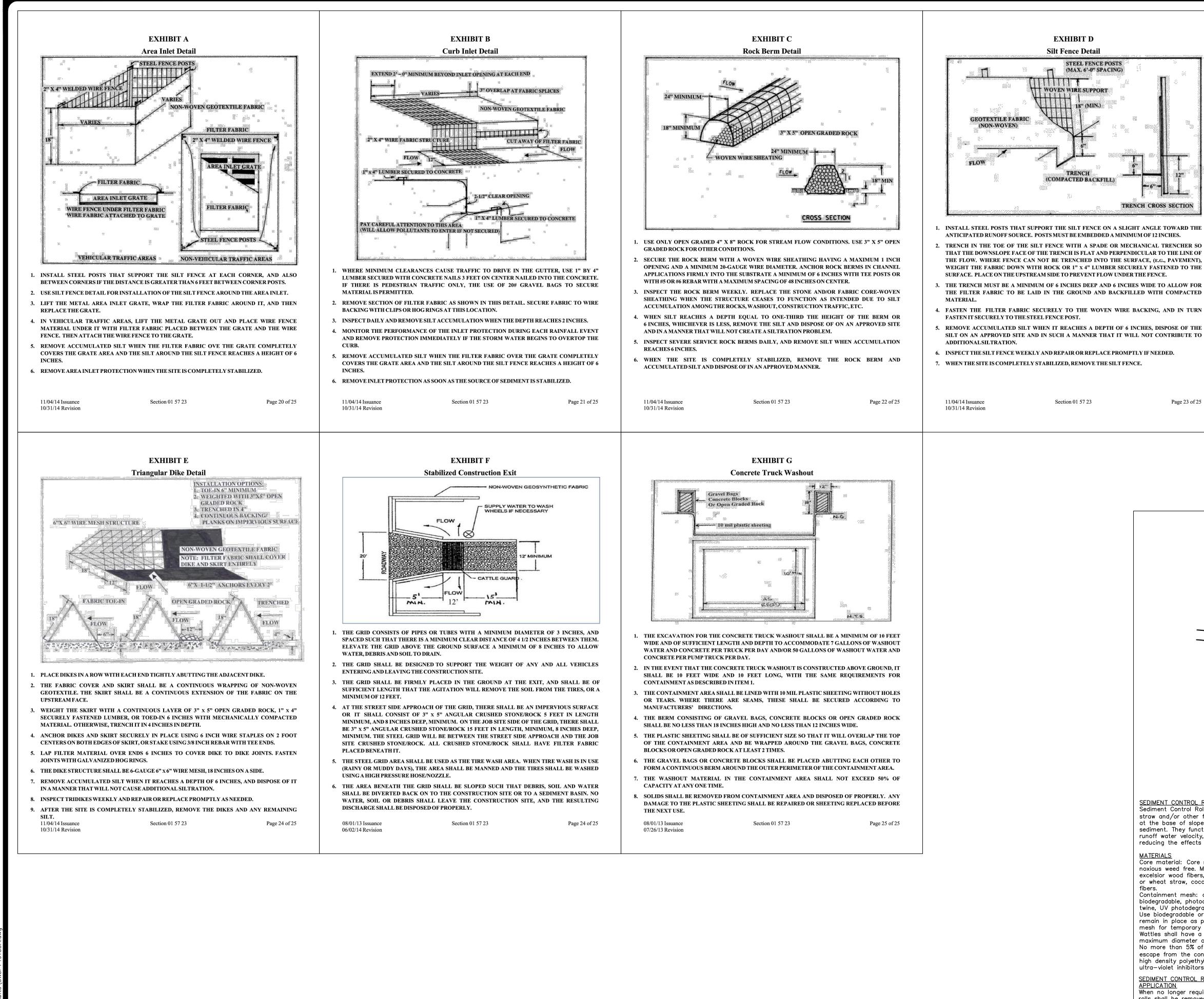
CONSTRUCTION AND OFF-SITE FEED TO THE PROJECT.

JASON T. DIAMON 96532 ason 1. Dian 4-5-23 SS **PE-DAI** PA Ž Ω 1Γ \mathbf{O} TION Ζ _ S Ż \square Ш Ш Ц Δ HASE IV ANTONIO, **LUTION** ō PH, Ω ſ Ш ORMWA С) ____ Ś

		PLAT NO.	N/A
THE ENGINEERING SEAL HAS BEEN AFFIXED TO T	JOB NO.	7491–55	
PURPOSE OF DEMONSTRATING COMPLIANCE WITH THE TPDES-STORM WATER POLLUTION PREVENTION PLAN (SWP3) REGULATIONS.			MONTH YEAR
· · · · ·		DESIGNER	JA
THIS SHEET HAS BEEN PREPARED FOR PURPOSES OF THE SWP3 ONLY. ALL OTHER		CHECKED_	JD DRAWN EP
CIVIL ENGINEERING RELATED INFORMATION SHOULD BE ACQUIRED FROM THE APPROPRIATE SHEET IN THE CIVIL IMPROVEMENT PLANS.	EXHIBIT 2	SHEET	1







STEEL FENCE POSTS (MAX, 6'-0" SPACING)

TRENCH

TRENCH CROSS SECTION

The angle toward the solution of the provided to the line of vace, (e.g., pavement), ely fastened to the the fence. Swide to allow for the the fence.		EXHIBIT H GRAVEL FILTER BAG DETAIL	DATE NO. REVISION JASON T. JASON T. 965 (CEN JASON T. 965 (CEN JASON T. 965 (CEN JASON T. 965	DIAMOND 32 DIAMOND 32 DIAMOND 32 DIAMOND 32 DIAMOND 32 DIAMOND 32 DIAMOND
CHES, DISPOSE OF THE L NOT CONTRIBUTE TO LY IF NEEDED. FE. Page 23 of 25		The filter bag material shall be made of polypropylene, polyethylene or polyamide waven fabric, min. unit weight of 4 aunces/sy, have a Mullen burst strength exceeding 300 psi and ultraviolet stability exceeding 70%. The filter bag shall be filled with clean, medium (washed pea gravel) to coarse gravel (0.31 to 0.75 inch diameter). • Sand shall <u>NOT</u> be used to fill the filter bags.	FAPE-DAWSON ENGINEERS	SAN ANTONIO I AUSTIN I HOUSTON I FORT WORTH I DALLAS 2000 NW LOOP 410 I SAN ANTONIO, TX 78213 I 210.375.9000 TEXAS ENGINEERING FIRM #470 I TEXAS SURVEYING FIRM #10028800
SEDIMENT CONTROL ROLLS Sediment Control Rolls are elo straw and/or other fibers that at the base of slopes to help sediment. They function by sh runoff water velocity, trapping reducing the effects of slope MATERIALS Core material: Core materials noxious weed free. Material me excelsior wood fibers, chipped or wheat straw, coconut fiber, fibers. Containment mesh: containmee biodegradable, photodegradable twine, UV photodegradable pla Use biodegradable or photodeg remain in place as part of a mesh for temporary installatio Wattles shall have a minimum maximum diameter of 20 inch No more than 5% of the fill me escape from the containing me high density polyethylene and ultra-violet inhibitors. Wattle of SEDIMENT CONTROL ROLLS IN A <u>APPLICATION</u> When no longer required for the rolls shall be removed from the	An VIEW NTS An VIEW NTS An Anter State of compacted transformer and retain or ening slope length, reducing dislodged soil particles and steepness. Shall be biodegradable nad ay be compost, mulch, aspen site vegetation, agricultural rice or other 100% biodegradable nt mesh shall be 100% e or recyclable such as burlap site or polyester. gradable mesh when wattle will vegetative system. Use recyclable ns. diameter of 8 inches and a es. naterial shall be permitted to esh. Mesh shall be 0.5" x 0.5" ethyly vinyl acetate and contain ends shall be tied closed. A TEMPORARY EROSION CONTROL the intended purpose, temporary e site. As an option, the straw	CROSS-SECTION	UTSA PHASE IV HOUSING SAN ANTONIO, TEXAS	STORMWATER POLLUTION PREVENTION DETAILS
rolls may be slit down the len may be used on slopes or oth Trenches, depressions or any o by the removal of the tempore	gth of the netting and the straw her areas. Tother ground disturbances caused ary straw rolls shall be backfilled sediment captured by the rolls, r other final erosion control SEDIMENT C	CONTROL ROLLS -TO-SCALE	DATE MOI DESIGNER CHECKED JD	N/A 7491-55 NTH YEAR JA DRAWN_EP 3