## SOURCE OF MATERIAL FOR BACK UP MAPS

Cameron County Pages 1-12
Willacy County Pages 13-14
Starr County Pages 15-50
Hidalgo County Pages 51-82

PAGE	BACK UP NUMBER	SOURCE OF MATERIAL	PAGE	BACK UP NUMBER	SOURCE OF MATERIAL
1 2 3 4 5 6 7 8 9 10 11 2 13 14 15 16 * 17 * 18 * 19 20 21 * 22 * 23 24 25 26 27 28 29 30 31 32 33 34 5 36 37 38 39 40 41	C-217 C-217B C-250 C-258 C-268 7A -31S-20E 32S-13E 32S-19E 32S-19E 32S-20E W-52 W-52 W-51 S-13 S-11 S-12 S-13A S-13 S-14 S-27 S-28 S-37 S-44 S-51 S-53 S-59 S-59A S-72 S-81 S-99 S-101 S-105 S-106 S-110 S-111 S-113 S-114 S-115	Cameron Co. Plat Records; Vol. 8, Page 83  "Vol. 6, Page 42 "Vol. 1, Page 14 "Vol. 1, Page 14 "Vol. 1, Page 14 "Vol. 11, Page 15  Edgar Tobin Aerial Surveys Map # Q-1916 Edgar Tobin Aerial Surveys Map # Q-1920 Edgar Tobin Aerial Surveys Map # Q-1922 Edgar Tobin Aerial Surveys Map # Q-1922 Edgar Tobin Aerial Surveys Map # Q-1927 Willacy Co. Plat Records; Vol. 1, Page 29 "Vol. 2, Page 4  Partition Map, Cause No. 1700 CUK 12T-12 CUK 14T-75 CUM 14T-10 & 14T-13 Starr Co. Plat Records; Vol. 1, Page 25 "Vol. 1, Page 26 "Vol. 1, Page 61  CUK 3T-57 Partition Map, Cause No. 2526 "No. 1572 "No. 941 "No. 941 "No. 941 "No. 957 Starr Co. Plat Records; Vol. 1, Page 68 "Vol. 1, Page 51" Untitled map of La Casita Farms, Inc. International Boundary Commission Banco Map Map No. 46, J. R. Beard Partition map, Cause No. 1770 Starr Co. Plat Records; Vol. 1, Page 62 Partition map, Cause No. 2022 Starr Co. Plat Records; Vol. 1, Page 62 Partition map, Cause No. 2022 Starr Co. Plat Records; Vol. 1, Page 62 Partition map, Cause No. 2022 Starr Co. Plat Records; Vol. 1, Page 62 Partition map, Cause No. 2022 Starr Co. Plat Records; Vol. 1, Page 62 Partition map, Cause No. 2022 Starr Co. Plat Records; Vol. 1, Page 62 Partition map, Cause No. 2025 Starr Co. Plat Records; Vol. 1, Page 62 Partition map, Cause No. 2025 Starr Co. Plat Records; Vol. 1, Page 62 Partition map, Cause No. 2027 No. 806 1959 map by E. Aguilar, County Surveyor CUK 14T-80 & 14T-105 Starr Co. Plat Records; Vol. 1, Page 15	42 43 44 46* 47* 48 49 50 51 52 53 54 55 65 66 67 68 69 70 71 72 73 74 75 76 77 78 79 80 81 82	S-123 S-131 S-173 S-181 S-188 S-202 S-203 S-224 H-1A H-1B H-1C H-1D H-2A H-2B H-2C H-2D H-4 H-60A H-60B H-71 H-109 H-120 H-130B H-130C H-145 H-171A H-171B H-171A H-171B H-173 H-171B H-173 H-199 H-205C H-205D H-411 H-446 H-491 H-516 H-555 H-599 H-601	Starr Co. Plat Records; Vol. 1, Page 30 1960 Map by E. Aguilar, County Surveyor Starr Co. Plat Records; Vol. 1, Page 52

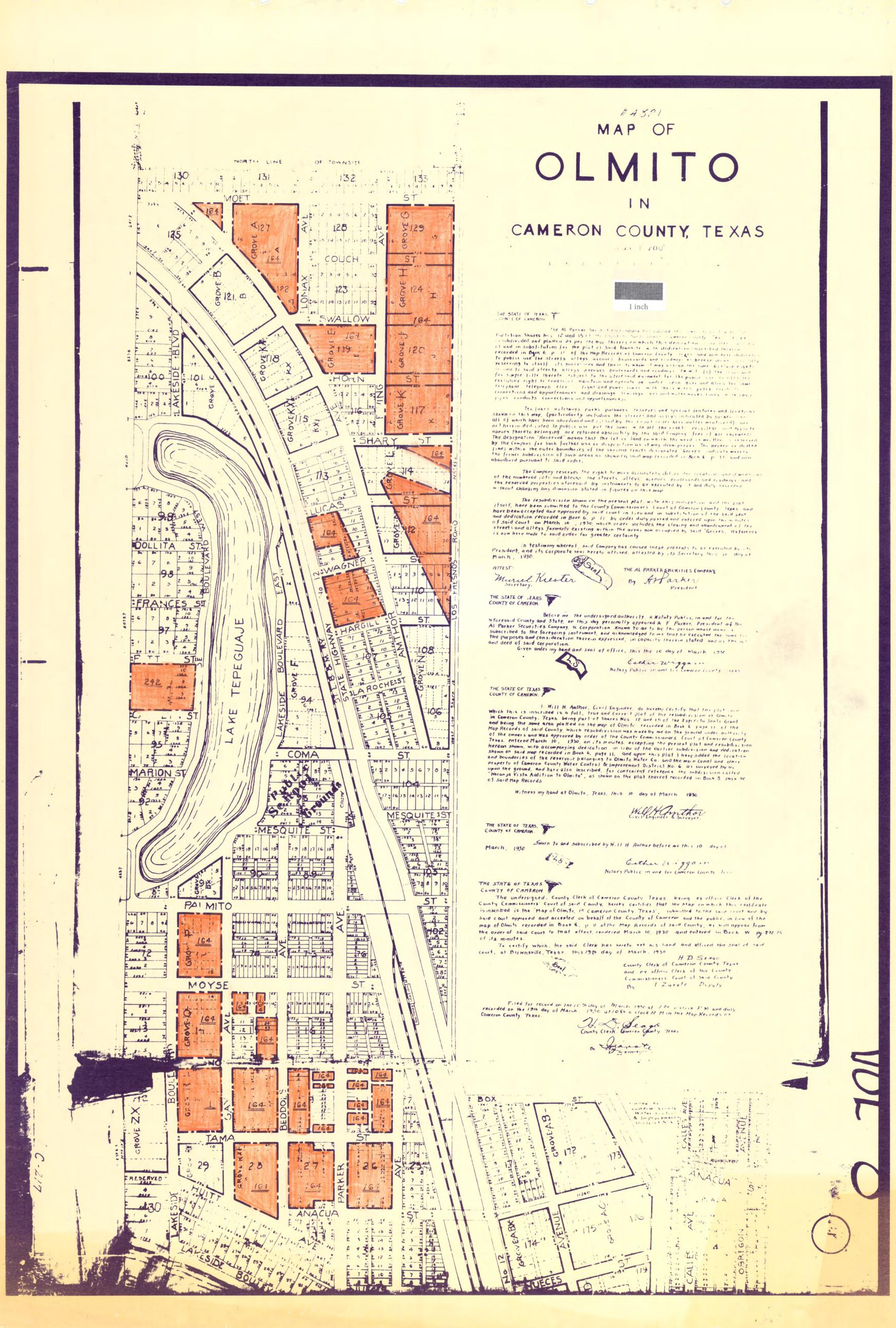
\* USDA Aerial Photo, 1960 flight

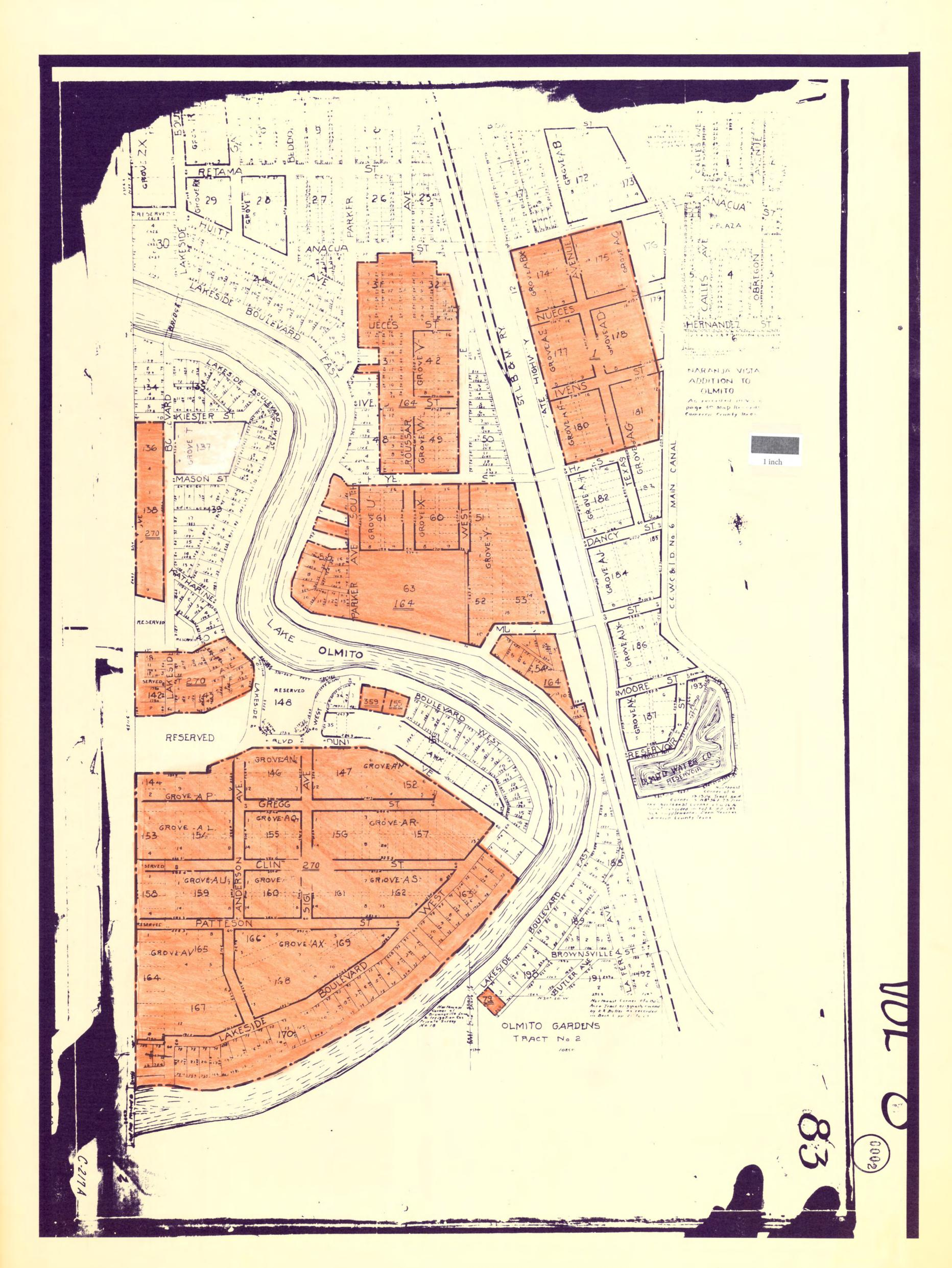
第 7A 7A 335-21E

Court Exhibit #2108, Cam. Co. WID #10 (TWRC does not have reproducible, Refer to 93rd Dist. Court)

Edgar Tobin Aerial Surveys Map # Q-1928

\*\*

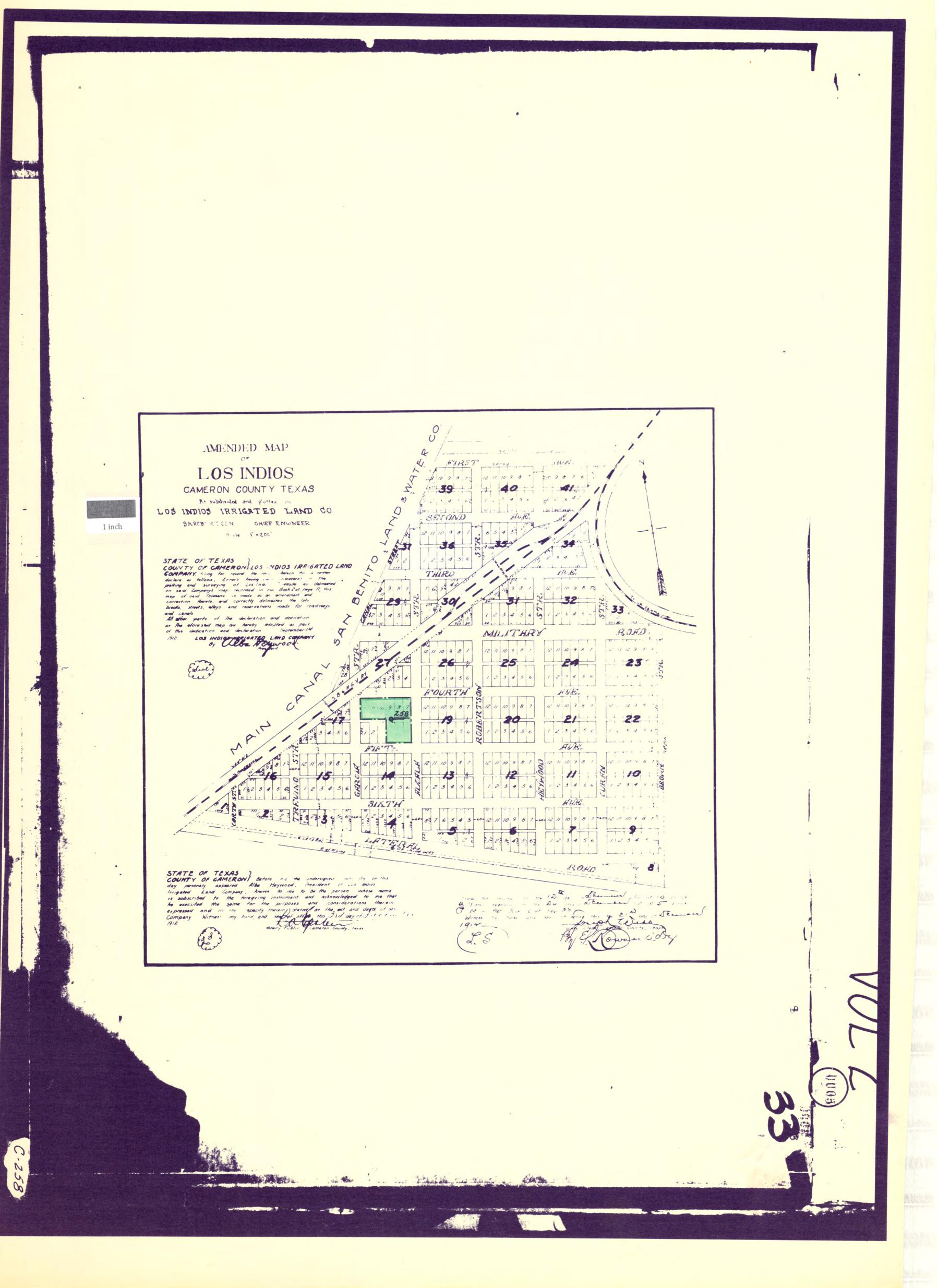




MAP OF THE OIMITO CARDENS TRACT NO 2 IN THE C.C.W.ID NO.6 CAMERON COUNTY TEXAS / N83°30' W 1 inch SIAIL OF ILXAS COUNTY OF CAMERON We, The Al Purker Socurities Co, Owner, in filing for record the mup whereon this is written, declare and contify that this map correctly delineates the subdivision 695 ecres of land out of a acortain porce and parcel at land conveyed to the owner by E.K. Butter out of scortain 150 were trust of lund recorded in Volume X, Pages 505 509, Deed Records, Cumeron County, Texas The roudways on this map are dedicated and set upart for public use, for the purpose it rouls and highways, subject to the reservations hereinster setout. 5- Acres The owner reserves the rights of way over and ouros and around all blocks and subdivisions subject to such futher uses 7 86 Acres and purposes set out inhis deeds of consequence. Tyht of way over and seress said lots or blocks are expressly retained and reserved for nonescury ditates and drains for the purpose of furnishing water for said lands and the drainaye of suid lands. The owner retains and reserves the right to use the said roads and rights of way for the purpose of eracting 778 1 and operating canals, ditches, drains, pipelines, polas, and 490.3 line of wire forthe distribution and sale of water, heat, light, and power, and for drainage one sawarage, and for telegraph und telephone lines, and to cross such rouse and highways with bridges, cunals, ditabas, wires, and pipes, and other necessary construction. The rights here retained and reserved by the owner may be in whole or in part ossigned to other persons or dedicated to the use of the public. Attest: GEN) The Al torker Securities Co., 7 58 Acres STATE OF TEXAS COUNTY OF CAMERON Beforeme, the undersigned authority on this day, personly appeared A. F. Porker, Proc. The Al Parker Sourities Co, known to me to be the 88/4 person whose nume is subscribed to the tragging instrument, and acknowledged to me that he executed the same for the purpose and consideration therein or proceed. beven under my hand and soul of office this Ht day of Dec. , H.D. 1926, (LS) muriel Krister Notary Public, in and for Comeron Co, Tores. STATE OF TEXAS COUNTY OF CAMERON I. W. H. Amthor, Civil Engineer and Surveyor do hereby certity that the plat upon which this is written is a tull, true, and complete map of the treet of land described in the foregoing 10 Acres dedication, as surveyed by me. Will H. antho Civil Engineer and Syrayor STATE OF TEXAS 999 34 COUNTY OF CAMERON Swarn and subscribed before me this 6 day of Junuary A. 1926 490. 14.5 Marie almsted Notary Public, in and for Cumeron County, Taxas. 10 Acres 10813 9 LS Acres 10 Acres 5 63 30'E

101

u



NE NE SEE STA been surveyed subdi 1.5:15 (C.S.) 1 inch C 30 1951 CA. CAVAZOS SUBJIVISION

CAVAZOS SUBJIVISION

CAVAZOS GRANT CAMERON

LA COMPT TEXAS

CAMPAGNO COUNTY TEXAS

CAMPAGNO CONTRACTOR

CAMPAGNO COUNTY TEXAS Jedisten . 81802 Book N Chamber Color Souton

Chamber Color Souton

Mitrolo de los Sontes

Marineros Colos de laduque

Gertruis Colos de laduque

Gertruis Colos de laduque

Gertruis Colos de Corcio

Busines Colos Corcio

Color de Color de Color

Color de Color de Color de Color

Color de 7 doy ond andrea Carroya Garcia ancero Garcio ocher, an the 27 day duly recorded of 10 oclock, of San AD 1952 in SAA: AD 175 1/D Scage Coun recorded this Notary Public in for Comeron County, 10 a County, Texas Quita le de Benovides Colection de los Sants est Redamin Rodinging Julian Caronal 26 moby of Cir. 30

LANUS OF CARLOS ZEPEDA AND ENRIGI'S ZEPEDA ESTATE IN SHARES TUVEW SAN FIDRO DE CARRICITOS GRIN CAMERON COUNTY, TEXAS. WF HEATH, CE JULY 6, 1931 Serie : 400' @Concrete posts Note - Strips 'A and 'B' in Share W are to be traded for Strips C D and E in Share Y PART OF SHARE V BETWEEN MILITARY ROADS AND RIO GRANDE DIVIDED AS FULLOWS. CARLOS ZEPEDA ENRIQUE ZEPEDA EST 11 R3 Ac North of Levee 8 3 | Ac South of Levee 46 in Leree Total 1873 Ac 14 11 Ac THE STATE OF TEXAS,
COUNTY OF CAMERON.

KNOW ALL MEN BY THESE
PRESENTS: That We, Carlos Zepeda, and
Certos E Zepeda, individually and as
Guardian of the Estate of Minors,
Francisca. Elisa, Maria Herlinda,
Luisa and Enrique Zepeda, are the
owners of the attached platted lands
and have caused same to be surreyed
as shown by the above plat.

Witness our hands this 8th day of
July A.D. 1931. Carlos Zapeda, Carlos E. Zepeda, Individuany. Carlos E. Zepeda, Guardian. COUNTY OF TEXAS

COUNTY OF CAMERON.

DEFORE ME, the

undersigned authority on this day
personally appeared Carlos Zepede,
and Carlos E. Zepede, individually
and as guardian of the Estate of
Francisca, Flisa, Maria, Herlinda,
Luisa and Enrique Zepeda, Minors,
known to me to be the persons Whose
names are subscribed to the foregoing
instrument, and acknowledged to me
that they executed the some for the
purposes and consideration Merein
expressed, and in the Capacity therein
stated.

GIVEN UNDER my hand and seal of
office, this the 8th day of July A.D.
1981. Notary Public in and for Comeron County, Texes. (ounty of CAMERON.

(ivil Engineer and Surveyor, do hereby certify the above Map to be a true and correct representation of the actual survey made by me upon the ground. RIO Civil Engineer and Surveyor. - SWORN AND SUBSCRIBED To before me this the Bth day of July A D 1931. GRANDE ELE Motory Public in and for Cameron County, Texas. A 1 inch Filed for record at 10:10 o'clock

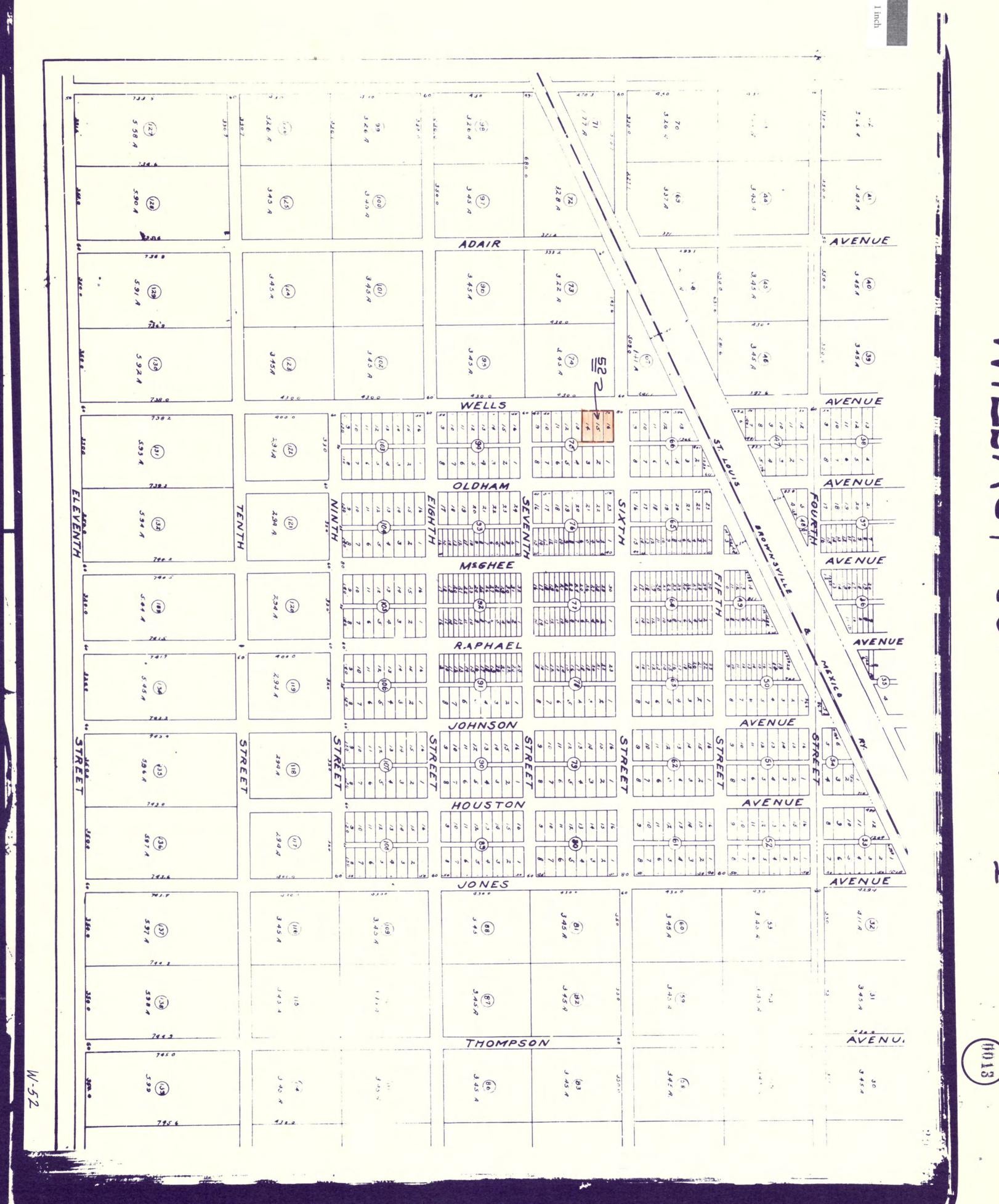
A M July 8th, A D, 1931, and

duly recorded at 11:45 o'clock

A M July 11th, A D, 1931
H D Seago, Co., Clerk,

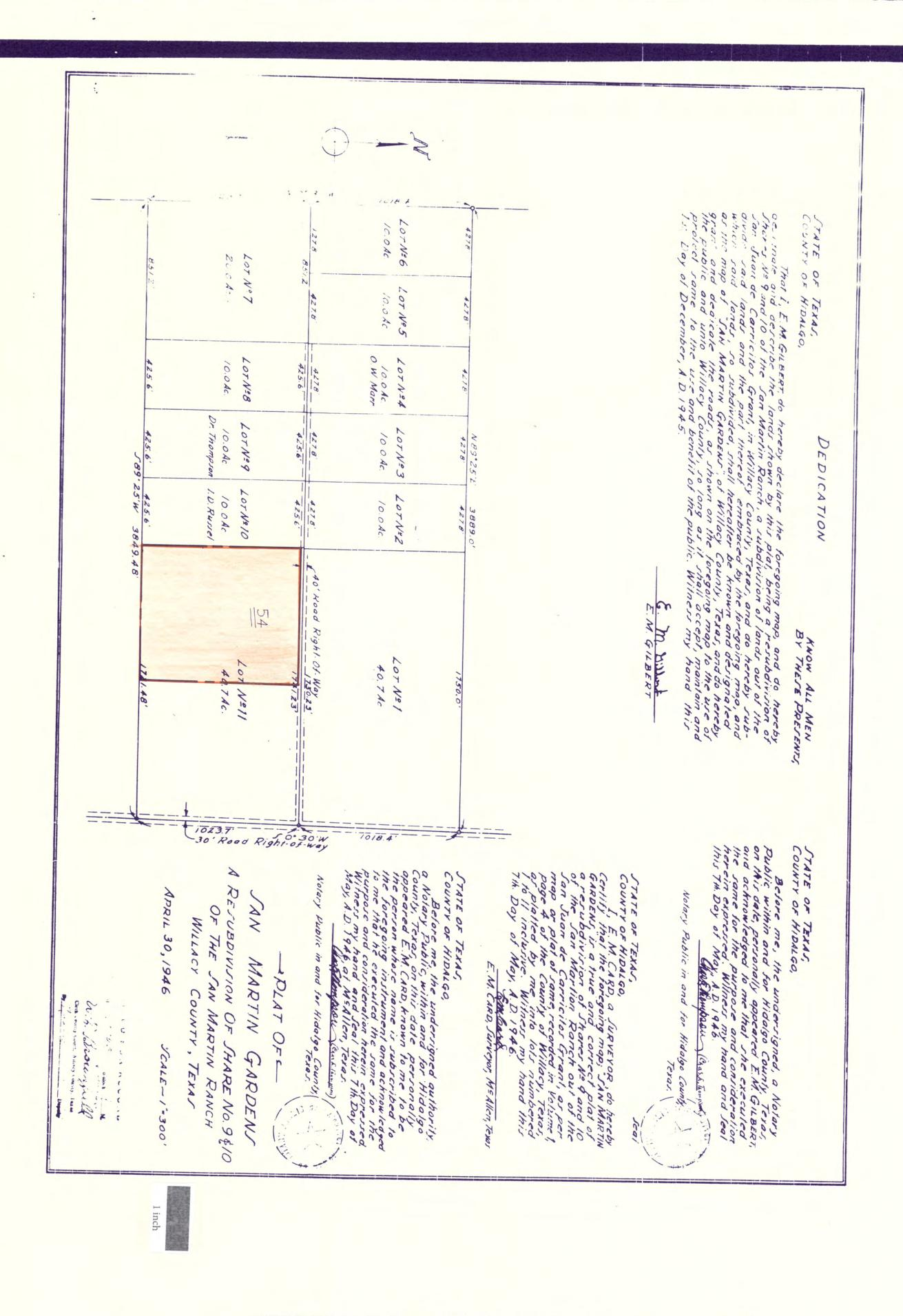
Cameron County, Texas.

By I. Zarate, Deputy RIO GRANDE 1833 4 515 % certial Roman 600 357B 0



· ···

WILLACY (O, Y



- - - N. N. K. E.

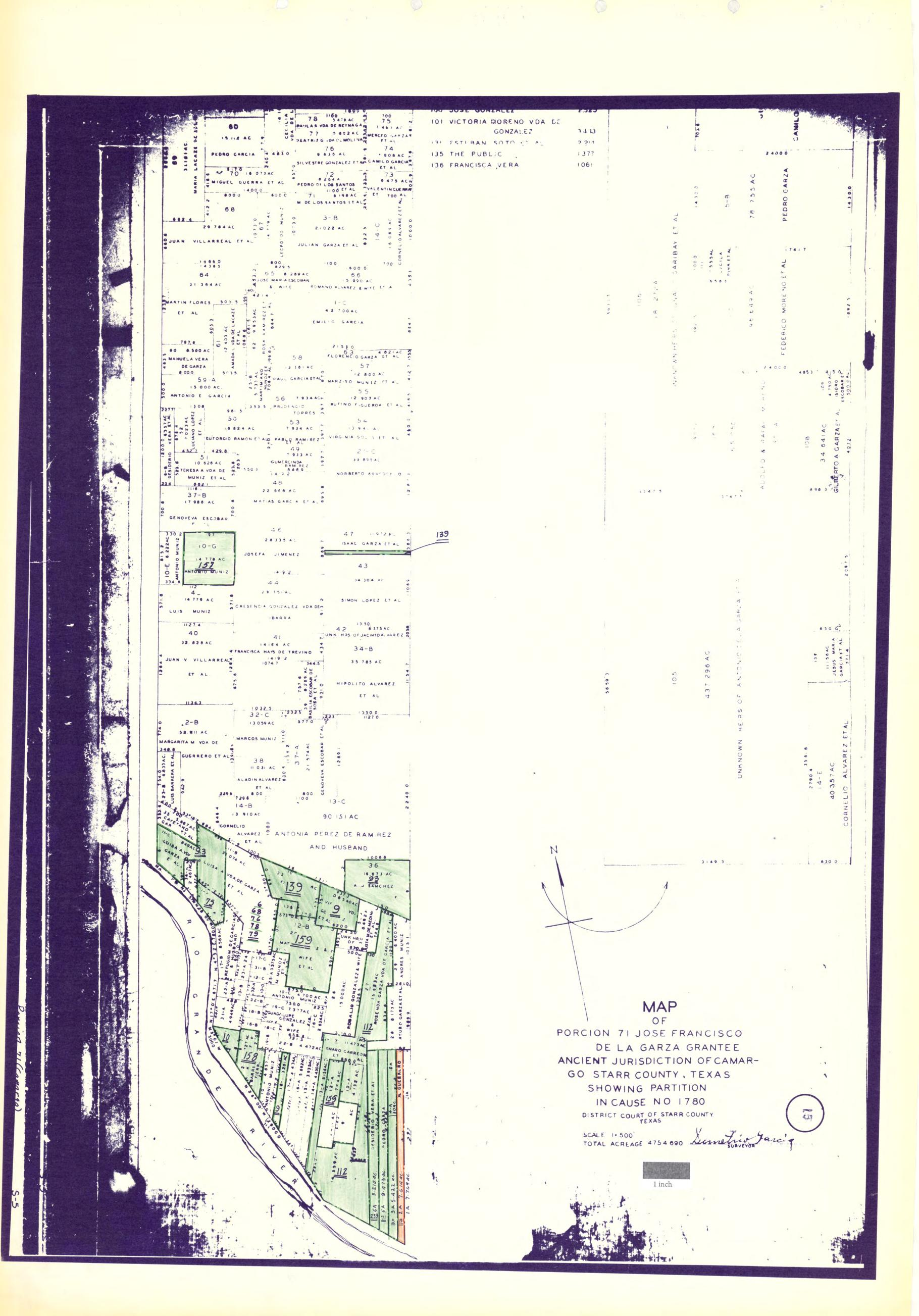
Al amount

Signed and sworn to be fore me, this 18 day of Mar., 1946

CRAMH -

Signed and sivern to before me, This Iltheday of March, 1996

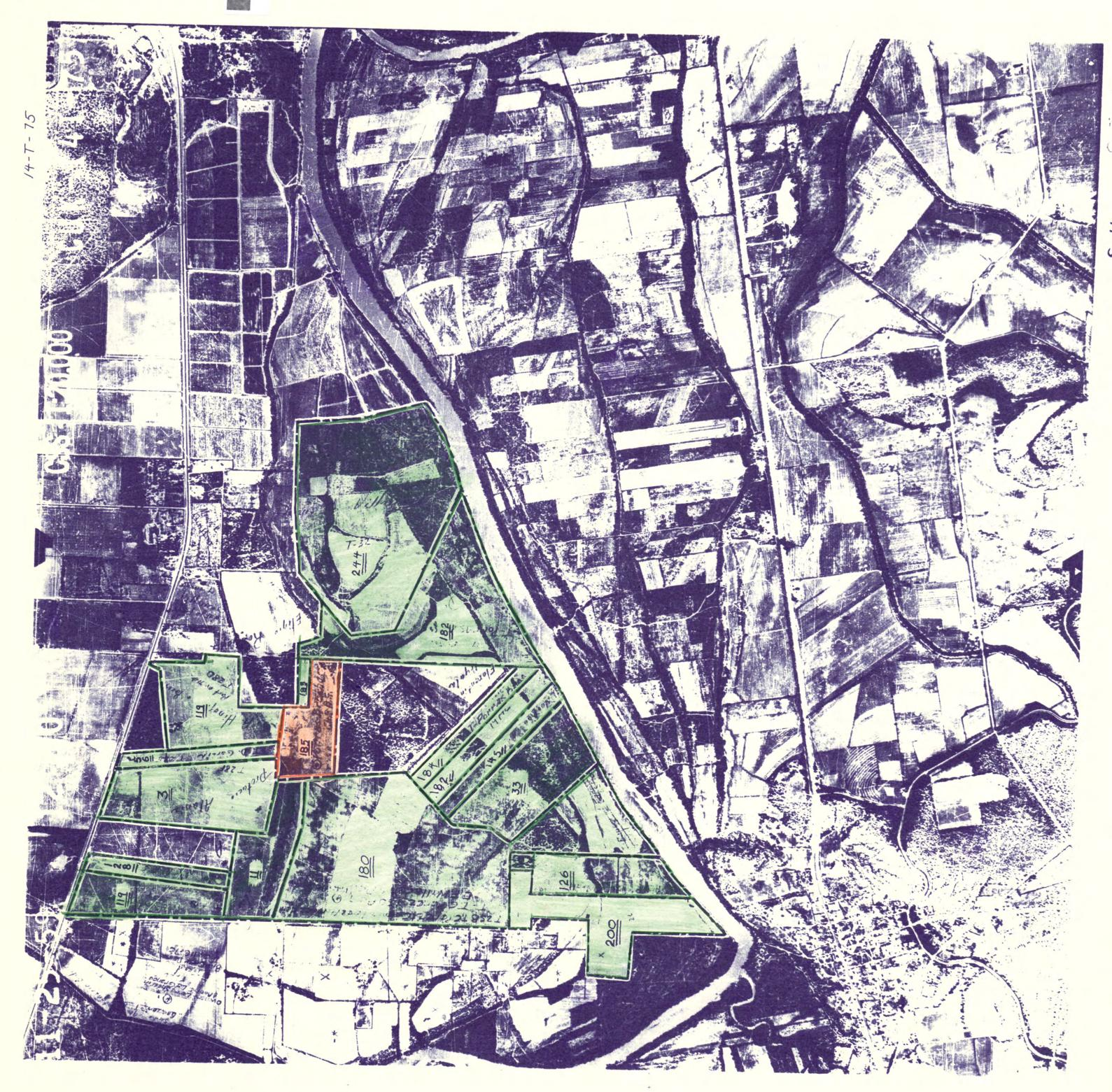
Ala monder






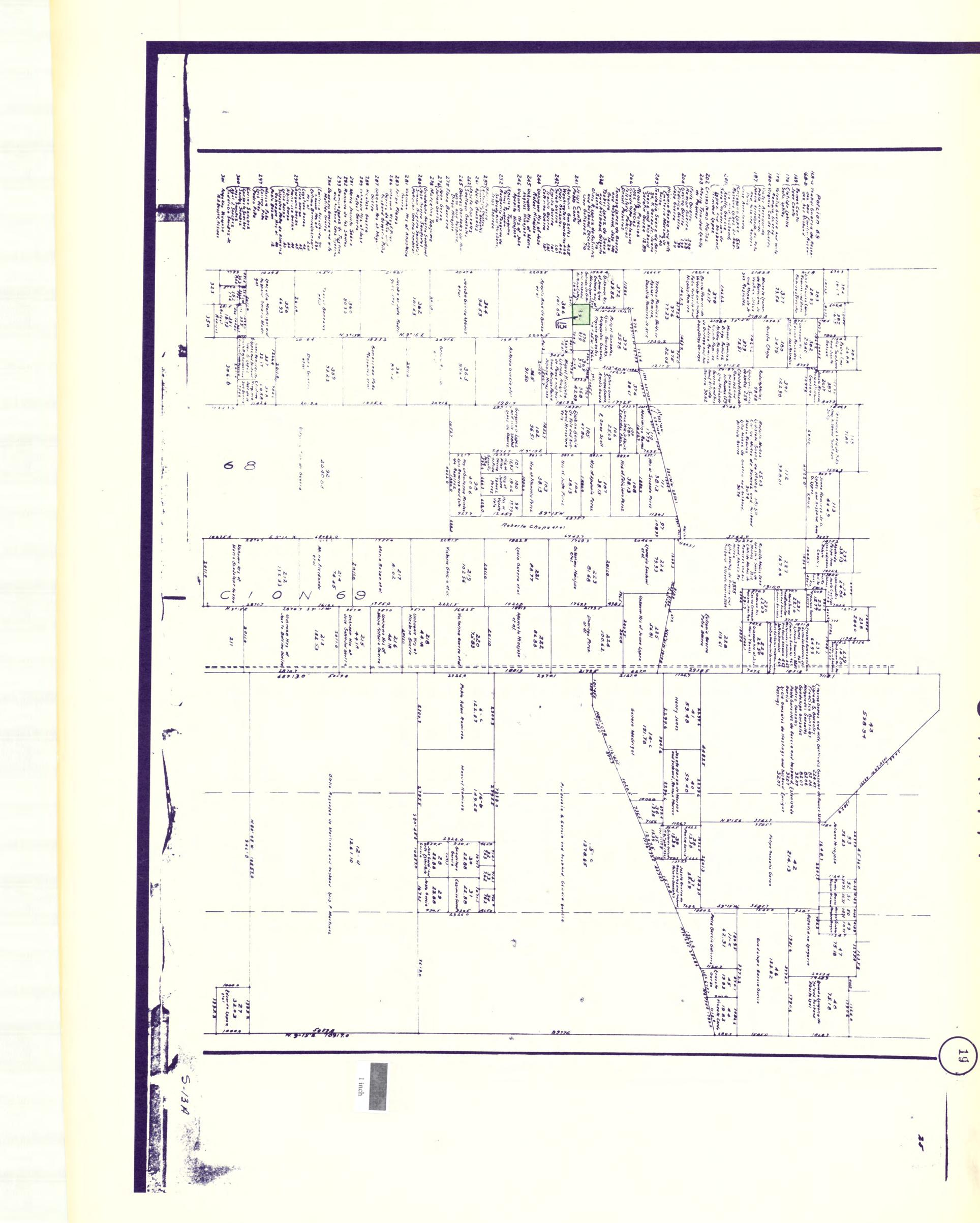
CUK 12T-12



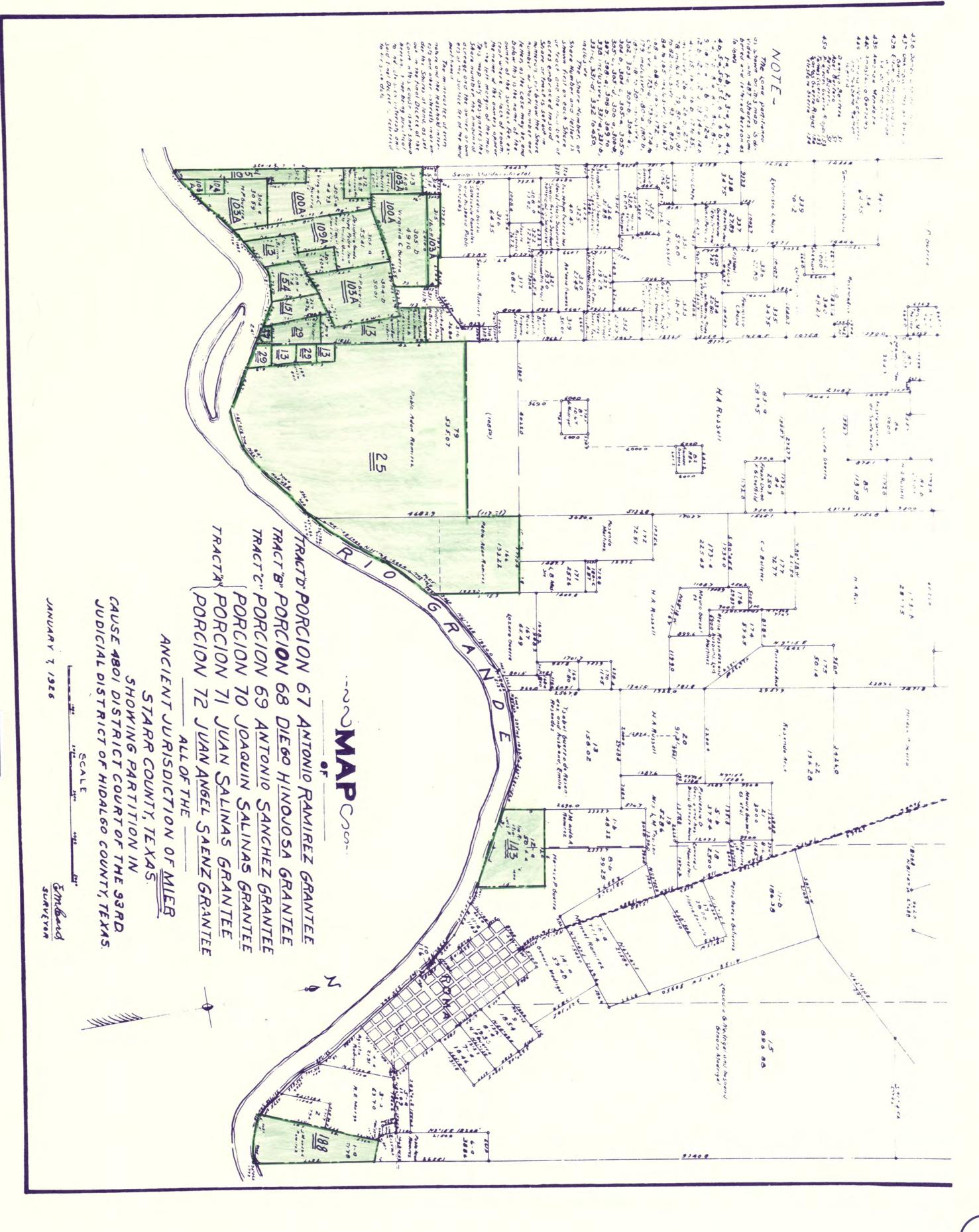




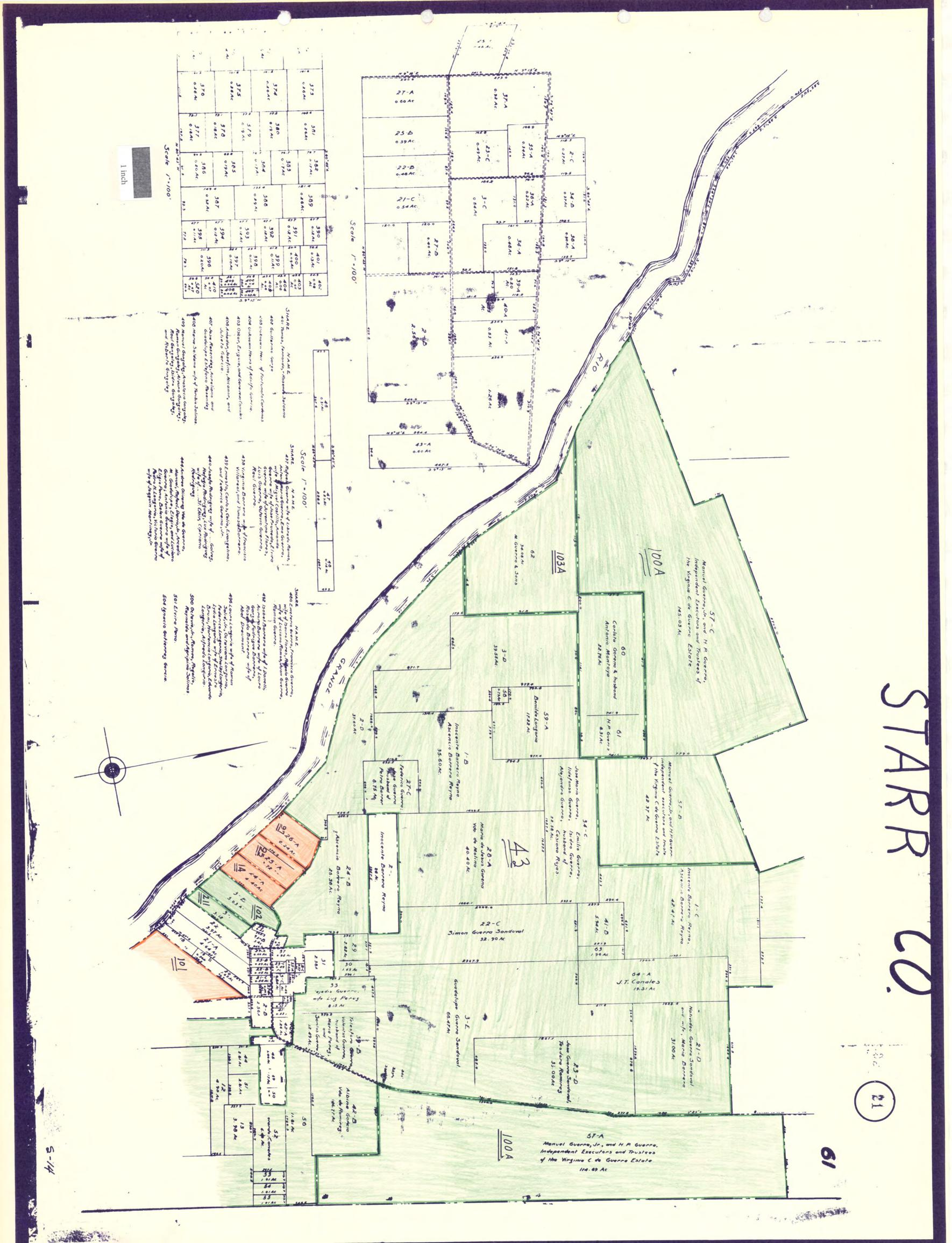






MAKK



1 inch

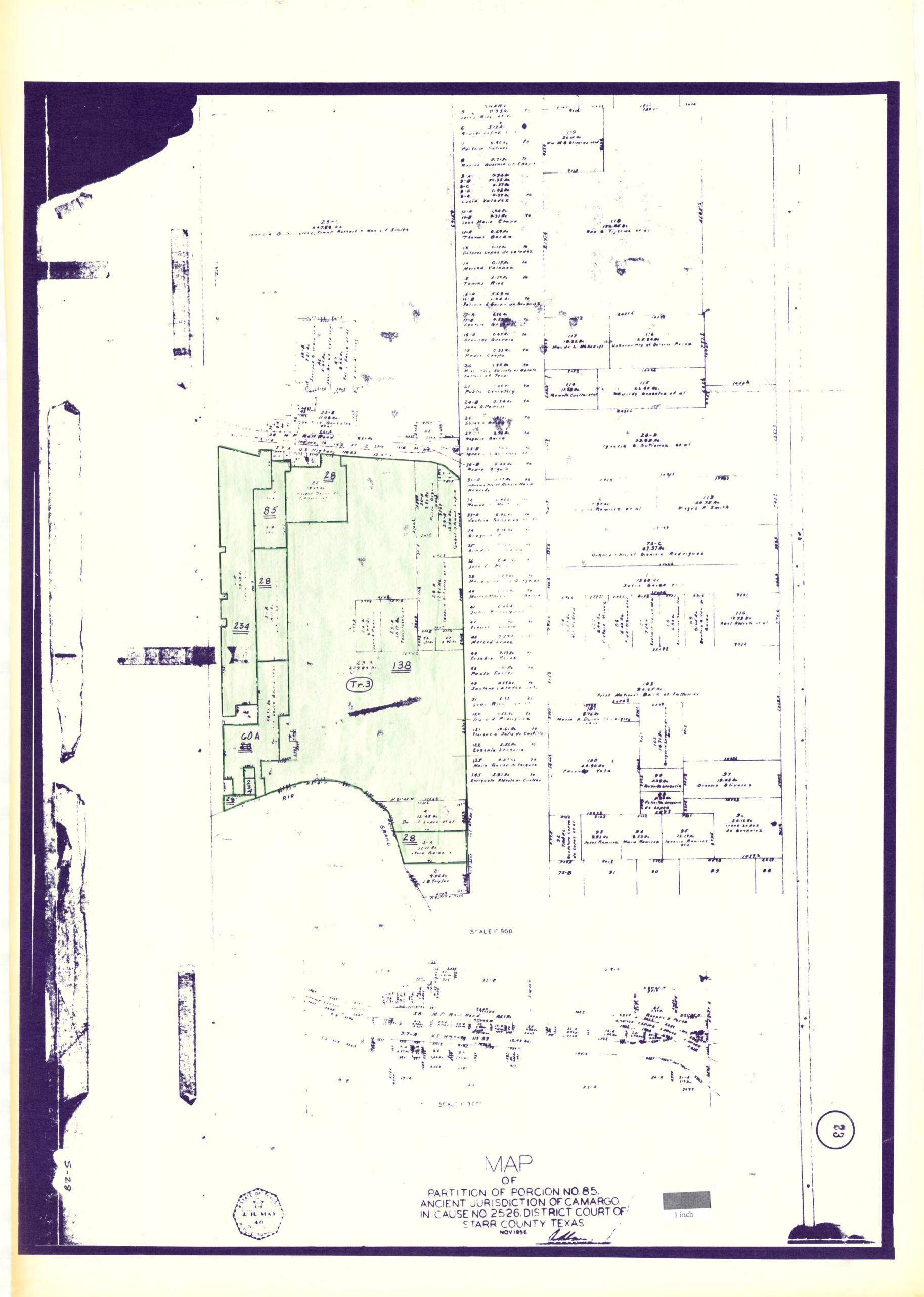


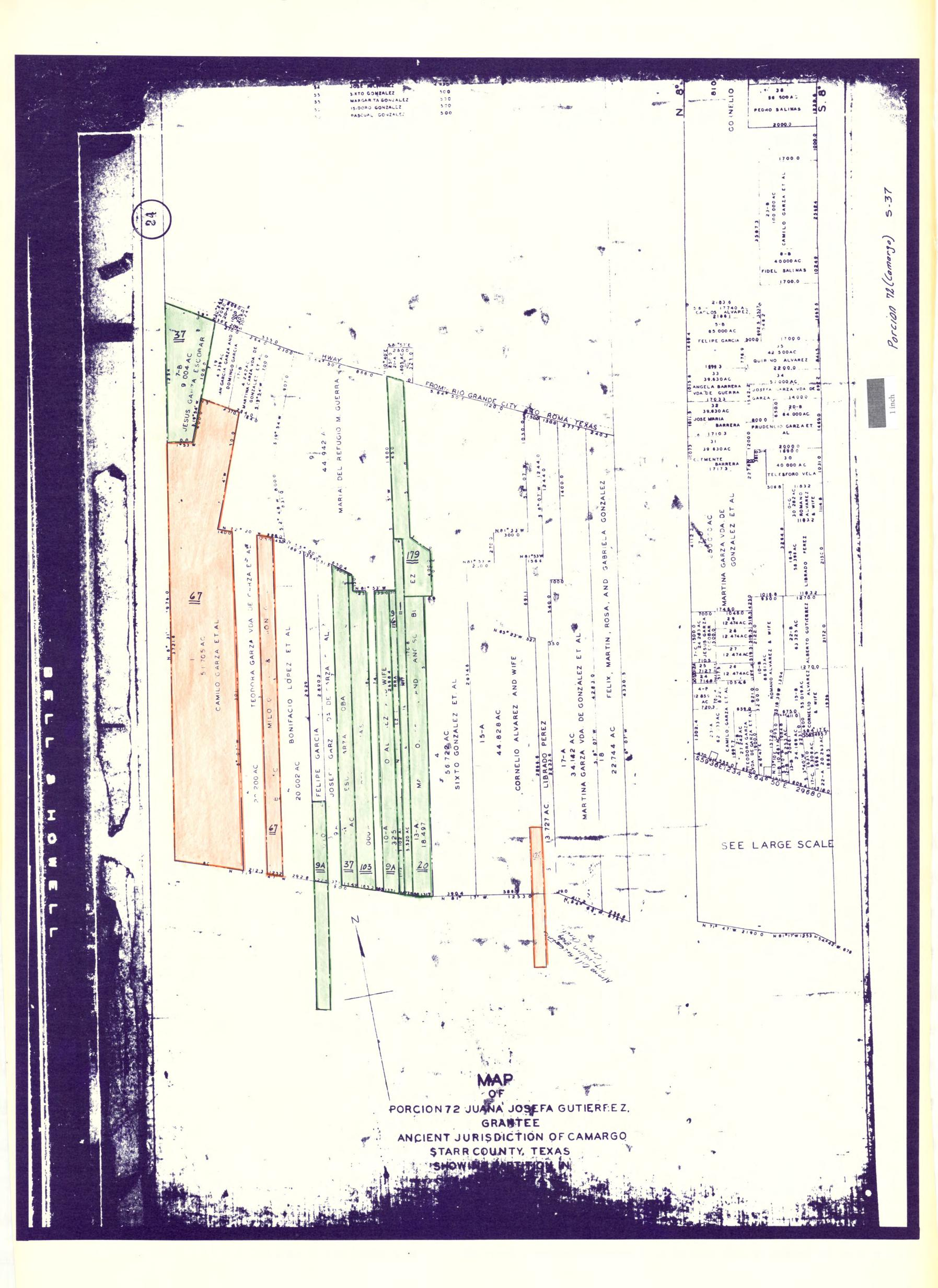




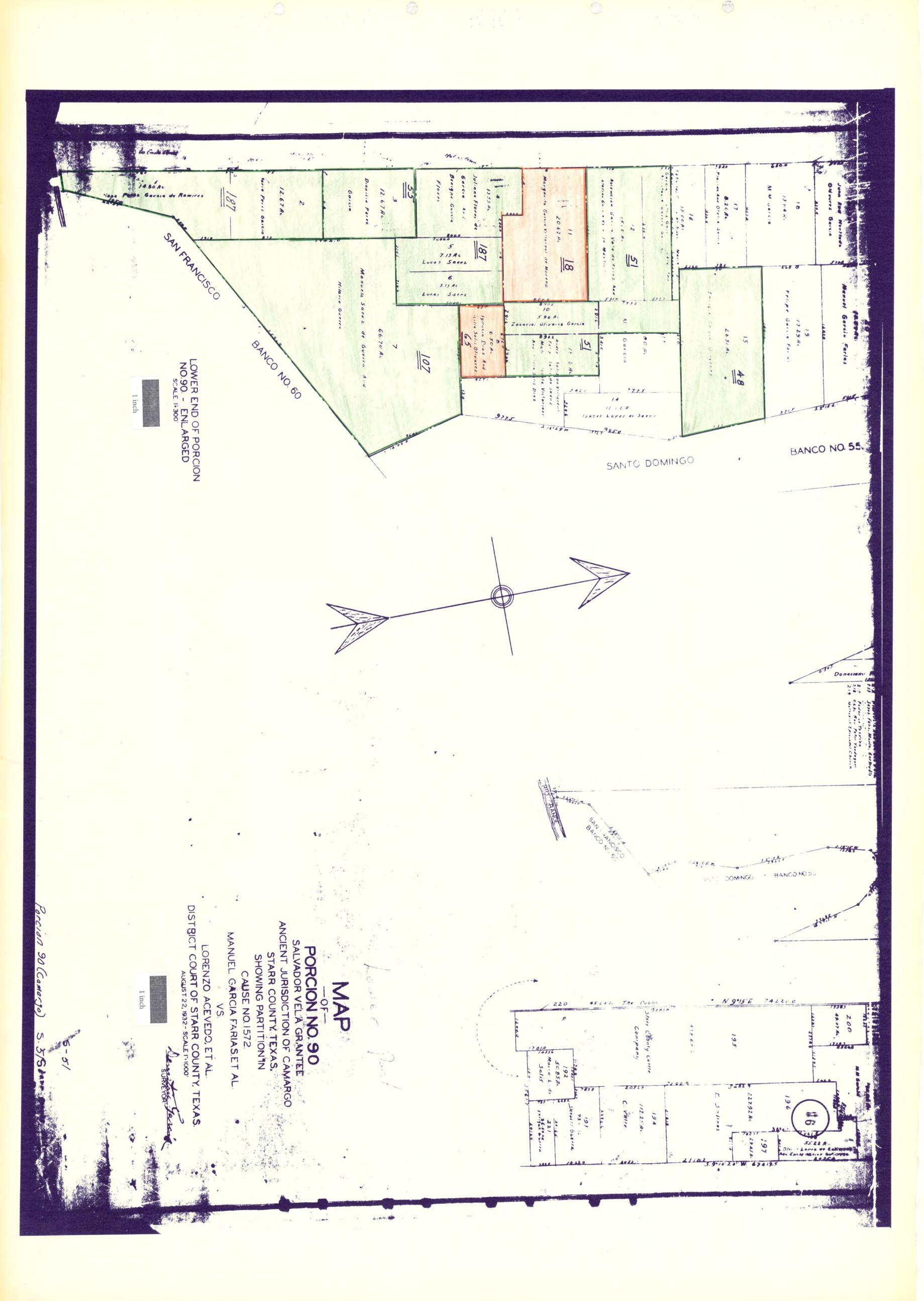
Linch



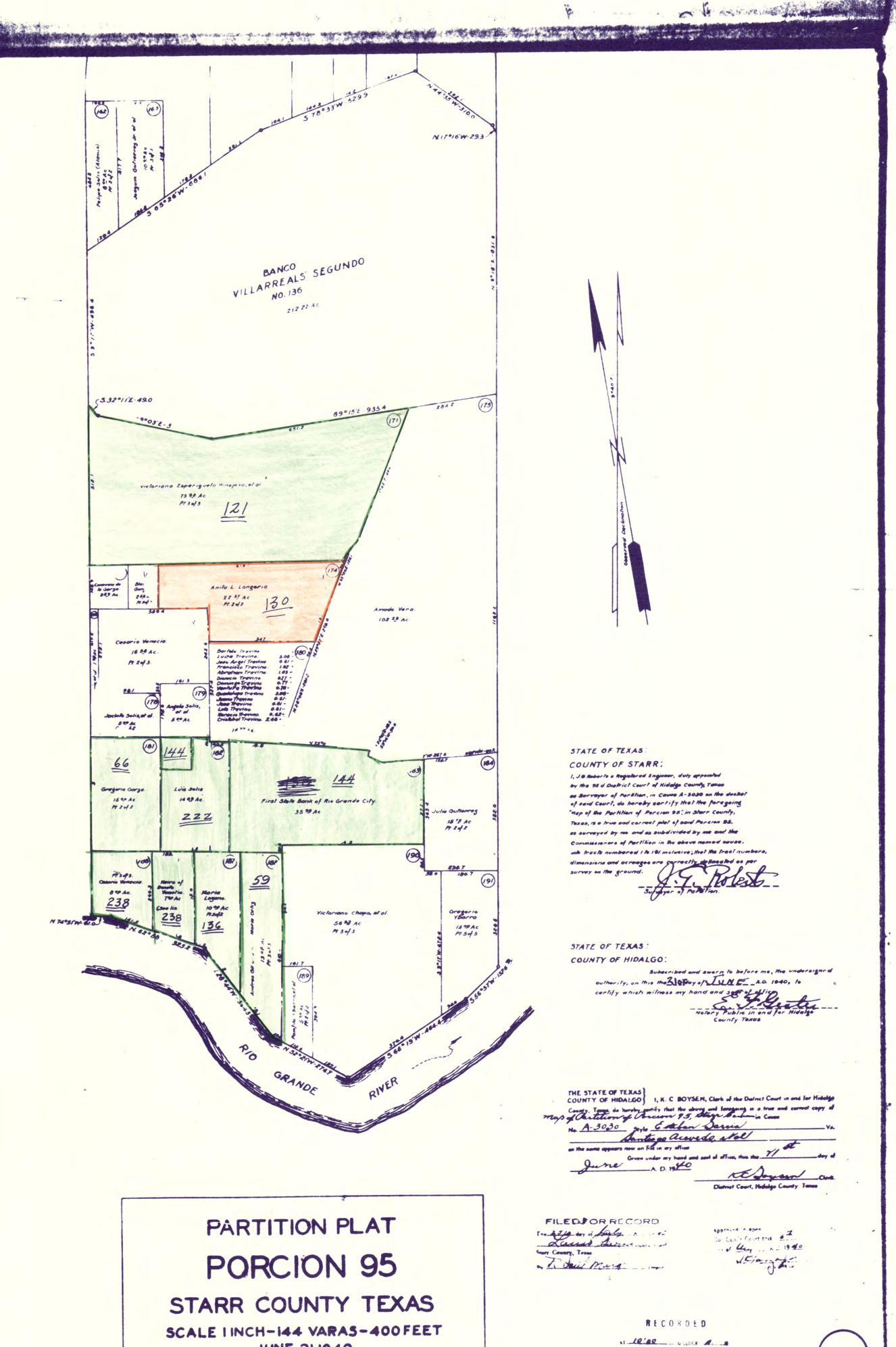




Premisen Chiases Conte i coperce Tierma TRACT NO. 4 4591.47 A 179.2 3:0 34.0 17219 Dom 190 , 60 20 No 27'12 01 70 19.7.20 100. Jen Cristitu . so us 206.62 1 1324 314.84 12'99 F. I'A Doyno M. M. J. M. N. JOSA 1. J. J. M. N. JOSA 1. J. J. M. N. JOSA 6. L. J. M. N. J. OSA 6. L. J. M. J. OSA 45.42 3325 50 21 Seabury, cearve, 288.26 280.36 Frank Coxio 4 solor Block F. G. Chairiela Pierre Block Roier! Block TRACT NO. 5 106300 A. US MILITARY RESERVATION TRACT NO. 3 349.00 A 20.0 PORCION 80, JOSE ANTONIO DE LA GARZA FALCON GRANTES PORCION 81, JUAN JOSE DE LA GARZA FALCON GRANTEE --- BOTH OF THE ANCIENT JURISDICTION OF CAMARGO STARR COUNTY, TEXAS SHOWING PARTITION IN CAUSE NO. 941 DISTRICT COURT OF STARR COUNTY, TEXAS.



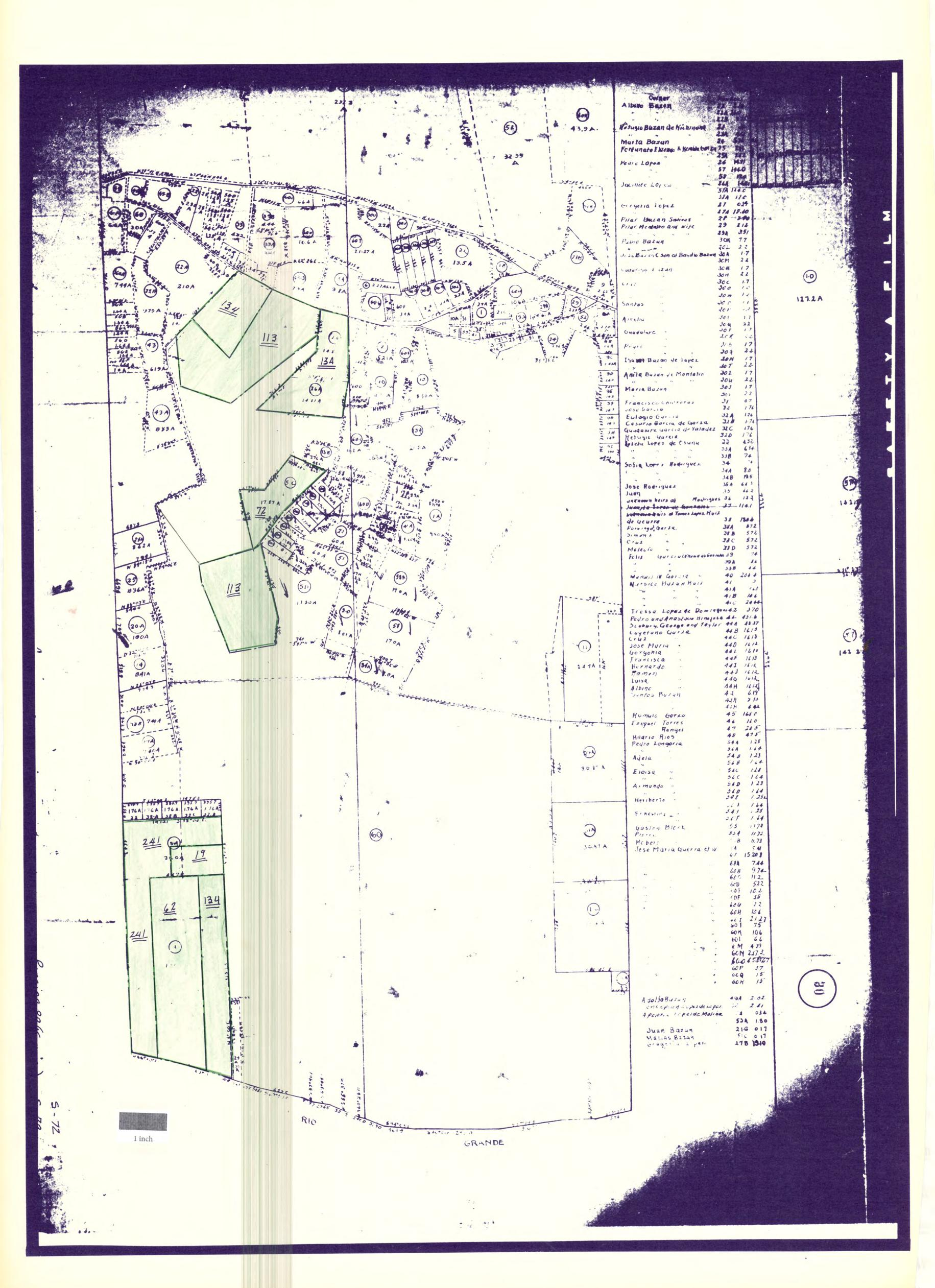




THE 6/4 MAY OF HER. AD INER.

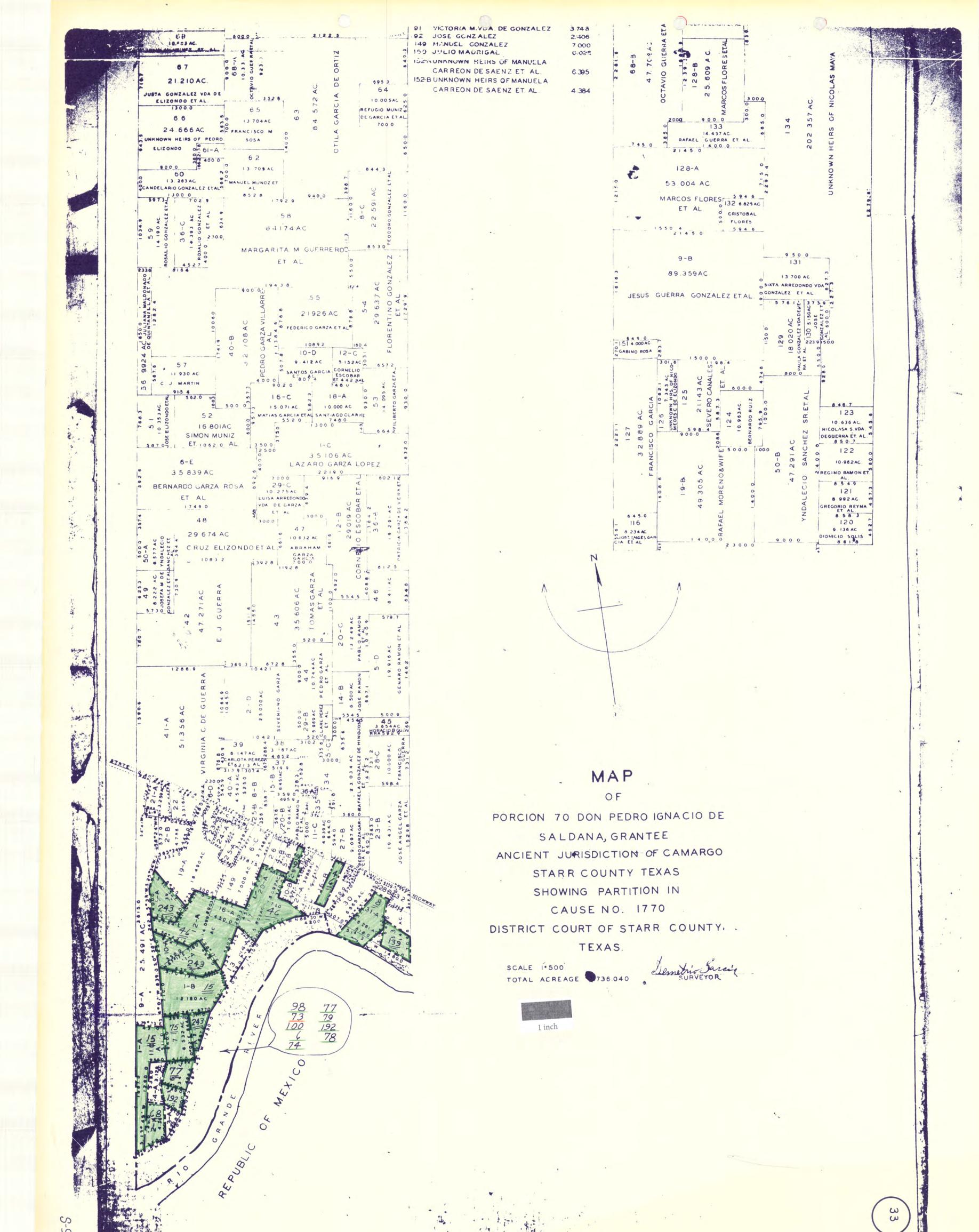
- AGE 62 12 69.

JUNE 21 1940



VILLARREALES SEGUNDO
BANCO
NO. 136 AREA INTERNATIONAL BOUNDARY COMMISSION VILLARREALES SEGUNDO BANCO
NUMBER 136
CUT FROM MEXICO IN 1933
PASSED TO THE JURISDICTION OF THE UNITED STATES
UNDER THE TREATY OF 1905





onzalez, Librado Gonzalez, zalez mife of Luciano Amado Gonzalez mife

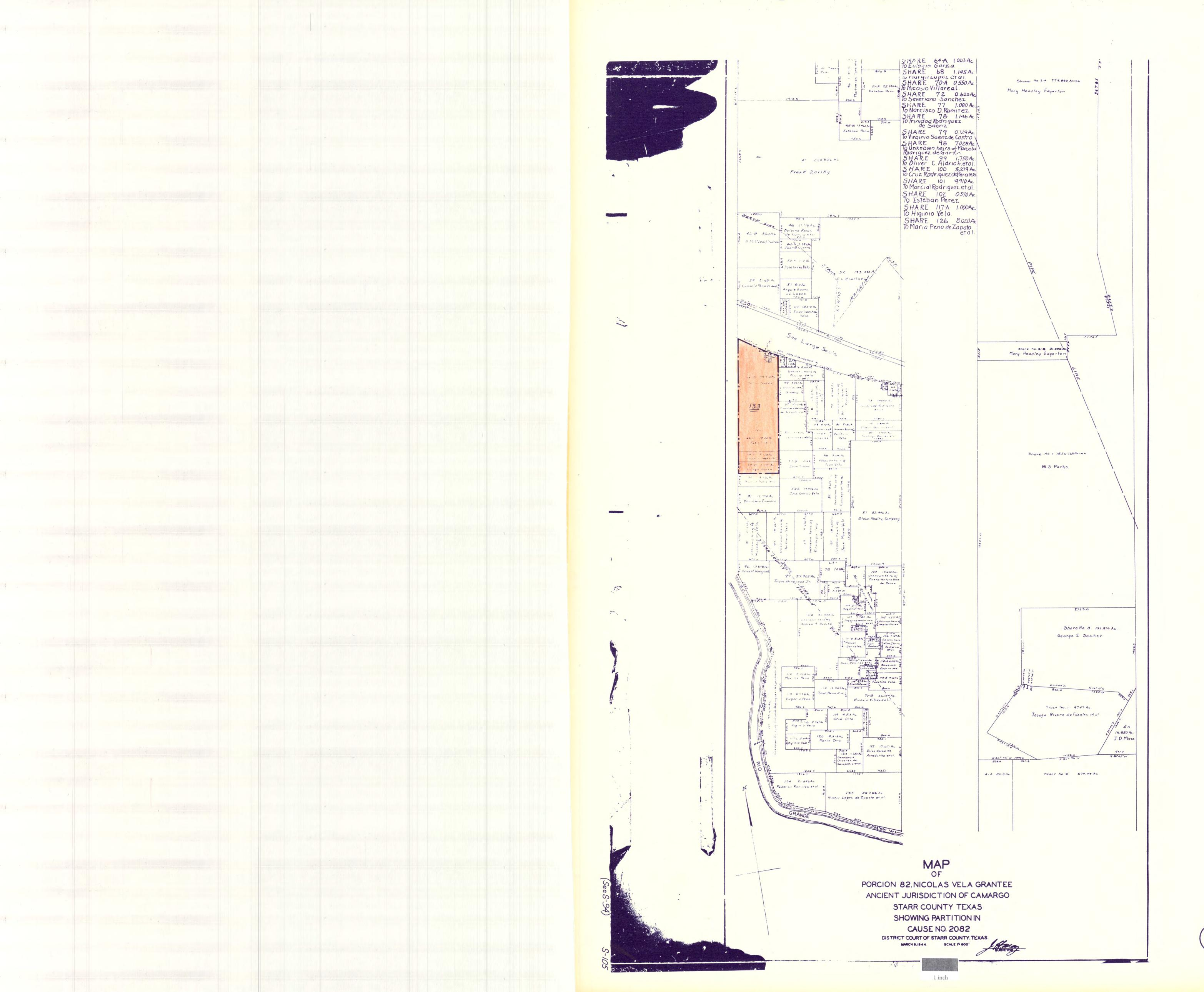
PORCION NO FRANCISCO GUERRA GRANTEE

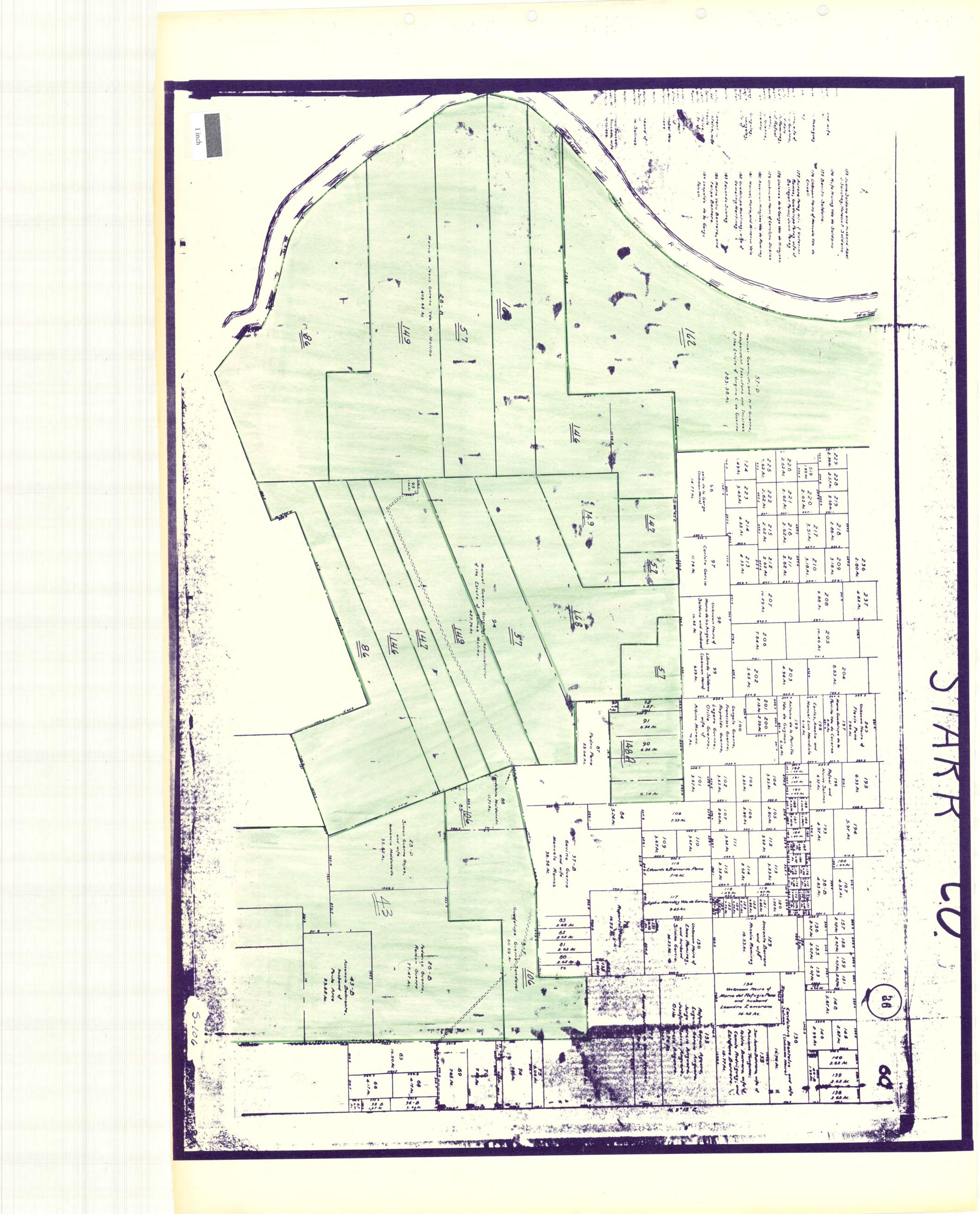
JURISDIC

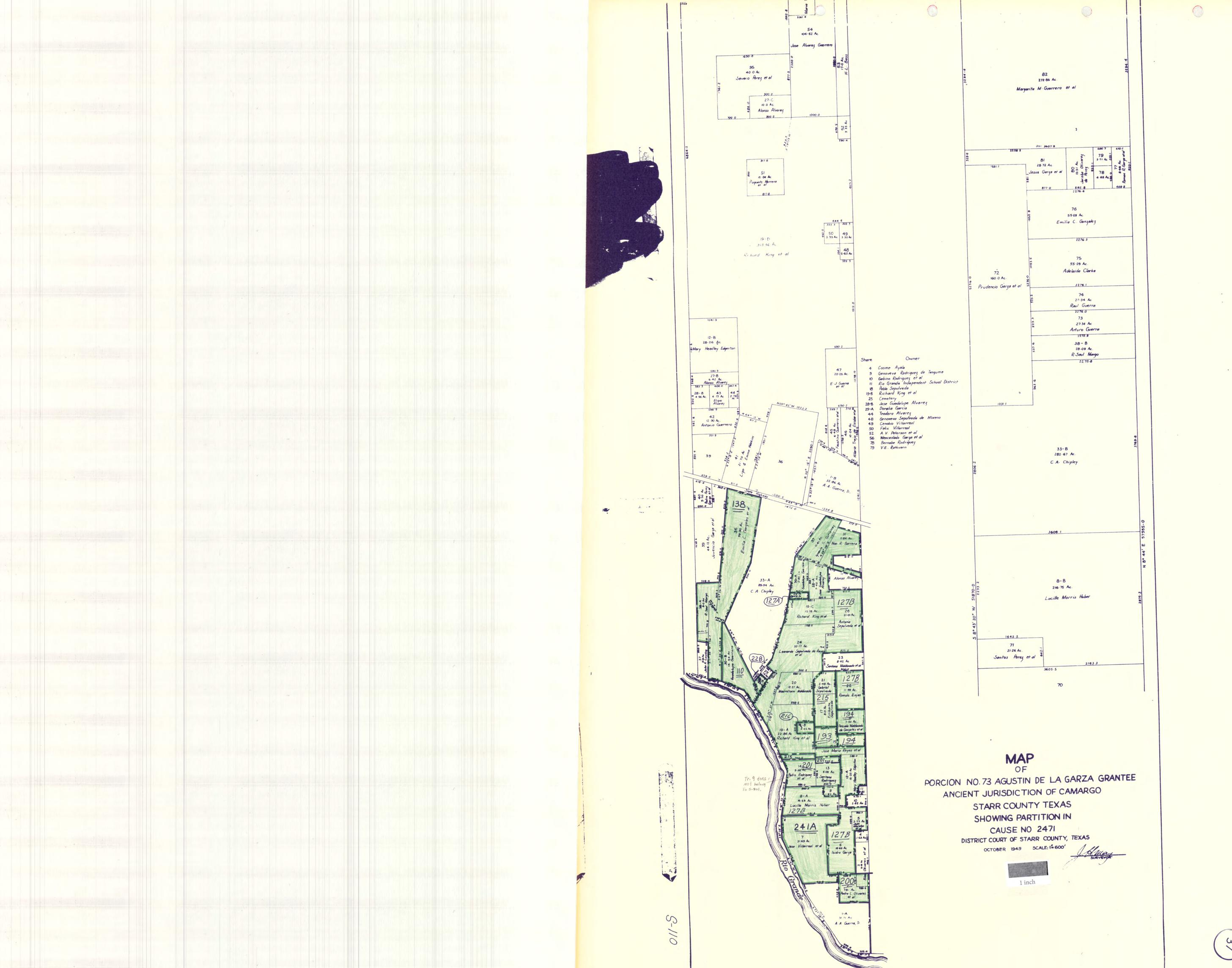
Guadalupe Guerra Sandovel
12 31-A
12 3 I-A
Inocente Berrero Reyno,
Ascencio Berrero Reyno.


00 Ac.

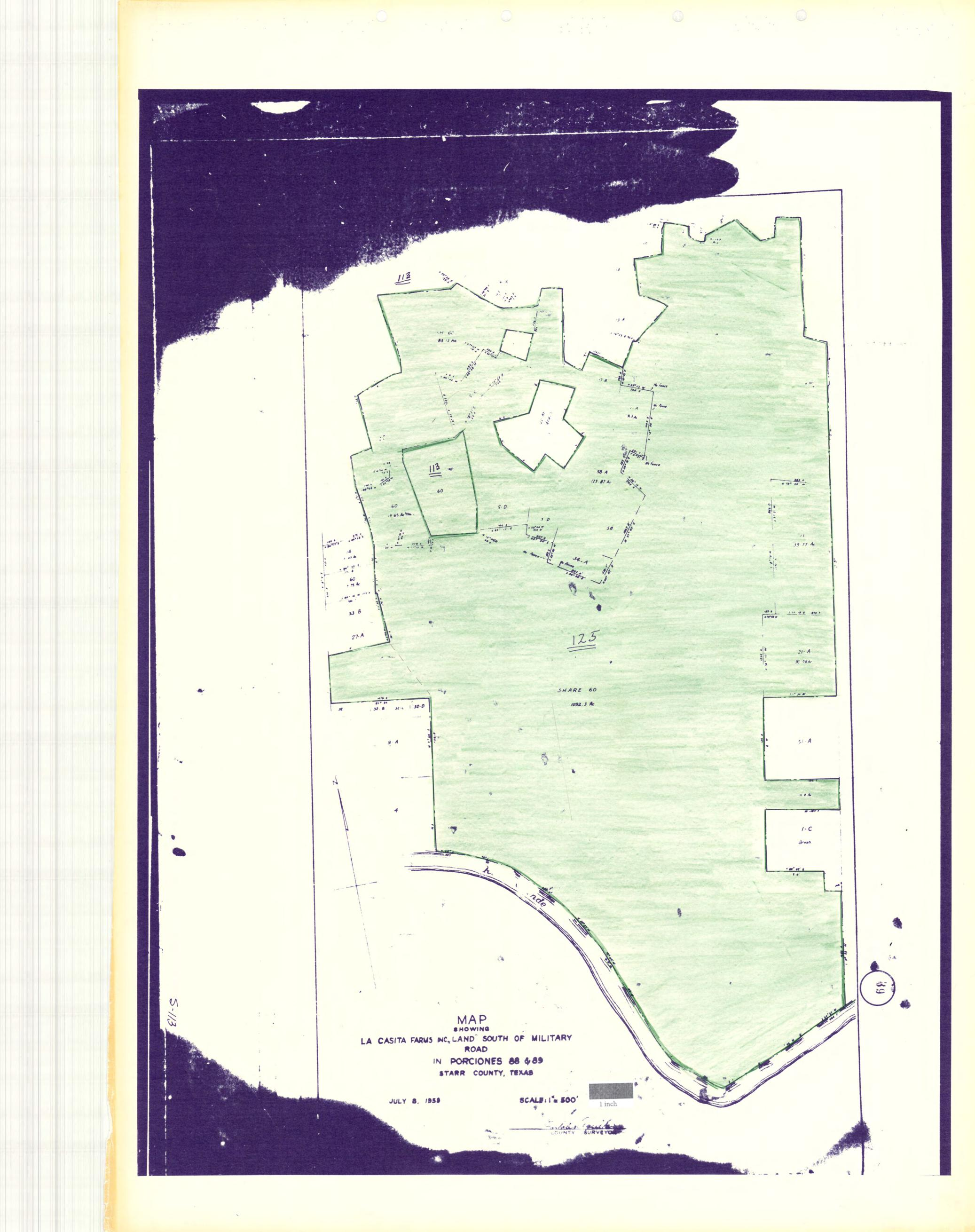
Unknown Heirs of Ignicio Guneia 20 92 Ac











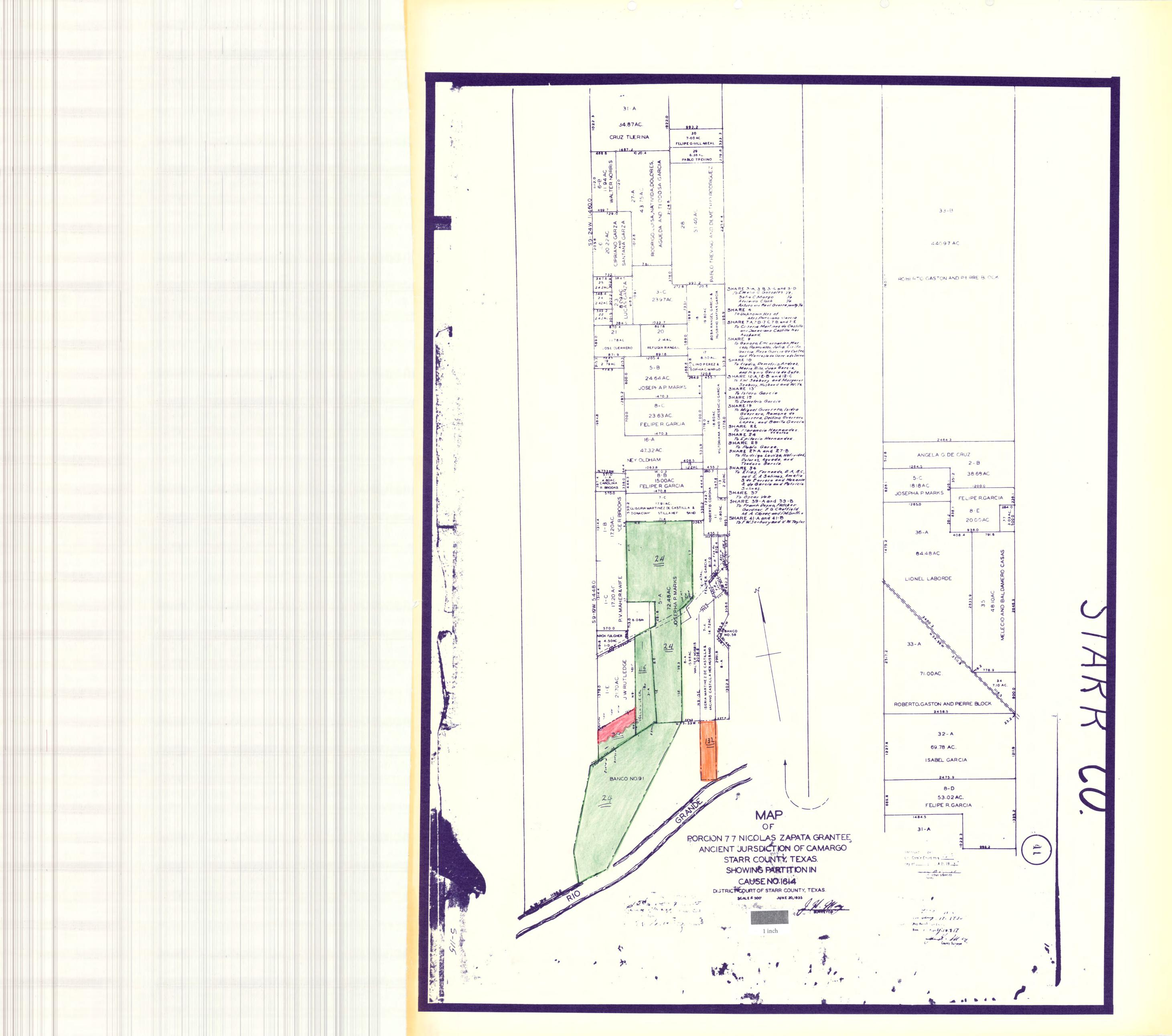
Missing Map Scan Page Epson6695

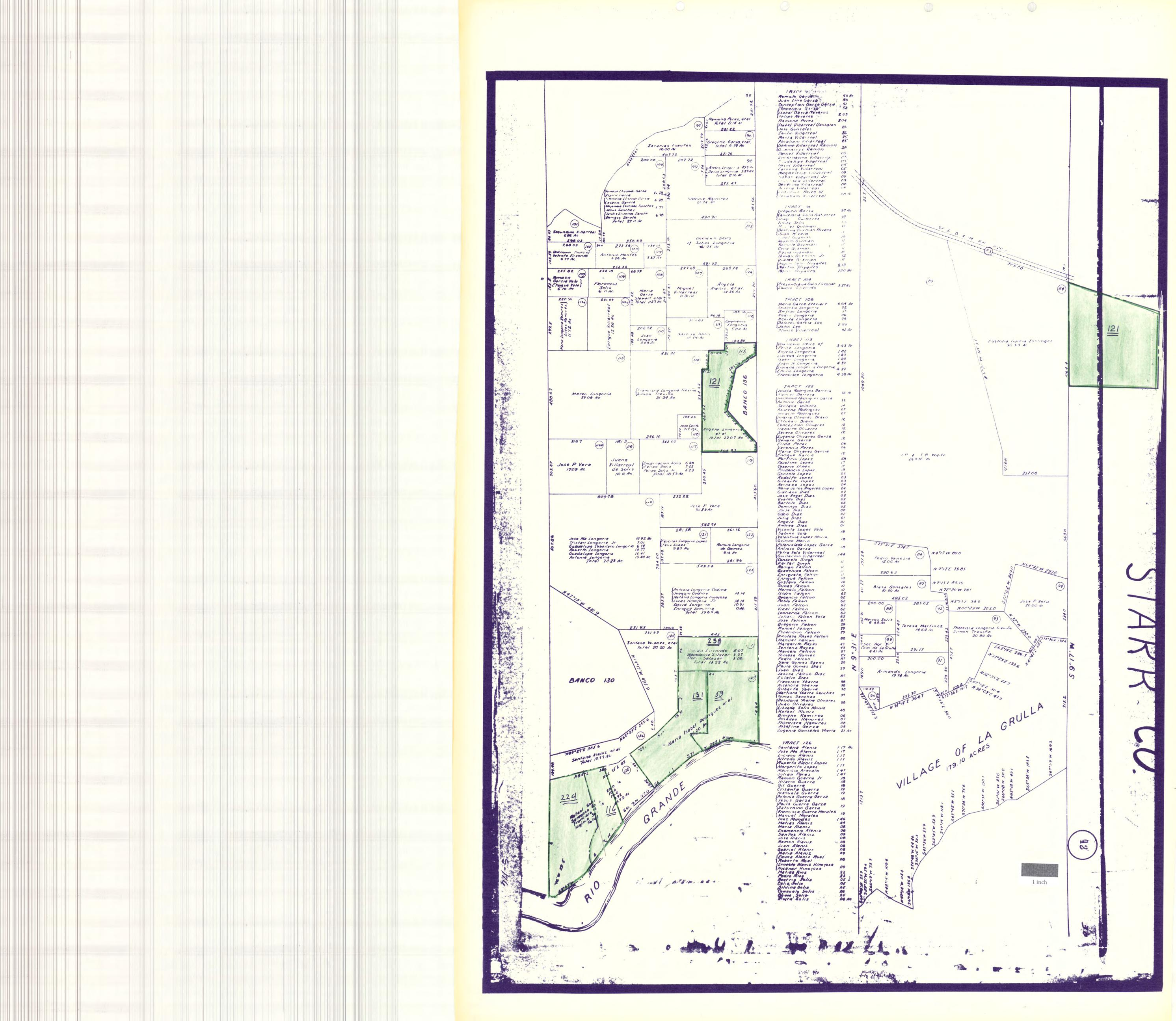
(The sequence of maps provided is missing this page #)



Missing Map Scan Page Epson6697

(The sequence of maps provided is missing this page #)

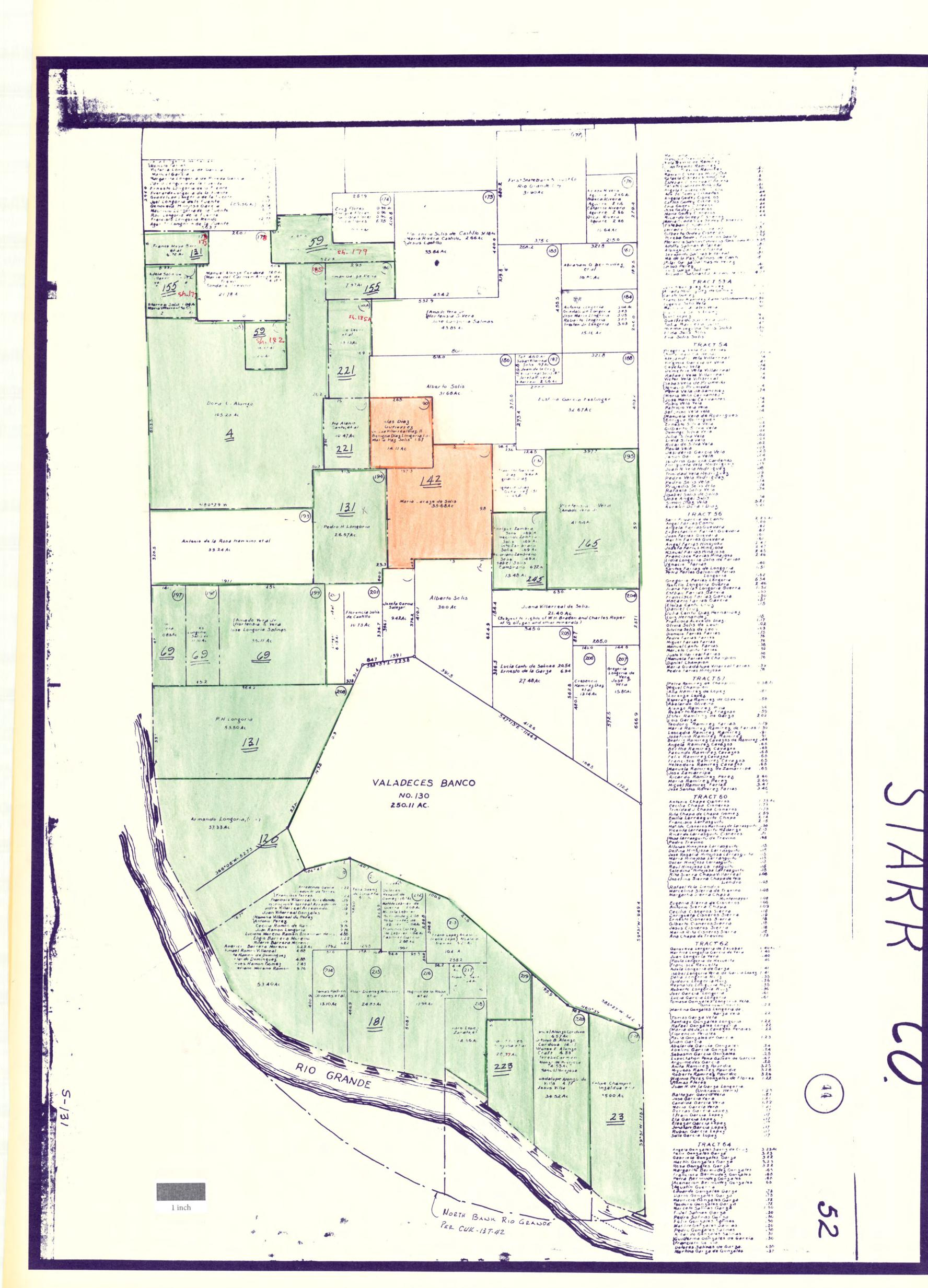




Missing Map Scan Page Epson6700


(The sequence of maps provided is missing this page #)






Missing Map Scan Page Epson6703

(The sequence of maps provided is missing this page #)





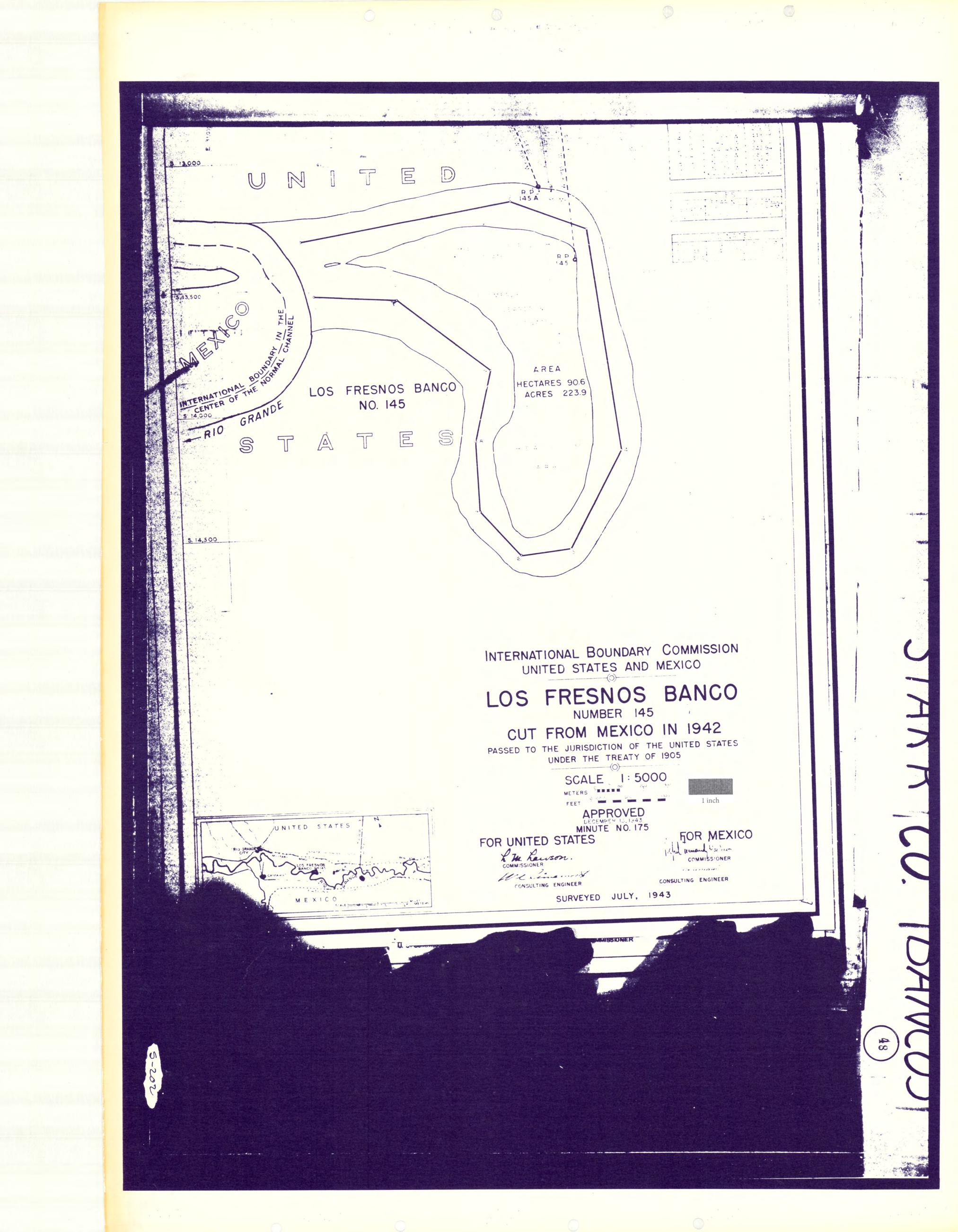
1 inch

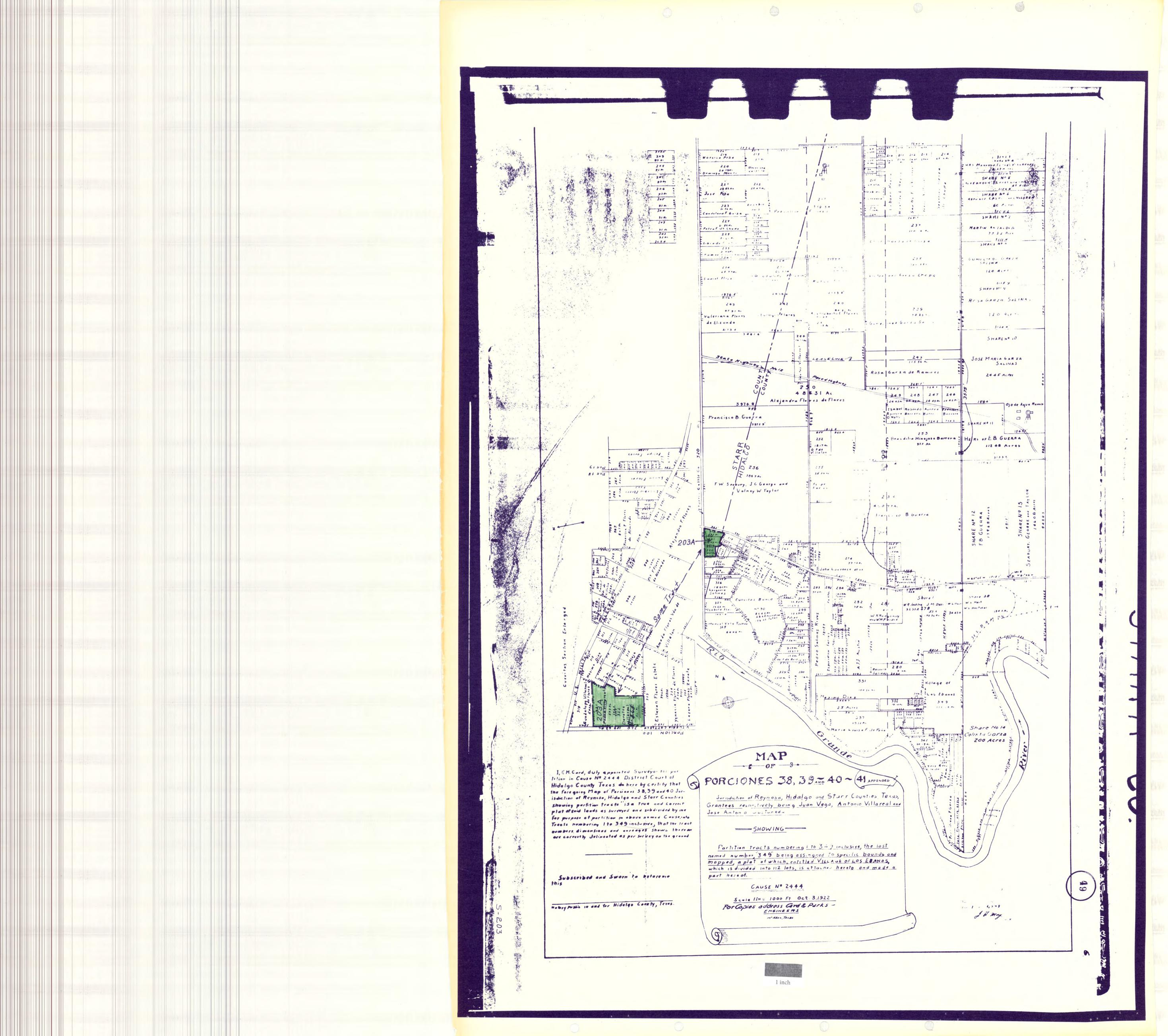
P-181







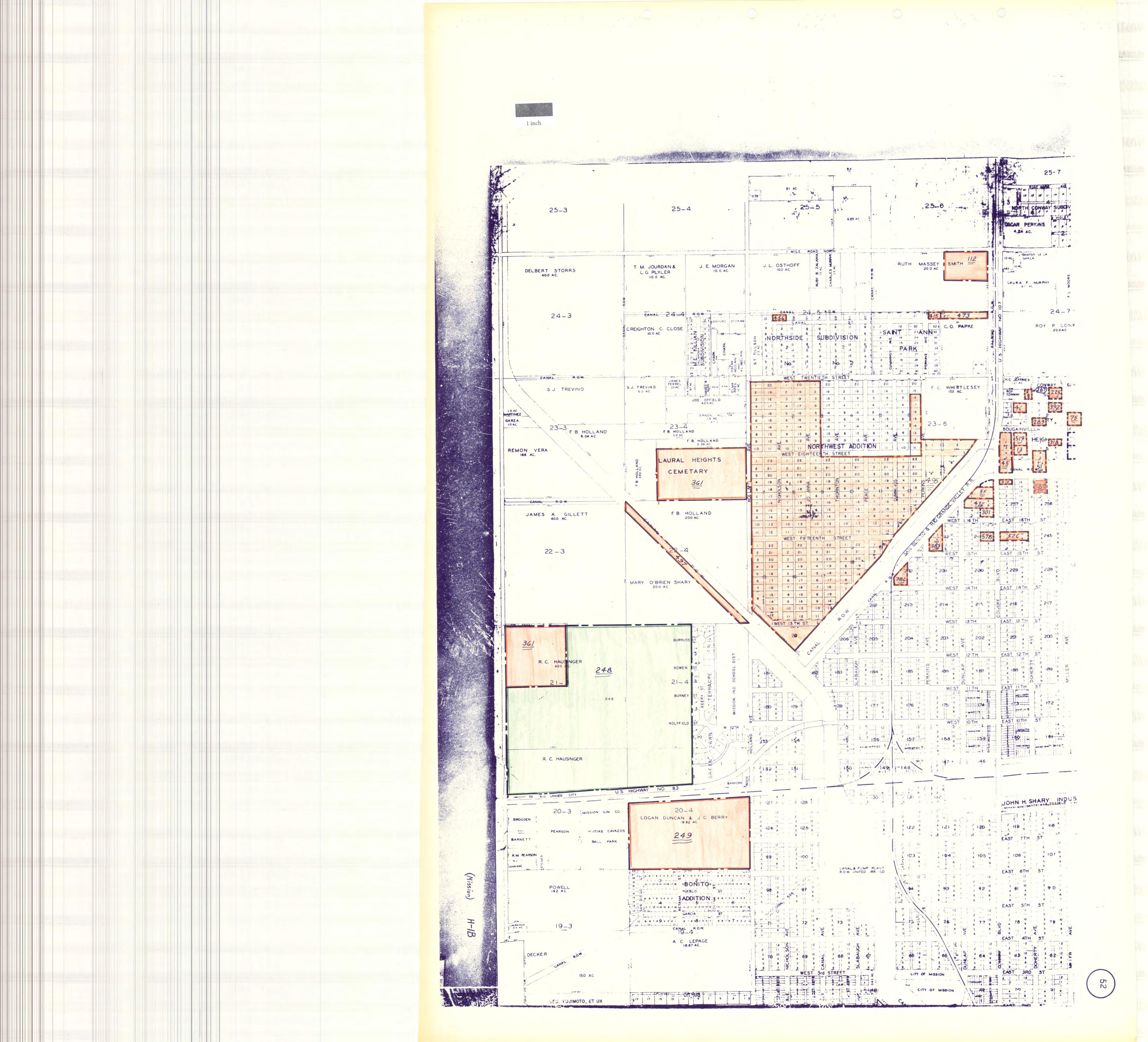
CUK-2T-31

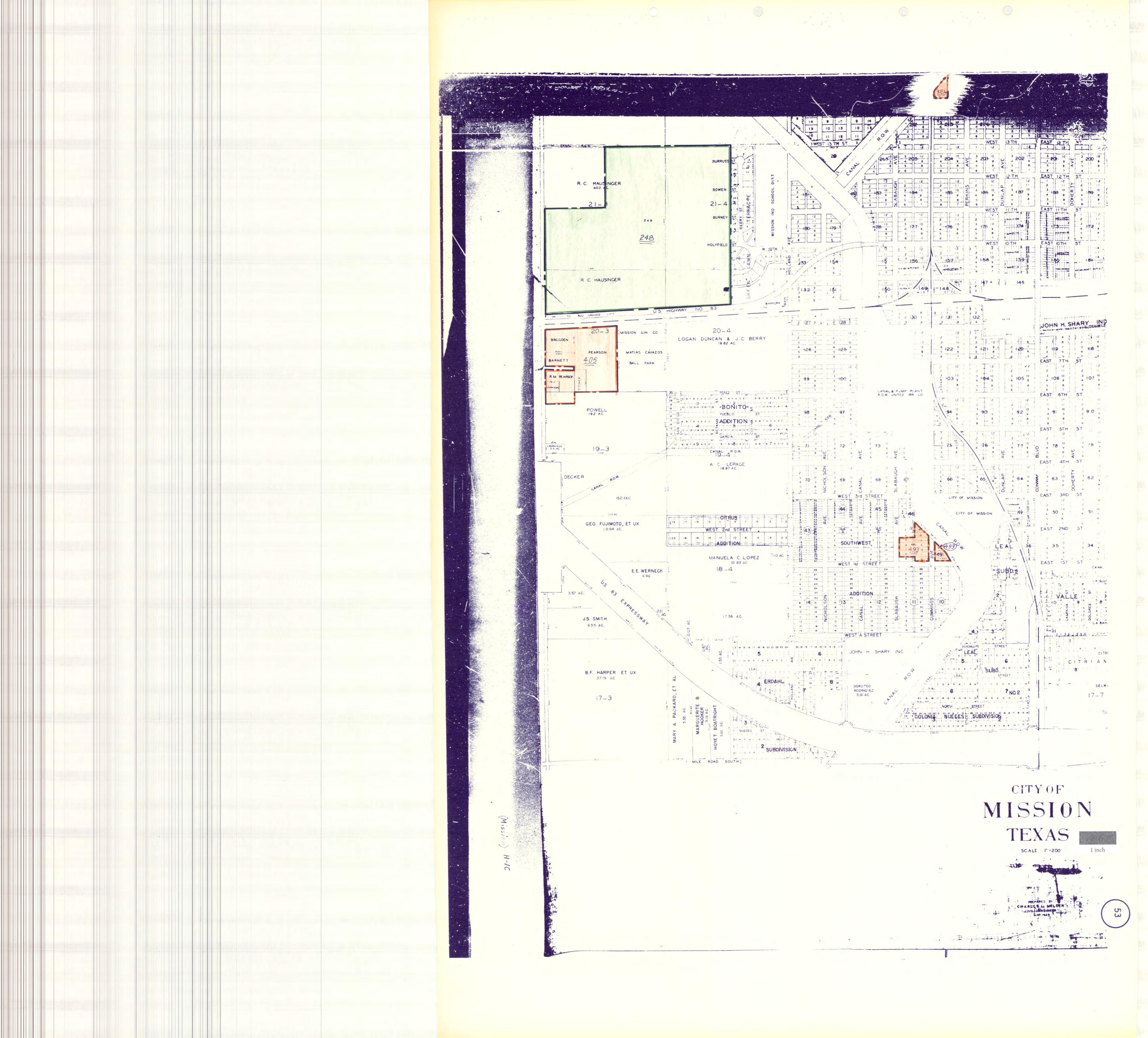





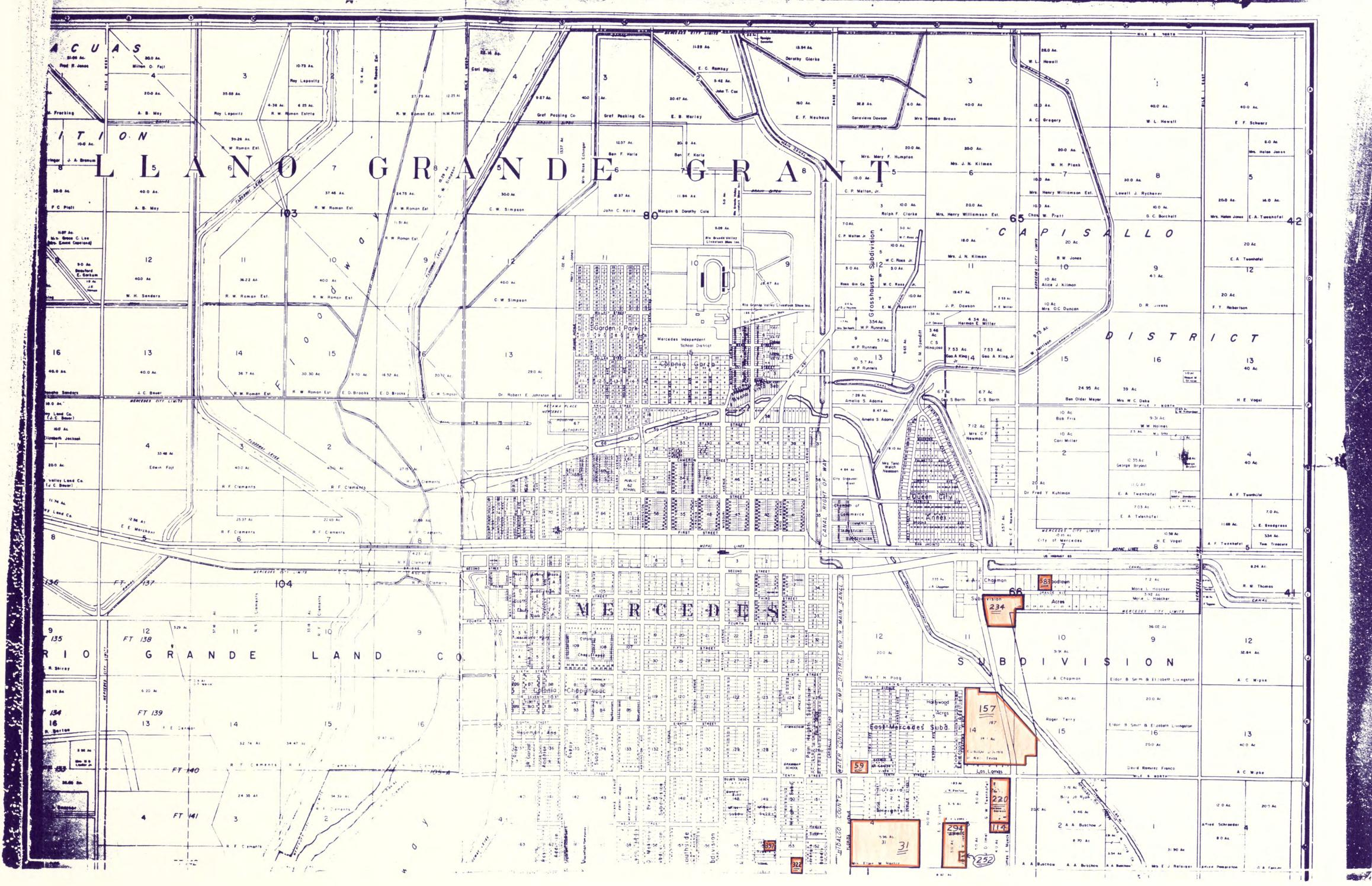






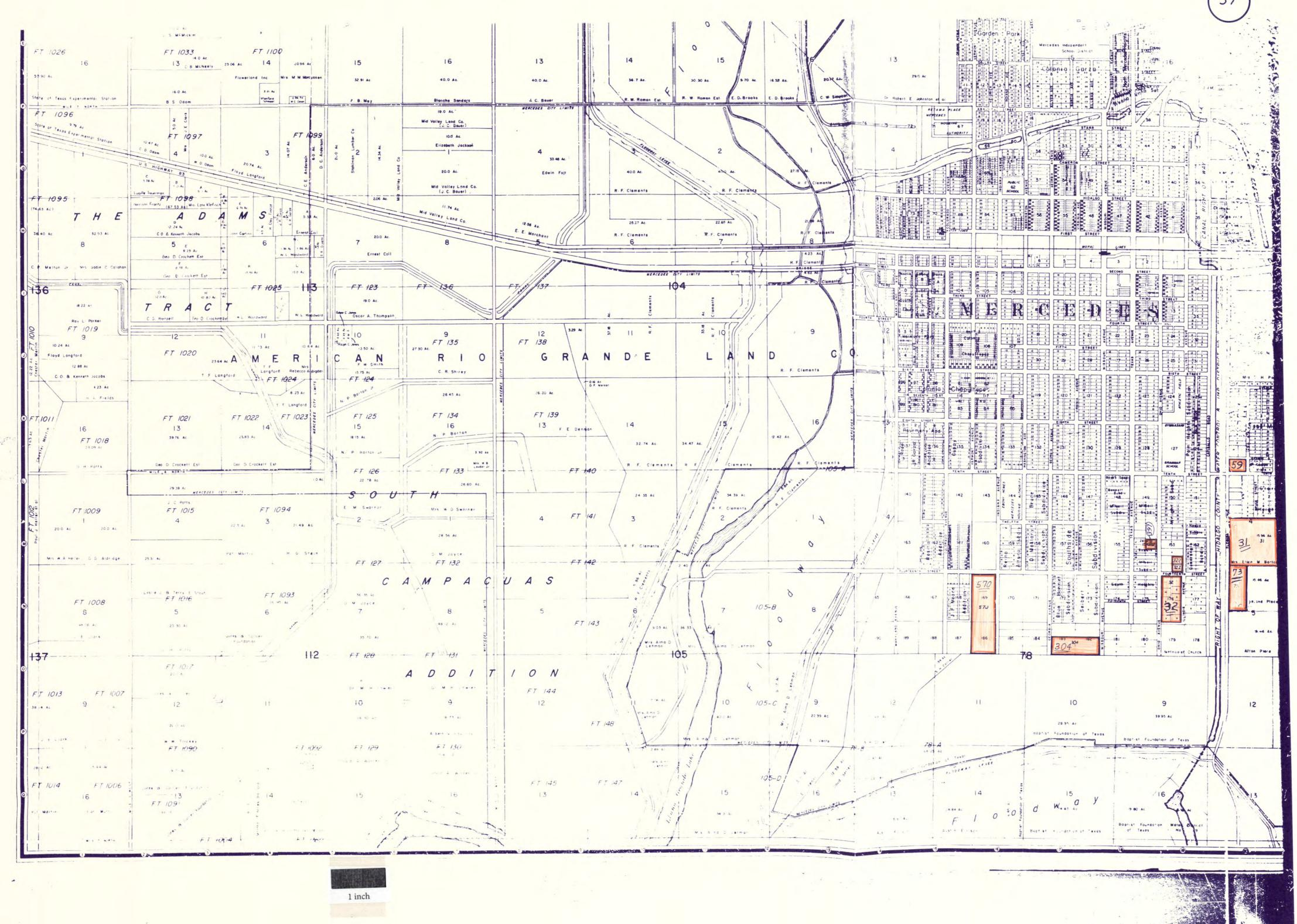


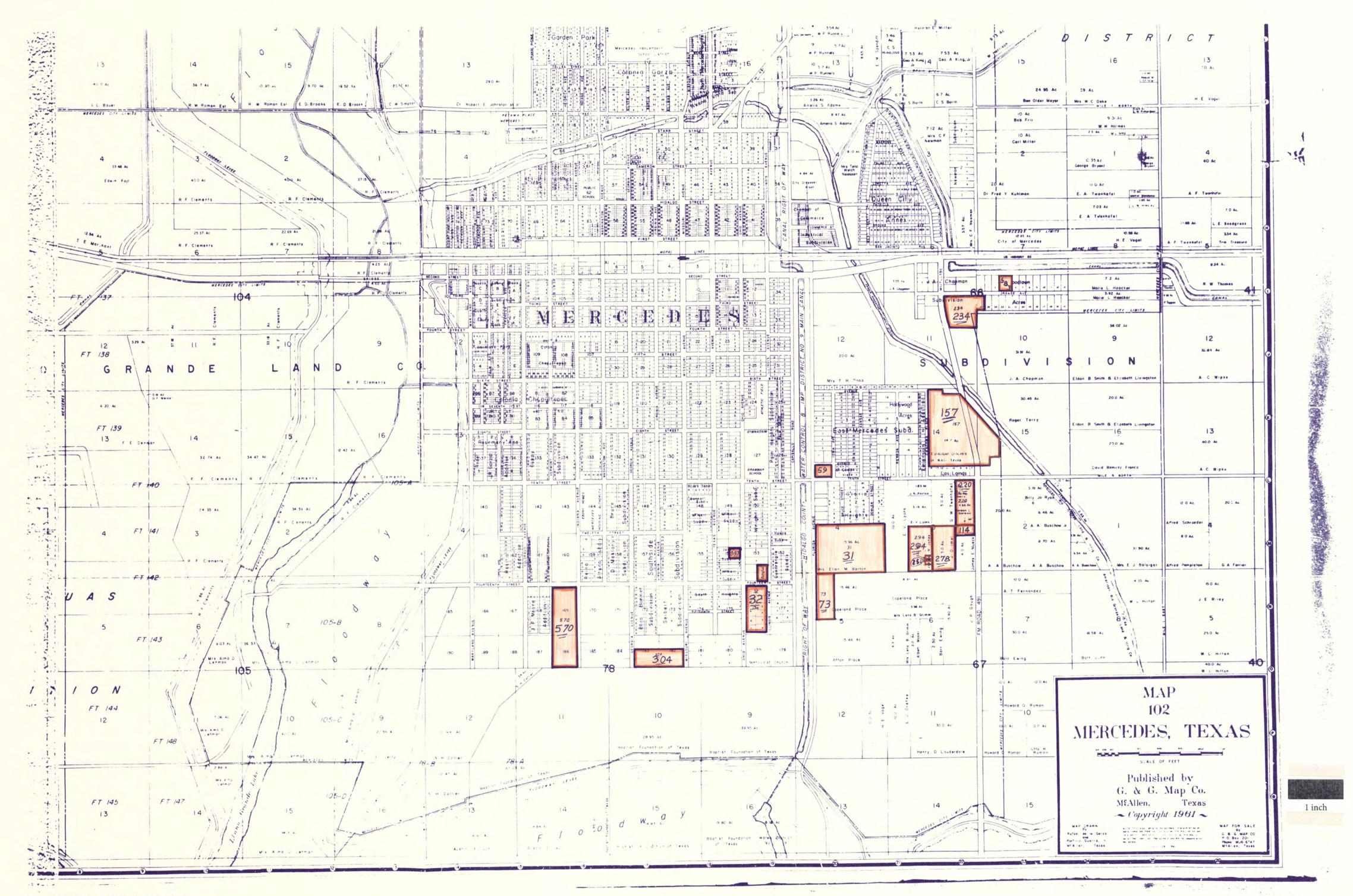


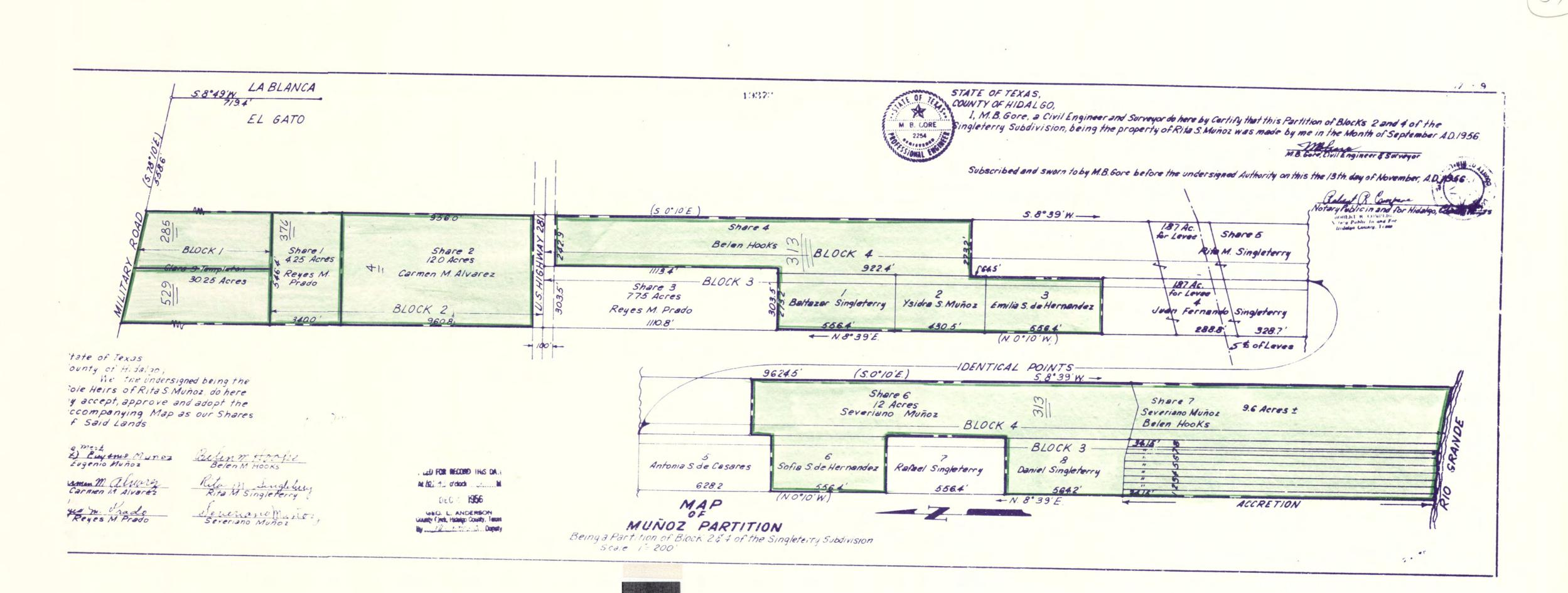


1 inch

Graf Facking Co R & Roman, Est R W Roman Est Fieno Garzo FT 1034 FT 1032 FT 1027 S McMichim FT 1033 FT 1100 13 13 C B McNeely 23.06 Ac 14 .046 Ac Flowerland Inc. Mrs. M M Morcussen 19 C Ac FT 138 PT 135 GRANDE Ac I 26.45 A FT 1022 FT 1023 5 . . 1 125 FT 134 FT 1021 16 14 FT 1018 FT 133 FT 140 1 14 35 Ac FT 1009 FT 1015 FT 1094 A 200 Ac 3 2149 Ac 2 - 1 W. AA ... 5 Adroge 255 M 1 . . . CAMPAGUAS H-2B

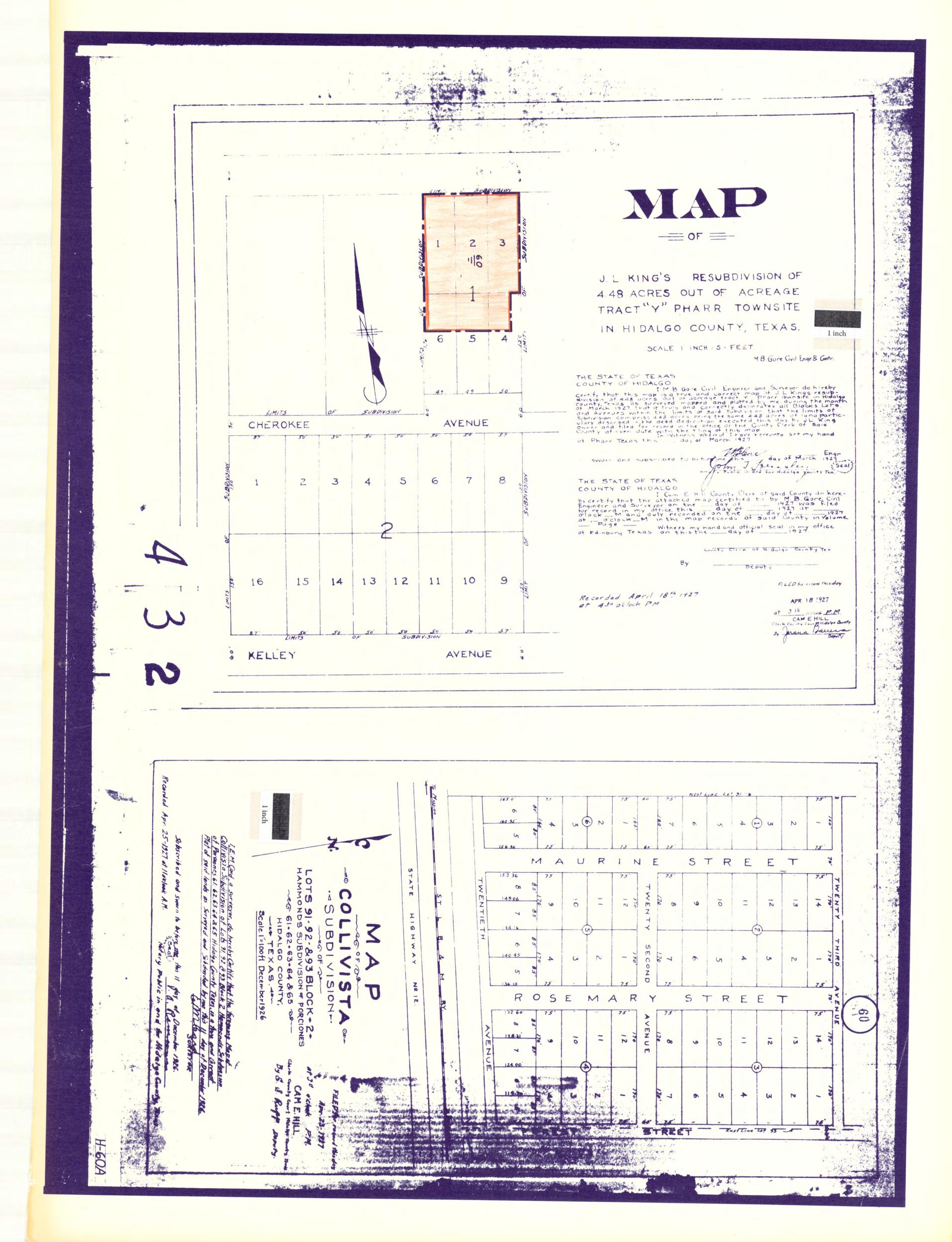





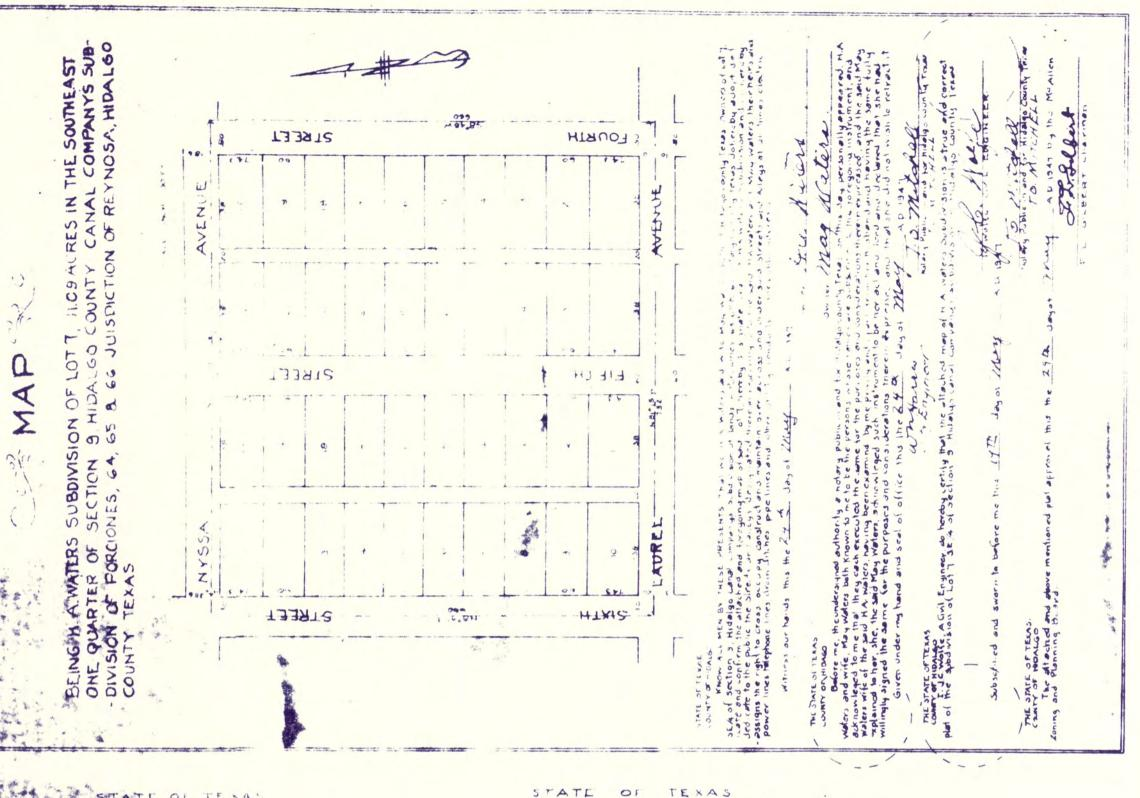


. . .

H-4







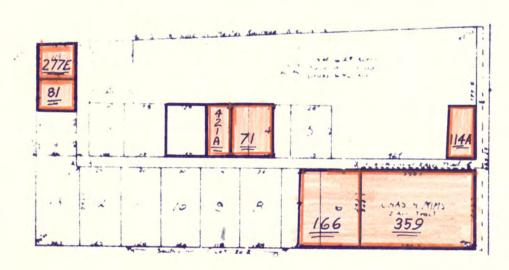
LOUNTY OF HEDALUC

1 1 Eners, Owner or the Lands he represented and have aused the sare to be a to divided, do hereby approve many we when the accompaniency Mas at that subtraine of a part in of 202 + The west Adultion to Sharyland lying routh of the Rich at 1 and 1 do hereby front to the public this ist en and in eastment irte is treat show her on the all public purposes There : reserved over and across the Lats and atreat them thereon assuments for water lines you lines totage is and telegraph lines selectric lims, and other it like been cusements to be for the benefit of myself or those to whom I may himselfer prove and easing the

y men in . I lay of mirel . S. D. 1347

STATE OF TEXAS LOUNTY OF HIDALGO: 1, M. B. wore a Civil Engineer and Surveyor, to hereby certify that the representation of a survey of Sunser Aboution (being part of Lat 20.2. WEST Appirion to SHARYLAND) made by me on the ground for IF. EVERS Owner, on the 4th. Joy of April A.D. 1947.

Subscribed and sworn by M.B. Gore before the undersigned on this the 23th day of April, A.D., 1327



## MAP

## SUNSET ADDITION



Being an AMENDMENT of the MAP recorded or Payel 7 Volume & of the Map Records of Hidolgo County Texas and being a Resubdivision of Let 20-2 of the West Addition to Sharyland lying South of the Rail Road scale 1"= 200

25 24 23 22 21 20 19 18 15 12 13

6 335 2107 21 7N 01

& 31:00 W760

NORTH

## NORTH PALMS ADDITION

Being o resubdivision of Lot 1 Block 55 of the Lott Town & Improvement Cos Subdivision, Donna Hidolgo County, Texas

AVENUE

STATE OF TEXAS,
COUNTY OF HIDALGO:
I.M.B. Gore a
und surveyor, de hereby con
uccompaning MAP is a true and
resentation of a survey Subdiv
me on the ground for Cloud owner, on the 23 day


Subscribed ; sworn to by the undersigned on this the August A.D. 1947

STATE OF TEXAS
COUNTY OF HIDALGO:
I, Claude M. Mi
of Lot I Block 55 in the City
Hidalgo County, Texas, having
to be sub-divided, do hereby
and adopt the accompanying
Sub-division of said Lot an grant to the public the easement into the Alleys shown theren for all public purposes festerially to the City of Donna, a municipal corporation os it is now within the boundaries of soid City. There is reserved over and across the Streets & Alleys shown thereon, case rights for water lines, yas lines telephone & talegraph lines, electric lines & other utilities. Such easements & other utilities Such casements to be for the benefit of the City of Donna and those

who may at the time, have frunchise Witness my hand this 5th day of August,

Clark It Midgett Approved and accepted by the Commissioners of the City of Dorna at their regular meet ing on this the 5th day of August A. D 1947

Filed August 23, 1947. 8:50 A.M.



Filed for Record on the 30th day of January A. D. 1952, at 8:10 o'clock J. M.

Muly Recorded this the 31st day of January A. D. 1952, at 4:42 o'clock M.


BEO. L. ANDERSON, County Clerk

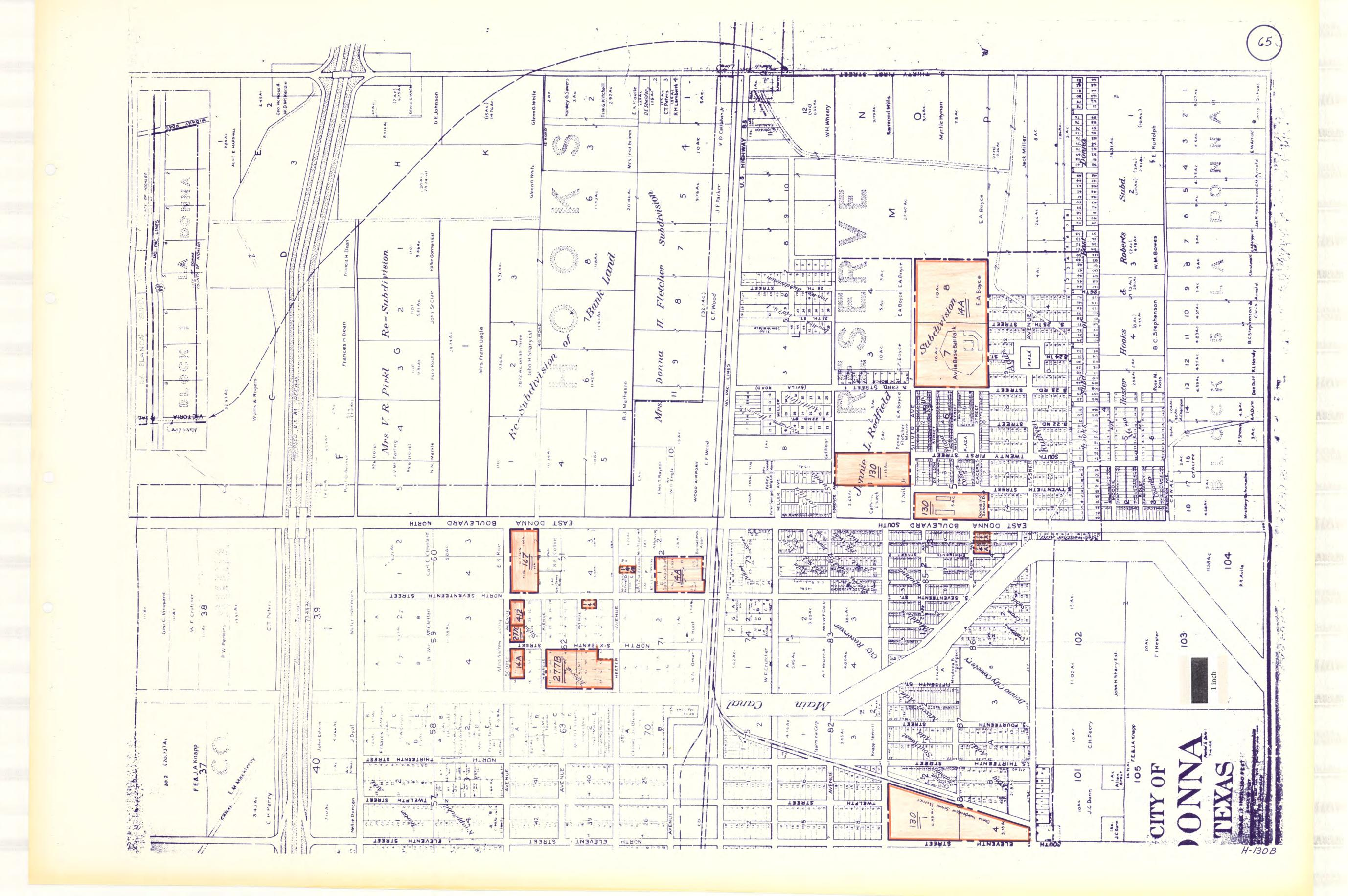
Hidalgo County, Texas

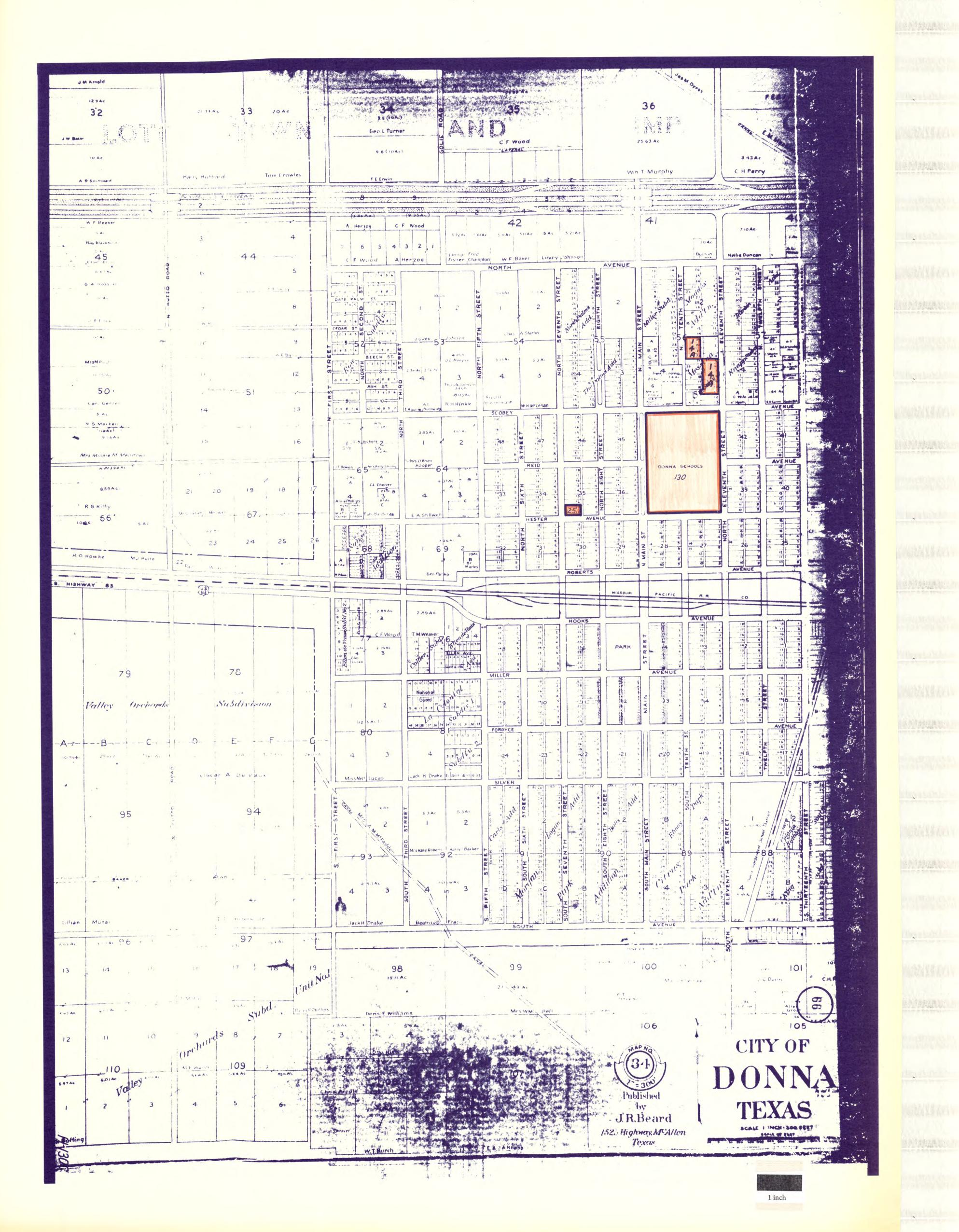
By M. Waterstruck to Deputy

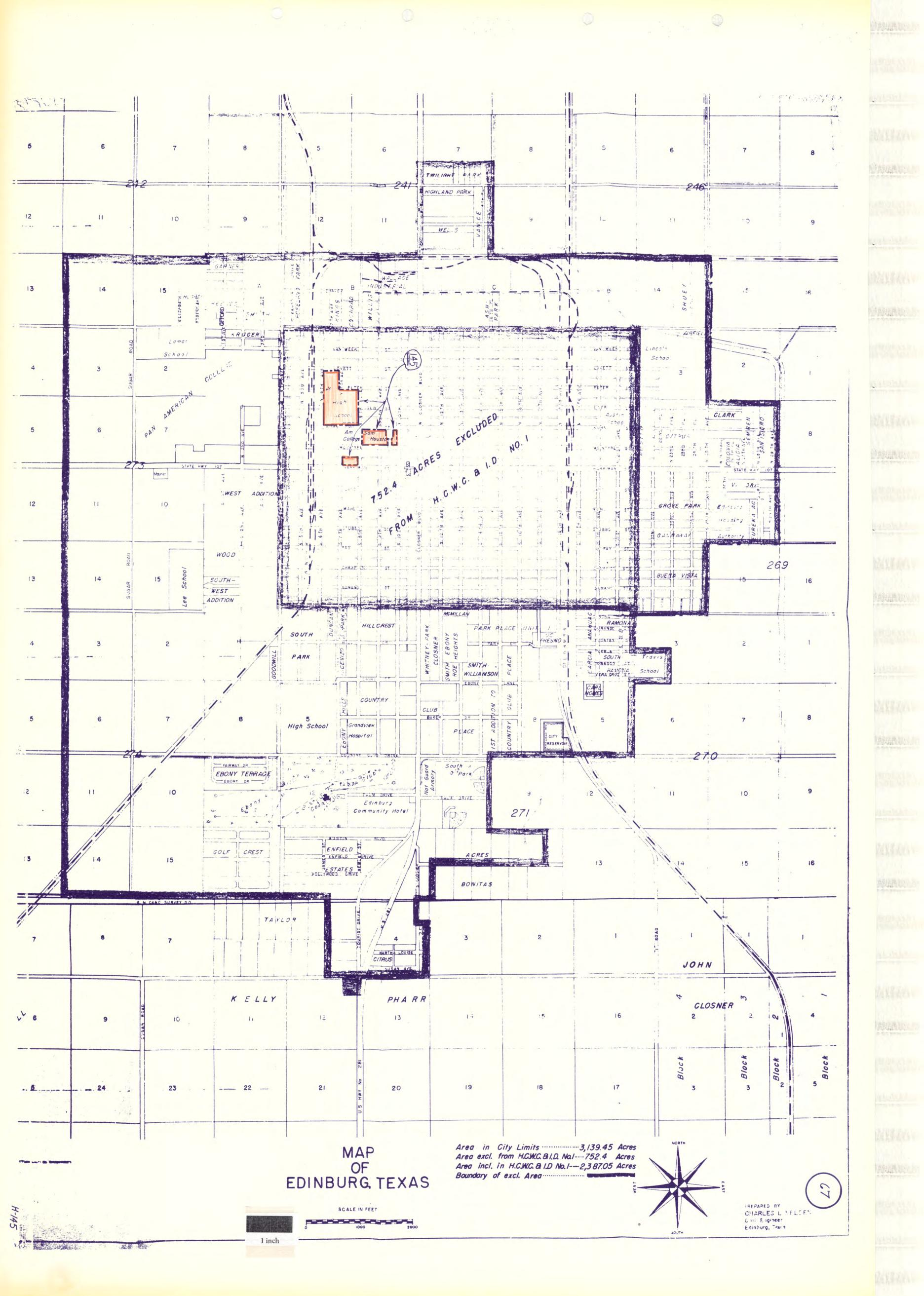
DUNTY OF HIDALGO.	Know All Men By These Presents:	
That we, A. R. Tr	riplett and wife, Frances W. Triplett,	+
the County of Hidalgo		-
e sum of Six thousand	and no/100 (\$6000.00) DOLLARS,	
o us paid, and secure	of to be paid, by Jose Platon Ortega and Manuel Ortega, as follows:	
the principal sum of 2 in, payable to the ord the rate of 6% per and viding that all past d	and contered; and the latter bromissory Vendor's Lien note id need one certain installment promissory Vendor's Lien note 3000.00, dated even date herewith, executed by the Grantees here of the Grantor, A. R. Triplett, bearing interest from date num, interest payable annually commencing February 1, 1953, prince principal and interest shall bear interest from maturity annum, both principal and interest payable at Mercedes, Texas, num, both principal and interest payable at Mercedes, due ar	at o- t the
principal of said note payable as follows: \$1 ary 1, 1954; and \$1000 mary accelerated matur- given in part payment secured by a Deed of	being payable in three installments of \$1000.00 each, due are being payable in three installments of \$1000.00 on or before February 1, 1953; \$1000.00 on or before February 1, 1955, containing the usual and continuously, default and 10% attorney's fees clauses, reciting that it for the land hereby conveyed, and also reciting that it is for the land hereby conveyed, and also reciting that it is for the land hereby conveyed, and the further considerat trust to Fred E. Bennett, Trustee; and the further considerat and agreement to pay by the Grantees herein of all taxes and agains the property hereby conveyed for the year 1952,	d ebru- usto t is wthe
principal of said note payable as follows: \$1 ary 1, 1954; and \$1000 mary accelerated matur- given in part payment secured by a Deed of	being payable in three installables of 1000.00 on or before February 1, 1953; \$1000.00 on or before February 1, 1955, containing the usual and 0.00 on or before February 1, 1955, containing the usual and rity, default and 10% attorney's fees clauses, reciting that if for the land hereby conveyed, and also reciting that it is for the land hereby conveyed, and also reciting that it is for the land hereby conveyed, and the further considerate Trust to Fred E. Bennett, Trustee; and the further considerate the first the first the first terms and its formal terms and the further considerate.	d ebru- usto t is wthe
principal of said note payable as follows: \$1 ary 1, 1954; and \$1000 mary accelerated mature given in part payment secured by a Deed of ' of the assumption of ' Rate charges assessed	being myable in three histations in the property of the land hereby conveyed, and also reciting that it is for the land hereby conveyed, and also reciting that it is for the land hereby the Grantees herein of all taxes and agreement to pay by the Grantees herein of all taxes and agains the property hereby conveyed for the year 1952,	d ebru- usto t is wthe
principal of said note payable as follows: \$1 ary 1, 1954; and \$1000 mary accelerated mature given in part payment secured by a Deed of ' of the assumption of ' Rate charges assessed	being physhle in three installars, \$1000.00 on or before February 1, 1953; \$1000.00 on or before February 1, 1955, containing the usual and 0.00 on or before February 1, 1955, containing the usual and 0.00 on or before February 1, 1955, containing the usual and 0.00 on or before February 1, 1955, containing the usual and crity, default and 10% attorney's fees clauses, reciting that it is for the land hereby conveyed, and also reciting that it is for the land hereby conveyed, and the further considerat and agreement to pay by the Grantees herein of all taxes and agains the property hereby conveyed for the year 1952,	d ebru- usto t is wthe
principal of said note payable as follows: \$1 ary 1, 1954; and \$1000 mary accelerated mature given in part payment secured by a Deed of ' of the assumption of ' Rate charges assessed	being myable in three Fibruary 1, 1953; \$1000.00 on or before Fibruary 1, 1955; \$1000.00 on or before February 1, 1955, containing the usual and 0.00 on or before February 1, 1955, containing the usual and 0.100 on or before February 1, 1955, containing the usual and 0.100 on or before February 1, 1955, containing the usual and 0.100 on or before February 1, 1953; \$1000.00 on or before February 1, 1955, containing the usual and convey unto the usual and convey unto the said Jose Platon Ortega and Manuel Ortega	d ebruusto t is rthe on lat
principal of said note payable as follows: \$1 ary 1, 1954; and \$1000 mary accelerated mature given in part payment secured by a Deed of of the assumption of Rate charges assessed have Grunted, sold and Constitute of the County of Hidalgo	being myable in three in three in the stand 1000.00 on or before February 1, 1953; \$1000.00 on or before February 1, 1955, containing the usual and 0.00 on or before February 1, 1955, containing the usual and 0.100 on or before February 1, 1955, containing the usual and 0.100 on or before February 1, 1955, containing the usual and 0.100 on or before February 1, 1953; \$1000.00 on or before February 1, 19	d ebru usto t is rthe on lat
principal of said note payable as follows: \$1 ary 1, 1954; and \$1000 mary accelerated mature given in part payment secured by a Deed of of the assumption of Rate charges assessed bave Grund School and Consolidate County of Hidalgo lot, tract, piece or State of Texas, and leaves the control of the County of the Count	being myable in three in the state of 1000.00 on or before February 1, 1953; \$1000.00 on or before February 1, 1955, containing the usual and 0.00 on or before February 1, 1955, containing the usual and 0.100 on or before February 1, 1955, containing the usual and 0.100 on or before February 1, 1955, containing the usual and 0.100 on or before February 1, 1953; \$1000.00 on or before February 1, 1955, containing the usual and critical subsets of the usual and conveyed also reciting that it is from the further consideration of all taxes and it is from the further consideration of all taxes and it is from the further consideration of all taxes and it is from the further consideration of all taxes and it is from the further consideration of all taxes and it is from the further consideration of all taxes and it is from the further consideration of all taxes and it is from the further consideration of all taxes and it is from the further consideration of all taxes and it is from the further consideration of all taxes and it is from the further consideration of all taxes and it is from the further consideration of all taxes and it is from the further consideration of all taxes and it is from the further consideration of all taxes and it is from the further consideration of all taxes and it is from the further co	d ebru usto t is the on lat

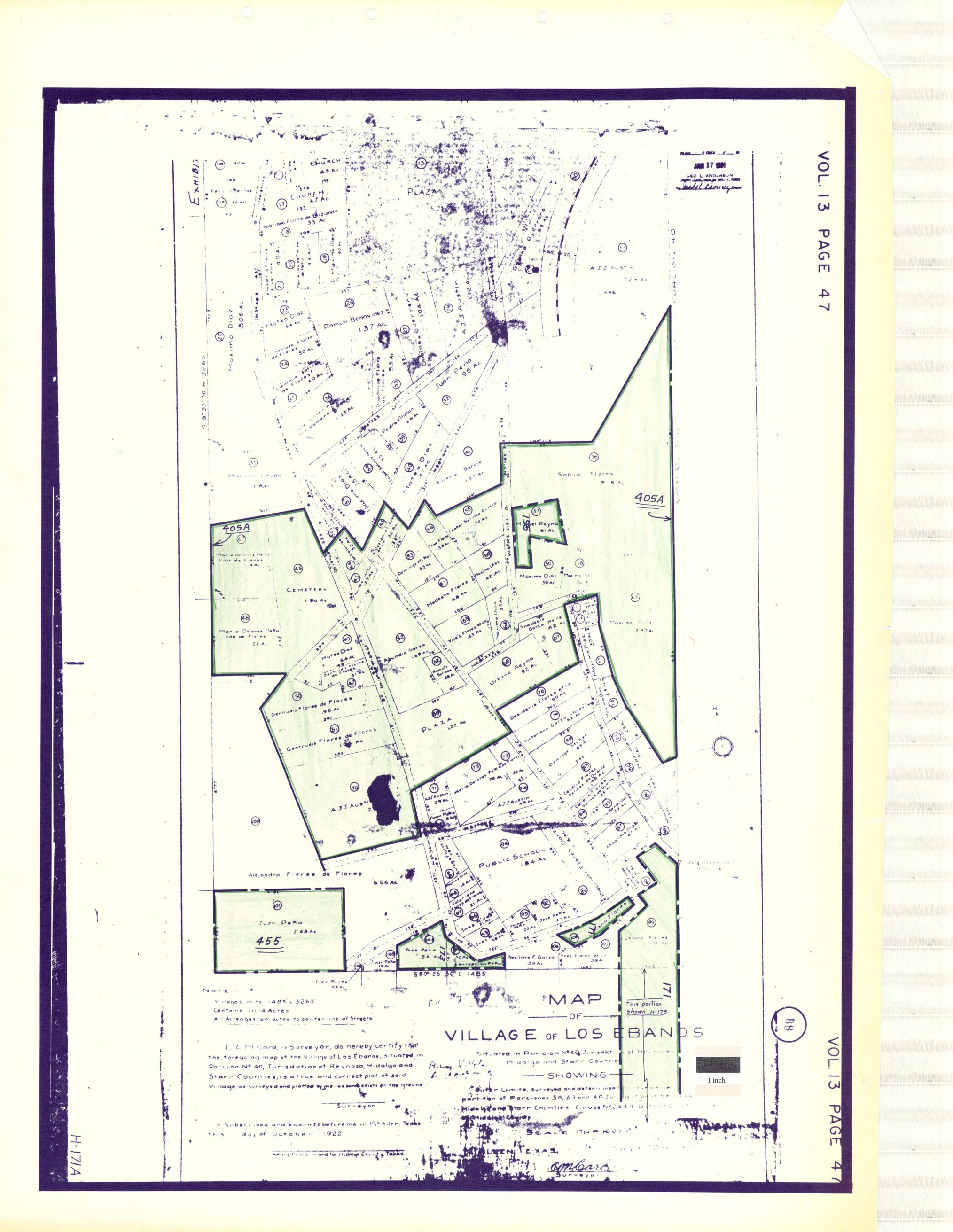
He Manual











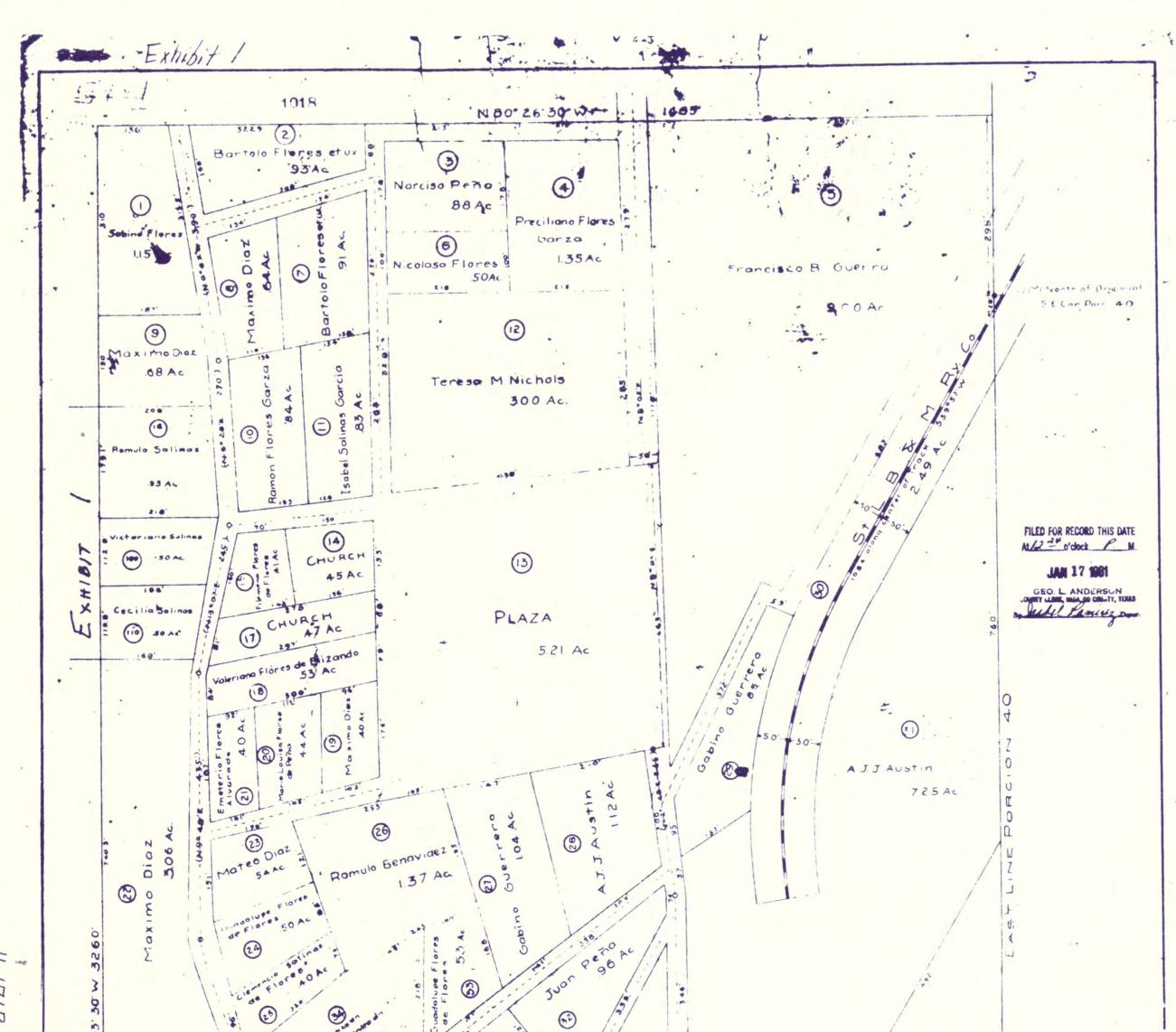
The second of the spirit had been

The said of the sa

Harris of the State of the Stat

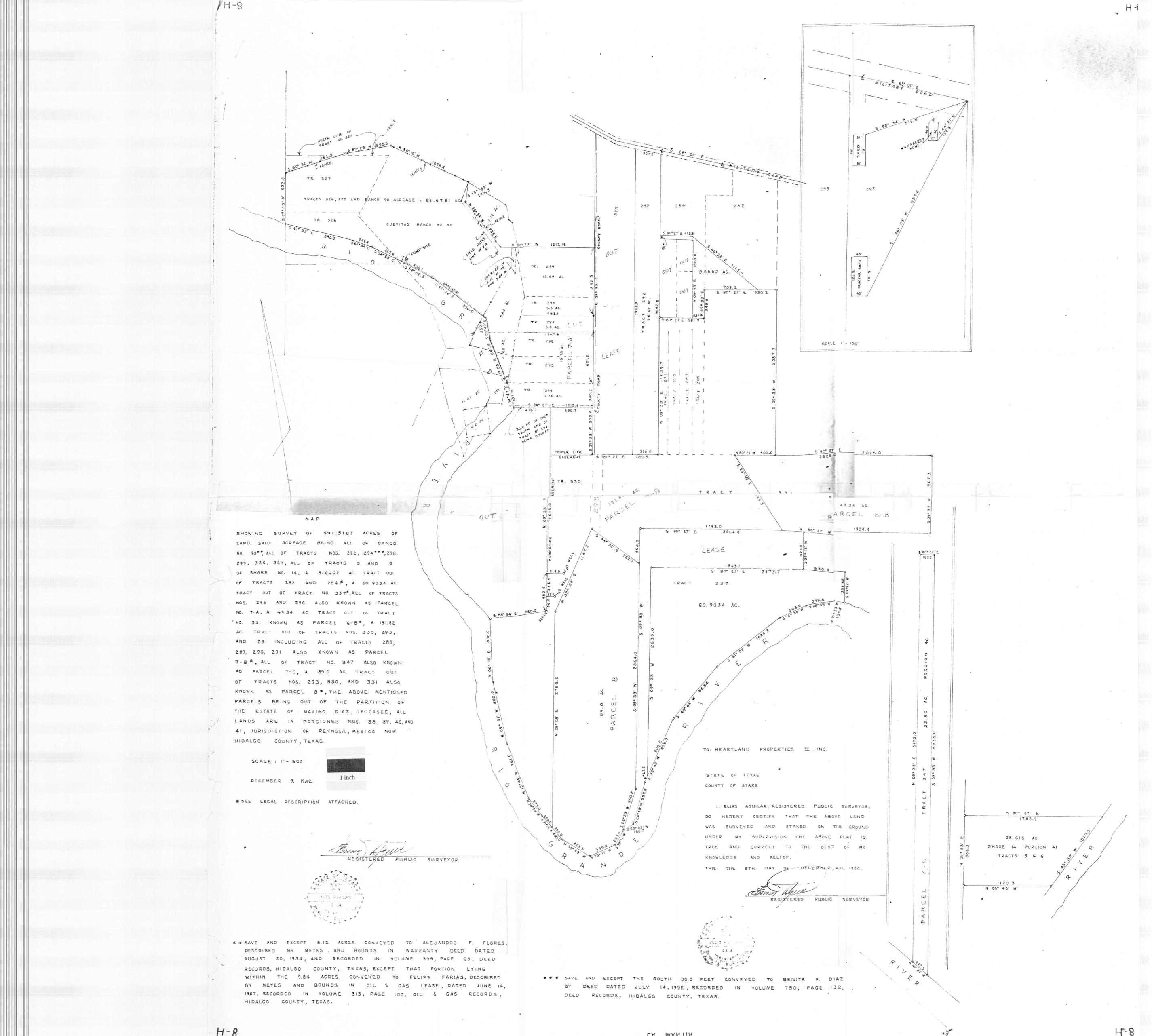
PUBLICATION STATE

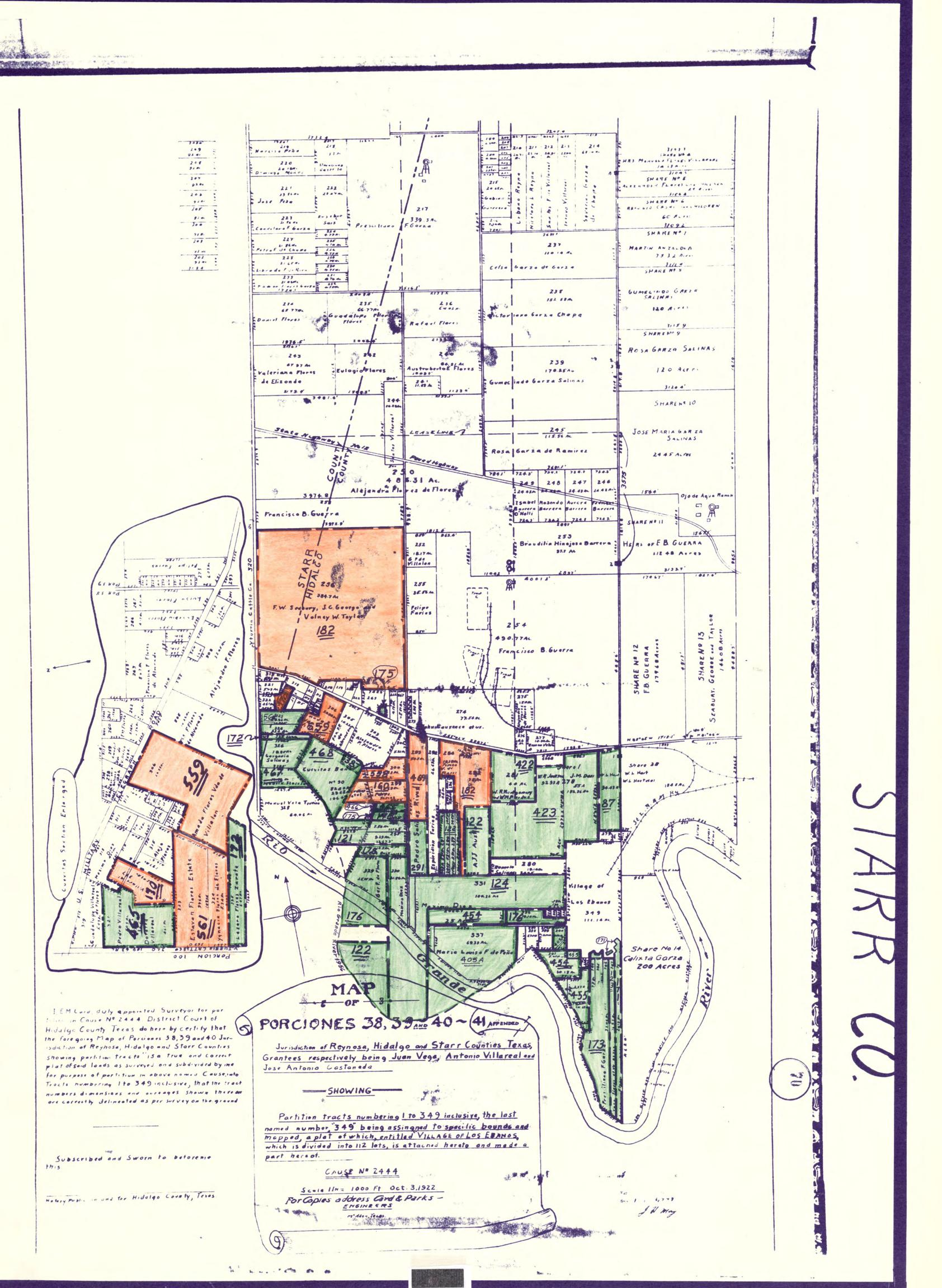
PLATOFUNITNO.4 OF



VOL. 13 PAGE 46

H-171B





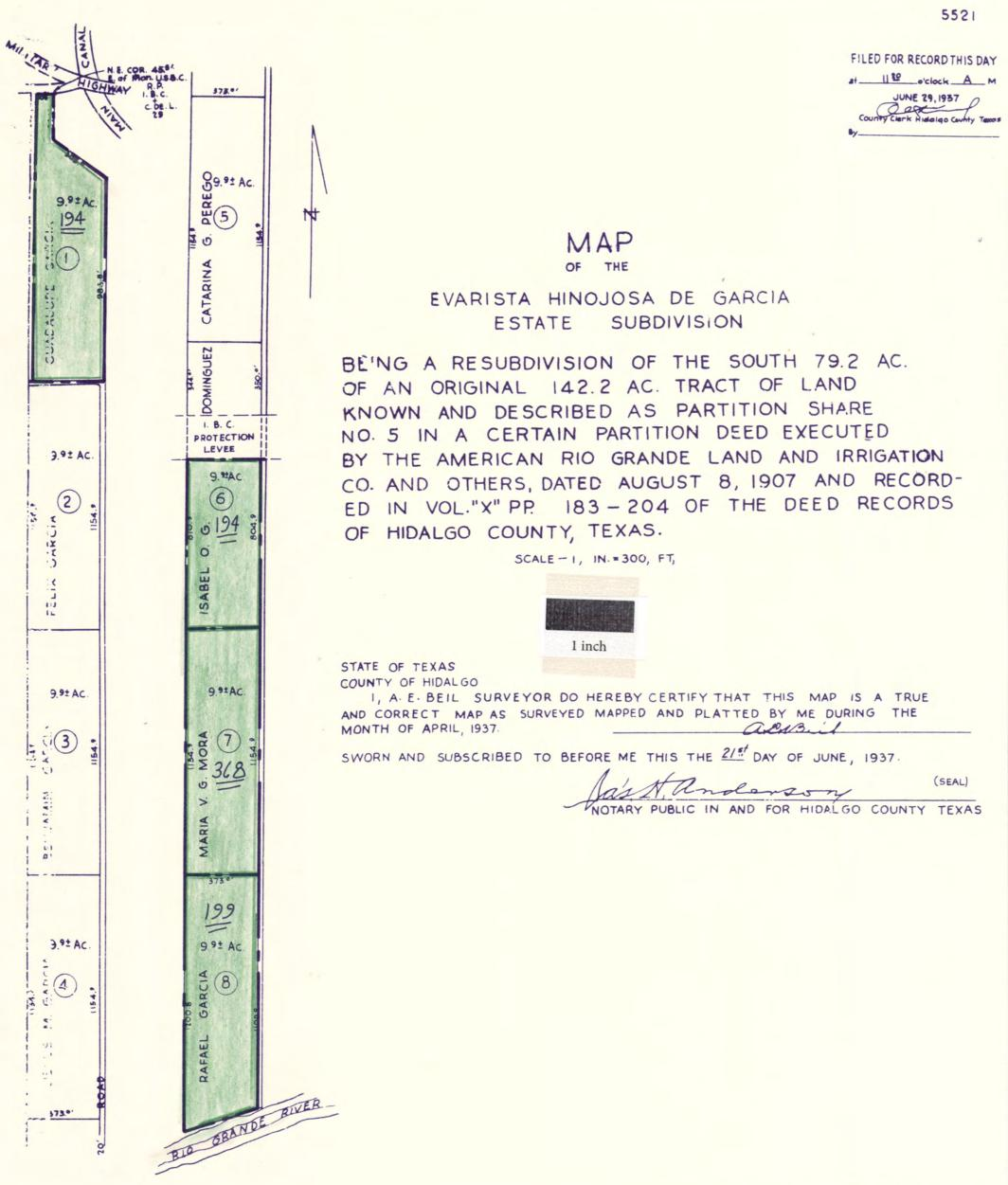
Helitakit.

haytanho.

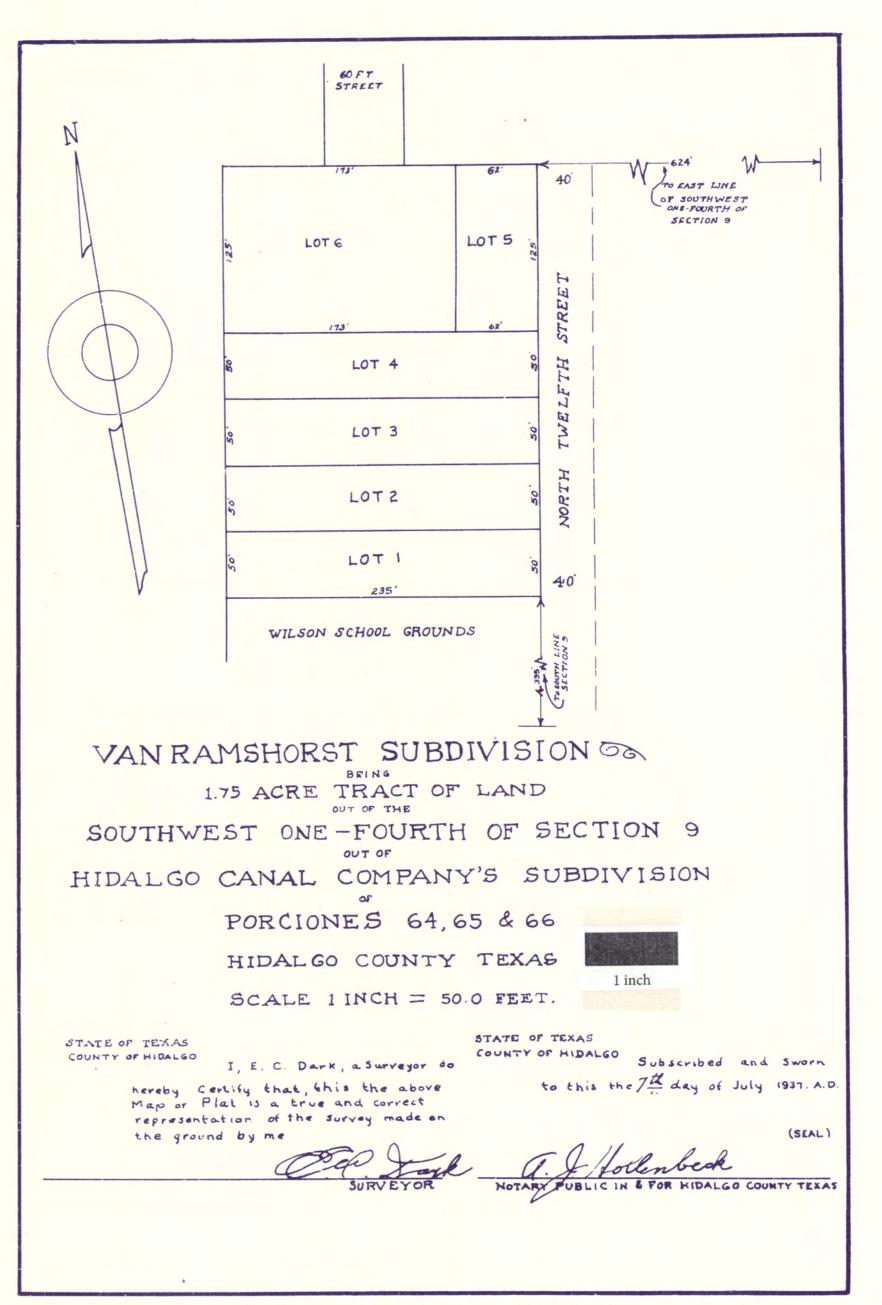
High to lake

- tegypotchic

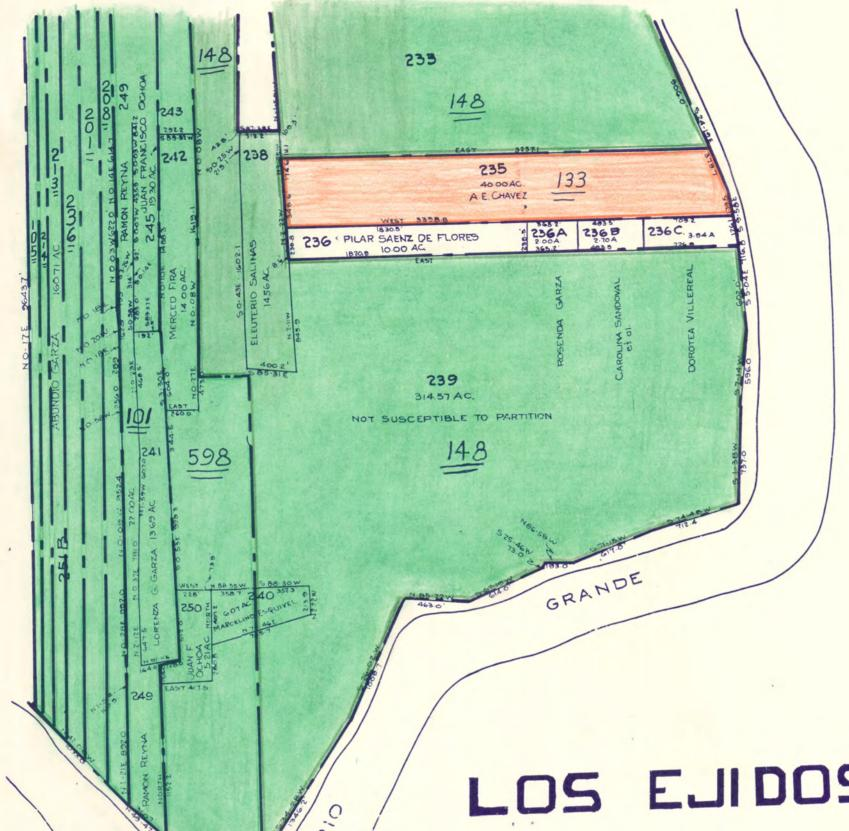
H-1/



RECORDED AT PAGE H, VOL. 7 AT 2 P.M. JUNE 30th, 1937.



10615 Filed for Record 9:00 AM. Dec. 3, 1937 Recorded 11:00 AM. Dec. 21, 1937 Vol 7, Page 14



OT CETTOLIA PORFIRIA TREVINO DE ESQUIVEL ESTEFANA SALINAS DE MARTINEZ 3.00 MAXIMIANO MARTINEZ 100 CARLOS MORA 300 ESTEVANDE LA ROSA 304 1.00 HERMINIA TREVINO 1.03 TOMAS TREVINO ROMULO BALDEARENA BALENTIN SANCHES 309 SEVERA ZAMORA DE ZAMORA Assignee of JUAN OLIVAREZ GONZALES, FRANCISO ZAMORA (Hein of) JORGE VILLAREAL ANICETA VDA DE MUNGUIA SILVESTRE VILLAREAL H.C.W.C. & I.DIST. NO. 1 PABLO VELA GERVACIO & TEODORA ROSA DE VILLAREAL JOS : RAMIREZ OCTAVIANO MORALES 350A MAXIMO RAMIREZ AUGUSTIN ZAMORA ALEJANDRINO ZAMORA PEDERICO OCHOA et. al. DOMINGO OCHOA GREGORIA ZAMORA ALBINO PEREZ ROMULA GARZA DE ZAMORA HETS OF TEODOCIO CARDENAS RAUL & RUDOLFO VELA ANA &MARIA ROSALES TRINIDAD MERCADO ALONZO GARZA MARIANA GARZA VDA. DE ZAMORA BENIGNO NOYOLA DOMINGO MARTINEZ PEDRO GARZA MUNGUIA RAUL & RUDOLFO VELA 0.67 JUAN LUNA 206A

OWNERSHIP OF SMALL TRACTS

MAP

LOS EJIDOS DE REYNOSA VIEJO

HIDALGO COUNTY TEXAS,

PARTITION CAUSE Nº 5000

FOR FURTHER REFERENCE AS TO METES AND BOUNDS OF

OF CAUSE NO 5000, IN 408. PP 8-143 DEED RECORD OF HIDALGO

THIS SURVEY MAY BE FOUND FILED UNDER THE PARTITION

DASHED LINE INDICATES ROAD, LANES OR STREETS

SHOWING LOTS NO 1 TO 392 INCLUSIVE

SCALE 1" = 500

MCALLEN TEXAS

JANUARY 24, 1935

SURVEYOR

OF JANUARY 1935

THE STATE OF TEXAS COUNTY OF HIDALGO

1. J. L. STONE, CLERK, COUNTY COURT, HIDALGO COUNTY, TEXAS. do hereby certify that the above and foregoing instrument, with its certificates of authentication was filed for record in my office the 20th day of November, A.D. 1935, at 2 00,00 clock PM and duly recorded the 20th day of November, A.D. 1935 At 2:30 Oclock P. M. In Vol. 7, Pages 5. G. 7, And B, of the Map Records of Hidelan

To certify which, witness my hand and the seal of said Court at office in Edinburg This Wolay of November A.D. 1935

J. L. Stone clerk County Court Hidalgo County, Texas

AUGUSTIN LONGORIA et.ol. ANTONIA GARCIA OTILM VILLAREAL DE LUNA PROCOPIA VILLAREAL DE LUNA 49A HERCULANO ESPINOSA NATAVIDAD QUINTANILLA, (Heirs of) 84 85 CEMETARY. H.C.W.C. \$ 1 DIST. No.1. SINFORIANA CHAPA DELONGO 86 87 88 89 BLAS MARIA LOYA FRANCISCO ZAMORA ALONZO ZAMORA MISSIONARY SOC. OF OBLATE FATHERS 90 JUAN M. MARTINEZ ANGELA M. GARZA (Heirs Of) 92 GUADALUPE LONGORIA 93 94 FEDERICO BARRERA CARLOS GARZA PRECILIANO GARZA (Heis of) 96 ROMULO MARTINEZ " " 97 ROSALIO YANEZ (Assignee of GREGORIO ZAMORA) PABLO CHAPA 98 99 EMELIO VILLAREAL et. al. 107 ADELAIDA DOMINGUEZ TERESA GUAJARDO, et. al. 113 ANTONIO SANDOVAL 114 YSIDRA VILLAREAL DE VASQUEZ 115 COSME DE LEON YGNACIO RODRIGUEZ 117 EMELIO VILLAREAL et. al. TERESA GUAJARDO et al. JUAN LONGORIA JOSE MARIA LENGOPIA, et. al. 136A CIRILDO DE LUNA 2.00 CRISPIN V. CANTU 133 CONCEPCION PEREZ DE GARZA CRISCFORD VELA, [Heis Of ] AMADO VELA GREGORIA S. GARZA, TEODORA DE LA ROSA SUNSHINE J. EPPERSON CLEMENCIA CERDA DE FLORES (Heirs Of) DESIDERIO NOYOLA GREGORIA GARZA NATIVIDAD QUINTANILLA (Heirs of) SINFORIATIA CHAPA LE LONGORIA 1.70 DOMINGO GAPZA Assignee of LIBERATA ZAMORA VDA DE (MANUEL OCHO, GASPAR CHAPA GASPAR CHAPA
GAUNALUPE A GARZA, E ALDMON RIDS 0.48 RAUL & RUDOL FO VELA 0.53 189 0.39 CAMILO PEREZ 0.25 PABLO ZAMORA PETRA ZAMORA VDA DE CUELLAR 0.44 ANASTACIO REYNA N.G. CAVAZOS N.G. CAVAZOS 1.64 0.87 H.C.W. C & I DIST NO. RUFINO RIOS TEODULA MUNGUIA (Hell's of) MANUEL OCHOA OLIVAREZ MARIANA GARZA DE ZAMORA RAUL & RUDOLFO VELA 203 H.C.W.C. & I DIST. NO. I 0.57 204 205 206 CLEMENTE GARZA. VITERBO FLORES, H.C.W.C. \$1 DIST Nº 1. ESTEVAN MEDINO. CLEMENTE GARZA, et al. REFUGIA C. PEREZ. TEODOCIO CARDENAS VINCENTE GARZA 103 CARLOS MORA 252 TIBURCIA VILLAREAL DE MORA (Heirs of.) 253 1.00 1.23 254 JUANTIA GUTIERREZ ( ELEUTERIO SALINAS 1.00 255 OCTAVIANO MORALES 256 0.35 0.24 JULIANA TREVINO 257 031 CLATILDA FARIAS 258 259 0.56 TOMAS REYNA EVARISTO TALLOR et ol. 260 0.50 1.39 MARGARITO ORTIZ VICTORIA (GRANDE) SALINAS DE GARZA. 263 2.18 FELICITAS MONTES DE SILVAS 0.68 268 LUIS GARZA TREVINO 1.21 269 270 0.87 RAMON G. TREVINO SANTAGO GONZALES 277 1.00 SALVADOR MORA Assignee of 218 0.54 EMETERIO SALINAS SIMONA ZAMORA DE TREVINO 279 1-11 1.26 DEMETRIO SILVAS 200 JOSE ANGEL GONZALES 1.81 281 PILAR SAENZ DE FLORES 0.91 282 ANDRES SILVAS et.al. 283 FRANCISCO GARZA 0.85 284 LORENZA G GARZA 285 0.46 ENCARNACION GARCIA 286 0.23 MARCELINO ESQUIVEL 0.64 292 PABLO RIOS NIEVES GARCIA 293 0.56 LOLA G LEO 294 0.93 GERONIMO MARTINEZ 295 1.00

ALLOTTED TO

DONACIANO LONGORIA (Heirs Of)

CORNELIO OCHOA et al.

GUADALUPE BOTELLO

HIGINIO LONGORIA

HERMINIO LONGORIA

SIMON LONGORIA

CAMILO GARZA

0.87

0.41

0.36

25

30

H-205A

STATE OF TEXAS

NUMBERS, DIMENSIONS AND ACREAGES ARE CORRECTLY DELINEATED AS PER SURVEY ON GROUND

STATE OF TEXAS COUNTY OF HIDALGO

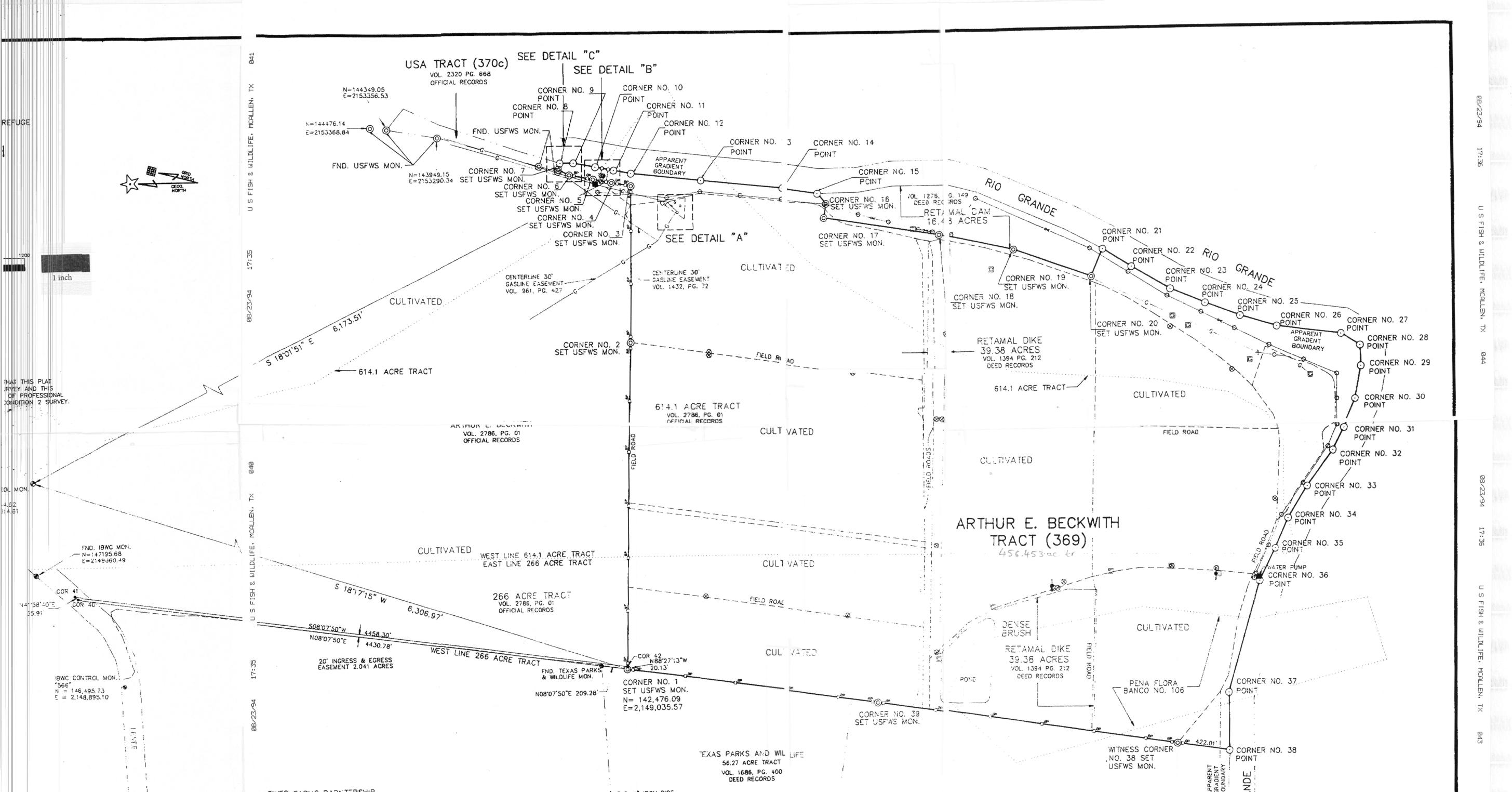
SUBSCRIBED AND SWORN TO BEFORE ME THIS 23 BE DAY

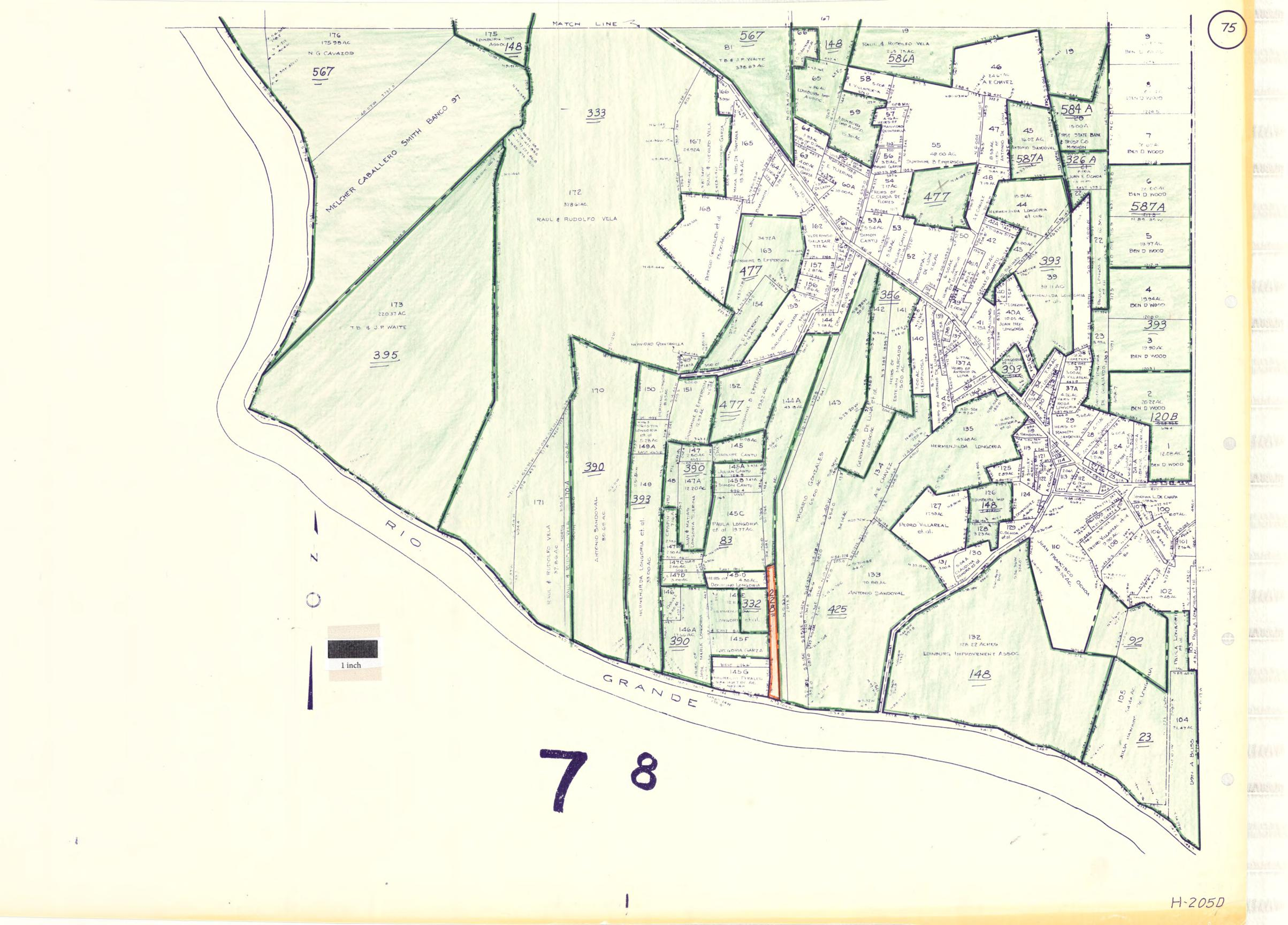
NOTARY PUBLIC

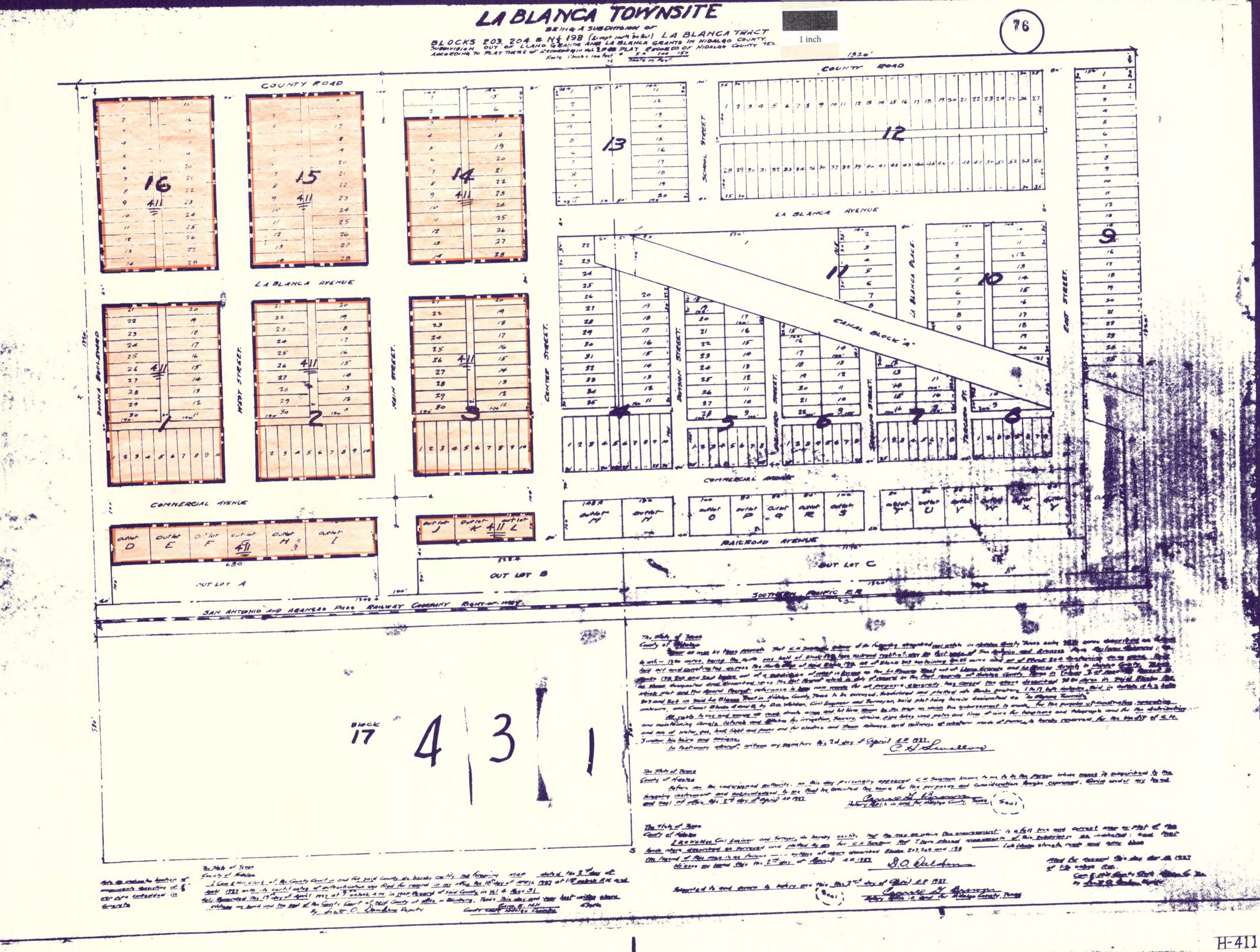
IN AND FOR HIDALGO COUNTY, TEXAS,

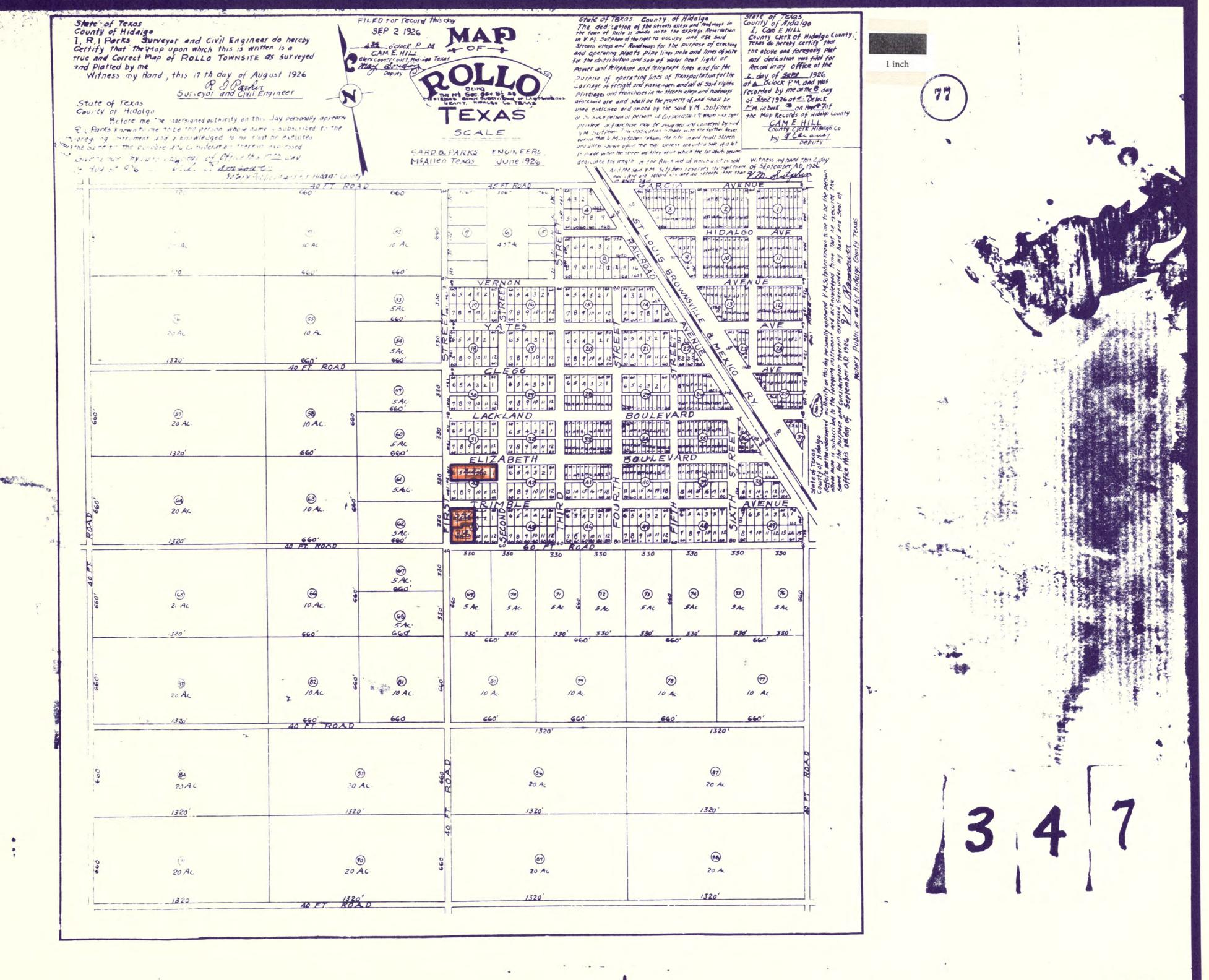
COUNTY OF HIDALGO. ; I. HP GRIFFIN, A SURVEYOR DULY APPOINTED BY THE 33ED DISTRICT COURT OF HIDALGO COUNTY, TEXAS, FOR THE PARTITION OF CAUSE 5000, DO HEREBY CERTIFY THAT THE FOREGOING, MAP OF THE

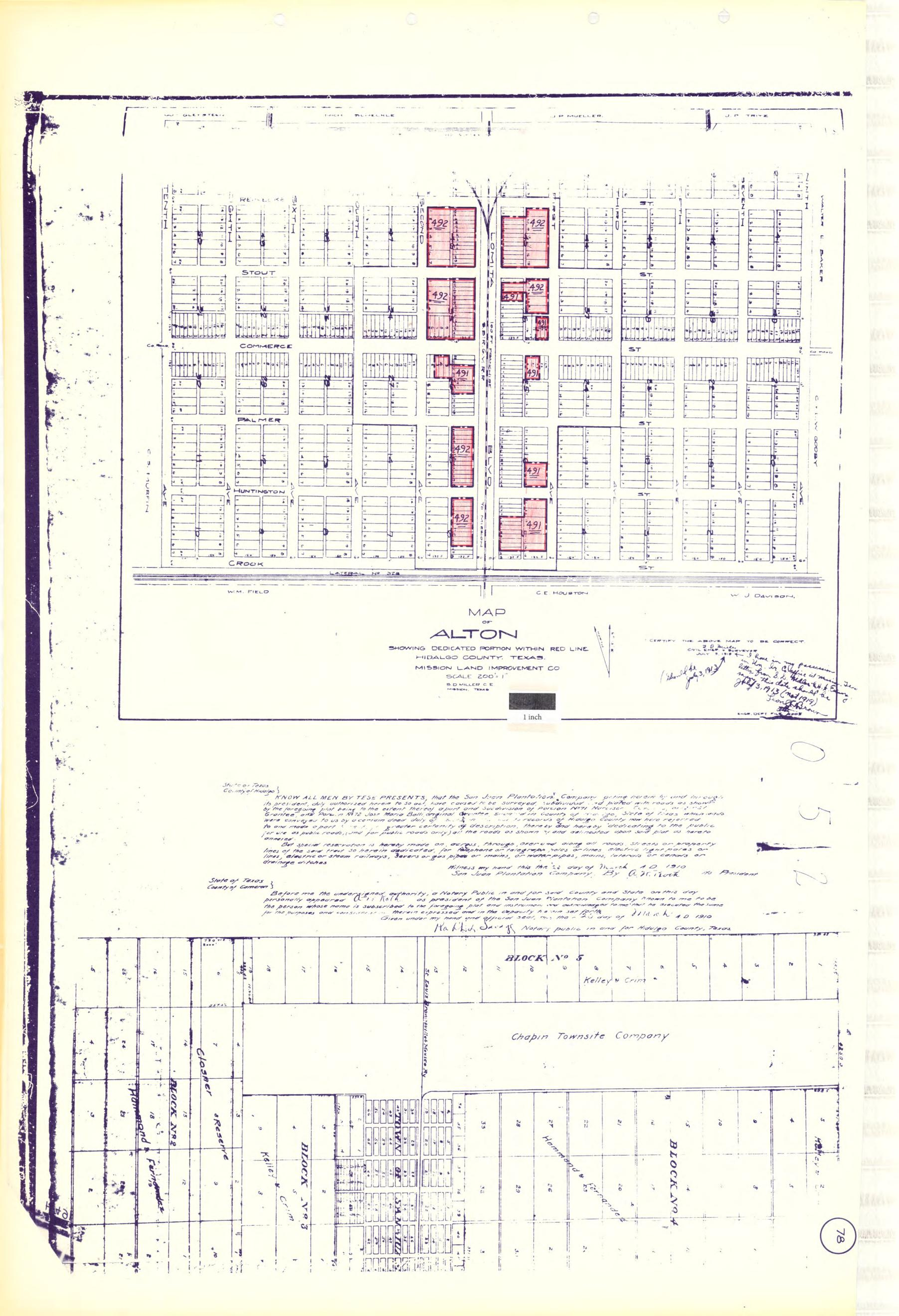
LOS ELIDOS DE REYNOSA VIENO HIDALGO COUNTY, TEXAS, IS A TRUE AND CORRECT PLAT OF SAID GRANT "LOS EJIDOS DE REYNOSA VIEJO AS SURVEYED AND SUBDIVIDED BY ME FOR THE PARTITION IN ABOVE NAMED CAUSE INTO TRACTS NUMBERING 1, TO 392 INCLUSIVE, THAT THE TRACT




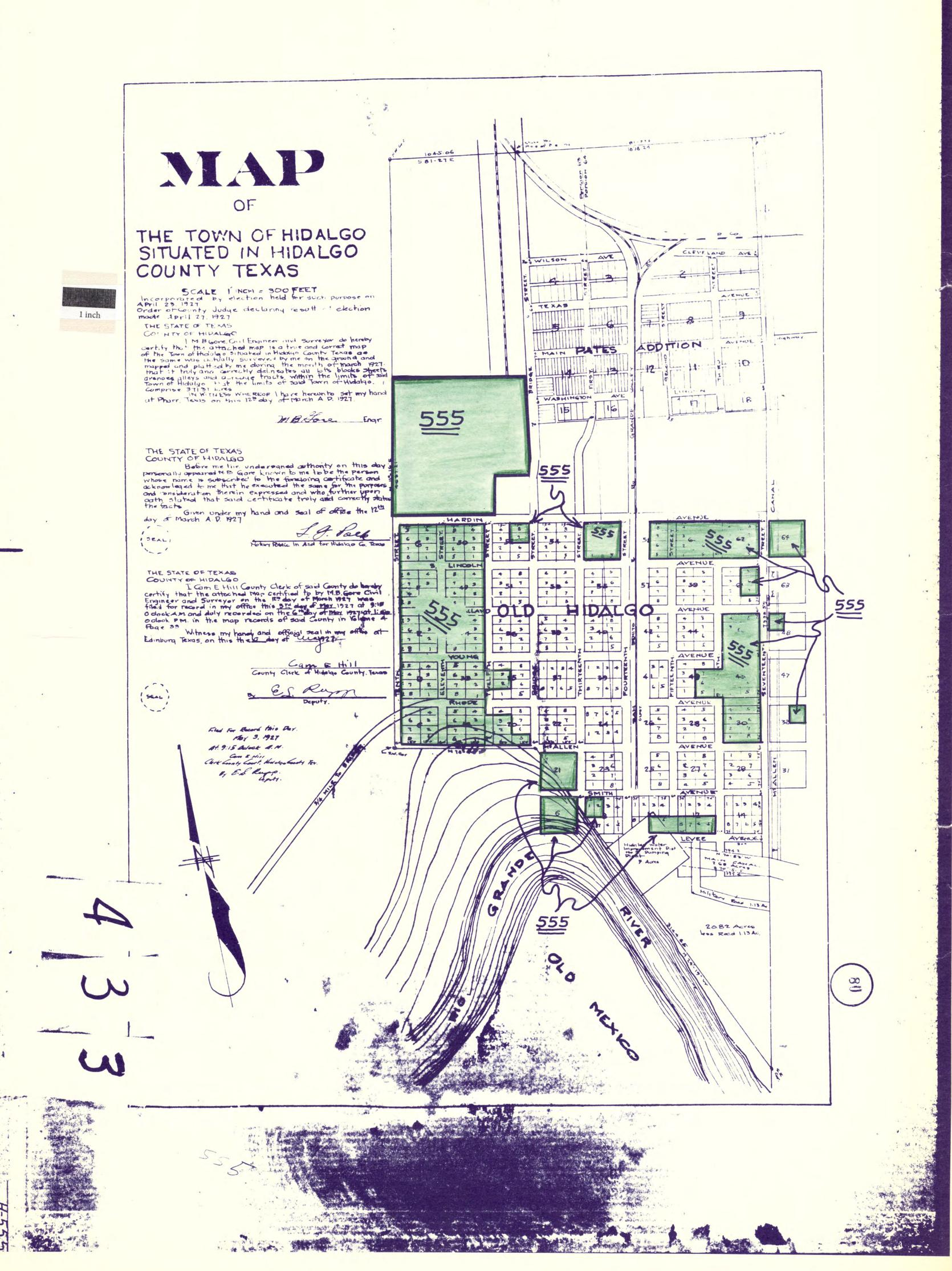






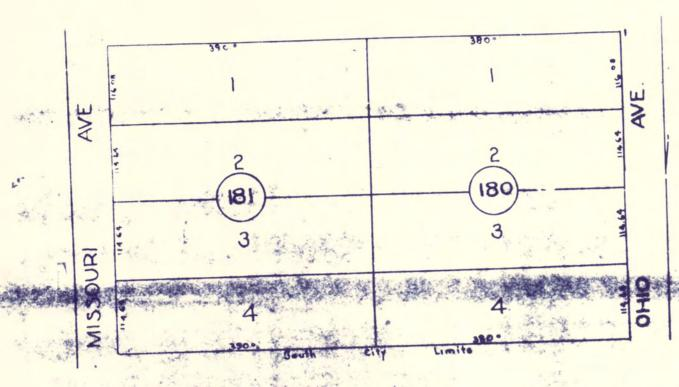






Conter Frisci R R Hidolgo Branch

Post 50 feet from The Central Soust Company a corporation under the laws of Jerus and having its AVENUE FIRST domicile in dan Antonio, Levre bring the owner of the land above described and divided and Subdivision of Centre of R.R. part of Norciso Carazos Porcion Nº 71 und platted into civisions or blocks as above set just los never fully approve and dedicate part of Jose Maria Balle Porcion Nº 72 Hidalgo Co, Texas. said map or plat to public use und file same for second in Hidalgo County, Lycas, where FILED for second this the 2 1 at Surveyed by me in September 1914 said land is situated, so that conveyances may be made horafter if insired by sef : day of Darmha 1917 a James 66 at 810 o'alock Cl. M of the have grants Scale 1' = 1000' = wener to said map and Hock number. 3 Witness the signature of vaid Company by its Steeleast JO. Servell. TR and its seal only attached on A. S. ( tole its dientary on this the 20 day of 5 Describer A.D. 1811. Attent Beneral Voust Gombany in p. C. Serrett, Finiteens W.G. Rote 1639 4' True course 1320 (81 48 W 1320 : 50' 40' Trus COMISOS The strete of Joxus, Lit No. 32 (Screen County liefore me D. Analy a Rolary Sublic in and for 46 33 Ac. 2 46 32 Ac. 0 1 A 81"-48'W 834 .7" 1-1 5:- 58 W. 22660 Winds Donnty, was welly commissioned and qualified, this day fel somally 2.3 × 90°- 40 E 182 5 4 N 7 41 E. 2250 appeared job is well to one paramaily known and known to be President of 45 181 19 W 110.0 5.6 4.7 41E. 8+0 The sential inet womping, a conformation under the laws of Jeras and 40 0 Ac. 7 400 Ac. 67 5 82 -19E 1100 44.99 Ao. 5 40 0 Ac. 5 7-0 N 7 41 E 257.0 having its domicile in Bexas Bounty, Leras, in the City of San Antonio MAP 8.9 N. 75. 58 E. 5207 \_\_\_\_ SHOWING \_\_\_\_ and to one asknowledged that said corporation had through him as 9-10 N. 68"- 49'E. 130 7 SUBDIVISION OF LOT 5 BLOCK3 10-3 N 8" 12" E 13550 FILED for record this the 18 th its President executed the foregoing lucication for the purposes and day of September 191 8 Mª ALLEN TOWNSITE 40.02 Ac. at 5:18 o'clock & M. Alchanes 5 26.01 Ac . 40.0 Ac. would rations the win set forth in i is the next and deed of weid Scale 1"= 25' 15-11 N.68: 49 E. 237 6 MS Allen Texas July 20, 1918 11-12 510-24 W. 2080 ori cration. 12-13 X 84 07 E 2687 do willy then I now .. I , I my hand end official send 13-14 58-12 W. 680' 14-15 N. 01-53 E. 147.0' Recorded October 15. 1918 I, E.M. Card, A Surreyor, do hereby certify that at the testinio, cieras, this De 120th 1111 15-16 S. 8' 12 M. 277.0 0 25.80 Ac 2 400 Ac 40.03 Ac. at 3-48 o'clock P.M. the foregoing "Map showing subdivision of Lot 5 16-17 N. 81 0 E 437 0 Block 3 of Mc Allen Townsite is a true and correct 17-18 14.8 11 E 2420 d. Ansley 18.19 N. 81 51 E. 306.0 Plat of said Lot as surveyed and subdivided by me. I tary Tublic, Burar bo, Ligar 19-30 N.8: 12'E. 12350 20 0 N. 81 48 W. 1320 0 Emloard Recorded December 29, 1917 ot 3-05 P.M. Sebscribed and sworn to before me this 10th day of September AR 1918 1 25.70 A . 400 Ac. Rotary Public, Hidalgo Cognity, 20-19 5. 8-12 W 13350 19-21 NET 53 E. 33.5" 11-22 S.8'12'W 270.0' 22-28 N88- 4 L +34.0 23.24 5.73. JOE 5180 24.25 S.60 10'E 373.0' 61 60 59 40.05 Ac 25.54Ac. 40.0 Ac. 7 26 26 N.8 12 E. 16330 58 26-20 N. 81" +8 W. 13200' 844.0' Post 1320 Fost 40" 1320 Lot No 29 AVENUE TENTH 26.27 S. 81. 48 E. 1322 4 27-28 S 8" II'N 39 4.0" 28 19 581 48 E 2724 400 Ac. 3 29 30 SALIN 16390 30 31 . Y 68 38 M. 1- 610 2 31 25 N 60 10 W 1990 25 26 N8 12 E. 1631 0 10 29 014 Port 0 E. W 6 29 N. 81. 48 W 10 Canal 1 84 Ma. 65 JA J 4 2.81 Ma. canal 2.73 62.41 4 All distances are in feet AVENUE NINTH All rouds are 40 feet wide with rouds peet wide day of Lot No 31 Lu \_ 1 . . 32 114 010 South 13550 20-19 South 12850 26-27 East 1322 4 1.1 West 1 50° 1+ € :206.0' 10-11 N60 37 E 237 6 19.21 X75' NE. 35.5' 17-28 5.00 01 E 894 0' 2. 3 N.72 17E 12 11-12 52412 W 2080 21-13 South 270.0 1829 East 272.0 3. 4 M.C 3 W :250 12. U N75-55 £ 260. T 12-28 N800. 02 E. 434. 0 19.30 South 1639.0 43 580° 29 n 1100° 13 14 304 14 680 23 24 5.81 31 E 5180° 30.31 N.76 50 H 1461.0 5.0 NO JIN 44.0 14.5 1473 41E 1470 24 25 5 08 22 E 8/3 0 2125 N CO. 22W 189 0 \$ ; 4.89° 29 E. . 0.0 5-16 South 2770 2526 North 1633.0 25.16 North 1633.0 78 NO 31 N 251.0 16-17 NY3" 48 E. 437.0 26 20 West 120.0 89 N. 69" +5'L 520.7 17-18 North 2420' 8 10 17 50° 37 E 1997 18.19 N. 73:41 E. 3061 H-IDALGO - TRRIGATION CO LATERAL ----10.0 North 1355.0 10-20 North 1235 1 200 West 1: . An tree of the on the er or the the think the stay send the NELSON ADDITION mer en a l'en est l'en les autres en entre les en entres entres en TO MCALLEN TEXAS exter a fe of side of sola road I here's the way the whole put is connect PEING THE NE.74 OF THE N.N. 14 OF THE NWYA OF SECTION T HILDALGO CHNAL COMPANY'S SUBDIVISION OF PORCION 64 A. L. NELSON OWNER 5. 8 LE 114 100 EI



## MAP

A L.M.FINLEY SUBDIVISION

BEING RESUBDIVISION OF ACRE-BLOCKS 180

AND 181 OUT OF THE CITY OF MERCEDES

HIDALGO COUNTY TEXAS.

State of Texas

County of Histolical Chair Engineer and Surveyor de hereby scribbs that this map is a true of the Correct map of the L.M. Finley (Subdivision, being a resubdivision of Acre-Blacks 180 and 181 out of the Correct map of the L.M. Finley (Subdivision, being a resubdivision of Acre-Blacks 180 and 181 out of the Correct map of the L.M. Finley (Subdivision, being a resubdivision of Acre-Blacks 1928).

City of Mercedes, as surveyed mapped and plotted by me during the month of May 1928.

In Australia I hereunto set my hand at Mercedes Texas this 3th day of May 1928.

City of Mercedes, as surveyed mapped and plotted by me during the month of May 1928.

City of Mercedes, as surveyed mapped and plotted by me during the month of May 1928.

City of Mercedes, as surveyed mapped and plotted by me during the month of May 1928.

City of Mercedes, as surveyed mapped and plotted by me during the month of May 1928.

City of Mercedes, as surveyed mapped and plotted by me during the month of May 1928.

City of Mercedes, as surveyed mapped and plotted by me during the month of May 1928.

Swan and Subscribed to before me this the 9th tay of June Barrer a

FELED before this 20th

Notory Rubbly in and for Hidalgo County Texas.

day of March 1930

at 3:00 och & M

White will

Recorded March 22 at 4 20 mind, 1950

ART Ac 4291. 420 Ac a gay de. 1004 eperte. 67 0 PM A 45 0-74/4. AS a popular -37 4.000 de 36 0.907 A 0.7006 A\$ .. 32 0.909 h 0.909 Ac - 201 4 27 and 4 2000 h 27 A 2.907 A 0909 1. 0 909 h 21 0 101 4 20 0 101 h 19 most 18 a 704 de 17 a for A. 0 109 4 19 a 900 h o por h 0.901 4 12 0 985 Ac 0.906 h 12264 0988 09764 1107 4 3 184 9 0 901 9 08794 2 122 82

HILECTON ARCA 1930

10, 01 V. ARCA 1930

OT 2 0000 0 M

CAME HILL

OF SCOTT OF DOOR 1970

Depty

Record Visit 28,1930

Of 304 action PM

PLAT OF MISSION ACRES

THOMAS W BLAKE SUBDIVISION.

OF THE NORTH 1584 ACRES OF LOT 20-2

LOTS 21-2- 22-2 AND 23-2 OF THE WEST

ADDITION TO SHARYLAND HIDALGO CO.

TEXAS

2004 / 200 FT.

COUNTY OF MOMES | KNOW ALL MEN BY THESE PRESENTS
COUNTY OF MOMES | KNOW ALL MEN BY THESE PRESENTS
THAT I, THOMAS W. BLAKE OF THE County of
MARRIES State of Texas, have dedicated and do baraby dedicate.

MARRIS State of Texas, have dedicated and do haraby dedicate for Roblic use the roots shown on the accompaning plot designated "Mal of Massian acros" the same being a resubstitution of the marth 1594 acres of Lot 20-2, all of Late 21-2 . 22-2 and 23-2 of the Most addition to Sharyland, Nideligo County, Taxas.

COUNTY OF SHARLOW BEFORE INE, the undersymed authority country of sharlow County Been on this day personally agreement in the state of the sharlow that he executed the same for the state of the state

COMMY ar annual I.E. P. Constant. Crol Engineer and Surveyor. The hardy certify the dure plot b to white and correct representation. at aurreys made by me on the ground. The wind h of all public mades in about therein, the accorage of again let runs to the center of the out-juning sould or roads.

E.P. Congdon
Chal Engineer Surveyor.

COUNTY OF NICALOD BEFORE ME, the undersigned authority in any for Indelgo County, Texas, on this day parsonally appeared EPCangdon, known to me to be the parson whose name is subscribed to the foregoing instrument and acknowledged to method to execute the same for the purposed therein expressed GIVEN UNDER MY NAND AND SENL OF OFFICE THIS 20 DAY OF NOT. AD 19-9

Morgely Prace HIDALON COUNTY TEXAL

H-601