TCEQ Interoffice Memorandum

TO: Office of the Chief Clerk

Texas Commission on Environmental Quality

THRU: Chris Kozlowski, Team Leader

Water Rights Permitting Team

FROM: Natalia Ponebshek Project Manager

Water Rights Permitting Team

DATE: November 12, 2021

SUBJECT: Artesian Ranch, LLC

ADJ 3653

CN604567396, RN106507106

Application No. 12-3653E to Amend Certificate of Adjudication No. 12-

3653

Texas Water Code § 11.122, Requiring Limited Mailed Notice

Leon River, Brazos River Basin

Comanche County

The application was received on September 7, 2021. Additional fees were received on October 15, 2021. The application was declared administratively complete and accepted for filing with the Office of the Chief Clerk on November 12, 2021. Mailed notice to the interjacent water right holders of record in the Brazos River Basin is required pursuant to Title 30 Texas Administrative Code § 295.158(c)(3)(D).

All fees have been paid and the application is sufficient for filing.

Natalia Ponebshek

Natalia Ponebshek, Project Manager

Water Rights Permitting Team

Water Rights Permitting and Availability Section

Texas Commission on Environmental Quality

OCC Mailed Notice Required YES DNO

Jon Niermann, *Chairman*Emily Lindley, *Commissioner*Bobby Janecka, *Commissioner*Toby Baker, *Executive Director*



TEXAS COMMISSION ON ENVIRONMENTAL QUALITY

Protecting Texas by Reducing and Preventing Pollution

November 12, 2021

Mr. Richard George Enviro-AG Engineering, Inc. 9855 FM 847 Dublin, TX 76446 **VIA E-MAIL**

RE: Artesian Ranch, LLC

ADJ 3653

CN604567396, RN106507106

Application No. 12-3653E to Amend Certificate of Adjudication No. 12-3653

Texas Water Code § 11.122, Requiring Limited Mailed Notice

Leon River, Brazos River Basin

Comanche County

Dear Mr. George:

This acknowledges receipt on October 15, 2021 of additional fees in the amount of \$26.46 (Receipt no. M201598, copy attached).

The application was declared administratively complete and filed with the Office of the Chief Clerk on November 12, 2021. Staff will continue processing the application for consideration by the Executive Director.

Please be advised that additional information may be requested during the technical review phase of the application process.

If you have any questions concerning the application, please contact me via email at Natalia.Ponebshek@tceq.texas.gov or by telephone at (512) 239-4641.

Sincerely,

Natalia Ponebshek, Project Manager

Water Rights Permitting Team

Natalia Ponebskak

Water Rights Permitting and Availability Section

Texas Commission on Environmental Quality

Attachment

TCEQ 18-OCT-21 01:36 PM

TCEQ - A/R RECEIPT REPORT BY ACCOUNT NUMBER

RECEIVED

OCT 2 1 2021

Water Availability Division

Fee Description	Fee Code Account# Account Name	Ref#1 Ref#2 Paid In By	Check Number Card Auth. User Data	CC Type Tran Code Rec Code	Slip Key Document#	<u>Tran Date</u>	Tran Amount
NOTICE FEES-WUP- WATER USE PERM	PTGU PTGU NOTICE FEES WUP WATER USE PERMITS	M201598 ADJ123653 ARTESIAN CATTLE & FARMING LLC	2369 101821 VHERNAND	N CK	BS00089444 D2800326	18-OCT-21	-\$26.46
				Total	(Fee Code):		-\$26.46

Natalia Ponebshek

From: Natalia Ponebshek

Sent: Monday, October 11, 2021 4:48 PM

To:

Subject: Artesian Ranch, LLC App No. 12-3653E RFI

Attachments: Artesian_Ranch_LLC_12-3653E_RFI_1_Sent_10.11.2021.pdf; Artesian_Ranch_LLC_Receipt

#1.pdf

Please find the attached request for information for the abovementioned application. A response is due by November 10, 2021

Thank you,

Natalia Ponebshek, Project Manager Water Rights Permitting Team Water Rights Permitting and Availability Section (512) 239-4641 Jon Niermann, *Chairman*Emily Lindley, *Commissioner*Bobby Janecka, *Commissioner*Toby Baker, *Executive Director*



TEXAS COMMISSION ON ENVIRONMENTAL QUALITY

Protecting Texas by Reducing and Preventing Pollution

October 11, 2021

Mr. Richard George Enviro-AG Engineering, Inc. 9855 FM 847 Dublin, TX 76446 VIA E-MAIL

RE: Artesian Ranch, LLC

ADJ 3653

CN604567396, RN106507106

Application No. 12-3653E to Amend Certificate of Adjudication No. 12-3653

Texas Water Code § 11.122, Requiring Limited Mailed Notice

Leon River, Brazos River Basin

Comanche County

Dear Mr. George:

This acknowledges receipt on September 7, 2021, of the referenced application and fees in the amount of \$112.50 (Receipt No. M200282, copy attached).

Additional fees are required before the application can be declared administratively complete. Please remit fees in the amount of \$26.46 as described below. Please make check payable to the Texas Commission on Environmental Quality or the TCEQ.

Filing Fee (Amendment)	\$ 100.00
Recording Fee	\$ 12.50
Notice Fee (\$2.94 x 9 WR Holders)	\$ 26.46
TOTAL FEES	\$ 138.96
FEES RECEIVED	\$ 112.50
TOTAL FEES DUE	\$ 26.46

Please provide the requested information by November 10, 2021 or the application may be returned pursuant to Title 30 Texas Administrative Code § 281.18.

If you have any questions concerning this matter, please contact me via e-mail at Natalia.Ponebshek@tceq.texas.gov or by telephone at (512) 239-4641.

Sincerely,

Natalia Ponebshek

Natalia Ponebshek, Project Manager Water Rights Permitting Team Water Rights Permitting and Availability Section

Attachment



TCEQ - A/R RECEIPT REPORT BY ACCOUNT NUMBER

	Fee Code	Ref#1	Check Number	CC Type			
	Account#	Ref#2	Card Auth.	Tran Code	Slip Key		
Fee Description	Account Name	Paid In By	User Data	Rec Code	Document#	Tran Date	Tran Amount
WTR USE PERMITS	WUP	M200280	2334		BS00088696	10-SEP-21	-\$112.50
	WUP	122820	091021	N	D2800052		
kathy B	WATER USE PERMITS	ARTESIAN CATTLE & FARMING LLC	VHERNAND	CK			
	WUP	M200281	2340		BS00088696	10-SEP-21	-\$112.50
	WUP	122822	091021	N	D2800052		•
Matalia P. –	WATER USE PERMITS	ARTESIAN CATTLE & FARMING LLC	VHERNAND	CK			
	WUP	M200282	2339		BS00088696	10-SEP-21	-\$112.50
	WUP	123653	091021	N	D2800052		4 = 2 . .
	WATER USE PERMITS	ARTESIAN CATTLE & FARMING LLC	VHERNAND	CK			
	WUP	M200283	2577		BS00088696	10-SEP-21	-\$5.88
	WUP	141432	091021	N	D2800052		·
Jenna R	WATER USE PERMITS	BEAUMONT, SAMUEL W/BEATE C	VHERNAND	CK			

Page 6 of 7



SEP 13 2021

TEXAS COMMISSION ON ENVIRONMENTAL QUALITY

TCEQ WATER RIGHTS PERMITTING APPLICATION

ADMINISTRATIVE INFORMATION CHECKLIST

Complete and submit this checklist for each application. See Instructions Page. 5.

APPLICANT(S): Artesian Ranch, LLC	
-----------------------------------	--

Indicate whether the following items are included in your application by writing either Y (for yes) or N (for no) next to each item (all items are <u>not</u> required for every application).

Y/N	Y/N
Administrative Information Report	YWorksheet 3.0
N Additional Co-Applicant Information	YAdditional W.S 3.0 for each Point
NAdditional Co-Applicant Signature Pages	Y Recorded Deeds for Diversion Points
Written Evidence of Signature Authority	N Consent For Diversion Access
Y Technical Information Report	N Worksheet 4.0
Y USGS Map (or equivalent)	NTPDES Permit(s)
Y Map Showing Project Details	N WWTP Discharge Data
Y Original Photographs	N 24-hour Pump Test
N Water Availability Analysis	N Groundwater Well Permit
Y Worksheet 1.0	N Signed Water Supply Contract
Recorded Deeds for Irrigated Land	N Worksheet 4.1
NConsent For Irrigation Land	YWorksheet 5.0
N Worksheet 1.1	YAddendum to Worksheet 5.0
N Addendum to Worksheet 1.1	YWorksheet 6.0
Y Worksheet 1.2	Water Conservation Plan(s)
YAddendum to Worksheet 1.2	NDrought Contingency Plan(s)
NWorksheet 2.0	NDocumentation of Adoption
N Additional W.S 2.0 for Each Reservoir	NWorksheet 7.0
N Dam Safety Documents	N Accounting Plan
Notice(s) to Governing Bodies	YWorksheet 8.0
NRecorded Deeds for Inundated Land	YFees
N Consent For Inundation Land	
For Commission Use Only: Proposed/Current Water Right Number: Basin: Watermaster area Y	/N:

ADMINISTRATIVE INFORMATION REPORT

The following information is required for all new applications and amendments.

TYPE OF APPLICATION (Instructions, Page. 6)

1.

***Applicants are strongly encouraged to schedule a pre-application meeting with TCEQ Staff to discuss Applicant's needs prior to submitting an application. Call the Water Rights Permitting Team to schedule a meeting at (512) 239-4691.

Indicate, by marking X, next to the following authorizations you are seeking.
New Appropriation of State Water XAmendment to a Water Right * Bed and Banks
*If you are seeking an amendment to an existing water rights authorization, you must be the owner of record of the authorization. If the name of the Applicant in Section 2, does not match the name of the current owner(s) of record for the permit or certificate or if any of the co-owners is not included as an applicant in this amendment request, your application could be returned. If you or a co-applicant are a new owner, but ownership is not reflected in the records of the TCEQ, submit a change of ownership request (Form TCEQ-10204) prior to submitting the application for an amendment. See Instructions page. 6. Please note that an amendment application may be returned, and the Applicant may resubmit once the change ownership is complete.
Please summarize the authorizations or amendments you are seeking in the space below or attach a narrative description entitled "Summary of Request."
This amendment application is for the 150 acre portion of water owned by Artesian Ranch, LLC
in COA 12-3653A. The amendment proposes changing the place of use to 2,097.121 irrigable
acres in Comanche County, TX and changes the diversion to two diversion reaches on the Leon
River. The water owned by Artesian Ranch, LLC shall be appurtenant to the land owned by
Artesian Ranch, LLC only (no other land if any is tied to this COA.)

2. APPLICANT INFORMATION (Instructions, Page. 6)

a.

Applicant Indicate the number of Appli (Include a copy of this section)	cants/Co-Applicants 1 n for each Co-Applicant, if any	y)
What is the Full Legal Name o	the individual or entity (appli	cant) applying for this permit?
Artesian Ranch, LLC		
	ne legal name must be spelled e in the legal documents forming	
You may search for your CN o		is the Customer Number (CN)? ust.CustSearch
CN: 604567396	(leave blank if you do r	not yet have a CN).
application is signed by an ine	the person or persons signing the lividual applicant, the person of gnatory requirements in 30 TA	r persons must submit written
First/Last Name: Robert R	King	
Title: Director/Managing M	ember	
Have you provided written 295.14, as an attachment	evidence meeting the signator o this application?	y requirements in 30 TAC §
What is the applicant's mailin may verify the address on the https://tools.usps.com/go/Zi		US Postal Service (USPS)? You
Name: Artesian Ranch, LL		
Mailing Address: 4519 11tl	Street	
City: Lubbock	State: Texas ZIP Code:	79416-4815
Indicate an X next to the type	of Applicant:	
Individual	Sole Proprietorship-D.B.A.	
Partnership	X Corporation	
Trust	Estate	
Federal Government	State Government	
County Government	City Government	
Other Government	Other	<u> </u>
For Corporations or Limited F State Franchise Tax ID Number	artnerships, provide: r: <u>32051460767</u> SOS Charter (fil	ing) Number: <u>0801814818</u>

3. APPLICATION CONTACT INFORMATION (Instructions, Page. 9)

If the TCEQ needs additional information during the review of the application, who should be contacted? Applicant may submit their own contact information if Applicant wishes to be the point of contact.

First and Last Name: Richard George

Title: Environmental Consultant

Organization Name: Enviro-Ag. Engineering, Ina

Mailing Address: 9855 FM 847

City: Dublin State: TX ZIP Code: 76446

Phone No.: 254-233-9948 Extension:

Fax No.: E-mail Address:

4. WATER RIGHT CONSOLIDATED CONTACT INFORMATION (Instructions, Page. 9)

This section applies only if there are multiple Owners of the same authorization. Unless otherwise requested, Co-Owners will each receive future correspondence from the Commission regarding this water right (after a permit has been issued), such as notices and water use reports. Multiple copies will be sent to the same address if Co-Owners share the same address. Complete this section if there will be multiple owners and all owners agree to let one owner receive correspondence from the Commission. Leave this section blank if you would like all future notices to be sent to the address of each of the applicants listed in section 2 above.

I/We authorize all future notices be received on my/our behalf at the following:

First and Last Name: N/A

Title: N/A

Organization Name: N/A

Mailing Address: N/A

City: N/A State: N/A ZIP Code: N/A

Phone No.: N/A Extension: N/A

Fax No.: N/A E-mail Address: N/A

5. MISCELLANEOUS INFORMATION (Instructions, Page. 9)

- a. The application will not be processed unless all delinquent fees and/or penalties owed to the TCEQ or the Office of the Attorney General on behalf of the TCEQ are paid in accordance with the Delinquent Fee and Penalty Protocol by all applicants/co-applicants. If you need assistance determining whether you owe delinquent penalties or fees, please call the Water Rights Permitting Team at (512) 239-4691, prior to submitting your application.
 - 1. Does Applicant or Co-Applicant owe any fees to the TCEQ? Yes / No No

If yes, provide the following information:

Account number: N/A

Amount past due: N/A

2. Does Applicant or Co-Applicant owe any penalties to the TCEQ? Yes / No No

If yes, please provide the following information:

Enforcement order number: N/A

Amount past due: N/A

b. If the Applicant is a taxable entity (corporation or limited partnership), the Applicant must be in good standing with the Comptroller or the right of the entity to transact business in the State may be forfeited. See Texas Tax Code, Subchapter F. Applicant's may check their status with the Comptroller at https://mycpa.cpa.state.tx.us/coa/

Is the Applicant or Co-Applicant in good standing with the Comptroller? Yes / No Yes

c. The commission will not grant an application for a water right unless the applicant has submitted all Texas Water Development Board (TWDB) surveys of groundwater and surface water use – if required. See TWC §16.012(m) and 30 TAC § 297.41(a)(5).

Applicant has submitted all required TWDB surveys of groundwater and surface water? Yes / No N/A

6. SIGNATURE PAGE (In	structions, Page, 11)
-----------------------	-----------------------

Applicant:

I, Robert R. King for Artesian Ranch, LLC Director/Managing Member (Typed or printed name) (Title)

certify under penalty of law that this document and all attachments were prepared under my direction or supervision in accordance with a system designed to assure that qualified personnel properly gather and evaluate the information submitted. Based on my inquiry of the person or persons who manage the system, or those persons directly responsible for gathering the information, the information submitted is, to the best of my knowledge and belief, true, accurate, and complete. I am aware there are significant penalties for submitting false information, including the possibility of fine and imprisonment for knowing violations.

I further certify that I am authorized under Title 30 Texas Administrative Code §295.14 to sign and submit this document and I have submitted written evidence of my signature authority.

Signature:

(Use blue ink)

Date: Hv9 Z

Subscribed and Sworn to before me by the said

on this

day of_

, 20

My commission expires on the

day o

20,25

Notary Public

Hamilton Comanche County, Texas

ABIGAIL NICOLE WALTON
Notary Public, State of SEAL
Comm. Expires 04-23-2025
Notary ID 13305707-4

If the Application includes Co-Applicants, each Applicant and Co-Applicant must submit an original, separate signature page

COMPANY AGREEMENT OF ARTESIAN RANCH, LLC

A Texas Limited Liability Company

This COMPANY AGREEMENT OF ARTESIAN RANCH, LLC (this "Agreement"), dated as of July 11, 2013, is adopted, executed and agreed to by the Member (as defined below).

- 1. Formation. ARTESIAN RANCH, LLC (the "Company") has been organized as a Texas limited liability company under and pursuant to the Business Organizations Code (the "BOC").
- 2. Member. Robert R. King shall be the sole member of the Company (the "Member"). Upon the death of the last remaining member of the company, the executor or administrator of the estate of the deceased member shall immediately and without further action become a member of the company effective as of the date of the death of the last remaining member. In the event there is no executor or administrator appointed, each successor to the membership interest of deceased member shall immediately and without further action become a member of the company effective as of the date of the death of the last remaining member. The executor, administrator or other successor shall be deemed for all purposes to have agreed to continue the company and become a member of the company. The death of the last remaining member shall not constitute an event requiring winding up under section 11.056 of the BOC.
- 3. Contributions. The Member has made an initial contribution to the capital of the Company in the amount of \$5,000, or property of that value or greater. Without creating any rights in favor of any third party, the Member may, from time to time, make additional contributions of cash or property to the capital of the Company, but shall have no obligation to do so.
- 4. *Distributions*. The Member shall be entitled (a) to receive all distributions (including, without limitation, liquidating distributions) made by the Company, and (b) to enjoy all other rights, benefits and interests in the Company.
- 5. Management. The management of the Company is fully reserved to the Member, and the Company shall not have "managers," as that term is used in the BOC. The powers of the Company shall be exercised by or under the authority of, and the business and affairs of the Company shall be managed under the direction of the Member, who may make any decision and take any action for and on behalf of the Company. For purposes hereof, a Member may be represented by his duly appointed agent-in-fact for purposes of transacting the Company's business hereunder.
- 6. Events Requiring Winding Up. The Company shall be wound up at such time, if ever, as the Member may elect or as otherwise be required by on the occurrence of the event specified in BOC Sec. 11.056 and the failure of the legal representative of successor to take the actions specified in Sec. 11.056 within the time specified.
- 7. Governing Law. THIS AGREEMENT IS GOVERNED BY AND SHALL BE CONSTRUED IN ACCORDANCE WITH THE LAWS OF THE STATE OF TEXAS (EXCLUDING ITS CONFLICT-OF-LAWS RULES).

Name: ROBERT R. KING, Member





Franchise Tax Account Status

As of: 08/02/2019 14:14:37

This Page is Not Sufficient for Filings with the Secretary of State

ARTESIAN RANCH, LLC			
Texas Taxpayer Number 32051460767			
Mailing Address	4519 11TH ST LUBBOCK, TX 79416-4815		
② Right to Transact Business in Texas	ACTIVE		
State of Formation	TX		
Effective SOS Registration Date	07/11/2013		
Texas SOS File Number	0801814818		
Registered Agent Name	ROBERT R KING		
Registered Office Street Address	4519 11TH STREET LUBBOCK, TX 79416		



Public Information Report

Public Information Report ARTESIAN RANCH, LLC

Report Year :2017

Information on this site is obtained from the most recent Public Information Report (PIR) processed by the Secretary of State (SOS). PIRs filed with annual franchise tax reports are forwarded to the SOS. After processing, the SOS sends the Comptroller an electronic copy of the information, which is displayed on this web site. The information will be updated as changes are received from the SOS.

You may order a copy of a Public Information Report from open.records@cpa.texas.gov or Comptroller of Public Accounts, Open Records Section, PO Box 13528, Austin, Texas 78711.

Title	Name and Address
MEMBER	ROBERT R KING 4519 11TH STREET LUBBOCK, TX 79416
DIRECTOR	ROBERT R KING 4519 11TH STREET LUBBOCK, TX 79416

TECHNICAL INFORMATION REPORT WATER RIGHTS PERMITTING

This Report is required for applications for new or amended water rights. Based on the Applicant's responses below, Applicants are directed to submit additional Worksheets (provided herein). A completed Administrative Information Report is also required for each application.

Applicants are strongly encouraged to schedule a pre-application meeting with TCEQ Permitting Staff to discuss Applicant's needs and to confirm information necessary for an application prior to submitting such application. Please call Water Availability Division at (512) 239-4691 to schedule a meeting. Applicant attended a pre-application meeting with TCEQ Staff for this Application? Y / N No (If yes, date:______).

1. New or Additional Appropriations of State Water. Texas Water Code (TWC) § 11.121 (Instructions, Page. 12)

State Water is: The water of the ordinary flow, underflow, and tides of every flowing river, natural stream, and lake, and of every bay or arm of the Gulf of Mexico, and the storm water, floodwater, and rainwater of every river, natural stream, canyon, ravine, depression, and watershed in the state. TWC § 11.021.

- a. Applicant requests a new appropriation (diversion or impoundment) of State Water? Y / N No
- b. Applicant requests an amendment to an existing water right requesting an increase in the appropriation of State Water or an increase of the overall or maximum combined diversion rate? Y / N No (If yes, indicate the Certificate or Permit number:_____)

If Applicant answered yes to (a) or (b) above, does Applicant also wish to be considered for a term permit pursuant to TWC § 11.1381? N/A Y/N

c. Applicant requests to extend an existing Term authorization or to make the right permanent?

Y / N No (If yes, indicate the Term Certificate or Permit number:_____)

If Applicant answered yes to (a), (b) or (c), the following worksheets and documents are required:

- Worksheet 1.0 Quantity, Purpose, and Place of Use Information Worksheet
- Worksheet 2.0 Impoundment/Dam Information Worksheet (submit one worksheet for each impoundment or reservoir requested in the application)
- Worksheet 3.0 Diversion Point Information Worksheet (submit one worksheet for each diversion point and/or one worksheet for the upstream limit and one worksheet for the downstream limit of each diversion reach requested in the application)
- Worksheet 5.0 Environmental Information Worksheet
- Worksheet 6.0 Water Conservation Information Worksheet
- Worksheet 7.0 Accounting Plan Information Worksheet
- Worksheet 8.0 Calculation of Fees
- Fees calculated on Worksheet 8.0 see instructions Page. 34.
- Maps See instructions Page. 15.
- Photographs See instructions Page. 30.

Additionally, if Applicant wishes to submit an alternate source of water for the project/authorization, see Section 3, Page 3 for Bed and Banks Authorizations (Alternate sources may include groundwater, imported water, contract water or other sources).

Additional Documents and Worksheets may be required (see within).

2. Amendments to Water Rights. TWC § 11.122 (Instructions, Page. 12)

This section should be completed if Applicant owns an existing water right and Applicant requests to amend the water right. If Applicant is not currently the Owner of Record in the TCEQ Records, Applicant must submit a Change of Ownership Application (TCEQ-10204) prior to submitting the amendment Application or provide consent from the current owner to make the requested amendment. See instructions page. 6.

Water Right (Certificate or Permit) number you are requesting to amend: 12-3563A

Applicant requests to sever and combine existing water rights from one or more Permits or Certificates into another Permit or Certificate? Y / N_N (if yes, complete chart below):

List of water rights to sever	Combine into this ONE water right

a. Applicant requests an amendment to an existing water right to increase the amount of the appropriation of State Water (diversion and/or impoundment)? Y / N_{NO}

If yes, application is a new appropriation for the increased amount, complete **Section 1 of this Report (PAGE. 1) regarding New or Additional Appropriations of State Water**.

b. Applicant requests to amend existing Term authorization to extend the term or make the water right permanent (remove conditions restricting water right to a term of years)? Y / N_{NO}

If yes, application is a new appropriation for the entire amount, complete **Section 1 of this Report (PAGE. 1) regarding New or Additional Appropriations of State Water.**

- c. Applicant requests an amendment to change the purpose or place of use or to add an additional purpose or place of use to an existing Permit or Certificate? Y/N $_{Yes}$ If yes, submit:
 - Worksheet 1.0 Quantity, Purpose, and Place of Use Information Worksheet
 - Worksheet 1.2 Notice: "Marshall Criteria"
- d. Applicant requests to change: diversion point(s); or reach(es); or diversion rate? Y / N Yes

If yes, submit: **Worksheet 3.0 - Diversion Point Information Worksheet** (submit one worksheet for each diversion point or one worksheet for the upstream limit and one worksheet for the downstream limit of each diversion reach)

e. Applicant requests amendment to add or modify an impoundment, reservoir, or dam? Y / N No

If yes, submit: **Worksheet 2.0 - Impoundment/Dam Information Worksheet** (submit one worksheet for each impoundment or reservoir)

- f. Other Applicant requests to change any provision of an authorization not mentioned above? Y / N No If yes, call the Water Availability Division at (512) 239-4691 to discuss. Additionally, all amendments require:
 - Worksheet 8.0 Calculation of Fees; and Fees calculated see instructions Page.34
 - Maps See instructions Page. 15.
 - Additional Documents and Worksheets may be required (see within).

3. Bed and Banks. TWC § 11.042 (Instructions, Page 13) N/A

a. Pursuant to contract, Applicant requests authorization to convey, stored or conserved water to the place of use or diversion point of purchaser(s) using the bed and banks of a watercourse? TWC § 11.042(a). Y/N

If yes, submit a signed copy of the Water Supply Contract pursuant to 30 TAC §§ 295.101 and 297.101. Further, if the underlying Permit or Authorization upon which the Contract is based does not authorize Purchaser's requested Quantity, Purpose or Place of Use, or Purchaser's diversion point(s), then either:

- 1. Purchaser must submit the worksheets required under Section 1 above with the Contract Water identified as an alternate source; or
- 2. Seller must amend its underlying water right under Section 2.
- b. Applicant requests to convey water imported into the state from a source located wholly outside the state using the bed and banks of a watercourse? TWC § 11.042(a-1). Y / N

If yes, submit: worksheets 1.0, 2.0, 3.0, 4.0, 5.0, 7.0, 8.0, Maps and fees from the list below.

c. Applicant requests to convey Applicant's own return flows derived from privately owned groundwater using the bed and banks of a watercourse? TWC § 11.042(b). Y / N

If yes, submit: worksheets 1.0, 2.0, 3.0, 4.0, 5.0, 7.0, 8.0, Maps, and fees from the list below.

d. Applicant requests to convey Applicant's own return flows derived from surface water using the bed and banks of a watercourse? TWC § 11.042(c). Y / N

If yes, submit: worksheets 1.0, 2.0, 3.0, 4.0, 5.0, 6.0, 7.0, 8.0, Maps, and fees from the list below.

*Please note, if Applicant requests the reuse of return flows belonging to others, the Applicant will need to submit the worksheets and documents under Section 1 above, as the application will be treated as a new appropriation subject to termination upon direct or indirect reuse by the return flow discharger/owner.

e. Applicant requests to convey water from any other source, other than (a)-(d) above, using the bed and banks of a watercourse? TWC § 11.042(c). Y / N

If yes, submit: worksheets 1.0, 2.0, 3.0, 4.0, 5.0, 7.0, 8.0, Maps, and fees from the list below. Worksheets and information:

- Worksheet 1.0 Quantity, Purpose, and Place of Use Information Worksheet
- Worksheet 2.0 Impoundment/Dam Information Worksheet (submit one worksheet for each impoundment or reservoir owned by the applicant through which water will be conveyed or diverted)
- **Worksheet 3.0 Diversion Point Information Worksheet** (submit one worksheet for the downstream limit of each diversion reach for the proposed conveyances)
- Worksheet 4.0 Discharge Information Worksheet (for each discharge point)
- Worksheet 5.0 Environmental Information Worksheet
- Worksheet 6.0 Water Conservation Information Worksheet
- Worksheet 7.0 Accounting Plan Information Worksheet
- Worksheet 8.0 Calculation of Fees; and Fees calculated see instructions Page. 34
- Maps See instructions Page. 15.
- Additional Documents and Worksheets may be required (see within).

4. General Information, Response Required for all Water Right Applications (Instructions, Page 15)

a. Provide information describing how this application addresses a water supply need in a manner that is consistent with the state water plan or the applicable approved regional water plan for any area in which the proposed appropriation is located or, in the alternative, describe conditions that warrant a waiver of this requirement (not required for applications to use groundwater-based return flows). Include citations or page numbers for the State and Regional Water Plans, if applicable. Provide the information in the space below or submit a supplemental sheet entitled "Addendum Regarding the State and Regional Water Plans":

page numbers for the State and Regional Water Plans, if applicable. Provide the Information in the space below or submit a supplemental sheet entitled "Addendu Regarding the State and Regional Water Plans":				
The state and regional water plans generally do not address every possible change in				
individual water rights. The application is consistent with the 2021 Region G Water				
Plan and the 2017 State Water Plan because there is nothing in the plans that conflict				
the application.				

- b. Did the Applicant perform its own Water Availability Analysis? Y / N No

 If the Applicant performed its own Water Availability Analysis, provide electronic copies of any modeling files and reports.
- C. Does the application include required Maps? (Instructions Page. 15) Y / N_{Yes}

Map-Attachment A

WORKSHEET 1.0 Quantity, Purpose and Place of Use

1. New Authorizations (Instructions, Page. 16) N/A

Submit the following information regarding quantity, purpose and place of use for requests for new or additional appropriations of State Water or Bed and Banks authorizations:

Quantity (acre- feet) (Include losses for Bed and Banks)	State Water Source (River Basin) or Alternate Source *each alternate source (and new appropriation based on return flows of others) also requires completion of Worksheet 4.0	Purpose(s) of Use	Place(s) of Use *requests to move state water out of basin also require completion of Worksheet 1.1 Interbasin Transfer

_____Total amount of water (in acre-feet) to be used annually (*include losses for Bed and Banks applications*)

If the Purpose of Use is Agricultural/Irrigation for any amount of water, provide:

1	l. Ì	Location	Information	Regarding	the l	Lands t	o be	Irrig	ated	l

all of or part of a larger tract(s) which	acres in any one year. This acreage is s described in a supplement attached to this acres inCounty, TX.
, Abstract No	theOriginal Survey No.
with the recording information from Applicant's name must match deeds.	ble instrument describing the overall tract(s) n the county records must be submitted. cowner of the lands to be irrigated, Applicant
	consent or other documentation supporting

Water Rights for Irrigation may be appurtenant to the land irrigated and convey with the land unless reserved in the conveyance. 30 TAC § 297.81.

2. Amendments - Purpose or Place of Use (Instructions, Page. 12)

a. Complete this section for each requested amendment changing, adding, or removing Purpose(s) or Place(s) of Use, complete the following:

Quantity (acre- feet)	Existing Purpose(s) of Use	Proposed Purpose(s) of Use*	Existing Place(s) of Use	Proposed Place(s) of Use**
150 Acre Feet	Agricultural & Livestock	Agricultural & Livestock	Comanche County, Texas	2,097.121 acres in Comanche County, Texas

^{*}If the request is to add additional purpose(s) of use, include the existing and new purposes of use under "Proposed Purpose(s) of Use."

Changes to the purpose of use in the Rio Grande Basin may require conversion. 30 TAC § 303.43.

- b. For any request which adds Agricultural purpose of use or changes the place of use for Agricultural rights, provide the following location information regarding the lands to be irrigated:
 i) Applicant proposes to irrigate a total of 2.097.121 __acres in any one year. This acreage is all of or part of a larger tract(s) which is described in a supplement attached to this application and contains a total of 2.097.121 __acres in Comanche
 - County, TX.

 ii) Location of land to be irrigated: In the See Attachment B Original Survey No. Abstract No.

A copy of the deed(s) describing the overall tract(s) with the recording information from the county records must be submitted. Applicant's name must match deeds. If the Applicant is not currently the sole owner of the lands to be irrigated, Applicant must submit documentation evidencing consent or other legal right for Applicant to use the land described. Attachment C

Water Rights for Irrigation may be appurtenant to the land irrigated and convey with the land unless reserved in the conveyance. 30 TAC § 297.81.

- c. Submit Worksheet 1.1, Interbasin Transfers, for any request to change the place of use which moves State Water to another river basin.
- d. See Worksheet 1.2, Marshall Criteria, and submit if required. Attachment D
- e. See Worksheet 6.0, Water Conservation/Drought Contingency, and submit if required.

 Attachment E

^{**}If the request is to add additional place(s) of use, include the existing and new places of use under "Proposed Place(s) of Use."

WORKSHEET 1.1 INTERBASIN TRANSFERS, TWC § 11.085

N/A

Submit this worksheet for an application for a new or amended water right which requests to transfer State Water from its river basin of origin to use in a different river basin. A river basin is defined and designated by the Texas Water Development Board by rule pursuant to TWC § 16.051.

Applicant requests to transfer State Water to another river basin within the State? Y / N

1.	Interbasin Transfer Request (Instructions, Page. 20)
	a. Provide the Basin of Origin
	b. Provide the quantity of water to be transferred (acre-feet)
	c. Provide the Basin(s) and count(y/ies) where use will occur in the space below:

2. Exemptions (Instructions, Page. 20), TWC § 11.085(v)

Certain interbasin transfers are exempt from further requirements. Answer the following:

- a. The proposed transfer, which in combination with any existing transfers, totals less than 3,000 acre-feet of water per annum from the same water right. **Y/N**
- b. The proposed transfer is from a basin to an adjoining coastal basin? Y/N
- c. The proposed transfer from the part of the geographic area of a county or municipality, or the part of the retail service area of a retail public utility as defined by Section 13.002, that is within the basin of origin for use in that part of the geographic area of the county or municipality, or that contiguous part of the retail service area of the utility, not within the basin of origin? Y/N
- d. The proposed transfer is for water that is imported from a source located wholly outside the boundaries of Texas, except water that is imported from a source located in the United Mexican States? Y/N

3. Interbasin Transfer Requirements (Instructions, Page. 20)

For each Interbasin Transfer request that is not exempt under any of the exemptions listed above Section 2, provide the following information in a supplemental attachment titled "Addendum to Worksheet 1.1, Interbasin Transfer":

- a. the contract price of the water to be transferred (if applicable) (also include a copy of the contract or adopted rate for contract water);
- b. a statement of each general category of proposed use of the water to be transferred and a detailed description of the proposed uses and users under each category;
- c. the cost of diverting, conveying, distributing, and supplying the water to, and treating the water for, the proposed users (example expert plans and/or reports documents may be provided to show the cost);

- d. describe the need for the water in the basin of origin and in the proposed receiving basin based on the period for which the water supply is requested, but not to exceed 50 years (the need can be identified in the most recently approved regional water plans. The state and regional water plans are available for download at this website: (http://www.twdb.texas.gov/waterplanning/swp/index.asp);
- e. address the factors identified in the applicable most recently approved regional water plans which address the following:
 - (i) the availability of feasible and practicable alternative supplies in the receiving basin to the water proposed for transfer;
 - (ii) the amount and purposes of use in the receiving basin for which water is needed;
 - (iii) proposed methods and efforts by the receiving basin to avoid waste and implement water conservation and drought contingency measures;
 - (iv) proposed methods and efforts by the receiving basin to put the water proposed for transfer to beneficial use;
 - (v) the projected economic impact that is reasonably expected to occur in each basin as a result of the transfer; and
 - (vi) the projected impacts of the proposed transfer that are reasonably expected to occur on existing water rights, instream uses, water quality, aquatic and riparian habitat, and bays and estuaries that must be assessed under Sections 11.147, 11.150, and 11.152 in each basin (*if applicable*). If the water sought to be transferred is currently authorized to be used under an existing permit, certified filing, or certificate of adjudication, such impacts shall only be considered in relation to that portion of the permit, certified filing, or certificate of adjudication proposed for transfer and shall be based on historical uses of the permit, certified filing, or certificate of adjudication for which amendment is sought;
- (f) proposed mitigation or compensation, if any, to the basin of origin by the applicant; and
- (g) the continued need to use the water for the purposes authorized under the existing Permit, Certified Filing, or Certificate of Adjudication, if an amendment to an existing water right is sought.

WORKSHEET 1.2 NOTICE. "THE MARSHALL CRITERIA"

This worksheet assists the Commission in determining notice required for certain **amendments** that do not already have a specific notice requirement in a rule for that type of amendment, and *that do not change the amount of water to be taken or the diversion rate.* The worksheet provides information that Applicant **is required** to submit for such amendments which include changes in use, changes in place of use, or other non-substantive changes in a water right (such as certain amendments to special conditions or changes to off-channel storage). These criteria address whether the proposed amendment will impact other water right holders or the onstream environment beyond and irrespective of the fact that the water right can be used to its full authorized amount.

This worksheet is **not required for Applications in the Rio Grande Basin** requesting changes in the purpose of use, rate of diversion, point of diversion, and place of use for water rights held in and transferred within and between the mainstems of the Lower Rio Grande, Middle Rio Grande, and Amistad Reservoir. See 30 TAC § 303.42.

This worksheet is **not required for amendments which are only changing or adding diversion points, or request only a bed and banks authorization or an IBT authorization**. However, Applicants may wish to submit the Marshall Criteria to ensure that the administrative record includes information supporting each of these criteria

1. The "Marshall Criteria" (Instructions, Page. 21)

Submit responses on a supplemental attachment titled "Marshall Criteria" in a manner that conforms to the paragraphs (a) – (g) below: $Attachment\ D$

- a. <u>Administrative Requirements and Fees.</u> Confirm whether application meets the administrative requirements for an amendment to a water use permit pursuant to TWC Chapter 11 and Title 30 Texas Administrative Code (TAC) Chapters 281, 295, and 297. An amendment application should include, but is not limited to, a sworn application, maps, completed conservation plan, fees, etc.
- b. <u>Beneficial Use.</u> Discuss how proposed amendment is a beneficial use of the water as defined in TWC § 11.002 and listed in TWC § 11.023. Identify the specific proposed use of the water (e.g., road construction, hydrostatic testing, etc.) for which the amendment is requested.
- c. <u>Public Welfare</u>. Explain how proposed amendment is not detrimental to the public welfare. Consider any public welfare matters that might be relevant to a decision on the application. Examples could include concerns related to the well-being of humans and the environment.
- d. <u>Groundwater Effects.</u> Discuss effects of proposed amendment on groundwater or groundwater recharge.

- e. <u>State Water Plan.</u> Describe how proposed amendment addresses a water supply need in a manner that is consistent with the state water plan or the applicable approved regional water plan for any area in which the proposed appropriation is located or, in the alternative, describe conditions that warrant a waiver of this requirement. The state and regional water plans are available for download at: http://www.twdb.texas.gov/waterplanning/swp/index.asp.
- f. <u>Waste Avoidance</u>. Provide evidence that reasonable diligence will be used to avoid waste and achieve water conservation as defined in TWC § 11.002. Examples of evidence could include, but are not limited to, a water conservation plan or, if required, a drought contingency plan, meeting the requirements of 30 TAC Chapter 288.
- g. <u>Impacts on Water Rights or On-stream Environment</u>. Explain how proposed amendment will not impact other water right holders or the on-stream environment beyond and irrespective of the fact that the water right can be used to its full authorized amount.

WORKSHEET 2.0 Impoundment/Dam Information

N/A

This worksheet **is required** for any impoundment, reservoir and/or dam. Submit an additional Worksheet 2.0 for each impoundment or reservoir requested in this application.

If there is more than one structure, the numbering/naming of structures should be consistent throughout the application and on any supplemental documents (e.g. maps).

1.	Storage Information (Instructions, Page. 21)
a.	Official USGS name of reservoir, if applicable:
b.	Provide amount of water (in acre-feet) impounded by structure at normal maximum operating level:
c.	The impoundment is on-channel or off-channel (mark one)
	 Applicant has verified on-channel or off-channel determination by contacting Surface Water Availability Team at (512) 239-4691? Y / N
	2. If on-channel, will the structure have the ability to pass all State Water inflows that Applicant does not have authorization to impound? Y / N $$
d.	Is the impoundment structure already constructed? $\ Y\ /\ N$
	i. For already constructed on-channel structures:
	1. Date of Construction:
	 Was it constructed to be an exempt structure under TWC § 11.142? Y/N a. If Yes, is Applicant requesting to proceed under TWC § 11.143? Y/N b. If No, has the structure been issued a notice of violation by TCEQ? Y/N
	3. Is it a U.S. Natural Resources Conservation Service (NRCS) (formerly Soil Conservation Service (SCS)) floodwater-retarding structure? Y/N a. If yes, provide the Site Noand watershed project name; b. Authorization to close "ports" in the service spillway requested? Y/N
	ii. For any proposed new structures or modifications to structures:
	 Applicant must contact TCEQ Dam Safety Section at (512) 239-0326, prior to submitting an Application. Applicant has contacted the TCEQ Dam Safety Section regarding the submission requirements of 30 TAC, Ch. 299? Y/N Provide the date and the name of the Staff Person
	 As a result of Applicant's consultation with the TCEQ Dam Safety Section, TCEQ has confirmed that: a. No additional dam safety documents required with the Application. Y / N b. Plans (with engineer's seal) for the structure required. Y / N c. Engineer's signed and sealed hazard classification required. Y / N d. Engineer's statement that structure complies with 30 TAC, Ch. 299 Rules required. Y / N

- 3. Applicants **shall** give notice by certified mail to each member of the governing body of each county and municipality in which the reservoir, or any part of the reservoir to be constructed, will be located. (30 TAC § 295.42). Applicant must submit a copy of all the notices and certified mailing cards with this Application. Notices and cards are included? Y/N
- iii. Additional information required for **on-channel** storage:
 - 1. Surface area (in acres) of on-channel reservoir at normal maximum operating level:______.
 - Based on the Application information provided, Staff will calculate the drainage area above the on-channel dam or reservoir. If Applicant wishes to also calculate the drainage area they may do so at their option.
 Applicant has calculated the drainage area. Y/N
 If yes, the drainage area is ______ sq. miles.
 (If assistance is needed, call the Surface Water Availability Team prior to submitting the application, (512) 239-4691).

2.	Structure	Location	(Instructions,	Page.	23)
----	-----------	----------	----------------	-------	-----

a.	On Watercourse (if	on-channel) (USGS name):	
b.	Zip Code:		
с.	In the No	Original Survey No.	, Abstract inty, Texas.
	* A copy of the describing submitted describing in the contract of the contrac	eed(s) with the recording informations in the tract(s) that include the	rmation from the county records must be the structure and all lands to be
	or will be built ar	nd sole owner of all lands to be videncing consent or other doc	ner of the land on which the structure is be inundated, Applicant must submit ocumentation supporting Applicant's
d.	A point on the cer (off-channel) is:	nterline of the dam (on-channel)	el) or anywhere within the impoundment
	Latitude	^N, Longitude	°W.
	*Provide Latitude places	and Longitude coordinates in	n decimal degrees to at least six decimal
di.		od used to calculate the location):	on (examples: Handheld GPS Device, GIS,

dii. Map submitted which clearly identifies the Impoundment, dam (where applicable), and the lands to be inundated. See instructions Page. 15. Y / N

WORKSHEET 3.0 DIVERSION POINT (OR DIVERSION REACH) INFORMATION

This worksheet **is required** for each diversion point or diversion reach. Submit one Worksheet 3.0 for **each** diversion point and two Worksheets for **each** diversion reach (one for the upstream limit and one for the downstream limit of each diversion reach).

The numbering of any points or reach limits should be consistent throughout the application and on supplemental documents (e.g. maps).

1.	Diver	sion Information (Instructions, Page. 2	4)
a.	This Wo	orksheet is to add new (select 1 of 3 below):	
	2. ×	Diversion Point No. Diversion Reach No.1 Downstream Limit of Diversion Reach No	
b.		m Rate of Diversion for this new point 4.0 gpm (gallons per minute)	cfs (cubic feet per second)
с.	If yes, s	is point share a diversion rate with other points? ubmit Maximum Combined Rate of Diversion for a general gen	Y / N <mark>Yes</mark> Il
d.	For ame	endments, is Applicant seeking to increase combin	ed diversion rate? Y/NNo
e.	complet	acrease in diversion rate is considered a new appropriation of Section 1, New or Additional Appropriation of $$ the appropriate box to indicate diversion location	of State Water.
_	diversion	on location is existing or proposed):	
	Check one		Write: Existing or Proposed
	X	Directly from stream	Proposed
		From an on-channel reservoir	
		From a stream to an on-channel reservoir	
		Other method (explain fully, use additional sheets if necessary)	
f.	above draina Applic If yes, t	on the Application information provided, Staff will the diversion point (or reach limit). If Applicant we ge area, you may do so at their option. ant has calculated the drainage area. Y / N No he drainage area is sq. miles. tance is needed, call the Surface Water Availability ing application)	rishes to also calculate the

Diversion Location (Instructions, Page 25) 2. a. On watercourse (USGS name): Leon River; Brazos River Basin b. Zip Code: 76455 c. Location of point: In the T. Nunn Original Survey No. _____, Abstract No. 733 Comanche County, Texas. A copy of the deed(s) with the recording information from the county records must be submitted describing tract(s) that include the diversion structure. For diversion reaches, the Commission cannot grant an Applicant access to property that the Applicant does not own or have consent or a legal right to access, the Applicant will be required to provide deeds, or consent, or other documents supporting a legal right to use the specific points when specific diversion points within the reach are utilized. Other documents may include, but are not limited to: a recorded easement, a land lease, a contract, or a citation to the Applicant's right to exercise eminent domain to acquire access. Attachment C d. Point is at: °N, Longitude 88.305272 °W. Latitude 31.849004 Provide Latitude and Longitude coordinates in decimal degrees to at least six decimal places e. Indicate the method used to calculate the location (examples: Handheld GPS Device, GIS, Mapping Program): Texas TOPO Mapping Software f. Map submitted must clearly identify each diversion point and/or reach. See instructions

g. If the Plan of Diversion is complicated and not readily discernable from looking at the

map, attach additional sheets that fully explain the plan of diversion.

Page. 38.

N/A

Attachment A

WORKSHEET 3.0 DIVERSION POINT (OR DIVERSION REACH) INFORMATION

This worksheet **is required** for each diversion point or diversion reach. Submit one Worksheet 3.0 for **each** diversion point and two Worksheets for **each** diversion reach (one for the upstream limit and one for the downstream limit of each diversion reach).

The numbering of any points or reach limits should be consistent throughout the application and on supplemental documents (e.g. maps).

1.	Diver	sion Information (Instructions, Page. 2	4)
a.	This W	orksheet is to add new (select 1 of 3 below):	
	2	Diversion Point No. Upstream Limit of Diversion Reach No. Downstream Limit of Diversion Reach No	. <u>1</u>
b.		ım Rate of Diversion for this new point 4.0 gpm (gallons per minute)	_ cfs (cubic feet per second)
c.	If yes, s	his point share a diversion rate with other points? Submit Maximum Combined Rate of Diversion for a reaches 4.0 cfs or 1795 gpm	
d.		endments, is Applicant seeking to increase combin acrease in diversion rate is considered a new approp	
		tion of Section 1, New or Additional Appropriation of	
e.		√) the appropriate box to indicate diversion location location location is existing or proposed):	on and indicate whether the
	Check one		Write: Existing or Proposed
	X	Directly from stream	Proposed
		From an on-channel reservoir	
		From a stream to an on-channel reservoir	
		Other method (explain fully, use additional sheets if necessary)	
f.	above draina	on the Application information provided, Staff will the diversion point (or reach limit). If Applicant we ge area, you may do so at their option. ant has calculated the drainage area. Y / N No	

2. Diversion Location (Instructions, Page 25) a. On watercourse (USGS name): Leon River; Brazos River Basin b. Zip Code: <u>76455</u> c. Location of point: In the J. Nunn Original Survey No. ______, Abstract No. 732 Comanche County, Texas. A copy of the deed(s) with the recording information from the county records must be submitted describing tract(s) that include the diversion structure. For diversion reaches, the Commission cannot grant an Applicant access to property that the Applicant does not own or have consent or a legal right to access, the Applicant will be required to provide deeds, or consent, or other documents supporting a legal right to use the specific points when specific diversion points within the reach are utilized. Other documents may include, but are not limited to: a recorded easement, a land lease, a contract, or a citation to the Applicant's right to exercise eminent domain to acquire access. Attachment C d. Point is at: Latitude 31.844657 °N, Longitude 98.289089 "W. Provide Latitude and Longitude coordinates in decimal degrees to at least six decimal places e. Indicate the method used to calculate the location (examples: Handheld GPS Device, GIS, Mapping Program): Texas TOPO Mapping Software f. Map submitted must clearly identify each diversion point and/or reach. See instructions Page. 38. Attachment A g. If the Plan of Diversion is complicated and not readily discernable from looking at the map, attach additional sheets that fully explain the plan of diversion. N/A

WORKSHEET 3.0 DIVERSION POINT (OR DIVERSION REACH) INFORMATION

This worksheet **is required** for each diversion point or diversion reach. Submit one Worksheet 3.0 for **each** diversion point and two Worksheets for **each** diversion reach (one for the upstream limit and one for the downstream limit of each diversion reach).

The numbering of any points or reach limits should be consistent throughout the application and on supplemental documents (e.g. maps).

1.	Diver	sion Information (Instructions, Page. 2	4)
a.	This Wo	orksheet is to add new (select 1 of 3 below):	
	2. ×	Diversion Point No. Upstream Limit of Diversion Reach No.2 Downstream Limit of Diversion Reach No	ı .
b.		ım Rate of Diversion for this new point 4.0 gpm (gallons per minute)	_ cfs (cubic feet per second)
c.	If yes, s	is point share a diversion rate with other points? ubmit Maximum Combined Rate of Diversion for a cfs or 1795 gpm	
d.	For ame	endments, is Applicant seeking to increase combin	ed diversion rate? Y/NNo
		ncrease in diversion rate is considered a new approption of Section 1, New or Additional Appropriation o	
е.	Check (v) the appropriate box to indicate diversion location location location is existing or proposed):	on and indicate whether the
е.	diversion Check	√) the appropriate box to indicate diversion location location location is existing or proposed):	on and indicate whether the Write: Existing or Proposed
е.	diversio	v) the appropriate box to indicate diversion location location location is existing or proposed): Directly from stream	
е.	diversion Check one	on location is existing or proposed):	Write: Existing or Proposed
е.	diversion Check one	on location is existing or proposed): Directly from stream	Write: Existing or Proposed
е.	diversion Check one	Directly from stream From an on-channel reservoir	Write: Existing or Proposed

2. **Diversion Location (Instructions, Page 25)** a. On watercourse (USGS name): Leon River; Brazos River Basin b. Zip Code: 76446 c. Location of point: In the H. McCaleb Original Survey No. ______, Abstract No. 666 County, Texas. A copy of the deed(s) with the recording information from the county records must be submitted describing tract(s) that include the diversion structure. For diversion reaches, the Commission cannot grant an Applicant access to property that the Applicant does not own or have consent or a legal right to access, the Applicant will be required to provide deeds, or consent, or other documents supporting a legal right to use the specific points when specific diversion points within the reach are utilized. Other documents may include, but are not limited to: a recorded easement, a land lease, a contract, or a citation to the Applicant's right to exercise eminent domain to acquire access. d. Point is at: °N, Longitude 98.322503 °W. Latitude 31.857906 Provide Latitude and Longitude coordinates in decimal degrees to at least six decimal places e. Indicate the method used to calculate the location (examples: Handheld GPS Device, GIS, Mapping Program); Texas TOPO Mapping Software f. Map submitted must clearly identify each diversion point and/or reach. See instructions Page. 38. Attachment A

N/A

WORKSHEET 3.0 DIVERSION POINT (OR DIVERSION REACH) INFORMATION

This worksheet **is required** for each diversion point or diversion reach. Submit one Worksheet 3.0 for **each** diversion point and two Worksheets for **each** diversion reach (one for the upstream limit and one for the downstream limit of each diversion reach).

The numbering of any points or reach limits should be consistent throughout the application and on supplemental documents (e.g. maps).

1.	Diver	sion Information (Instructions, Page. 2	4)
a.	This Wo	orksheet is to add new (select 1 of 3 below):	
	2	Diversion Point No. Upstream Limit of Diversion Reach No. Downstream Limit of Diversion Reach No	. 2
b.		m Rate of Diversion for this new point gpm (gallons per minute)	cfs (cubic feet per second)
c.	If yes, s	is point share a diversion rate with other points? submit Maximum Combined Rate of Diversion for a creaches 4.0 cfs or 1795 gpm	
d.	** An ir	endments, is Applicant seeking to increase combinaterease in diversion rate is considered a new approption of Section 1, New or Additional Appropriation of	oriation and would require
e.) the appropriate box to indicate diversion location location is existing or proposed):	n and indicate whether the
	Check one		Write: Existing or Proposed
	X		
	^	Directly from stream	Proposed
		Directly from stream From an on-channel reservoir	Proposed
		,	Proposed
		From an on-channel reservoir	Proposed

2. Diversion Location (Instructions, Page 25) a. On watercourse (USGS name): Leon River; Brazos River Basin b. Zip Code: 76455 c. Location of point: In the ______, Abstract ____County, Texas. No. 733 Comanche A copy of the deed(s) with the recording information from the county records must be submitted describing tract(s) that include the diversion structure. For diversion reaches, the Commission cannot grant an Applicant access to property that the Applicant does not own or have consent or a legal right to access, the Applicant will be required to provide deeds, or consent, or other documents supporting a legal right to use the specific points when specific diversion points within the reach are utilized. Other documents may include, but are not limited to: a recorded easement, a land lease, a contract, or a citation to the Applicant's right to exercise eminent domain to acquire access. Attachment C d. Point is at: N, Longitude -98.312083 °W. Provide Latitude and Longitude coordinates in decimal degrees to at least six decimal places e. Indicate the method used to calculate the location (examples: Handheld GPS Device, GIS, Mapping Program): Texas TOPO Mapping Software f. Map submitted must clearly identify each diversion point and/or reach. See instructions Page. 38. Attachment A

g. If the Plan of Diversion is complicated and not readily discernable from looking at the

map, attach additional sheets that fully explain the plan of diversion.

WORKSHEET 4.0 DISCHARGE INFORMATION

N/A

This worksheet required for any requested authorization to discharge water into a State Watercourse for conveyance and later withdrawal or in-place use. Worksheet 4.1 is also required for each Discharge point location requested. **Instructions Page. 26.** *Applicant is responsible for obtaining any separate water quality authorizations which may be required and for insuring compliance with TWC*, Chapter 26 or any other applicable law.

a.	The purpose of use for the water being discharged will be							
b.	. Provide the amount of water that will be lost to transportation, evaporation, seepage, channel or other associated carriage losses% and explain the method of calculation:							
	Is the source of the discharged water return flows? $ Y / N $ If yes, provide the following information:							
	1. The TPDES Permit Number(s)(attach a copy of the current TPDES permit(s))							
	2. Applicant is the owner/holder of each TPDES permit listed above? Y / N $$							
su ap	EASE NOTE: If Applicant is not the discharger of the return flows, the application should be bmitted under Section 1, New or Additional Appropriation of State Water, as a request for a new opropriation of state water. If Applicant is the discharger, then the application should be bmitted under Section 3, Bed and Banks.							
	3. Monthly WWTP discharge data for the past 5 years in electronic format. (Attach and label as "Supplement to Worksheet 4.0").							
	4. The percentage of return flows from groundwater, surface water?							
	5. If any percentage is surface water, provide the base water right number(s)							
С,	Is the source of the water being discharged groundwater? Y / N $$ If yes, provide the following information:							
	1. Source aquifer(s) from which water will be pumped:							
	 Any 24 hour pump test for the well if one has been conducted. If the well has not been constructed, provide production information for wells in the same aquifer in the area of the application. See http://www.twdb.texas.gov/groundwater/data/gwdbrpt.asp. Additionally, provide well numbers or identifiers							
	3. Indicate how the groundwater will be conveyed to the stream or reservoir.							
	4. A copy of the groundwater well permit if it is located in a Groundwater Conservation District (GCD) or evidence that a groundwater well permit is not required.							
ci.	Is the source of the water being discharged a surface water supply contract? Y / N If yes, provide the signed contract(s).							
cii.	Identify any other source of the water							

Page 15 of 23

WORKSHEET 4.1 DISCHARGE POINT INFORMATION

N/A

This worksheet is required for **each** discharge point. Submit one Worksheet 4.1 for each discharge point. If there is more than one discharge point, the numbering of the points should be consistent throughout the application and on any supplemental documents (e.g. maps). **Instructions, Page 27.**

For water discharged at this location provide:

a.	The amount of water that will be discharged at this point isacre-feet per year. The discharged amount should include the amount needed for use and to compensate for any losses.							
b.	Water will be discharged at this point at a maximum rate ofcfs orgpm.							
c.	Name of Watercourse as shown on Official USGS maps:							
	Zip Code:							
f.	Location of point: In theOriginal Survey No, Abstract No, County, Texas.							
g.	Point is at:							
	Latitude°N, Longitude°W.							
	*Provide Latitude and Longitude coordinates in decimal degrees to at least six decimal places							
h.	Indicate the method used to calculate the discharge point location (examples: Handheld GPS Device, GIS, Mapping Program):							
Ma	Map submitted must clearly identify each discharge point. See instructions Page. 15.							

WORKSHEET 5.0 ENVIRONMENTAL INFORMATION

This worksheet is required for new appropriations of water in the Canadian, Red, Sulphur, and Cypress Creek Basins. The worksheet is also required in all basins for: requests to change a diversion point, applications using an alternate source of water, and bed and banks applications. **Instructions, Page 28.**

1. New Appropriations of Water (Canadian, Red, Sulphur, and Cypress Creek Basins only) and Changes in Diversion Point(s)

Description of the Water Body at each Diversion Point or Dam Location. (Provide an Environmental Information Sheet for each location), Diversion Reach #1 & #2 are identicalthis
a. Identify the appropriate description of the water body. worksheet covers both reaches.
■ Stream
□ Reservoir
Average depth of the entire water body, in feet: $\frac{50'}{}$
□ Other, specify:
b. Flow characteristics
If a stream, was checked above, provide the following. For new diversion locations, check one of the following that best characterize the area downstream of the diversion (check one).
☐ Intermittent - dry for at least one week during most years
■ Intermittent with Perennial Pools - enduring pools
☐ Perennial – normally flowing
Check the method used to characterize the area downstream of the new diversion location.
□ USGS flow records
☐ Historical observation by adjacent landowners
■ Personal observation
□ Other, specify:
c. Waterbody aesthetics
Check one of the following that best describes the aesthetics of the stream segments

affected by the application and the area surrounding those stream segments.

	 Wilderness: outstanding natural beauty; usually wooded or unpastured area; water clarity exceptional
	■ Natural Area: trees and/or native vegetation common; some development evident (from fields, pastures, dwellings); water clarity discolored
	☐ Common Setting: not offensive; developed but uncluttered; water may be colored or turbid
	\square Offensive: stream does not enhance aesthetics; cluttered; highly developed; dumping areas; water discolored
d. Wa	terbody Recreational Uses
	Are there any known recreational uses of the stream segments affected by the application?
	☐ Primary contact recreation (swimming or direct contact with water)
	■ Secondary contact recreation (fishing, canoeing, or limited contact with water)
	□ Non-contact recreation
	Submit the following information in a Supplemental Attachment, labeled Addendum to Worksheet 5.0: Attachment F

- 1. Photographs of the stream at the diversion point or dam location. Photographs should be in color and show the proposed point or reservoir and upstream and downstream views of the stream, including riparian vegetation along the banks. Include a description of each photograph and reference the photograph to the map submitted with the application indicating the location of the photograph and the direction of the shot.
- 2. Measures the applicant will take to avoid impingement and entrainment of aquatic organisms (ex. Screens on the new diversion structure). 1/4" mesh screens will be utilized on all diversion pipes used by the applicant.
- 3. If the application includes a proposed reservoir, also include:
 - i. A brief description of the area that will be inundated by the reservoir.
 - If a United States Army Corps of Engineers (USACE) 404 permit is ii. required, provide the project number and USACE project manager.
 - A description of how any impacts to wetland habitat, if any, will be iii. mitigated if the reservoir is greater than 5.000 acre-feet.

2. Alternate Sources of Water and/or Bed and Banks Applications

For all bed and banks applications:

Attachment F

Indicate the measures the applicant will take to avoid impingement and a. entrainment of aquatic organisms (ex. Screens on the new diversion structure).

	b. An assessment of the adequacy of the quantity and quality of flows remaining afte the proposed diversion to meet instream uses and bay and estuary freshwater inflow requirements.								
If the alternat	If the alternate source is treated return flows, provide the TPDES permit number								
If groundwate into a waterco	If groundwater is the alternate source, or groundwater or other surface water will be discharged into a watercourse provide:								
	a. Reasonably current water chemistry information including but not limited to the following parameters in the table below. Additional parameters may be requested if there is a specific water quality concern associated with the aquifer from which water is withdrawn. If data for onsite wells are unavailable; historical data collected from similar sized wells drawing water from the same aquifer may be provided. However, onsite data may still be required when it becomes available. Provide the well number or well identifier. Complete the information below for each well and provide the Well Number or identifier.								
Parameter	Average Conc.	Max Conc.	No. of Samples	Sample Type	Sample Date/Time				
Sulfate, mg/l									
Chloride, mg/L									
Total Dissolved Solids, mg/L	Total Dissolved								
	pH, standard units								
Temperature degrees Celsius	Temperature*, degrees								
* Temperature	* Temperature must be measured onsite at the time the groundwater sample is collected.								

b.	If groundwate	r will be used	, provide the d	epth of the well	 and the nam	(
of :	the aquifer from	which water:	is withdrawn _			

WORKSHEET 6.0 Water Conservation/Drought Contingency Plans

This form is intended to assist applicants in determining whether a Water Conservation Plan and/or Drought Contingency Plans is required and to specify the requirements for plans. **Instructions, Page 31.**

The TCEQ has developed guidance and model plans to help applicants prepare plans. Applicants may use the model plan with pertinent information filled in. For assistance submitting a plan call the Resource Protection Team (Water Conservation staff) at 512-239-4691, or e-mail wras@tceq.texas.gov. The model plans can also be downloaded from the TCEQ webpage. Please use the most up-to-date plan documents available on the webpage.

1. Water Conservation Plans WCP-Attachment E

- a. The following applications must include a completed Water Conservation Plan (30 TAC § 295.9) for each use specified in 30 TAC, Chapter 288 (municipal, industrial or mining, agriculture including irrigation, wholesale):
 - 1. Request for a new appropriation or use of State Water.
 - 2. Request to amend water right to increase appropriation of State Water.
 - 3. Request to amend water right to extend a term.
 - 4. Request to amend water right to change a place of use. *does not apply to a request to expand irrigation acreage to adjacent tracts.
 - 5. Request to amend water right to change the purpose of use. *applicant need only address new uses.
 - 6. Request for bed and banks under TWC § 11.042(c), when the source water is State Water

*including return flows, contract water, or other State Water.

b.	If Applicant is requesting any authorization in section (1)(a) above, indicate each use for which Applicant is submitting a Water Conservation Plan as an attachment:				
	1	_Municipal Use. See 30 TAC § 288.2. **			
	2	_Industrial or Mining Use. See 30 TAC § 288.3.			
	3.	Agricultural Use, including irrigation. See 30 TAC § 288.4.			

4. _____Wholesale Water Suppliers. See 30 TAC § 288.5. **

**If Applicant is a water supplier, Applicant must also submit documentation of adoption of the plan. Documentation may include an ordinance, resolution, or tariff, etc. See 30 TAC §§ 288.2(a)(1)(J)(i) and 288.5(1)(H). Applicant has submitted such documentation with each water conservation plan? Y / N

c. Water conservation plans submitted with an application must also include data and information which: supports applicant's proposed use with consideration of the plan's water conservation goals; evaluates conservation as an alternative to the proposed

appropriation; and evaluates any other feasible alternative to new water development. See 30 TAC \S 288.7.

Applicant has included this information in each applicable plan? Y / N

2. Drought Contingency Plans

a.	A drought contingency plan is also required for the following entities if Applicant is requesting any of the authorizations in section (1) (a) above – indicate each that applies				
	1Municipal Uses by public water suppliers. See 30 TAC § 288.20.				
	2Irrigation Use/ Irrigation water suppliers. See 30 TAC § 288.21.				
	3Wholesale Water Suppliers. See 30 TAC § 288.22.				
b.	If Applicant must submit a plan under section 2(a) above, Applicant has also submitted documentation of adoption of drought contingency plan (<i>ordinance, resolution, or tariffetc. See 30 TAC § 288.30</i>) Y / N				

WORKSHEET 7.0 ACCOUNTING PLAN INFORMATION WORKSHEET

The following information provides guidance on when an Accounting Plan may be required for certain applications and if so, what information should be provided. An accounting plan can either be very simple such as keeping records of gage flows, discharges, and diversions; or, more complex depending on the requests in the application. Contact the Surface Water Availability Team at 512-239-4691 for information about accounting plan requirements, if any, for your application. **Instructions, Page 34.**

1. Is Accounting Plan Required

Accounting Plans are generally required:

- For applications that request authorization to divert large amounts of water from a single point where multiple diversion rates, priority dates, and water rights can also divert from that point;
- For applications for new major water supply reservoirs;
- For applications that amend a water right where an accounting plan is already required, if the amendment would require changes to the accounting plan;
- · For applications with complex environmental flow requirements;
- For applications with an alternate source of water where the water is conveyed and diverted; and
- · For reuse applications.

2. Accounting Plan Requirements

- a. A **text file** that includes:
 - an introduction explaining the water rights and what they authorize;
 - 2. an explanation of the fields in the accounting plan spreadsheet including how they are calculated and the source of the data;
 - for accounting plans that include multiple priority dates and authorizations, a section that discusses how water is accounted for by priority date and which water is subject to a priority call by whom; and
 - 4. Should provide a summary of all sources of water.

b. A **spreadsheet** that includes:

- 1. Basic daily data such as diversions, deliveries, compliance with any instream flow requirements, return flows discharged and diverted and reservoir content;
- 2. Method for accounting for inflows if needed;
- 3. Reporting of all water use from all authorizations, both existing and proposed;
- An accounting for all sources of water;
- 5. An accounting of water by priority date;
- 6. For bed and banks applications, the accounting plan must track the discharged water from the point of delivery to the final point of diversion;
- Accounting for conveyance losses;
- 8. Evaporation losses if the water will be stored in or transported through a reservoir. Include changes in evaporation losses and a method for measuring reservoir content resulting from the discharge of additional water into the reservoir;
- 9. An accounting for spills of other water added to the reservoir; and
- 10. Calculation of the amount of drawdown resulting from diversion by junior rights or diversions of other water discharged into and then stored in the reservoir.

WORKSHEET 8.0 CALCULATION OF FEES

This worksheet is for calculating required application fees. Applications are not Administratively Complete until all required fees are received. **Instructions, Page. 34**

1. NEW APPROPRIATION

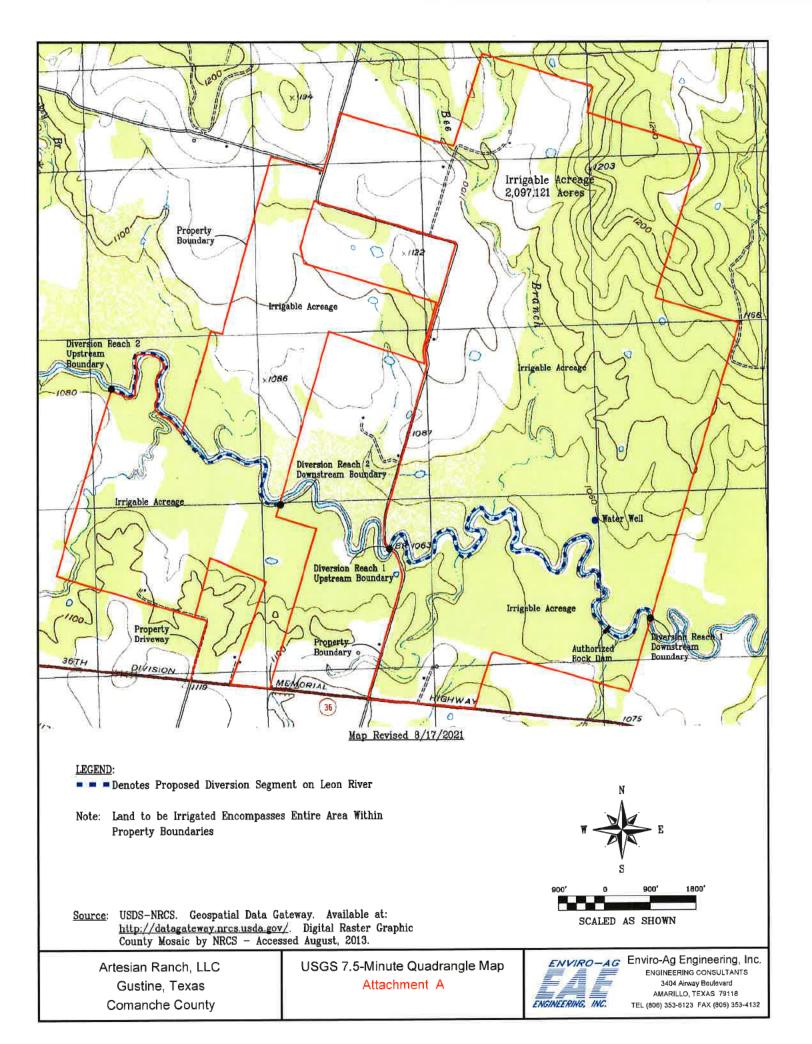
	Description	Amount (\$)
	Circle fee correlating to the total amount of water* requested for any new appropriation and/or impoundment. Amount should match total on Worksheet 1, Section 1. Enter corresponding fee under Amount (\$).	
	In Acre-Feet	
Filing Fee	a. Less than 100 \$100.00	
J	b. 100 - 5,000 \$250.00	
	c. 5,001 - 10,000 \$500.00	
	d. 10,001 - 250,000 \$1,000.00	
	e. More than 250,000 \$2,000.00	
Recording Fee		\$25.00
	Only for those with an Irrigation Use.	
Agriculture Use Fee	Multiply $50 \text{C} \times \text{C}$ Number of acres that will be irrigated with State Water. ***	
	Required for all Use Types, excluding Irrigation Use.	
Use Fee	Multiply \$1.00 x Maximum annual diversion of State Water in acrefeet. ***	
n 16:	Only for those with Recreational Storage.	
Recreational Storage Fee	Multiply 1.00 x acre-feet of in-place Recreational Use State Water to be stored at normal max operating level.	
	Only for those with Storage, excluding Recreational Storage.	
Storage Fee	Multiply $50 \$ x acre-feet of State Water to be stored at normal max operating level.	
Mailed Notice	Cost of mailed notice to all water rights in the basin. Contact Staff to determine the amount (512) 239-4691.	
	TOTAL	\$

2. AMENDMENT OR SEVER AND COMBINE

	Description	Amount (\$)
P	Amendment: \$100	
Filing Fee	OR Sever and Combine: \$100 x 1_of water rights to combine	\$100.00
Recording Fee		\$12.50
Mailed Notice	Additional notice fee to be determined once application is submitted.	
	TOTAL INCLUDED	\$ \$112.50

3. BED AND BANKS

Description		Amount (\$)	
Filing Fee		\$100.00	
Recording Fee		\$12.50	
Mailed Notice	Additional notice fee to be determined once application is submitted.		
	TOTAL INCLUDED	\$	



Attachment B

TCEQ Form 10214C Pg. 6 Section 2(b)ii

Location of land to be irrigated (by deed):

(1003.497 Acres) In the <u>John Nunn Survey</u>, <u>Abstract No. 732</u>, the B. <u>Humphries Survey</u>, <u>Abstract No. 438</u>, the R.C. Beggs Survey, <u>Abstract No. 1775</u>, the A.M. <u>Laughlin Survey</u>, <u>Abstract No. 681</u> and the T.F. Chism Survey, <u>Comanche County</u>, <u>Texas</u>.

(232.919 Acres) In the A. McCaleb Survey, A-666 & in the B.J. Humphries Survey, A-438, Comanche County, Texas.

(70.961 Acres) In the B. Humphries Survey, A-438 & in the John Nunn Survey, A-732, Comanche County, Texas.

(496.154 Acres) In the A.M. McLaughlin Survey, A-681, in the B.J. Humphries Survey, A-438, in the Thomas Nunn Survey, A-733, in the Hiram McCaleb Survey, A-66, & in the C.B. Howard Survey, A-443, Comanche County, Texas.

(234.61 Acres) In the Thomas Nunn Survey, A-733, Comanche County, Texas.

(58.98 Acres) In the Thomas Nunn Survey, A-733 & the B. Humphries Survey, A-438, Comanche County, Texas.

NOTICE OF CONFIDENTIALITY RIGHTS: IF YOU ARE A NATURAL PERSON, YOU MAY REMOVE OR STRIKE ANY OR ALL OF THE FOLLOWING INFORMATION FROM ANY INSTRUMENT THAT TRANSFERS AN INTEREST IN REAL PROPERTY BEFORE IT IS FILED FOR RECORD IN THE PUBLIC RECORDS: YOUR SOCIAL SECURITY NUMBER OR YOUR DRIVER'S LICENSE NUMBER.

SPECIAL WARRANTY DEED WITH VENDOR'S LIEN

GRANTOR: McMINN RANCHES, LTD., a Texas limited partnership

19155 Highway 36

Gustine, Comanche County, Texas 76455

GRANTEE: ARTESIAN RANCH, LLC, a Texas limited liability company

2506 20th Street

Lubbock, Lubbock County, Texas 79410

CONSIDERATION: TEN AND NO/100 DOLLARS and other good and valuable consideration, and the further consideration of a note in the principal amount of FOUR MILLION FIVE HUNDRED SEVENTY-FIVE THOUSAND FIVE HUNDRED AND NO/100 DOLLARS (\$4,575,500.00) executed by Grantee, payable to the order of CAPITAL FARM CREDIT, FLCA. The note is secured by a first and superior vendor's lien and superior title retained in this deed in favor of CAPITAL FARM CREDIT, FLCA and by a first lien deed of trust from Grantee to BEN R. NOVOSAD, Trustee, P.O. Box 232, Bryan, Texas 77806-0232.

CAPITAL FARM CREDIT, FLCA, at Grantee's request, has paid in cash to Grantor that portion of the purchase price of the Property that is evidenced by the note described. The first and superior vendor's lien against and superior title to the Property are retained for the benefit of CAPITAL FARM CREDIT, FLCA and are transferred to CAPITAL FARM CREDIT, FLCA without recourse on Grantor.

PROPERTY: (including any improvements):

All that certain tract or parcel of land, lying and being situated in Comanche County, Texas, out of the John Nunn Survey, Abstract No. 732, the B. Humphries Survey, Abstract No. 438, the R. C. Beggs Survey, Abstract No. 1775, the A. M. Laughlin Survey, Abstract No. 681 and the T. F. Chism Survey, containing 1003.497 acres of land, more or less, and being more fully described by metes and bounds in **Exhibit "A"** attached hereto and made a part hereof for all purposes pertinent.

Being the same property described in Deed dated December 8, 2003, executed by Melvin R. Anders, et ux. to McMinn Ranches, Ltd., recorded in Volume 836, Page 379, Deed Records of Comanche County, Texas.

RESERVATIONS FROM CONVEYANCE:

SAVE AND EXCEPT there is hereby reserved unto Grantor, Grantor's successors and assigns an undivided 25% of the Grantor's undivided interest of the royalty on a nonparticipating basis in and to all of the oil, gas, and all other minerals in, on the surface of, under, and that may be produced from the above described property, forever. It is further understood that Grantor is not to receive any of the lease or bonus money paid to or to be paid under any lease or leases, nor shall it be necessary for the Grantor to join in the execution or ratification of any lease or leases, but the Grantor shall only receive a total of such royalty in the event the same is produced.

EXCEPTIONS TO CONVEYANCE AND WARRANTY:

- 1. An undivided 1/4th mineral interest under 91 acres out of the A. M. Laughlin Survey, Abstract No. 681, as described in Mineral Deed from Franko Neal, et ux to O. F. Cashdollar dated February 1, 1919, recorded in Volume 131, Page 205, Deed Records of Comanche County, Texas.
- 2. An undivided 1/4th mineral interest under 91 acres out of the A. M. Laughlin Survey, Abstract No. 681, as described in Mineral Deed from Franko Neal, et ux to W. F. Galloway dated October 30, 1918, recorded in Volume 119, Page 568, Deed Records of Comanche County, Texas.
- 3. An undivided 1/4th mineral interest under 160 acres out of the R.C. Beggs Survey, Abstract No. 1775 and 92 acres out of the A.M. Laughlin Survey, Abstract No. 681, and the West 21 feet of 91 acres out of the A.M. Laughlin Survey, Abstract No. 681, and being described as Tracts One and Two and the West 21 feet of Tract Three in a Warranty Deed from M.D. Manning, et ux to Wallace Hendricks dated September 14, 1953, recorded in Volume 272, Page 614, Deed Records of Comanche County, Texas.
- 4. An undivided interest of the minerals under the subject property reserved in a General Warranty Deed from Timothy P. Stallings and wife, Susie Stallings to McMinn Ranches, Ltd. dated July 23, 2014, recorded in Volume ______, Page ______, Deed Records, Comanche County, Texas.

Exception Documents

- 1. Right of Way Easement dated March 8, 2004, executed by McMinn Ranches, Ltd. to Comanche Electric Cooperative, recorded in Volume 843, Page 510, Deed Records of Comanche County, Texas
- Right of Way Easement dated October 26, 2005, executed by McMinn Ranches, Ltd. to Comanche Electric Cooperative, recorded in Volume 867, Page 414, Deed Records of Comanche County, Texas.
- Right of Way Easement dated December 19, 2005, executed by William A. McMinn to Comanche County Telephone Company, recorded in Volume 870, Page 373, Deed Records of Comanche County, Texas.

- Oil and Gas Lease dated May 27, 2005, executed by McMinn Ranches, Ltd. to Erath Energy, Inc., recorded in Volume 873, Page 218, Deed Records of Comanche County, Texas.
- Oil and Gas Lease dated July 22, 2005, executed by Timothy P. Stallings, et ux, to Erath Energy, Inc., recorded in Volume 873, Page 229, Deed Records of Comanche County, Texas.
- 6. Oil and Gas Lease dated July 6, 2007, executed by McMinn Ranches, Ltd. to Endeavor Energy, recorded in Volume 891, Page 553, Deed Records of Comanche County, Texas.
- 7. Certificate of Adjudication dated October 31, 1983, to Erich Seider, et ux, recorded in Volume 2, Page 186, Water Permit Records of Comanche County, Texas.
- 8. Certificate of Adjudication dated October 31, 1983, to Juanita Jones, recorded in Volume 2, Page 197, Water Permit Records of Comanche County, Texas.
- Mineral Deed dated February 1, 1919, executed by Franko Neal, et ux, to O. F. Cashdollar, recorded in Volume 131, Page 205, Deed Records of Comanche County, Texas.
- Mineral Deed dated October 30, 1918, executed by Franko Neal, et ux, to W. F. Galloway, recorded in Volume 119, Page 568, Deed Records of Comanche County, Texas.
- 11. Mineral Reservation as described in Deed dated October 19, 1935, executed by H. F. Fulford, et ux, to W. E. Petty, recorded in Volume 211, Page 335, Deed Records of Comanche County, Texas.
- 12. Mineral and/or royalty reservation set forth in deed dated September 14, 1953, executed by M.D. Manning, et ux, to Wallace Hendrix, recorded in Volume 272, Page 614, Deed Records of Comanche County, Texas, together with all rights incident thereto.
- 13. Right of Way Easement dated April 5, 1996, executed by Juanita Anders to Comanche County Electric Cooperative, recorded in Volume 741, Page 293, Deed Records of Comanche County, Texas.

Grantor, for the consideration, receipt of which is acknowledged, and subject to the Reservations from Conveyance and Exceptions to Conveyance and Warranty, grants, sells and conveys to Grantee the Property, together with all and singular the rights and appurtenances thereto in any wise belonging, to have and hold it to Grantee and Grantee's successors and assigns forever. Grantor binds Grantor and Grantor's successors and assigns to warrant and forever defend all and singular the Property to Grantee and Grantee's successors and assigns against every person whomsoever lawfully claiming or to claim the same or any part thereof, by,

through or under Grantor but not otherwise, except as to the Reservations from Conveyance and Exceptions to Conveyance and Warranty.

The vendor's lien against and superior title to the Property are retained until said note described is fully paid according to its terms, at which time this deed shall become absolute.

GRANTEE, BY ACCEPTANCE OF THIS SPECIAL WARRANTY DEED, ACKNOWLEDGES THAT GRANTEE HAS INSPECTED THE LAND AND ALL IMPROVEMENTS THEREON AND IS SATISFIED AS TO THE LOCATION, CONDITION AND STATE OF REPAIR OF SAME AND ACKNOWLEDGE THAT GRANTOR HAS MADE NO WARRANTY OR REPRESENTATION WITH REGARD TO THE LAND AND IMPROVEMENTS THEREON, EXCEPT FOR THE WARRANTY OF TITLE CONTAINED HEREIN, AND GRANTEE ACCEPTS THE LAND AND ALL IMPROVEMENTS THEREON "AS IS" AND "WHERE IS" AND WITH ALL FAULTS, AND WITHOUT REPRESENTATION OR WARRANTY OF ANY KIND, EXPRESSED, IMPLIED, STATUTORY OR OTHERWISE WITH RESPECT TO QUALITY, PHYSICAL CONDITION, OR VALUE OR THE INCOME OR HABITABILITY, SUITABILITY, MERCHANTABILITY OR FITNESS FOR A PARTICULAR PURPOSE; AND GRANTEE EXPRESSLY WAIVES ANY AND ALL CLAIMS AGAINST GRANTOR UNDER THE TEXAS DECEPTIVE TRADE PRACTICES-CONSUMER PROTECTION ACT WHICH IN ANY WAY RELATE TO THE LAND AND THE IMPROVEMENTS THEREON.

When the context requires, singular nouns and pronouns include the plural

Ad valorem taxes are assumed by Grantee.

[Grantor's signature and acknowledgment on following page.]

McMINN RANCHES, LTD., a Texas limited partnership

By: McMINN MANAGEMENT, LLC, a Texas limited liability company, as Managing General Partner

By

STEPHEN C. BEASLEY, Independent Executor of the Estate of William A. McMinn, Deceased, Member/Manager

ACKNOWLEDGMENT

STATE OF TEXAS

COUNTY OF

This instrument was acknowledged before me on 29 7, 2014, by STEPHEN C. BEASLEY, Independent Executor of the Estate of William A. McMinn, Deceased, Manager/Member of McMINN MANAGEMENT, LLC, a Texas limited liability company, Managing General Partner of McMINN RANCHES, LTD., a Texas limited partnership.

CHERYL BECKERMANN Notary Public, State of Texas My Commission Expires 09-18-2016

My Commission Expires 09-18-2016 Notary Public, State of TEXAS

[Grantee's signature and acknowledgment on following page.]

Grantee hereby accepts this Special Warranty Deed with Vendor's Lien subject to all of the reservations and exceptions contained therein and the provisions concerning taking the property "AS-IS" and "WHERE-IS".

ARTESIAN RANCH, LLC, a Texas limited liability company

ROBERT R. KING, its sole Member

ACKNOWLEDGMENT

STATE OF TEXAS

COUNTY OF LUBBOOK

This instrument was acknowledged before me on July 28, 2014, by ROBERT R. KING, the sole Member of ARTESIAN RANCH, LLC, a Texas limited liability company, on behalf of and as the act and deed of said limited liability company.

COND AS THE ENGLAND OF THE ENGLAND O

Notary Public, State of TEXAS

Exhibit "A"



SHUJKLEY ENGINEERING.

OFFICE: 200 S. Rice Ave., Hamilton, Texas 70531 RES.: Lamkin Route 1, Gustine, Texas 70455 Office Ph. 017-300-0500 Rec. Ph. 017-300-0707 HANGLO J. SHOCKLO V. Chill Englisson PC 26 LBC Prof. Land Guivayor 2206

FIELD NOTES

THE STATE OF TEXAS COUNTY OF COMANCHE

All that certain tract, or parcel of land situated in Comanche County, Texas and being 1003.497 acres of land with 631.098 acres being out of the John Nunn Survey, A-732, 16.571 acres out of the B. Humphries Survey, A-438, 164.498 acres out of the R.C. Beggs Survey, A-1775, 191.253 acres out of the A.M. Laughlin Survey, A-681, and 0.077 acres out of the T.F. Chism Survey and being all of that 502.87 acre tract, all of that 138.338 acre tract, and all of that 356.304 acre tract described in Deed to Juanita M. Anders, and husband, Melvin R. Anders, per volume 483, page 148, volume 749, page 296, and volume 648, page 460, respectively, Comanche County Deed Records, said 1003.497 acre tract described by metes and bounds as follows:

BEGINNING at a steel pipe for a corner post being S71-00B, 21 feet from a twin 20 inch Pecan tree, the SEC of said Nunn Survey, the SEC of said 138.338 acre tract and the SEC of this:

THENCE N73-17-40W along a wire fence at 2026.0 feet a steel pipe for a corner post for a 1.875 acre house tract included herein, at 2770.5 feet a 24 inch Pecan tree, an interior corner of this:

THENCE S19-10-12W along fence crossing into the said Humphries Survey, also being along the East line of an access road hereto, at 1068.9 feet a steel pin found at the base of a 6 inch cedar corner post being in the North line of State Highway 36, said pin the Southernmost SEC of this:

THENCE N84-13-38W along said highway R.O.W. at 333.6 feet a concrete ROW monument found, and crossing a branch, at 852.5 feet a steel pin found at the base of a 6 inch cedar corner post, the Southernmost SWC of said 138.388 acre tract and the SWC of this:

THENCE N35-49-40E along fence crossing a pecan bottom, at 971.9 feet a steel pipe for a corner post at the corner of an old barn, an interior corner of this:

THENCE along a new wire fence with steel pipe for corner posts replacing an old wire fence going from tree to tree as follows:

N27-43-33E, 1462.33 feet

N31-00-21E, 396.6 feet,

N10-37-15E, 317.35 feet a steel pin found at the base of a 6 inch corner post, an exterior corner of this:

THENCE along gate and a pipe fence for a corral with steel pipe for corner posts as follows:

S61-13-35E, 209.1 feet

N27-46-25E, 127.0 feet.

N58-48-08W, 157.3 feet:

THENCE N39-51E along fence, at 36.0 feet a steel pin set at the base of a 6 inch pine post on the South high bank of the Leon River, at 56.0 feet a point in the centerline of said river at an old bridge site, an interior corner of this:

THENCE up and along the centerline of the Leon River with its meander as follows:

N43-18-25W, 100.0 feet, N36-24-06E, 160.83 feet, N36-34-35E, 133,77 feet, N14-15-15W, 543.78 feet, N82-11-40W, 116.67 feet, S37-33-30W, 229.53 feet, N56-52-40W,232.18 feet, N22-15-45W, 182.69 feet, N58-43-15W, 86.74 feet, S47-33-36W, 144.0 feet, a point in centerline thereof,

THENCE N82-30W, at 37.0 feet a steel pipe for a fence on the West high bank of said River, at 86.2 feet a steel pipe for a corner post, the SWC of said 502.87 acre tract and the SWC of this;

THENCE N17-08-33E along a pipe fence being generally common with the West line of the said Nunn Survey, at 3722.0 feet a steel pin found at the base of a 16 inch Pecan tree on the South bank of a branch of the Leon River, said pin an interior corner of this:

THENCE N16-53-19E a straight line distance of 1155.16 feet to a steel pin found at the base of a 6 inch cedar post, (existing pipe fence and old wire fence being offset to avoid channel of said branch and taking advantage of trees for corners) said pin the NWC of said 502.87 acre tract, and an interior corner of this:

THENCE N73-43-44W along a pipe fence, generally being the North line trace of an old abandoned road, at 739.87 feet a Surveyor's nail found in a 24 inch Pecan tree, an interior corner of said 356.304 acre tract, and an interior corner of this:

THENCE N73-03-25W along pipe fence, at 244 feet crossing a branch, at 994.0 feet a steel pipe for a corner post, an exterior corner of this:

THENCE N19-24-01W crossing a stock guard at 29.7 feet a steel pipe found for a corner post, an interior corner of this:

THENCE N72-30-42W along a pipe fence being the fenced North line of County Road 376, at 556.7 feet a steel pipe for a corner post, the SWC of said 356.304 acre tract and the Northernmost SWC of this:

THENCE N17-39-28E along a pipe fence, at 1347.1 feet a steel pipe for a corner post at an old gateway, and continue along the trace of an old wire fence and crossing a branch, at 1820.1 feet a steel pin found at the base of a 6 inch corner post, exterior corner of this:

THENCE N17-39-00E along fence, at 1774.9 feet a 16 inch Pecan tree, an exterior corner of this:

THENCE along fence crossing a branch into the T.F. Chism Survey with monuments found as follows:

N18-07E, 67.5 feet, a steel pin found,

S61-08E, 104.4 feet, a Surveyors nail found in a 12 inch Elm tree,

\$64-32E, 106.3 feet, a Surveyors nail found in a 10 inch Elm tree;

THENCE S72-30-06E along fence being generally common with the North line of the A.M. Laughlin Survey, at 685.7 feet a steel pin set at the base of a corner post, an interior corner of this;

THENCE S72-43-54E along fence, at 1386.9 feet a steel pin found at the base of a 6 inch cedar corner post, the NEC of said 356.304 acre tract and the Northernmost NEC of this;

THENCE S17-13-06W along an old wire fence, at 523.7 feet a steel pin found at the base of a corner post, an interior corner of this;

THENCE along a wire fence being generally common with the North line of the R.. C. Beggs Survey as follows,

\$72-32-54E, 953.6 feet,

S72-41-23E, 1382.4 feet, a steel pin found at the base of a corner post, the NEC of said Beggs Survey and the NEC of this;

THENCE S17-33-06W along fence, at 340 feet crossing an electric power line hereto, at 2141.2 feet a Surveyors nail found in a 24 inch Live Oak tree, an exterior corner of this;

THENCE S21-54-12W along fence, at 172.7 feet a steel pin found, an interior corner of this;

THENCE S17-28-40W along fence, at 751.5 feet a steel pin found, the SEC of said 356.304 acre tract and an interior corner of this;

THENCE S73-05-06E, along an old wire fence being generally one foot South of a pipe fence at 1680.4 feet a steel pipe for a corner post, the NEC of said 502.87 acre tract, the NEC of said Nunn Survey and the Southernmost NEC of this:

THENCE S17-24-51W along an old wire fence with pipe fence being offset one foot herein being generally common with the East line of the said Nunn Survey, at 6150 feet crossing the Leon River 6223.4 passing a 36 inch Burr Oak tree on the South bank, an interior corner of this:

THENCE S16-53-50W along an old wire fence with pipe fence offset one foot herein, at 1312.9 feet to the point of Beginning and containing 1003.497 acres of land.


Page 4, of 4

All bearing and distance calls cited herein are based upon GPS data collected on this date, on the ground.

Surveyed: 23 November 2003 For: Juanita Anders Rodmen: Brandon Buffe Coman Geye

I Harold J.Shockley, Registered Prof. Land Surveyorof the State of Texas hereby state that the foregoing survey was made by me, on this date, on the ground and that the corners are marked as shown on the stateched plat. I also state that there are no visible easements, protrusions, or encroachments except as shown and that the land area is connected to a public road.

Herold & Shockley Registered Prof. Land Surveyor No. 2286 of Texas.





(un core

FILED FOR RECORD AT 3:30 0'CLOCK PM

Alla 1 2014

Ruly Larley

Clerk, County Court Consulche Co. Texas

OCA C

FILED

AT 3: 30 0'CLOCK PM ON THE 4 DAY OF AuguST

COUNTY CLERK, COMANCHE CO. TEXAS

STATE OF TEXAS COUNTY OF COMANCHE

I hereby certify that this instrument was FILED on the date and at the time stamped hereon by me and was duly RECORDED in the Volume and Page of the DEED.

Records of Comanche County, Texas.



182 PAGE 45

NOTICE OF CONFIDENTIALITY RIGHTS: IF YOU ARE A NATURAL PERSON, YOU MAY REMOVE OR STRIKE ANY OR ALL OF THE FOLLOWING INFORMATION FROM ANY INSTRUMENT THAT TRANSFERS AN INTEREST IN REAL PROPERTY BEFORE IT IS FILED FOR RECORD IN THE PUBLIC RECORDS: YOUR SOCIAL SECURITY NUMBER OR YOUR DRIVER'S LICENSE NUMBER.

Warranty Deed with Vendor's Lien

Date:

July 6, 2017

Grantor:

Bell Family Trust

1906 CR 13

Lamesa, Dawson County, Texas 79331

Grantee:

Artesian Ranch, LLC

4519 11th Street

Lubbock, Lubbock County, Texas 79416

Consideration:

TEN AND NO/100 DOLLARS (\$10.00) and other good and valuable consideration, the receipt and sufficiency of which are hereby acknowledged, and a note of even date executed by Grantee and payable to the order of Capital Farm Credit, FLCA in the principal amount of THREE HUNDRED TWELVE THOUSAND AND NO/100 (\$312,000.00). The Promissory Note is secured by a first and superior vendor's lien and superior title retained in this deed in favor of Capital Farm Credit, FLCA and by a first-lien deed of trust of even date from Grantee to Ben R. Novosad, Trustee.

Property (including any improvements):

All that certain tract or parcel of land situated in Comanche County, Texas, being 70.961 acres of land with 14.387 acres out of the B. Humphries Survey, A-438 and 56.574 acres out of the John Nunn Survey, A-732 and being a part of that 687 acre tract conveyed to Erich Scider, et ux, per Vol. 103, Page 438, Comanche County Deed Records, said 70.968 acre tract described by metes and bounds as follows:

BEGINNING at a concrete monument found in the North line of State Highway No. 36, the SWC of said 687 acre tract and the SWC of this;

THENCE N17-11-43E (all GPS bearings) along an old wire fence, at 1327 feet crossing the North line of said Humphries Survey into said Nunn Survey, at 3032 feet crossing the Leon River, at 3939.56 feet a steel pipe for a corner post, the NWC of this;

THENCE S82-30-00E along fence, at 48 feet a steel pin found on the West high bank of said river, at 70.0 feet a Point in the center of same, an interior corner of this;

THENCE down and along the centerline of said river with its meanders as follows;

N47-33-36E, 144.00 feet, S58-43-15E, 86.74 feet, S22-15-45E, 182.69 feet, S56-52-40E, 132.18 feet, N37-33-30E, 229.53 feet, S82-11-40E, 216.67 feet, S14-15-15E, 603.78 feet,

S36-34-35W, 133.17 feet, S39-09-6W, 163.10 feet, S43-18-25E, 80.00 feet,

THENCE S39-51-00W at 20.00 feet a steel pin found at the base of a corner post being on the high bank of said river, at 56.00 feet a steel pipe for a corral post, an interior corner of this;

THENCE around said corral with steel pipe for corner post as follows;

S58-48-08E, 157.30 feet, S27-46-25W, 127.00 feet,

N61-13-35W, 209.10 feet,, a steel pin found at the base of a 6 inch pine post, an interior corner of this:

THENCE along a new wire fence with steel pipe for corner post as follows;

S10-37-15W, 317.35 feet,

\$31-00-21W, 396.60 feet,

S27-43-33W, 1462.33 feet,

\$35-49-40W, 971.90 feet, a steel pin found, the SEC of this;

THENCE N84-31-38W along the fence North line of Hwy. 36, at 315.61 feet the Point of Beginning and containing 70.961 acres of land.

Reservations from Conveyance:

Exceptions to Conveyance and Warranty:

Mineral Reservation as described in Warranty Deed dated September 11, 2013, executed by George Menefec, et al, to the Bell Family Trust, filed of record on September 11, 2013, in the office of the County Clerk of Comanche County, Texas, under Clerk's Instrument No. 1970

Mineral Reservation as described in Warranty Deed dated September 15, 2006, executed by Juanita M. Anders, et al, to George Menefee, et al, recorded in Volume 880, Page 176, Deed Records of Comanche County, Texas.

Right of Way Easement dated April 5, 1996, executed by Juanita Anders to Comanche County Electric Coop., recorded in Volume 741, Page 293, Deed Records of Comanche County, Texas.

Liens described as part of the Consideration and any other liens described in this deed as being either assumed or subject to which title is taken; validly existing easements, rightsof-way, and prescriptive rights, whether of record or not; all presently recorded and validly existing instruments, other than conveyances of the surface fee estate, that affect the Property; and taxes for the current year, which Grantee assumes and agrees to pay, but not subsequent assessments for that and prior years due to change in land usage, ownership, or both, the payment of which Grantor assumes.

Grantor, for the Consideration and subject to the Reservations from Conveyance and the Exceptions to Conveyance and Warranty, grants, sells, and conveys to Grantee the Property, together with all and singular the rights and appurtenances thereto in any way belonging, to have and to hold it to Grantee and Grantee's heirs, successors, and assigns forever. Grantor binds Grantor and Grantor's heirs and successors to warrant and forever defend all and singular the

Property to Grantee and Grantee's heirs, successors, and assigns against every person whomsoever lawfully claiming or to claim the same or any part thereof, except as to the Reservations from Conveyance and the Exceptions to Conveyance and Warranty.

The vendor's lien against and superior title to the Property are retained until each note described is fully paid according to its terms, at which time this deed will become absolute.

Capital Farm Credit, FLCA, at Grantee's request, has paid in cash to Grantor that portion of the purchase price of the Property that is evidenced by the note. The first and superior vendor's lien against and superior title to the Property are retained for the benefit of Capital Farm Credit, FLCA and are transferred to Capital Farm Credit, FLCA without recourse against Grantor.

When the context requires, singular nouns and pronouns include the plural.

Bell Family Trust

Steve Bell, Trustee of the Bell Family Trust

STATE OF TEXAS

of the Bell Family Trust.

§ §

COUNTY OF COMANCHE Dawson

This instrument was acknowledged before me on July 64h, 2017, by Steve Bell, Trustee



Nuclfue of Notary Public, State of Texas

AFTER RECORDING RETURN TO:

Artesian Ranch, LLC 4519 11th Street Lubbock, Texas 79416

Loc of the School of Marie Control of Ma

34.00 CCAC

FILED FOR RECORD
AT 12 0 CLOCK P M

JUL 17 2017

Clerk, County Court Commence Co., Tory

activian Rand, LCC 4019 1115 St. Subbook W. 79416

FILED

AT 12:00 O'CLOCK PM ON THE 11 HYDAY OF JULY A.D. 2017

COUNTY CLERK COMANCHE CO. TEXAS
BY Amy Hudlluson
DEPUTY

VOL 1004 PAGE 373

NOTICE OF CONFIDENTIALITY RIGHTS: IF YOU ARE A NATURAL PERSON, YOU MAY REMOVE OR STRIKE ANY OR ALL OF THE FOLLOWING INFORMATION FROM ANY INSTRUMENT THAT TRANSFERS AN INTEREST IN REAL PROPERTY BEFORE IT IS FILED FOR RECORD IN THE PUBLIC RECORDS: YOUR SOCIAL SECURITY NUMBER OR YOUR DRIVER'S LICENSE NUMBER.

WARRANTY DEED WITH VENDOR'S LIEN

Date: SEPTEMBER 19, 2015

Grantor: DON R. MOORE

Grantor's Mailing Address (including county):

1200 Comanche CR 376 Dublin, Texas 76446 Comanche County, Texas

Grantee: ARTESIAN RANCH, LLC, A Texas Limited Liability

Grantee's Mailing Address (including county): 4519 11th Street

Lubbock, Texas 79416-4815 Lubbock County, Texas

Consideration: Ten And No/100 Dollars (\$10.00), and other valuable consideration in hand paid, and the further consideration of the sum of TWO MILLION THREE HUNDRED TWENTY-NINE THOUSAND THREE HUNDRED NINETY AND NO/100 DOLLARS (\$2,329,390.00), in hand paid by CAPITAL FARM CREDIT, FLCA, Uvalde, Texas, at the special instance and request of Grantee, and to evidence such advancement of purchase money, the Grantee has executed its promissory note in the principal sum of TWO MILLION THREE HUNDRED FORTY-TWO THOUSAND ONE HUNDRED AND NO/100 DOLLARS(\$2,342,100.00) (which includes lender's fees and stock in CAPITAL FARM CREDIT, FLCA). Sais note is secured by the vendor's lien upon the land here conveyed, and additionally secured by Deed of Trust to Deed of Trust to BEN R. NOVOSAD, Trustee for the holder of said Note.

Property (including any improvements): All that certain tract or parcel of land situated in Comanche County, Texas being 496.154 acres of land and described in two tracts as follows:

TRACT ONE:

All that certain tract or parcel of land situated in Comanche County, Texas being 94.109 acres of land out of the A.M. McLaughlin Survey, A-681 and being that tract described in Deed to Don R. Moore per Parcel F, Vol.734, page 102, Comanche County Deed Records and described by metes and bounds as follows;

BEGINNING at a steel pipe for a corner post being at the north line intersection of County Road 376 and the East line of same, the SWC of said McLaughlin Survey and the SWC of this;

THENCE N17-01-00E (all GPS bearings) along the fenced East line of county road 376, at 1723.99 feet a steel pipe for a corner post, the NWC of this;

THENCE N73-24-08E along fence, at 2317.01 feet a steel pipe for a corner post, the NEC of this;

THENCE S17-44-50W along the West line of the adjoining Artesin Ranch tract per Vol. 982, page 45, at 1786.58 feet a steel pipe for a corner post, the SEC of this;

THENCE N73-01-06W along the fenced North line of said county road, at 2237.07 feet a steel pipe for a corner post, the SWC of this;

THENCE N33-36-34W along road, at 73.88 feet the Point of Beginning and containing 94.109 acres of land.

TRACT TWO:

All that certain tract or parcel of land situated in Comanche County, Texas being 402.045 acres of land with 41.767 acres out of the B. J. Humpheries Survey, A-438, 213.992 acres out of the Thomas Nunn Survey, A-733, 63.394 acres out of the Hiram McCaleb Survey, A-66, 82.892 acres out of the C. B. Howard Survey, A-443 and being those tracts described in Deed to Don Moore per Vol. 734, page 102 Comanche County Deed Records and described by metes and bounds as follows;

BEGINNING at a steel pipe for a corner post in the North line of State Hwy 36 being S83-20E, 800 feet from its intersection with the West line of said Humpheries Survey, said pipe the SWC of this:

THENCE N21-33-33E along fence, at 2145.67 feet a steel pipe for a corner post, a NWC of this;

THENCE N68-06-05W along fence, at 973.10 feet a steel pipe for a corner post an exterior corner of this;

THENCE S16-27-25W along fence, at 1140.59 feet a steel pin set at the base of a corner post, a southern corner of this;

THENCE N73-55-01W along fence, at 235.93 feet a steel pipe for a corner post, a SWC of this;

THENCE N16-30-32E along the fenced East line of the adjoining Larry Adams tract, at 3130.10 feet a point in the centerline of the Leon River, an interior corner of this;

THENCE up and along the centerline of the river with its meanders as follows;

N48-37-31W, 150.31 feet, S89-28-00W, 194.92 feet, S79-31-25W 311.90 feet, N40-48-22W, 720.54 feet;

THENCE N16-51-46E leaving river and along fence, at 2055.40 feet a steel pipe for a corner post, an exterior corner of this;

THENCE S73-26-15E along fence, at 213.78 feet a steel pipe for a corner post, an interior corner of this;

THENCE N16-26-28E along the fenced East line of the adjoining Larry Adams tract, at 3583.71 feet a steel pipe for a corner post, the NWC of this;

THENCE S73-16-36E along the fenced South line of County Road 370, at 1017.54 feet a steel pipe for a corner post, a NEC of this;

THENCE \$16-38-17W along fence, at 1816.97 feet a steel pin set, an interior corner of this;

THENCE S73-02-54E along the fenced South line of the adjoining Stephen Williams tract per Vol. 724, page 275 said Deed Records, at 2875.12 feet a steel pin set in the west line of County Road 376, the NEC of this;

THENCE S17-11-42W along the fenced West line of said road, at 992.99 feet and S06-16-12E, 251.60 feet with steel pins set at the corners;

VOL. 997 PAGE 270

THENCE N71-14-45W along fence, at 1960.84 feet a steel pipe for a corner post, an interior corner of this;

THENCE S16-39-07W along Gunter Bros. fence per Vol. 750, page 53 at 3273.68 feet a steel pin set on the North high bank of the Leon River and 223.00 feet crossing same a steel pin set, and continue same course, at 172.80 feet a steel pipe for a corner post, an interior corner of this;

THENCE S72-55-47E along Gunter's South line, at 793.59 feet a steel pipe for a corner post, an exterior NEC of this;

THENCE S16-54-00W along Gunter's fence, at 3306.16 feet a steel pipe for a corner post in the North line of Hwy. 36 the SEC of this;

THENCE N83-19-20W along highway, at 788.39 feet the Point of Beginning and containing 402.045 acres of land.

Reservations from Conveyance:

There is reserved unto Grantor, his heirs and assigns, a non-participating undivided one-half (1/2) of the royalty to be paid on account of production of oil, gas and other minerals; provided, however, that if Grantor owns at the date of this Deed less than one hundred percent (100%) of the oil, gas and other minerals in and under the lands, the royalty interest here reserved by Grantor will be reduced proportionately on account of outstanding mineral interest in any part of the land.

Exceptions to Conveyance and Warranty:

1. Outstanding mineral estate as reserved in Warranty Deed dated October 25, 1971, executed by Wayne Hayes et ux to Everett S. Moore, et al, recorded at Volume 371, Page 506, Deed Records of Comanche County, Texas.

- 2. All other leases, grants, exceptions or reservations of coal, lignite, oil, gas or other minerals, together with all rights, privileges, and immunities relating thereto, appearing in the Public Records of Comanche County, Texas.
- Right of Way Easement from Don R. Moore to Comanche County Electric Coop., dated October 31, 1997, recorded at Volume 760, Page 323, Deed Records of Comanche County, Texas.
- 4. Rights of the State of Texas in any part of the land lying within the bed and banks of the Leon River.
- 5. Any visible and apparent easements on or across the subject property which do not appear of record.

Grantor, for the Consideration and subject to the Reservations from Conveyance and the Exceptions to Conveyance and Warranty, grants, sells, and conveys to Grantee the Property, together with all and singular the rights and appurtenances thereto in any way belonging, to have and to hold it to Grantee and Grantee's heirs, successors, and assigns forever. Grantor binds Grantor and Grantor's heirs and successors to warrant and forever defend all and singular the Property to Grantee and Grantee's heirs, successors, and assigns against every person whomsoever lawfully claiming or to claim the same or any part thereof, except as to the Reservations from Conveyance and the Exceptions to Conveyance and Warranty.

The vendor's lien against and superior title to the property are retained until each note described is fully paid according to

its terms, at which time this deed shall become absolute. Said vendor's lien is herein transferred, assigned and conveyed unto CAPITAL FARM CREDIT, FLCA.

When the context requires, singular nouns and pronouns include the plural.

DON R. MOORE


ACKNOWLEDGMENT

STATE OF TEXAS

5

COUNTY OF HAMILTON

2/5+This instrument was acknowledged before me on September 2015, by DON R. MOORE.



Notary Public, State of Texas

PREPARED IN THE OFFICE OF: CROUCH AND WHITE ATTORNEYS, PLLC P. O. Box 831, 104 E. Main Street

Hamilton, Texas 76531 Tel: (254) 386-8111 Fax: (254) 386-8413

AFTER RECORDING RETURN TO: CROUCH AND WHITE ATTORNEYS, PLLC P. O. Box 831 Hamilton, Texas 76531

FILED	23rd	_ DAY OF	September	, 201 <i>5,</i> AT	11:30	o,crock _	<u>A</u> .M.
RECORDED _	24th	_ DAY OF	September	2015, AT	9:00	O,CTOCK T	A.M.
VERIFIED BY:	Amy	Huddle	eston DEF		LEY, COM	ANCHE COUN	ITY CLERK
YOL. 99'	7 PAGE	272					

325

WARRANTY DEED WITH VENDOR'S LIEN

NOTICE OF CONFIDENTIALITY RIGHTS: IF YOU ARE A NATURAL PERSON, YOU MAY REMOVE OR STRIKE ANY OF THE FOLLOWING INFORMATION FROM THIS INSTRUMENT BEFORE IT IS FILED FOR RECORD IN THE PUBLIC RECORDS: YOUR SOCIAL SECURITY NUMBER OR YOUR DRIVER'S LICENSE NUMBER.

DATE:

October 11, 2018

GRANTOR: Big John's Wood Products, Inc. by and through its

President, Jerry D. Pettijohn

GRANTOR'S MAILING ADDRESS:

210 FM 1702 Dublin, Texas 76446 Erath County, Texas

GRANTEE: Artesian Ranch, LLC

GRANTEE'S MAILING ADDRESSES:

19551 Highway 36 Gustine, Texas 76455 Comanche County, Texas

TEN AND NO/100 DOLLARS and other good and valuable CONSIDERATION: consideration and a note that is in the original principal sum of One million and 00/100 dollars (\$1,000,000.00) executed by Grantee, payable to the order of PlainsCapital Bank. The note is secured by a vendor's lien retained in favor of PlainsCapital Bank in this deed and by a deed of trust from Grantee to Darrell G. Adams, Trustee for the benefit of PlainsCapital Bank.

PROPERTY (including any improvements):

Tract One: All that certain tract or parcel of land being 231.964 acres of land out of the A. McCaleb Survey, A-666 in Comanche County, Texas.

Tract Two: All that certain tract or parcel of land being 0.955 acres of land out of the B. J. Humphries Survey, A-438 in Comanche County, Texas.

WARRANTY DEED WITH VENDOR'S LIEN - PG. 1 BIG JOHN'S TO ARTESIAN RANCH

Said tracts together being the same property conveyed in a deed from Larry Wayne Adams and Sheri T. Adams to Jerry D. Pettijohn, President and Big John's Wood Products, Inc. dated March 29, 2018 and recorded as Volume 1037, Page 78 in the Real Property Records of Comanche County, Texas and being more particularly described in the attached Exhibit A.

RESERVATIONS FROM CONVEYANCE AND EXCEPTIONS TO CONVEYANCE AND WARRANTY:

Easements, rights-of-way, and prescriptive rights, whether of record or not; all presently recorded instruments, other than liens and conveyances, that affect the Property including but not limited to the following:

- Airport Hazard Zoning Ordinance filed for record on February 23, 1996 in Volume 739, page 524, Deed Records of Comanche County, Texas.
- Comanche County Subdivision Regulations dated March 25, 2002 and filed for record on June 18, 2002 in Volume 818, page 204, Deed Records of Comanche County, Texas.
- 3. Any water and/or sewer lines over or across the subject property which do not appear of record.
- 4. Any easement and/or right of way on, over, or across the subject property for public utility purposes, the existence of which does not appear of record.
- 5. Easement dated May 7, 1998, executed by Grace Adams to Comanche County Electric Cooperative Association, recorded in Volume 769, Page 361, Deed Records of Comanche County, Texas.
- Right of Way Easement dated March 20, 1996, executed by Grace Adams to Comanche County Electric Cooperative recorded in Volume 740, Page 470, Deed Records of Comanche County, Texas.
- 7. All leases grants, exceptions of reservations of coal, lignite, oil, gas and other minerals together with all rights privileges, and immunities, relating thereto, appearing in the Public Records.

Mineral Interests reserved by Big John's Wood Products, Inc.:

Big John's Wood Products, Inc. reserves to itself an undivided non-participating 50% of royalty in and to the oil, gas, and other hydrocarbons that may be produced, saved, or sold from the mineral estate owned by all of the Grantors at the time of this deed. Grantor's reservation shall not include executive rights, the right to participate in delay rental or bonuses or the right to develop the minerals.

Grantor, for the Consideration and subject to the Reservations from and Exceptions to Conveyance and Warranty, grants, sells, and conveys to Grantee the Property, together with all and singular the rights and appurtenances thereto in any way belonging, to have and hold it to Grantee and Grantee's heirs, executors, administrators, successors, or assigns forever. Grantor hereby binds Grantor and Grantor's heirs, executors, administrators, and successors to warrant and forever defend all and singular the Property to Grantee and Grantee's heirs, executors, administrators, successors, and assigns, against every person whomsoever lawfully claiming or to claim the same or any part thereof, except as to the Reservations from and Exceptions of Conveyance and Warranty.

The vendor's lien and superior title retained in this deed are transferred to PlainsCapital Bank.

When the context requires, singular nouns and pronouns include the plural.

JERRY D. PETTIJOHN, PRESIDENT BIG JOHN'S WOOD PRODUCTS, INC.

STATE OF TEXAS	§
COUNTY OF HAMILTON	§ §
Wood Products, Inc.	personally appeared Jerry D. Pettijohn, President of Big John's known to me/proved to me through to be the person whose name is subscribed to the
foregoing instrument and acknowledge	owledged to me that he executed the same for the purposes and d. Given under my hand and seal of office this




EXHIBIT A: LEGAL DESCRIPTION

THE STATE OF TEXAS

COMANCHE COUNTY

TRACT ONE

All that certain tract or parcel of land situated in Comanche County, Texas being 231.964 acres of land out of the A. McCaleb Survey, A-666 and being a part of that tract described in Deed to Larry Adams per Vol. 783, Page 446 Comanche County Deed Records and described by metes and bounds as follows;

BEGINNING at a steel pipe found for a corner post in the SWC of the McCaieb Survey, the SWC of this;

THENCE N31-40-27W, 6.99 feet to a steel pin found:

THENCE N17-28-05E along the fenced East line of an adjoining Larry Adams tract per Vol.762, page 61, at 527.64 feet a steel pipe for a corner post;

THENCE 577-36-28E, 10.96 feet and N17-18-08E, 1011.27 feet with steel pipe for corner post;

THENCE N 06-10-39E, 236.70 feet and N 42-49-10E, 54.71 feet along fence with steel pipe for corner post, exterior corners of this;

THENCE along Adam's fence with steel pipe for corner post as follows;

N17-57-21E, 561.73 feet, N16-57-58E, 595.98 feet, N16-52-45E, 578.38 feet, N02-16-29E, 19.78 feet, N17-45-41E,205.24 feet passing a steel pipe for a corner post on the South high bank of the Leon River to a point in the centerline of same, the NWC of this;

THENCE down and along the centerline of same with its meanders as follows; S74-39-32E, 379.50 feet, N51-35-20E, 83.66 feet, N38-42-33E, 85.03 feet, S84-43-40E 330.16 feet, S61-38-25E, 235.63 feet, S14-53-27E, 174.64 feet, S30-54-27W, 335.69 feet, S08-57-58, 144.79 feet, S37-19-52E, 181.04, feet, S65-36-25E, 206.01 feet, S37-09-19E, 283.37 feet, N89-28-00E, 194.92 feet, and S48-37-31E, 150.31 feet, the NEC of this in the centerline of same;

THENCE S16-40-47W, at 50 feet passing a steel pipe found on the South high bank of river and continue along Artesian Ranch LLC, per Vol. 1003, page 79 West fence, at 3157.38 feet a steel pin set (all 3/8" steel pins with caps) at the North end of an access road hereto, and S19-22-37E, at 26.16 feet a steel pin set the SEC Of this.

THENCE N72-55-41W along James Walton's North fence per Vol. 760, page 255 at, 2784.18 feet the Point of Beginning and containing 231.964 acres of land.

TRACT TWO

All that certain tract or parcel of land situated in Comanche County, Texas and being 0.955 acres of land out of the B. J. Humpries Survey, A-438 and being a part of that tract described in Deed to Larry Adams per Vol. 783, page 446 Comanche County Deed Records and described by metes and bounds as follows;

BEGINNING at a steel pin found in the North line of State Highway No. 36 being N83-32-43E, 240 feet from its intersection with the West line of said survey, the SWC of this;

THENCE N16-21-OOE along the west line of a 25 foot private road, at 1197.11 feet a steel pin set, an interior corner of this'

THENCE N72-55-45W, at 208.04 feet a steel pin set, the Western End-point of this;

THENCE N19-22-37E crossing roadway at 26.16 feet a steel pin set, the NWC of this;

THENCE \$73-46-19E, along North line of road, at 235.92 feet a steel pin set, the NEC of this;

THENCE S16-20-47W along East line of road, at 1221.24 feet a steel pin found in North line of highway, the SEC of this;

THENCE N83-32-43W along same, at29.80 feet the Point of Beginning and containing 0.955 acres of land.

FILED FOR RECORDATIONS

OCT 2 2 2018

Clerk, County Court Commence Co., Texas

envelope -yates Title

ystes Sitle 4 3800

FILED

AT 10:30 O'CLOCK A M ON THE 22 DAY OF October A.D., 2018.

STATE OF TEXAS COUNTY OF COMANCHE

I hereby certify that this Instrument was FILED on the date and at the time stamped hereon by me and was duly RECORDED in the Volume and Page of the Records of Comanche County, Texas.



1045 PAGE 259 RECORDED 10-23-2018 VOL._

NOTICE OF CONFIDENTIALITY RIGHTS: IF YOU ARE A NATURAL PERSON, YOU MAY REMOVE OR STRIKE ANY OR ALL OF THE FOLLOWING INFORMATION FROM ANY INSTRUMENT THAT TRANSFERS AN INTEREST IN REAL PROPERTY BEFORE IT IS FILED FOR RECORD IN THE PUBLIC RECORDS: YOUR SOCIAL SECURITY NUMBER OR YOUR DRIVER'S LICENSE NUMBER.

General Warranty Deed

Date:

.

December 30, 2020

Grantor:

Timothy P. Stallings and wife, Susan E. Stallings, by and through her attorney-in-

fact, Timothy P. Stallings

19551 Hwy 36, Gustine, Comanche County, Texas 76455

Grantee:

Artesian Ranch, LLC, a Texas Limited Liability Company

4519 11th Street, Lubbock, Lubbock County, Texas 79416

Consideration:

TEN AND NO/100 DOLLARS (\$10.00) and other good and valuable consideration, the receipt and sufficiency of which are hereby acknowledged.

Property (including any improvements):

TRACT ONE:

Being 3.14 acres of land, situated in Comanche County, Texas, out of the THOMAS NUNN SURVEY, ABSTRACT NUMBER 733, and being out of a 234.61 acre tract of land that is described in a deed from Willie N. Kennedy Hillhouse, et vir, to William R. Miller, et ux, recorded in Volume 306 at Page 407, Deed Records of Comanche County, Texas, and further described as follows;

BEGINNING, at a 3 inch pipe post found in the occupied West line of said 234.61 acre tract, and being in the East line of Comanche County Road Number 376, from which the occupied Northwest corner of said 234.61 acre tract bears, N 17° 09' 26" E 1793.55 feet, for the Northwest corner of this tract;

THENCE, S 72° 28' 43" E 225.68 feet, with a fence, to a 3 inch pipe post, for the Northeast corner of this tract;

THENCE, with a fence, as follows, S 06° 13' 01" W 489.34 feet, to a 3 inch pipe post, and S 45° 13' 18" W 58.47 feet, to a 3 inch pipe post, for the Southeast corner of this tract;

THENCE, N 69° 08' 20" W 91.02 feet, with a fence, to a 3 inch pipe post, and N 60° 38' 21" W 154.23 feet, to a 1/2 inch iron rod set in a fence, in the East line of said County Road Number 376, for the Southwest corner of this tract;

THENCE, with the East line of said County Road Number 376, as follows, N 05° 11' 33" W 77.34 feet, with a fence, to a 3 inch pipe post, N 01° 32' 57" E 49.01 feet, to a 3 inch pipe post, and N 16° 06' 39" E 376.32 feet, with a fence, to the point of beginning and containing 3.14 acres of land.

TRACT TWO:

234.61 acres of land situated in Comanche County, Texas, in the Thomas Nunn Survey, Abstract No . 733, said tract of land is all of that same land that was surveyed by P.A. Pettit, the field notes of which is re corded in Volume H, Page 558, of the Comanche County Surveyor's Records. This survey is also all of that same land that Frank Phillips, et al, deeded to J. T. Kennedy, et ux, on September 15, 1942, by deed recorded in Vol. 219, Page 377, Deed Records of Comanche County, Texas, described as follows:

BEGINNING at the NE corner of said Thomas Nunn Survey;

THENCE N 71 deg. W 1762 feet along the North line of said Nunn Survey to a point in the center of a public road leading Westerly;

THENCE S 19 deg. W 2420 feet along a fence line located on the Westerly line of a 30 foot public road to a point;

THENCE S 70 deg. E 118 feet to a point;

THENCE S 19 deg .W 3662 feet going most of the way along a fence line located on the Westerly line of a 40 foot public road to the SW corner of said Kennedy tract;

THENCE S 71 deg. 57' West 1630 feet going part of the way along the remains of an old fence line and part of the way along an old fence line to a point on the East line of said Thomas Nunn Survey;

THENCE N 19 deg. 8 E 6055 feet going most of the way along an old fence line to the place of beginning.

SAVE AND EXCEPT:

Being 3.14 acres of land, situated in Comanche County, Texas, out of the THOMAS NUNN SURVEY, ABSTRACT NUMBER 733, and being out of a 234.61 acre tract of land that is described in a deed from Willie N. Kennedy Hillhouse, et vir, to William R, Miller, et ux, recorded in Volume 306 at Page 407, Deed Records of Comanche County, Texas, and further described as follows;

BEGINNING, at a 3 inch pipe post found in the occupied West line of said 234.61 acre tract, and being in the East line of Comanche County Road Number 376, from which the occupied Northwest corner of said 234.61 acre tract bears, N 17° 09' 26" E 1793.55 feet, for the Northwest corner of this tract;

THENCE, S 72° 28' 43" E 225.68 feet, with a fence, to a 3 inch pipe post, for the Northeast corner of this tract;

THENCE, with a fence, as follows, s 06° 13' 01" w 489.34 feet, to a 3 inch pipe post, and s 45° 13' 18" W 58.47 feet, to a 3 inch pipe post, for the Southeast corner of this tract; THENCE, N 69° 08' 20" w 91.02 feet, with a fence, to a 3 inch pipe post, and N 60° 38' 21" W 154.23 feet, to a 1/2 inch iron rod set in a fence, in the East line of said County Road Number 376, for the Southwest corner of this tract;

THENCE, with the East line of said County Road Number 376, as follows, N 05° 11' 33" w 77.34 feet, with a fence, to a 3 inch pipe post, N 01° 32' 57" E 49.01 feet, to a 3 inch pipe post, and N 16° 06' 39" E 376.32 feet, with a fence, to the point of beginning and containing 3.14 acres of land.

Reservations from Conveyance:

A reservation of an undivided one-half (1/2) of Grantor's undivided interest in oil, gas and other hydrocarbons in and under and that may be produced from the lands herein conveyed. For the same consideration, Grantor grants, sells and conveys to Grantee the executive right in the oil, gas and hydrocarbons herein reserved to Grantor, to exercise such right on behalf of Grantor, and Grantor's heirs or assigns as a fiduciary. The term "executive right" as used herein means the right to make oil and gas leases in order to develop the oil, gas and other hydrocarbons reserved to Grantor without the joinder or ratification of Grantor.

Exceptions to Conveyance and Warranty:

Liens described as part of the Consideration and any other liens described in this deed as being either assumed or subject to which title is taken; validly existing easements, rights-of-way, and prescriptive rights, whether of record or not; any and all validly existing restrictions, covenants, conditions and easements, if any, whether of record or not; any and all validly existing oil and gas leases, mineral interests, and water interests outstanding in persons other than Grantor, and other instruments, other than conveyances of the surface fee estate, that affect the Property; validly existing rights of adjoining owners in any walls and fences situated on a common boundary, if any, whether or record or not; any discrepancies, conflicts, or shortages in area or boundary lines, if any, whether of record or not; any encroachments or overlapping of improvements, if any, whether of record or not; all rights, obligations, and other matters arising from and existing by reason of any zoning laws, regulations and ordinances of municipal and/or other governmental authorities, if any, whether filed of record or not; and taxes for the current year, which Grantee assumes and agrees to pay, and subsequent assessments for that and prior years due to change in land usage, ownership, or both, the payment of which Grantee assumes.

Grantor, for the Consideration and subject to the Reservations from Conveyance and the Exceptions to Conveyance and Warranty, grants, sells, and conveys to Grantee the Property, together with all and singular the rights and appurtenances thereto in any way belonging, to have and to hold it to Grantee and Grantee's heirs, successors, and assigns forever. Grantor binds Grantor and Grantor's heirs and successors to warrant and forever defend all and singular the Property to Grantee and Grantee's heirs, successors, and assigns against every person whomsoever lawfully claiming or to claim the same or any part thereof, except as to the Reservations from Conveyance and the Exceptions to Conveyance and Warranty.

When the context requires, singular nouns and pronouns include the plural.

imothy P. Stallings

Susan E. Stallings by Timothy P. Stallings,

her Attorney-In-Fact


STATE OF TEXAS

8 8 8

COUNTY OF COMANCHE

This instrument was acknowledged before me on 30th day of December, 2020, by Timothy

P. Stallings and Susan E. Stallings.



Notary Public, State of Texas

AFTER RECORDING RETURN TO: Comanche County Abstract Company 106 North Austin Street, Comanche, TX 76442

FILED FOR RECORD

JAN 5 2021

Rusy Sulvy Clerk, County Court Comanche Co., Texas

CCAC

FILED

AT 3-30 O'CLOCK P M ON THE 5th DAY OF January

COUNTY CLERK, COMANCHE CO. JEXAS

. . .

CCAC (4) 38°

STATE OF TEXAS COUNTY OF COMANCHE

I hereby certify that this instrument was FILED on the date and at the time stamped hereon by me and was duly RECORPED in the Velume and Page of the Page of Records of Comanche County, Toxas.



1080 PAGE 321 RECORDED 1-6-2021 VOL. 1080

NOTICE OF CONFIDENTIALITY RIGHTS: IF YOU ARE A NATURAL PERSON, YOU MAY REMOVE OR STRIKE ANY OR ALL OF THE FOLLOWING INFORMATION FROM ANY INSTRUMENT THAT TRANSFERS AN INTEREST IN REAL PROPERTY BEFORE IT IS FILED FOR RECORD IN THE PUBLIC RECORDS: YOUR SOCIAL SECURITY NUMBER OR YOUR DRIVER'S LICENSE NUMBER.

General Warranty Deed

Date:

April 7, 2021

Grantor:

Bruce Black and Jeanna Black, husband and wife PO Box 705, Hamilton, Hamilton County, Texas 76531

Grantee:

Artesian Ranch, LLC, a Texas Limited Liability Company 4519 11th Street, Lubbock, Lubbock County, Texas 79416

Consideration:

TEN AND NO/100 DOLLARS (\$10.00) and other good and valuable consideration, the receipt and sufficiency of which are hereby acknowledged.

Property (including any improvements):

58.98 acres of land out of the Thomas Nunn Survey, Abstract No. 733, and the B. Humphries Survey, Abstract No. 438, situated in Comanche County, Texas, made for W. H. Hayes and described as follows:

BEGINNING at a 1-1/4" pecan stk. set for the East line of the Thos. Nunn Survey, from which point the NE corner of said Nunn Survey bears N 19° 08' E 2180.0 vrs. (deed call) and for the NE corner of this tract;

THENCE N 72° 17' W partially with old wire fence, at 21.0 vrs. cross center of a branch, at 208.0 vrs. cross center of Leon River, at 328.0 vrs. A 1" x 2" stk. set for the NW corner of this tract;

THENCE S 19° 14' W at at 49.0 vrs. cross center of Leon River at approximately 160 vrs. intersect public road, continuing with said road approximately 1 vara West of wire fence on East side of said road, at 804.0 vrs. cross center of a branch, at 1047.0 vrs. a point in the North R/W of State Highway No. 36, from which point a fence corner post bears S 81° 20' E 1.1 vrs. for the SW corner of this tract;

THENCE S 81° 20' E with said R/W and wire fence, 330.0 vrs. to a point in said R/W from which point an 8" L. O. post bears N 81° 20' W 0.5 vrs. for the SE corner of this tract;

THENCE N 19° 21' E for the East line of the B. Humphrey and Thos. Nunn Surveys, at 781.6 vrs. cross center of a creek, at 959.6 vrs. recross said creek, at 995.2 vrs. to the place of beginning, being approximately 20.50 acres out of the Thos. Nunn Survey and

38.48 acres out of the B. Humphrey Survey, in all containing 58.98 acres, and being out of the North part of a certain 106 acre tract described in deed dated 8-29-06, from the E. C. Tatum, et al, to J. R. Tatum.

Reservations from Conveyance:

None

Exceptions to Conveyance and Warranty:

Liens described as part of the Consideration and any other liens described in this deed as being either assumed or subject to which title is taken; validly existing easements, rightsof-way, and prescriptive rights, whether of record or not; any and all validly existing restrictions, covenants, conditions and easements, if any, whether of record or not; any and all validly existing oil and gas leases, mineral interests, and water interests outstanding in persons other than Grantor, and other instruments, other than conveyances of the surface fee estate, that affect the Property; validly existing rights of adjoining owners in any walls and fences situated on a common boundary, if any, whether or record or not; any discrepancies, conflicts, or shortages in area or boundary lines, if any, whether of record or not; any encroachments or overlapping of improvements, if any, whether of record or not; all rights, obligations, and other matters arising from and existing by reason of any zoning laws, regulations and ordinances of municipal and/or other governmental authorities, if any, whether filed of record or not; and taxes for the current year, which Grantee assumes and agrees to pay, and subsequent assessments for that and prior years due to change in land usage, ownership, or both, the payment of which Grantee assumes.

Grantor, for the Consideration and subject to the Reservations from Conveyance and the Exceptions to Conveyance and Warranty, grants, sells, and conveys to Grantee the Property, together with all and singular the rights and appurtenances thereto in any way belonging, to have and to hold it to Grantee and Grantee's heirs, successors, and assigns forever. Grantor binds Grantor and Grantor's heirs and successors to warrant and forever defend all and singular the Property to Grantee and Grantee's heirs, successors, and assigns against every person whomsoever lawfully claiming or to claim the same or any part thereof, except as to the Reservations from Conveyance and the Exceptions to Conveyance and Warranty.

When the context requires, singular nouns and pronouns include the plural.

Bruce Black

Grana Black

Jeanna Black

Th and Jeann		nt was acknow	wledged befor	e me on <u>1</u> day o	f April, 20	21, by Bruce Black
Comanch	CORDING Re County A	MANDY BLAC Notary Put STATE OF TI ID#124255: y Comm. Exp. Jur ETURN TO: bstract Comp Comanche, TX	exAS 386 16 25, 2022	VandySlac ary Public)State of Mandy Blo	tull Texas	LK.
General W	arranty Deed	Black to Artesi	an Ranch 2021-	1100-CCAC		Page 3 of 3
FILED	8th_	_ DAY OF _	April	, 2021, AT	8:30	O'CLOCK A.M.
RECORDED	9th	_DAY OF _	April	2021, AT	9:00	O'CLOCK A .M.
VERIFIED BY:	PAGE 3	ward 80	dur	RUBY _DEPUTY	LESLEY, C	OMANCHE COUNTY CLER

STATE OF TEXAS

COUNTY OF Hamilton

Attachment D

Marshall Criteria

- **a.** This application meets the administrative code requirements for an amendment to a water use permit pursuant to TWC Chapter 11 and Title 30 TAC Ch. 281, 295, and 297.
- **<u>b.</u>** The specific proposed use of water in this amendment application is for agricultural crop irrigation. Beneficial use is defined in TWC §11.002 #4 as, "...use of the amount of water which is economically necessary for a purpose authorized by this chapter, when reasonable intelligence and reasonable diligence are used in applying the water to that purpose and shall include conserved water (TWC§11.002 #4)."

For agricultural crop irrigation, the submitted application meets the following criteria outlined in TWC Section 11 as beneficial use: TWC §11.023 #2 clearly identifies agricultural use as a purpose for which water may be, "appropriated, stored or diverted," if the water has not been set aside, or needed to meet freshwater and downstream instream flow needs (TWC §11.023 #2). Agricultural use is defined in TWC §11.002 #12 (A) as, "cultivating the soil to produce crops for human food, animal feed...," which is the applicant's proposed purposes (TWC §11.002 #12 A).

- **<u>c.</u>** No detrimental effects are anticipated to public welfare, including the well-being of humans and the environment, as a result of the proposed amendment.
- **d.** No effects are anticipated as a result of the proposed amendment on groundwater or groundwater recharge.
- **e.** Artesian Ranch, LLC, is located within the Region G Planning Group (Brazos). The proposed amendment addresses a water supply need that is consistent with state and regional water plan management strategies pertaining to irrigation.

Conservation practices are implemented to reduce evaporation and eliminate runoff during times when the irrigation systems are run. The irrigation systems used are typically operated in the early morning or late evening hours when the temperature is lower to reduce evaporation. Irrigation is closely monitored on site and the systems are shut down when or before the soil reaches its water holding capacity. This conservation practice prevents over-watering of the field and eliminates wasteful runoff.

Brush/weed control is also practiced to aid in water conservation. Weeds and invasive species are killed or removed to reduce unwanted water consumption, thus leaving more irrigation water in the soil to be utilized by the production crop as intended.

Land leveling is also utilized on cultivated land to increase water infiltration into the soil and eliminate water runoff when irrigating.

- *Conservation/management strategies (BMPs) can be located in the 2021 Brazos G Regional Water Plan Volume II-Irrigation Water Conservation Section-pgs. 2-24 & 12-25.
- **<u>f.</u>** A Water Conservation is attached (Attachment E). A Drought Contingency Plan is not required with this application.

g. The proposed amendment changes the diversion locations and increases the irrigable acreage for the combined total of the water allotted in the permit. No additional allocations of state water or diversion rate are being requested. As a result of the proposed amendment, no impact on water right holders or the environment is anticipated.

Attachment E



Texas Commission on Environmental Quality

Water Availability Division MC-160, P.O. Box 13087 Austin, Texas 78711-3087 Telephone (512) 239-4691, FAX (512) 239-2214

System Inventory and Water Conservation Plan for Individually-Operated Irrigation Systems

This form is provided to assist entities in developing a water conservation plan for individually-operated irrigation systems. If you need assistance in completing this form or in developing your plan, please contact the Conservation staff of the Resource Protection Team in the Water Availability Division at (512) 239-4691.

Additional resources such as best management practices (BMPs) are available on the Texas Water Development Board's website http://www.twdb.texas.gov/conservation/BMPs/index.asp. The practices are broken out into sectors such as Agriculture, Commercial and Institutional, Industrial, Municipal and Wholesale. BMPs are voluntary measures that water users use to develop the required components of Title 30, Texas Administrative Code, Chapter 288. BMPs can also be implemented in addition to the rule requirements to achieve water conservation goals.

Contact Information

Name:	Artesian Ranch, LLC		
Address:	4519 11th Street, Lubbock, TX 79	416	
Telephone Number:	(806) 789-9292	Fax: (
Form Completed By:	Richard George		
Title:	Environmental Consultant		
Signature:	JAK King	Date: 8	1261 2021

A water conservation plan for agriculture use (individual irrigation user) must include the following requirements (as detailed in 30 TAC Section 288.4). If the plan does not provide information for each requirement, you must include in the plan an explanation of why the requirement is not applicable.

I. BACKGROUND DATA

A. Water Use

- 1. Annual diversion appropriated or requested (in acre-feet): 150
- 2. In the table below, list the amount of water (in acre-feet) that is or will be diverted monthly for irrigation during the year.

Actual totals may vary monthly depending on weather conditions (i.e. heat, precipitation, wind, etc... not to exceed 285

January	February	Marsh	April
10	10	10	10
May	June	July	August
17	17	18	18
September	October	November	December
10	10	10	10
		Total All Months	150

3. In the table below, list the type of crop(s), growing season, and acres irrigated per year.

Type of crop	Growing Season (Months)	Acres irrigated/year
Coastal Bermuda	April-September	800
Sorghum	March-August	330
Wheat	September-March	330 (Same as Sorghum)
Native	JanDec.	967.121
	Total acres irrigated	2,097.121

4. Are crops rotated seasonally or annually? \underline{X} Yes

If yes, please describe: Cultivated crops are rotated seasonally.

5. Describe soil type (including permeability characteristics, if applicable).

Dominant soils are clays, loams, sandy clays & sandy loams.

B. Irrigation system information

1. Describe the existing irrigation method or system and associated equipment including pumps, flow rates, plans, and/or sketches of system the layout. Include the rate (in gallons per minute or cubic feet per second) that water is diverted from the source of supply. If this WCP is submitted as part of a water right application, verify that the diversion volumes and rates are consistent with those in the application.

Existing irrigation systems are center pivots fitted with MESA drop nozzles for increased efficiency in application and reduced evaporation losses. The pivots are fed by a Berkley floating pump rated for a maximum application rate of 950 gpm. Water is conveyed from the pump to the pivots via sealed pipeline. As more technological advances are made, the applicant will upgrade the systems accordingly when it is economically feasable. Future additions may be made with the possibility of additional pumps and center pivots being installed. The systems will be run at or below the diversion rate authorized in the water right permit when pumping adjudicated water.

TCEQ-10238 (Rev. 06/2019) Page 3 of 5

2. Describe the device(s) and/or method(s) used to measure and account for the amount of water diverted from the supply source, and verify the accuracy is within plus or minus 5%.

A micrometer brand flowmeter is installed on the diversion pipe with a +/- accuracy rating of 5%.

3. Provide specific, quantified 5-year and 10-year targets for water savings including, where appropriate, quantitative goals for irrigation water use efficiency and a pollution abatement and prevention plan below in 3(a) and 3(b). Water savings may be represented in acre-feet or in water use efficiency. If you are not planning to change your irrigation system in the next five or ten years, then you may use your existing efficiencies or savings as your 5-year and /or 10-year goals. Please provide an explanation in the space provided below if you plan to use your existing efficiencies or savings.

The current pivot efficiency ratings are estimated at 85%. Although not currently planned, any future modifications made to the equipment will maintain or increase the current efficiency of the existing systems and any new systems installed will target an 85% or higher efficiency rating as well.

Quantified 5-year and 10-year targets for water savings:

a. 5-year goal:

Savings in acre-feet or system efficiency as a percentage 85 %

b. 10-year goal:

Savings in acre-feet or system efficiency as a percentage 85 %

(Examples of Typical Efficiencies for Various Types of Irrigation Systems - Surface: 50-80%; Sprinkler: 70-85%; LEPA: 80-90%; Micro-irrigation: 85-95%)

4. If there is an existing irrigation system, have any system evaluations been performed on the efficiency of the system?

☐ Yes X No

If yes, please provide the date of the evaluation, evaluator's name and the results of the evaluation:

C. Conservation practices

1. Describe any water conserving irrigation equipment, application system or method in the irrigation system (e.g., surge irrigation, low pressure sprinkler, drip irrigation, nonleaking pipe).

Existing center pivots are fitted with high efficiency MESA drop nozzles and the systems are fed by a sealed pipeline to avoid leaks/waste.

2. Describe any methods that will be used for water loss control and leak detection and repair.

All irrigation equipment is routinely maintained and repaired to maintain maximum operating efficiency. The systems are closely monitored during operation and any leaks found during inspections are promptly repaired to avoid water losses and increase conservation.

- Describe any water-saving scheduling or practices to be used in the application of water (e.g., irrigation only in early morning, late evening or night hours and/or during lower temperatures and winds) and methods to measure the amount of water applied (e.g. soilmoisture monitoring).
 - The center pivot irrigation systems are run during optimal weather conditions such as low wind, early morning, or late evening to avoid high losses due to wind and evaporation.
- 4. Describe any water-saving land improvements or plans to be incorporated into the irrigation practices for retaining or reducing runoff and increasing infiltration of rain and irrigation water (e.g., land leveling, conservation tillage, furrow diking, weed control, terracing, etc.).
 - Weed control practices are implemented throughout the year to rid out weeds and unwanted/invasive plants. Land leveling & terracing are also practiced where applicable to eliminate runoff from steep slopes and increase the infiltration rate of the water into the soil.
- 5. Describe any methods for recovery and reuse of tail water runoff.
 - Center pivots are monitored during operation and fields are not watered over their water holding capacity. Irrigation systems are shut off before any tail water runoff occurs.
- 6. Describe any other water conservation practices, methods, or techniques for preventing waste and achieving conservation.
 - All irrigation equipment is maintained to operate at the highest level of efficiency and is monitored during operation to prevent any water waste and achieve maximum water conservation.

II. WATER CONSERVATION PLANS SUBMITTED WITH A WATER RIGHT APPLICATION FOR NEW OR ADDITIONAL STATE WATER

Water Conservation Plans submitted with a water right application for New or Additional State Water must include data and information which:

- 1. support the applicant's proposed use of water with consideration of the water conservation goals of the water conservation plan;
- 2. evaluates conservation as an alternative to the proposed appropriation; and
- 3. evaluates any other feasible alternative to new water development including, but not limited to, waste prevention, recycling and reuse, water transfer and marketing, regionalization, and optimum water management practices and procedures.


Additionally, it shall be the burden of proof of the applicant to demonstrate that no feasible alternative to the proposed appropriation exists and that the requested amount of appropriation is necessary and reasonable for the proposed use.

Attachment F

Addendum to Worksheet 5.0



1.) Upper Limit of Diversion Reach #1 Facing Upstream



2.) Upper Limit of Diversion Reach #1 Facing Downstream



3.) Lower Limit of Diversion Reach #1 Facing Upstream



4.) Lower Limit of Diversion Reach #1 Facing Downstream



5.) Upper Limit of Diversion Reach #2 Facing Upstream



6.) Upper Limit of Diversion Reach #2 Facing Downstream



7.) Lower Limit of Diversion Reach #2 Facing Upstream



8.) Lower Limit of Diversion Reach #2 Facing Downstream