TCEQ Interoffice Memorandum

TO:	Office of the Chief Clerk Texas Commission on Environmental Quality
THRU:	Chris Kozlowski, Team Leader Water Rights Permitting Team
FROM:	Hal E. Bailey, Jr., Project Manager Water Rights Permitting Team
DATE:	April 27, 2020
SUBJECT:	Chester E. Dickson and Linda Diane Dickson ADJ 2949 CN602436545, CN602436552, RN103928727 Application No. 12-2949B to Amend Certificate of Adjudication No. 12-2949 Texas Water Code § 11.122, Requiring Mailed and Published Notice Nolan Creek, Brazos River Basin

Bell County

The application and fees were received on November 8, 2019. Additional information was received on March 13 and 16, 2020. The application was declared administratively complete and accepted for filing with the Office of the Chief Clerk on April 27, 2020. Published and mailed notice to water right holders of record in the Brazos River Basin required pursuant to Title 30 Texas Administrative Code (TAC) § 295.151. All fees have been paid and the application is sufficient for filing.

Hal C. Bailey, Jr. Hal E. Bailey, Jr., Project Manager

Hal E. Bailey, Jr., Project Manager Water Rights Permitting Team Water Rights Permitting and Availability Section



Jon Niermann, *Chairman* Emily Lindley, *Commissioner* Bobby Janecka, *Commissioner* Toby Baker, *Executive Director*



TEXAS COMMISSION ON ENVIRONMENTAL QUALITY

Protecting Texas by Reducing and Preventing Pollution

April 27, 2020

Ms. Sara Thornton Lloyd Gosselink Rochelle & Townsend 816 Congress Avenue, Suite 1900 Austin, Texas 78701-2478

RE: Chester E. Dickson and Linda Diane Dickson ADJ 2949 CN602436545, CN602436552, RN103928727 Application No. 12-2949B to Amend Certificate of Adjudication No. 12-2949 Texas Water Code § 11.122, Requiring Mailed and Published Notice Nolan Creek, Brazos River Basin Bell County

Dear Ms. Thornton:

This acknowledges receipt, on March 13 and 16, 2020, of additional information.

The application was declared administratively complete and filed with the Office of the Chief Clerk on April 27, 2020. Staff will continue processing the application for consideration by the Executive Director.

Please be advised that additional information may be requested during the technical review phase of the application process.

If you have any questions concerning the application, please contact me via email at hal.bailey@tceq.texas.gov or at (512) 239-4615.

Sincerely,

Hal C. Bailey

Hal E. Bailey, Jr., Project Manager Water Rights Permitting Team Water Rights Permitting and Availability Section



Ms. Thornton's Direct Line: (512) 322-5876

816 Congress Avenue, Suite 1900 Austin, Texas 78701 Telephone: (512) 322-5800 Facsimile: (512) 472-0532

RECEIVED

MAR 16 2020

Water Availability Division

March 13, 2020

Mr. Hal Bailey Jr. Water Rights Permitting Team (MC 160) Water Rights Permitting and Availability Section Texas Commission on Environmental Quality P.O. Box 13087 Austin, Texas 78711-3087

VIA FIRST-CLASS MAIL AND ELECTRONIC TRANSMISSION

 Re: Chester E. Dickson and Linda Diane Dickson ADJ 2949
 CN602436545, CN602436552, RN103928727
 Application No. 12-2949B to Amend Certificate of Adjudication No. 12-2949 Texas Water Code § 11.122, Requiring Mailed and Published Notice Nolan Creek, Brazos River Basin Bell County (3274-0)

Dear Mr. Bailey:

This letter is submitted on behalf of my clients, Chester E. Dickson and Linda Diane Dickson (the "Applicants"), as a response to the Request for Information (the "RFI") that we received from the Texas Commission on Environmental Quality dated February 13, 2020, in connection with the above-referenced application.

Response to Request No. 1:

1. Please review the attached map and confirm the diversion points are correctly identified.

Diversion Point No. 1 is not correctly identified in the attached map. The correct Diversion Point No. 1 coordinates are as follows: 31.077495 N, -97.49642 W. Diversion Point Nos. 2 and 3 are correct. Please see **Exhibit A**, enclosed, for a map that includes the correct Diversion Point No. 1 coordinates. These coordinates for Diversion Point No. 1 are different than the coordinates originally submitted in the application because those coordinates were incorrect.

Response to Request No. 2:

2. Provide a completed application listing Diane M. Dickson as a co-applicant or provide consent from Diane M. Dickson. Staff notes Diane M. Dickson is listed as part owner of

March 13, 2020 Page 2

the submitted Warranty Deeds, Property ID Nos. 346691, 419252, 29291, 29292, 29282, 29274, and 8672. Note, that the application must be in the name(s) of all landowners as shown on the deeds; otherwise, consent of the application must be provided from all landowners not joining the application, pursuant to Title 30 Texas Administrative Code (TAC) §295.32(a)(5).

Linda D. Dickson, a co-applicant, is the same individual as Diane M. Dickson. Linda previously changed her name from Diane to Linda. Thus, Linda D. Dickson is the part owner of the submitted Warranty Deeds, Property ID Nos. 346691, 419252, 29291, 29292, 29282, 29274, and 8672.

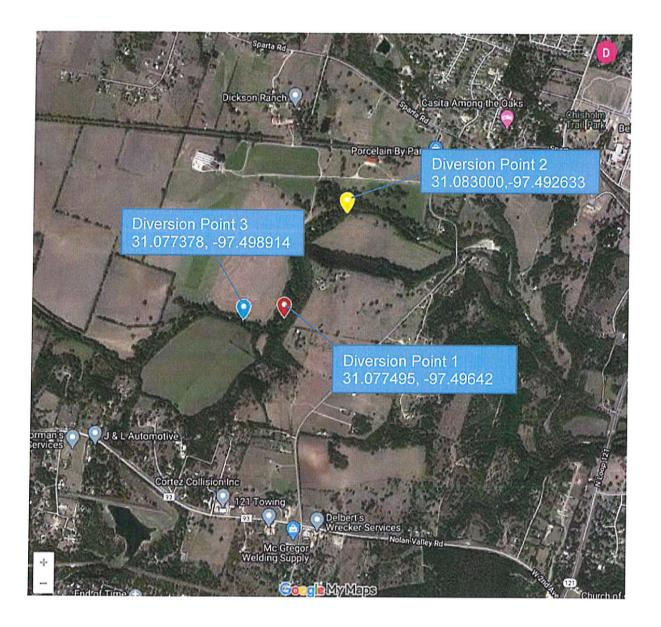
On behalf of the Applicants, we trust this information is useful and affirmatively addresses the matters included in the RFI. If you have any questions, please do not hesitate to contact me at (512) 322-5876 or at

Sincerely, Sara R. Thornton

SRT/dmb 8013653 ENCLOSURES

cc: Mr. Bob George Ms. Lauren C. Thomas

Exhibit A





Jon Niermann, *Chairman* Emily Lindley, *Commissioner* Bobby Janecka, *Commissioner* Toby Baker, *Executive Director*



TEXAS COMMISSION ON ENVIRONMENTAL QUALITY

Protecting Texas by Reducing and Preventing Pollution

February 13, 2020

Ms. Sara R. Thornton Lloyd Gosselink Rochelle & Townsend 816 Congress Avenue, Suite 1900 Austin, Texas 78701-2478

CERTIFIED MAIL

9489 0090 0027 6002 9294 82

RE: Chester E. Dickson and Linda Diane Dickson ADJ 2949 CN602436545, CN602436552, RN103928727 Application No. 12-2949B to Amend Certificate of Adjudication No. 12-2949 Texas Water Code § 11.122, Requiring Mailed and Published Notice Nolan Creek, Brazos River Basin Bell County

Dear Ms. Thornton:

This acknowledges receipt, on November 8, 2019, of the referenced application and fees in the amount of \$1,109.84 (Receipt No. M004751, copy enclosed).

Additional information is required before the application can be declared administratively complete.

- 1. Please review the attached map and confirm the diversion points are correctly identified.
- 2. Provide a completed application listing Diane M. Dickson as a co-applicant or provide consent from Diane M. Dickson. Staff notes Diane M. Dickson is listed as part owner of the submitted Warranty Deeds, Property ID Nos. 346691, 419252, 29291, 29292, 29282, 29274, and 8672. Note, that the application must be in the name(s) of all landowners as shown on the deeds; otherwise, consent of the application must be provided from all landowners not joining the application, pursuant to Title 30 Texas Administrative Code (TAC) § 295.32(a)(5).

Please provide the requested information and fees by March 16, 2020 or the application may be returned pursuant to 30 TAC § 281.18.


If you have any questions concerning this matter, please contact me via email at hal.bailey@tceq.texas.gov or by telephone at (512) 239-4615.

Sincerely, NE. Bailey

Hal E. Bailey, Jr., Project Manager Water Rights Permitting Team Water Rights Permitting and Availability Section

Enclosures

P.O. Box 13087 • Austin, Texas 78711-3087 • 512-239-1000 • tceq.texas.gov



															8		,					WIR USE PERMITS	tee heacription				TCEQ 13-NOV-19 09:06 AM	M and	•
					WATER USE PERMITS	WUP	MUE				WATER USE PERMITS	đnm	MUB		WATER USE PERMITS	đΩM	MUB			WATER USE PERMITS	ADM	WUP	Account Name	Accounc#	Fee Code		09:06 AM		
÷		TOWNSEND PC	ROCHELLE &	GOSSELINK	TTOXD	ADJ2949	M004751	TOWNSEND PC	ROCHELLE &	GOSSELINK	LTOAD	ADJ2948	M004750	ELISABETH K	MORGAN,		M004749	LLC	CREEK RANCH	SISTER	5321	M004748	Paid In By	Ref#2	Ref#1		÷	TCEQ - A/R RECEIPT REPORT BY ACCOUNT NUMBER	
					VHERNAND	111219	37485				VHERNAND	111219	37486		VHERNAND	111219	6439			VHERNAND	111219	109	User Data	Card Auth.	Check Number			REPORT BY	
				l	CX	N					CX	N			CK	N				CX	N		Red Code	Tran Code	r CC Type			ACCOUNT NU	
					CCCTODO		BS00076576					D0801395	BS00076576			D0801395	BS00076576		*		D0801395	BS00076576	Document#	Slip Key				MBER	
						77 NON-73	13-WOW-18						13-NOV-19				13-NOV-19		100			13-NOV-19	<u>Tran Date</u>	ť		East 1616	AON		
	Page 8 of 9					-\$1,109.84				¢.		-91,109.84				- 4100.00			×1		00.0076-		Tran Amount		Sand States of S		NOV 3 & 2019	E CEIVE	

· · ·

E.

· · · ·



Ms. Thornton's Direct Line: (512) 322-5876

816 Congress Avenue, Suite 1900 Austin, Texas 78701 Telephone: (512) 322-5800 Facsimile: (512) 472-0532

www.lglawfirm.com

November 8, 2019

Ms. Amy Settemeyer (MC 160) Water Rights Permitting and Availability, Manager Texas Commission on Environmental Quality Building F, Room 3101 12100 Park 35 Circle Austin, Texas 78753

VIA HAND DELIVERY AND ELECTRONIC TRANSMISSION

Re: Application for an Amendment to Certificate of Adjudication 12-2949A Pursuant to Texas Water Code § 11.122 Chester E. and Linda D. Dickson (3274-00)

Dear Amy,

Please find enclosed (1) original and six (6) copies of an application to amend Certificate of Adjudication 12-2949A (the "Application") filed on behalf of my client, Mr. Chester E. Dickson and Mrs. Linda D. Dickson. Attached is my firm's check in the amount of \$1,109.84 submitted as payment for the Application fees. On behalf of the Dickson's, please consider me your contact for processing this Application.

We look forward to working with you and your staff in processing this Application. Should you have any questions or concerns, do not hesitate to contact me at your convenience.

Sincerely, Sara Thornton/let

Sara Thornton

RECEIVED NOV 0 8 2019 Water Availability Division

SRT/dmb Enclosures

cc: Mr. Bob George Ms. Lauren C. Thomas Texas Commission on Environmental Quality Application for an Amendment to Certificate of Adjudication 12-2949A Chester E. and Linda Diane Dickson



November 2019

Texas Commission on Environmental Quality

Application for an Amendment to

Certificate of Adjudication 12-2949A

Chester E. and Linda Diane Dickson

Submitted to:

Texas Commission on Environmental Quality Water Supply Division, Water Rights Permitting (MC-160) 12100 Park 35 Circle Austin, Texas 78753

Prepared for:

Chester E. and Linda Diane Dickson 2699 Sparta Road Belton, Texas 76513

Prepared by:

Lloyd Gosselink Rochelle & Townsend, P.C. 816 Congress Ave., Suite 1900 Austin, Texas 78701

Chester E. and Linda Diane Dickson Application to Amend Certificate of Adjudication 12-2949A

CONTENTS	TAB NUMBER
Administrative Report	1
Technical Report	2
Worksheets 1.0-8.0	3
Attachments:	
1 Addendum: Summary of Request	4
2 Certificate of Adjudication No. 12-2948, as amended	5
3 Certificate of Adjudication No. 12-2949, as amended	6
4 Addendum: Marshall Criteria	7
5 Project Map	8
6 Original Photographs	9
7 Plat Map of Dickson Ranch	10
8 Table of Properties and Recorded Deeds for Irrigated Lan	d 11
9 System Inventory and Water Conservation Plan	12
10 Copy of Check	13

TAB 1

TEXAS COMMISSION ON ENVIRONMENTAL QUALITY

TCEQ WATER RIGHTS PERMITTING APPLICATION

ADMINISTRATIVE INFORMATION CHECKLIST

Complete and submit this checklist for each application. See Instructions Page. 5. APPLICANT(S): Chester E. Dickson and Linda Diane Dickson

Indicate whether the following items are included in your application by writing either Y (for yes) or N (for no) next to each item (all items are <u>not</u> required for every application).

Y/N	Y/N
Administrative Information Report	Worksheet 3.0
Additional Co-Applicant Information	Additional W.S 3.0 for each Point
Additional Co-Applicant Signature Pages	Recorded Deeds for Diversion Points
Written Evidence of Signature Authority	Consent For Diversion Access
Technical Information Report	N Worksheet 4.0
USGS Map (or equivalent)	NTPDES Permit(s)
Map Showing Project Details	WWTP Discharge Data
Original Photographs	N_24-hour Pump Test
Water Availability Analysis	Groundwater Well Permit
Y Worksheet 1.0	N Signed Water Supply Contract
YRecorded Deeds for Irrigated Land	N Worksheet 4.1
N Consent For Irrigation Land	N Worksheet 5.0
N Worksheet 1.1	Addendum to Worksheet 5.0
N Addendum to Worksheet 1.1	Worksheet 6.0
Y Worksheet 1.2	Water Conservation Plan(s)
Addendum to Worksheet 1.2	
N Worksheet 2.0	Documentation of Adoption
N Additional W.S 2.0 for Each Reservoir	N Worksheet 7.0
NDam Safety Documents	Accounting Plan
Notice(s) to Governing Bodies	Worksheet 8.0
N Recorded Deeds for Inundated Land	
NConsent For Inundation Land	1003
For Commission Use Only:	
Proposed/Current Water Right Number:	
Basin: Watermaster area Y/M	J:

_____ Watermaster area Y/N: ______



ADMINISTRATIVE INFORMATION REPORT

The following information is required for all new applications and amendments.

***Applicants are strongly encouraged to schedule a pre-application meeting with TCEQ Staff to discuss Applicant's needs prior to submitting an application. Call the Water Rights Permitting Team to schedule a meeting at (512) 239-4691.

1. TYPE OF APPLICATION (Instructions, Page. 6)

Indicate, by marking X, next to the following authorizations you are seeking.

____New Appropriation of State Water

X _____Amendment to a Water Right *

_____ Bed and Banks

*If you are seeking an amendment to an existing water rights authorization, you must be the owner of record of the authorization. If the name of the Applicant in Section 2, does not match the name of the current owner(s) of record for the permit or certificate or if any of the co-owners is not included as an applicant in this amendment request, your application could be returned. If you or a co-applicant are a new owner, but ownership is not reflected in the records of the TCEQ, submit a change of ownership request (Form TCEQ-10204) prior to submitting the application for an amendment. See Instructions page. 6. Please note that an amendment application may be returned, and the Applicant may resubmit once the change of ownership is complete.

Please summarize the authorizations or amendments you are seeking in the space below or attach a narrative description entitled "Summary of Request."

See Attachment 1 (Tab 4)-Addendum: Summary of Request

2. APPLICANT INFORMATION (Instructions, Page. 6)

a. Applicant

Indicate the number of Applicants/Co-Applicants 2 (Include a copy of this section for each Co-Applicant, if any)

What is the Full Legal Name of the individual or entity (applicant) applying for this permit? Chester E. Dickson

(If the Applicant is an entity, the legal name must be spelled exactly as filed with the Texas Secretary of State, County, or in the legal documents forming the entity.)

If the applicant is currently a customer with the TCEQ, what is the Customer Number (CN)? You may search for your CN on the TCEQ website at <u>http://www15.tceq.texas.gov/crpub/index.cfm?fuseaction=cust.CustSearch</u>

CN:⁶⁰²⁴³⁶⁵⁴⁵

. .

What is the name and title of the person or persons signing the application? Unless an application is signed by an individual applicant, the person or persons must submit written evidence that they meet the signatory requirements in *30 TAC § 295.14*.

First/Last Name: Chester E. Dickson

Title: Co-Owner/Co-Applicant

Have you provided written evidence meeting the signatory requirements in 30 TAC § 295.14, as an attachment to this application? $_{\rm N/\Delta}$

What is the applicant's mailing address as recognized by the US Postal Service (USPS)? You may verify the address on the USPS website at <u>https://tools.usps.com/go/ZipLookupAction!input.action</u>.

Name: Chester E. Dick	son						
Mailing Address: 2699 Sparta Road							
City: Belton	State: Texas	Z	CIP Code: 76513				

Indicate an X next to the type of Applicant:

X_Individual	Sole Proprietorship-D.B.A.
Partnership	Corporation
Trust	Estate
Federal Government	State Government
County Government	City Government
Other Government	Other

For Corporations or Limited Partnerships, provide: State Franchise Tax ID Number: N/A ______SOS Charter (filing) Number: N/A

2. APPLICANT INFORMATION (Instructions, Page. 6)

a. Applicant

Indicate the number of Applicants/Co-Applicants 2 (Include a copy of this section for each Co-Applicant, if any)

What is the Full Legal Name of the individual or entity (applicant) applying for this permit? Linda Diane Dickson

(If the Applicant is an entity, the legal name must be spelled exactly as filed with the Texas Secretary of State, County, or in the legal documents forming the entity.)

If the applicant is currently a customer with the TCEQ, what is the Customer Number (CN)? You may search for your CN on the TCEQ website at <u>http://www15.tceq.texas.gov/crpub/index.cfm?fuseaction=cust.CustSearch</u>

CN : 602436552 (leave blank if you do not yet have a CN).

What is the name and title of the person or persons signing the application? Unless an application is signed by an individual applicant, the person or persons must submit written evidence that they meet the signatory requirements in *30 TAC § 295.14*.

First/Last Name: Linda D. Dickson

Title: Co-Owner/Co-Applicant

Have you provided written evidence meeting the signatory requirements in 30 TAC § 295.14, as an attachment to this application? $_{\rm N/A}$

What is the applicant's mailing address as recognized by the US Postal Service (USPS)? You may verify the address on the USPS website at <u>https://tools.usps.com/go/ZipLookupAction!input.action</u>.

Name: Linda D. Dickson

1

Mailing Address: 2699 Sparta Road City: Belton State: Texas ZIP Code: 76513

Indicate an X next to the type of Applicant:

Sole Proprietorship-D.B.A.
Corporation
Estate
State Government
City Government
Other

For Corporations or Limited Partnerships, provide: State Franchise Tax ID Number: <u>N/A</u>_____SOS Charter (filing) Number: <u>M/A</u>_____

3. APPLICATION CONTACT INFORMATION (Instructions, Page. 9)

If the TCEQ needs additional information during the review of the application, who should be contacted? Applicant may submit their own contact information if Applicant wishes to be the point of contact.

First and Last Name: Sara R.	Thornt	on						
Title: Attorney								
Organization Name: Lloyd Gosselink Rochelle & Townsend								
Mailing Address: 816 Congress Ave Ste 1900								
City: Austin	State:	Texas	ZIP Code: 78701					
Phone No.: (512) 322-5876		Extension:						
Fax No.: (512) 472-0532		E-mail Addres	ss:					

4. WATER RIGHT CONSOLIDATED CONTACT INFORMATION (Instructions, Page. 9)

This section applies only if there are multiple Owners of the same authorization. Unless otherwise requested, Co-Owners will each receive future correspondence from the Commission regarding this water right (after a permit has been issued), such as notices and water use reports. Multiple copies will be sent to the same address if Co-Owners share the same address. Complete this section if there will be multiple owners and all owners agree to let one owner receive correspondence from the Commission. Leave this section blank if you would like all future notices to be sent to the address of each of the applicants listed in section 2 above.

I/We authorize all future notices be received on my/our behalf at the following:

First and Last Name: Chester and Linda Dickson								
Title: Co-Owners/Co-Applicants								
Organization Name:								
Mailing Address: 2699 Sparta Road								
City: Belton	State:	Texas	ZIP Code: 76513					
Phone No.: (713) 301-3990		Extension:						
Fax No.:		E-mail Addre	SS:					

5. MISCELLANEOUS INFORMATION (Instructions, Page. 9)

- a. The application will not be processed unless all delinquent fees and/or penalties owed to the TCEQ or the Office of the Attorney General on behalf of the TCEQ are paid in accordance with the Delinquent Fee and Penalty Protocol by all applicants/co-applicants. If you need assistance determining whether you owe delinquent penalties or fees, please call the Water Rights Permitting Team at (512) 239-4691, prior to submitting your application.
 - 1. Does Applicant or Co-Applicant owe any fees to the TCEQ? Yes / No No

If **yes**, provide the following information: Account number: N/A Amount past due: N/A

2. Does Applicant or Co-Applicant owe any penalties to the TCEQ? Yes / No No

If **yes**, please provide the following information: Enforcement order number: N/A Amount past due: N/A

b. If the Applicant is a taxable entity (corporation or limited partnership), the Applicant must be in good standing with the Comptroller or the right of the entity to transact business in the State may be forfeited. See Texas Tax Code, Subchapter F. Applicant's may check their status with the Comptroller at https://mycpa.cpa.state.tx.us/coa/

Is the Applicant or Co-Applicant in good standing with the Comptroller? Yes / No N/A

c. The commission will not grant an application for a water right unless the applicant has submitted all Texas Water Development Board (TWDB) surveys of groundwater and surface water use – if required. See TWC §16.012(m) and 30 TAC § 297.41(a)(5).

Applicant has submitted all required TWDB surveys of groundwater and surface water? Yes / No N/A

ŝ

6. SIGNATURE PAGE (Instructions, Page. 11)

Applicant:

I, Chester E. Dickson

Co-Owner/Co-Applicant

7

(Typed or printed name)

(Title)

certify under penalty of law that this document and all attachments were prepared under my direction or supervision in accordance with a system designed to assure that qualified personnel properly gather and evaluate the information submitted. Based on my inquiry of the person or persons who manage the system, or those persons directly responsible for gathering the information, the information submitted is, to the best of my knowledge and belief, true, accurate, and complete. I am aware there are significant penalties for submitting false information, including the possibility of fine and imprisonment for knowing violations.

I further certify that I am authorized under Title 30 Texas Administrative Code §295.14 to sign and submit this document and I have submitted written evidence of my signature authority.

Signature: Chester E	Dickson Date: 10-15-19
(Use blue ink)	
Subscribed and Sworn to before me by the	e said
on this 15^{+17} day of	October ,2019.
My commission expires on the 24^{+h}	_day of <u>October</u> , 20 <u>21</u> .
Notary Public Bearchary	a 8
Notary Public	[SEAL]
Narris County, Texas	NANCY A. BEAUCHAMP My Notary ID # 123975797 Expires October 24, 2021

If the Application includes Co-Applicants, each Applicant and Co-Applicant must submit an original, separate signature page

6. SIGNATURE PAGE (Instructions, Page. 11)

Applicant:

I, Linda D. Dickson	Co-Owner/Co-Applicant
(Typed or printed name)	(Title)

certify under penalty of law that this document and all attachments were prepared under my direction or supervision in accordance with a system designed to assure that qualified personnel properly gather and evaluate the information submitted. Based on my inquiry of the person or persons who manage the system, or those persons directly responsible for gathering the information, the information submitted is, to the best of my knowledge and belief, true, accurate, and complete. I am aware there are significant penalties for submitting false information, including the possibility of fine and imprisonment for knowing violations.

I further certify that I am authorized under Title 30 Texas Administrative Code §295.14 to sign and submit this document and I have submitted written evidence of my signature authority.

Signature: Linda & Dackson Date: 10/15/19 (Use blue ink)

Subscribed and Sworn to before me by the said

on this 15-44	day of	Octob	er	_, 20 <u>19</u> .
My commission expires on the	201	_day of	October	_, 20 <u>21</u> .

Notary Public Beauchary

NANCYA, BEAUCHAMP My Notary ID # 123975797 Expires October 24, 2021

Harri S County, Texas

If the Application includes Co-Applicants, each Applicant and Co-Applicant must submit an original, separate signature page

TAB 2

TECHNICAL INFORMATION REPORT WATER RIGHTS PERMITTING

This Report is required for applications for new or amended water rights. Based on the Applicant's responses below, Applicants are directed to submit additional Worksheets (provided herein). A completed Administrative Information Report is also required for each application.

Applicants are strongly encouraged to schedule a pre-application meeting with TCEQ Permitting Staff to discuss Applicant's needs and to confirm information necessary for an application prior to submitting such application. Please call Water Availability Division at (512) 239-4691 to schedule a meeting. Applicant attended a pre-application meeting with TCEQ Staff for this Application? Y / N Y (If yes, date : September 30, 2019).

1. New or Additional Appropriations of State Water. Texas Water Code (TWC) § 11.121 (Instructions, Page. 12)

State Water is: *The water of the ordinary flow, underflow, and tides of every flowing river, natural stream, and lake, and of every bay or arm of the Gulf of Mexico, and the storm water, floodwater, and rainwater of every river, natural stream, canyon, ravine, depression, and watershed in the state. TWC § 11.021.*

- a. Applicant requests a new appropriation (diversion or impoundment) of State Water? Y / N No
- b. Applicant requests an amendment to an existing water right requesting an increase in the appropriation of State Water or an increase of the overall or maximum combined diversion rate? Y / N Yes (If yes, indicate the Certificate or Permit number: <u>12-2949A</u>)

If Applicant answered yes to (a) or (b) above, does Applicant also wish to be considered for a term permit pursuant to TWC § 11.1381? No Y/N

c. Applicant requests to extend an existing Term authorization or to make the right permanent? Y / N_{NO} (If yes, indicate the Term Certificate or Permit number: <u>N/A</u>)

If Applicant answered yes to (a), (b) or (c), the following worksheets and documents are required:

- Worksheet 1.0 Quantity, Purpose, and Place of Use Information Worksheet
- Worksheet 2.0 Impoundment/Dam Information Worksheet (submit one worksheet for each impoundment or reservoir requested in the application)
- Worksheet 3.0 Diversion Point Information Worksheet (submit one worksheet for each diversion point and/or one worksheet for the upstream limit and one worksheet for the downstream limit of each diversion reach requested in the application)
- Worksheet 5.0 Environmental Information Worksheet
- Worksheet 6.0 Water Conservation Information Worksheet
- Worksheet 7.0 Accounting Plan Information Worksheet
- Worksheet 8.0 Calculation of Fees
- Fees calculated on Worksheet 8.0 see instructions Page. 34.
- Maps See instructions Page. 15.
- Photographs See instructions Page. 30.

Additionally, if Applicant wishes to submit an alternate source of water for the

project/authorization, see Section 3, Page 3 for Bed and Banks Authorizations (Alternate sources may include groundwater, imported water, contract water or other sources).

Additional Documents and Worksheets may be required (see within).

2. Amendments to Water Rights. TWC § 11.122 (Instructions, Page. 12)

This section should be completed if Applicant owns an existing water right and Applicant requests to amend the water right. *If Applicant is not currently the Owner of Record in the TCEQ Records, Applicant must submit a Change of Ownership Application (TCEQ-10204) prior to submitting the amendment Application or provide consent from the current owner to make the requested amendment.* See instructions page. 6.

Applicant requests to sever and combine existing water rights from one or more Permits or Certificates into another Permit or Certificate? Y / N_{NO} (if yes, complete chart below):

Combine into this ONE water right		
N/A		
-		

a. Applicant requests an amendment to an existing water right to increase the amount of the appropriation of State Water (diversion and/or impoundment)? Y / N No

If yes, application is a new appropriation for the increased amount, complete Section 1 of this Report (PAGE. 1) regarding New or Additional Appropriations of State Water.

b. Applicant requests to amend existing Term authorization to extend the term or make the water right permanent (remove conditions restricting water right to a term of years)? Y / N No

If yes, application is a new appropriation for the entire amount, complete **Section 1 of this** *Report (PAGE. 1) regarding New or Additional Appropriations of State Water.*

- c. Applicant requests an amendment to change the purpose or place of use or to add an additional purpose or place of use to an existing Permit or Certificate? Y / N Yes *If yes, submit:*
 - Worksheet 1.0 Quantity, Purpose, and Place of Use Information Worksheet
 - Worksheet 1.2 Notice: "Marshall Criteria"
- d. Applicant requests to change: diversion point(s); or reach(es); or diversion rate? Y / N Yes

If yes, submit: **Worksheet 3.0** - **Diversion Point Information Worksheet** (submit one worksheet for each diversion point or one worksheet for the upstream limit and one worksheet for the downstream limit of each diversion reach)

e. Applicant requests amendment to add or modify an impoundment, reservoir, or dam? Y / N No

If yes, submit: **Worksheet 2.0 - Impoundment/Dam Information Worksheet** (submit one worksheet for each impoundment or reservoir)

f. Other - Applicant requests to change any provision of an authorization not mentioned above?Y / N No If yes, call the Water Availability Division at (512) 239-4691 to discuss. Additionally, all amendments require:

- Worksheet 8.0 Calculation of Fees; and Fees calculated see instructions Page.34
- Maps See instructions Page. 15.
- Additional Documents and Worksheets may be required (see within).

3. Bed and Banks. TWC § 11.042 (Instructions, Page 13)

a. Pursuant to contract, Applicant requests authorization to convey, stored or conserved water to the place of use or diversion point of purchaser(s) using the bed and banks of a watercourse? TWC § 11.042(a). Y/N

If yes, submit a signed copy of the Water Supply Contract pursuant to 30 TAC §§ 295.101 and 297.101. Further, if the underlying Permit or Authorization upon which the Contract is based does not authorize Purchaser's requested Quantity, Purpose or Place of Use, or Purchaser's diversion point(s), then either:

- 1. Purchaser must submit the worksheets required under Section 1 above with the Contract Water identified as an alternate source; or
- 2. Seller must amend its underlying water right under Section 2.
- b. Applicant requests to convey water imported into the state from a source located wholly outside the state using the bed and banks of a watercourse? TWC § 11.042(a-1). Y / N

If yes, submit: worksheets 1.0, 2.0, 3.0, 4.0, 5.0, 7.0, 8.0, Maps and fees from the list below.

c. Applicant requests to convey Applicant's own return flows derived from privately owned groundwater using the bed and banks of a watercourse? TWC § 11.042(b). Y / N

If yes, submit: worksheets 1.0, 2.0, 3.0, 4.0, 5.0, 7.0, 8.0, Maps, and fees from the list below.

d. Applicant requests to convey Applicant's own return flows derived from surface water using the bed and banks of a watercourse? TWC § 11.042(c). Y / N

If yes, submit: worksheets 1.0, 2.0, 3.0, 4.0, 5.0, 6.0, 7.0, 8.0, Maps, and fees from the list below.

*Please note, if Applicant requests the reuse of return flows belonging to others, the Applicant will need to submit the worksheets and documents under Section 1 above, as the application will be treated as a new appropriation subject to termination upon direct or indirect reuse by the return flow discharger/owner.

e. Applicant requests to convey water from any other source, other than (a)-(d) above, using the bed and banks of a watercourse? TWC § 11.042(c). Y / N

If yes, submit: worksheets 1.0, 2.0, 3.0, 4.0, 5.0, 7.0, 8.0, Maps, and fees from the list below.

Worksheets and information:

- Worksheet 1.0 Quantity, Purpose, and Place of Use Information Worksheet
- Worksheet 2.0 Impoundment/Dam Information Worksheet (submit one worksheet for each impoundment or reservoir owned by the applicant through which water will be conveyed or diverted)
- Worksheet 3.0 Diversion Point Information Worksheet (submit one worksheet for the downstream limit of each diversion reach for the proposed conveyances)
- Worksheet 4.0 Discharge Information Worksheet (for each discharge point)
- Worksheet 5.0 Environmental Information Worksheet
- Worksheet 6.0 Water Conservation Information Worksheet
- Worksheet 7.0 Accounting Plan Information Worksheet
- Worksheet 8.0 Calculation of Fees; and Fees calculated see instructions Page. 34
- Maps See instructions Page. 15.
- Additional Documents and Worksheets may be required (see within).

4. General Information, Response Required for all Water Right Applications (Instructions, Page 15)

a. Provide information describing how this application addresses a water supply need in a manner that is consistent with the state water plan or the applicable approved regional water plan for any area in which the proposed appropriation is located or, in the alternative, describe conditions that warrant a waiver of this requirement (*not required for applications to use groundwater-based return flows*). Include citations or page numbers for the State and Regional Water Plans, if applicable. Provide the information in the space below or submit a supplemental sheet entitled "Addendum Regarding the State and Regional Water Plans":

See Attachment 4 (Tab 7)-Addendum: Marshall Criteria

b. Did the Applicant perform its own Water Availability Analysis? Y / N No

If the Applicant performed its own Water Availability Analysis, provide electronic copies of any modeling files and reports.

C. Does the application include required Maps? (Instructions Page. 15) Y / N Yes

TAB 3

WORKSHEET 1.0 Quantity, Purpose and Place of Use

1. New Authorizations (Instructions, Page. 16)

Submit the following information regarding quantity, purpose and place of use for requests for new or additional appropriations of State Water or Bed and Banks authorizations:

State Water Source (River Basin) or Alternate Source *each alternate source (and new appropriation based on return flows of others) also requires completion of Worksheet 4.0	Purpose(s) of Use	Place(s) of Use *requests to move state water out of basin also require completion of Worksheet 1.1 Interbasin Transfer
	or Alternate Source *each alternate source (and new appropriation based on return flows of others) also requires completion of	or Alternate Source *each alternate source (and new appropriation based on return flows of others) also requires completion of

______Total amount of water (in acre-feet) to be used annually (*include losses for Bed and Banks applications*)

If the Purpose of Use is Agricultural/Irrigation for any amount of water, provide:

- 1. Location Information Regarding the Lands to be Irrigated
 - i) Applicant proposes to irrigate a total of ______acres in any one year. This acreage is all of or part of a larger tract(s) which is described in a supplement attached to this application and contains a total of ______acres in ______County, TX.
 - ii) Location of land to be irrigated: In the _____Original Survey No. ______Original Survey No. ______Original Survey No. _____Original Survey No. ______Original Survey No. _____Original Survey No

A copy of the deed(s) or other acceptable instrument describing the overall tract(s) with the recording information from the county records must be submitted. Applicant's name must match deeds.

If the Applicant is not currently the sole owner of the lands to be irrigated, Applicant must submit documentation evidencing consent or other documentation supporting Applicant's right to use the land described.

Water Rights for Irrigation may be appurtenant to the land irrigated and convey with the land unless reserved in the conveyance. 30 TAC § 297.81.

2. Amendments - Purpose or Place of Use (Instructions, Page. 12)

a. Complete this section for each requested amendment changing, adding, or removing Purpose(s) or Place(s) of Use, complete the following:

Quantity (acre- feet)	Existing Purpose(s) of Use	Proposed Purpose(s) of Use*	Existing Place(s) of Use	Proposed Place(s) of Use**
37	Irrigation	Irrigation	22 acres out of 46.187 acres in Bell County	785.947 acres out of 785.947 acres in Bell County (see Attachments 7 (tab 10) and 8 (tab 11)).

*If the request is to add additional purpose(s) of use, include the existing and new purposes of use under "Proposed Purpose(s) of Use."

***If the request is to add additional place(s) of use, include the existing and new places of use under "Proposed Place(s) of Use."*

Changes to the purpose of use in the Rio Grande Basin may require conversion. 30 TAC § 303.43.

- b. For any request which adds Agricultural purpose of use or changes the place of use for Agricultural rights, provide the following location information regarding the lands to be irrigated:
 - i) Applicant proposes to irrigate a total of <u>785.947</u> acres in any one year. This acreage is all of or part of a larger tract(s) which is described in a supplement attached to this application and contains a total of <u>785.947</u> acres in <u>Bell</u> County, TX.
 - ii) Location of land to be irrigated: In the Lewis Walker Original Survey No. <u>N/A</u>, Abstract No.<u>860</u>.

A copy of the deed(s) describing the overall tract(s) with the recording information from the county records must be submitted. Applicant's name must match deeds. If the Applicant is not currently the sole owner of the lands to be irrigated, Applicant must submit documentation evidencing consent or other legal right for Applicant to use the land described.

Water Rights for Irrigation may be appurtenant to the land irrigated and convey with the land unless reserved in the conveyance. 30 TAC § 297.81.

- c. Submit Worksheet 1.1, Interbasin Transfers, for any request to change the place of use which moves State Water to another river basin.
- d. See Worksheet 1.2, Marshall Criteria, and submit if required.
- e. See Worksheet 6.0, Water Conservation/Drought Contingency, and submit if required.

See Attachment 8 (Tab 11)

WORKSHEET 1.1 INTERBASIN TRANSFERS, TWC § 11.085

Submit this worksheet for an application for a new or amended water right which requests to transfer State Water from its river basin of origin to use in a different river basin. A river basin is defined and designated by the Texas Water Development Board by rule pursuant to TWC § 16.051.

Applicant requests to transfer State Water to another river basin within the State? Y / N

1. Interbasin Transfer Request (Instructions, Page. 20)

- a. Provide the Basin of Origin._
- b. Provide the quantity of water to be transferred (acre-feet)._____
- c. Provide the Basin(s) and count(y/ies) where use will occur in the space below:

2. Exemptions (Instructions, Page. 20), TWC § 11.085(v)

Certain interbasin transfers are exempt from further requirements. Answer the following:

- a. The proposed transfer, which in combination with any existing transfers, totals less than 3,000 acre-feet of water per annum from the same water right. **Y**/**N**
- b. The proposed transfer is from a basin to an adjoining coastal basin? Y/N
- c. The proposed transfer from the part of the geographic area of a county or municipality, or the part of the retail service area of a retail public utility as defined by Section 13.002, that is within the basin of origin for use in that part of the geographic area of the county or municipality, or that contiguous part of the retail service area of the utility, not within the basin of origin? Y/N
- d. The proposed transfer is for water that is imported from a source located wholly outside the boundaries of Texas, except water that is imported from a source located in the United Mexican States? Y/N

3. Interbasin Transfer Requirements (Instructions, Page. 20)

For each Interbasin Transfer request that is not exempt under any of the exemptions listed above Section 2, provide the following information in a supplemental attachment titled "Addendum to Worksheet 1.1, Interbasin Transfer":

- a. the contract price of the water to be transferred (if applicable) (also include a copy of the contract or adopted rate for contract water);
- b. a statement of each general category of proposed use of the water to be transferred and a detailed description of the proposed uses and users under each category;
- c. the cost of diverting, conveying, distributing, and supplying the water to, and treating the water for, the proposed users (example expert plans and/or reports documents may be provided to show the cost);

- d. describe the need for the water in the basin of origin and in the proposed receiving basin based on the period for which the water supply is requested, but not to exceed 50 years (the need can be identified in the most recently approved regional water plans. The state and regional water plans are available for download at this website: (http://www.twdb.texas.gov/waterplanning/swp/index.asp);
- e. address the factors identified in the applicable most recently approved regional water plans which address the following:
 - (i) the availability of feasible and practicable alternative supplies in the receiving basin to the water proposed for transfer;
 - (ii) the amount and purposes of use in the receiving basin for which water is needed;
 - (iii) proposed methods and efforts by the receiving basin to avoid waste and implement water conservation and drought contingency measures;
 - (iv) proposed methods and efforts by the receiving basin to put the water proposed for transfer to beneficial use;
 - (v) the projected economic impact that is reasonably expected to occur in each basin as a result of the transfer; and
 - (vi) the projected impacts of the proposed transfer that are reasonably expected to occur on existing water rights, instream uses, water quality, aquatic and riparian habitat, and bays and estuaries that must be assessed under Sections 11.147, 11.150, and 11.152 in each basin (*if applicable*). If the water sought to be transferred is currently authorized to be used under an existing permit, certified filing, or certificate of adjudication, such impacts shall only be considered in relation to that portion of the permit, certified filing, or certificate of adjudication proposed for transfer and shall be based on historical uses of the permit, certified filing, or certificate of adjudication for which amendment is sought;
- (f) proposed mitigation or compensation, if any, to the basin of origin by the applicant; and
- (g) the continued need to use the water for the purposes authorized under the existing Permit, Certified Filing, or Certificate of Adjudication, if an amendment to an existing water right is sought.

WORKSHEET 1.2 See WORKSHEET 1.2 Attachment 4 NOTICE. "THE MARSHALL CRITERIA" (Tab 7)

This worksheet assists the Commission in determining notice required for certain **amendments** that do not already have a specific notice requirement in a rule for that type of amendment, and *that do not change the amount of water to be taken or the diversion rate*. The worksheet provides information that Applicant **is required** to submit for such amendments which include changes in use, changes in place of use, or other non-substantive changes in a water right (such as certain amendments to special conditions or changes to off-channel storage). These criteria address whether the proposed amendment will impact other water right holders or the on-stream environment beyond and irrespective of the fact that the water right can be used to its full authorized amount.

This worksheet is not required for Applications in the Rio Grande Basin requesting changes in the purpose of use, rate of diversion, point of diversion, and place of use for water rights held in and transferred within and between the mainstems of the Lower Rio Grande, Middle Rio Grande, and Amistad Reservoir. See 30 TAC § 303.42.

This worksheet is **not required for amendments which are only changing or adding diversion points, or request only a bed and banks authorization or an IBT authorization**. However, Applicants may wish to submit the Marshall Criteria to ensure that the administrative record includes information supporting each of these criteria

1. The "Marshall Criteria" (Instructions, Page. 21)

Submit responses on a supplemental attachment titled "Marshall Criteria" in a manner that conforms to the paragraphs (a) – (g) below:

- a. <u>Administrative Requirements and Fees.</u> Confirm whether application meets the administrative requirements for an amendment to a water use permit pursuant to TWC Chapter 11 and Title 30 Texas Administrative Code (TAC) Chapters 281, 295, and 297. An amendment application should include, but is not limited to, a sworn application, maps, completed conservation plan, fees, etc.
- b. <u>Beneficial Use</u>. Discuss how proposed amendment is a beneficial use of the water as defined in TWC § 11.002 and listed in TWC § 11.023. Identify the specific proposed use of the water (e.g., road construction, hydrostatic testing, etc.) for which the amendment is requested.
- c. <u>Public Welfare</u>. Explain how proposed amendment is not detrimental to the public welfare. Consider any public welfare matters that might be relevant to a decision on the application. Examples could include concerns related to the well-being of humans and the environment.
- d. <u>Groundwater Effects.</u> Discuss effects of proposed amendment on groundwater or groundwater recharge.

- e. <u>State Water Plan.</u> Describe how proposed amendment addresses a water supply need in a manner that is consistent with the state water plan or the applicable approved regional water plan for any area in which the proposed appropriation is located or, in the alternative, describe conditions that warrant a waiver of this requirement. The state and regional water plans are available for download at: <u>http://www.twdb.texas.gov/waterplanning/swp/index.asp.</u>
- f. <u>Waste Avoidance</u>. Provide evidence that reasonable diligence will be used to avoid waste and achieve water conservation as defined in TWC § 11.002. Examples of evidence could include, but are not limited to, a water conservation plan or, if required, a drought contingency plan, meeting the requirements of 30 TAC Chapter 288.
- g. <u>Impacts on Water Rights or On-stream Environment.</u> Explain how proposed amendment will not impact other water right holders or the on-stream environment beyond and irrespective of the fact that the water right can be used to its full authorized amount.

WORKSHEET 2.0 Impoundment/Dam Information



This worksheet **is required** for any impoundment, reservoir and/or dam. Submit an additional Worksheet 2.0 for each impoundment or reservoir requested in this application.

If there is more than one structure, the numbering/naming of structures should be consistent throughout the application and on any supplemental documents (e.g. maps).

1. Storage Information (Instructions, Page. 21)

- a. Official USGS name of reservoir, if applicable:_____
- b. Provide amount of water (in acre-feet) impounded by structure at normal maximum operating level: ______.
- c. The impoundment is on-channel_____ or off-channel_____ (mark one)
 - 1. Applicant has verified on-channel or off-channel determination by contacting Surface Water Availability Team at (512) 239-4691? Y / N
 - 2. If on-channel, will the structure have the ability to pass all State Water inflows that Applicant does not have authorization to impound? Y / N
- d. Is the impoundment structure already constructed? Y / N
 - i. For already constructed **on-channel** structures:
 - 1. Date of Construction:_____
 - 2. Was it constructed to be an exempt structure under TWC § 11.142? Y / N
 a. If Yes, is Applicant requesting to proceed under TWC § 11.143? Y / N
 b. If No, has the structure been issued a notice of violation by TCEQ? Y / N
 - 3. Is it a U.S. Natural Resources Conservation Service (NRCS) (formerly Soil Conservation Service (SCS)) floodwater-retarding structure? Y / N
 a. If yes, provide the Site No. _____and watershed project name______
 b. Authorization to close "ports" in the service spillway requested? Y / N
 - ii. For any proposed new structures or modifications to structures:
 - 1. Applicant **must** contact TCEQ Dam Safety Section at (512) 239-0326, *prior to submitting an Application*. Applicant has contacted the TCEQ Dam Safety Section regarding the submission requirements of 30 TAC, Ch. 299? **Y** / **N** Provide the date and the name of the Staff Person_____
 - 2. As a result of Applicant's consultation with the TCEQ Dam Safety Section, TCEQ has confirmed that:
 - a. No additional dam safety documents required with the Application. Y / N
 - b. Plans (with engineer's seal) for the structure required. Y / N
 - c. Engineer's signed and sealed hazard classification required. Y / N
 - d. Engineer's statement that structure complies with 30 TAC, Ch. 299 Rules required. Y / N

TCEQ-10214C (07/19/2017) Water Rights Permitting Availability Technical Information Sheet

- 3. Applicants **shall** give notice by certified mail to each member of the governing body of each county and municipality in which the reservoir, or any part of the reservoir to be constructed, will be located. (30 TAC § 295.42). Applicant must submit a copy of all the notices and certified mailing cards with this Application. Notices and cards are included? Y / N
- iii. Additional information required for **on-channel** storage:
 - 1. Surface area (in acres) of on-channel reservoir at normal maximum operating level:______.
 - Based on the Application information provided, Staff will calculate the drainage area above the on-channel dam or reservoir. If Applicant wishes to also calculate the drainage area they may do so at their option. Applicant has calculated the drainage area. Y/N If yes, the drainage area is _______ sq. miles. (*If assistance is needed, call the Surface Water Availability Team prior to submitting the application, (512) 239-4691).*

2. Structure Location (Instructions, Page. 23)

a. On Watercourse (if on-channel) (USGS name):_____

- b. Zip Code: _____
- c. In the ______Original Survey No. ______, Abstract No.______, County, Texas.

* A copy of the deed(s) with the recording information from the county records must be submitted describing the tract(s) that include the structure and all lands to be inundated.

**If the Applicant is not currently the sole owner of the land on which the structure is or will be built and sole owner of all lands to be inundated, Applicant must submit documentation evidencing consent or other documentation supporting Applicant's right to use the land described.

d. A point on the centerline of the dam (on-channel) or anywhere within the impoundment (off-channel) is:

Latitude ______°N, Longitude ______°W.

*Provide Latitude and Longitude coordinates in decimal degrees to at least six decimal places

- di. Indicate the method used to calculate the location (examples: Handheld GPS Device, GIS, Mapping Program):_____
- dii. Map submitted which clearly identifies the Impoundment, dam (where applicable), and the lands to be inundated. See instructions Page. 15. Y / N

WORKSHEET 3.0 DIVERSION POINT (OR DIVERSION REACH) INFORMATION

This worksheet **is required** for each diversion point or diversion reach. Submit one Worksheet 3.0 for **each** diversion point and two Worksheets for **each** diversion reach (one for the upstream limit and one for the downstream limit of each diversion reach).

The numbering of any points or reach limits should be consistent throughout the application and on supplemental documents (e.g. maps).

1. Diversion Information (Instructions, Page. 24)

- a. This Worksheet is to add new (select 1 of 3 below):
 - 1. <u>1 (existing)</u> Diversion Point No.
 - 2. <u>N/A</u> Upstream Limit of Diversion Reach No.
 - 3. <u>N/A</u> Downstream Limit of Diversion Reach No.
- b. Maximum Rate of Diversion for **this new point**<u>N/A</u> cfs (cubic feet per second) or <u>N/A</u> gpm (gallons per minute)
- c. Does this point share a diversion rate with other points? Y / NYes If yes, submit Maximum Combined Rate of Diversion for all points/reaches2.23/6.69 ______cfs or 1,000/3,000 gpm
- d. For amendments, is Applicant seeking to increase combined diversion rate? Y / N Yes

** An increase in diversion rate is considered a new appropriation and would require completion of Section 1, New or Additional Appropriation of State Water.

e. Check ($\sqrt{}$) the appropriate box to indicate diversion location and indicate whether the diversion location is existing or proposed):

Check one		Write: Existing or Proposed
Х	Directly from stream	Existing
	From an on-channel reservoir	
	From a stream to an on-channel reservoir	
	Other method (explain fully, use additional sheets if necessary)	

f. Based on the Application information provided, Staff will calculate the drainage area above the diversion point (or reach limit). If Applicant wishes to also calculate the drainage area, you may do so at their option.

Applicant has calculated the drainage area. Y / N No

If yes, the drainage area is <u>N/A</u> sq. miles. (*If assistance is needed, call the Surface Water Availability Team at (512) 239-4691, prior to submitting application*)

2. Diversion Location (Instructions, Page 25)

- a. On watercourse (USGS name): Nolan Creek
- b. Zip Code: <u>76513</u>
- c. Location of point: In the Lewis Walker Original Survey No. N/A , Abstract No. 860 , Bell County, Texas.

A copy of the deed(s) with the recording information from the county records must be submitted describing tract(s) that include the diversion structure. For diversion reaches, the Commission cannot grant an Applicant access to property that the Applicant does not own or have consent or a legal right to access, the Applicant will be required to provide deeds, or consent, or other documents supporting a legal right to use the specific points when specific diversion points within the reach are utilized. Other documents may include, but are not limited to: a recorded easement, a land lease, a contract, or a citation to the Applicant's right to exercise eminent domain to acquire access.

d. Point is at:

Latitude <u>31.082217</u> N, Longitude <u>97.489095</u> W. *Provide Latitude and Longitude coordinates in decimal degrees to at least six decimal places*

- e. Indicate the method used to calculate the location (examples: Handheld GPS Device, GIS, Mapping Program): Handheld GPS Device
- f. Map submitted must clearly identify each diversion point and/or reach. See instructions Page. 38.
- g. If the Plan of Diversion is complicated and not readily discernable from looking at the map, attach additional sheets that fully explain the plan of diversion.

N/A

WORKSHEET 3.0 DIVERSION POINT (OR DIVERSION REACH) INFORMATION

This worksheet **is required** for each diversion point or diversion reach. Submit one Worksheet 3.0 for **each** diversion point and two Worksheets for **each** diversion reach (one for the upstream limit and one for the downstream limit of each diversion reach).

The numbering of any points or reach limits should be consistent throughout the application and on supplemental documents (e.g. maps).

1. Diversion Information (Instructions, Page. 24)

- a. This Worksheet is to add new (select 1 of 3 below):
 - 1. <u>2 (existing)</u> Diversion Point No.
 - 2. <u>N/A</u> Upstream Limit of Diversion Reach No.
 - 3. <u>N/A</u> Downstream Limit of Diversion Reach No.
- b. Maximum Rate of Diversion for **this new point**<u>N/A</u> cfs (cubic feet per second) or <u>N/A</u> gpm (gallons per minute)
- c. Does this point share a diversion rate with other points? Y / NYes If yes, submit Maximum Combined Rate of Diversion for all points/reaches2.23/6.69 ______cfs or 1,000/3,000 gpm
- d. For amendments, is Applicant seeking to increase combined diversion rate? Y / N Yes

** An increase in diversion rate is considered a new appropriation and would require completion of Section 1, New or Additional Appropriation of State Water.

e. Check ($\sqrt{}$) the appropriate box to indicate diversion location and indicate whether the diversion location is existing or proposed):

Check one		Write: Existing or Proposed
Х	Directly from stream	Existing
	From an on-channel reservoir	
	From a stream to an on-channel reservoir	
	Other method (explain fully, use additional sheets if necessary)	

f. Based on the Application information provided, Staff will calculate the drainage area above the diversion point (or reach limit). If Applicant wishes to also calculate the drainage area, you may do so at their option.

Applicant has calculated the drainage area. Y / N No

If yes, the drainage area is <u>N/A</u> sq. miles. (*If assistance is needed, call the Surface Water Availability Team at (512) 239-4691, prior to submitting application*)

2. Diversion Location (Instructions, Page 25)

- a. On watercourse (USGS name): Nolan Creek
- b. Zip Code: <u>76513</u>
- c. Location of point: In the Lewis Walker Original Survey No. N/A , Abstract No. 860 , Bell County, Texas.

A copy of the deed(s) with the recording information from the county records must be submitted describing tract(s) that include the diversion structure. For diversion reaches, the Commission cannot grant an Applicant access to property that the Applicant does not own or have consent or a legal right to access, the Applicant will be required to provide deeds, or consent, or other documents supporting a legal right to use the specific points when specific diversion points within the reach are utilized. Other documents may include, but are not limited to: a recorded easement, a land lease, a contract, or a citation to the Applicant's right to exercise eminent domain to acquire access.

d. Point is at:

Latitude <u>31.083000</u>°N, Longitude <u>97.492633</u>°W. *Provide Latitude and Longitude coordinates in decimal degrees to at least six decimal places*

- e. Indicate the method used to calculate the location (examples: Handheld GPS Device, GIS, Mapping Program): Handheld GPS Device
- f. Map submitted must clearly identify each diversion point and/or reach. See instructions Page. 38.
- g. If the Plan of Diversion is complicated and not readily discernable from looking at the map, attach additional sheets that fully explain the plan of diversion.

N/A

WORKSHEET 3.0 DIVERSION POINT (OR DIVERSION REACH) INFORMATION

This worksheet **is required** for each diversion point or diversion reach. Submit one Worksheet 3.0 for **each** diversion point and two Worksheets for **each** diversion reach (one for the upstream limit and one for the downstream limit of each diversion reach).

The numbering of any points or reach limits should be consistent throughout the application and on supplemental documents (e.g. maps).

1. Diversion Information (Instructions, Page. 24)

- a. This Worksheet is to add new (select 1 of 3 below):
 - 1. <u>3 (existing)</u> Diversion Point No.
 - 2. <u>N/A</u> Upstream Limit of Diversion Reach No.
 - 3. <u>N/A</u> Downstream Limit of Diversion Reach No.
- b. Maximum Rate of Diversion for **this new point**<u>N/A</u> cfs (cubic feet per second) or <u>N/A</u> gpm (gallons per minute)
- c. Does this point share a diversion rate with other points? Y / NYes If yes, submit Maximum Combined Rate of Diversion for all points/reaches2.23/6.69 ______cfs or 1,000/3,000 _gpm
- d. For amendments, is Applicant seeking to increase combined diversion rate? Y / N Yes

** An increase in diversion rate is considered a new appropriation and would require completion of Section 1, New or Additional Appropriation of State Water.

e. Check ($\sqrt{}$) the appropriate box to indicate diversion location and indicate whether the diversion location is existing or proposed):

Check one		Write: Existing or Proposed
Х	Directly from stream	Existing
	From an on-channel reservoir	
	From a stream to an on-channel reservoir	
	Other method (explain fully, use additional sheets if necessary)	

f. Based on the Application information provided, Staff will calculate the drainage area above the diversion point (or reach limit). If Applicant wishes to also calculate the drainage area, you may do so at their option.

Applicant has calculated the drainage area. Y / N N

If yes, the drainage area is <u>N/A</u> sq. miles. (*If assistance is needed, call the Surface Water Availability Team at (512) 239-4691, prior to submitting application*)

2. Diversion Location (Instructions, Page 25)

- a. On watercourse (USGS name): Nolan Creek
- b. Zip Code: 76513
- c. Location of point: In the Lewis Walker Original Survey No. N/A ____, Abstract No. 860 ______, Bell _____ County, Texas.

A copy of the deed(s) with the recording information from the county records must be submitted describing tract(s) that include the diversion structure. For diversion reaches, the Commission cannot grant an Applicant access to property that the Applicant does not own or have consent or a legal right to access, the Applicant will be required to provide deeds, or consent, or other documents supporting a legal right to use the specific points when specific diversion points within the reach are utilized. Other documents may include, but are not limited to: a recorded easement, a land lease, a contract, or a citation to the Applicant's right to exercise eminent domain to acquire access.

d. Point is at:

Latitude <u>31.077378</u> °N, Longitude <u>97.498914</u> °W. *Provide Latitude and Longitude coordinates in decimal degrees to at least six decimal places*

- e. Indicate the method used to calculate the location (examples: Handheld GPS Device, GIS, Mapping Program): Handheld GPS Device
- f. Map submitted must clearly identify each diversion point and/or reach. See instructions Page. 38.
- g. If the Plan of Diversion is complicated and not readily discernable from looking at the map, attach additional sheets that fully explain the plan of diversion.

N/A

2. Diversion Location (Instructions, Page 25)

- a. On watercourse (USGS name): Nolan Creek
- b. Zip Code: <u>76513</u>
- c. Location of point: In the Lewis Walker Original Survey No. <u>N/A</u>, Abstract No. <u>860</u>, <u>Bell</u> County, Texas.

A copy of the deed(s) with the recording information from the county records must be submitted describing tract(s) that include the diversion structure. For diversion reaches, the Commission cannot grant an Applicant access to property that the Applicant does not own or have consent or a legal right to access, the Applicant will be required to provide deeds, or consent, or other documents supporting a legal right to use the specific points when specific diversion points within the reach are utilized. Other documents may include, but are not limited to: a recorded easement, a land lease, a contract, or a citation to the Applicant's right to exercise eminent domain to acquire access.

d. Point is at:

Latitude <u>31.077378</u> °N, Longitude <u>-97.498914</u> °W. *Provide Latitude and Longitude coordinates in decimal degrees to at least six decimal places*

- e. Indicate the method used to calculate the location (examples: Handheld GPS Device, GIS, Mapping Program): Handheld GPS Device
- f. Map submitted must clearly identify each diversion point and/or reach. See instructions Page. 38.
- g. If the Plan of Diversion is complicated and not readily discernable from looking at the map, attach additional sheets that fully explain the plan of diversion.

N/A

WORKSHEET 4.0 DISCHARGE INFORMATION



This worksheet required for any requested authorization to discharge water into a State Watercourse for conveyance and later withdrawal or in-place use. Worksheet 4.1 is also required for each Discharge point location requested. Instructions Page. 26. Applicant is responsible for obtaining any separate water quality authorizations which may be required and for insuring compliance with TWC, Chapter 26 or any other applicable law.

- a. The purpose of use for the water being discharged will be ______.
- b. Provide the amount of water that will be lost to transportation, evaporation, seepage, channel or other associated carriage losses _____% and explain the method of calculation:

Is the source of the discharged water return flows? Y / N If yes, provide the following information:

- 1. The TPDES Permit Number(s)._________ (attach a copy of the current TPDES permit(s))
- 2. Applicant is the owner/holder of each TPDES permit listed above? Y / N

PLEASE NOTE: If Applicant is not the discharger of the return flows, the application should be submitted under Section 1, New or Additional Appropriation of State Water, as a request for a new appropriation of state water. If Applicant is the discharger, then the application should be submitted under Section 3, Bed and Banks.

- 3. Monthly WWTP discharge data for the past 5 years in electronic format. (Attach and label as "Supplement to Worksheet 4.0").
- 4. The percentage of return flows from groundwater_____, surface water____?
- 5. If any percentage is surface water, provide the base water right number(s) ______.
- c. Is the source of the water being discharged groundwater? Y / N If yes, provide the following information:
 - 1. Source aquifer(s) from which water will be pumped:______
 - 2. Any 24 hour pump test for the well if one has been conducted. If the well has not been constructed, provide production information for wells in the same aquifer in the area of the application. See <u>http://www.twdb.texas.gov/groundwater/data/gwdbrpt.asp.</u> Additionally, provide well numbers or identifiers______
 - 3. Indicate how the groundwater will be conveyed to the stream or reservoir.
 - 4. A copy of the groundwater well permit if it is located in a Groundwater Conservation District (GCD) or evidence that a groundwater well permit is not required.
- ci. Is the source of the water being discharged a surface water supply contract? Y / N If yes, provide the signed contract(s).
- cii. Identify any other source of the water_____
 - TCEQ-10214C (07/19/2017) Water Rights Permitting Availability Technical Information Sheet

WORKSHEET 4.1 DISCHARGE POINT INFORMATION

This worksheet is required for **each** discharge point. Submit one Worksheet 4.1 for each discharge point. If there is more than one discharge point, the numbering of the points should be consistent throughout the application and on any supplemental documents (e.g. maps). **Instructions, Page 27.**

For water discharged at this location provide:

a. The amount of water that will be discharged at this point is ______acre-feet per year. The discharged amount should include the amount needed for use and to compensate for any losses.
b. Water will be discharged at this point at a maximum rate of ______cfs or _____gpm.
c. Name of Watercourse as shown on Official USGS maps: ______
d. Zip Code: _______
f. Location of point: In the _____Original Survey No. _____, Abstract No. ______, ____County, Texas.
g. Point is at: ______°N, Longitude ______°W.

*Provide Latitude and Longitude coordinates in decimal degrees to at least six decimal places

h. Indicate the method used to calculate the discharge point location (examples: Handheld GPS Device, GIS, Mapping Program):______

Map submitted must clearly identify each discharge point. See instructions Page. 15.

WORKSHEET 5.0 ENVIRONMENTAL INFORMATION



This worksheet is required for new appropriations of water in the Canadian, Red, Sulphur, and Cypress Creek Basins. The worksheet is also required in all basins for: requests to change a diversion point, applications using an alternate source of water, and bed and banks applications. **Instructions, Page 28.**

1. New Appropriations of Water (Canadian, Red, Sulphur, and Cypress Creek Basins only) and Changes in Diversion Point(s)

Description of the Water Body at each Diversion Point or Dam Location. (Provide an Environmental Information Sheet for each location),

a. Identify the appropriate description of the water body.

□ Stream

□ Reservoir

Average depth of the entire water body, in feet: _____

Other, specify: ______

b. Flow characteristics

If a stream, was checked above, provide the following. For new diversion locations, check one of the following that best characterize the area downstream of the diversion (check one).

□ Intermittent – dry for at least one week during most years

□ Intermittent with Perennial Pools – enduring pools

□ Perennial – normally flowing

Check the method used to characterize the area downstream of the new diversion location.

□ USGS flow records

□ Historical observation by adjacent landowners

□ Personal observation

Other, specify: ______

c. Waterbody aesthetics

Check one of the following that best describes the aesthetics of the stream segments affected by the application and the area surrounding those stream segments.

- □ Wilderness: outstanding natural beauty; usually wooded or unpastured area; water clarity exceptional
- □ Natural Area: trees and/or native vegetation common; some development evident (from fields, pastures, dwellings); water clarity discolored
- □ Common Setting: not offensive; developed but uncluttered; water may be colored or turbid
- □ Offensive: stream does not enhance aesthetics; cluttered; highly developed; dumping areas; water discolored
- d. Waterbody Recreational Uses

Are there any known recreational uses of the stream segments affected by the application?

- □ Primary contact recreation (swimming or direct contact with water)
- □ Secondary contact recreation (fishing, canoeing, or limited contact with water)
- \square Non-contact recreation

Submit the following information in a Supplemental Attachment, labeled Addendum to Worksheet 5.0:

- 1. Photographs of the stream at the diversion point or dam location. Photographs should be in color and show the proposed point or reservoir and upstream and downstream views of the stream, including riparian vegetation along the banks. Include a description of each photograph and reference the photograph to the map submitted with the application indicating the location of the photograph and the direction of the shot.
- 2. Measures the applicant will take to avoid impingement and entrainment of aquatic organisms (ex. Screens on the new diversion structure).
- 3. If the application includes a proposed reservoir, also include:
 - i. A brief description of the area that will be inundated by the reservoir.
 - ii. If a United States Army Corps of Engineers (USACE) 404 permit is required, provide the project number and USACE project manager.
 - iii. A description of how any impacts to wetland habitat, if any, will be mitigated if the reservoir is greater than 5,000 acre-feet.

2. Alternate Sources of Water and/or Bed and Banks Applications

For all bed and banks applications:

a. Indicate the measures the applicant will take to avoid impingement and entrainment of aquatic organisms (ex. Screens on the new diversion structure).

WORKSHEET 6.0 Water Conservation/Drought Contingency Plans

This form is intended to assist applicants in determining whether a Water Conservation Plan and/or Drought Contingency Plans is required and to specify the requirements for plans. **Instructions, Page 31.**

The TCEQ has developed guidance and model plans to help applicants prepare plans. Applicants may use the model plan with pertinent information filled in. For assistance submitting a plan call the Resource Protection Team (Water Conservation staff) at 512-239-4691, or e-mail wras@tceq.texas.gov. The model plans can also be downloaded from the TCEQ webpage. Please use the most up-to-date plan documents available on the webpage.

1. Water Conservation Plans

- a. The following applications must include a completed Water Conservation Plan (30 TAC § 295.9) for each use specified in 30 TAC, Chapter 288 (municipal, industrial or mining, agriculture including irrigation, wholesale):
 - 1. Request for a new appropriation or use of State Water.
 - 2. Request to amend water right to increase appropriation of State Water.
 - 3. Request to amend water right to extend a term.
 - 4. Request to amend water right to change a place of use. *does not apply to a request to expand irrigation acreage to adjacent tracts.
 - 5. Request to amend water right to change the purpose of use. **applicant need only address new uses.*
 - Request for bed and banks under TWC § 11.042(c), when the source water is State Water
 **including return flows, contract water, or other State Water.*
- b. If Applicant is requesting any authorization in section (1)(a) above, indicate each use for which Applicant is submitting a Water Conservation Plan as an attachment:
 - 1. _____Municipal Use. See 30 TAC § 288.2. **
 - 2. ____Industrial or Mining Use. See 30 TAC § 288.3.
 - 3. Agricultural Use, including irrigation. See 30 TAC § 288.4.
 - 4. _____Wholesale Water Suppliers. See 30 TAC § 288.5. **

**If Applicant is a water supplier, Applicant must also submit documentation of adoption of the plan. Documentation may include an ordinance, resolution, or tariff, etc. See 30 TAC §§ 288.2(a)(1)(J)(i) and 288.5(1)(H). Applicant has submitted such documentation with each water conservation plan? Y / N N/A

c. Water conservation plans submitted with an application must also include data and information which: supports applicant's proposed use with consideration of the plan's water conservation goals; evaluates conservation as an alternative to the proposed

appropriation; and evaluates any other feasible alternative to new water development. See 30 TAC § 288.7. Applicant has included this information in each applicable plan? Y / N

2. Drought Contingency Plans

- a. A drought contingency plan is also required for the following entities if Applicant is requesting any of the authorizations in section (1) (a) above indicate each that applies:
 - 1. ____Municipal Uses by public water suppliers. See 30 TAC § 288.20.
 - 2. ____Irrigation Use/ Irrigation water suppliers. See 30 TAC § 288.21.

N/A

- 3. _____Wholesale Water Suppliers. See 30 TAC § 288.22.
- b. If Applicant must submit a plan under section 2(a) above, Applicant has also submitted documentation of adoption of drought contingency plan (*ordinance, resolution, or tariff, etc. See 30 TAC § 288.30*) Y / N N/A

WORKSHEET 7.0 ACCOUNTING PLAN INFORMATION WORKSHEET

The following information provides guidance on when an Accounting Plan may be required for certain applications and if so, what information should be provided. An accounting plan can either be very simple such as keeping records of gage flows, discharges, and diversions; or, more complex depending on the requests in the application. Contact the Surface Water Availability Team at 512-239-4691 for information about accounting plan requirements, if any, for your application. **Instructions, Page 34**.

1. Is Accounting Plan Required

Accounting Plans are generally required:

- For applications that request authorization to divert large amounts of water from a single point where multiple diversion rates, priority dates, and water rights can also divert from that point;
- For applications for new major water supply reservoirs;
- For applications that amend a water right where an accounting plan is already required, if the amendment would require changes to the accounting plan;
- For applications with complex environmental flow requirements;
- For applications with an alternate source of water where the water is conveyed and diverted; and
- For reuse applications.

2. Accounting Plan Requirements

- a. A **text file** that includes:
 - 1. an introduction explaining the water rights and what they authorize;
 - 2. an explanation of the fields in the accounting plan spreadsheet including how they are calculated and the source of the data;
 - 3. for accounting plans that include multiple priority dates and authorizations, a section that discusses how water is accounted for by priority date and which water is subject to a priority call by whom; and
 - 4. Should provide a summary of all sources of water.
- b. A **spreadsheet** that includes:
 - 1. Basic daily data such as diversions, deliveries, compliance with any instream flow requirements, return flows discharged and diverted and reservoir content;
 - 2. Method for accounting for inflows if needed;
 - 3. Reporting of all water use from all authorizations, both existing and proposed;
 - 4. An accounting for all sources of water;
 - 5. An accounting of water by priority date;
 - 6. For bed and banks applications, the accounting plan must track the discharged water from the point of delivery to the final point of diversion;
 - 7. Accounting for conveyance losses;
 - 8. Evaporation losses if the water will be stored in or transported through a reservoir. Include changes in evaporation losses and a method for measuring reservoir content resulting from the discharge of additional water into the reservoir;
 - 9. An accounting for spills of other water added to the reservoir; and
 - 10. Calculation of the amount of drawdown resulting from diversion by junior rights or diversions of other water discharged into and then stored in the reservoir.

WORKSHEET 8.0 CALCULATION OF FEES

This worksheet is for calculating required application fees. Applications are not Administratively Complete until all required fees are received. **Instructions, Page. 34**

	Description	Amount (\$)
	Circle fee correlating to the total amount of water* requested for any new appropriation and/or impoundment. Amount should match total on Worksheet 1, Section 1. Enter corresponding fee under Amount (\$).	N/A
	In Acre-Feet	
Filing Fee	a. Less than 100 \$100.00	
	b. 100 - 5,000 \$250.00	
	c. 5,001 - 10,000 \$500.00	
	d. 10,001 - 250,000 \$1,000.00	
	e. More than 250,000 \$2,000.00	
Recording Fee		\$25.00
Agriculture Use Fee	Only for those with an Irrigation Use. Multiply 50¢ x Number of acres that will be irrigated with State Water. **	N/A
	Required for all Use Types, excluding Irrigation Use.	N/A
Use Fee	Multiply $1.00 \times $ Maximum annual diversion of State Water in acrefeet. **	
Decreational Storage	Only for those with Recreational Storage.	N/A
Recreational Storage Fee	Multiply \$1.00 x acre-feet of in-place Recreational Use State Water to be stored at normal max operating level.	1077
	Only for those with Storage, excluding Recreational Storage.	N/A
Storage Fee	Multiply 50 x acre-feet of State Water to be stored at normal max operating level.	
Mailed Notice	Cost of mailed notice to all water rights in the basin. Contact Staff to determine the amount (512) 239-4691.	N/A
	TOTAL	\$ N/A

1. NEW APPROPRIATION

2. AMENDMENT OR SEVER AND COMBINE

	Description	Amount (\$)	
	Amendment: \$100	100.00	
Filing Fee	OR Sever and Combine: \$100 xof water rights to combine	N/A	
Recording Fee		\$12.50	
Mailed Notice	Additional notice fee to be determined once application is submitted.	\$997.34	
	TOTAL INCLUDED	\$ 1,109.84	

3. BED AND BANKS

	Description	Amount (\$)
Filing Fee		\$100.00
Recording Fee		\$12.50
Mailed Notice		
	TOTAL INCLUDED	\$ N/A

TAB 4

ATTACHMENT 1 (TAB 4)

ADDENDUM: SUMMARY OF REQUEST

Chester E. Dickson and Linda D. Dickson ("Applicants") are the owners of Certificates of Adjudication Nos. 12-2948, as amended ("ADJ No. 12-2948") and 12-2949, as amended ("ADJ No. 12-2949") in the Brazos River Basin (collectively, the "Water Rights"). ADJ No. 12-2948 currently authorizes Applicants to divert and use 278 acre-feet of water per year at a maximum combined diversion rate of 2.23 cubic feet per second ("cfs") (1,000 gallons per minute ("gpm")) in combination with ADJ No. 12-2949 for agricultural purposes to irrigate a maximum of 156 acres out of a 236.33-acre tract in Bell County, Texas, as more specifically described in the permit. ADJ No. 12-2948 is attached hereto as <u>Attachment 2 (Tab 5)</u>. ADJ No. 12-2949 currently authorizes Applicants to divert and use 37 acre-feet of water per year at a combined maximum diversion rate of 2.23 cfs (1,000 gpm) in combination with ADJ No. 12-2948 for agricultural purposes to irrigate a maximum of 22 acres out of a 46.187-acre tract in Bell County, Texas, as more specifically described in the permit.

By this application, Applicants seek to increase the maximum combined diversion rate of the Water Rights from 2.23 cfs (1,000 gpm) to 6.69 cfs (3,000 gpm) to allow for diversion from all three (3) currently-authorized diversion points ("Diversion Points") for the total 315 acre-feet of water authorized by the Water Rights. Applicants also seek to amend the Water Rights to add acreage to the place of use for irrigation on tracts of land adjacent to and nearby the land currently authorized in the Water Rights for agricultural use of appropriated water (*see* <u>Attachment 7 (Tab</u> 10): Plat Map of Dickson Ranch). Applicants seek to irrigate a total of 785.947 acres of land out of 785.947 total acres, said total acreage being located in Bell County, Texas, more specifically

described by metes and bounds in the recorded deeds attached hereto as <u>Attachment 8 (Tab 11)</u>. The 785.947-acreage total is comprised of both acreage proposed for irrigation and existing acreage upon which Applicants currently irrigate (*see <u>Attachment 8</u>* (Tab 11), for the Table of Properties and Recorded Deeds for Irrigated Land, indicating the existing tracts of property associated with irrigation acreage for Map Nos. 22 and 23). Applicants do not seek to increase the volume of water authorized for diversion and use pursuant to the Water Rights nor do applicants seek to alter the three currently-authorized Diversion Points. Rather, Applicants instead seek authorization to divert the same volume of water resources for irrigation. The increased maximum combined diversion rate in order to enable more efficient use of water from the existing Diversion Points at more strategic times in order to decrease evaporative losses from irrigation and thereby increase conservation of its water resources. Provision of the requested increase in the maximum combined diversion rate will allow more flexibility for Applicants to manage the irrigation schedule, including by irrigating at night to minimize evaporative losses that would otherwise occur during irrigation in daytime hours.

TAB 5

CERTIFICATE OF ADJUDICATION

CERTIFICATE OF ADJUDICATION: 12-2948

WATERCOURSE: Nolan Creek, tributary

OWNERS: Kenneth G. Haynes & wife, Bobbie Haynes and Gerald R. Neumann & wife, Ann B. Neumann 1337 Virginia Court Anchorage, Alaska 99501

I

1

COUNTY: Bell

PRIORITY DATE: July 31, 1960

BASIN: Brazos River

of Leon River, tributary of Little River, tributary of Brazos River

WHEREAS, by final decree of the 33rd Judicial District Court of Burnet County, Texas, in Cause No. 8987, In Re: The Adjudication of Water Rights in the Lower Leon River Segment of the Brazos River Basin dated January 7, 1983, a right was recognized under Claim 1964 authorizing Kenneth G. Haynes & wife, Bobbie Haynes, and Gerald R. Neumann & wife, Ann B. Neumann, to appropriate waters of the State of Texas as set forth below;

NOW, THEREFORE, this certificate of adjudication to appropriate waters of the State of Texas in the Brazos River Basin is issued to Kenneth G. Haynes & wife, Bobbie Haynes and Gerald R. Neumann & wife, Ann B. Neumann, subject to the following terms and conditions:

1. USE

Owners are authorized to divert and use not to exceed 278 acre-feet of water per annum from Nolan Creek to irrigate a maximum of 156 acres of land out of a 236.33 acre tract located in the Lewis Walker Survey, Abstract 860, Bell County, Texas, said 236.33 acre tract being described as follows:

- BEGINNING at a point in the south right-of-way line of the G. C. & S. F. Ry. Co. that bears S 19[°]W, 102.63 feet to a post being the southeast corner of that certain 241.7 acre tract described as the 4th tract in deed from Guy R. Mabee to Mrs. Troy Casey Manning, et al in Deed Records, Vol. 961, Page 349, Bell County, Texas;
- (2) THENCE S 84⁰0'30"E, 2980.95 feet along the south rightof-way of said railroad to a point for the northeast corner of this tract;
- (3) THENCE S 3°40'32'W, 1195.5 feet to the center of Nolan Creek;
- (4) THENCE up the creek with its meanders following its center line thus: S 40°59'5'W, 377.89 feet; S 64°37'38'W, 222.47 feet; N 81°57'26'W, 302.55 feet; S 54°32'59'W, 315.66 feet; S 2°15'49'E, 950.16 feet; S 6°36'37'W, 249.77 feet; S 28°51'2'W, 592.47 feet; S 81°5'33'W, 433.42 feet; N 58°16'-50'W, 494.16 feet; N 76°58'W, 466.74 feet; S 84°7'43'W, 356.9 feet and S 52°36'46'W, 1077.8 feet;
- (5) THENCE N 18⁰31'47"E, 1510.22 feet to an interior corner;
- (6) THENCE N 71⁰17'52'W, 668.76 feet to a corner;
- (7) THENCE N 18035'46"E, 2605.49 feet to the place of beginning.
- 2. DIVERSION
 - A. Location: At a point on Nolan Creek in the Lewis Walker Survey, Abstract 860, Bell County, Texas.

B. Maximum rate in combination with owner of Certificate of Adjudication 12-2949 is 2.23 cfs (1000 gpm).

3. PRIORITY

The time priority of owners' right is July 31, 1960.

The locations of pertinent features related to this certificate are shown on Page 3 of the Lower Leon River Segment Certificates of Adjudication Maps, copies of which are located in the offices of the Texas Department of Water Resources, Austin, Texas, and the office of the County Clerk.

This certificate of adjudication is issued subject to all terms, conditions and provisions in the final decree of the 33rd Judicial District Court of Burnet County, Texas, in Cause No. 8987, In Re: The Adjudication of Water Rights in the Lower Leon River Segment of the Brazos River Basin, dated January 7, 1983, and supersedes all rights of the owner asserted in that cause.

This certificate of adjudication is issued subject to senior and superior water rights in the Brazos River Basin.

This certificate of adjudication is issued subject to the Rules of the Texas Department of Water Resources and its continuing right of supervision of State water resources consistent with the public policy of the State as set forth in the Texas Water Code.

This water right is appurtenant to and is an undivided part of the above-described land within which irrigation is authorized. A transfer of any portion of the land described includes, unless otherwise specified, a proportionate amount of the water right owned by the owner or seller at the time of the transaction.

TEXAS WATER COMMISSION

Paul Hopkins, Chairman

DATE ISSUED:

APR 30 1984

ATTEST:

Hefner, Chief Ç

TEXAS COMMISSION ON ENVIRONMENTAL QUALITY



AMENDMENT TO A CERTIFICATE OF ADJUDICATION

Certificate No. 12-2948A

Owner:	Chester E. Dickson & Linda Diane Dickson	Address:	24 West River Crest Houston, Texas 77042
Filed:	May 9, 2013	Granted:	March 13, 2018
Purpose:	Agriculture	County:	Bell
Watercourse:	Nolan Creek, tributary of Leon River, tributary of Little River, tributary of Brazos River	Watershed:	Brazos River Basin

WHEREAS, Certificate of Adjudication No. 12-2948 authorizes Chester E. Dickson and Linda Diane Dickson, (Owners/Applicants), to divert and use not to exceed 278 acre-feet of water per year from a point on Nolan Creek, tributary of Leon River, tributary of Little River, tributary of Brazos River, Brazos River Basin, at a maximum combined diversion rate of 2.23 cfs (1,000 gpm) for agricultural purposes to irrigate a maximum of 156 acres out of a 236.33-acre tract in Bell County, Texas; and

WHEREAS, the time priority of this right is July 31, 1960; and

WHEREAS, Applicants seek to amend Certificate of Adjudication No. 12-2948 to add two diversion points on Nolan Creek, Brazos River Basin in Bell County; and

WHEREAS, a proposed diversion point is located approximately 2.4 miles west of the nearby town of Belton, Texas at Latitude 31.083000° N, Longitude 97.492633° W, Bell County, Texas; and

WHEREAS, a proposed diversion point is also located approximately 2.66 miles west of the nearby town of Belton, Texas at Latitude 31.077378° N, Longitude 97.498914° W. Bell County, Texas; and

WHEREAS, the Texas Commission on Environmental Quality finds that jurisdiction over the application is established; and

WHEREAS, this amendment, if granted, is subject to requirements and orders of the Brazos Watermaster: and

THE STATE OF TEXAS COUNTY OF TRAVIS INFREBY CERTIFY THAT IT AS IS A TRUE AND CORRECT COPY OF A TEXAS COMMISSION ON ENVRONMENTAL QUALITY DOCUMENT, WHICH IS FILED IN THE PERMANENT RECORDS

- MAR 2 2 2018 OF THE COMPOSSION_GIVEN UNDER MY HAND AND THE SEAL OF OFFICE ON BASE OF GENERAL C. BOLON BRISTER DONAL CHER CLERK TEXAS COMMISSION ON ENVIRONMENTAL OUALITY

Type: § 11.122

WHEREAS, the Executive Director recommends special conditions be included in the amendment; and

2

WHEREAS, the Commission has complied with the requirements of the Texas Water Code and Rules of the Texas Commission on Environmental Quality in issuing this amendment;

NOW, THEREFORE, this amendment to Certificate of Adjudication No. 12-2948, designated Certificate of Adjudication No. 12-2948A, is issued to Chester E. Dickson and Linda Diane Dickson, subject to the following terms and conditions:

1. DIVERSION

. . .

In addition to the previous authorization, Owners are authorized to divert from the following two points on Nolan Creek, Brazos River Basin in Bell County, Texas:

- A. A point on Nolan Creek approximately 2.4 miles west of the nearby town of Belton, Texas at Latitude 31.083000° N, Longitude 97.492633° W
- B. A point on Nolan Creek 2.66 miles west of the nearby town of Belton, Texas at Latitude 31.077378° N, Longitude 97.498914° W
- C. Maximum Combined Diversion Rate of 2.23 cfs (1,000 gpm) in combination with owners of Certificate of Adjudication No. 12-2949

2. SPECIAL CONDITIONS

- A. In order to minimize entrainment and impingement of aquatic organisms, Owners shall install intake screen(s) with a mesh size of 0.25 inches or smaller on any new diversion structure(s).
- B. Owners shall install and maintain a measuring device which accounts for, within 5% accuracy, the quantity of water diverted from the diversion points authorized above in Paragraph 1. DIVERSION and maintain measurement records.
- <u>C. Owners shall allow representatives of the Brazos Watermaster reasonable</u> access to the property to inspect the measuring device and records.
- D. Owners shall contact the Brazos Watermaster prior to diversion of water authorized by this amendment.

This amendment is issued subject to all terms, conditions and provisions contained in Certificate of Adjudication No. 12-2948, except as specifically amended herein.

This amendment is issued subject to all superior and senior water rights in the Brazos River Basin.

Owners agree to be bound by the terms, conditions and provisions contained herein and such agreement is a condition precedent to the granting of this amendment.

All other matters requested in the application which are not specifically granted by this amendment are denied.

This amendment is issued subject to the Rules of the Texas Commission on Environmental Quality and to the right of continuing supervision of State water resources exercised by the Commission.

.

For the Commission

ISSUED: March 13, 2018

TAB 6

CERTIFICATE OF ADJUDICATION

CERTIFICATE OF ADJUDICATION 12-2949

CWNER: Daybreak Construction, Incorporated Terry Potts, President P. O. Box 353 Belton, Texas 76513

COUNTY: Bell

PRIORITY DATE: July 31, 1960

BASIN: Brazos River

WATERCOURSE: Nolan Creek, tributary of Leon River, tributary of Little River, tributary of Brazos River

WHEREAS, by final decree of the 33rd Judicial District Court of Burnet County, Texas, in Cause No. 8987, In Re: The Adjudication of Water Rights in the Lower Leon River Segment of the Brazos River Basin dated January 7, 1983, a right was recognized under Claim 1964 authorizing Daybreak Construction, Incorporated to appropriate waters of the State of Texas as set forth below;

NOW, THEREFORE, this certificate of adjudication to appropriate waters of the State of Texas in the Brazos River Basin is issued to Daybreak Construction, Incorporated, subject to the following terms and conditions:

1. USE

Owner is authorized to divert and use not to exceed 37 acre-feet of water per annum from Nolan Creek to irrigate a maximum of 22 acres of land out of a 46.187 acre tract located in the Lewis Walker Survey, Abstract 860, Bell County, Texas, said 46.187 acre tract being described as follows:

- BEGINNING at an iron pipe in the north line of a 307.39 acre tract described by deed from Don H. Kelley, et ux to Kenneth G. Hayes in Vol. 1392, Page 3, Deed Records of Bell County, Texas and being at a point which bears N 87^o27'33'W, 880.99 feet from the northeast corner of said 307.39 acre tract;
- (2) THENCE N 84⁰42'4'W, 1561.66 feet with the north line of said 307.39 acre tract to an iron pipe for northwest corner of this tract;
- (3) THENCE S 3⁰40'32'W, 1139.51 feet to an iron pipe on the north bank of Nolan Creek and 1184.54 feet in all to center of said creek;
- (4) THENCE downstream with the meanders of Nolan Creek to wit: N 89⁰11'28"E, 427.41 feet; S 72⁰26'47"E, 321.46 feet; S 54⁰10'40"E, 736.12 feet and N 85⁰32'10"E, 161.93 feet to a point for the southeast corner of this tract;
- (5) 'THENCE N 5⁰6'57"E, 50.68 feet to an iron pipe in the north bank of Nolan Creek;
- (6) THENCE N 5°6'59"E, 614.83 feet to a iron pipe;
- (7) THENCE N 5057"E, 887 feet to the place of beginning.

2. DIVERSION

- A. Location: At a point on Nolan Creek in the Lewis Walker Survey, Abstract 860, Bell County, Texas.
- B. Maximum rate in combination with owners of Certificate of Adjudication 12-2948 is 2.23 cfs (1000 gpm).

3. PRIORITY

The time priority of owner's right is July 31, 1960.

The locations of pertinent features related to this certificate are shown on Page 3 of the Lower Leon River Segment Certificates of Adjudication Maps, copies of which are located in the offices of the Texas Department of Water Resources, Austin, Texas, and the office of the County Clerk.

This certificate of adjudication is issued subject to all terms, conditions and provisions in the final decree of the 33rd Judicial District Court of Burnet County, Texas, in Cause No. 8987, In Re: The Adjudication of Water Rights in the Lower Leon River Segment of the Brazos River Basin, dated January 7, 1983, and supersedes all rights of the owner asserted in that cause.

This certificate of adjudication is issued subject to senior and superior water rights in the Brazos River Basin.

This certificate of adjudication is issued subject to the Rules of the Texas Department of Water Resources and its continuing right of supervision of State water resources consistent with the public policy of the State as set forth in the Texas Water Code.

This water right is appurtenant to and is an undivided part of the above-described land within which irrigation is authorized. A transfer of any portion of the land described includes, unless otherwise specified, a proportionate amount of the water right owned by the owner or seller at the time of the transaction.

TEXAS WATER COMMISSION

Paul Hopkins, Chairman

DATE ISSUED:

APR 30 1984

ATTEST:

Ann Helner, Chief Ch

TEXAS COMMISSION ON ENVIRONMENTAL QUALITY



AMENDMENT TO A CERTIFICATE OF ADJUDICATION

Certificate No. 12-2949A

.

THE STATE OF TEXAS COUNTY OF TRAVIS IHEREBY CERTIFY THAT TUB IS ATRUE AND CORRECT COPY OF A TEXAS COMMISSION ON ENVROMMENTAL QUALITY DOCUMENT, WHICH IS FILED IN THE PERMANENT RECORDS

MAR 2 2 2018 OF THE CONTINUE ON GIVEN UNDER MY HAND AND THE SEAL OF OFFICE ON

BRUGET C'EDHAC CHIEF CLERK TEXAS COMMASSION ON ENVIRONMENTAL QUALITY

Type: § 11.122

Owner:	Chester E. Dickson & Linda Diane Dickson	Address:	24 West River Crest Houston, Texas 77042
Filed:	May 9, 2013	Granted:	March 13, 2018
Purpose:	Agriculture	County:	Bell
Watercourse:	Nolan Creek, tributary of Leon River, tributary of Little River, tributary of Brazos River	Watershed:	Brazos River Basin

WHEREAS, Certificate of Adjudication No. 12-2949 authorizes Chester E. Dickson Linda Diane Dickson, Owners/Applicants, to divert and use not to exceed 37 acre-feet of water per year from a point on Nolan Creek, tributary of Leon River, tributary of Little River, tributary of Brazos River, Brazos River Basin, at a maximum combined diversion rate of 2.23 cfs (1,000 gpm) for agricultural purposes to irrigate a maximum of 22 acres out of a 46.187-acre tract in Bell County, Texas; and

WHEREAS, the time priority of this right is July 31, 1960; and

WHEREAS, Applicants seek to amend Certificate of Adjudication to add two diversion points on Nolan Creek, Brazos River Basin; and

WHEREAS, a proposed diversion point is located approximately 2.4 miles west of the nearby town of Belton, Texas at Latitude 31.083000' N, Longitude 97.492633' W, Bell County, Texas; and

WHEREAS, a proposed diversion point is located approximately 2.66 miles west of the nearby town of Belton, Texas at Latitude 31.077378° N, Longitude 97.498914° W, Bell County, Texas; and

WHEREAS, the Texas Commission on Environmental Quality finds that jurisdiction over the application is established; and

WHEREAS, this amendment, if granted, is subject to requirements and orders of the Brazos Watermaster; and

WHEREAS, the Executive Director recommends special conditions be included in the amendment; and

WHEREAS, the Commission has complied with the requirements of the Texas Water Code and Rules of the Texas Commission on Environmental Quality in issuing this amendment;

NOW, THEREFORE, this amendment to Certificate of Adjudication No. 12-2949, designated Certificate of Adjudication No. 12-2949A, is issued to Chester E. Dickson and Linda Diane Dickson, subject to the following terms and conditions:

1. DIVERSION

In addition to the previous authorization, Owners are authorized to divert from the following two points on Nolan Creek, Brazos River Basin in Bell County:

- A. A point approximately 2.4 miles west of the nearby town of Belton, Texas at Latitude 31.083000' N, Longitude 97.492633' W.
- B. A point 2.66 miles west of the nearby town of Belton, Texas at Latitude 31.077378' N, Longitude 97.498914' W.
- C. Maximum combined diversion rate of 2.23 cfs (1,000 gpm), in combination with owners of Certificate of Adjudication 12-2948.

2. SPECIAL CONDITIONS

- A. In order to minimize entrainment and impingement of aquatic organisms, the Owners shall install intake screen(s) with a mesh size 0.25 inches or smaller on any new diversion structure(s).
- B. Owners shall install and maintain a measuring device which accounts for, within 5% accuracy, the quantity of water diverted from the diversion points authorized above in Paragraph 1. DIVERSION and maintain measurement records.
- C. Owners shall allow representatives of the Brazos Watermaster reasonable access to the property to inspect the measuring device and records.
 - D. Owners shall contact the Brazos Watermaster prior to diversion of water authorized by this amendment.

This amendment is issued subject to all terms, conditions and provisions contained in Certificate of Adjudication No. 12-2949, except as specifically amended herein.

This amendment is issued subject to all superior and senior water rights in the Brazos River Basin.

Owners agree to be bound by the terms, conditions and provisions contained herein and such agreement is a condition precedent to the granting of this amendment. All other matters requested in the application which are not specifically granted by this amendment are denied.

This amendment is issued subject to the Rules of the Texas Commission on Environmental Quality and to the right of continuing supervision of State water resources exercised by the Commission.

For the Commission

ISSUED: March 13, 2018

TAB 7

<u>ATTACHMENT 4 (Tab 7)</u> ADDENDUM: MARSHALL CRITERIA

APPLICATION TO AMEND CERTIFICATE OF ADJUDICATION NO. 12-2949A PURSUANT TO TEXAS WATER CODE § 11.122

CHESTER E. AND LINDA DIANE DICKSON

As a supplement to the completed and notarized TCEQ Administrative Information Checklist and Technical Information Report ("Application"), Chester E. and Linda Diane Dickson (together, "Applicants") in this Addendum provide information supporting each of the "Marshall Criteria" to assist TCEQ in determining whether notice is required for the amendment sought in the Application to authorize an increased maximum combined diversion rate applicable to three diversion points currently authorized pursuant to the existing water right held by the Applicants— Certificate of Adjudication No. 12-2949A ("Water Right")—and to authorize additional places of use for irrigation purposes. The proposed amendment would not alter the currently-authorized diversion points, nor would it alter the amount of water appropriated nor its agricultural purpose of use. The proposed amendment is not anticipated to impact other water rights holders or the aquatic environment. Responses to each of the "Marshall Criteria" are laid out below, consistent with the order in which they are presented in Worksheet 1.2 of the Application:

A. Administrative Requirements and Fees

The Application provides the relevant information to meet the administrative requirements for an amendment to a water use permit, pursuant to Texas Water Code Chapter 11 and Title 30 Texas Administrative Code Chapters 281, 295, and 297. The fees required for this Application are also enclosed.

B. Beneficial Use

Texas Water Code Section 11.134(b)(3)(A) requires that proposed appropriations of water be intended for a beneficial use. The "beneficial use" of water is defined in Texas Water Code Section 11.002(4) and 30 Texas Administrative Code Section 297.1(8) as the use of water "which is economically necessary for a purpose authorized by [Chapter 11 of the Texas Water Code]." An "agricultural" purpose of use is recognized in Texas Water Code Section 11.023 as a purpose for which water may be diverted and beneficially used and is defined in 30 Texas Administrative Code Section 297.1(2) to include "any use or activity involving agriculture, including irrigation." "Irrigation" is defined under 30 Texas Administrative Code Section 297.1(26) to include "the use of water for the irrigation of crops, trees, and pasture land, including, but not limited to, golf courses and parks which do not receive water through a municipal distribution system." The Application proposes to maintain the beneficial use of irrigation for the same appropriated volume of water, and the proposed amendment of an increased maximum combined diversion rate would allow Applicants more flexibility to beneficially use their Water Right to irrigate additional acreage in a more strategic manner and decrease evaporative losses. Applicants' compliance with the System Inventory and Water Conservation Plan for Individually Owned Irrigation Systems ("WCP") will further ensure that Applicants beneficially use the water authorized for diversion by the Water Right by avoiding waste and ensuring water conservation.

C. Public Welfare

The proposed amendment will allow Applicants to use water for beneficial use, as defined by the Texas Water Code, on additional acreage and in a more efficient manner, and such authorization is not detrimental to the public welfare. Indeed, the proposed amendment will benefit the public welfare as it will improve Applicants' ability to efficiently utilize the Water Right to address irrigation needs through minimization of evaporative losses by irrigating at night. Specifically, the Application will allow diversion at an increased maximum combined rate for irrigation purposes on additional acreage for beneficial use. Further, because the Applicants do not seek an increased volume of water to irrigate this larger area of land, little to no environmental impacts or impacts on environmental flows are anticipated to occur as a result of the Application. Again, Applicants will ensure compliance with the WCP in the use of the Water Right, which also benefits the public welfare by avoiding waste and promoting water conservation. Thus, the proposed amendment is not detrimental to the public welfare.

D. Groundwater Effects

No groundwater resources or groundwater recharge will be adversely impacted by the Application, as Applicants seek to divert surface water already authorized under the Water Right. Because the Application seeks to use only surface water, there will be no adverse impact to groundwater resources. Further, allowing Applicants to use their Water Right as requested in the Application could reduce the potential need to rely upon other sources of water, particularly groundwater, for irrigation. Additionally, any water used for irrigation that is not consumed by vegetation or evaporation may, by infiltration, replenish any groundwater sources beneath the place of use.

E. State Water Plan

This Application would authorize an increase in the maximum combined diversion rate under the Water Right for agricultural irrigation purposes on nearby tracts of land. The properties to be irrigated pursuant to the Water Right and proposed amendment are all within Bell County, Texas, which falls within the Region G Water Planning Area ("Region G"). Consistent with the 2016 Region G Water Plan and the 2017 State Water Plan, irrigation remains a significant water use within Region G, and various strategies are identified to address ongoing and future irrigation and agricultural needs. The proposed amendment is consistent with the 2017 State Water Plan, which recognizes the continued prominence of irrigation as a beneficial use in the state and anticipates the deployment of more efficient irrigation systems, changes to irrigation methods, increases in irrigation application efficiency, and increased conservation.¹ The proposed amendment is also consistent with 2016 Region G Water Plan, which anticipates technological advances in irrigation techniques and recommends increased water conservation in the irrigation context.² Applicants do not seek to increase the volume of water authorized to be used pursuant to the Water Right, but rather seek the flexibility to divert such water at an increased maximum combined diversion rate to enable modification of the irrigation schedule to minimize evaporative losses otherwise occurring from irrigation during daytime hours. Thus, the aims of the proposed

¹ Texas Water Development Board, 2017 State Water Plan Water for Texas, 6, 9, 57, 94 (2016),

http://www.twdb.texas.gov/waterplanning/swp/2017/doc/SWP17-Water-for-Texas.pdf?d=1521050021919. ² Region G Water Planning Group, *2016 Brazos G Regional Water Plan*, 2-47, 5.40-1 (December 2015), http://www.twdb.texas.gov/waterplanning/rwp/plans/2016/G/Region G 2016 RWPV1.pdf?d=1521050072147.

amendment are an improved irrigation strategy and conservation of water resources, both of which align with the 2016 Region G Water Plan and the 2017 State Water Plan.


F. Waste Avoidance

As defined in both 30 Texas Administrative Code Section 295.9 and Texas Water Code Section 11.002(8), "conservation" means those practices that will "reduce the consumption of water, reduce the loss or waste of water, improve the efficiency in the use of water, or increase the recycling and reuse of water so that a water supply is made available for future or alternative uses." The proposed amendment would conserve water by avoiding the greater evaporative losses tied to daytime irrigation, and the WCP further includes commitments by the Applicants to conserve water resources. As proposed, the Application would further the goal of waste avoidance.

G. Impacts on Other Water Rights Holders or the Environment

The proposed amendment will not impact other water rights holders or the aquatic environment beyond and irrespective of the fact that the Water Right can be used to its full authorized amount. The Application does not seek to appropriate or divert any volume of water in excess of that currently authorized by the existing Water Right, nor does the Application seek to change the purpose of use nor the location of any diversion point. The Application simply seeks to increase the maximum combined rate of diversion for irrigation purposes on the current agricultural acreage as well as additional nearby acreage (adding to the place of use), and, therefore, the proposed amendment will have little effect on other water rights holders or the aquatic environment. Again, the proposed amendment is in pursuit of the Applicants' ability to more efficiently and productively utilize the Water Right. Therefore, the proposed amendment is not anticipated to have a negative impact on other water right holders or the aquatic environment.

TAB 8




Google Maps Dickson Ranch - Certificates 12-2948 and 2949, as amended

TAB 9

Certificate of Adjudication No. 12-2949, as amended

Diversion Point No. 1

Latitude 31.082217 °N, Longitude 97.489095 °W



Creek Suction



Pump Site

Diversion Point No. 2

Latitude 31.083000 °N, 97.492633 °W



Creek Suction



Pump Site

Diversion Point No. 3

Latitude 31.077378 °N, 97.498914 °W

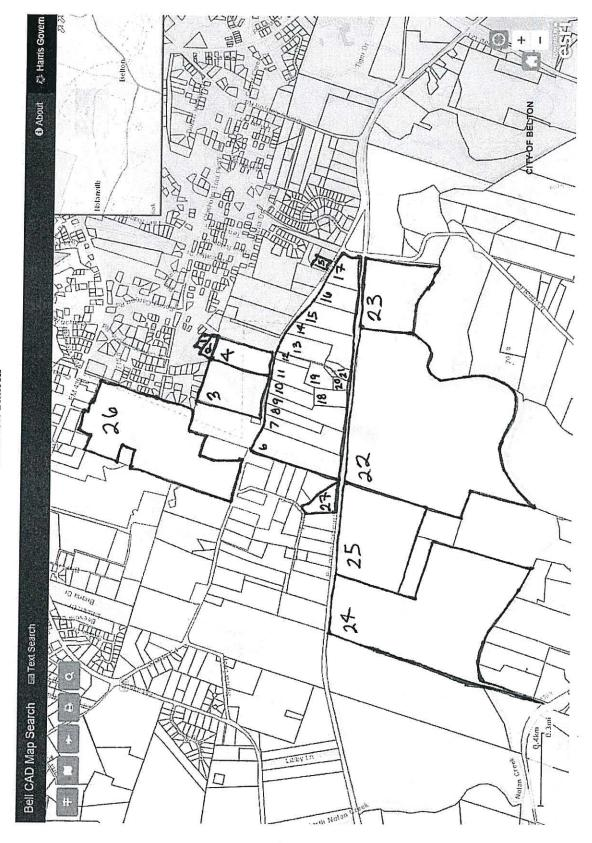


Creek Suction



Pump Site

TAB 10



Dickson Ranch

TAB 11

ATTACHMENT 8 (Tab 11)

TABLE OF PROPERTIES AND RECORDED DEEDS FOR IRRIGATED LAND

Map No. (TR-4)	Property ID No.	Acreage	Grantor to Dicksons
1	421316	1.151	Holle (same deed as 168881 and 38071)
2	168881	1.99	Holle (same deed as 421316 and 38071)
4	38071	14.839	Holle (same deed as 168881 and 421316)
5	346691	1.6	Baird
6	124431	22.43	Walker
7	123231	14.262	Stark
8	25237	5.953	Cousins
9	29286	11.88	Tipps
10	10240	6.66	Perez
11	29285	8.28	Bishop
12	419252	2.487	Cantrell (same deed as 29282)
13	29283	10	Heath
14	29278	14.32	Crowley & Associates
15	29288	13.11	Dupree
16	29292	10	Sellers
17	29291	8.949	Sellers
18	29276	5.824	Hurley (same deed as 29275)
19	29282	5.057	Cantrell (same deed as 419252)
20	29275	2.56	Hurley (same deed as 29276)
21	29274	3.175	Cox
22	29279	239.961	Hurley (same deed as 29280)
23	29280	46.187	Hurley (same deed as 29279)
24	587	157.228	Barge
25	419293	71	Herndon/Extraco Banks/Mahler
26	107623	99.714	Tri-Cru Ventures
27	8672	7.33	Bell
ТО	TAL	785.947	

NOTICE OF CONFIDENTIALITY RIGHTS: IF YOU ARE A NATURAL PERSON, YOU MAY REMOVE OR STRIKE ANY OR ALL OF THE FOLLOWING INFORMATION FROM ANY INSTRUMENT THAT TRANSFERS AN INTEREST IN REAL PROPERTY BEFORE IT IS FILED FOR RECORD IN THE PUBLIC RECORDS: YOUR SOCIAL SECURITY NUMBER OR YOUR DRIVER'S LICENSE NUMBER.

WARRANTY DEED WITH VENDOR'S LIEN

Date: November 30, 2017

Grantor: EUGENE D. HOLLE and wife, GLORIA M. HOLLE, one and the same person as GLORIA M. LARSON, GLORIA SYLVIA LARSON, GLOARIA FRICK, and GLORIA M. FRICK

Grantor's Mailing Address: 2820 Sparta Road Belton, Bell County, Texas 76513

Grantee: CHESTER E. DICKSON and wife, LINDA DIANE DICKSON

Grantee's Mailing Address: 24 West Rivercrest Drive

Houston, Harris County, Texas 77042

Consideration: The sum of TEN AND NO/100 (\$10.00) DOLLARS and other valuable consideration to the undersigned paid by the Grantees herein named, the receipt of which is hereby acknowledged, and the further consideration of the execution and delivery by the Grantees herein of their one certain Promissory Note, of even date herewith, in the principal sum of \$456,431.00, payable to the order of Grantors, bearing interest and being payable in installments as therein provided, and containing the usual and customary clauses as to default, late charges, acceleration of maturity and attorney's fees, the payment of which Note is secured by the Vendor's Lien herein retained, and is additionally secured by a Deed of Trust, of even date herewith to Jack M. Tarver, Trustee.

Property (including any improvements):

The following lots, tracts or parcels of land in Bell County, Texas, to-wit:

TRACT ONE:

14.839 acre tract, more or less, out of the Lewis Walker Survey,

Abstract No. 860, Bell County, Texas, and being more particularly described by metes and bounds in Exhibit "A" attached hereto.

TRACT TWO:

1.99 acre tract, more or less, out of the Christopher Cruise Survey, Abstract No. 166, Bell Count, Texas, and being more particularly described by metes and bounds in Exhibit "B" attached hereto.

TRACT THREE:

1.151 acre tract, more or less, out of the Christopher Cruise Survey, Abstract No. 166, Bell County, Texas, and more particularly described by metes and bounds on Exhibit "C" attached hereto.

Reservations From Conveyance: None

Exceptions to Conveyance and Warranty: This conveyance is made and accepted subject to any and all restrictions, covenants, conditions and easements, if any, relating to the herein above described property, but only to the extent they are still in effect, shown of record in the herein above mentioned County and State, and to all zoning laws, regulations, and ordinances of municipal and/or governmental authority, if any, but only to the extent that they are still in effect, relating to the herein above described property.

Grantor, for the Consideration and subject to the Reservations from Conveyance and the Exceptions to Conveyance and Warranty, grants, sells, and conveys to Grantee the Property, together with all and singular the rights and appurtenances thereto in any way belonging, to have and to hold it to Grantee and Grantee's heirs, successors and assigns forever. Grantor binds Grantor and Grantor's heirs and successors to warrant and forever defend all and singular the Property to Grantee and Grantee's heirs, successors and assigns against every person whomsoever lawfully claiming or to claim the same or any part thereof, except as to the Reservations from Conveyance and the Exceptions to Conveyance and Warranty.

The vendor's lien against and superior title to the Property are retained until each note described is fully paid according to its terms, at which time this deed will become absolute.

When the context requires, singular nouns and pronouns include the plural.

2

John Holle Bugene

Holl

М.

i.a

STATE OF TEXAS

BEFORE ME, the undersigned authority, on this day personally appeared EUGENE D. HOLLE and wife, GLORIA M. HOLLE, known to me to be the persons whose names are subscribed to the foregoing instrument, and acknowledged to me that they executed the same for the purposes and consideration therein expressed.

GIVEN UNDER MY HAND AND SEAL OF OFFICE on this the 30^H day of November, 2017.



5 6

§

Notary)Public in and for the State of Texas

Field note description of a 14.839 acre fract of land out of the ... Levis... Walker Survey: Abstract No. 860, in Bell County, Texas, and being out of that certain 15.00 acre tract described Hills deed of record in volume 2200, page 651, of the Deed Records of Bell County, Texas.

Beginning at a 1" iron pin found in the north margin of Sparta Road, being the southwest corner of said 15.00 acre tract, and being the southwest corner of this tract?

Thence with the west line of said 15.00 acre tract, N 19°05'02" E, a distance of .1276.99 feets to a 1" iron pin found being the northwest corner of this tract;

Thence S 74"36'06" E, a distance of 515.47 feet to a 1" iron pin found being the northeast corner of said 15.00 adre tract, and being the northeast corner of this tract;

Thence with the east line of said 15.00 acre tract, S $19^{\circ}01^{\circ}22^{\circ}$ W, a distance of 4232.88 feet to a 3° Iron pin set in the north margin of said road, being the southeast corner of said 15.00 acre tract, and being the southeast corner of this tract. 33

Thence with the north margin of said road, also being the south line of said 15.00 acre tract: N .79°26'05": W, a distance of 521.47 feet to the place of s beginning and containing in all 14.839 acres of land. State of Texas 5. Know all men by these presents, County of Bell.

That I, Frank C. Martin Jr. a Registered Public Surveyor in the State of Texas, do hereby certify that I did cause to be surveyed on the ground the tract of land described above and the description is true and correct. There are go discrepancies, boundary. Line conflicts, incroachments, overlapping of improvements, easements of rights of way with regards to sail anyvey, except as shown bereen. This property has access to and from a public road p 1.1

Exhibit "A"

17, August 1989 Stonin zy (t.). TOUN'S OF MANTINE

v

76

Frank gistared Public Surve ariaFillo. Mer. 18 12.1.1.0 EXHIBIT A

FIELD WOTES OF A'TRACT OF LAND OUT OF THE CHRISTOPHER CHUISE SURVEY, ABSTRACT ND. 166 IR BELL COUNTY, IEXAS, AND ALSO BELNG OUT OF AND A FART OF A 114 ACRES DESCRIBED AS THE SECOND MULACT IN A DEED TO FRANK SHITH ET UX, RECORDED IN VOL. 1112 PAGE 185 OF THE DEED RECORDS OF BELL COUNTY, TEXAS, AND NOW BEING HORE PARTICULARLY DESCRIBED AS FOLLOWS:

BEDIMAING AT AN IEON PIN. FOURD IN THE SOUTH LINE OF SAID 114 ACRES." AND AT THE HORTHWEST CORNER OF A 15 ACRE TRACT OF LAND DESCRIBED IN A DEED OF RECORD IN VOL. 2200 FAGE 651 OF THE DEED RECORDS OF BELL COUNTY, TEXAS, AND BELLE THE SOUTHWEST CORNER OF THIS:

THENCE N 19" 05' 02" E 252.00 FT. TO AN 180M PIN SET FOR THE MORTHWEST CORNER OF THIS; THENCE S 56" 19' 37" E 531.45 FT. TO AN LOON PIN SET FOR THE MORTHMEAST CORNED OF THIS;

THERE S 19 01 22" H 85 FT. TO THE MORTHEAST CORNER OF SAID 15 ACRES, AN IRON PIN SET FOR THE SOUTHERST CORNER OF THIS;

THENCE N 74" 36' 06" ¥ 515.47 FT. ALONG THE SOUTH LINE OF SAID 114 ACRES, AND KUNTH LINE UF SAID 15 ACRES TO THE FLACE OF MOLINALING, AND CONTAINING -1.99 ACRE OF LAND.

State of Texas

Know all wan by these presents, County of Bell 4

M

212

C L'ANNY, JL

That 1. Frank 0. Hurtin Jr., a Registered Public Surveyor in the State of Tuxas, do hereby certify that I did cause to surreyed on the ground the tract of land described above and the description is true and correct.

ank & Main Frank G. Hartin Jr. Registered Public Surveyo

Serial No. 2856-State of Texas

75

...

...

-

JANUART 4, 1988

Exhibit "B"

FIELDNOTE DESCRIPTION of 1.151 of an acre of land, or 50,153 square feet of land area, situated in the Christopher Cruise Survey, Abstract No. 166, in Bell-County, Texas, being out of and a part of that certain tract of land called to contain 119.22 acres of land in a deed to Jack R. Crews, Trustee, of record in Vol 5138 Pg. 683, Official Public Records of Bell County, Texas. Said 1.151 of an acre of land surveyed by SIGHTLINE SURVEYING INC. on June 23, 2006 and is more particularly described by metes and bounds as follows: BEGINNING at a 1/2 inch iron rod found at the Northeast corner of that certain tract of land called to contain 1.99 acres of land in a deed to Gloria Frick of record in Vol. 2397 Pg. 27. Official Public Records of Bell County, Texas, same being the most Southerly corner of this tract of land: THENCE with the Northeasterly line of said 1.99 acre tract of land, same being a Southwesterly line of said 119.22 acre tract of land and this tract of land, North 58d 41' 03" West for a distance of 309.78 feet to a 1/2 inch iron rod set for the most Westerly corner of this tract of land and from which a 1/2 inch iron rod found at the most Northerly corner of said 1.99 acre tract of land bears North 58d 41' 03" West a distance of 221.32 feet; THENCE crossing said 119.22 acre tract of land with the following five courses: with the West line of this tract of land, North 15d 28' 37" East for a distance of 224.55 1. feet to a 1/2 inch iron rod set at the most Northerly or Northwest corner of this tract of land: With the irregular Northeasterly line of this tract of land for the following three courses: South 40d 09' 05" East for a distance of 203.44 feet to a 1/2 inch iron rod set at an angle 2. point: South 41d 10' 02" East for a distance of 75.17 feet to a 1/2 inch iron rod set at an angle 3. point; 4. South 53d 07' 42" East for a distance of 74.34 feet to a 1/2 inch iron rod set at the Northeast corner of this tract of land; 5. with the Easterly line of this tract of land, South 16d 32' 46" West for a distance of 125.84 feet to the POINT OF BEGINNING. NOTE There is a Map of Survey accompanying this metes and bounds description. NOTE - The bearings called out herein are based on the Texas State Plane Coordinate System, Central Zone, NAD 83. Surveyed by: R.P. Shelley, Texas Reg. Professional Land Sulveyor No. 4540 SIGHTLINE SURVEYING INC. 3407 Saddle Point San Antonio, Texas, 78259 210-286.9077

Gylibit C

**** Electronically Filed Document ****

Bell County, Tx Shelley Coston County Clerk

Document Number: 2017-50732 Recorded As : ERX-RECORDINGS

Recorded On:	December 05, 2017
Recorded At:	03:55:09 pm
Number of Pages:	7
Book-VI/Pg:	Bk-OR VI-10286 Pg-652
Recording Fee:	\$31.00

Parties:

Direct- HOLLE EUGENE D Indirect- DICKSON CHESTER E

Receipt Number: 320692 Processed By: Manuela

Manuela Saunders

(Parties listed above are for Clerks reference only)

************* THIS PAGE IS PART OF THE INSTRUMENT ************

Any provision herein which restricts the Sale, Rental or use of the described REAL PROPERTY because of color or race is invalid and unenforceable under federal law.



I hereby certify that this instrument was filed on the date and time stamped hereon and was duly recorded in the Real Property Records in Bell County, Texas

Shelley Coston Bell County Clerk

Duelly Coston

Doc∉ 00047551

1

NOTICE OF CONFIDENTIALITY RIGHTS: IF YOU ARE A NATURAL PERSON, YOU MAY REMOVE OR STRIKE ANY OR ALL OF THE FOLLOWING INFORMATION FROM ANY INSTRUMENT THAT TRANSFERS AN INTEREST IN REAL PROPERTY BEFORE IT IS FILED FOR RECORD IN THE PUBLIC RECORDS: YOUR SOCIAL SECURITY NUMBER OR YOUR DRIVER'S LICENSE NUMBER.

WARRANTY DEED

,2017 Date: November 9

JERRY BAIRD and wife, CHERYL BAIRD Grantor:

Grantor's Mailing Address:

7442 Paddy Hamilton Betton, TX 716513

CHESTER E. DICKSON and wife, DIANE M. DICKSON Grantee:

Grantee's Mailing Address:

24 W. Rivercrest Dr. Houston, TX 77042

Consideration:

TEN AND NO/100 DOLLARS (\$10.00) AND OTHER VALUABLE CONSIDERATION, NO LIEN HAVING BEEN RETAINED, EITHER EXPRESS OR IMPLIED.

Property (Including any improvements):

Lot One (1), in Block One (1), of Cameron Hills 1, in the City of Belton, Bell-1 County, Texas, according to the plat of record in Cabinet C, Slide 378-A, Plat Records of Bell County, Texas.

Reservations from and Exceptions to Conveyance and Warranty:

This conveyance is subject to the easements, rights-of-way, and prescriptive rights, whether of record or not; all presently recorded restrictions, reservations, covenants, conditions, oil and gas leases, mineral severances, agreements and maintenance charges, and other instruments, other than liens and conveyances, that affect the property; rights of adjoining owners in any walls and fences situated on a common boundary; any discrepancies, conflicts, or shortages in area or boundary lines;

Page 1 of 3

S:\RealEstate\Real Est.Docs\DOCUMENTS\Decds\WD\17-5574.Dickson.Baird.doc

MONTELLH ABSTRACT & TILLE COMPANY 2010 Birdcreek Dr. Suite 102 Temple, TX 76502 00

FEB 1 5 2019

DOCUMENT ATTACHED IS TRUE AND CORRECT COPY

OF THE ORIGINAL ON FILE

BELL CO . TX

any encroachments or overlapping of improvements; taxes for the year 2018 and subsequent years; and subsequent assessments for 2017 and prior years due to a change in land usage, ownership or both, the payment of which Grantee assumes.

Grantor, for the consideration and subject to the reservations from and exceptions to conveyance and warranty, grants, sells, and conveys to Grantee the property, together with all and singular the rights and appurtenances thereto in any wise belonging, to have and hold it to Grantee, Grantee's heirs, executors, administrators, successors, or assigns forever. Grantor hereby binds Grantor and Grantor's heirs, executors, administrators, and successors to warrant and forever defend all and singular the property to Grantee and Grantee's heirs, executors, administrators, successors, and assigns, against every person whomsoever lawfully claiming or to claim the same or any part thereof, except as to the reservations from and exceptions to warranty.

When the context requires, singular nouns and pronouns include the plural.

STATE OF TEXAS § 8 COUNTY OF BELL

This instrument was acknowledged before me this <u>day of November</u>, 2017, by JERRY BAIRD.



STATE OF TEXAS

COUNTY OF BELL .

Sarah L. Avodnar

TARY PUBLIC STATE OF TEXAS

This instrument was acknowledged before me this <u>9</u>th day of <u>NDVUMbur</u>, 2017, by CHERYL BAIRD.

Page 2 of 3

SARAH L. GOODMAN lotary Public, State of Texas Expires 07/10/2021 I.D.# 12815935-7

TEXAS

CERTIFIED COPY DOCUMENT ATTACHED IS A TRUE AND CORRECT COPY OF THE ORIGINAL ON FILE

FEB 1 5 2019

CO. CLERK: BELL CO. TX

S:\RealEstate\Real Est.Docs\DOCUMENTS\Deeds\WD\17-5574.Dickson.Baird.doc

800

AFTER RECORDING RETURN TO:

19

PREPARED IN THE LAW OFFICE OF:

15

CERTIFIED COPY DOCUMENT ATTACHED IS A TRUE AND CORRECT COPY OF THE ORIGINAL ON FILE

FEB 1 5 2019

CO. CLERK! BELL CO.

. **`**...

C 22 20

HARRELL, STOEBNER & RUSSELL, P.C. Attorneys at Law 2106 Bird Creek Drive, Temple, Texas 76502 254-771-1855

ł

(

Page 3 of 3

and have been

.



Bell County Shelley Coston County Clerk Belton, Texas 76513

13400 1540 1401 1407 1407 1417 141 70	2017 00047551			_
		Instrument Number: 2017-00047551		
		As		
Recorded On:	November 13, 2017	Recordings		
Parties:	BAIRD JERRY		Billable Pages: 3	
-	DICKSON CHESTER E		Number of Pages: 4	
Comment:		(Parties listed above are for Clerks reference only)	ν.	
		** Examined and Charged as Follows: **		
Recordings	19.00			

Total Recording:

************************* DO NOT REMOVE. THIS PAGE IS PART OF THE INSTRUMENT ************

Any provision herein which restricts the Sale, Rental or use of the described REAL PROPERTY because of color or race is invalid and unenforceable under federal law.

File Information:

Record and Return To:

Document Number: 2017-00047551 Receipt Number: 318752 Recorded Date/Time: November 13, 2017 01:41:43P

MONTEITH ABSTRACT & TITLE CO 106 S EAST ST BELTON TX 76513 CEATIFIED COPY DOCUMENT ATTACHED IS A

User / Station: S Martinez - Cash Station 2

19.00



I hereby certify that this instrument was filed on the date and time stamped hereon and was duly recorded in the Real Property Records in Bell County, Texas



5 2019 CO. CLERK, BELL CO., TX

OF THE ORIGINAL ON FILE

By SMartine

FCT-114617-\$30

Document # 00013394

Warranty Deed with Vendor's Lien

Notice of confidentiality rights: If you are a natural person, you may remove or strike any or all of the following information from this instrument before it is filed for record in the public records: your Social Security number or your driver's license number.

Date: March 23, 2007

Grantor: HOWARD V. and SARA F. WALKER, husband and wife, DAVID DORCH WALKER, a single person, and DORCAS JANE ROBERTS, a single person

Grantor's Mailing Address: [include county]	3899 Sparta Road	
	Belton, Bell County, Texas 76513-5247	

Grantee: CHESTER E. DICKSON and LINDA DIANE DICKSON, husband and wife.

Grantee's Mailing Address: [include county] 24 West Rivercrest Drive Houston, Harris County, Texas 77042-2127

Consideration: Two Hundred Seventy-Five Thousand Dollars (\$275,000.00) and a note of even date executed by Grantee and payable to the order of Howard V. Walker and Sara F. Walker, husband and wife, in the principal amount of Three Hundred Eighty-Three Thousand Six Hundred Seventy-Two Dollars and Five Cents (\$383,672.05). The note is secured by a first and superior vendor's lien and superior title retained in this deed and by a first-lien deed of trust of even date from Grantee to Ronald E. Pearson, trustee.

Property (including any improvements):

Being 22.65 acres of land, more or less, out of the Lewis Walker Survey, Abstract 860, In Bell County, Texas, the herein described being a part of that certain tract described in a deed from Wendell B. Langford to Don Kelly, et al, said deed being of record in Vol. 1227, Page 797, Deed Records of Bell County, Texas; this tract being also further described as being out of and a part of that certain 72.57 acre tract as described in a deed from John Hood Garner, et ux. to Guy R. Mabee said deed bewing of record in Vol. 882, Page 268, Deed Records of Bell County, Texas, and being more particularly described by metes and bounds as:

BEGINNING at an iron pipe in the south line of the Belton Sparta Road for the northwest corner of the said 72.57 acre tract and for the northwest corner of this;

Page -1-

CERTIFIED COPY DOCUMENT ATTACHED IS A TRUE AND CORRECT COPY OF THE ORIGINAL ON FILE

FEB 1 5 2019

CO. CLERK! BELL CO., TX

and the second se

THENCE S. 61° 22' 52" E., 524.03 feet with the south line of the said Belton-Sparta Road to an iron pipe for the northeast corner of this;

THENCE S. 18° 44' 38" W., 1793.22 feet as fenced to an iron pipe in the north line of the Santa Fe Railroad for the southeast corner of this;

THENCE N. 83° 58" 58" W., 537.11 feet with the north line of said Santa Fe Railroad to an iron pipe for the southwest corner of this;

THENCE N. 18° 57" 47" E., 2001.44 feet with the west line of said 72.57 acre tract to the place of beginning containing 22.65 acres;

SAVE and EXCEPT, however, 0.123 acres of land conveyed to the County of Bell by Don H. Kelly and wife, Jean Kelly, by instrument dated August 24, 1982, filed February 10, 1983, and recorded in Volume 1839, Page 651, of the Deed Records of Bell County, Texas; and

SAVE and EXCEPT, however, 0.097 acres of land conveyed to the County of Bell by Howard V. Walker and wife, Sara F. Walker, by an instrument dated September 1, 1982, filed February 10, 1983, and recorded in Volume 1839, Page 623, of the Deed Records of Bell County, Texas.

Exceptions to Conveyance and Warranty:

and the second design of the second second

Easements, rights-of-way, and prescriptive rights, whether of record or not; all presently recorded restrictions, reservations, covenants, conditions, oil and gas leases, mineral severances, and other instruments, other than liens and conveyances, that affect the property; rights of adjoining lands owners in any walls and fences situated on a common boundary; any discrepancies, conflicts, or shortages in area or boundary lines; any encroachments or overlapping of improvements; taxes for the 2007 calendar year which Grantee assumes and agrees to pay, but not subsequent assessments for that and prior years due to change in land usage, ownership, or both, the payment of which Grantor assumes.

Grantor, for the Consideration and subject to the Exceptions to Conveyance and Warranty, grants, sells, and conveys to Grantee the Property, together with all and singular the rights and appurtenances thereto in any way belonging, to have and to hold it to Grantee and Grantee's heirs, successors, and assigns forever. Grantor binds Grantor and Grantor's heirs and successors to warrant and forever defend all and singular the Property to Grantee and Grantee's heirs, successors, and assigns against every person whomsoever lawfully claiming or to claim the same or any part thereof, except as to the Exceptions to Conveyance and Warranty.

The vendor's lien against and superior title to the Property are retained until each note described is fully paid according to its terms, at which time this deed will become absolute.

Page -2-

CEATIFIED COPY DOCUMENT ATTACHED IS A TRUE AND CORRECT COPY OF THE ORIGINAL ON FILE

FEB 15 2019

CO. CLERK, BELL CO. TX

When the context requires, singular nouns and pronouns include the plural.

Howard V. ("Buck") Walker

ara J. Wacker Walker

Dorcas Jane Roberts

David Dorch Walker

§ State of Texas **County of Bell**

State of Texas

County of Bell

8

TATE OF TEXAS

My Commission Expires 07/07/2007

50 69

This instrument was acknowledged before me on this 28 day of March, 2007, by Howard V. ("Bitakado Watten LINDA WHARTON Notary Public

NOTARY PUBLIC - STATE OF TEXAS

This instrument was acknowledged before me on this 26 day of March, 2007, by Sara F. Walker.

ich What

NOTARY PUBLIC - STATE OF TEXAS



Page -3-

CERTIFIED COPY DOCUMENT ATTACHED IS A TRUE AND CORRECT COPY OF THE ORIGINAL ON FILE

FEB 1 5 2019

CO. CLERK BELL CO.TX

When the context requires, singular nouns and pronouns include the plural.

Howard V. ("Buck") Walker

Sara F. Walker

Dorcas Jane Roberts

David Dorch Walker

State of Texas County of Bell

ŝ

§

This instrument was acknowledged before me on this _____ day of March, 2007, by Howard V. ("Buck") Walker.

NOTARY PUBLIC - STATE OF TEXAS

State of Texas § County of Bell §

This instrument was acknowledged before me on this _____ day of March, 2007, by Sara F. Walker.

NOTARY PUBLIC - STATE OF TEXAS

Page -3-

CERTIFIED COPY DOCUMENT ATTACHED IS A TRUE AND CORRECT COPY OF THE ORIGINAL ON FILE

FEB 15 2019

O.TX

State of Texas § County of Bell §

This instrument was acknowledged before me on this $2L^{+}_{-}$ day of March, 2007, by Dorcas Jane

Roberts.

**** ********************************	*****
LINDA I	WHARTON
Notal	y Public
A STATE	OF TEXAS
S My Co	mmission 🚦
Expires	07/07/2007
\$0000000000000000000000000000000000000	99999999999999999999999999999999999999
State of Texas	ş
County of Bell	8
County of Den	8

NOTARY PUBLIC - STATE OF TEXAS

This instrument was acknowledged before me on this 26 day of March, 2007, by David Dorch Walker.



TEXAS NOTARY PUBLIC - STATE OF

Prepared in the law offices of: PEARSON & PEARSON 2109 Bird Creek Terrace Temple, Texas 76502-1083 Telephone: (254) 778-0699

Page -4-

CERTIFIED COPY DOCUMENT ATTACHED IS A TRUE AND CORRECT COPY OF THE ORIGINAL ON FILE BELL CO. TX



То

Comment:



Bell County Shelley Coston County Clerk Belton, Texas 76513

Instrument Number: 2007-00013394 As Recordings Recorded On: March 27, 2007 **Billable Pages: 5** Parties: WALKER HOWARD V Number of Pages: 6 **DICKSON CHESTER E** (Partles listed above are for Clerks reference only)

	** Examined and Charged as Follows: **	
Recordings	30.00	
Total Recording:	30.00	

Any provision herein which restricts the Sale, Rental or use of the described REAL PROPERTY because of color or race is invalid and unenforceable under federal law.

File Information:

Document Number: 2007-00013394 Receipt Number: 8615 Recorded Date/Time: March 27, 2007 01:26:46P

Record and Return To:

FIRST COMMUNITY TITLE 4613 S 31ST TEMPLE TX 76502

User / Station: E Melissa - Cash Station 1



I hereby certify that this instrument was filed on the date and time stamped hereon and was duly recorded in the Real Property Records in Boll County, Texas

Shelley Coston Bell County Clerk

Astle CO. CLERK, BELL CO., TX

CONTRACTOR AND A DESCRIPTION OF A DESCRI

CERTIFIED COPY DOCUMENT ATTACHED IS A TRUE AND CORRECT COPY OF THE ORIGINAL ON FILE

FEB 1 5 2019

WARRANTY DEED

DATE: OCT. 18 1996

GRANTOR: Marilyn Stark GRANTOR'S MAILING ADDRESS: <u>RT. 5 Box 5790 L</u> RELTOR THE 245/3

GRANTEE: Chester B. Dickson and wife, Linda Diane Dickson GRANTEE'S MAILING ADDRESS: 24 WEST RIVERCREST Houston, 72, 27042

CONSIDERATION:

(1) TEN AND NO/100 (\$10.00) DOLLARS and other valuable consideration; and

(2) the assumption by Grantee of all ad valorem taxes on the property for 1996 and subsequent years including subsequent assessments for years prior to 1996 due to a change in land usage or ownership.

PROPERTY: A tract of land out of the Lewis Walker Survey, Abstract No. 860, in Bell County, Texas, containing 14.262acres of land, more or less, and being more particularly described by incres and bounds in Exhibit "A" attached hereto and made a part hereof for all purposes.

RESERVATIONS FROM AND EXCEPTIONS TO CONVEYANCE AND WARRANTY:

This conveyance is made and accepted subject to the following matters, to the extent same are in effect at this time: any and all reservations, restrictions, covenants, conditions and easements, if any, relating to the hereinabove described property, but only to the extent they are still in effect, shown of record in the hereinabove mentioned County and State, and to all zoning laws, regulations and ordinances of municipal and/or other governmental authorities, if any, but only to the extent that they are still in effect, relating to the hereinabove described property.

Grantor, for the consideration and subject to the reservations from and exceptions to conveyance and warranty, GRANTS, SELLS, AND CONVEYS to Grantee the property, together with all and singular the rights and appurtenances thereto in any wise belonging, TO HAVE AND HOLD IT to Grantee, Grantee's heirs, executors, administrators, successors, or assigns forever. Grantor binds Grantor and Grantor's heirs, executors administrators, and successors to warrant and forever defend all and singular the property to Grantee and Grantee's heirs, executors, administrators, successors, and assigns against every person whomsoever lawfully claiming or to claim the same or any part thereof, except as to the reservations from and exceptions to conveyance and warranty.

When the context requires, singular nouns and pronouns include the plural.

Lin E, Start

328

101. 3547 PLSE

96.608

BEING a 14.262 acre tract of land situated in the LEWIS WALKER SURVEY, ABSTRACT No 860, Bell County, Texas and being all of those certain tracts known as TRACT ONE (2.44) acres and TRACT TWO (12 acres save and except 0.077 acres for right-of-way) described in a Gift Warranty Deed from Yvonne Renee Stark-Creek to Marilyn E. Stark, a single woman dated April 11, 1996 and being of record in Volume 3453, Page 513, Deed Records of Bell County, Texas; said 12 acre tract also being described in a Warranty Deed from Don H. Kelly and wife, Jean Kelley to Veterans Land Board of the State of Texas dated August 5, 1977 and being of record in Volume 1474, Page 45, Deed of Records of Bell County, Texas inclusive of that certain 1.0 acre tract of land described in a Deed from the Veterans Land Board of the State of Texas to Floyd Daniel Stark dated May 15, 1986 and being of record in Volume 2171, Page 755 Deed Records of Bell County, Texas; said 2.44 acre tract also being described in a Warranty Deed with the Vendor's Lien from Don H. Kelly and wife, Jeanne Kelly to Floyd Daniel Stark and wife, Marilyn E. Stark dated June 1, 1979 and being of record in Volume 1610, Page 665, Deed Records of Bell County, Texas; said 14.262 acre tract being more particularly described by metes and bounds as follows:

. 7

BEGINNING at a 1" iron pipe found at the Southwest corner of said 12 acre tract and being the southeast corner of that certain 22.65 acre tract of land described in a Warranty Deed from Don H. Kelly, a single man, and Jean Kelly, a single woman to Howard V. Walker and wife, Sara F. Walker dated June 19, 1986 and being of record in Volume 2186, Page 77, Deed Records of Bell County, Texas; said 1" iron pipe found being in the North right-of-way line of the A.T. & S.F. R.R. for corner;

the North right-of-way line of the A.T. & S.F. R.R. for corner;
THENCE N. 18° 44' 38" E., (bearing base) 1787.22 feet departing from said North right-of-way line and with the common boundary lines of said 12 acre tract and 22.65 acre tract to a 1/2" iron rod set at the southwest corner of that certain 0.077 acre tract of land (PARCEL No 32.8) described in a County of Bell Right-of-way Deed from Floyd Daniel Stark, a/k/a Floyd Stark, et ux Marilyn Stark to the County of Bell dated September 9, 1982 and being of record in Volume 1839, Page 635, Deed Records of Bell County, Texas and being in the south right-of-way line of Sparta Road at the beginning of a curve to the left for corner;

THENCE departing from the west boundary line of said 12 acre tract and with the said south right-of-way line the following two calls:

- Thence with the curve to the left, radius equals 1462.50 feet and the arc length equals 258.04 feet (calls 253 feet) and long chord bearing equals S. 71° 25' 43" E., 257.70 feet to a 1/2" iron rod set for corner;
- 2.) S. 79° 29' 08" E., (calls S. 80° 17' 08" E.) 37.10 feet to a 1/2" iron rod set in the east boundary line of said 12 acre tract and being in the west boundary line of that certain 5.97 acre tract of land (Exhibit "A") described in a Warranty Deed with Vendor's Lien from Delmer G. Tipps and wife, Margaret Elone Tipps to Robert Cousins and wife, Glenda Cousins dated November 22, 1987 and being of record in Volume 2359, Page 561, Deed Records of Bell County, Texas for corner;

TURLEY ASSOCIATES. INC.

ENGINEERING . PLANNING . SURVEYING . CONSTRUCTION MARAGEMENT 301 NORTH SAD STREET . TEMPLE, TEXAS 76501 . (817) 773-8400 PAGE 1 OF 2 EXHIBIT A

MARLYN STARK

96.608 THENCE S. 18° 45' 34" W., (calls S. 18° 42' 04" W. Tract Two) 1185.04 feet departing from said south right-of-way line and with the said east boundary line of 12 acres and the west boundary line of 5.97 acre tract to a 1" iron pipe found at the southwest corner of said 5.97 acre tract being the northwest corner of said 2.44 acre tract and the northeast corner of said 1.0 acre tract for corner; THENCE S. 71° 19' 34" E., 205.88 feet (calls S. 71° 21' 05" E., 206.78 feet) departing from said east boundary line and with the south boundary line of said 5.97 acre tract and north boundary line of said 2.44 acre tract to a 1" iron pipe found at the northeast corner of said 2.44 acre tract; also being the Southeast corner of said 5.97 acre tract and being an ell corner of that certain 17.85 acre tract of land (Exhibit "A") described in a Warranty Deed with the Vendor's Lien from Delmer G. Tipps and wife, Margaret Elone Tipps to Chester E. Dickson dated June 1, 1990 and being of record in YOL Volume 2640, Page 197, Deed Records of Bell County, Texas for corner; 35 THENCE S. 19° 02' 38" W., 495.54 feet (calls S. 19° 07' 28" W., 495.78 feet) with 5 the common boundary lines of said 2.44 acre tract and said 17.85 acre tract to a 1/2" iron ~2 rod found at the southeast corner of said 2.44 acre tract being the southwest corner of PAGE said 17.85 acre tract and being in the north right-of-way line A.T. & S.F. R.R. for corner; es 20 THENCE N. 84° 02' 15" W., 207.95 feet (calls N. 83° 57' 25" W. 207.89 feet) with the south boundary line of said 2.44 acre tract and the said north right-of-way line to a 1/2" iron rod found at the southwest corner of said 2.44 acre tract being the southeast corner of said 12 acre tract for corner; THENCE N. 84° 04' 01" W., 302.10 feet (calls N. 84° 04' 01" W., 302.62 feet) continuing with said north right-of-way line and with the south boundary line of said 12 acre tract to the Point of BEGINNING and containing 14.262 acres of land. ***** I, Victor D. Turley, a Registered Professional Land Surveyor in the State of Texas do hereby certify that these field notes are a correct representation of a survey made on the ground. FILED FOR RECORD Victor D. Turley, R.P.L.S 3 September 24, 1996 -3 SUP G σ 10 Surveyed on the ground September 6, 1996 See Attached Surveyors Sketch that accompanies this set of field notes (ref: 9813-C) ENGINEERING . PLANNING . SURVEYING . CONSTRUCTION MANAGEMENT AGI MONTH SHO STREET . TEMPLE, TEXAS of 2 EXHIBIT

MARILYN STARK

(ACKNOWLEDGMENT)

-

••

STATE OF TEXAS COUNTY OF BELL

This instrument was acknowledged before me on the 18 day of 0c77, 1996, by Marilyn Stark.

שישישישישישישישישישישישישישישישישישישי	FRANK NORMAN
6	Notary Public
	STATE OF TEXAS
1. 1.9	My Commission
Stor P	Expires 02/21/00
fosnessasses	989999445 5544 994694994994

.

AFTER RECORDING RETURN TO:

PREPARED IN THE LAW OFFICE OF:

NOTARY PUBLIC, STATE OF TEXAS

MESSER, POTTS & MESSER P.O. BOX 969 BELTON, TEXAS 76513

MAC One Items Folder: Working Files NP:sb

WARRANTY DEED

Date: February 25, 1997

Grantor: ROBERT COUSINS and wife, GLENDA COUSINS

Grantor's Mailing Address (including county):

Grantee:

CHESTER E. DICKSON and wife, LINDA DIANE DICKSON

Grantee's Mailing Address:

3359 SPARTA Rd. BELTON, TX. 76513

Consideration:

VOL. 3586 PAGE

00

TEN AND NO/100 DOLLARS (\$10.00) AND OTHER VALUABLE CONSIDERATION, NO LIEN HAVING BEEN RETAINED, EITHER EXPRESS OR IMPLIED.

Property:

A tract of land in Bell County, Texas, out of and a part of the LEWIS WALKER SURVEY, ABSTRACT #860, and the tract of land herein described being the same 5.97 acre tract of land described in a Deed to Robert and Glenda Cousins, recorded . in Volume 2359, Page 561, reference line N. 18 deg. 43' 24" E. 1208.52 feet, Volume 2359, Page 561, Deed Records of Bell County, Texas, containing 5.953 acres of land, and being more particularly described by metes and bounds in Exhibit "A" attached hereto and made a part hereof for all purposes.

Reservations from and Exceptions to Conveyance and Warranty:

This conveyance is subject to the easements, rights-of-way, and prescriptive rights, whether of record or not; all presently recorded restrictions, reservations, covenants, conditions, oil and gas leases, mineral severances, agreements and maintenance charges, and other instruments, other than liens and conveyances, that affect the property; rights of adjoining owners in any walls and fences situated on a common boundary; any discrepancies, conflicts, or shortages in area or boundary lines; any encroachments or overlapping of improvements; taxes for the year 1997 and subsequent years; and subsequent assessments for 1997 and prior years due to change in land usage, ownership or both, the payment of which Grantee assumes.

'97 FEN 28 AM 8

FUT? FOR RECORD

005160

101

6 FAGE

í

Field Notes for a tract of land in Bell County, Taxas, out of and a part of the LliWIS WALKLiR SURVEY, ABSTRACT #260, and the tract of land herein described being the same 5.97 acre tract of land described in a Deed to Robert and Glenda County, recorded in Volume 2359, Page 561, reference line N 18 deg. 43' 24" E, 1208.52 feet, Volume 2359, Page 561, Deed Records, of Hell County, Texas, and being more fully described as follows:

BEGINNING at an iron rod found on the South Right-of-Way line of Sparta Road, said iron rod found being the Northwest corner of a 11.880 scre tract of land described in a Deed to Delmer Tippa, recorded in Volume 2613, Page 595, Deed Records, Bell County, Texas, for the Northeast corner of the aforementioned 5.97 acres for the Northeast corner of this;

Thence: S 19 deg. 15' 20" W, 1244.28 feet, (Deed S 19 deg. 11 37" W, 1245.38 feet) to an iron rod found for the Northeast corner of a 2.44 acre tract of land described in a Deed to Floyd Stark, recorded in Volume 1610, Page 665, Deed Records, Bell County, Texas, on the West line of said 11,880 acres for the Southwest corner of the aforementioned 5.97 acres for the Southeast corner of this;

Thence: N 71 dog. 23' 52" W, 205.69 feet, (Deed N 71 dog. 02' 31" W, 206.82 feet) to an iron rod found for the Northwest corner of said 2.44 acres for the Southeast corner of a 10.923 acre tract of land described in a Deed to Floyd Stark, recorded in Volume 1474, Page 45, Deed Records, Bell County, Texas, for the Southwest corner of the aforementioned 5.97 acres for the Southwest corner of this;

Thence: N 15 dog. 43' 24" B, 1209.33 feet, (Deed 1208.52 feet) to an iron rod found on the South Right-of-Way line of Sparta Road, for the Northeast corner of said 10.923 acres for the Northwest corner of the aforementioned 5.97 acres for the Northwest corner of this;

Thence: S 80 deg. 30° 50° B, 220.10 feet, (Deed S 80 deg. 41' 16" E, 220.0 feet) to the place of BEGINNING and containing 5.953 acres of land.

EXHIBIT "A"

Grantor, for the consideration and subject to the reservations from and exceptions to conveyance and warranty, grants, sells, and conveys to Grantee the property, together with all and singular the rights and appurtenances thereto in any wise belonging, to have and hold it to Grantee, Grantee's heirs, executors, administrators, successors, or assigns forever. Grantor binds Grantor and Grantor's heirs, executors, administrators, and successors to warrant and forever defend all and singular the property to Grantee and Grantee's heirs, executors, administrators, successors, and assigns against every person whomsoever lawfully claiming or to claim the same or any part thereof, except as to the reservations from and exceptions to conveyance and warranty.

When the context requires, singular nouns and pronouns include the plural.


ROBERT COUSINS aka Robert L. Cousins by CO Glenda A. Cousins aka Glenda Cousins his duly authorized attorney in fact. 00 6 PAGE

0

GLENDA COUSINS

STATE OF TEXAS § **COUNTY OF BELL** §

This instrument was acknowledged before me on this the 25 day of February, 1997, by ROBERT COUSINS, by Glenda R. Cousins his duly authorized attorney in fact.




NOTARY PUBLIC, STATE OF TEXAS

STATE OF TEXAS COUNTY OF BELL

...

99

This instrument was acknowledged before me on this the 25 day of February, 1997, by GLENDA COUSINS.



!

е 1

ł

VOL. 3550 FASE

030

NOTARY PUBLIC, STATE OF TEXAS

AFTER RECORDING RETURN TO:

Prepared in the Law Office of:

£

Jones & Harrell, P.C. Attorneys at Law 2010 Bird Creek Drive, Suite 101 Post Office Box 3310 Temple, Texas 76505-3310

C:\...\Deeds\WD\Cousins & Dickson

WARRANTY DEED WITH VENDOR'S LIEN

STATE OF TEXAS

!

COUNTY OF BELL

KNOW ALL MEN BY THESE PRESENTS:

That DELMER G. TIPPS and wife, MARGARET ELONE TIPPS, Grantors (whether one or more), of the County of BELL and State of TEXAS for and in consideration of the sum of TEN AND NO/100 DOLLARS (\$10.00) and good and valuable consideration to the undersigned paid by the Grantees herein named, the receipt of which is hereby acknowledged, and for the further consideration of the execution and delivery of one certain Promissory Note of even date herewith in the original sum of FORTY-SEVEN THOUSAND AND NO/100 DOLLARS (\$47,000.00), executed by Grantees and payable to the order of DELMER G. TIPPS and wife, MARGARET ELONE TIPPS, as therein provided, the payment of which note is hereby secured by the Vendor's Lien herein retained, and is additionally secured by a Deed of Trust of even date herewith to GLENN W. MICHALK, Trustee, have GRANTED, SOLD AND CONVEYED, and by these presents do GRANT, SELL AND CONVEY unto CHESTER E. DICKSON and wife, LINDA DIANE DICKSON, Grantees, (whether one or more), of 9801 Westheimer, Suite 409, Houston 77401, in the County of HARRIS and the State of TEXAS, all of the following described real property in BELL County, Texas, to-wit:

BEING all that certain lot, tract or parcel of land lying and being situated in Bell County, Texas, out of and a part of the Lewis Walker Survey, Abstract No. 860, containing 17.85 acres of land, more or less, and being more particularly described by metes and bounds on EXHIBIT "A", attached hereto and made a part hereof for all purposes; SAVE AND EXCEPT therefrom that certain 5.97 acre tract previously conveyed to Robert Cousins and wife, Glenda Cousins, in Volume 2359, Page 561, Deed Records of Bell County, Texas, and being more particularly described by metes and bounds on EXHIBIT "B", attached hereto and made a part hereof for all purposes

This conveyance is made and accepted subject to any and all restrictions, covenants, easements, maintenance charges and the liens securing said charges, and mineral reservations of whatsoever nature, if any, affecting the premises conveyed herein, now of record in the county wherein the land is located.

5

-7

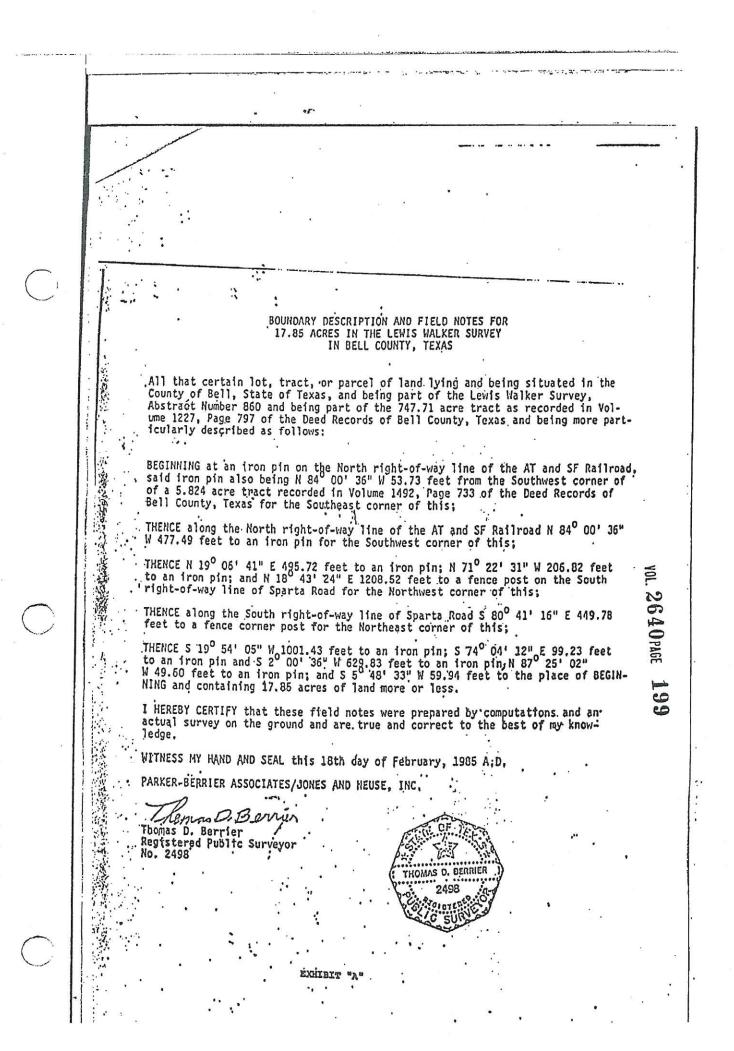
TO HAVE AND TO HOLD the above described premises, together with all and singular rights and appurtenances thereto in anywise belonging, unto the said Grantees, Grantees' heirs and assigns forever; and Grantors do hereby bind Grantors, Grantors' heirs, executors and administrators to WARRANT AND FOREVER DEFEND all and singular the said premises unto the said Grantees, Grantees' heirs and assigns, against every person whomsoever lawfully claiming or to claim the same or any part thereof.

But it is expressly agreed that the Vendor's Lien, as well as the superior title in and to the above described premises, is retained against the above described property, premises and improvements until the above described notes and all interest thereon are fully paid according to the face, tenor, effect and reading thereof, when this Deed shall become absolute.

Executed this $\frac{1}{1}$ day of	J. W.NE , A.D., 1990.
	WIR .
	DELMER G. TIPPS
PREPARATION OF THIS INSTRUMENT DOES NOT	margaret Elene hom
IN WAY MANNIE RENDER AN OMISION AS TO THE	MARGARET BLONE TIPPS

UN OFFICE OF

.. ACKNOWLEDGMENT STATE OF TEXAS COUNTY OF BELL This instrument was acknowledged before me on this $\frac{15^{7}}{1000}$ day of $\frac{10000}{10000}$, 1990, by DELMER G. TIPPS and wife, MARGARET ELONE TIPPS. GLENN W. MIC... Natary Public STATE OF TEXAS NOTARY PUBLIC FOR THE STATE OF TEXAS Y Comm END Dec 30. MP2 Printed Name of Notary Public My commission expires: VOL. 2640 PAGE 198 11.



NF NF	
	Ϋ́.
BOUNDARY DESCRIPTION AND FIELD NOTES FOR 5.97 ACRES IN THE LEWIS WALKER SURVEY	× 2
IN BELL COUNTY, TEXAS	
All that certain lot, tract, or parcel of land lying and being situated in the County of Bell, State of Texas, and being part	
of the Lewis Walker Survey, Abstract Number 860 and being part of a 17.85 acre tract as recorded in Volume 2069, Page 629 of the	
Deed Records of Bell County, Texas and being more particularly described as follows:	
BEGINNING at a fance corner post on the South right-of-way line of	(*8)(3)(3
Bparta Road, said fince corner post being the Northwest corner of above mentioned 17.85 acres for the Northwest corner of this;	
THENCE along the South right-of-way line of Sparta Road 5 80° 41'	8
16" E 220.0 feet to an iron pin for the Northeast corner of this;	
THENCE S 19° 11' 37" W 1245.38 feet to an iron pin for the Southeast corner of this;	
THENCE N 71° 02' 31" W 206.82 feet to an iron pin for the	
Southwest corner of this; THENCE N 18° 43' 24" E 1208.52 feet to the place of BEGINNING and	
containing 5.97 acres of land more or less.	
T HEREBY CERTIFY that these field notes were prepared by	
De correct to the best of my knowledge.	
WITNESS MY HAND AND SEAL this 10th day of November, 1987 A. D.	
JONES AND NEUSE, INC BELTON BRANCH	
E TARMA D. BARRIND	
Thomas D. Berrier Registered Public Surveyor	
No. 2498	
2498	
C SUB STOR	
VIII SOO F	
EXHIBIT "B"	0
12 AP 11 3 DA SULTON MX. BELL CNTY DEP	
LED FOR RECORD V.DA SUFTON CLEAK, BELL CNTY TX DEPUTY EXHIBIT	, 78
	5

. . .

•••••



Warranty Deed with Vendor's Lien

Notice of confidentiality rights: If you are a natural person, you may remove or strike any or all of the following information from this instrument before it is filed for record in the public records: your Social Security number or your driver's license number.

Date:	December <u>30</u> , 2008	
Grantor:	KERRY R. PEREZ, not joined here or portion of the Property constitute	in by my spouse, Raymond M. Perez, as no part es our homestead.
Grantor's M	ailing Address: [include county]	111 Windridge Harker Heights, Bell County, Texas 76548
Grantee:	CHESTER E. DICKSON and LINE	DA DIANE DICKSON, husband and wife.
Grantee's M	ailing Address: [include county]	24 West Rivercrest Drive Houston, Harris County, Texas 77042-2127
Consideratio	Ton Thousand Dollars (010	000.000

Ten Thousand Dollars (\$10,000.00) and a note of even date executed by Consideration: Grantee and payable to the order of Grantor in the principal amount of one hundred eighty-two thousand six hundred eighteen dollars and thirty-seven cents (\$182,618.37). The note is secured by a first and superior vendor's lien and superior title retained in this deed and by a first-lien deed of trust of even date from Grantee to Ronald E. Pearson, trustee.

Property (including any improvements):

Being 6.66 acres of land, more or less, out of the Lewis Walker Survey, Abstract 860, In Bell County, Texas, and being more particularly described by metes and bounds in exhibit "A" attached hereto and incorporated herein.

Exceptions to Conveyance and Warranty:

Easements, rights-of-way, and prescriptive rights, whether of record or not; all presently recorded restrictions, reservations, covenants, conditions, oil and gas leases, mineral severances, and other instruments, other than liens and conveyances, that affect the property; rights of adjoining lands instruments, other than hens and conveyances, that artest the property, fight of the property of the

119003 FUT 800011

FEB 1 5 2019

Duilly Costor

shortages in area or boundary lines; any encroachments or overlapping of improvements; taxes for the 2009 calendar year which Grantee assumes and agrees to pay, but not subsequent assessments for that and prior years due to change in land usage, ownership, or both, the payment of which Grantor assumes.

Grantor, for the Consideration and subject to the Exceptions to Conveyance and Warranty, grants, sells, and conveys to Grantee the Property, together with all and singular the rights and appurtenances thereto in any way belonging, to have and to hold it to Grantee and Grantee's heirs, successors, and assigns forever. Grantor binds Grantor and Grantor's heirs and successors to warrant and forever defend all and singular the Property to Grantee and Grantee's heirs, successors, and assigns against every person whomsoever lawfully claiming or to claim the same or any part thereof, except as to the Exceptions to Conveyance and Warranty.

The vendor's lien against and superior title to the Property are retained until each note described is fully paid according to its terms, at which time this deed will become absolute.

When the context requires, singular nouns and pronouns include the plural.

Mughters Ty R. Perez

State of Texas County of Bell

This instrument was acknowledged before me on this 31 day of December, 2008, by Kerry R. Perez. SUZANNE WARD Notary Public STATE OF TEXAS My Comm. Exp. 07/12/2000 TARY BUBLIC - STATE OF TEXAS

> Prepared in the law offices of: **PERRSON & PERRSON** 2109 Bird Creek Terrace Temple, Texas 76502-1083 Telephone: (254) 778-0699

Z:\Legal Files\Real Estate\Dickson, Chet - Perez\Perez - Warranty Deed w VL.doc Page - 2 -

§

§

CERTIFIED COPY DOCUMENT ATTACHED IS A TRUE AND CORRECT COPY OF THE ORIGINAL ON FILE

FEB 1 5 2019

CO. CLERK: BELL CO. TX

Being a 6.66 acre tract of land being part of the Lewis Walker Survey, Abstract No. 860, Bell County, Tenas, being all of that tract of land conveyed to Lindell Ray Bishop, as recorded in Volume 1732, Page 127, Deed Records, Bell County, Texas, SAVE AND EXCEPT that tract of land conveyed to Chester E. Dickson et ux Linda Diane Dickson as recorded in Volume 2735, Page 113, said Deed Records; said 6.66 acre tract being more fully described as follows:

BEGINNING at a 6"m6" wood fance post in the South margin of Sparta Road, said post being the Northeast corner of a tract of land conveyed to Chester B. Dickson and wife Linda Diano Dickson, as recorded in Volume 2640, Page 197, said Deed Records, the Northwest corner of said Bishop tract, for the Northwest corner of the herein described tract;

THENCE, S 79^a 53ⁱ 16^a E, 291.10 feet, with the South margin of said Sparta Road, the North line of said Bishop tract and the North line of the herein described tract to a 4^a steel post in the South margin of said Sparta Road, said rod being the Northwest corner of the above mentioned Dickson tract (2735/113), the Northeast corner of said Bishop tract, for the Northeast corner of the herein described tract;

THENCE, S 19° 36' 05" W (Reference Bearing per Deed - 2735/113), 972.32 feet, with the West line of said Dickson (2735/113) tract, the East line of said Bishop tract and the East line of the herein described tract to a 4° steel fence post in the North line of a tract of land conveyed to Chester E. Dickson, as recorded in Volume 2262, Page 389, said Deed Records, said rod being the Southwest corner of said Dickson (2735/113) tract, the Southeast corner of said Bishop tract, for the Southeast corner of the herein described tract;

THENCE, S 89° 59' 05° W; 208.59 fest, with the North line of said Dickson (2262/389) tract, the South line of said Bishop tract and the South line of the herein described tract to a 1/2" fron rod found, said rod being a corner in the East line of said Dickson (2640/197) tract, the Northwest corner of said Dickson (2262/389) tract, a corner in the South line of said Bishop tract, for a corner in the South line of the herein described tract.

THENCE, N 73° 57° 04" W, 99.32 feet (N 74° 02' 16° W, 99.47 feet - deed), with the East line of said Dickson (2640/197) tract, the South line of said Bishop tract and the South line of the herein described tract to a 1/2" iron rod found in the East herein described tract, for the Southwest of the herein described tract, for the Southwest of the

THENCE, N 20° 05' 25" B, 1000.44 feet with the East line of said Dickson (2640/197) tract, the West line of said Bishop tract, the West line of the herein described tract to THE PLACE OF BEGINNING, containing 6.66 acres of land, more or less.

CERTIFIED COPY DOCUMENT ATTACHED IS A TRUE AND CORRECT COPY OF THE ORIGINAL ON FILE FEB 1 5 2019

helley CO. CLERK, BELL CO. TX

Exhibit "A"

Bell County Shelley Coston County Clerk Belton, Texas 76513

Recorded On:	January 02, 2009	Instrument Number: 2009-00000113 As Recordings	
	PEREZ KERRY R DICKSON CHESTER E		Billable Pages: 3 Number of Pages: 4
Comment:		(Parties listed above are for Clerks reference only)	
	······	** Examined and Charged as Follows: **	
Recordings	22.00		
Total Rec	ording: 22.00		

******************* DO NOT REMOVE THIS PAGE IS PART OF THE INSTRUMENT ************

Any provision herein which restricts the Sale, Rental or use of the described REAL PROPERTY because of color or race is invalid and unenforceable under federal law.

File Information: Document N	lumber: 2009-00000113	R	ecord and Return To:	
Recorded Date	lumber: 44086 e/Time: January 02, 2009 02:27:21P		FIRST COMMUNITY TITLE 4613 S 31ST TEMPLE TX 76502	
	Station: N Mitchell - Cash Station 1 I hereby certify that this instrument was filed on the date and time stamp Records in Bell County, Texas	ed hereon and was	duly recorded in the Real Property	OF THE ORIGINAL ON FILE
	Sbel Bell	lley Coston County Clerk	Dhulluz Coston	(C) Hully Coston CO. CLERK! BELL CO., TX
				By: & Martinez

WARRANTY DEED 1991 DATE: GRANTOR: Lindell Ray Bishop GRANTOR'S MAILING ADDRESS: Rt. 5, Box 5791, Belton, Bell County, Texas 76513 GRANTEE: Chester E. Dickson et ux Linda Diane Dickson GRANTEE'S MAILING ADDRESS: 24 W. Rivercrest, Houston, Harris County, Texas 77042 CONSIDERATION: TEN AND NO/100 (\$10.00) DOLLARS and other valuable consideration. PROPERTY: All that certain lot, tract or parcel of land in Bell County, Texas, out of and a part of the Lewis Walker Survey, Abstract No. 860, being more particularly described by metes and bounds on Exhibit "A", attached hereto and made a part hereof for all purposes. described property. Grantor, for the consideration and subject to the reservations from and exceptions to conveyance and warranty, GRANTS, SELLS, AND CONVEYS to Grantee the property, together with all and singular the rights and appurtenances thereto in any wise belonging, TO HAVE AND HOLD IT to Grantee, Grantee's heirs, executors, administrators, successors, or assigns forever. Grantor binds Grantor and Grantor's heirs, executors, administrators, and successors to warrant and forever defend all and singular the property to Grantee and Grantee's heirs, executors, administrators, successors, and assigns against every person whomsoever lawfully claiming or to claim the same or any part thereof, except as to the reservations from and exceptions to conveyance and warranty. When the context requires, singular nouns and pronouns include the plural. 1

CERTIFIED COPY DOCUMENT ATTACHED IS A TRUE AND CORRECT COPY OF THE ORIGINAL ON FILE

AUG 1 4 2018

Builly Coston CO. CLERK, BELL CO., TX

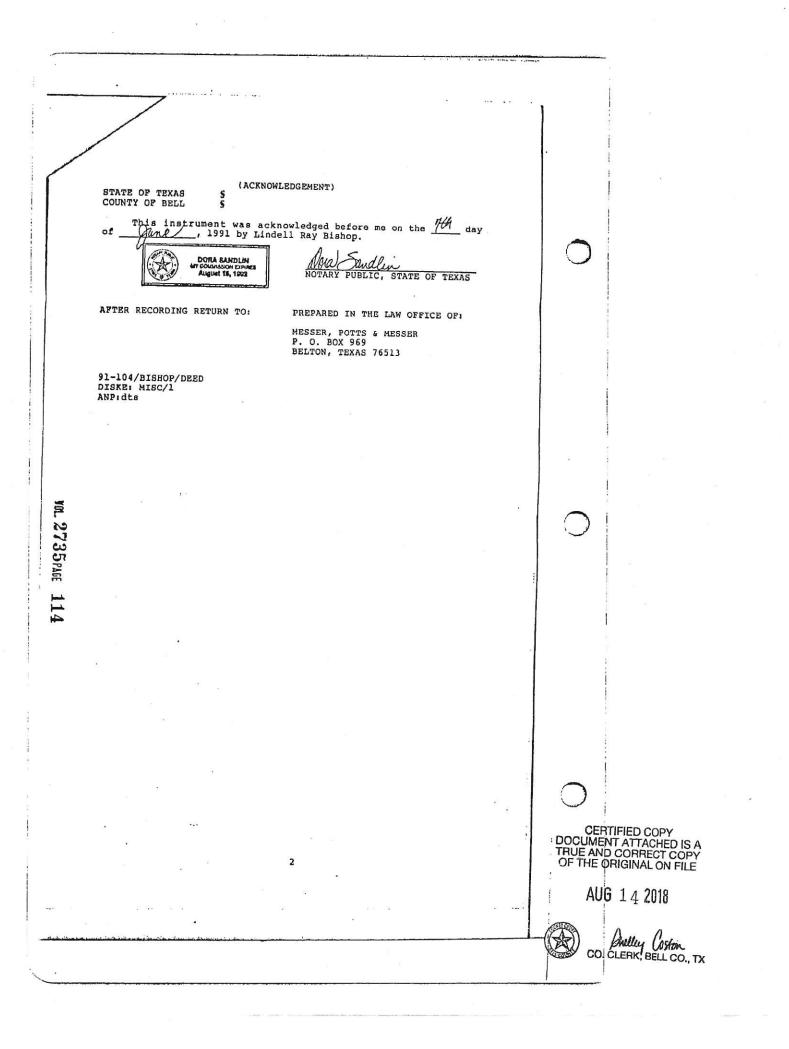
N

1

þ

RESERVATIONS FROM AND EXCEPTIONS TO CONVEYANCE AND WARRANTY:

This conveyance is made and accepted subject to the following matters, to the extent same are in effect at this time; any and all reservations, restrictions, covenants, conditions and easements, if any, relating to the hereinabove described property, but only to the extent they are still in effect and shown of record in the hereinabove mentioned County and State, and to all zoning laws, regulations and ordinances of municipal and/or other governmental authorities, if any, but only to the extent that they are still in effect, relating to the hereinabove described property.



FRANK MARTIN ENGINEERS, INC. CONSULTING ENGINEERS - SURVEYORS - PLANNERS P. O. BOX 2031 • TEMPLE, TEXAS 78503 (817) 778-8235

Field note description of a 8.28 acre tract of land out of the Lewis Walker Survey. Abstract No. 860, in Bell County, Texas, and being out of that certain 15.000 acre tract of land described in a deed to LINDELL RAY BISHOP, of record in Volume 1732, Page 127 of the Deed Records of Bell County. Texas.

Beginning at a 1/2" iron pin found in the south margin of Sparta Road, being the northeast corner of said 15.000 acre tract, and being the northeast corner of this tract!

Thence with the east line of said 15.00 acre tract, 5 16 deg 08 min 37 sec W, a distance of 738.82 feet to a 6" cedar post, being the most easterly southeast corner of said 15.000 acre tract, and being the most easterly southeast corner of this tract;

Thence with a south line of said 15.000 acre tract, N 73 deg 47 min 30 sec W, a distance of 311.40 feet to a 1/2" iron pin found, being a corner of said 15.000 acre tract, and being a corner of this tract;

Thence with the most southerly east line of said 15.000 acre tract, S 22 deg 38 min 55 sec W, a distance of 237.20 feet to a 4" metal fence post, being the most southerly southeast corner of said 15.000 acre tract, and being the most southerly southeast corner of this tract;

Thence with the south line of said 15.000 acre tract, N 88 deg 49 min 45 sec W, a distance of 154.13 feet to a 4" metal fence post, being the southwest corner of this tract;

Thence N 19 deg 36 min 05 sec E, a distance of 972.23 feet to a 4" metal fence post in the south margin of said road, same being the north line of said 15.000 acre tract, and being the northwest corner of this tract;

Thence with the south margin of said road, same being the north line of said 15.000 acre tract, S 79 deg 39 min 14 sec E. a distance of 430.73 feet to the place of beginning, containing in all 8.28 acres of land.

That I, Frank G. Martin Jr., a Registered Professional Land Surveyor in the State of Texas, do hereby certify that I did cause to be surveyed on the ground the tract of land described above and the description is true and correct. There are no discrepancies, boundary line conflicts, encroachments, overlapping of improvements, easements or rights of way with regards to said survey, except of has access to a public road of the tract May 10, 1991

Frank & Marting Frank G. Martin Jr. R. P. L. S. No. 2856

FRANK G. MARTIN, JR 2856

CERTIFIED COPY DOCUMENT ATTACHED IS A TRUE AND CORRECT COPY OF THE ORIGINAL ON FILE

YOL.


2735PAGE? 115

-

00

AUG 1 4 2018

CO. CLERK, BELL CO., TX



WARRANTY DEED

THE STATE OF TEXAS \$ COUNTY OF BELL \$

11

KNOW ALL MEN BY THESE PRESENTS:

That ARTHUR MARCENE CANTRELL (being the same person as ARTHUR M. CANTRELL) and wife, MYRTICE N. CANTRELL (being the same person as MYRTICE CANTRELL), of the County of Bell and State of Texas, for and in consideration of the sum of TEN DOLLARS (\$10.00) and other valuable consideration to the undersigned paid by the Grantees herein named, the receipt of which is hereby acknowledged, have GRANTED, SOLD AND CONVEYED, and by these presents do GRANT, SELL AND CONVEY unto CHESTER E. DICKSON and wife, DIANE DICKSON, of the County of Bell and State of Texas, all of the following described real property in Bell County, Texas, to-wit:

All those certain tracts of land described on "Exhibit A," attached hereto and made a part hereof for all purposes.

This conveyance is expressly made subject to any and all restrictions, covenants, conditions and easements, if any, relating to the property conveyed, but only to the extent they are still in effect and shown of record, and to all zoning laws, regulations and ordinances of municipal and other governmental authorities, if any, but only to the extent that they are still in effect, relating to the herein described property.

TO HAVE AND TO HOLD the above described premises, together with all and singular the rights and appurtenances thereto in anywise belonging, unto the said Grantees, their heirs and assigns forever; and we do hereby bind our heirs, executors and administrators to WARRANT AND FOREVER DEFEND all and singular the said premises unto the said Grantees, their heirs VOL. 2646PAGE

3

and assigns, against every person whomsoever lawfully claiming or to claim the same or any part thereof.

EXECUTED this 2nd day of July, 1990.

autrell

Mailing address of each Grantee:

Name: Address:

(Acknowledgment)

STATE OF TEXAS §

COUNTY OF BELL §

VOL. 2040PAGE

20

This instrument was acknowledged before me on the $\frac{J}{2Nd}$ day of Jul., 1990, by ARTHUR MARCENE CANTRELL and wife, MYRTICE N. CANTRELL.

TLAD THERESA SCHOETZE Notary Public-State of Texas Commission Expines:09/19/92

Notary Public, State Texas pf

AFTER RECORDING RETURN TO:

PREPARED IN THE LAW OFFICE OF:

M. M. Wade P. O. Box 328 Belton, Texas 76513

FIRST TRACT: All that certain tract of land out of the Lewis Walker Survey, Abstract No. 860 in Bell County, Texas, being out of and a part of that certain 747.71 acre tract described in a deed to Don Kelly et ux, of record in Volume 1227, Page 797, Deed Records of Bell County, Texas, and being more particularly described as follows: BEGINNING at the Northeast corner of that certain 5.057 acre tract described in a Deed to Arthur M. Cantrell, recorded in Volume 1503, Page 663, Deed Records of Bell County, Texas, an iron pin for the southeast corner of this: THENCE N 73 deg. 50' 11" W 150.06 feet along the North line of said 5.057 acre tract to an iron pin for the Southwest corner of this; THENCE N 16 deg. 00' 38" E 778.89 feet to an iron pin in the South margin of Sparta Road for the Northwest corner of this; THENCE S 79 deg. 39' 14" E 151.46 feet along the South margin of Sparta Road to an iron pin for the Northeast corner of this; . THENCE along the West margin of a road easement S 17 deg. 35' 21" W 389.20 feet an iron pin, and S 14 deg. 25' 56" W 365.33 feet to the place of BEGINNING, containing 2.487 acres of land. SECOND TRACT: OL. Being a tract of land out of the Lewis Walker Survey, Abstract No. 860, in Bell County, Texas, and being out of and a part of that certain 747.71 acre 🔊 tract described in a deed to Don H. Kelly et ux, of record in Volume 1227, 🔿 Page 797, Deed Records of Bell County, Texas, and being more particularly 1 described as follows: 0 BEGINNING at the Northwest corner of that certain 2.56 acre tract described in a deed to Gerald R. Neumann et ux, of record in Volume 1424, Page 739, Deed Records of Bell County, Texas, an iron pin for the Southwest corner of this: 20 THENCE N 4 deg. 24' 05" E 348.28 feet to an iron post for a corner of this; 🕶 THENCE N 22 deg. 30' 51" E 236.66 feet to an iron pin for the Northwest corner of this; THENCE S 73 deg, 50' 11" E 461.31 feet to an iron pin in the west margin of a road easement (width 20 ft.) and being the Northeast corner of this; THENCE S 14 deg. 31' 27" W 256.26 feet along the west margin of said road easement to an iron pin for the most Easterly Southeast corner of this; THENCE along the fence N 74 deg. 27' 05" W 27.5 feet to an iron post for an ell corner of this; THENCE S 48 deg. 20' 43" W 264.54 feet to an iron pin for an ell corner of this; THENCE S 2 deg. 43' 35" E 11.89 feet to an iron pin for the most Southerly Southeast corner of this; THENCE S 86 deg. 21' 20" W 135.28 feeet to an iron pin for a corner of this; THENCE N 2 deg. 33' 20" W 8 feet to an iron pin for an ell corner of this; THENCE S 86 deg. 28' 49" W 137.46 feet along the north line of said 2.56 acre tract to the place of beginning, containing 5.057 acres of land; TOGETHER with a perpetual non-exclusive right of ingress and egress along, over and across the following described property, to-wit: Being a tract of land 20 feet wide, the center line of which is as follows: BEGINNING at a point that is S 74 deg. 27' 5" E 37.69 ft. from the northwest corner of Tract B in a Deed from Don H. Kelly et ux to Thomas A. Cox et ux, recorded in Volume 1407, Page 797, Deed Records, Bell County, Texas, for the Southe end of this;

THENCE N 14 deg. 31' 37" 621.38 feet, and N 17 deg. 31' 17" E 387.95 feet to a point in the South margin of Sparta Road for the north end of this.

473:00 TETTH AUSTRICE & MILY & 7,00 7N 901005 0 013352 FILED FOR RECORD '90 JUL 3 AM 9 41 VAL COLLON CNTY CLE..., BELL CNTY TX. PY M. DEPUTY VOL. 2646PAGE 124

		\bigcirc			
# 13	r.			•	
		24		• •	
		·			
					1
	Prepared by the State Bar	of Texas for use by Lawye	rs only. Reviewed 1-1-76.	ŀ	
NOTICE		n, fill in blank spaces, strik itutes the practice of law.			
H3155-1		¥ . U			
WAR	RANTY DEED	WITH VENI	DOR'S LIEN		
THE STATE OF TEXAS	275	۰.		a de la companya de la company	
COUNTY OF BELL		KNOW A	LL MEN BY THESE F	PRESENTS:	
That we, JAMES R. HEAT	H and wife, JACQUE	LINE I. HEATH	r,		
of the County of Gran	t	and State of	Louisiana	for and in	
consideration of the sum of	TEN AND NO/100	(\$10,00)	و الله هي هو الله الله إن إن الله الله أن أنها الله الله عن عن الله الله الله الله الله الله الله الل		
بوالا و تا و تا با تا تا بر با تا تا بر الا تا بر الا ت				DOLLARS	
and other valuable consider	ration to the undersign	ned paid by the grante	ee s herein named, the re	ceipt of which	
is hereby acknowledged, and their one certain prom payable to the order of , Texas, as therein prov for acceleration of ma	issory note of even f WESTCHASE NATION/ ided and bearing in	n date herewith in AL BANK, at its of nterest at the rat	n the principal sum ffice in Houston, Ha tes therein specific	of \$62,000.00 arris County,	
their one certain prom payable to the order or 	issory note of even f WESTCHASE NATION/ ided and bearing in	n date herewith in AL BANK, at its of nterest at the rat	n the principal sum ffice in Houston, Ha tes therein specific	of \$62,000.00 arris County,	
their one certain prom payable to the order or 	issory note of even f WESTCHASE NATION/ ided and bearing in	n date herewith in AL BANK, at its of nterest at the rat	n the principal sum ffice in Houston, Ha tes therein specific	of \$62,000.00 arris County,	
their one certain prom payable to the order of ,	issory note of even f WESTCHASE NATION/ ided and bearing in	n date herewith in AL BANK, at its of nterest at the rat	n the principal sum ffice in Houston, Ha tes therein specific	of \$62,000.00 arris County,	
their one certain prom payable to the order of , Texas, as therein prov for acceleration of ma	issory note of ever f WESTCHASE NATION ided and bearing in turity in event of	n date herewith 1, AL BANK, at its of nterest at the rai default and for a	n the principal sum ffice in Houston, Ha tes therein specific attorney's fees.	of \$62,000.00 urris County, ed and providing	
their one certain prom payable to the order of 	issory note of ever f WESTCHASE NATION ided and bearing in turity in event of is secured by the vendo	n date herewith 1; AL BANK, at its; of nterest at the ra- default and for a or's lien herein retaine	n the principal sum ffice in Houston, Ha tes therein specific attorney's fees.	of \$62,000.00 urris County, ed and providing	
their one certain prom payable to the order of 	issory note of ever f WESTCHASE NATION ided and bearing in turity in event of is secured by the vendo ith to KI	n date herewith 1 AL BANK, at its of nterest at the ra- default and for a or's lien herein retaine ENNETH G. ISHAM	h the principal sum ffice in Houston, Ha tes therein specific attorney's fees. d, and is additionally see	of \$62,000.00 urris County, ad and providing cured by a deed Trustee,	
their one certain prom payable to the order of Texas, as therein prov for acceleration of ma- the payment of which note of trust of even date herewi have GRANTED, SOLD A CHESTER E, DICKSON and	issory note of ever f WESTCHASE NATION ided and bearing in turity in event of is secured by the vendo ith to Ki AND CONVEYED, an a wife, LINDA DIAME	n date herewith 1 AL BANK, at its: of nterest at the rat default and for a or's lien herein retaine ENNETH C. ISHAM d by these presents do	n the principal sum ffice in Houston, Ha tes therein specific attorney's fees. d, and is additionally sec o GRANT, SELL AND	of \$62,000.00 erris County, ad and providing cured by a deed Trustee, CONVEY unto	
their one certain prom payable to the order of 	issory note of ever f WESTCHASE NATION ided and bearing in turity in event of is secured by the vendo ith to ki AND CONVEYED, an i wife, LINDA DIANE Houston, Texas	n date herewith 1 AL BANK, at its of nterest at the rat default and for a or's lien herein retaine ENNETH G. ISHAM d by these presents do F DICKSON whose 77042	h the principal sum ffice in Houston, Ha tes therein specific attorney's fees. d, and is additionally sec o GRANT, SELL AND mailing address	of \$62,000.00 prris County, ad and providing cured by a deed Trustee, CONVEY unto is:	
their one certain promi payable to the order of Texas, as therein provi for acceleration of ma- the payment of which note of trust of even date herewi have GRANTED, SOLD A CHESTER E. DICKSON and 24 W. River Crest,	issory note of ever f WESTCHASE NATION ided and bearing in turity in event of is secured by the vendo ith to Ki AND CONVEYED, an d wife, LINDA DIANE Houston, Texas cis and	n date herewith 1 AL BANK, at its: of nterest at the rat default and for a or's lien herein retaine ENNETH C. ISHAM d by these presents do	n the principal sum ffice in Houston, Ha tes therein specific attorney's fees. d, and is additionally sec o GRANT, SELL AND	of \$62,000.00 prris County, ad and providing cured by a deed Trustee, CONVEY unto is:	
their one certain prom payable to the order or Texas, as therein prov for acceleration of mar the payment of which note of trust of even date herewi have GRANTED, SOLD & CHESTER E. DICKSON and 24 W. River Crest, of the County of Harr	issory note of ever f WESTCHASE NATION ided and bearing in turity in event of is secured by the vendo ith to Ki AND CONVEYED, an d wife, LINDA DIANE Houston, Texas cis and	n date herewith 11 AL BANK, at its of nterest at the rai default and for a or's lien herein retaine ENNETH G. ISHAM d by these presents do E DICKSON whose 77042 State of Texas	h the principal sum ffice in Houston, Ha tes therein specific attorney's fees. d, and is additionally sec o GRANT, SELL AND mailing address	of \$62,000.00 prris County, and providing cured by a deed Trustee, CONVEY unto is: g described real	CERTIFIED COPY
their one certain prom payable to the order or Texas, as therein prov for acceleration of mar the payment of which note of trust of even date herewi have GRANTED, SOLD & CHESTER E. DICKSON and 24 W. River Crest, of the County of Harr	issory note of ever f WESTCHASE NATION ided and bearing in turity in event of is secured by the vendo ith to Ki AND CONVEYED, an d wife, LINDA DIANE Houston, Texas cis and	n date herewith 11 AL BANK, at its of nterest at the rai default and for a or's lien herein retaine ENNETH G. ISHAM d by these presents do E DICKSON whose 77042 State of Texas	h the principal sum ffice in Houston, Ha tes therein specific attorney's fees. d, and is additionally sec o GRANT, SELL AND mailing address	of \$62,000.00 urris County, ad and providing cured by a deed Trustee, CONVEY unto is: g described real DOC TRU	
their one certain promi payable to the order or , Texas, as therein provi for acceleration of mar the payment of which note of trust of even date herewi have GRANTED, SOLD & CHESTER E. DICKSON and 24 W. River Crest, of the County of Harr	issory note of ever f WESTCHASE NATION ided and bearing in turity in event of is secured by the vendo ith to Ki AND CONVEYED, an d wife, LINDA DIANE Houston, Texas cis and	n date herewith 11 AL BANK, at its of nterest at the rai default and for a or's lien herein retaine ENNETH G. ISHAM d by these presents do E DICKSON whose 77042 State of Texas	h the principal sum ffice in Houston, Ha tes therein specific attorney's fees. d, and is additionally sec o GRANT, SELL AND mailing address	of \$62,000.00 urris County, ad and providing cured by a deed Trustee, CONVEY unto is: g described real DOC TRU	CERTIFIED COPY UMENT ATTACHED E AND CORRECT CO THE ORIGINAL ON F
their one certain prom payable to the order of , Texas, as therein prov for acceleration of mar the payment of which note of trust of even date herewi have GRANTED, SOLD & CHESTER E. DICKSON and 24 W. River Crest, of the County of Harr	issory note of ever f WESTCHASE NATION ided and bearing in turity in event of is secured by the vendo ith to Ki AND CONVEYED, an d wife, LINDA DIANE Houston, Texas cis and	n date herewith 11 AL BANK, at its of nterest at the rai default and for a or's lien herein retaine ENNETH G. ISHAM d by these presents do E DICKSON whose 77042 State of Texas	h the principal sum ffice in Houston, Ha tes therein specific attorney's fees. d, and is additionally sec o GRANT, SELL AND mailing address	of \$62,000.00 urris County, ad and providing cured by a deed Trustee, CONVEY unto is: g described real DOC TRU	CERTIFIED COPY UMENT ATTACHED
their one certain prom payable to the order of , Texas, as therein prov for acceleration of mar the payment of which note of trust of even date herewi have GRANTED, SOLD & CHESTER E. DICKSON and 24 W. River Crest, of the County of Harr	issory note of ever f WESTCHASE NATION ided and bearing in turity in event of is secured by the vendo ith to Ki AND CONVEYED, an d wife, LINDA DIANE Houston, Texas cis and	n date herewith 11 AL BANK, at its of nterest at the rai default and for a or's lien herein retaine ENNETH G. ISHAM d by these presents do E DICKSON whose 77042 State of Texas	h the principal sum ffice in Houston, Ha tes therein specific attorney's fees. d, and is additionally sec o GRANT, SELL AND mailing address	of \$62,000.00 urris County, ad and providing cured by a deed Trustee, CONVEY unto is: g described real DOC TRU	CERTIFIED COPY UMENT ATTACHED E AND CORRECT CO THE ORIGINAL ON F
their one certain prom payable to the order or for acceleration of mar the payment of which note of trust of even date herewi have GRANTED, SOLD & CHESTER E. DICKSON and 24 W. River Crest, of the County of Harr	issory note of ever f WESTCHASE NATION ided and bearing in turity in event of is secured by the vendo ith to Ki AND CONVEYED, an d wife, LINDA DIANE Houston, Texas cis and	n date herewith 11 AL BANK, at its of nterest at the rai default and for a or's lien herein retaine ENNETH G. ISHAM d by these presents do E DICKSON whose 77042 State of Texas	h the principal sum ffice in Houston, Ha tes therein specific attorney's fees. d, and is additionally sec o GRANT, SELL AND mailing address	of \$62,000.00 urris County, ad and providing cured by a deed Trustee, CONVEY unto is: g described real DOC TRU	CERTIFIED COPY UMENT ATTACHED E AND CORRECT CO THE ORIGINAL ON F FEB 1 5 2019 Distly Coston

This conveyance is made and accepted subject to the following matters, to the extent same are in effect at this time: Any and all restrictions, covenants, conditions and easements, if any, relating to the hereinabove described property, but only to the extent they are still in effect, shown of record in the hereinabove mentioned County and State, and to all zoning laws, regulations and ordinances of municipal and/or other governmental authorities, if any, but only to the extent that they are still in effect, relating to the hereinabove described property.

1874 654

TO HAVE AND TO HOLD the above described premises, together with all and singular the rights and appurtenances thereto in anywise belonging unto the said grantee s, their heirs and assigns forever; and we do hereby bind ourselves, our heirs, executors and administrators to WARRANT AND FOREVER DEFEND all and singular the said premises unto the said grantees, their heirs and assigns, against every person whomsoever lawfully claiming or to claim the same or any part thereof.

But it is expressly agreed that the VENDOR'S LIEN, as well as the Superior Title in and to the above described premises, is retained against the above described property, premises and improvements until the above described note and all interest thereon are fully paid according to the face, tenor, effect and reading thereof, when this Deed shall become absolute.

EXECUTED

• - • • •

this

29th

day of

June JAMES

CERTIFIED COPY DOCUMENT ATTACHED IS A TRUE AND CORRECT COPY OF THE ORIGINAL ON FILE FEB 15 2019

CO. CLERK! BELL CO. TX

	a					
· ·			¥1			
			24			
			•			
· · · · ·	· .					
		·····			1	
•	(Acknow	vledgment)				
THE STATE OF TEXAS			34 13			
COUNTY OF BELL J		e e 20				
Before me, the undersigned authority, on t						
JAMES R, HEATH, and wlfe, JA known to me to be the personS whose nat	CQUELINE I. mcaara sui	HEATH bscribed to the foregoing instru	ment, and acknowle	dged to me		
thatt he.y executed the same for the pur						
Given under my hand and seal of office o	n this the 29	th day of June	A.D. 19 83			
NO		Notary Public in and for Bel		unty, Texas.		
		My commission expires Jun Janie Potts		, 19. <u>8</u> 7		
		(Printed or stamped name of no	tary)			
	2	· .	x.			
	(Acknow	vledgment)	ine en en en			
THE STATE OF TEXAS	(Acknow	vledgment)	n an			
COUNTY OF		vledgment)	in in a			
}		vledgment)	······································			
COUNTY OF	his day personall	vledgment) y appeared	ment, and acknowle	dged to me	÷	
COUNTY OF	his day personall	vledgment) y appeared bscribed to the foregoing instru	• • • •	dged to me	r.	
COUNTY OF Before me, the undersigned authority, on t	his day personall mesu rposes and consid	vledgment) y appeared bscribed to the foregoing instru	ment, and acknowle , A.D. 19	dged to me		
COUNTY OF Before me, the undersigned authority, on t known to me to be the person	his day personall me su poses and consid on this the	vledgment) y appeared bscribed to the foregoing instru eration therein expressed. day of Notary Public in and for	, A.D. 19	unity, Texas.	r.	
COUNTY OF Before me, the undersigned authority, on t known to me to be the person	his day personall me su poses and consid on this the	y appeared bscribed to the foregoing instru- eration therein expressed. day of Notary Public in and for My commission expires	, A.D. 19	unty, Texas.		
COUNTY OF Before me, the undersigned authority, on t known to me to be the person	his day personall me su poses and consid on this the	vledgment) y appeared bscribed to the foregoing instru eration therein expressed. day of Notary Public in and for	, A.D. 19	unty, Texas.	-	
COUNTY OF } Before me, the undersigned authority, on t known to me to be the person	his day personall me su poses and consid on this the	vledgment) y appeared bscribed to the foregoing instru eration therein expressed. day of Notary Public in and for My commission expires	, A.D. 19	unty, Texas.		
COUNTY OF Before me, the undersigned authority, on t known to me to be the person	his day personall me su poses and consid on this the	vledgment) y appeared bscribed to the foregoing instru eration therein expressed. day of Notary Public in and for My commission expires	, A.D. 19	unty, Texas.		
COUNTY OF Before me, the undersigned authority, on t known to me to be the person	his day personall me su poses and consid on this the	vledgment) y appeared bscribed to the foregoing instru eration therein expressed. day of Notary Public in and for My commission expires	, A.D. 19	unty, Texas.		
COUNTY OF Before me, the undersigned authority, on t known to me to be the person	his day personall me su poses and consid on this the	vledgment) y appeared bscribed to the foregoing instru eration therein expressed. day of Notary Public in and for My commission expires	, A.D. 19	unty, Texas.		
COUNTY OF } Before me, the undersigned authority, on t known to me to be the person	his day personall me su poses and consid on this the	vledgment) y appeared bscribed to the foregoing instru eration therein expressed. day of Notary Public in and for My commission expires	, A.D. 19	unty, Texas.	CERTIFIED	COPV
COUNTY OF Before me, the undersigned authority, on t known to me to be the person	his day personall me su poses and consid on this the	vledgment) y appeared bscribed to the foregoing instru eration therein expressed. day of Notary Public in and for My commission expires	, A.D. 19	unty, Texas.	CERTIFIED DOCUMENT ATT TRUE AND COR	
COUNTY OF Before me, the undersigned authority, on t known to me to be the person	his day personall me su poses and consid on this the	vledgment) y appeared bscribed to the foregoing instru eration therein expressed. day of Notary Public in and for My commission expires	, A.D. 19	unty, Texas.	CERTIFIED DOCUMENT ATT TRUE AND COR OF THE ORIGIN	COPY ACHED IS A RECT COPY AL ON FILE
COUNTY OF Before me, the undersigned authority, on t known to me to be the person	his day personall me su poses and consid on this the	vledgment) y appeared bscribed to the foregoing instru eration therein expressed. day of Notary Public in and for My commission expires	, A.D. 19	unty, Texas.	CERTIFIED DOCUMENT ATT TRUE AND COR OF THE ORIGIN FEB 15	COPY ACHED IS A RECT COPY AL ON FILE 2019
COUNTY OF } Before me, the undersigned authority, on t known to me to be the person	his day personall me su poses and consid on this the	vledgment) y appeared bscribed to the foregoing instru eration therein expressed. day of Notary Public in and for My commission expires	, A.D. 19	unty, Texas.	CERTIFIED DOCUMENT ATT TRUE AND COR OF THE ORIGIN FEB 15	COPY ACHED IS A RECT COPY AL ON FILE 2019
COUNTY OF } Before me, the undersigned authority, on t known to me to be the person	his day personall me su poses and consid on this the	vledgment) y appeared bscribed to the foregoing instru eration therein expressed. day of Notary Public in and for My commission expires	, A.D. 19	unty, Texas.	CERTIFIED DOCUMENT ATT TRUE AND COR OF THE ORIGIN FEB 15	COPY ACHED IS A RECT COPY AL ON FILE 2019
COUNTY OF Before me, the undersigned authority, on t known to me to be the person	his day personall me su poses and consid on this the	vledgment) y appeared bscribed to the foregoing instru eration therein expressed. day of Notary Public in and for My commission expires	, A.D. 19	unty, Texas.	CERTIFIED DOCUMENT ATT TRUE AND COR OF THE ORIGIN FEB 15 CO. CLERK	COPY ACHED IS A RECT COPY AL ON FILE 2019 Coston SELL CO, TX
COUNTY OF Before me, the undersigned authority, on t known to me to be the person	his day personall me su rposes and consid on this the	y appeared bscribed to the foregoing instru eration therein expressed. day of Notary Public in and for My commission expires	, A.D. 19	unty, Texas.	FEB 15	2019 Coston
COUNTY OF Before me, the undersigned authority, on t known to me to be the person	his day personall me su rposes and consid on this the	vledgment) y appeared bscribed to the foregoing instru eration therein expressed. day of Notary Public in and for My commission expires	, A.D. 19	unty, Texas.	FEB 15	2019 Coston

certain tract of land out of the Lewis Walker Survey, Abstract No. 860, in Bell County, Texas, and being out of and a part of that 747.71 acres described in a deed to Don Kelly et ux, and recorded in Vol. 1227 Page . 797 of the Deed Records of Bell County, Texas, and being more particularly described as follows:

656.

BEGINNING at an iron pin in the south margin of the old Sparta Road and being N 62° 53' 22" W 1208.78 ft.; N 55° 43' 29" W 1214.25 ft.; N 48° 10' 25" W 411.77 ft.; N 52° 13' 13" W 184.37 ft.; and N 63° 41' 23" W 116.55 ft. from the northeast corner of said 747.71 acre tract and being

the northeast corner of this; THENCE N 63° 41' 23" W 423.48 ft. along the south margin of said road to an iron pin in the east margin of an access easement (width 20 ft.) for the northwest corner of this;

THENCE along the east margin of said road easement S 17° 31' 37" W 386.14 ft. an iron pin; and S 14° 31' 37" W 621.54 ft. to an iron pin for

the southwest corner of this; THENCE S 74° 27' 05" E 103.94 ft. along a fence on the north line of a 3.35 acre tract to a post for the northeast corner of said 3.35 acre tract and a corner of this: : THENCE S 59° 21' 30" E 155.96 ft. an iron pin; and S 75° 53' 23" E

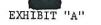
197.35 ft. to an iron pin for the southeast corner of this; THENCE N 13° 33' 23" E 964.52 ft. to the place of beginning, and containing 10 acres. This is the same tract of land described in a deed to Tommy B. Truelove et ux, and recorded in Vol. 1494 Page 471 of the Deed Records of Bell County, Texas.

EXHIBIT A PAGE

- CERTIFIED COPY DOCUMENT ATTACHED IS A TRUE AND CORRECT COPY . • OF THE ORIGINALION FILE DAY OF JULY, 1983-1145 A / M . FILED FOR RECORD THIS 19 MRS RUBY MCKEE, COUNTY CLERK, BELL COUNTY, TEXAS BY R. Hellas DEPUTY 5 2019 astan CLERK! BELL CO. TX

#14 2132/ 774	
WARRANTY DEED	X
THE STATE OF TEXAS * * KNOW ALL MEN BY THESE PRESENTS: * COUNTY OF BELL *	
That CROWLEY AND ASSOCIATES, INC., A Texas Corporation 6505 So. Fresno-#11, Ft. Smith 72903	
of the County of Sebastian and the State of Arkansas for and in consideration	
of the sum ofTEN AND NO/100(\$10.00)DOLLARS and other	
valuable consideration to the undersigned paid by the grantees herein named,	
the receipt of which is hereby acknowledged,	
have GRANTED, SOLD AND CONVEYED, and by these presents do GRANT, SELL AND CONVEY unto	
CHESTER E. DICKSON and wife, LINDA D. DICKSON, 24 W. Rivercrest, Houston 77042	
of the County of Harris and State of Texas, all of the following described	
real property in Bell County, Texas, to-wit:	
All that lot, tract, or parcel of land as shown in EXHIBIT "A" which is attached hereto and made a part hereof for all purposes.	
TO HAVE AND TO HOLD the above described premises, together with all and	
singular the rights and appurtenances thereto in anywise belonging, unto the	
said grantees, their heirs and assigns forever; and it does hereby bind itself	
and its successors to WARRANT AND FOREVER DEFEND all and singular the said	
premises unto the said grantees, their heirs and assigns, against every person	
whomsoever lawfully claiming or to claim the same or any part thereof.	
EXECUTED this 14th day of <u>JANUARY</u> , A.D. 19 <u>86</u> .	
ATTEST: CROWLEY AND ASSOCIATES, INC. CROWLEY AND ASSOCIATES, INC. BY: Many Sue CROWLEY, President	CE TIFIED COPY DOCUM IT ATTACHED IS A TRUE A D CORRECT COPY OF THE RIGINAL ON FILE
	FE 15 2019

CO LLERK BELL CO. TX



A tract of land out of the Lewis Walker Survey, Abstract No. 860 in Bell County, Texas, and being out of and a part of that 747.71 acre tract described in a deed to Don Kelly, et ux and of record in Volume 1227, Page 397, of the Deed Records of Bell County, Texas, and being more particularly described as follows:

BEGINNING at an iron pin in the south margin of the Old Sparta ... Road and being N 62° 53' 22" W 1208.78 feet; N 55° 43' 29" W 1214.25

feet and N 48° 10' 25" W 384.38 feet from the northeast corner of said 747.71 acre tract and being the northeast corner of this; and being the northwest corner of a tract of 13.11 acres described in Deed to J. C. Dupree in Volume 1701, Page 63, Deed Records, Bell County, Texas;

THENCE along the south margin of the Old Sparta Road as fenced: N 48° 29' 34" W 27.39 feet a post; N 52° 09' 51". W 184.49 feet a post and N 63° 41' 37" W 116.90 feet an iron pin at the northeast corner of a 10 acre tract described in Deed from William E. Taylor and wife, Margie B. Taylor to James R. Heath and wife, Jacqueline I. Heath dated August 2, 1979, recorded in Volume 1621, Page 232, Deed Records, Bell County, Texas, for the most northerly northwest corner of this;

THENCE along the east line of said 10 acre tract S 13° 33' 23" W 964.52-feet an iron pin for the southeast corner of said 10 acre tract and an ell corner of this;

THENCE N .75° 53' 23" W 197.35 feet an iron pin and N 59° 21' 30" W 155.96 feet a post at the northeast corner of a 3.35 acre tract for the most westerly northwest corner of this;

THENCE along the east line of said 3.35 acre tract as fenced: S 14° 44' 01" W 260.72 feet an iron pin; S 29° 57' 23" W 193.23 feet an iron pin; and S 12° 35' 25" W 134.98 feet an iron pin in the north margin of the A.T. and S.F. Railroad for the southwest correr of this.

margin of the A.T. and S.F. Railroad for the southwest corner of this; THENCE along the north margin of said railroad S 83° 25' 16" E 413.16 feet a post; S 58° 58' 10" E 73 feet an iron pin; and S 84° 40' 36" E 232.75 feet an iron pin for the southeast corner of this; being also the southwest corner of a tract of 13.11 acres described in a ... Deed from Don H. Kelly and wife, Jean Kelly to J. C. Dupree dated November 26, 1980, of record in Volume 1701, Page 63, Deed Records, Bell County, Texas;

THENCE N 13° 34' 23" E 1321.37 feet to the place of beginning, containing 14.32 acres; being the same tract of land conveyed by Don H. Kelly and wife, Jean Kelly to Bobby L. Key and wife, Elsie Key, dated December 15, 1976, and of record in Volume 1426, Page 721, Deed Records of Bell County, Texas.

> CERTIFIED COPY DOCUMENT ATTACHED IS A TRUE AND CORRECT COPY OF THE ORIGINAL ON FILE

> > FEB 1 5 2019

CO. CLERK! BELL CO, TX

2132/ 775

2 776 THE STATE OF ARKANSAS COUNTY OF Before me, the undersigned authority, on this day personally appeared MARY SUE CROWLEY, President of CROWLEY AND ASSOCIATES, INC., a corporation, known to me to be the person whose name is subscribed to the foregoing instrument, and acknowledged to me that she executed the same for the purposes and consideration therein expressed, in the capacity therein stated and as the act and deed of said corporation. Given under my hand and seal of office on this the day of JANUARY , A.D. 19<u>86</u>. Notary) Public, State of My Commission Expires: 7-48 H 1 STATE OF TEXAS COUNTY OF BELL Before me, the undersigned authority, on this day personally appeared TOL E. CROWLEY, Secretary of CROWLEY AND ASSOCIATES, INC.. a corporation, known to me to be the person whose name is subscribed to the foregoing instrument, and acknowledged to me that he executed the same for the purposes and consideration therein expressed, in the capacity thereinstated and as the act and deed of said corporation. Given under my hand and seal of office on this the 16th day of January, 1986. 0 Notary Public, State of LINDA WHARTON Commission Expires 7-13-87

DAY OF

BY

BELL COUNTY, TEXAS

FILED FOR RECORED THIS

MRS RUBY MCKEE-COUNTY CLERK,

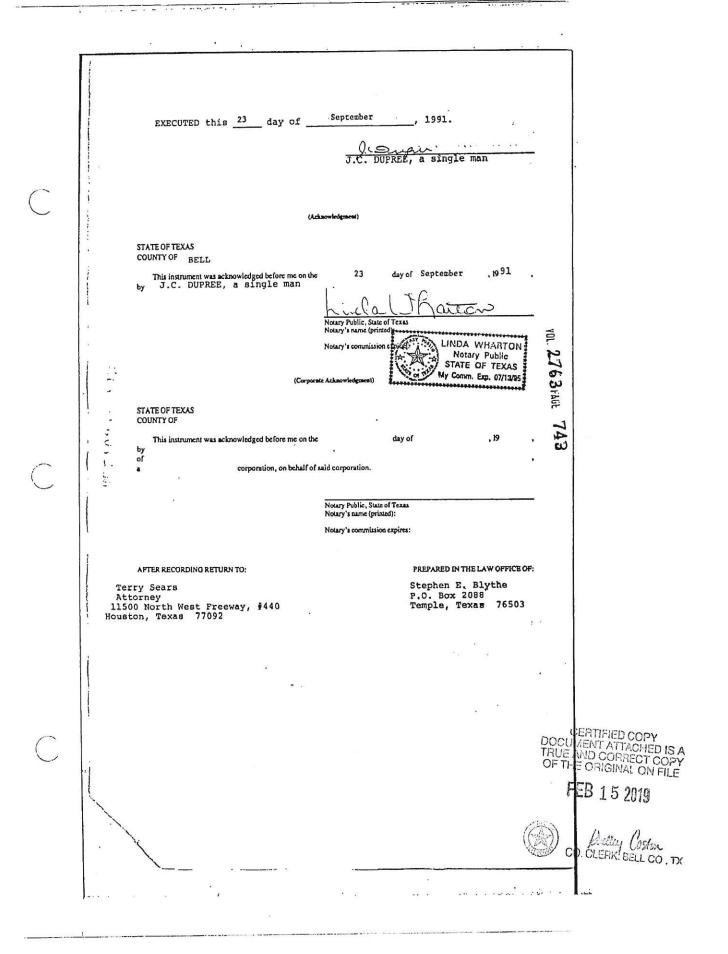
CO LEAK BELL CO. TX By SMarteree

.

eloc DEPUTY

. 1986

· · · · · · · · · · · · · · · · · · ·		· · · ·
· · · · · · · · · · · · · · · · · · ·		а 2
#15	······································	- 1
	2251 he Siarc Bar of Texas for use by lawyers only. Revised 10-85.	э.
W	ARRANTY DEED	
Date: September 23, 1991		
Grantor: J.C. DUPREE, a sing	le man	
Orantor's Mailing Address (including county):	Route #5, Box 5795M Belton, Bell County, Texas 76513	
Grantee: CHESTER E. DICKSON &	and wife, LINDA DIANE DICKSON	
Grantee's Mailing Address (including county):	C/O Terry Sears, Attorney 11500 North West Freeway, Suite #440 Houston, Harris County, Texas 77092	
Consideration: \$10,00 and other acknowledged	consideration the receipt of which is hereby	
Property (including any improvements):		
See Property Des and incorporated	cription on Exhibit "A" attached hereto herein for all purposes,	
See Property Des and incorporated		\sim
1 Ci		E C
PAGE		t in a
2		
42		
	r	
Reservations from and Exceptions to Conveyance in the Official Public R	and Warranty: None, other than as appear of record ecords of Real Property of Bell County, Texas	a
l tar riv A r n		
1		
· ·		\sim
and conveys to Grantee the property, together with have and hold it to Grantee, Grantes's heirs, exec and Grantor's heirs, executors, administrators, au Grantee and Grantee's heirs, executors, administ	reservations from and exceptions to conveyance and warranty, grants, sells, all and singular the rights and appurtenances thereto in any wise belonging, to utors, administrators, successors, or assigns forever. Grantor binds Grantor di successors to warrant and forever defend all and singular the property to rators, successors, and assigns against every person whomsoever lawfully accept as to the reservations from and exceptions to conveyance and warranty.	CERTIFIED COPY DOCUMENT ATTACHED IS A TRUE AND CORRECT COPY OF THE ORIGINAL ON FILE
When the context requires, singular nouns and p	ronouns include the plural.	FEB 1 5 2019
		Bully Coston CO. CLERK BELL CO. TX



BXBIBIT "A"

A Tract of land out of the LEWIS WALKER SURVEY, Abstract #860, in Bell County, Texas, and being out of and a part of that certain 747.71 acre tract described in a Deed to Don H. Kelly et al of record in Volume 1227, page 797, Deed Records of Bell County, Texas, and being more particularly described as follows:

BEGINNING at the northwest corner of that certain 13 acres described in a Deed to Kenneth Sellers et ux, and recorded in Volume 1563, page 601, of the Deed Records of Bell County, Texas, an iron pin for the northeast corner of this;

THENCE S. 16 deg. 54' 51" W. 1007.33 feet along the west line of said 13 acre tract to its southwest corner an iron pin for the northeast corner of this;

THENCE N. 84 deg. 47' 19" W. 460.32 feet along the fence to an iron pin at the southeast corner of a 14.32 acre tract for the southwest corner of this;

THENCE N. 12 deg. 46' 24" E. 1319.56 feet along the east line of said 14.32 acre tract to its northeast corner an iron pin in the south margin of Sparta Road for the northwest corner of this;

THENCE along the south margin of said Sparta Road S. 49 deg. 01' 32" E. 384.46 feet to an iron pin and S. 56 deg. 23' 42" 203.56 feet to the place of BEGINNING, containing 13.11 acres of land, more or less.

VOL. 2763PAGE 744

VASA SUTTON CNTY CLERK, SELL CNTY TX. 16 FILED FOR RECORD . SEP 23

-

0

CERTIFIED COPY DOCUMENT ATTACHED IS A TRUE AND COPRECT COPY OF THE ORIGINAL ON FILE

5

LCO.TX

PM 4 ť

DEPUTY

WARRANTY DEED

, 1988

DATE: September 16

GRANTOR: KENNETH E. SELLERS and wife, FRANCES E. SELLERS Route 5, Box 5797 Belton, Bell County, Texas 76513

GRANTEE: CHESTER E. DICKSON and DIANE M. DICKSON 24 W. River Crest Houston, Harris County, Texas 77042

CONSIDERATION: TEN AND NO/100 DOLLARS and other valuable consideration

PROPERTY: All that lot, tract or parcel of land situated in Bell County, Texas, as shown in EXHIBIT "A" which is attached hereto and made a part hereof for all purposes.

RESERVATIONS FROM AND EXCEPTIONS TO CONVEYANCE AND WARRANTY:

Easements, rights-of-way, and prescriptive rights, whether of record or not; all presently recorded restrictions, reservations, covenants, conditions, oil and gas leases, mineral severances, and other instruments, other than liens and conveyances, that affect the property; rights of adjoining owners in any walls and fences situated on a common boundary; any discrepancies, conflicts, or shortages in area or boundary lines; any encroachments or overlapping of improvements; all rights, obligations, and other matters emanating from and existing by reason of the creation, establishment, maintenance; taxes for current year, the payment of which Grantee assumes; and subsequent assessments for that and prior years due to change in land usage, ownership, or both, the payment of which Grantee assumes.

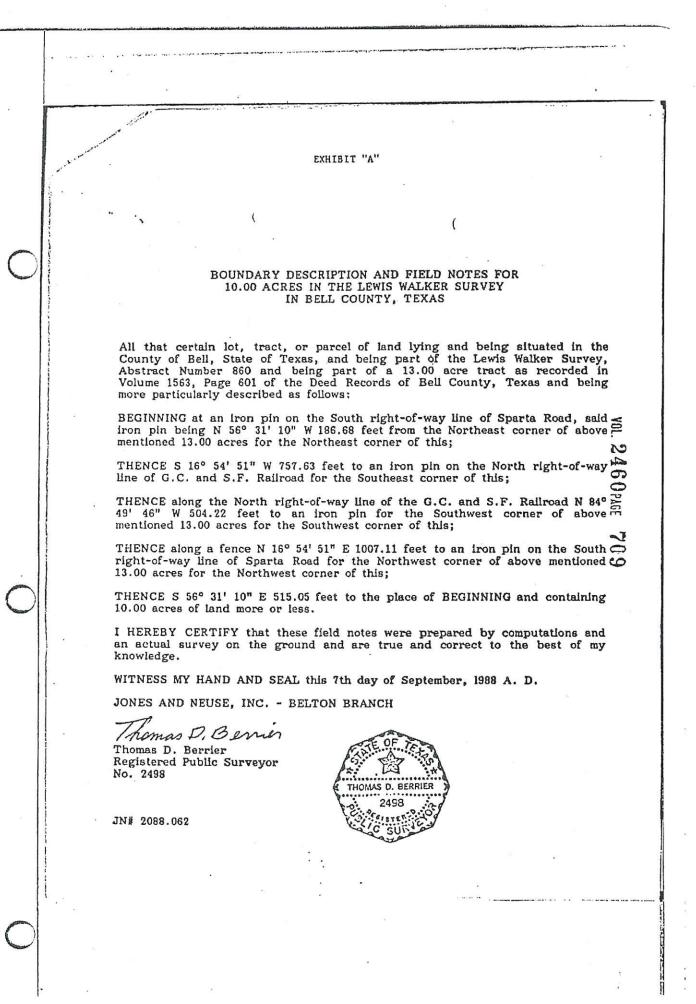
Subject to reservation in Deed dated April 9, 1888, of record in Volume 64, Page 119, Deed Records, Bell County, Texas, from C. F. McMAHON.

One-third (1/3) of One Eighth (1/8) (being 1/24) non-participating royalty interest in all of the oil, gas and other minerals in and under the herein described property, reserved by WENDELL B. LANGFORD and wife, ARMANDINA LANKFORD, in instruments recorded in Volume 1227, Page 797, Deed Records, Bell County, Texas.

Grantor, for the consideration and subject to the reservations from and exceptions to conveyance and warranty, grants, sells, and conveys to Grantee the property, together with all and singular the rights and appurtenances thereto in any wise belonging, to have and hold it to Grantee, Grantee's heirs, executors, administrators, successors, or assigns forever. Grantor

(WK300 WD MOD)

VOL. 2460 PAGE 708



binds Grantor and Grantor's heirs, executors, administrators, and successors to warrant and forever defend all and singular the property to Grantee and Grantce's heirs, executors, administrators, successors, and assigns against every person whomsoever lawfully claiming or to claim the same or any part thereof, except as to the reservations from and exceptions to conveyance and warranty.

When the context requires, singular nouns and pronouns include the plural.

KENNETH E. SELLERS FRANCES E. SELLERS

STATE OF TEXAS

د: د ت

VOL.

N

A 6 O PAGE

710

COUNTY OF BELL

This instrument was acknowledged before me on September 26 , 1988, by KENNETH E, SELLERS and wife, FRANCES E. SELLERS.

LINDA WHARTON Keary Factor, State of Yeas by Commission Express July 12, 1991 Notary Public, State of Texas Notary's Commission Expires:

PREPARED IN THE LAW OFFICE OF:

AFTER RECORDING RETURN TO:

MICHAEL F.	GIBBS
206 E. Cen	. Ave.
P. O. Box	907
Belton, Te	хав 76513
(817) 939	7600

(WK300 WD MOD)

L and a transferration and the state of the st Services provides and we are all or all particulars and partition of and a second set represented in the table reactions of the shares FILED FOR RECORD J 2 A 22 the structure of the set 88 SEP 27 API 11 01 - start with the as an encoder structure VADA SUTTON 110.000 an shat me 1 VOL. 2460 PAGE 71 . .tanuf (santo E., e BELL COUNTY ABSTRACT COLLPANY DCAC QF 35913 20.0 :: . . 1. 1. ha . ----WHY BE LEADS. ٢. short threads a class plan methods. .* . 27 . 2 3 by Fig. 1911 1. Studies with the with . 1 T. H ·?•. Ŀ, 1 41 APIES CONCLUSION FOR 2819A THE ROLLING A STRUCTURE OF STRUCT 110 .7 . asse ----. ----Riften, Terrs (553) -----Server (18) (18) CION S COURT .

		121
	1	1
10	1	1.0

D1707-68

WARRANTY DEED

THE STATE OF TEXAS §

COUNTY OF BELL §

That we, RICHARD K. HURLEY and wife, JACQUELINE HURLEY, of the County of Bell and State of Texas, for and in consideration of the sum of TEN DOLLARS (\$10.00) and other valuable consideration to the undersigned paid by the grantee herein named, the receipt of which is hereby acknowledged, have GRANTED, SOLD, AND CONVEYED and by these presents do GRANT, SELL AND CONVEY unto CHESTER E. DICKSON, whose address is West Chase National Bank Building, Suite 409, 9801 Westheimer, Houston, Texas 77042, of the County of Harris, State of Texas, subject to the reservations hereinafter made, all of the following described real property, including all improvements located thereon, in Bell County, Texas, to-wit:

KNOW ALL MEN BY THESE PRESENTS:

As shown on the attached Exhibits A and B, comprising 8.384 acres, plus an easement from Sparta Road to the tract of land being conveyed, as shown on Exhibit C, attached.

TO HAVE AND TO HOLD the above described premises, together with all and singular the rights and appurtenances thereto in anywise belonging, unto the said grantee, his heirs and assigns forever; and we do hereby bind ourselves, our heirs, executors and administrators to WARRANT AND FOREVER DEFEND all and singular the said premises unto the said grantee, his heirs and assigns, against every person whomsoever lawfully claiming or to claim the same or any part thereof, subject to the conditions and restrictions below.

This conveyance is made subject to and the grantee herein does not assume payment of the unpaid balance of that certain \$161,000.00 indebtedness described in and secured by a Deed of Trust of record in Volume 1389, Page 307, of the Deed of Trust Records of Bell County, Texas. Grantee as well as any other owner of these premises subject to the \$161,000.00 note shall not be obligated to pay any and all installments falling due thereon as and when due, and in the event of default in the payment of any such installment as and when due, or in default in the performance of the covenants of the Deed of Trust securing said note, grantee or any other owner of these premises subject to the \$161,000.00 note shall have the right to pay any such delinquent installment or installments and to be reimbursed by Grantors for all sums so paid, and in such manner as grantee shall direct, as of the date of such payment.

This conveyance is made and accepted subject to all easements and dedications including easements for existing power lines of Texas Power and Light Company across the property, and this conveyance is further subject to the undivided one-third (1/3) of one-eighth (1/8) being a one-twenty fourth (1/24), non-participating royalty of all oil, gas and other minerals in and to and under the realty described herein, reserved unto Wendell B. Langford and wife, Armandina Langford, as set forth in a deed dated May 24, 1973, Vol. 1227, Fage 797, of the Deed Records of Bell County, Texas, and the limitations noted therein.

WARRANTY DEED, Page 1 4rlu076806

2362/389

COUNENT ATTACHED IS A CERTIFIED COPY O RGINAL ON FILE FEB 1 5 2019

5.

D. CLERK, BELL CO. TX

LAW OFFICE OF GEORGE DULANY P.O. DOX 765 108 S. EAST ST. BELTON. TEXAS 76513

VC 817 939-1811

1

•

2262/ 390 D1707-68 This conveyance is subject to all visible easements on the premises. 1 Grantees assume the payment of the ad valorem taxes for 1986 and subsequent. The grantors hereby expressly reserve and retain the right to have access in and across said right of way easement as shown on Exhibit C, Page 1, a part hereof, and across the premises described as Exhibit A, Page 1, and Exhibit B, Page 1, a part hereof, herein being conveyed, for the most direct route from the easement in Exhibit C to the said premises owned and being retained by the said grantors which is located south of the premises herein conveyed and south of the railroad tracks adjacent to the said premises, provided however that this easement grant shall expire and terminate and be held void subsequent to December 31, 1991, without extension. December , 198 (. . EXECUTED this 3 day of _____ ichard K. th Richard Hurley (due Jacqueline Hurley THE STATE OF TEXAS § COUNTY OF BELL § This instrument was acknowledged before me on the <u>3</u> day of <u>December</u>, 198<u>6</u>, by RICHARD K. HURLEY and JACQUELINE HURLEY. inderson Jan Linderson Notary Public, Bell County, PAM ANDERSON Texas DOCL VERTIFIED COPY DOCL MENT ATTACHED IS A TRUE AND CORRECT COPY OF THE ORIGINAL ON FILE WARRANTY DEED, Page 2 4r1u076807 EB 15 2019 LAW OFFICE OF GEORGE DULANY P. O. BOX 765 108 S. EAST ST. BELTON, TEXAS 76513 A/C 817 930-1811 CC CLERK, BELL CO. TX

D1707-68

All that certain tract of land out of the Lewis Walker Survey, Abstract No. 860, in Bell County, Texas, and being out of and a part of that certain 747.71 acre tract described in a deed to Don Kelly et ux, and of record in Vol. 1227, Page 797, of the Deed Records of Bell County, Texas, and being more particularly described as follows:

BEGINNING at the SW corner of that certain 2.56 acre tract described in a deed recorded in Vol. 1424, Page 739, of the Deed Records of Bell County, Texas, an iron pin for the southeast corner of this;

THENCE N 84 deg. 02' W 369.98 ft. along the north margin of A. T. & S. F. Railroad property to an iron pin for the southwest corner of this;

THENCE N-2 deg. 03' 43" E 692.26 ft. to an iron pin for the northwest corner of this;

THENCE S 89 deg. 51' 34" E 362.66 ft. along the fence to a post for the northeast corner of this;

THENCE S 4 deg. 24' 05" W 348.28 ft. the northwest corner of said 2.56 acre tract an iron pin and S 1 deg. 04' 11" E 382.19 ft. to the place of beginning, containing 5.824 acres.

C PITIFIED COPY DOCUMENT ATTACHED IS A TRUE A ID CORRECT COPY OF THE ORIGINAL ON FILE

FEB 1 5 2019 CO. CLERK! BELL CO., TX

FIELD NOTES 4rlv076805

1

7762/391

EXHIBIT A

2262/392

D1707-68

All that certain tract of land out of the Lewis Walker Survey, Abstract No. 860, in Bell County, Texas, and being out of and a part of that certain 747.71 acre tract described in a deed to Don Kelly et ux, and of record in Vol. 1227, Page 797 of the Deed Records of Bell County, Texas, and being more particularly described as follows:

BEGINNING at an iron pin in the north margin of the A. T. & S. F. Railroad property and being S 83 deg. 25' 16" E. 413.16 ft. and S 58 deg. 58' 10" E 73 ft. from the southeast corner of that certain 3.35 acre tract described in a deed from Don Kelly et ux, to Thomas Cox et ux, and of record in Vol. 1407, Page 797, of the Deed Records of Bell County, Texas, and being the southeast corner of this;

THENCE N 58 deg. 58' 10" W 73 ft. a post; N 83 deg. 25' 16" W 413.16 ft. the southeast corner of said 3.35 acre tract; and N 82 deg. 48' 07" W 265.69 ft. the southwest corner of said 3.35 acre tract an iron pin for an ell corner of this;

THENCE N 23 deg. 05' 27" E 298.46 ft. an iron pin; and N 2 deg. 43' 35" W 96.57 ft. an iron pin for the northeast corner of this;

THENCE S 86 deg. 21' 20" W 135.28 ft. an iron pin; N 2 deg. 33' 08" W 8 ft.; and S 86 deg. 28' 49" W 137.46 ft. an iron pin for the northwest corner of this;

THENCE S 1 deg. 04' 11" E 382.19 ft. to an iron pin in the north margin of said railroad property for the southwest corner of this;

THENCE S 83 deg. 42' 21" E 894.97 ft. along the north margin of said railroad property to the place of beginning containing 2.56 acres.

CERTIFIED COPY DUE AND CORRECT COPY THE ORIGINAL ON FILE FEB 1 5 2019

1

EXHIBIT B

FIELD NOTES 4r1v076806

D1707-68

All that certain tract of land being a perpetual nonexclusive right of ingress and egress along, over and across the following described property, to-wit:

Being a tract of land 20 feet wide the centerline of which is as follows:

BEGINNING at an iron pin that is S 23 deg. 05' 27" W 23.54 ft. from the most southerly corner of Tract "B" in the deed from Don H. Kelly et ux, to Thomas A. Cox, et ux, dated September 8, 1976, and recorded in Vol. 1407, Page 797, Deed Records of Bell County, Texas, and being the south end of this;

THENCE along the centerline as follows:

N 47 deg. 10' 07" E 229 ft.; N 26 deg. 35' 37" E 156.60 ft.; N 14 deg. 31' 37" E 621.38 ft.; and N 17 deg. 31' 37" E 387.95 ft. to a point in the south margin of Sparta Road for the north end of this.

EXHIBIT C

FIELD NOTES CERTIFIED COPY CUMENT ATTACHED IS A UE AND CORRECT COPY 4r1v076807 ÷ THE OFTIGINAL ON FILE 11 co. ĉ CO.TX FILED FOR RECORD THIS 15 DAY OF JAN MS VADA SUTTON COUNTY CLERK WELL COUNTY TEXAS JANUARY 1987 0:30A-M ЛY Deputy 2262/393

Automation with the second			 	STANDARD FORM
The Statis of TORXUM, Know All Men by Chose Mresents: Gaunty of BOLL The Thomas A. Cox and wife, Ruth Moore Cox, of the County of Boll, State of Toxas, for and in consideration of the County of Boll, State of Toxas, for and in consideration of the county of Boll, State of Toxas, for and in consideration of the sum of Ton and no/100 dollars (\$10.00) and other valueble consideration MANDECARREX to ate sach in hand pidd y Checker E. Dickeen and wife, Diane M. Dickeen, rescipt of for the year Diso against. The property herein correct and assessed for the year Diso against. The property herein correct and assessed for the year Diso against. The property herein correct and assessed for the year Diso against. The property herein correct and assessed for the year Diso against. The property herein correct and assessed for the year Diso against. The property herein correct and a second of the the bildre Growty, Abstreet Ko. 560, in Ball Contry, Towas, and the Contry of Harris, Sate of Towas, Towas, and the contro of Harris, Sate of Towas, Towas, and the control for All 227, Page 777, Dace flacerod of Bell Contry, Texas, and being mare particularly described as follows: State of Harris, Sate of Towas, Towas, Taket, Taket, Sole, Towas, Taket, Taket, Sole, Taket, Tak	VARBAN, Y D			753 TEN 753
<pre>dith county of</pre>	The State of Texa County of BELL		n by These Present	B:
which is hereby acknowledged, and for the forther consideration of the assumption of the assumption by the Grantese herein of the ad valuement taxes whatNewers is a second of the advaluement as the property herein conveyed (such taxes having been prorated and adjusted at the time of closing); is a second of the advaluement of the a	of the sum of Ten and no/100 do	bllars (\$10.00) and other val	uable consideration	XXRXX
Chester E. Dickson and wife, Diane M. Dickson, of the County of Harris, State of Texas all that certain tract of land out of the Lewis Walker Survey, Abstract No. 860, in Bell County, Texas, and being out of and a part of a 747.71 acre tract described in a deed to Don Kelly et ux and of record in Vol. 1227, Page 797, Deed Records of Bell County, Texas, and being more particularly described as follows: TRACT "A": BEGINNING for reference at the northeast corner of said 747.71 acre tract; THENCE along the south margin of Sparta Road N 62 deg. 53" 22" W 1208.78 ft.; N 55 deg. 43' 29" W 1214.25 ft.; N 48 deg. 10' 25" W 411.77 ft.; N 52 deg. 13' 13" W 184.37 ft.; and N 63 deg. 41; 23" W 550.15 ft. to a point in the center of an access road to the tract being described; THENCE along the center of said road S 17 deg. 31' 37" W 387.95 ft.; S 14 deg. 31' 37" W 621.38 ft. to a point in the north line of said tract being described; THENCE S 74 deg. 27' 05" E 114.13 ft. to the point of beginning, and being a post for the northwest corner of this; THENCE S 23 deg. 05' 27" W 249.44 ft. along the fence to a post for the southwest corner of this; THENCE S 82 deg. 48' 07" E 265.69 ft. along a fence to a post for the southeast corner	which is hereby acknowledged, of the payment by the Grantee enally levied and assessed 1	and for the further consider as herein of the ad valorem t for the year 1980 against the	ration of the assumption caxes which may be x9%%% property herein	. · · · · · · · · · · · · · · · · · · ·
Chester E. Dickson and wife, Diane M. Dickson, of the County of Harris, State of Texas all that certain tract of land out of the Lewis Walker Survey, Abstract No. 860, in Bell County, Texas, and being out of and a part of a 747.71 acre tract described in a deed to Don Kelly et ux and of record in Vol. 1227, Page 797, Deed Records of Bell County, Texas, and being more particularly described as follows: TRACT "A": BEGINNING for reference at the northeast corner of said 747.71 acre tract; THENCE along the south margin of Sparta Road N 62 deg. 53" 22" W 1208.78 ft.; N 55 deg. 43' 29" W 1214.25 ft.; N 48 deg. 10' 25" W 411.77 ft.; N 52 deg. 13' 13" W 184.37 ft.; and N 63 deg. 41; 23" W 550.15 ft. to a point in the center of an access road to the tract being described; THENCE along the center of said road S 17 deg. 31' 37" W 387.95 ft.; S 14 deg. 31' 37" W 621.38 ft. to a point in the north line of said tract being described; THENCE S 74 deg. 27' 05" W 103.94 ft. to a point in the east margin of access road for the northwest corner of this; THENCE S 23 deg. 05' 27" W 249.44 ft. along the fence to a post for the southwest corner of this; THENCE S 82 deg. 48' 07" E 265.69 ft. along a fence to a post for the southeast corner		τ.		
Chester E. Dickson and wife, Diane M. Dickson, of the County of Harris, State of Texas all that certain tract of land out of the Lewis Walker Survey, Abstract No. 860, in Bell County, Texas, and being out of and a part of a 747.71 acre tract described in a deed to Don Kelly at ux and of record in Vol. 1227, Page 797, Deed Records of Bell County, Texas, and being more particularly described as follows: TRACT "A": BEGINNING for reference at the northeast corner of said 747.71 acre tract; THENCE along the south margin of Sparta Road N 62 deg. 53" 22" W 1208.78 ft.; N 55 deg. 43' 29" W 1214.25 ft.; N 48 deg. 10' 25" W 411.77 ft.; N 52 deg. 13' 13" W 184.37 ft.; end N 63 deg. 41; 23" W 550.15 ft. to a point in the center of an access road to the tract being described; THENCE along the center of said road S 17 deg. 31' 37" W 387.95 ft.; S 14 deg. 31' 37" W 621.38 ft. to a point in the north line of said tract being described; THENCE S 74 deg. 27' 05" E 114.13 ft. to the point of beginning, and being a post for the northwest corner of this; THENCE N 74 deg. 27' 05" W 103.94 ft. to a point in the east margin of access road for the northwest corner of this; THENCE S 23 deg. 05' 27" W 249.44 ft. along the fence to a post for the southwest corner of this; THENCE S 82 deg. 48' 07" E 265.69 ft. along a fence to a post for the southeast corner	u u u	n B		chicara and failed and the second
Chester E. Dickson and wife, Diane M. Dickson, of the County of Harris, State of Texas all that certain tract of land out of the Lewis Walker Survey, Abstract No. 860, in Bell County, Texas, and being out of and a part of a 747.71 acre tract described in a deed to Don Kelly et ux and of record in Vol. 1227, Page 797, Deed Records of Bell County, Texas, and being more particularly described as follows: TRACT "A": BEGINNING for reference at the northeast corner of said 747.71 acre tract; THENCE along the south margin of Sparta Road N 62 deg. 53" 22" W 1208.78 ft.; N 55 deg. 43' 29" W 1214.25 ft.; N 48 deg. 10' 25" W 411.77 ft.; N 52 deg. 13' 13" W 184.37 ft.; THENCE along the south margin of Sparta Road N 62 deg. 53" 22" W 1208.78 ft.; S 14 deg. 31' 37" W 63 deg. 41; 23" W 550.15 ft. to a point in the center of an access road to the THENCE along the center of said road S 17 deg. 31' 37" W 387.95 ft.; S 14 deg. 31' 37" W 621.38 ft. to a point in the north line of said tract being described; THENCE S 74 deg. 27' 05" E 114.13 ft. to the point of beginning, and being a post for the northwest corner of this; THENCE N 74 deg. 27' 05" W 103.94 ft. to a point in the east margin of access road for the northwest corner of this; THENCE S 23 deg. 05' 27" W 249.44 ft. along the fence to a post for the southwest corner of this; THENCE S 82 deg. 48' 07" E 265.69 ft. along a fence to a post for the southwest corner	¢ . 		 2	763
Chester E. Dickson and wife, Diane M. Dickson, of the County of Harris, State of Texas all that certain tract of land out of the Lewis Walker Survey, Abstract No. 860, in Bell County, Texas, and being out of and a part of a 747.71 acre tract described in a deed to Don Kelly at ux and of record in Vol. 1227, Page 797, Deed Records of Bell County, Texas, and being more particularly described as follows: TRACT "A": BEGINNING for reference at the northeast corner of said 747.71 acre tract; THENCE along the south margin of Sparta Road N 62 deg. 53" 22" W 1208.78 ft.; N 55 deg. 43' 29" W 1214.25 ft.; N 48 deg. 10' 25" W 411.77 ft.; N 52 deg. 13' 13" W 184.37 ft.; end N 63 deg. 41; 23" W 550.15 ft. to a point in the center of an access road to the tract being described; THENCE along the center of said road S 17 deg. 31' 37" W 387.95 ft.; S 14 deg. 31' 37" W 621.38 ft. to a point in the north line of said tract being described; THENCE S 74 deg. 27' 05" E 114.13 ft. to the point of beginning, and being a post for the northwest corner of this; THENCE N 74 deg. 27' 05" W 103.94 ft. to a point in the east margin of access road for the northwest corner of this; THENCE S 23 deg. 05' 27" W 249.44 ft. along the fence to a post for the southwest corner of this; THENCE S 82 deg. 48' 07" E 265.69 ft. along a fence to a post for the southeast corner		ł		STATE
Chester E. Dickson and wife, Diane M. Dickson, of the County of Harris, State of Texas all that certain tract of land out of the Lewis Walker Survey, Abstract No. 860, in Bell County, Texas, and being out of and a part of a 747.71 acre tract described in a deed to Don Kelly at ux and of record in Vol. 1227, Page 797, Deed Records of Bell County, Texas, and being more particularly described as follows: TRACT "A": BEGINNING for reference at the northeast corner of said 747.71 acre tract; THENCE along the south margin of Sparta Road N 62 deg. 53" 22" W 1208.78 ft.; N 55 deg. 43' 29" W 1214.25 ft.; N 48 deg. 10' 25" W 411.77 ft.; N 52 deg. 13' 13" W 184.37 ft.; end N 63 deg. 41; 23" W 550.15 ft. to a point in the center of an access road to the tract being described; THENCE along the center of said road S 17 deg. 31' 37" W 387.95 ft.; S 14 deg. 31' 37" W 621.38 ft. to a point in the north line of said tract being described; THENCE S 74 deg. 27' 05" E 114.13 ft. to the point of beginning, and being a post for the northwest corner of this; THENCE N 74 deg. 27' 05" W 103.94 ft. to a point in the east margin of access road for the northwest corner of this; THENCE S 23 deg. 05' 27" W 249.44 ft. along the fence to a post for the southwest corner of this; THENCE S 82 deg. 48' 07" E 265.69 ft. along a fence to a post for the southeast corner	÷			
Chester E. Dickson and wife, Diane M. Dickson, of the County of Harris, State of Texas all that certain tract of land out of the Lewis Walker Survey, Abstract No. 860, in Bell County, Texas, and being out of and a part of a 747.71 acre tract described in a deed to Don Kelly at ux and of record in Vol. 1227, Page 797, Deed Records of Bell County, Texas, and being more particularly described as follows: TRACT "A": BEGINNING for reference at the northeast corner of said 747.71 acre tract; THENCE along the south margin of Sparta Road N 62 deg. 53" 22" W 1208.78 ft.; N 55 deg. 43' 29" W 1214.25 ft.; N 48 deg. 10' 25" W 411.77 ft.; N 52 deg. 13' 13" W 184.37 ft.; THENCE along the south margin of Sparta Road N 62 deg. 53" 22" W 1208.78 ft.; N 55 deg. 43' 29" W 1214.25 ft.; N 48 deg. 10' 25" W 411.77 ft.; N 52 deg. 13' 13" W 184.37 ft.; THENCE along the center of said road S 17 deg. 31' 37" W 387.95 ft.; S 14 deg. 31' 37" W 621.38 ft. to a point in the north line of said tract being described; THENCE S 74 deg. 27' 05" E 114.13 ft. to the point of beginning, and being a post for the northwest corner of this; THENCE N 74 deg. 27' 05" W 103.94 ft. to a point in the east margin of access road for the northwest corner of this; THENCE S 23 deg. 05' 27" W 249.44 ft. along the fence to a post for the southwest corner of this; THENCE S 82 deg. 48' 07" E 265.69 ft. along a fence to a post for the southwest corner	5 M			
Chester E. Dickson and wife, Diane M. Dickson, of the County of Harris, State of Texas all that certain tract of land out of the Lewis Walker Survey, Abstract No. 860, in Bell County, Texas, and being out of and a part of a 747.71 acre tract described in a deed to Don Kelly et ux and of record in Vol. 1227, Page 797, Deed Records of Bell County, Texas, and being more particularly described as follows: TRACT "A": BEGINNING for reference at the northeast corner of said 747.71 acre tract; THENCE along the south margin of Sparta Road N 62 deg. 53" 22" W 1208.78 ft.; N 55 deg. 43' 29" W 1214.25 ft.; N 48 deg. 10' 25" W 411.77 ft.; N 52 deg. 13' 13" W 184.37 ft.; THENCE along the south margin of Sparta Road N 62 deg. 53" 22" W 1208.78 ft.; S 14 deg. 31' 37" W 63 deg. 41; 23" W 550.15 ft. to a point in the center of an access road to the THENCE along the center of said road S 17 deg. 31' 37" W 387.95 ft.; S 14 deg. 31' 37" W 621.38 ft. to a point in the north line of said tract being described; THENCE S 74 deg. 27' 05" E 114.13 ft. to the point of beginning, and being a post for the northwest corner of this; THENCE N 74 deg. 27' 05" W 103.94 ft. to a point in the east margin of access road for the northwest corner of this; THENCE S 23 deg. 05' 27" W 249.44 ft. along the fence to a post for the southwest corner of this; THENCE S 82 deg. 48' 07" E 265.69 ft. along a fence to a post for the southwest corner				S
of the County of Harris, State of Texas all that certain tract of land out of the Lewis Walker Survey, Abstract No. 860, in Bell County, Texas, and being out of and a part of a 747.71 acre tract described in a deed to Don Kelly et ux and of record in Vol. 1227, Page 797, Deed Records of Bell County, Texas, and being mere particularly described as follows: TRACT "A": BEGINNING for reference at the northeast corner of said 747.71 acre tract; TRENCE along the south margin of Sparta Road N 62 deg. 53" 22" W 1208.78 ft.; N 55 deg. 43' 29" W 1214.25 ft.; N 48 deg. 10' 25" W 411.77 ft.; N 52 deg. 13' 13" W 184.37 ft.; and N 63 deg. 41; 23" W 550.15 ft. to a point in the center of an access road to the tract being described; THENCE along the center of said road S 17 deg. 31' 37" W 387.95 ft.; S 14 deg. 31' 37" W 621.38 ft. to a point in the north line of said tract being described; THENCE S 74 deg. 27' 05" E 114.13 ft. to the point of beginning, and being a post for the northwest corner of this; THENCE A 74 deg. 27' 05" W 103.94 ft. to a point in the east margin of access road for the northwest corner of this; THENCE S 23 deg. 05' 27" W 249.44 ft. along the fence to a post for the southwest corner of this; THENCE S 82 deg. 48' 07" E 265.69 ft. along a fence to a post for the southeast corner	have Granted, Sold and Conveyed	I, and by these presents do Grant,	Sell and Convey, unto the sai	d
of the County of Harris, but of Peass tract of land out of the Lewis Walker Survey, Abstract No. 860, in Bell County, Texas, and being out of and a part of a 747.71 acre tract described in a deed to Don Kelly et ux and of record in Vol. 1227, Page 797, Deed Records of Bell County, Texas, and being more particularly described as follows: TRACT "A": BEGINNING for reference at the northeast corner of said 747.71 acre tract; TRENCE along the south margin of Sparta Road N 62 deg. 53" 22" W 1208.78 ft.; N 55 deg. 43' 29" W 1214.25 ft.; N 48 deg. 10' 25" W 411.77 ft.; N 52 deg. 13' 13" W 184.37 ft.; and N 63 deg. 41; 23" W 550.15 ft. to a point in the center of an access road to the tract being described; THENCE along the center of said road S 17 deg. 31' 37" W 387.95 ft.; S 14 deg. 31' 37" M 621.38 ft. to a point in the north line of said tract being described; THENCE S 74 deg. 27' 05" E 114.13 ft. to the point of beginning, and being a post for the northwest corner of this; THENCE Along the east margin of said road S 26 deg. 35' 37" W 161.49 ft. and S 47 deg. 10' 07" W 253.03 ft. to a point in the fence for a corner of this;' THENCE S 23 deg. 05' 27" W 249.44 ft. along the fence to a post for the southwest corner of this; THENCE S 82 deg. 48' 07" E 265.69 ft. along a fence to a post for the southeast corner	Chester E. Dickson and w	vife, Diane M. Dickson,		
tract being described; THENCE along the center of said road S 17 deg. 31' 37" W 387.95 ft.; S 14 deg. 31' 37" W 621.38 ft. to a point in the north line of said tract being described; THENCE S 74 deg. 27' 05" E 114.13 ft. to the point of beginning, and being a post for the northeast corner of this; THENCE N 74 deg. 27' 05" W 103.94 ft. to a point in the east margin of access road for the northwest corner of this; THENCE along the east margin of said road S 26 deg. 35' 37" W 161.49 ft. and S 47 deg. 10' 07" W 253.03 ft. to a point in the fence for a corner of this;' THENCE S 23 deg. 05' 27" W 249.44 ft. along the fence to a post for the southwest corner of this; THENCE S 82 deg. 48' 07" E 265.69 ft. along a fence to a post for the southeast corner	ract of land out of the Lew and being out of and a part of t ux and of record in Vol eing more particularly desc RACT "A": BEGINNING for refo HENCE along the south margin 3: 29" w 1214.25 ft.: N 48	is Walker Survey, Abstract No of a 747.71 acre tract descri 1227, Page 797, Deed Records ribed as follows: prence at the northeast corner of Sparta Road N 62 deg. 52 den. 10' 25" W 411.77 ft.; N	5 5. 860, in Bell County, ibed in a deed to Don Ke of Bell County, Texas, er of said 747.71 acre t 3" 22" W 1208.78 ft.; N 52 deg. 13' 13" W 184.3	Texas, elly and fract; 55 deg. 7 ft.; DOCUMENTIEFD of
THENCE along the east margin of said road 5 26 deg. 35' 37" W 161.49 ft. and 5 47 deg. 10' 07" W 253.03 ft. to a point in the fence for a corner of this;' THENCE S 23 deg. 05' 27" W 249.44 ft. along the fence to a post for the southwest corner of this; THENCE S 82 deg. 48' 07" E 265.69 ft. along a fence to a post for the southeast corner	nd N 63 deg. 41; 23" W 550. ract being described; HENCE along the center of so / 621.38 ft. to a point in th HENCE S 74 deg. 27' 05" E 1 the northeast corner of this HENCE N 74 deg. 27' 05" W 10	15.ft. to a point in the cent aid road S 17 deg. 31' 37" W he north line of said tract b 14.13 ft. to the point of be 3.94 ft. to a point in the	ter of an access road to 387.95 ft.; S 14 deg. 3 being described; ginning, and being a pos	st for FEB 15 201
	HENCE along the east margin O' 07" W 253.03 ft. to a po HENCE S 23 deg. 05' 27" W 2 of this.	of said road S 26 deg. 35' : int in the fence for a corne: 49.44 ft. along the fence to	a post for the southwes	st corner
			post for the southedst	

.

1671 636 A STATE A STAT THENCE along a fence n 12 deg. 35' 25" E 134.98 ft. a post; N 29 deg. 57' 23" W 193.23 ft. a post and N 14 deg. 44' 01" E 260.72 ft. to the place of beginning, containing 2.689 acres. TRACT. "B" BEGINNING at an iron pin that is N 74 deg. 27' 05" W 47.88 ft.from the north west corner of Tract "A" described above, and being the northwest corner of this; THENCE S 48 deg. 20' 43" W 264.54 ft. along a fence to an iron pin for a corner of this: THENCE S 2 deg. 43' 35" E 108.46 ft. to an iron pin in the west margin of an access road for the most southerly corner of this; THENCE along the west margin of said road easement N 47 deg. 10' 07" E 204.63 ft.; and n 26 deg. 35' 37" E 153.96 ft. to a point in the north line of this for the northeast A LEAD IN MARKING VIEW LANCES IN LAN of this; or this; THENCE N 74 deg. 27' 05" W 27.50 ft. to the place of beginning, containing 0.486 acre with an ACCESS EASEMENT for Tract "A" and Tract "B" (width 20 ft.) having a centerline described as follows: BEGINNING at an iron pin that is S 23 deg. 05' 27" W 23.54 ft. from the most southerly corner of Tract "B" and being the south end of this; THENCE along the centerline as follows: N 47 deg. 10' 07" E 229 ft.; N 26 deg. 35' 37" E 156.60 ft.; N 14 deg. 31' 37" E 621.38 ft.; and N 17 deg. 31' 37" E 387.95 ft. to a point in the outb income for the low of the south end of this; point in the south margin of Sparta Road for the north end of this; This conveyance is made subject to the utility easements, mineral reservations and the reservation of a fifty (50) square foot tract of land for a family graveyard which are of record in the office of the County Clerk of Bell County, Texas, and which affect the title to this property. new rest in diversion in the part of the second TO HAVE AND TO HOLD the above described premises, together with all and singular the rights and appurtenances thereto in anywise belonging unto the said Chester E. Dickson and wife, Diane M. Dickson, their No. I The Party Port heirs and assigns forever and we do hereby bind ourselves, our heirs, executors and administrators, to Warrant and Forever Defend, all and singular the said premises unto the said Chester E. Dickson and wife, Diane M. Dickson, their heirs and assigns, against every person whomsoever lawfully claiming, or to claim the same, or any part thereof. WITNESS OUT hand S XXX this 30th ,198D . day of May CERTIFIED COPY DOCUMENT ATTACHED IS A TRUE AND CORRECT COPY OF THE ORIGINAL ON FILE Children in the Thomas A. Cox uth 0 Ruth Moore Cox . . FEB 15 2019 10. The set

SINCLE ACKNOWLEDGMENT THE STATE OF TEXAS, BELL COUNTY OF BEFORE ME, the undersigned, a Notary Public in and for said County and State, on this day personally appeared that / the y executed the same for the purposes and consideration therein expressed. GIVEN UNDER MY HAND AND SEAL OF OFFICE, it. this the 30th day of May A. D. 19 80 0.5 0 "mannerse Notary Public in and for Bell County. Texas SINGLE ACKNOWLEDGMENT THE STATE OF TEXAS, COUNTY OF BEFORE ME, the undersigned, a Notary Public in and for said County and State, on this day personally appeared known to me to be the person whose name subscribed to the foregoing instrument, and acknowledged to me that hc executed the same for the purposes and consideration therein expressed. GIVEN UNDER MY HAND AND SEAL OF OFFICE, this the A. D. 19 day of (L. S.) Version Superior Notary Public in and for County, Texas CORPORATION ACKNOWLEDGMENT 2 DAY OF JUNE 1980. ·AT Μ. FILED FOR RECORD THIS MRS RUBY MCKEE, COUNTY CLERK, OF BELL COUNTY BY X DEPUTY. • • • CERTIFIED COPY QUMENT ATTACHED IS A LE AND CORRECT COPY 000 TE THE OPIGINAL ON FILE OF FEB 15 1671 637

WARRANTY DEED WITH VENDOR'S LIEN

Date: JULY 31, 1992

. . .

£

Grantor (whether one or more): RICHARD K. HURLEY and wife, JACQUELINE HURLEY

Grantor's Malling Address (Including county): 1717 S.W. H.K. Dodgen Loop, Suite 107, Temple, Texas 76502

Granter (whether one or more): CHESTER E. DICKSON and wife, LINDA DIANE DICKSON

Grantee's Mailing Address (including county): 24 West Rivercrest, Houston, Harris County, Texas 77042

Consideration: TEN AND NO/100 DOLLARS (\$10.00) and other valuable consideration paid to Grantor by Grantee and a noise of even date that is in the principal amount of TWO HUNDRED SIXTY-SEVEN THOUSAND, ONE HUNDRED AND NO/100 DOLLARS (\$267,100.00) and is executed by Grantee, payable to the order of Grantor, as therein provided and bearing interest at the rate therein specified, providing for acceleration of maturity and for attorney's fees. The note is secured by a vendor's lien retained in favor of Grantor in this deed and by a deed of trust of even date therewith from Grantee to MARSHA L. SCHILLER-LUNDE, Trustee.

This conveyance is made SUIUECT to the prior lien of a Deed of Trust recorded in Volume 2083, Page 206, of the Deed of Trust Records of Bell County, Texas, from RICHARD K. HURLEY and wife, JACOUELINE HURLEY, to GEORGE DULANY, Trustee, for the benefit of GERALD R. NEUMANN and wife, ANN B. NEUMANN, which Deed of Trust secures payment of a promissory note dated AUGUST 16, 1985, in the original principal amount of THREE HUNDRED FIFTY THOUSAND AND NO/to0 DOLLARS (S350,000.00). Grantee In this deed does not assume payment of that \$350,000.00 note. Payee of the \$257,100.00 wraparound note (a obligated to pay all installments on the \$350,000.00 note as they fail due. In the event of default in payment of the \$350,000.00 note, Grantee shall have the right to cure any such default as long as Grantee is not in default in the payment of the \$350,000.00 note, Grantee the covenants of the (Wrap-Around) Deed of Trust securing it. If Grantee cures a default in payment of the \$350,000.00 note, Grantee may receive credit on the \$350,000.00 note, and Grantee cures a default in payment of the \$350,000.00 note, Grantee may receive credit on the spayment due on the \$350,000.00 note, and Grantee provides Granter written notice of such default of nonpayment and Grantor does not cure such default or nonpayment within 10 days of receipt of such notice, Grantee may cure such default of nonpayment and Granter does not cure such default of nonpayment note for the amounts to paid as of the date of payment. Thus if a payment of \$1,000,00 was in default and due on the \$350,000.00 note and Grantee makes such payment after providing the notice and opportunity to cure to Grantee as herein provided, Grantee would be entitled to receive a credit against the \$267,100.00 note and Grantee as herein providing the notice and opportunity to cure to Grantee as herein provided, Grantee would be entitled to receive a credit against the \$267,100.00 note and Grantee makes such payment after providing the notice and opportunity to cure to Grantee as herein pr

2

20

00

00

"PAGE

53

1

Property (including any improvements): TRACT 1: Being a tract or parcel of land out of the Lewis Walker Survey, Abstract No. 860, in Bell County, Texas, containing 311.02 acres, more or less, and being more particularly described by metes and bounds in <u>Exhibit "A"</u> attached hereto and expressly made a part hereof for all purposes;

SAVE AND EXCEPT TRACT 2: A tract of land being out of the Lewis Walker Survey, Abstract No. 860, in Bell County, Texas, containing 3.6294 acres, more or less, and being more particularly described by metes and bounds in <u>Exhibit "B"</u> attached hereto and expressly made a part hereof for all purposes;

SAVE AND EXCEPT TRACT 3: A tract of land being out of the Lewis Walker Survey, Abstract No. 860, in Bell County, Texas, containing 4.895 acres, more or less, and being more particularly described by metes and bounds in <u>Exhibit "C</u>" attached hereto and expressly made a part hereof for all purposes;

SAVE AND EXCEPT TRACT 4: A tract of land being out of the Lewis Walker Survey, Abstract No. 860, in Bell County, Texas, containing 16.347 acres, more or less, and being more particularly described by metes and bounds in <u>Exhibit "D"</u> attached hereto and expressly made a part hereof for all purposes;

In addition to the above described Property, Grantor bargains, sells, and transfers to Grantee all rights Grantor has in and to the right to the use of water from Nolan Creek recorded in Volume 32, Pages 15741-46 of the Water Rights Commission, certificate filed in Volume 1948, Page 837, Deed Records of Bell County, Texas;

LAPMONURLEYVDERD.1

Reservations from and Exceptions to Conversion and Warranty

1. Restrictions shown of record in Volume 2085, Page 653 of the Deed Records of Bell County, Texas;

2. Mineral reservations in Volume 1227, Page 797, Deed Records of Bell County, Texas;

3. Subject to reservation of easement in favor of Kenneth G. Haynes and wife, Bobble Haynes and Gerald R. Neumann and wife, Ann B. Neumann in a Deed of Record in Volume 1639, page 79, Deed Records of Bell County, Texas;

4. Oll and Gas Lease, dated August 22, 1975, recorded in Volume 1351, page 490, Deed Records, Bell County, Texas:

5. Reservation in a Deed dated April 9, 1938, of record in Volume 64, page 119, Deed Records, Bell County, Texas, from C. F. McMahon to Surah C. McMahon, and a Deed dated December 11, 1981, from Charles F. McMuhon to Sarah C. McMuhon, of record in Volume 86, page 227, Deed Records of Bell County, Texus, of a tract of land 50 feet square, set apart for a family graveyard for perpetual use;

6. Easement to Bell County WCID No. 1, of record in Volume 1081, page 267, Deed Records, Bell County, Texas;

7. Ensements to Texus Power & Light Company, of record in Volume 371, page 168; 372/207; 373/231; 462/607; 464/559; 558/568 & 569; 480/214; 564/554 & 557; 568/400 & 608; 600/525; 777/223; 806/297; 810/633; 814/487; 828/586; 891/367; 910/309; 918/56 and 1559/117, Deed Records, Bell County, Texas.

8. All easements, rights-of-way and prescriptive rights, whether of record or not; all presently recorded restrictions, reservations, covenants, conditions, oil and gas leases, mineral severances, agreements and maintenance charges, and other instruments, other than liens and conveyonces, that affect the property; rights of adjoining owners in any walls and fences situated on a common boundary; any discrepancies, 00 conflicts or shortages in area or boundary lines; any encroachments or overlapping of improvements; all rights, obligations and other matters emanating from and existing by reason of the creation, establishment, maintenance and operation of any County Water Improvement District, Municipal Utility District or similar governmental or quasi-governmental agency; existing building and zoning ordinances and environmental regulations; rights of parties in possession; taxes for the year 1992, the payment of which Grantee assumes, and subsequent assessments for that and prior years due to change in land usage, ownership or both, the payment of which Grantees assumes.

Grantor, for the consideration and subject to the reservations from and exceptions to conveyance and warranty, grants, sells, and conveys to Grantee the property, together with all and singular the rights and appurtenances thereto in any wise belonging, to have and hold it to Grantee, Grantee's heirs, executors, administrators, successors, or assigns forever. Grantor hereby binds Grantor and Grantor's heirs, executors, administrators, and successors to warrant and forever defend all and singular the property to Grantee and Grantee's heirs, executors, administrators, successors, and assigns, against every person whomsoever lawfully claiming or to claim the same or any part thereof, except as to the reservations from and exceptions to warranty.

The vendor's lien against and superior title to the property are retained until each note described is fully paid according to its terms, at which time this deed shall become absolute.

When the context requires, singular nouns and pronouns include the plural.

Grantee accepts the Property in its present condition 'AS IS, WHERE IS WITH NO WARRANTIES, OR REPRESENTATIONS, EXPRESS OR IMPLIED OR ARISING BY OPERATION OF LAW, INCLUDING BUT IN NO WAY LIMITED TO, ANY WARRANTY OF CONDITION, HABITABILITY, MERCHANTABILITY, OR FITNESS FOR A PARTICULAR PURPOSE OF THE PROPERTY". Grantor shall have no obligation or responsibility for defects or to make repairs, unless otherwise specifically set forth herein.

LAPMONURLEYDEED 1 0151501245

101

20

C

CO

C

1.90 No responsibility for validity of real estate title is assumed by attorneys preparing this instrument unless a written title opinion rendered. EXECUTED on the day and year first above written. RICHARD JACQUELINE HURLEY Executed for the purpose of acceptance of this deed pursuant to the terms and conditions thereof. VIL. 2867'PAGE Cherton C. CHESTER E. DICKSON LINDA DIANE DICKSON (ACKNOWLEDGMENT) 581 THE STATE OF TEXAS COUNTY OF BELL ş ş This instrument was acknowledged before me on the 31 day of JULY, 1992, by RICHARD K. HURLEY. NOTARY PUBLIC STATE OF TEXAS TALLHIE MOORE Kothy Public - State of Teor Tammie Moore Notary's name (printed) Comminging English De/Carp Commission expires: 6-8-91 LAPHCHURLEY DEED 1 0015072404

(ACKNOWLEDGMENT) THE STATE OF TEXAS COUNTY OF BELL This instrument was acknowledged before me on the 3/5tday of JULY, 1992, by JACQUELINE HURLEY. Michelle Cartil NOTARY PUBLIC, STATE OF TEXAS MICHELLE CANTU Notary Public - State of Texas Commission Explose: 07/28/95 Notary's name (printed) Commission expires: 07-,29-95 (ACKNOWLEDGMENT) STATE OF TEXAS ş 1:00 COUNTY OF å YOL. This instrument was acknowledged before me on this the $\frac{2/2^{2}}{2}$ day of JULY, 1992, by CHESTER E. DICKSON. 2867 PLGE MUCHEll Casetil NOTARY PUBLIC, STATE OF TEXAS MICHELLE CANTU Notary Publis - State of Texas Commission Expires: 07/29/05 Printed name of Notary: Thichelle Constant Commission Expires: 7-29.95 582 (ACKNOWLEDGMENT) STATE OF TEXAS ş COUNTY OF Bell 8 This instrument was acknowledged before me on this the ______ day of JULY, 1992, by LINDA DIANE DICKSON. MICHCELE C. Antal NOTARY PUBLIC, STATE OF TEXAS ******************* MICHELLE CANTU Printed name of Notary; Notary Public - State of Texas Commission Explans: 07/29/95 Commission Expires: 7-29-95 LAPHICHURLE NDEED.) 01515012404

AFTER RECORDING RETURN TO: CENTRALAND TITLE COMPANY P.O. Box 2125 Temple, Texas 76503

NOTICE OF CONFIDENTIALITY RIGHTS: IF YOU ARE A NATURAL PERSON, YOU MAY REMOVE OR STRIKE ANY OR ALL OF THE FOLLOWING INFORMATION FROM ANY INSTRUMENT THAT TRANSFERS AN INTEREST IN REAL PROPERTY BEFORE IT IS FILED FOR RECORD IN THE PUBLIC RECORDS: YOUR SOCIAL SECURITY NUMBER OR YOUR DRIVER'S LICENSE NUMBER.

Special Warranty Deed with Vendor's Lien

Date: Effective AUGUST 23, 2018

Grantor: VERNON W. BARGE, III, and wife, LAURA BARGE

Grantor's Mailing Address: 2005 Birdcreek Drive, Suite 211; Temple, Texas 76502 (Bell County)

Grantee: CHESTER E. DICKSON and wife, LINDA DIANE DICKSON

Grantee's Mailing Address:	_ 24	West	Rivercr	est
	tousto	NITEXA	+S77042	(heris County)

Consideration: TEN AND NO/100 DOLLARS (\$10.00) and other good and valuable consideration paid to Grantor by Grantee and a note of even date that is in the principal amount of \$800,000.00 and is executed by Grantee, payable to the order of VERNON W. BARGE, III, and wife, LAURA BARGE. The note is secured by a vendor's lien retained in favor of VERNON W. BARGE, III, and wife, LAURA BARGE in this deed and by a deed of trust of even date therewith from Grantee to JULI A. BRYAN, Trustee.

Property (including any improvements): Land being more particularly described by metes and bounds in field notes in Exhibit "A" attached hereto and incorporated herein;

together with, without covenant or warranty express or implied (whether under Section 5.023 of the Texas Property Code or otherwise) all right, title and interest, if any, of Grantor as owner of the Property, but not as owner of any other property, in and to, (i) any and all appurtenances belonging or appertaining thereto; (ii) any and all improvements located thereon; (iii) any and all appurtenant easements or rights of way affecting said real property

SPECIAL WARRANTY DEED WITH VENDOR'S LIEN

002700 / 57720 / GF#C1881864

CentraLand Title C

and any of Grantor's rights to use same; (iv) any and all rights of ingress and egress to and from said real property and any of Grantor's rights to use same; (v) any and all mineral rights and interests of Grantor relating to said real property (present or reversionary); and (vi) any and all rights to the present or future use of wastewater, wastewater capacity, drainage, water or other utility facilities to the extent same pertain to or benefit said real property or the improvements located thereon, including without limitation, all reservations of or commitments or letters covering any such use in the future, whether now owned or hereafter acquired; (vii) any and all rights and interests of Grantor in and to any leases covering all or any portion of said real property; and (viii) all right, title, and interest of Grantor, if any, in and to (a) any and all roads, streets, alleys and ways (open or proposed) affecting, crossing, fronting or bounding said real property, including any awards made or to be made relating thereto including, without limitation, any unpaid awards or damages payable by reason of damages thereto or by reason of a widening of or changing of the grade with respect to same, (b) any and all strips, gores or pieces of property abutting, bounding or which are adjacent or contiguous to said real property (whether owned or claimed by deed, limitations or otherwise), (c) any and all air rights relating to said real property and (d) any and all reversionary interests in and to said real property (said real property together with any and all of the related improvements, appurtenances, rights and interests referenced in items (i) through (viii) above are herein collectively referred to as the "Property").

Reservations from Conveyance and Exceptions to Conveyance and Warranty: *Exceptions*: Liens described as part of the Consideration and any other liens described in this deed as being either assumed or subject to which title is taken, if any; validly existing easements, rights-of-way, and prescriptive rights, whether of record or not; all presently recorded and validly existing restrictions, reservations, covenants, conditions, oil and gas leases, mineral interests, and water interests outstanding in persons other than Grantor, and other instruments, other than conveyances of the surface fee estate, that affect the Property; any discrepancies, conflicts, or shortages in area or boundary lines; any encroachments or protrusions or overlapping of improvements; taxes for the year 2018, which Grantee assumes and agrees to pay.

Grantor, for the Consideration and subject to the Reservations from Conveyance and Exceptions to Conveyance and Warranty, grants, sells, and conveys to Grantee the Property, together with all and singular the rights and appurtenances thereto in any way belonging, to have and to hold it to Grantee and Grantee's heirs, successors, and assigns forever. Grantor binds Grantor and Grantor's heirs and successors to warrant and forever defend all and singular the Property to Grantee and Grantee's heirs, successors, and assigns against every person whomsoever lawfully claiming or to claim the same or any part thereof, except as to the Reservations from Conveyance and Exceptions to Conveyance and Warranty, when the claim is by, through, or under Grantor but not otherwise..

The vendor's lien against and superior title to the Property are retained until said note described is fully paid according to its terms, at which time this deed shall become absolute.

When the context requires, singular nouns and pronouns include the plural.

By acceptance of this deed, Grantor and Grantee acknowledge that Baird, Crews, Schiller & Whitaker, P.C. ("BCSW") (1) has not ordered or examined title to the Property, (2) has made no other independent investigation of the title to the Property but has prepared this deed based on information and documents furnished to BCSW, and (3) makes no representation or warranty, express or implied, regarding the Property or the validity or quality of its title.

2

BARGE, III

SPECIAL WARRANTY DEED WITH VENDOR'S LIEN

002700 / 57720 / GF#C1881864

ACKNOWLEDGMENT

STATE OF TEXAS COUNTY OF BELL

This instrument was acknowledged before me on AUGUST 24, 201	(8, by VERNON W. BARGE, III.
Lubart	soll
NOTARY PUBLIC	0
LU ANN POPELKA	
Notary Public - State of Texas 2	
Commission Expires: 09/15/18	

ACKNOWLEDGMENT

STATE OF TEXAS COUNTY OF BELL

> This instrument was acknowledged before me on AUGUST 242018, by LAURA BARGE. 24 LU ANN POPELKA



Notary Public - State of Texas Commission Expires: 09/15/18 ************************

PREPARED IN THE LAW OFFICE OF: Baird, Crews, Schiller & Whitaker, P.C. ATTN: JULI A. BRYAN / pls 15 North Main Street Temple, Texas 76501 www.bcswlaw.com

SPECIAL WARRANTY DEED WITH VENDOR'S LIEN

002700 / 57720 / GF#C1881864

FIELD NOTES for the location and description of a 215.25 acre tract of land out of, and a part of, the Lewis Walker Survey, Abstract Number 850, situated in Bell County, Texas. Said 214.25 acre tract of land, being surveyed at this time as one tract, has been previously described in a Deed dated July 18, 1977, from John Hood Garner and wife, Aileen Garner, to Clara Adzas, a widow, and of record in Volume 1465, Page 847, of the Deed Records of Bell County, Texas. Said 214.25 acres, hereon described, is made up of the following lands as described in the afore mentioned Deed:

The "FIRST TRACT" called 135.814 Acres, The "SECOND TRACT" called 61.184 Acres, and The "THIRD TRACT" called 17.345 Acres.

A surveyor's sketch, or plat, is bereby made a part of this survey and is attached. The bearing base for this survey is the west line of the "First Tract" at N. 18 deg 52 min 21 sec E. The metes and bounds description of said 214.25 acre tract of land is as follows:

POINT OF BEGINNING is a 1" iron pipe found in the south margin of the CG & SF Railroad right of way and at the northwest corner of that certain called Tract No. 1, of 99 acres conveyed to John Hood Garner by a deed recorded in Volume 1047, Page 53 of the Bell County Deed Records. Said found iron pipe being the northeast corner of a called 100.038 acre tract conveyed to Travenol Laboratories, Inc. (1869/429), and being the northwest corner of this.

THENCE S. 84 deg 33 min 55 sec E., 1243.52 feet along, and with said south railroad margin, as fenced, to a 1" iron pipe found for the northwest corner of the Elsie York & Margaret Hannon ownership (2422/784), and being the most northerly northeast corner of this.

THENCE S. 18 deg 28 min 28 sec W., 1736.75 feet along the west line of the York - Hannon tract, being also the most northerly east line of this, as fenced, to an old fence corner post described in previous field notes, a 5/8" iron pin set for an internal corner of this.

THENCE S. 71 deg 39 min 17 sec E., 1325.21 feet along the south line of the York - Hannon tract, being also the most easterly north line of this, as fenced, to a 1 1/2" pipe found, beside the west gate post, for the most easterly northeast corner of this.

THENCE S. 18 deg 36 min 10 sec W., along the most southerly west line of the York - Hannon tract and the west line of the Bessie Perking tract (1738/850), as fenced, a railroad tie fence corner post found at 2024.66 feet, and continue along an unfenced boundary, in all 2172.25 feet to a point in the center of Nolan Creek for the most easterly southeast corner of this.

THENCE in a northwesterly direction, upstream along the center line of Nolan Creek for the following two (2) directions and distances:

N. 60 deg 13min 41 sec W., 665.19 feet, a point,

N. 51 deg 12 min 58 sec W., 721.34 feet, a point in the center of Nolan Creek for an internal corner of this. Said point bears S. 19 deg 12 min 38 sec W., 127.40 feet from a railroad tie fence corner post, found and flagged for reference.

THENCE S. 19 deg 12 min 38 sec W., 2384.07 feet along the west line of the Garner tract (1410/89) being also the most southerly east line of this, as fenced, to a 1" iron rod found in the north margin of F. M. Highway Number 93, for the southwest corner of Garner and being the most southerly southeast corner of this.

THENCE following said north road right of way margin, being also the south line of this, as fenced, for the following five (5) distances:

1) N. 57 deg 09 min 46 sec W., 82.42 feet, a concrete highway monument found,

2) N. 50 deg 55 min 18 sec W., 260.51 feet, a 1" iron rod found in a small creek,

3) N. 43 deg 16 min 20 sec W., 116.32 feet, a 5/8" iron pin set in the remaining rubble of a destroyed concrete highway monument,

4) N. 36 deg 43 min 32 sec W., 293.15 feet, a concrete highway monument found, and

5) N. 31 deg 13 min 48 sec W., 712.10 feet to a 5/8" iron pin set beside an old fence corner post, for the southwest corner of this.

Exhibit A Page 1 of 4

THENCE N. 18 deg 52 min 21 sec E., crossing Nolan Creek at approximately 1527.00 feet, in all 4831.47 feet, along the east line of the Travenol Laboratories tract, also being the west line of this, to the point of beginning and containing 214.25 acres of land.

SAVE AND EXCEPT THE FOLLOWING TRACTS OF LAND:

SAVE AND EXCEPT:

BEING a 11.881 acre tract of land situated in the LEWIS WALKER SURVEY, Abstract No. 868, Bell County, Texas and being a part or portion of that certain 214.25 acre tract of land described in a Warranty Deed dated October 21, 2004 from Michael K. Gunter and wife, Nancy L. Gunter to Vernon W. Barge, III and wife Laura Barge and being of record in Volume 5516, Page 703, Official Public Records, Bell County, Texas and being more particularly described by metes and bounds as follows:

BEGINNING at 1/2" iron rod with cap stamped "RPLS 2475" found being an interior point in the said 214.25 acre tract and being the northwest corner of that certain 10.108 acre tract of land described in a Warranty Deed dated December 29, 2011 to Bradley D. Sheppard and wife, Holly J. Sheppard and being of record in Document No. 201100045420, Official Public Records of Bell County, Texas for corner;

THENCE departing the said 10.108 acre tract and over and across the said 214.25 acre tract the following seven (7) calls:

1) N. 18° 52' 21" E., at 1072.03 feet pass a ½" iron rod with cap stamped "RPLS 2475" set at the top of bank of Nolan Creek as evidenced on the ground and at 1103.75 feet in all to a point being in the centerline of the said Nolan Creek for corner;

2) N. 72° 04' 25" E., 2787 feet with the said centerline of Nolan Creek to a point for corner;

3) N. 69° 04' 18" E., 313.67 feet continuing with the said centerline of Nolan Creek to a point for corner;

4) S. 79° 04' 00" E., 48.62 feet continuing with the said centerline of Nolan Creek to a point for corner;

5) S. 19° 23' 38' W., departing the said centerline of Nolan Creek at 47.82 feet pass a %" iron rod with cap stamped "RPLS 2475" set at the top of bank of Nolan Creek as evidenced on the ground and at 465.92 feet in all to a %" iron rod with cap stamped "RPLS 2475" set for corner;

6) S. 53° 03' 09" E., 175.86 feet to a 1/2" iron rod with cap stamped "RPLS 2475" set for corner;

7) S. 19° 12' 38" W., 807.90 feet to a ½" iron rod with cap stamped "RPLS 2475" set being in the north boundary line of the aforementioned 10.108 acre tract for corner;

THENCE N. 71° 04' 35" W., 471.13 feet with the said north boundary line to the Point of BEGINNING and containing 11.881 acres of land.

SAVE AND EXCEPT:

BEING a 12.508 acre tract of land situated in the LEWIS WALKER SURVEY, Abstract No. 860, Bell County, Texas and being a part or portion of that certain 214.25 acre tract of land described in a Warranty Deed dated October 21, 2004 from Michael H. Gunter and wife, Nancy L. Gunter to Vernon W. Barge, III and wife Laura Barge and being of record in Volume 5516, Page 703, Official Public Records, Bell County, Texas and being more particularly described by metes and bounds as follows:

BEGINNING at a 1/2" iron rod with cap stamped "RPLS 2475" found being an interior point in the said 214.25 acre tract and the being the northeast corner of that certain 10.108 acre tract of land described in a Warranty Deed dated December 29, 2011 to Bradley D. Sheppard and wife, Holly J. Sheppard and being of record in Document No. 201100045420, Official Public Records of Bell County, Texas for corner;

THENCE N 71° 04' 35" W., 311.27 feet with the north boundary line of the said 10.108 acre tract to a ½" iron rod with cap stamped "RPLS 2475" set for corner;

1) N. 19°12' 38" E., 807.90 feet in all to a ¹/₂" iron rod with cap stamped "RPLS 2475" set for corner;

2) N. 53° 03' 09" W., 175.86 feet to a 1/2" iron rod with cap stamped "RPLS 2475" set for corner;

3) N. 19° 12' 38" E., at 418.10 feet pass a 1/2" iron rod with cap stamped "RPLS 2475" set at the top of bank of Nolan

Creek as evidenced on the ground and at 465.92 feet in all to a point being in the centerline of the said Nolan Creek for corner; 4) S. 79° 04' 00'' E., 240.82 feet with the said centerline of Nolan Creek to a point for corner;

5) S. 72° 14' 31" E., 91.67 feet continuing with the said centerline of Nolan Creek to a point for corner;

6) S. 69° 16' 08" E., 175.93 continuing with the said centerline of Nolan Creek to a point for corner;

7) S. 19° 12' 38" W., 1358.03 feet departing the said centerline of Nolan Creek to a ½" iron rod with cap stamped "RPLS 2475" set for corner;

N. 71° 04' 35" W., 27.04 feet to the Point of BEGINNING and containing 12.508 acres of land.

Exhibit "A"

Page 2 of 4

CKM.

SAVE AND EXCEPT:

BEING a 10.108 acre tract of land situated in the LEWIS WALKER SURVEY, Abstract No. 860, Bell County, Texas and being a part or portion of that certain 214.25 acre tract of land described in a Warranty Deed dated October 21, 2004 from Michael K. Gunter and wife, Nancy L. Gunter to Vernon W. Barge, III and wife Laura Barge and being of record in Volume 5516, Page 703, Official Public Records, Bell County, Texas and being more particularly described by metes and bounds as follows:

COMMENCING from point found in the north right of way line of F. M. Highway 93 being the southwest corner of said 214.25 acre tract (calls 5/8" iron rod set at fence post); THENCE S 31° 13' 48" E., 65.17 feet with the south boundary line of said 214.25 acre tract and the said north right-of-way line to a point for the POINT OF BEGINNING;

THENCE departing said right-of-way line over and across said 214.25 acre tract the following five (5) calls:

- 1) N. 18° 52' 21" E., 360.02 feet to a point for corner;
- S. 71° 04' 35" E., 782.40 feet to a point for corner;
- 3) S. 19° 12' 38" W., 454.38 feet to a point for corner;
- 4) S. 83° 54' 46" W., 187.62 feet to a point for corner;

5) S. 44° 04' 42" W., 266.06 feet to a point being in said north right-of-way line and being in the said south boundary line of said 214.25 acre tract (calls concrete highway monument) for corner;

THENCE N. 31° 13' 48" W., 646.93 feet with the said north right-of-way line and the said south boundary line to the POINT OF BEGINNING and containing 10.108 acres of land.

SAVE AND EXCEPT:

BEING a 10.108 acre tract of land situated in the LEWIS WALKER SURVEY, Abstract No. 860, Bell County, Texas and being a part or portion of that certain 214.25 acre tract of land described in a Warranty Deed dated October 21, 2004 from Michael K. Gunter and wife, Nancy L. Gunter to Vernon W. Barge, III and wife Laura Barge and being of record in Volume 5516, Page 703, Official Public Records, Bell County, Texas and being more particularly described by metes and bounds as follows:

COMMENCING from point found in the north right of way line of F. M. Highway 93 being the southeast corner of said 214.25 acre tract (calls 1" iron rod) and being the southwest corner of that certain 36.324 acre tract of land referenced in a Affidavit of Facts Concerning the identity of Heirs dated September 24, 2011 and being of record in Document No. 201100033559, Official Public Records, Bell County, Texas; THENCE N 57° 08' 46" W., 51.45 feet departing the said 36.324 acre tract and with the south boundary line of said 214.25 acre tract and the said north right-of-way line for the POINT OF BEGINNING;

THENCE continuing with the said south boundary line and the said right-of-way line the following four (4) calls:

- 1) N. 57° 08' 46" W., 30.97 feet to a point for corner;
- N. 50° 56' 19" W., 260.51 feet to a point for corner;
- 3) N. 43° 16' 20" W., 118.32 feet to a point for corner;

4) N. 36° 43' 32" W., 293.15 feet to a point being the southeast corner of that certain 10.108 acre tract of land described in a Warranty Deed dated December 29, 2011 to Bradley D. Sheppard and wife, Holly J. Sheppard and being of record in Document No. 201100045420, Official Public Records of Bell County, Texas for corner;

THENCE departing the said south boundary line and the said north right-of-way line and with the east boundary line of the said 10.108 acre tract and over and across the said 214.25 acre tract the following three (3) calls:

- N. 44° 04' 42" E., 266.06 feet to a point for corner;
- 2) N. 83° 54' 46" E., 187.62 feet to a point for corner;

3) N. 19° 12' 38" E., 454.38 feet to a point being the northeast corner of the said 10.108 acre tract for corner;

THENCE departing the said 10.108 acre tract and continuing over and across the said 214.25 acre tract the following two (2) calls:

1) S. 71° 04' 35" E., 341.40 feet to a point for corner;

2) S. 19° 12' 38" W., 1092.29 feet to the Point of BEGINNING and containing 10.108 acres of land.

Exhibit "A" Page 3 of 4

SAVE AND EXCEPT:

BEING a 12.417 acre tract of land situated in the LEWIS WALKER SURVEY, Abstract No. 860, Bell County, Texas and being a part or portion of that certain 214.25 acre tract of land described in a Warranty Deed dated October 21, 2004 from Michael K. Gunter and wife, Nancy L. Gunter to Vernon W. Barge, III and wife Laura Barge and being of record in Volume 5516, Page 703, Official Public Records, Bell County, Texas and being more particularly described by metes and bounds as follows:

BEGINNING at a ¹/₂" iron rod with cap stamped "RPLS 2475" set in the north right of way line of F. M. Highway 93 being the southeast corner of said 214.25 acre tract (calls 1" iron rod) and being the southwest corner of that certain 36.324 acre tract of land referenced in a Affidavit of Facts Concerning the Identity of Heirs dated September 24, 2011 and being of record in Document No. 201100033559, Official Public Records, Bell County, Texas for corner;

THENCE N 57° 08' 46" W., 51.45 feet departing the said 36.324 acre tract and with the south boundary line of said 214.25 acre tract and the said north right-of-way line to a ½" iron rod with cap stamped "RPLS 2475" set for corner;

THENCE departing the said south boundary line and the said right-of-way line and over and across the said 214.25 acre tract the following five (5) calls:

1) N. 19° 12' 38" E., 1092.29 feet to a 1/2" iron rod with cap stamped "RPLS 2475" set for corner;

N. 71° 04' 35" W., 314.36 feet to a ½" iron rod with cap stamped "RPLS 2475" set for corner;

3) N. 19° 12' 38" E., 1358.03 feet to a point being in the centerline of Nolan Creek for corner;

4) S. 69° 16' 08" E., 163.42 feet with the centerline of said Nolan Creek to a point for corner;

5) S. 50° 57' 45" E., 213.66 feet continuing with the said centerline of Nolan Creek to a point being an ell corner in the east boundary line of the said 214.25 acre tract and being the northwest corner of the aforementioned 36.324 acre tract for corner;

THENCE S. 19° 12' 38" W., 2384.07 feet with the said east boundary line and with the west boundary line of the said 36.324 acre tract to the Point of BEGINNING and containing 12.417 acres of land.

Exhibit "A" Page 4 of 4

**** Electronically Filed Document ****

Bell County, Tx Shelley Coston County Clerk

Document Number: 2018-36166 Recorded As : ERX-RECORDINGS

Recorded On:	August 27, 2018	
Recorded At:	01:35:49 pm	
Number of Pages:	8	
Book-VI/Pg:	Bk-OR VI-10574 Pg-864	
Recording Fee:	\$35.00	

Parties:

Direct- BARGE VERNON W III Indirect- DICKSON CHESTER E

Receipt Number: 345726 Processed By: Mayte Ramirez

(Parties listed above are for Clerks reference only)

******* THIS PAGE IS PART OF THE INSTRUMENT ***********

Any provision herein which restricts the Sale, Rental or use of the described REAL PROPERTY because of color or race is invalid and unenforceable under federal law.



I hereby certify that this instrument was filed on the date and time stamped hereon and was duly recorded in the Real Property Records in Bell County, Texas

Shelley Coston Bell County Clerk

Duelling Coston

AFTER RECORDING RETURN TO: CENTRALAND TITLE COMPANY Post Office Box 2125 Temple, Texas 76503-2125

NOTICE OF CONFIDENTIALITY RIGHTS: IF YOU ARE A NATURAL PERSON, YOU MAY REMOVE OR STRIKE ANY OR ALL OF THE FOLLOWING INFORMATION FROM ANY INSTRUMENT THAT TRANSFERS AN INTEREST IN REAL PROPERTY BEFORE IT IS FILED FOR RECORD IN THE PUBLIC RECORDS: YOUR SOCIAL SECURITY NUMBER OR YOUR DRIVER'S LICENSE NUMBER.

SPECIAL WARRANTY DEED

Effective Date: AUGUST 2018

Grantor (whether one or more): JAKE HERNDON, Trust Officer of EXTRACO BANKS, N.A., Custodian of MARK MAHLER ROTH IRA

Grantor's Mailing Address (including county):

353 Claremont Drive; Belton, Texas 76513 (Bell County)

Grantee (whether one or more): CHESTER E. DICKSON and LINDA DIANE DICKSON

Grantee's Mailing Address (including county):

lest Riverce ston, Texas

Consideration: TEN AND NO/100 DOLLARS (\$10.00) and other valuable consideration paid to Grantor by Grantee and for which no lien, either express or implied, is retained.

Property (including any improvements): Being a tract of land being more particularly described by metes and bounds in field notes in Exhibit "A" attached hereto and incorporated herein;

together with, without covenant or warranty express or implied (whether under Section 5.023 of the Texas Property Code or otherwise) all right, title and interest, if any, of Grantor as owner of the Property, but not as owner of any other property, in and to, (i) any and all appurtenances belonging or appertaining thereto; (ii) any and all improvements located thereon; (iii) any and all appurtenant easements or rights of way affecting said real property and any of Grantor's rights to use same; (iv) any and all rights of ingress and egress to and from said real property

SPECIAL WARRANTY DEED

005600 / 56428 / GF#C1881829

CentraLand II

 $\frac{1}{2}$

and any of Grantor's rights to use same; (v) any and all mineral rights and interests of Grantor relating to said real property (present or reversionary); and (vi) any and all rights to the present or future use of wastewater, wastewater capacity, drainage, water or other utility facilities to the extent same pertain to or benefit said real property or the improvements located thereon, including without limitation, all reservations of or commitments or letters covering any such use in the future, whether now owned or hereafter acquired; (vii) any and all rights and interests of Grantor in and to any leases covering all or any portion of said real property; and (viii) all right, title, and interest of Grantor, if any, in and to (a) any and all roads, streets, alleys and ways (open or proposed) affecting, crossing, fronting or bounding said real property, including any awards made or to be made relating thereto including, without limitation, any unpaid awards or damages payable by reason of damages thereto or by reason of a widening of or changing of the grade with respect to same, (b) any and all strips, gores or pieces of property abutting, bounding or which are adjacent or contiguous to said real property and (d) any and all reversionary interests in and to said real property (said real property together with any and all of the related improvements, appurtenances, rights and interests referenced in items (i) through (viii) above are herein collectively referred to as the "Property").

Reservations from and Exceptions to Conveyance and Warranty: *Exceptions*: Liens described as part of the Consideration and any other liens described in this deed as being either assumed or subject to which title is taken, if any; validly existing easements, rights-of-way, and prescriptive rights, whether of record or not; all presently recorded and validly existing restrictions, reservations, covenants, conditions, oil and gas leases, mineral interests, and water interests outstanding in persons other than Grantor, and other instruments, other than conveyances of the surface fee estate, that affect the Property; all zoning laws, regulations and ordinances of applicable governmental authorities; any discrepancies, conflicts or shortages in area or boundary lines; any encroachments or overlapping of improvements; all rights, obligations and other matters emanating from and existing by reason of the creation, establishment, maintenance and operation of any County Water Improvement District, Municipal Utility District or similar governmental or quasi-governmental agency; taxes for the year 2018, the payment of which Grantee assumes; existing building and zoning ordinances and environmental regulations; and rights of parties in possession.

Grantor, for the Consideration and subject to the Reservations from and Exceptions to Conveyance and Warranty, grants, sells, and conveys to Grantee the Property, together with all and singular the rights and appurtenances thereto in any wise belonging, to have and hold it to Grantee, Grantee's heirs, executors, administrators, successors, or assigns forever. Grantor binds Grantor and Grantor's heirs, executors, administrators, and successors to warrant and forever defend all and singular the Property to Grantee and Grantee's heirs, executors, administrators, successors, and assigns, against every person whomsoever lawfully claiming or to claim the same or any part thereof, except as to the Reservations from and Exceptions to Conveyance and Warranty, when the claim is by, through, or under Grantor but not otherwise.

When the context requires, singular nouns and pronouns include the plural.

This deed is executed by a party as of the date of his/her/its respective Acknowledgment but to be effective as of the Effective Date.

By acceptance of this deed, Grantor and Grantee acknowledge that Baird, Crews, Schiller & Whitaker, P.C. ("BCSW") (1) has not ordered or examined title to the Property, (2) has made no other independent investigation of the title to the Property but has prepared this deed based on information and documents furnished to BCSW, and (3) makes no representation or warranty, express or implied, regarding the Property or the validity or quality of its jitle.

An

JAKE HERNDON, Trust Officer of EXTRACO BANKS, N.A., Custodian of MARK MAHLER ROTH IRA

SPECIAL WARRANTY DEED

005600 / 56428 / GF#C1881829

ACKNOWLEDGMENT

STATE OF TEXAS COUNTY OF BELL

This instrument was acknowledged before me on AUGUST ______, 2018, by JAKE HERNDON, in his capacity as Trust Officer of EXTRACO BANKS, N.A., in its capacity as Custodian of MARK MAHLER ROTH IRA.

CATHY S. THOMAS	Cash momes.	
Antary Public, State of Texas Expires OCTOBER 22, 2019 1.D.# 3786406	NOTARY PUBLIC	


READ AND APPROVED:

MARK MAHLER

ACKNOWLEDGMENT

STATE OF TEXAS COUNTY OF BELL

This instrument was acknowledged before me on AUGUST, 2018, by MARK MAHLER.



NOTARY PUBLIC

PREPARED IN THE LAW OFFICE OF: BAIRD, CREWS, SCHILLER & WHITAKER, P.C. ATTN: JULI A. BRYAN / pls 15 North Main Street Temple, Texas 76501 www.bcswlaw.com

SPECIAL WARRANTY DEED

005600 / 56428 / GF#C1881829

FIELD NOTES for a 71.00 acre tract of land in Bell County, Texas, being part of the Lewis Walker Survey, Abstract No. 860, and the land herein described being part of that certain land described as six (6) tracts in a deed to H. O. York and wife, Maggie York, of record in Volume 597, Page 335, Deed Records of Bell County, Texas (D.R.B.C.T.), and being more particularly described as follows:

南。

.4+1

बे. हेत गद्द र

BEGINNING at a 1" iron pipe found on the south right-of-way line of the G.C. & S.F. Railroad (100' R.O.W.) at the most northerly northeast corner of a called 214.25 acre tract conveyed to Vernon W. Barge, III, and wife, Laura Barge, of record in Volume 5516, Page 703, Official Public Records of Real Property, Bell County, Texas (O.P.R.R.P.B.C.T.), for the northwest corner of this tract;

THENCE S. 86° 29' 01" E., 1970.32 feet, with the south right-of-way line of said G.C. & S.F. Railroad, to a 1/2" iron rod with cap stamped "M&A" set at the northwest corner of a called 753.06 acre tract conveyed to Chester E. Dickson and wife, Linda, Dianne Dickson, of record in Volume 2867, Page 579, O.P.R.R.P.B.C.T., for the northeast corner of this tract;

THENCE S. 16° 07' 51" W., 1820.59 feet, with the west line of said 753.06 acre tract, to a 1/2" iron rod with cap stamped "M&A" set for the southeast corner of this tract;

THENCE N. 73° 52' 09" W, 1931.24 feet, over and across said York tracts, to a 1/2" iron rod with cap stamped "M&A" set on the east line of said 214.25 acre tract, for the southwest corner of this tract;

THENCE N. 16° 28' 48" E., 1390.33 feet, with the northerly east line of said 214.25 acre tract, to the POINT OF BEGINNING containing 71.00 acres of land.

Exhibit "A" Page 1 of 1

**** Electronically Filed Document ****

Bell County, Tx Shelley Coston County Clerk

Document Number: 2018-36190 Recorded As : ERX-RECORDINGS

Recorded On:	August 27, 2018	
Recorded At:	02:31:40 pm	
Number of Pages:	5	
Book-VI/Pg:	Bk-OR VI-10575 Pg-98	
Recording Fee:	\$23.00	

Parties:

Direct- HERNDON JAKE TRUSTEE Indirect- DICKSON CHESTER E

Receipt Number: Processed By: 345743 Mayte Ramirez

(Parties listed above are for Clerks reference only)

************ THIS PAGE IS PART OF THE INSTRUMENT ***********

Any provision herein which restricts the Sale, Rental or use of the described REAL PROPERTY because of color or race is invalid and unenforceable under federal law.



I hereby certify that this instrument was filed on the date and time stamped hereon and was duly recorded in the Real Property Records in Bell County, Texas

Shelley Coston Bell County Clerk

Dully Coston

After Recording, Return To: Centraland Title Company P.O. Box 2125 Temple, Texas 76503

NOTICE OF CONFIDENTIALITY RIGHTS: IF YOU ARE A NATURAL PERSON, YOU MAY REMOVE OR STRIKE ANY OR ALL OF THE FOLLOWING INFORMATION FROM ANY INSTRUMENT THAT TRANSFERS AN INTEREST IN REAL PROPERTY BEFORE IT IS FILED FOR RECORD IN THE PUBLIC RECORDS: YOUR SOCIAL SECURITY NUMBER OR YOUR DRIVER'S LICENSE NUMBER.

GENERAL WARRANTY DEED

Effective Date:

October <u>24</u>, 2018

Grantors:

Grantors' Mailing Addresses:

Grantee:

Grantee's Mailing Addresses:

Tri-Cru Ventures, L.L.C., a Texas limited liability company

Tri Cru Ventures, L.L.C. 7446 Honeysuckle Drive Temple, Texas 76502 (Bell County)

Chester E. Dickson and Linda Diane Dickson

Chester E. Dickson and Linda Diane Dickson

IVERCREG TexAS7 County)

Consideration: TEN AND NO/100 DOLLARS (\$10.00) and other good and valuable consideration paid to Grantor by Grantee, and for which no lien, either express or implied, is retained.

Property: Being a 99.714 acre tract of land situated in the Christopher Cruise Survey, Abstract No. 166, Bell County, Texas and in the Lewis Walker Survey, Abstract No. 860, Bell County, Texas and being more particularly described in Exhibit "A" attached hereto and incorporated herein for all purposes.

Reservations from Conveyance: None

Exceptions to Conveyance and Warranty: Liens described as part of the Consideration and any other liens described in this deed as being either assumed or subject to which title is taken, if any; all easements, rights-of-way, restrictions, reservations, covenants, conditions, oil and gas leases, mineral interests, and water interests outstanding in persons other than Grantor, and other instruments, other than conveyances of the surface fee estate, that affect the Property, but only to the extent that any of the foregoing are validly existing and shown of record in the hereinabove mentioned county and state; any discrepancies, conflicts, or shortages in area or boundary lines; any encroachments or protrusions or overlapping of improvements; all zoning laws, regulations and ordinances of applicable governmental authorities, but only to the extent that they are still in effect and relate to the Property; taxes for the current year, which Grantee assumes and agrees to pay.

005600/56428 GF#C1882005

CentraLand Title Company Document, File #

Grantor, for the Consideration and subject to the Reservations from Conveyance and Exceptions to Conveyance and Warranty, grants, sells, and conveys to Grantee the Property, together with all and singular the rights and appurtenances thereto in any way belonging, to have and to hold it to Grantee and Grantee's heirs, successors, and assigns forever. Grantor binds Grantor and Grantor's heirs and successors to warrant and forever defend all and singular the Property to Grantee and Grantee's heirs, successors, and assigns against every person whomsoever lawfully claiming or to claim the same or any part thereof, except as to the Reservations from Conveyance and Exceptions to Conveyance and Warranty.

When the context requires, singular nouns and pronouns include the plural. Grantor includes Grantor's heirs, successors, and assignees, and Grantee includes Grantee's heirs, successors, and assignees.

By acceptance of this deed, Grantor and Grantee acknowledge that Baird, Crews, Schiller & Whitaker, P.C. ("BCSW") (1) has not ordered or examined title to the Property, (2) has made no other independent investigation of the title to the Property but has prepared this deed based on information and documents furnished to BCSW, and (3) makes no representation or warranty, express or implied, regarding the Property or the validity or quality of its title.

This deed is executed by a party as of the date of his/her/its respective Acknowledgment, but to be effective as of the Effective Date.

Tri-Cru Ventures, LLC, A Texas limited liability company Bv:

Emilio Perales, Manager

(Acknowledgment)

STATE OF COUNTY OF

This instrument was acknowledged before me on October 27/2, 2018, by Emilio Perales in his capacity as Manager of Tri-Cru Ventures, LLC, a Texas limited liability company, on behalf of said limited liability company.

Notary Public, State of A. BAILEY Notary Public, State of Texas Expires NOVEMBER 16, 2019 I.D.# 10519110 01010

Prepared in the law offices of: Baird, Crews, Schiller & Whitaker, P.C. Attn: JULI A. BRYAN / sag 15 North Main Street Temple, Texas 76501 www.bcswlaw.com

005600/56428 GF#C1882005

BEING a 99.714 acre tract of land situated in the CHRISTOPHER CRUISE SURVEY, ABSTRACT No. 166, Bell County, Texas and in the LEWIS WALKER SURVEY, ABSTRACT No. 860, Bell County, Texas and being a part or portion of that certain 74.899 acre tract of land described in a Warranty Deed dated October 10, 2017 from Juanita C. Smith etal to Tri-Cru Ventures, LLC and being of record in Document No. 2017-00043275, Official Public Records of Bell County, Texas and being all of that certain 12.928 acre tract of land described in a Deed from William Murphy Talley and wife, Elizabeth J. Talley to Tri-Cru Ventures, LLC and being of record in Document No. 2017-00043258, Official Public Records of Bell County, Texas and being all of that certain 13.97 acre tract of land described in a Warranty Deed with Vendor's Lien dated June 23, 2017 from Cody Wayne Sulak and wife, Jaqueline Jorgette Sulak to Tri-Cru Ventures, LLC and being of record in Document No. 2017-00026600, Official Public Records of Bell County, Texas and being more particularly described by metes and bounds as follows:

BEGINNING at a 1" iron pipe found being the southwest corner of the said 74.899 acre tract and being the northwest corner of the said 13.97 acre tract and being the northeast corner of that certain 18.594 acre tract of land described in a Warranty Deed dated November 29, 1994 to George Dishon and wife, Stacie Dishon and being of record in Volume 3244, Page 322, Official Public Records of Bell County, Texas and being the southeast corner of those certain lands described in a Special Warranty Deed with Vendor's Lien dated June 12, 2003 from David R. Beevers, Ron's One Stop, David Beevers, Trustee of the David Beevers Heritage Trust, and Michael Beevers, Trustee of the Michael Beevers Heritage Trust to Michael L. Beevers and wife, Tammy Beevers and being of record in Volume 5040, Page 425, Official Public Records of Bell County, Texas for corner;

THENCE N. 17° 32' 22" E., 935.38 feet departing the said 13.97 acre tract and the said 18.594 acre tract and with the west boundary line of the said 74.899 acre tract and with the east boundary line of the said Beevers lands to a 1/2" iron rod with cap stamped "RPLS 2475" set being the southwest corner of that certain 2.683 acre tract of land described in a Gift Warranty Deed dated January 1, 1998 from Juanita Causey Smith to Terry Leahy Smith Williamson and being of record in Volume 3730, Page 115, Official Public Records of Bell County, Texas for corner;

THENCE departing the said Beevers lands and continuing with the west boundary line of the said 74.899 acre tract and with the south, east and north boundary lines of the said 2.683 acre tract the following three (3) calls:

- 1) S. 73° 02' 16" E., 366.15 feet (calls N. 70° 13' W., 365.27 feet) to a 1/2" iron rod found being the southeast corner of the said 2.683 acre tract for corner;
- 2) N. 16° 57' 44" E., 320.00 feet (calls S. 19° 47' W., 320 feet) to a 1/2" iron rod found being the northeast corner of the said 2.683 acre tract for corner;
- 3) N. 73° 02' 16" W., 365.27 feet (calls S. 70° 13' W., 365.27 feet) to a 1/2" iron rod with cap stamped "RPLS 2475" set being the northwest corner of the said 2.683 acre tract and being an exterior ell corner of the said 74.899 acre tract and being in the east boundary line of that certain 10.997 acre tract of land described in a Warranty Deed with Vendor's Lien dated April 9, 1987 from Interfirst Bank Temple, N. A., as Trustee and Guardian of the Estate of Ben Gray Kendall to Dennis Lofton and wife, Rachel S. Lofton and being of record in Volume 2291, Page 521, Official Public Records of Bell County, Texas for corner;

THENCE N. 16° 57' 44" E., 667.54 feet departing the said 2.683 acre tract and continuing with the west boundary line of the said 74.899 acre tract and with the evidenced east boundary line of the said 10.997 acre tract to a 3/8" iron rod found being the most westerly northwest corner of the said 74.899 acre tract and being the southwest corner of that certain 2.75 acre tract of land described in a Warranty Deed with Vendor's Lien dated April 21, 2003 from Robert D. Babcock and wife, Thach T. Bell County, Texas for corner;

THENCE S. 73° 11' 06" E., 304.83 feet departing the said 10.997 acre tract and with the south boundary line of the said 2.75 acre tract (calls N. 71° 00' 00" W., 304.73 feet) and with a northerly boundary line of the said 74.899 acre tract to a 3/8" iron rod found being the southeast corner of the said 2.75 acre tract and being the southwest corner of that certain 0.402 acre tract (Rabitite D) does in the said 10.997 acre tract and being the southwest corner of that certain 0.402 acre tract tract and being the southwest corner of the said 2.75 acre tract and being the southwest corner of the said 0.402 acre tract tract and being the southwest corner of the said 0.402 acre tract tract tract and being the southwest corner of the said 0.402 acre tract tract tract and being the southwest corner of the said 0.402 acre tract tract tract and being the southwest corner of the said 0.402 acre tract tract

(Exhibit B) described in a Easement Agreement for Access from Juanita C. Smith; Stacey Leahy Williamson; Robyn Leahy Brooks; Clint Smith; Dorci Cotton and Terry Lynn Malina to Shawn Jones and April Jones and being of record in Document No. 2017-00006529, Official Public Records of Bell County, Texas for corner;

THENCE S. 72° 29' 46" E., 49.73 feet departing the said 2.75 acre tract and with the south boundary line of the said 0.402 acre tract (calls N. 71° 00' 00" W., 50.04 feet) and continuing with the northerly boundary line of the said 74.899 acre tract to a 3/8" iron rod found being the southeast corner of the said 0.402 acre tract for corner;

THENCE N. 19° 13' 08" E., 300.42 feet with the east boundary line of the said 0.402 acre tract (calls S. 21° 19' 40" W., 350.46 feet) and with a westerly boundary line of the said 74.899 acre tract to a 3/8" iron rod found being the southwest corner of that certain 0.436 acre tract of land (Exhibit C) described in said Document No. 2017-00006529, Official Public Records of Bell County, Texas for corner;

THENCE S, 73° 13' 05" E., 380.18 feet departing the said 0.402 acre tract and with the south boundary line of the said 0.436 acre tract (calls N. 71° 09' 41" W., 379.27 feet) and continuing with the northerly boundary line of the said 74.899 acre tract to a 1/2" iron rod with cap stamped "RPLS 2475" set being the evidenced southeast corner of the said 0.436 acre tract for

THENCE N. 19° 46' 55" E., 50.12 feet with the east boundary line of the said 0.436 acre tract (calls S. 22° 48' 20" W., 50.12 feet) with a westerly boundary line of the said 74.899 acre tract to a 3/8" iron rod found being the northeast corner of the said 0.436 acre tract and being the southeast corner of that certain 2.711 acre tract of land described in a Warranty Deed with Vendor's Lien retained in Favor of a Third Party dated September 26, 2001 from Carriage House Homes, Inc., a corporation to Edward J. Young and wife, Virginia Young and being of record in Volume 4495, Page 779, Official Public Records of Bell

THENCE departing the said 0.436 acre tract and with the east boundary line of the said 2.711 acre tract and with the west boundary line of the said Parcel No. 468076 and continuing with west boundary line of the said 74.899 acre tract the following

- 1) N. 24° 28' 53" E., 4.24 feet (calls S. 29° 10' 06" W., 3.40 feet) to a 1/2" iron rod with cap stamped "RPLS 2475" set
- 2) N. 16° 49' 04" E., 248.48 feet (calls S. 19° 37' 21" W., 248.48 feet) to a 1/2" iron rod found being the northeast corner of the said 2.711 acre tract and being in the south right-of-way line of Farm-to-Market Highway No. 439 (a publicly maintained roadway) as occupied and evidenced on the ground and being a northwesterly corner of the said 74.899

THENCE S. 70° 42' 12" E., 60.94 feet departing the said 2.711 acre tract and with the north boundary line of the said 74.899 acre tract and with the said south right-of-way line to a 1/2" iron rod found being a northeasterly corner of the said 74.899 acre tract and being the northwest corner of that certain 1.33 acre tract of land described in a General Warranty Deed with Vendor's Lien dated August 1, 2016 from Tucker J. Reuber and Christie E. Reuber to Charney Thomas and being of record in Document No. 2016-00030687, Official Public Records of Bell County, Texas for corner;

THENCE S. 17° 01' 40" W., 366.88 feet departing the said south right-of-way line and with the west boundary line of the said 1.33 acre tract (calls N. 19° 15' 33" E., 366.96 feet) and with an east boundary line of the said 74.899 acre to a 1/2" iron rod found being the southwest corner of the said 1.33 acre tract for corner;

THENCE S. 70° 45' 48" E., 158.38 feet with the south boundary line of the said 1.33 acre tract (calls N. 68° 27' 26" W., 158.45 feet) and with the north boundary line of the said 74.899 acre tract to a 1/2" iron rod found being the southeast corner

THENCE S. 71° 49' 44" E., 257.04 feet departing the said 1.33 acre tract and the said north boundary line and over and across the said 74.899 acre tract to a 1/2" iron pipe found being an interior ell corner of the said 74.899 acre tract and being the southwest corner of that certain 1.550 acre tract of land described in a Warranty Deed with Vendor's Lien dated April 27, 1987 from Frank Leahy Smith and wife, Vicki L. Smith to William Stringer and wife, Lorraine E. Stringer and being of record in Volume 2293, Page 323, Official Public Records of Bell County, Texas for corner;

THENCE S. 71° 48' 17" E., 328.98 feet with the south boundary line of the said 1.550 acre tract

(calls N. 69° 16' 57" W., 187.22 feet) and continuing with the south boundary line of that certain tract of land referenced in a Special Warranty Deed dated April 26, 2016 from Jennyfer Marie Rodriguez-Murray to Jorge Rafael Rodriguez-Suris and being of record in Document No. 2016-00019761, Official Public Records of Bell County, Texas (makes no call) and with the north boundary line of the said 74.899 acre tract to a fence corner post found being the occupied southeast corner of the said Rodriguez-Suris tract and being the occupied and evidenced northeast corner of the said 74.899 acre tract and being in the

west boundary line of an access easement described in a Warranty Deed with Vendor's Lien dated July 13, 1995 from Bobby L. Buckner and wife, Brenda Gail Buckner to Gerardo Araiza and wife, Galdina Araiza and being of record in Volume 3334, Page 590, Official Public Records of Bell County, Texas for corner;

THENCE S. 16° 20' 20" W., 2052.97 feet departing the said Rodriguez-Suris tract and with the west boundary line of the said access easement and continuing with the west boundary line of that certain 62.77 acre tract of land described in a Assumption Warranty Deed dated December 18, 2013 from Carothers Properties, Ltd., a Texas limited partnership to JT Carothers Holdings, LLC, a Texas limited liability company and being of record in Document No. 2013-00053964, Official Public Records of Bell County, Texas (calls N. 16° 29' 58" E., 1673.40 feet) and with the east boundary line of the said 74.899 acre tract to a fence corner post found being the occupied and evidenced southwest corner of the said 62.77 acre tract and being the occupied and evidenced southeast corner of the said 74.899 acre tract and being in the occupied and evidenced north boundary line of that certain 20.21 acre tract of land described in a General Warranty Deed dated November 29, 2004 from Vernon M. Hicks and Juanita B. Hicks, Individually and as Trustees of The Vernon M. Hicks and Juanita B. Hicks Revocable Living Trust Agreement to Douglas G. Franks and Melisa K. Franks and being of record in Volume 5546, Page 861, Official Public Records of Bell County, Texas for corner;

THENCE N. 78° 39' 10" W., 439.10 feet departing the said 62.77 acre tract and with the south boundary line of the said 74.899 acre tract as occupied and evidenced on the ground and with the north boundary line of the said 20.21 acre tract to a 1/2" iron rod found being the occupied northwest corner of the said 20.21 acre tract and being the northeast corner of the said 20.21 acre tract and being the northeast corner of the said 12.928 acre tract and being an angle point in the south boundary line of the said 74.899 acre tract for corner;

THENCE departing the said 74.899 acre tract and with the east boundary line of the said 12.928 acre tract and with the west boundary line of the said 20.21 acre tract as fenced and evidenced on the ground the following two (2) calls:

- 1) S. 16° 13' 45" W., 419.73 feet to a fence post found for corner;
- 2) S. 16° 06' 24" W., 10.18 feet to a 1/2" iron rod with cap stamped "RPLS 2475" found being the northeast corner of that certain remainder 35.07 acre tract of land described in a Warranty Deed with Vendor's Lien dated April 7, 1985 from Frank L. Smith and wife, Vicki L. Smith to William Murphy Talley and wife, Elizabeth J. Talley and being of record in Volume 2053, Page 505, Deed Records of Bell County Texas for corner;

THENCE departing the said 20.21 acre tract and with the south and east boundary lines of the said 12.928 acre tract and with the north and west boundary lines of the said remainder 35.07 acre tract the following three (3) calls:

- 1) N. 73° 46' 15" W., 454.73 feet to a 1/2" iron rod with cap stamped "RPLS 2475" found for corner;
- 2) S. 14° 13' 07" W., 371.42 feet to a 1/2" iron rod with cap stamped "RPLS 2475" found for corner;
- 3) S. 01° 35' 47" E., 531.94 feet to a 1/2" iron rod with cap stamped "RPLS 2475" found being the southeast corner of the said 12.928 acre tract and being the southwest corner of the said remainder 35.07 acre tract and being in the north right-of-way line of Sparta Road (a publicly maintained roadway) as occupied and evidenced on the ground for corner;

THENCE departing the said remainder 35.07 acre tract and with the south boundary line of the said 12.928 acre tract and the said north right-of-way line the following three (3) calls:

- 1) N. 68° 53' 37" W., 4.28 feet to a fence post found for corner;
- 2) N. 73° 52' 45" W., 236.31 feet to a fence post found for corner;
- 3) N. 80° 27' 08" W., 141.09 feet to a 5/8" iron rod with cap, stamped "ACS" found being the southeast corner of the said 13.97 acre tract for corner;

THENCE departing the said 12.928 acre tract and with the south boundary line of the said 13.97 acre tract and continuing with the said north right-of-way line the following four (4) calls:

- 1) N. 80° 28' 34" W., 117.57 feet to a 5/8" iron rod with cap stamped "ACS" found for corner;
- 2) N. 79° 18' 30" W., 96.32 feet to a 5/8" iron rod with cap stamped "ACS" found for corner;

3) N. 76° 04' 49" W., 148.81 feet to a 5/8" iron rod with cap stamped "ACS" found for corner;

4) N. 71° 49' 49" W., 156.89 feet to a 5/8" iron rod with cap stamped "ACS" found being the southwest corner of the said 13.97 acre tract and being the southeast corner of the aforementioned 18.594 acre tract for corner;

THENCE N. 17° 26' 41" E., 1319.36 feet departing the said north right-of-way line and with the west boundary line of the said 13.97 acre tract and with the east boundary line of the said 18.594 acre tract to the Point of BEGINNING and containing 99.714 acres of land.

**** Electronically Filed Document ****

Bell County, Tx Shelley Coston County Clerk

Document Number: 2018-44877 Recorded As : ERX-RECORDINGS

Recorded On:	October 25, 2018
Recorded At:	02:58:56 pm
Number of Pages:	7
Book-VI/Pg:	Bk-OR VI-10637 Pg-516
Recording Fee:	\$31.00

Parties:

Direct- TRI CRU VENTURES LLC Indirect- DICKSON CHESTER E

Receipt Number: Processed By: 351266 Monica Daye

(Parties listed above are for Clerks reference only)

*********** THIS PAGE IS PART OF THE INSTRUMENT ***********

Any provision herein which restricts the Sale, Rental or use of the described REAL PROPERTY because of color or race is invalid and unenforceable under federal law.



I hereby certify that this instrument was filed on the date and time stamped hereon and was duly recorded in the Real Property Records in Bell County, Texas

Shelley Coston Bell County Clerk

Dulling Coston

- n 13

NOTICE OF CONFIDENTIALITY RIGHTS: IF YOU ARE A NATURAL PERSON, YOU MAY REMOVE OR STRIKE ANY OR ALL OF THE FOLLOWING INFORMATION FROM ANY INSTRUMENT THAT TRANSFERS AN INTEREST IN REAL PROPERTY BEFORE IT IS FILED FOR RECORD IN THE PUBLIC RECORDS: YOUR SOCIAL SECURITY NUMBER OR YOUR DRIVER'S LICENSE NUMBER.

WARRANTY DEED

Date:

Grantor:

GENOVEFA BELL, a single person

Grantor's Mailing Address (including county):

14216 W. Sable A. to West AZ 85375 MARICOPA County

Grantee: CHES

CHESTER E. DICKSON and wife, DIANE M. DICKSON

Grantee's Mailing Address (including county):

Rivercrest

Consideration:

TEN AND NO/100 DOLLARS (\$10.00) AND OTHER VALUABLE CONSIDERATION, NO LIEN HAVING BEEN RETAINED, EITHER EXPRESS OR IMPLIED.

Property (Including any improvements):

Lot Seven (7), in Block One (1) of SPARTA OAKS DEVELOPMENT ADDITION, in Bell County, Texas, according to the plat of record in Cabinet A, Slide 289-D, Plat Records of Bell County, Texas.

Reservations from and Exceptions to Conveyance and Warranty:

This conveyance is subject to the easements, rights-of-way, and prescriptive rights, whether of record or not; all presently recorded restrictions, reservations, covenants, conditions, oil and gas

2010 BIRD CREEK DRIVE, SUITE 102 TEMPLE, TEXAS 76502 1

DOCUMENT ATTACHED IS A TRUE AND CORRECT COPY OF THE ORIGINAL ON FILE

FEB 1 5 2019

BELL CO TX

leases, mineral severances, agreements and maintenance charges, and other instruments, other than liens and conveyances, that affect the property; rights of adjoining owners in any walls and fences situated on a common boundary; any discrepancies, conflicts, or shortages in area or boundary lines; any encroachments or overlapping of improvements; taxes for the year 2014 and subsequent years; and subsequent assessments for 2014 and prior years due to change in land usage, ownership or both, the payment of which Grantee assumes.

Grantor, for the consideration and subject to the reservations from and exceptions to conveyance and warranty, grants, sells, and conveys to Grantee the property, together with all and singular the rights and appurtenances thereto in any wise belonging, to have and hold it to Grantee, Grantee's heirs, executors, administrators, successors, or assigns forever. Grantor binds Grantor and Grantor's heirs, executors, administrators, and successors to warrant and forever defend all and singular the property to Grantee and Grantee's heirs, executors, administrators, successors, and assigns against every person whomsoever lawfully claiming or to claim the same or any part thereof, except as to the reservations from and exceptions to conveyance and warranty.

When the context requires, singular nouns and pronouns include the plural.

GENOVEFA BELL

GENOVEFA BELL, by her attorney-in-fact JIMMY MAC BELL

STATE OF TEXAS COUNTY OF BELL

120 12

This instrument was acknowledged before me on this the _____ day of May, 2014, by JIMMY MAC BELL, known to me to be the person whose name is subscribed to the foregoing instrument as attorney-in-fact of GENOVEFA BELL, and acknowledged to me that she executed the same for the purposes and consideration therein expressed, and in the capacity therein-stated.



§

8

NOTARY PUBLIC, STATE OF TEXAS

AFTER RECORDING RETURN TO:

Prepared in the Law Office of:

Harrell & Stoebner, P.C. Attorneys at Law 2106 Bird Creek Drive Temple, Texas 76502 (254) 771-1855 DOCUMENT ATTACHED IS A TRUE AND CORRECT COPY OF THE ORIGINAL ON FILE

FEB 1 5 2019

CO. CLERK BELL CO. TX

S:\real estate\Real Estate Documents\DOCUMENTS\Deeds\WD\Dickson.Bell.doc

2

Bell County Shelley Coston **County Clerk** Belton, Texas 76513



Instrument Number: 2014-00018631 As Recordings

Parties: BELL GENOVEFA

Recorded On: May 29, 2014

To **DICKSON CHESTER E**

Billable Pages: 2 Number of Pages: 3

Comment:

The second se		
	** Examined and Charged as Follows: **	
Recordings	15.00	
Total Recording:	15.00	

(Parties listed above are for Clerks reference only)

Any provision herein which restricts the Sale, Rental or use of the described REAL PROPERTY because of color or race is invalid and unenforceable under federal law.

File Information:

Record and Return To:

Document Number: 2014-00018631 Receipt Number: 204724 Recorded Date/Time: May 29, 2014 02:31:19P

MONTEITH ABSTRACT & TITLE CO 106 S EAST ST **BELTON TX 76513**

User / Station: L Mulcahy - Cash Station 3



Shelley Coston **Bell County Clerk**

I hereby certify that this instrument was filed on the date and time stamped hereon and was duly recorded in the Real Property Records in Bail County. Texas

Dullis Coston

CERTIFIED COPY

DCOR OF THE ORIGINAL ON FILE

FEB 1 5 2019

DOC

De Co. CLERK, BELL CO. TX By: Martinez

TAB 12



Texas Commission on Environmental Quality Water Availability Division MC-160, P.O. Box 13087 Austin, Texas 78711-3087 Telephone (512) 239-4691, FAX (512) 239-2214

System Inventory and Water Conservation Plan for Individually-Operated Irrigation Systems

This form is provided to assist entities in developing a water conservation plan for individually-operated irrigation systems. If you need assistance in completing this form or in developing your plan, please contact the Conservation staff of the Resource Protection Team in the Water Availability Division at (512) 239-4691.

Additional resources such as best management practices (BMPs) are available on the Texas Water Development Board's website <u>http://www.twdb.texas.gov/conservation/BMPs/index.asp</u>. The practices are broken out into sectors such as Agriculture, Commercial and Institutional, Industrial, Municipal and Wholesale. BMPs are voluntary measures that water users use to develop the required components of Title 30, Texas Administrative Code, Chapter 288. BMPs can also be implemented in addition to the rule requirements to achieve water conservation goals.

Contact Information

Name:	Chester E. and Linda Diane Dickson	
Address:	2699 Sparta Road, Belton, TX 76513	
Telephone Number:	(713) 301-3990 or (254) 760-5091	Fax: (254) 939-0150
Form Completed By:	Robert George	
Title:	Property Manager	
Signature:	Date:	/ /

A water conservation plan for agriculture use (individual irrigation user) must include the following requirements (as detailed in 30 TAC Section 288.4). If the plan does not provide information for each requirement, you must include in the plan an explanation of why the requirement is not applicable.

I. BACKGROUND DATA

A. Water Use

1. Annual diversion appropriated or requested (in acre-feet): 315

Type of crop	Growing Season (Months)	Acres irrigated/year
Common Coastal Bermuda	June-October	183
Bermuda Jigs	June-October	19
Tifton 85/Coastal Mix	June-October	20
Row Crop Acreage	September-May	227
Pecan Orchards	January-January	20
	Total acres irrigated	469

2. In the table below, list the amount of water (in acre-feet) that is or will be diverted monthly for irrigation during the year.

	January	February	March	April
	15	15	15	35
	May	June	July	August
	35	35	35	35
	September	October	November	December
	35	35	15	10
			Total All Months	315
ps r	otated seasona	lly or annually	y? 🗌 Yes	🛛 No

3. Are crops rotated seasonally or annually? 📋 Yes

If yes, please describe:

4. Describe soil type (including permeability characteristics, if applicable).

Loam with some rock

- B. Irrigation system information
 - 1. Describe the existing irrigation method or system and associated equipment including pumps, flow rates, plans, and/or sketches of system the layout. Include the rate (in gallons per minute or cubic feet per second) that water is diverted from the source of supply. If this WCP is submitted as part of a water right application, verify that the diversion volumes and rates are consistent with those in the application.

Three 180-horsepower units with 4" Cornell centrifugal pumps to create 1000 GPM diversion with one or more of the three pump sites. One 1000' pivot system and several hose reel water cannon machines. This irrigation system uses water appropriated pursuant to Certificates of Adjudication Numbers 12-2948, as amended, and 12-2949, as amended, both of which share a combined maximum diversion rate of 2.23 cubic feet per second.

 Describe the method(s) and/or device(s) used to measure and account for the amount of water diverted from the source of supply, and verify the accuracy is within plus or minus 5%.

Agricultural meters regulated by the BRA Water Master.

3. Provide specific, quantified 5-year and 10-year targets for water savings including, where appropriate, quantitative goals for irrigation water use efficiency and a pollution abatement and prevention plan below in 3(a) and 3(b). Water savings may be represented in acre-feet or in water use efficiency. If you are not planning to change your irrigation system in the next five or ten years, then you may use your existing efficiencies or savings as your 5-year and /or 10-year goals. Please provide an explanation in the space provided below if you plan to use your existing efficiencies or savings.

Yes, we plan to use the efficiencies and savings for the same agricultural use as is authorized by the water rights permits.

Quantified 5-year and 10-year targets for water savings:

a. 5-year goal: System efficiency as a percentage – 80%

b. 10-year goal:System efficiency as a percentage - 80%

(Examples of Typical Efficiencies for Various Types of Irrigation Systems – Surface: 50-80%; Sprinkler: 70-85%; LEPA: 80-90%; Micro-irrigation: 85-95%)

4. If there is an existing irrigation system, have any system evaluations been performed on the efficiency of the system?

🗌 Yes 🛛 🖾 No

If yes, please provide the date of the evaluation, evaluator's name and the results of the evaluation:

- C. Conservation practices
 - 1. Describe any water conserving irrigation equipment, application system or method in the irrigation system (e.g., surge irrigation, low pressure sprinkler, drip irrigation, nonleaking pipe).

Our pivot system has pressure devices and are on a monitoring cell brick communication system that contacts us with information pertaining to the running of that system. Our pumps have Murphy pressure switches that will shut off the pumps in the event of pressure drops. 2. Describe any methods that will be used for water loss control and leak detection and repair.

Same as above.

3. Describe any water-saving scheduling or practices to be used in the application of water (e.g., irrigation only in early morning, late evening or night hours and/or during lower temperatures and winds) and methods to measure the amount of water applied (e.g. soil-moisture monitoring).

Yearly irrigation schedules are in place to timeline the movement of water cannons per field. Amendment of COAs 12-2948 and 12-2949 to increase the maximum combined diversion rate will enable increased irrigation during nighttime hours, thereby decreasing evaporative losses that would otherwise result from irrigating during daytime hours.

4. Describe any water-saving land improvements or plans to be incorporated into the irrigation practices for retaining or reducing runoff and increasing infiltration of rain and irrigation water (e.g., land leveling, conservation tillage, furrow diking, weed control, terracing, etc.).

We use herbicides to control all unwanted weeds, and we fertilize according to a plan set out by soil and forage testing. We test the hay after each cut with testing laboratories (A&M and A&L Laboratories), for protein and digestible nutrients and fertilize accordingly.

5. Describe any methods for recovery and reuse of tail water runoff.

None.

6. Describe any other water conservation practices, methods, or techniques for preventing waste and achieving conservation.

During the hay growing season we shut down irrigation in each field for harvest approximately 1 week a month prior to harvest (approximately every 28 to 30 day cycles).

II. WATER CONSERVATION PLANS SUBMITTED WITH A WATER RIGHT APPLICATION FOR NEW OR ADDITIONAL STATE WATER

Water Conservation Plans submitted with a water right application for New or Additional State Water must include data and information which:

- 1. support the applicant's proposed use of water with consideration of the water conservation goals of the water conservation plan;
- 2. evaluates conservation as an alternative to the proposed appropriation; and
- 3. evaluates any other feasible alternative to new water development including, but not limited to, waste prevention, recycling and reuse, water transfer and marketing, regionalization, and optimum water management practices and procedures.

Additionally, it shall be the burden of proof of the applicant to demonstrate that no feasible alternative to the proposed appropriation exists and that the requested amount of appropriation is necessary and reasonable for the proposed use.