From: Brent Rougeau

Thursday, October 12, 2017 7:04:39 PM Sent on:

To:

Subject: **GARDNER FAMILY TRUST 14-1496**

Attachments: Admin Complete Letter Gardner 14-1496A.pdf (79.17 KB)

Good Afternoon Caroline,

The Gardner Family Trust Application, 14-1496, has been declared administratively complete today.

Thank you **Brent Rougeau** 512-239-0321

TCEQ Interoffice Memorandum

To:

Office of the Chief Clerk

Texas Commission on Environmental Quality

Thru:

Chris Kozlowski, Team Leader Water Rights Permitting Team

From:

Brent Rougeau, Project Manager Water Rights Permitting Team

Date:

October 12, 2017

Subject:

Gardner Family Trust, Jack Garner Gardner, Jr., Gina Gay Gardner and

Lou Zane Gardner Burleson

ADJ 1496

CN604395129, CN604395079, CN604395152, CN604395145, RN102708849 Application No. 14-1496A to Amend Certificate of Adjudication No. 14-1496

Texas Water Code § 11.122, Requiring Mailed and Published Notice

Maynard Creek, Colorado River Basin

Kimble County

The application and partial fees were received on June 9, 2014. Additional information and fees were received on June 11, June 16, July 16, August 20, 2014, July 10, 2015, February 3, February 10, March 9, March 10, 2016 and July 25, 2017. The application was declared administratively complete and filed with the Office of the Chief Clerk on October 12, 2017. Mailed and published notice is required pursuant to Title 30 Texas Administrative Code § 295.158(b)(2).

Gardner Family Trust, Jack Garner Gardner, Jr., Gina Gay Gardner and Lou Zane Gardner Burleson have applied for an amendment to Certificate of Adjudication No. 14-1496 to authorize an additional reservoir on Maynard Creek, Colorado River Basin for recreational purposes in Kimble County.

All fees have been paid and the application is sufficient for filing.

Brent Rougeau, Project Manager Water Rights Permitting Team Water Rights Permitting and Availability Section

OCC Mailed Notice Required **□**YES

 \square NO

Bryan W. Shaw, Ph.D., P.E., *Chairman*Toby Baker, *Commissioner*Jon Niermann, *Commissioner*Richard A. Hyde, P.E., *Executive Director*



TEXAS COMMISSION ON ENVIRONMENTAL QUALITY

Protecting Texas by Reducing and Preventing Pollution

October 12, 2017

Ms. Caroline Runge Menard County Water Control and Improvement District No. 1 P.O. Box 1215 Menard, TX 76859

RE: Gardner Family Trust, Jack Garner Gardner, Jr., Gina Gay Gardner and Lou Zane Gardner Burleson
ADJ 1496
CN604395129, CN604395079, CN604395152, CN604395145, RN102708849
Application No. 14-1496A to Amend Certificate of Adjudication No. 14-1496
Texas Water Code § 11.122, Requiring Mailed and Published Notice
Maynard Creek, Colorado River Basin
Kimble County

Dear Ms. Runge:

This acknowledges receipt of the requested additional information on July 25, 2017.

The application was declared administratively complete and filed with the Office of the Chief Clerk on October 12, 2017. Staff will continue processing the application for consideration by the Executive Director.

Please be advised that additional information may be requested during the technical review phase of the application process.

If you have any questions concerning the application, please contact me at Brent.Rougeau@tceq.texas.gov or by phone at (512) 239-0321.

Sincerely,

Brent Rougeau, Project Manager Water Rights Permitting Team Water Rights Permitting and Availability Section From:

Brent Rougeau

Sent on:

Thursday, October 12, 2017 7:04:39 PM

To:

Subject: GARDNER FAMILY TRUST 14-1496

Attachments: Admin Complete Letter Gardner 14-1496A.pdf (79.17 KB)

Good Afternoon Caroline,

The Gardner Family Trust Application, 14-1496, has been declared administratively complete today.

Thank you **Brent Rougeau** 512-239-0321



TCEQ - A/R RECEIPT REPORT BY ACCOUNT NUMBER

	WATER USE PERM	NOTICE FEES-WUP-	Fee Description
NOTICE FEES WUP WATER USE PERMITS	PIGU	PTGU	Fee Code Account# Account Name
GARDNER, JUDY	141496A	M623017B	Ref#1 Ref#2 Paid In By
SPREDEAU	031416	1156	Check Number CC Type Card Auth. Tran Coc User Data Rec Code
Q	Ħ		CC Type Tran Code Rec Code
	D6804304	BS00048735 16-MAR-16	Slip Key Document#
		16-MAR-16	Tran Date
		-\$1,154.32	Tran Amount



TCEQ - A/R RECEIPT REPORT BY ACCOUNT NUMBER

								WTR USE PERMITS	Fee Description
		WATER USE PERMITS	RUP	МПЪ		WATER USE PERMITS	MUP	WUP	Fee Code Account# Account Name
		GARDNER, JUDY	141496A	M623017A	FARM	WINTERROWD	ADJ123755	M623016	Ref#1 Ref#2 Paid In By
		SPREDEAU	031416	1156		SPREDEAU	031416	5358	Check Number CC Type Card Auth. Tran Coo User Data Rec Cod
Grand Total:	Total	CK	N			Ą	벟		r CC Type Tran Code Rec Code
Γ:	Total (Fee Code):		D6804304	BS00048735			D6804304	BS00048735	Slip Key Document#
				16-MAR-16				16-MAR-16	Tran Date
-\$1,962.27	-\$207.95			-\$107.95				-\$100.00	Tran Amount

MENARD COUNTY WATER CONTROL AND IMPROVEMENT DISTRICT NO. 1 P. O. Box 1215

Menard, Texas 76859

Menard County Courthouse 2nd Floor 206 E. San Saba Street Telephone: 325-396-3670 Fax: 325-396-3921

e-mail: 1

24 July 2017

Mr. Brent Rougeau, Project Manager Texas Commission on Environmental Quality Water Rights Permitting Team- MC 160 P. O. Box 13087 Austin, TX 78711-13087

Re: Judith Ann Gardner, Trustee, Jack Gardner, Jr., Gina Gay Gardner and Lou Zane Gardner Burleson
 ADJ 1496
 Application No. 1496A to Amend Certificate of Adjudication No. 1496

Dear Mr. Rougeau:

In response to your letter dated July 7, 2017, requesting additional information concerning the above-referenced application, the landowners confirm the following:

- 1. That the alternate source of water for the reservoir will be from Certificate of Adjudication No. 14-1496.
- 2. That there is no alternate source of water for the reservoir from any groundwater wells.

Please let me know if you need any additional information.

Thank you,

Sincerely yours,

Caroline R. Runge Manager WATER AVAILABILITY DIV.

MENARD COUNTY WATER CONTROL AND IMPROVEMENT DISTRICT NO. 1 P. O. Box 1215

Menard, Texas 76859

Menard County Courthouse 2nd Floor 206 E. San Saba Street Telephone: 325-396-3670 Fax: 325-396-3921

e-mail:

24 July 2017

Mr. Brent Rougeau, Project Manager Texas Commission on Environmental Quality Water Rights Permitting Team- MC 160 P. O. Box 13087 Austin, TX 78711-13087

Re: Judith Ann Gardner, Trustee, Jack Gardner, Jr., Gina Gay Gardner and Lou Zane Gardner BurlesonADJ 1496Application No. 1496A to Amend Certificate of Adjudication No. 1496

Dear Mr. Rougeau:

In response to your letter dated July 7, 2017, requesting additional information concerning the above-referenced application, the landowners confirm the following:

- 1. That the alternate source of water for the reservoir will be from Certificate of Adjudication No. 14-1496.
- 2. That there is no alternate source of water for the reservoir from any groundwater wells.

Please let me know if you need any additional information.

Thank you,

Sincerely yours,

Caroline R. Runge Manager

















From: Caroline Runge <

Monday, July 24, 2017 9:13:51 PM Sent on:

To: Brent Rougeau < Brent.Rougeau@Tceq.Texas.Gov>

Re: Gardner 14-1496 Follow Up RFI Subject:

Attachments: TCEQ- WR- 14-1496 -Gardner 7-24-2017.doc (29 KB)

Good Afternoon Brent-

I put in the mail today a hard copy of the attached letter regarding the Gardners WR 14-1496 application.

I appreciate your bringing it to my attention - I don't know how I missed responding to your first letter. Apologies.

Thank you, Caroline

----Original Message----From: Brent Rougeau

Sent: Friday, July 07, 2017 11:27 AM

To: mcuwd

Subject: Gardner 14-1496 Follow Up RFI

Good Morning Caroline,

Please find a follow up RFI attached for the Gardner 14-1496 application. Please respond by 7/24/17.

Thank you, Brent Rougeau 512-239-0321

This email has been checked for viruses by Avast antivirus software. https://www.avast.com/antivirus

Bryan W. Shaw, Ph.D., P.E., *Chairman*Toby Baker, *Commissioner*Jon Niermann, *Commissioner*Richard A. Hyde, P.E., *Executive Director*



TEXAS COMMISSION ON ENVIRONMENTAL QUALITY

Protecting Texas by Reducing and Preventing Pollution

July 7, 2017

Ms. Caroline Runge
Menard County Water Control and Improvement District No. 1
P.O. Box 1215
Menard, TX 76859

CERTIFIED MAIL
9489 0090 0027 6009 4090 79

RE: Gardner Family Trust, Jack Garner Gardner, Jr., Gina Gay Gardner and Lou Zane Gardner Burleson

ADJ 1496

CN604395129, CN604395079, CN604395152, CN604395145, RN102708849 Application No. 14-1496A to Amend Certificate of Adjudication No. 14-1496 Texas Water Code § 11.122, Requiring Mailed and Published Notice Maynard Creek, Colorado River Basin

Kimble County

Dear Ms. Runge:

This is a follow-up to our previous letter dated May 23, 2017 (copy enclosed) requesting additional information for the referenced application. To date, a response has not been received.

Please submit the information requested by **July 24, 2017** or the application may be returned pursuant to Title 30 Texas Administrative Code § 281.18.

If you have any questions concerning this matter please contact me via email at brent.rougeau@tceq.texas.gov or by telephone at (512) 239-0321.

Sincerely,

Breet Rus

Brent Rougeau, Project Manager

Water Rights Permitting Team

Water Rights Permitting & Availability Section

Enclosure

Bryan W. Shaw, Ph.D., P.E., *Chairman*Toby Baker, *Commissioner*Jon Niermann, *Commissioner*Richard A. Hyde, P.E., *Executive Director*



TEXAS COMMISSION ON ENVIRONMENTAL QUALITY

Protecting Texas by Reducing and Preventing Pollution

May 23, 2017

Ms. Caroline Runge
Menard County Water Control and Improvement District No. 1
P.O. Box 1215
Menard, TX 76859

CERTIFIED MAIL

9489 0090 0027 6009 4094 51

RE: Judith Ann Gardner, Trustee, Jack Garner Gardner, Jr., Gina Gay Gardner and Lou Zane Gardner Burleson
ADJ 1496
CN604368126, CN604395079, CN604395152, CN604395145, RN102708849
Application No. 14-1496A to Amend Certificate of Adjudication No. 14-1496
Texas Water Code § 11.122, Requiring Mailed and Published Notice
Maynard Creek, Colorado River Basin
Kimble County

Dear Ms. Runge:

This acknowledges receipt, on March 8 and March 10, 2016 of additional information and fees in the amount of \$1,262.27 (Receipt Nos. M623017A and M623017B, enclosed).

The March 8, 2016 response requested TCEQ to confirm that seven acre-feet of water would be sufficient to permit the reservoir. Any permit issued for the impoundment would include provisions to protect other water rights and the environment. Texas Water Code 11.122(b) requires that any amendment issued must be conditioned so there is no greater impact on other water rights or the environment than there would be if the impoundment was not there. Any amendment granted by TCEQ would include provisions requiring that water be passed downstream to more senior water rights if needed by those water rights.

Staff notes that the priority date of Certificate of Adjudication 14-1496 is 1898. In general, if a more senior water right is used, the water right would be available more often to compensate for any impacts associated with the impoundment.

Additional information is required before the application can be declared administratively complete.

1. Confirm that the alternate source of water for the reservoir will be from Certificate of Adjudication No. 14-1496. The March 8, 2016 response indicates Certificate of Adjudication 14-1928.

Judith A. Gardner Trustee Application No. 14-1496A May 23, 2017 Page 2 of 2

2. Provide the following information on any groundwater well or wells to be used as an alternate source including but not limited to: the depth of well, the name of the aquifer and formation from which the water is withdrawn, a 24-hour pump test, and water quality information. Water quality information should include, but not be limited to, the following: chloride, sulfate, total dissolved solids (TDS), pH, and temperature. Temperature must be measured on site at the time the groundwater sample is collected. If data for on-site wells are unavailable, historical data collected from similar sized wells drawing water from the same aquifer may be provided.

Please provide the requested information and fees by **June 22, 2017** or the application may be returned pursuant to Title 30 Texas Administrative Code § 281.18.

If you have any questions concerning this matter please contact me via email at brent.rougeau@tceq.texas.gov or by telephone at (512) 239-0321.

Sincerely,

Brent Row

Brent Rougeau, Project Manager Water Rights Permitting Team Water Rights Permitting and Availability Section

Enclosures

MENARD COUNTY WATER CONTROL AND IMPROVEMENT DISTRICT NO. 1 P. O. Box 1215

Menard, Texas 76859

Menard County Courthouse 2nd Floor 206 E. San Saba Street

Telephone: 325-396-3670

Fax: 325-396-3921

e-mail:

8 March 2016

Mr. Brent Rogeau, Project Manager Texas Commission on Environmental Quality Water Rights Permitting Team- MC 160 P. O. Box 13087 Austin, TX 78711-13087

CERTIFIED MAIL

and e-mail

Re: Judith Ann Gardner, Trustee, Jack Gardner, Jr., Gina Gay Gardner and Lou Zane Gardner Burleson ADJ 1496

Application No. 1496A to Amend Certificate of Adjudication No. 1496

Dear Mr. Rogeau:

The Gardner family has requested my help with getting their dam permitted and have passed on to me your letter dated January 13, 2016. Their attorney, Keaton Blackburn, has also furnished me with some, but not all, of the documents relating to their application.

It is my understanding that the Gardners are owners of Certificate of Adjudication 1928 authorizing 35 acre-feet of irrigation on Maynard Creek. I have recommended that they apply to amend that COA to add recreational use for the water necessary to permit the dam. Before I file the additional amendment please confirm whether the addition of 7 acre-feet of recreation use will be sufficient.

- 1. In response to your request for additional information, I have mailed separately a USGS 7.5 minute topographic map with the location of the subject dam marked. There are no other reservoirs on the Gardner property. A copy of a partial section of the Roosevelt, TX USGS topographic map is attached to this letter with the dam site marked.
- 2. Applicants inform me that the names of all the persons or entities who own the property on which the dam is located are on the application which has been submitted.
- 3. A check in the amount of \$1262.27 has been mailed with the USGS topo map.

I will call you to determine what additional information you require.

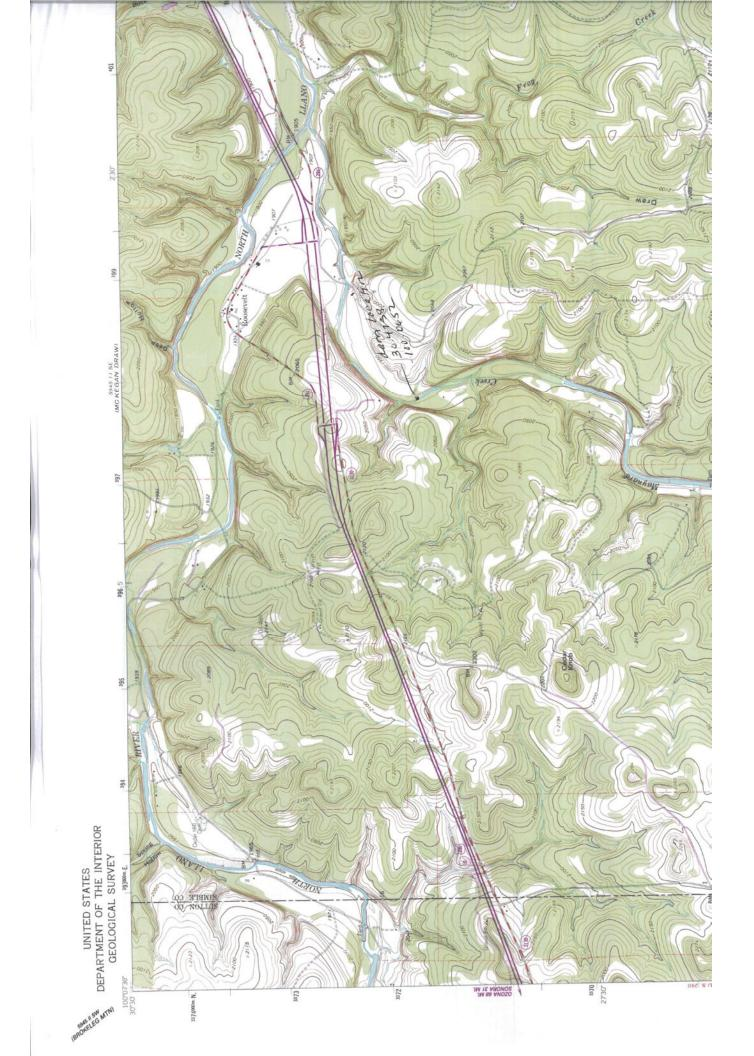
Thank you for your consideration of this application.

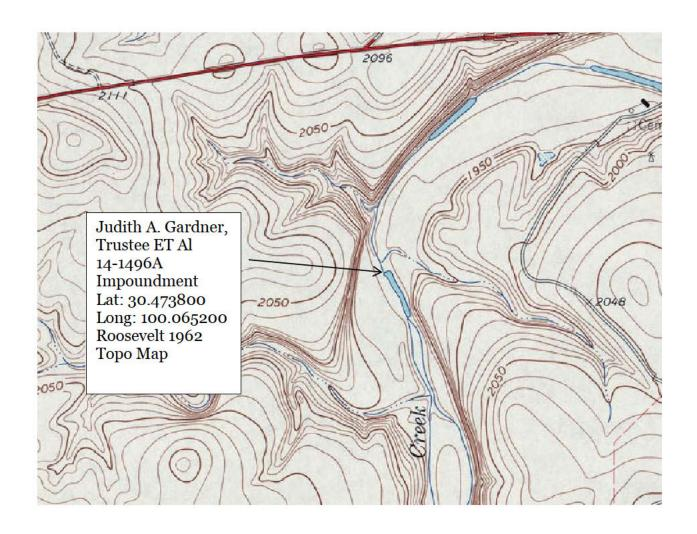
Sincerely yours,

Like Like L. Munge

Caroline R. Runge

Manager













From:

Caroline Runge <

Sent on:

Wednesday, March 9, 2016 12:43:05 AM

To:

Brent Rougeau < Brent.Rougeau @Tceq.Texas.Gov>

Subject:

Amendment for COA 1496- Gardner

Attachments: TCEQ- WR- 14-1496 -Gardner 3-8-2016.doc (28.5 KB)

Mr. Rougeau:

The attached letter regarding the permit for the Gardner's dam in Kimble County was mailed to you today, together with a check for fees and a USGS topo map.

I will try to contact you by telephone tomorrow.

Thank you,

Caroline Runge

Caroline R. Runge, Manager Menard County Water Control and Improvement District No. 1 P. O. Box 1215

Menard, TX 76859

Telephone; 325-396-3670

Fax: 325-396-3921

e-mail:



This email has been checked for viruses by Avast antivirus software. www.avast.com

Bryan W. Shaw, Ph.D., P.E., Chairman Toby Baker, Commissioner Jon Niermann, Commissioner Richard A. Hyde, P.E., Executive Director



TEXAS COMMISSION ON ENVIRONMENTAL QUALITY

Protecting Texas by Reducing and Preventing Pollution

February 8, 2016

Ms. Judith A. Gardner, Trustee P.O. Box 207 Junction, Texas 76849 **CERTIFIED MAIL**

RE:

Judith Ann Gardner, Trustee, Jack Garner Gardner, Jr., Gina Gay Gardner and Lou Zane Gardner Burleson

ADJ 1496

CN604368126, CN604395079, CN604395152, CN604395145, RN102708849 Application No. 1496A to Amend Certificate of Adjudication No. 1496 Texas Water Code §11.122, Requiring Full Basin Mailed and Published Notice Maynard Creek, Colorado River Basin

Kimble County, Texas

Dear Ms. Gardner:

This acknowledges receipt, on February 8, 2016, of the applicants' request for an extension of time to respond to the Texas Commission on Environmental Quality (TCEQ) request for additional information letter, dated January 13, 2016.

A 30 day extension is granted until March 8, 2016, and after that date the application may be returned pursuant to Title 30 Texas Administrative Code §281.18. No further extensions will be granted associated with this request for information.

If you have any questions concerning the application, please contact Brent Rougeau via e-mail at Brent.Rougeau@tceq.texas.gov or by telephone at (512) 239-0321.

Sincerely,

Lori Hamilton, Manager

Water Rights Permitting & Availability Section

Water Availability Division

Bryan W. Shaw, Ph.D., P.E., *Chairman*Toby Baker, *Commissioner*Jon Niermann, *Commissioner*Richard A. Hyde, P.E., *Executive Director*



TEXAS COMMISSION ON ENVIRONMENTAL QUALITY

Protecting Texas by Reducing and Preventing Pollution

February 8, 2016

Ms. Judith A. Gardner, Trustee P.O. Box 207 Junction, Texas 76849 **CERTIFIED MAIL**

RE: Judith Ann Gardner, Trustee, Jack Garner Gardner, Jr., Gina Gay Gardner and Lou Zane Gardner Burleson

ADJ 1496

CN604368126, CN604395079, CN604395152, CN604395145, RN102708849 Application No. 1496A to Amend Certificate of Adjudication No. 1496 Texas Water Code §11.122, Requiring Full Basin Mailed and Published Notice Maynard Creek, Colorado River Basin Kimble County, Texas

Dear Ms. Gardner:

This acknowledges receipt, on February 8, 2016, of the applicants' request for an extension of time to respond to the Texas Commission on Environmental Quality (TCEQ) request for additional information letter, dated January 13, 2016.

A 30 day extension is granted until March 8, 2016, and after that date the application may be returned pursuant to Title 30 Texas Administrative Code §281.18. No further extensions will be granted associated with this request for information.

If you have any questions concerning the application, please contact Brent Rougeau via e-mail at Brent.Rougeau@tceq.texas.gov or by telephone at (512) 239-0321.

Sincerely,

Lori Hamilton, Manager Water Rights Permitting & Availability Section Water Availability Division

WILLIAM KEATON BLACKBURN

Attorney at Law 101 North 6th Street Post Office Box 446 Junction, Texas 76849-0446

Telephone No.: 325-446-3336 Telecopier No.: 325-446-3337

Email address:

February 8, 2016

Mr. Brent Rougeau
Project Manager
Water Rights Permitting Team
Water Availability Division
Texas Commission On Environmental Quality
Post Office Box 13087
Austin, Texas 78711-3087

Re: Judith Ann Gardner, Trustee, Jack Garner Gardner, Jr., Gina Gay Gardner and Lou Zane Gardner Burleson

ADJ 1496

CN604368126, CN604395079, CN604395152, CN604395145, RN102708849

Application No. 1496A to Amend Certificate of Adjudication No. 1496

Texas Water Code §11.122, Requiring Full Basin Mailed and Published Notice

Maynard Creek, Colorado Basin

Kimble County, Texas

Dear Mr. Rougeau:

My clients, Judith Ann Gardner, Trustee, Jack Garner Gardner, Jr., Gina Gay Gardner and Lou Zane Gardner Burleson, received a letter from T.C.E.Q. dated January 12, 2016, requesting certain additional information and payment of fees by February 10, 2016, in order for the application process to proceed.

The application was filed in December, 2013, was on file with T.C.E.Q. for over two years before my clients received the January 12th letter.

My clients are requesting an extension of 30 days from February 10, 2016, in order to obtain and file the requested information and to pay the stated fees.

This request by applicants **is not** made to delay the application process, but only to allow the applicants sufficient time to obtain and file the requested information.

Judith Ann Gardner, Trustee, is also signing this letter requesting the 30 day extension.

Yours truly,

William Keaton Blackburn

Quaite ann Barower

Judith Ann Gardner, Trustee Zudith ann Burdur

wkb enc.

Sent by:

(1) certified mail, return receipt requested, and

(2) by email to Brent.Rougeau@tceq.texas.gov

TEXAS COMMISSION ON ENVIRONMENTAL QUALITY TELEPHONE MEMO TO THE FILE

Please complete with typewriter or black pen.

Call to: Keaton Black burn	Call from:
Date of call: 1-21-16	File no.:
Phone no.: (_	Subject:
, was the state of	
Information for file: Keeten Black burn had	scurred questions for the
RFI he received. Second paragrap	h Shotes he needs an alternate
source. He is unsure . C this applies	
Ashed it all information is glan	
process. He also asked white to a	
time to reply to the RFI.	·
T- 1000 100 0	
1000	
s	igned 3.00 C
	, —

















11 of 16 > X







From: Brent Rougeau

Wednesday, January 13, 2016 7:30:24 PM Sent on:

To:

Subject: Gardner 14-1496 RFI

Attachments: Gardner RFI.pdf (101.35 KB), R411477.pdf (18.96 KB)

Good afternoon Keaton,

Please find the attached RFI and receipt that was mailed today. Response is due February 10th. Please let me know if you have any questions or concerns.

Thank you,

Brent Rougeau, Project Manager Water Rights Permits Team Water Availability Division Texas Commission on Environmental Quality P.O. Box 13087/MC-160 Austin, TX 78711-3087 (P)512.239.0321 (F)512.239.4770

Bryan W. Shaw, Ph.D., P.E., Chairman Toby Baker, Commissioner Jon Niermann, Commissioner Richard A. Hyde, P.E., Executive Director



TEXAS COMMISSION ON ENVIRONMENTAL QUALITY

Protecting Texas by Reducing and Preventing Pollution

January 13, 2016

Ms. Judith A. Gardner, Trustee P.O. Box 207 Junction, Texas 76849 CERTIFIED MAIL

91 7199 9991 7031 8237 2438

RE:

Judith Ann Gardner, Trustee, Jack Garner Gardner, Jr., Gina Gay Gardner and Lou Zane Gardner Burleson

ADJ 1496

CN604368126, CN604395079, CN604395152, CN604395145, RN102708849 Application No. 1496A to Amend Certificate of Adjudication No. 1496 Texas Water Code §11.122, Requiring Full Basin Mailed and Published Notice

Maynard Creek, Colorado River Basin

Windle Creek, Colora

Kimble County, Texas

Dear Ms. Gardner:

This acknowledges receipt of the *Change of Ownership* form on December 16, 2013, the referenced amendment application on June 9, 2014, and fees in the amount of \$100.00 on December 18, 2013 (Receipt No. R411477, enclosed).

This area is considered to have limited to no water available for appropriation for either a term or perpetual right. The proposed reservoir might require an alternate water supply source to account for evaporative losses and any diversions from the reservoir. TCEQ would probably be unable to recommend granting the application without an alternate source of water. In addition, TCEQ adopted environmental flow standards for the Colorado and Lavaca Rivers and Matagorda and Lavaca Bays on August 8, 2012. All applications for new appropriations are subject to the adopted standards.

If an alternate source will be included in the application, provide documentation for the alternate source such as a signed water supply contract, a contract for reuse of effluent, or groundwater. If groundwater will be used, provide the following information on any well or wells to be used including, but not limited to: the depth of well, the name of the aquifer and formation from which the water is withdrawn, a 24-hour pump test, and water quality information. Water quality information should include, but not be limited to, the following: chloride, sulfate, total dissolved solids (TDS), pH, and temperature. Temperature must be measured on site at the time the groundwater sample is collected.

If data for on-site wells are unavailable, historical data collected from similar sized wells drawing water from the same aquifer may be provided.

Ms. Judith A. Gardner, Trustee Application No. 14-1496A January 13, 2016 Page 2 of 3

Additional information and fees are required before the application can be declared administratively complete.

- 1. Provide a USGS 7.5 minute topographic map (or equivalent) with the location of all existing reservoirs clearly marked.
- 2. Provide an application in the names of all entities named on the deeds for the property on which the proposed diversion point, reservoirs, and land to be irrigated are located pursuant to Title 30 Texas Administrative Code (TAC) §295.11, otherwise, provide the following for all landowners not joining the application:
 - a. a list of the names and address of all landowners;
 - b. a copy of a duly acknowledged written easement, consent, or license from the landowners not joining the application or of a written lease or other evidence of agreement between those landowners and the applicant.
- 3. Remit fees in the amount of \$1,262.27, as described below. Please make check payable to TCEQ or the Texas Commission on Environmental Quality.

BALANCE DUE	\$ 1,262.27
FEES RECEIVED	\$ 100.00
TOTAL FEES	\$ 1,362.27
Storage (\$1.00 x 6.7 acres)	\$ 6.70
Notice Fee (Colorado River Basin)	\$ 1,154.32
Recording Fee (\$1.25 x 1 page)	\$ 1.25
Ownership Fee	\$ 100.00
Filing Fee (Amendment)	\$ 100.00

Please submit the requested information and fees by **February 10, 2016** or the application may be returned pursuant to Title 30 TAC §281.18.

Please note that requests to put a dam on and impound water on a navigable stream may require consent from the General Land Office (GLO) pursuant to Title 31 TAC § 13.21. You should contact the GLO to see if they have any requirements that must be met for this project. Please note that this is required because generally the State owns the land beneath navigable streams, and GLO is the state agency that manages state-owned lands. You can contact the GLO at 1.800.998.4GLO (4456) to determine if construction of the dam requires their consent.

Ms. Judith A. Gardner, Trustee Application No. 14-1496A January 13, 2016 Page 3 of 3

If you have questions concerning this application, please contact me by e-mail at Brent.Rougeau@tceq.texas.gov or by phone at (512) 239-0321.

Sincerely,

Brent Rouge

Brent Rougeau, Project Manger Water Rights Permitting Team Water Availability Division

Enclosure

cc: William Keaton Blackburn

-\$284.69

Total (Fee Code):

TOEQ 18-DEC-13 09:36 AM

TCEQ - A/R RECEIPT REPORT BY ACCOUNT NUMBER

	Fee Code	Ref#1	Check Number CC Type	CC Type			
Fee Description	Account Mame	Ref#2 Paid In By	Card Auth. User Data	Tran Code Rec Code	Slip Key Document#	Tran Date	Tran Amount
WTR USE PERMITS	WUP	R411477	29423		BS00032581	18-DEC-13	-\$100.00
	WUP	ADJ141496	121613	Z	D4801885		
	WATER USE PERMITS	A A	RCROWDER	Ŗ			
		KOTHMANN					
		INSURANCE					
		AGENCY					
	WUP	R411478	3287		BS00032581	18-DEC-13	-\$184.69
	WUP		121613	Z	D4801885		
	WATER USE PERMITS	JONES HEROY	RCROWDER	GK			
		ASSOCIATES					
		INC					

MATER SUPPLY DIV.
2013 DEC 19 AM 11 18

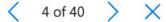


















From: Brent Rougeau

Thursday, August 13, 2015 3:40:20 PM Sent on:

To:

Subject: Gardner 14-1496

Attachments: Eric Kuehns Maps.pdf (2.63 MB), GLO.PNG (2.85 MB), Google Earth.PNG (2.45 MB),

Investigation Report 6-25-2013.pdf (13.67 MB)

Mr. Blackburn,

It appears the TCEQ did an investigation due to a complaint. During the investigation, the investigators found a second impoundment that was not permitted on Maynard Creek. I have attached the Investigative report. I also have attached screenshots from the GLO and Google Earth, in addition a couple of maps from Eric Kuehn. The coordinates for the impoundment under COA 14-1496 are: Lat 30.48022, Long 100.053645. The coordinates for the impoundment not permitted are: Lat 30.473800 and 100.065200.

Please let me know if you need more information.

Brent Rougeau, Project Manager Water Rights Permitting Team Water Availability Division (512) 239-0321 Brent.Rougeau@tceq.texas.gov













< 6 of 37 > X (i)







From: Russell Bond

Sent on: Wednesday, November 12, 2014 4:52:18 PM

To: James Sallans <

Subject: Navigability of Maynard Creek, Kimble County

Attachments: 201410201006.pdf (1.28 MB)

Good morning Jim,

Please see the attached letter from the GLO stating that based upon their review it appears that Maynard Creek in Kimble County is navigable.

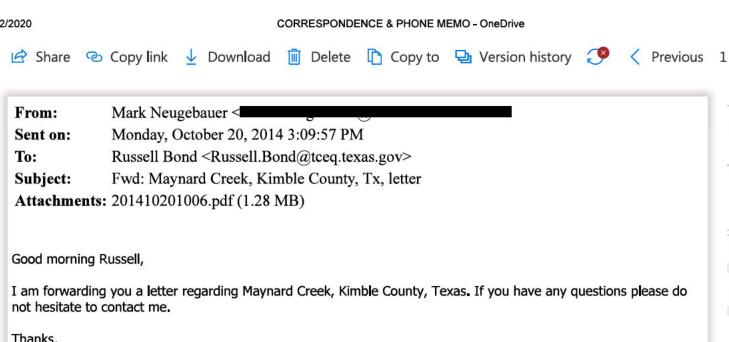
If I can be of any other assistance, please let me know.

Thanks,

Russ

Russell Bond Project Manager Water Rights Permitting Team Water Availability Division Texas Commission on Environmental Quality (P) 512-239-0321

(F) 512-239-4770



Thanks,

Mark

Mark J. Neugebauer

RPLS, LSLS Texas General Land Office Surveying Division P.O. Box 12873 Austin, Texas 78711-2873 Off. (512) 475-1437 Fax (512) 475-4619

>>> This E

Scan Date: 10.20.2014 10:06:08 (-0500)

Queries to: I











From:

Mark Neugebauer <

Sent on:

Monday, October 20, 2014 3:09:57 PM

To:

Russell Bond < Russell. Bond @tceq.texas.gov>

Subject:

Fwd: Maynard Creek, Kimble County, Tx, letter

Attachments: 201410201006.pdf (1.28 MB)

Good morning Russell,

I am forwarding you a letter regarding Maynard Creek, Kimble County, Texas. If you have any questions please do not hesitate to contact me.

Thanks,

Mark

Mark J. Neugebauer

RPLS, LSLS Texas General Land Office Surveying Division P.O. Box 12873 Austin, Texas 78711-2873 Off. (512) 475-1437 Fax (512) 475-4619















5 of 40 > X







Russell Bond From:

Sent on: Thursday, August 28, 2014 8:03:24 PM

To:

Subject: Navigability of Maynard Creek, Colorado River Basin

Follow up: Follow up

Start date: Monday, September 8, 2014 12:00:00 AM Due date: Friday, September 12, 2014 12:00:00 AM

Good afternoon Mark,

Can you please provide a navigability determination for the following point on Maynard Creek, Colorado River Basin: being at Latitude 30.473800°N, Longitude 100.065200°W, in Kimble County, Texas.

If you need any further information, please let me know.

Thanks,

Russ

Russell Bond

Water Rights Permitting Team Water Availability Division

Texas Commission on Environmental Quality

(P) 512-239-0321

(F) 512-239-4770



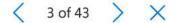






m











From:

Sent on: Tuesday, August 19, 2014 12:38:05 PM

To: Russell Bond < Russell.Bond@tceq.texas.gov>

Subject: RE: Permit Exemptions for Domestic and Livestock Uses (Recreation)

Follow up: Follow up Follow up status: Completed

Completed on: Monday, August 25, 2014 6:11:00 PM

Mr. Bond, I have not as of yet received the Request For Information letter. Will I be receiving it soon? Thank you, Keaton Blackburn.

From: Russell Bond [mailto:Russell.Bond@tceq.texas.gov]

Sent: Thursday, July 17, 2014 3:31 PM To: k

Subject: Permit Exemptions for Domestic and Livestock Uses (Recreation)

Mr. Blackburn,

Per our conference call on July 16, 2014, please find the following links to:

- TWC Chapter §11.142 Permit Exemptions
 - o http://www.statutes.legis.state.tx.us/Docs/WA/htm/WA.11.htm
- TAC Chapter §297.21 Domestic and Livestock and Wildlife Permit Exemptions
 - http://info.sos.state.tx.us/pls/pub/readtac\$ext.TacPage? sl=R&app=9&p dir=&p rloc=&p tloc=&p ploc=&pg=1&p tac=&ti=30&pt=
- TAC Chapter §297.1 (18)(28)(33) Definitions
 - o http://info.sos.state.tx.us/pls/pub/readtac\$ext.TacPage? sl=R&app=9&p dir=&p rloc=&p tloc=&p ploc=&pg=1&p tac=&ti=30&pt=

Staff will continue preparing a Request for Information letter based upon the application and the recently submitted additional information. If you have any questions or concerns, please feel free to contact me via email at Russell.Bond@tceq.texas.gov or by phone at (512) 239-0321.

Regards,

Russell Bond Water Rights Permitting Team Water Availability Division

as Commission on Envisormental Auglitus

TEXAS COMMISSION ON ENVIRONMENTAL QUALITY TELEPHONE MEMO TO THE FILE

Please complete with typewriter or black pen.

Call to: William Benton Blackburn	Call from: Luse 11 Bond
Date of call: 26/11/2014	File no.:
Phone no.:	
	Subject:
Information for file: 6/16/2014 Mr. Heaton, Phone call from 06/11/2014	Blackburn reparned Mr. Bonds
Mr. Blackburn Stated he woo	ald like to clarify a type
	neing COA 1928. He stated
	and verified the correct
COA to be 14-1496. Mr.	
the application by amount	er to the state of
only for permitting an exist	bry dam for recreational
	stated this was an additional
oxisting dam and that it was not the	e impoundment authorized in
14-1496.	
Siç	gned Call Del



Main Query Page Program Area Search

Regulated Entity Name:	WR GARDNER SOUTH	1 DAM	RN:	RN106881675	
Status:	Active Status Comment:			Stand Alone:	N
Physical Address:	No physical or street	address on file.		County:	KIMBLE
Physical Location:	APPROX 1.3 MI SSW	OF THE COMMUNITY OF ROOSEVI	ELT TX		<u>Innonessensensensen</u>
Nearest City:	JUNCTION	State:	тх	Zip Code:	76849
Latitude:	· · · · · · · · · · · · · · · · · · ·	Longitude:			A CONTRACTOR OF THE PARTY OF TH

1-1 of 1 Records

Affiliated Custom	List All				
CN Number	<u>Customer</u> ▲	Role	Begin Date	End Date	RE Comp Hist
CN604368126	GARDNER, JUDITH ANN	OWNER	06/25/2013	12/31/3000	UNCLASSIFIED

1-1 of 1 Records

Program Interests								
Program	RE Type	ID Type	Addn ID	Addn ID Status	Alt RE Name	Role	Customer Name (CN)	Begin Date - End Date
WATER QUALITY NON PERMITTED	SITE	ID NUMBER	R08106881675	ACTIVE		OWNER	GARDNER, JUDITH ANN (CN604368126)	06/25/2013 - 12/31/3000

Central Registry Glossary Central Registry Help Map of Regional Planning Areas Migrated Systems

For questions or comments regarding this T-Net page contact: Central Registry
This site was last modified: August 27, 2010

Possibly same dam as application. Waiting on call back from Fairne N.



Main Query Page Program Area Search

Regulated Entity Name:	ADJ 1496			RN102708849	
Status:	Active	Status Comment:		Stand Alone:	N
Physical Address:	No physical or street address on file.	And the second common and the second control of the second control	1 tonic qui papari amazara	County:	KIMBLE
Physical Location:	NO LOCATION ON FILE	A CONTRACTOR OF THE PARTY OF TH	Yvarinimminami	Annual Market of the Control of the	
Nearest City:		State:	тх	Zip Code:	
l atituda:	30° 28 min 54 sec (30.481583)	Longifude	100° 3	min 33 sec (-100.05	0242)

1-8 of 8 Records

Affiliated Cus	List All				
CN Number	<u>Customer</u> ▲	Role	Begin Date	End Date	RE Comp Hist
CN804395145	GARDNER BURLESON, LOU ZANE	OWNER	12/26/2012	12/31/3000	N/A
CN604395129	GARDNER FAMILY TRUST	OWNER	05/16/2005	12/31/3000	N/A
CN604395152	GARDNER, GINA GAY	OWNER	12/26/2012	12/31/3000	N/A
CN604395103	GARDNER, JACK G	OWNER	01/18/1996	12/31/3000	N/A
CN604395079	GARDNER, JACK GARNER JR	OWNER	12/5/1995	12/31/3000	N/A
CN604368126	GARDNER, JUDITH ANN	OWNER	05/16/2005	12/31/3000	N/A
CN604395111	GARDNER, JUDY K	OWNER	01/18/1996	12/31/3000	N/A
CN601160344	GARDNER, SHANNON	OWNER	06/23/1993	12/31/3000	N/A

1-15 of 15 Records

Program Interest	ts			5 10 10		2009		
Program	RE Type	ID Type	Addn ID	Addn ID Status	Alt RE Name	Role	Customer Name (CN)	Begin Date - End Date
WATER QUALITY NON PERMITTED	SITE	ID NUMBER	R08102708849	ACTIVE	ADJ 1496	OWNER	GARDNER, JACK G (CN604395103)	01/18/1996 - 12/31/3000
WATER QUALITY NON PERMITTED	SITE	ID NUMBER	R08102708849	ACTIVE	ADJ 1496	OWNER	GARDNER FAMILY TRUST (CN604395129)	05/16/2005 - 12/31/3000
WATER QUALITY NON PERMITTED	SITE /	ID NUMBER	R08102708849	ACTIVE	ADJ 1496	OWNER	GARDNER, JUDITH ANN [CN604368126]	05/16/2005 - 12/31/3000
WATER QUALITY NON PERMITTED	SITE	ID NUMBER	R08102708849	ACTIVE	ADJ 1496	OWNER	GARDNER BURLESON, LOU ZANE (CN604395145)	12/26/2012 - 12/31/3000
WATER QUALITY NON PERMITTED	SITE	ID NUMBER	R08102708849	ACTIVE	ADJ 1498	OWNER	GARDNER, GINA GAY (CN604395152)	12/26/2012 - 12/31/3000
WATER QUALITY NON PERMITTED	SITE	ID NUMBER	R08102708849	ACTIVE	ADJ 1496	OWNER	GARDNER, JACK GARNER JR (CN604395079)	12/26/2012 - 12/31/3000
WATER RIGHTS	SITE	WR POINT	61401496301	ACTIVE	ADJ 1496	OWNER	GARDNER, BONNIE B (CN601376189)	08/15/1980 - 06/23/1993
WATER RIGHTS	SITE	WR POINT	61401496001	ACTIVE	ADJ 1496	OWNER	GARDNER, BONNIE B (CN601376189)	08/15/1980 - 06/23/1993
WATER RIGHTS	SITE	ID NUMBER	ADJ 1496	ACTIVE	61401496001 DP FROM RES ADJ 1496	OWNER	GARDNER, BONNIE B (CN601378189)	08/15/1980 - 06/23/1993
WATER RIGHTS	SITE	WR POINT	6140149630 <u>1</u>	ACTIVE	ADJ 1496	OWNER	GARDNER, SHANNON (CN601160344)	06/23/1993 - 12/31/3000

TEXAS SECRETARY of STATE NANDITA BERRY

UCC | Business Organizations | Trademarks | Notary | Account | Help/Fees | Briefcase | **Logout**

BUSINESS ORGANIZATIONS INQUIRY - VIEW ENTITY

Filing Number:

801805983

Entity Type:

Domestic Limited Liability

Company (LLC)

Original Date of Filing:

June 24, 2013

Entity Status:

In existence

Formation Date:

N/A

32051331463

FEIN:

Tax ID: **Duration:**

Perpetual

Name:

R.D. Kothmann Insurance Agency, L.L.C.

Address:

1701 MAIN ST

JUNCTION, TX 76849-3519 USA

REGISTERED AGENT	FILING HISTORY	<u>NAMES</u>	<u>MANAGEMENT</u>	ASSUMED NAMES	ASSOCIATED ENTITIES
Name		Address	Inactive Date		
Judith Ann Gardner		1701 Main Street Junction, TX 76849 U	SA		

Return to Search Order

Instructions:

To place an order for additional information about a filing press the 'Order' button.



Basis 2 A/R Outstanding Past Due Transactions Detail Report By Customer Name

JUN-11-14 06:30 AM

### GC0095758 LATE PRE - JUL 2011 11-JUL-11 31-JUL-11 31-J			DALE MEADOWS			
### GC0097798	Account	: #: 90680174	Debtoo	llpath Stage:	Calls	<u>:</u>
### SCOODS191	PRS	\$C00055986	LATE FEE - JUN 2011	1	10-JUN-11 10-JUN-11	\$1.06
### SCOODEL391 JATE PIES - SEP 2011 12-58F-11 28-58F-11 18-58F-18 18	PHS			3	11-JUL-11 11-JUL-11	\$1.06
### SC00065491 LATE FEE - OCT 2011 10-007-11 61.06 ### SC00065492 LATE FEE - DEC 2011 10-007-11 12-007-11 51.06 ### SC00065493 LATE FEE - JAN 2012 10-780-11 12-007-11 51.06 ### SC0006540 LATE FEE - JAN 2012 10-780-12 10-780-12 51.06 ### SC0000540 LATE FEE - JAN 2012 10-780-12 10-780-12 51.06 ### SC0007317 LATE FEE - JAN 2012 10-780-12 10-780-12 51.06 ### SC0007317 LATE FEE - ARM 2012 10-780-12 10-780-12 51.06 ### SC0007317 LATE FEE - ARM 2012 10-780-12 10-780-12 51.06 ### SC0008517 LATE FEE - SUD 2012 10-780-12 10-780-12 51.06 ### SC0008517 LATE FEE - SUD 2012 10-780-12 10-780-12 51.06 ### SC0008517 LATE FEE - SUD 2012 10-780-12 10-780-12 51.06 ### SC0008517 LATE FEE - SUD 2012 10-780-12 10-780-12 51.06 ### SC0008517 LATE FEE - SUD 2012 10-780-12 10-780-12 10-780-12 51.06 ### SC0008517 LATE FEE - SUD 2012 10-780-12 10-780-12 51.06 ### SC0008511 LATE FEE - SUD 2012 10-780-12 10-780-12 51.06 ### SC0008512 LATE FEE - SUD 2012 10-780-12 10-780-12 51.06 ### SC0008513 LATE FEE - SUD 2012 10-780-12 10-780-12 51.06 ### SC0008513 LATE FEE - SUD 2012 10-780-12 10-780-12 51.06 ### SC0008513 LATE FEE - SUD 2012 10-780-12 10-780-12 51.06 ### SC0008513 LATE FEE - SUD 2013 10-780-13 10-780-13 10-780-13 10-780-13 ### SC0008513 LATE FEE - SUD 2013 10-780-13 10-780-13 10-780-13 10-780-13 ### SC0008513 LATE FEE - SUD 2013 10-780-13	PHS					\$1.06
PARS						
PAGE SCOODS6580	PHS					
MED SC00068540 LATE FEE - TAM 2012 10-JAM-12 10-JAM-12 51.06	PHS					
NEW SCOOTOSSO	PHS					-
Mar	PHS					11-11-11-11-11-11-11-11-11-11-11-11-11-
March Marc	PHS	SC00073187	LATE FEE - MAR 2012			
### ### ### ### ### ### ### ### ### ##	PHS	SC00075612	LATE FEE - APR 2012	1	10-APR-12 10-APR-12	•
### SC00081255	PHS			1	10-MAY-12 10-MAY-12	\$1:06
### SC00083017 LATE PREW - ANG 2012 10 - ANG-12 10 - A	PHS			1	11-JUN-12 11-JUN-12	\$1.06
### SC00084701 LATE FUE - SEP 2012 10-SEP-12 1	PHS					\$1.06
SCOO096243						
### SC00088116 LATE FEE - NOV 2012						
SCO0090333	PHS					
SC00092105 LATE PEE - JAN 2013 10-JAN-13 10-JAN-13 10-JAN-14 10-JAN-13 10-JAN-14 10-JAN-13 10-JAN-14 10-JAN-13 10-JA	PHS					-
MR	PHS					-
MRS	PHS					-
HE	PHS	SC00097833	LATE FEE - MAR 2013			-
RE	PHS	SC00100026	LATE FEE - APR 2013	1		-
### ### ##############################	PHS	SC00101900	LATE FEE - MAY 2013	1	LO-MAY-13 10-MAY-13	-
SCO0106178	PHS			- 1	l0~JUN-13 10-JUN-13	\$1.06
Second S	PHS					\$1.06
### SC00109695 LATE FEE - OCT 2013 10-OCT-13 \$1.06 ### SC00111408 LATE FEE - OCT 2013 13-NOV-13 13-NOV-13 \$1.06 ### SC00111408 LATE FEE - DEC 2013 10-DEC-13 \$1.06 ### SC00113249 LATE FEE - DEC 2013 10-DEC-13 \$1.06 ### SC00113249 LATE FEE - DEC 2013 10-DEC-13 \$1.06 ### SC00115232 LATE FEE - JAN 2014 10-DEC-13 \$1.06 ### SC00115232 LATE FEE - JAN 2014 10-DEC-13 \$1.06 ### SC00115232 LATE FEE - FEE 2014 10-FEE-14 \$1.06 ### SC00120683 LATE FEE - APR 2014 10-FEE-14 10-ARR-14 \$1.06 ### SC00122683 LATE FEE - APR 2014 10-ARR-14 10-MAR-14 \$1.06 ### SC00122683 LATE FEE - APR 2014 10-ARR-14 10-ARR-14 \$1.06 ### SC00124765 LATE FEE - MAY 2014 10-ARR-14 10-ARR-14 \$1.06 ### SC00124765 LATE FEE - MAY 2014 10-ARR-14 12-MAY-14 \$1.06 ### SC00124765 LATE FEE - MAY 2014 10-ARR-14 12-MAY-14 \$1.06 ### SC00124765 LATE FEE - MAY 2014 10-ARR-14 10-ARR-14 12-MAY-14 \$1.06 ### SC00124765 LATE FEE - MAY 2014 10-ARR-14 10-ARR-14 12-MAY-14 \$1.06 ### SC00124765 LATE FEE - MAY 2014 10-ARR-14 10-ARR-14 12-MAY-14 \$1.06 ### SC00124765 LATE FEE - MAY 2014 10-ARR-14 10-ARR-14 12-MAY-14 \$1.06 ### SC00124765 LATE FEE - MAY 2014 10-ARR-14 10-ARR-14 12-MAY-14 \$1.06 ### SC00124765 LATE FEE - MAY 2014 10-ARR-14 10-ARR-14 12-MAY-14 \$1.06 ### SC00124765 LATE FEE - MAY 2014 10-ARR-14 10-ARR-14 12-MAY-14 \$1.06 ### SC00124765 LATE FEE - MAY 2014 10-ARR-14 10-ARR-14 12-MAY-14 \$1.06 ### SC00124765 LATE FEE - ARX 2014 10-ARR-14 10-ARR-14 10-ARR-14 \$1.06 ### SC00124765 TOTAL SC00124 ### SC00124765 TOTAL SC00124 ### SC00124 #	PHS					-
### SC00111408 LATE FEE - NOV 2013 13-NOV-13 1						
ES SC00113249 LATE VER - DEC 2013 10-DEC-13 10-DEC-13 \$1.06 ES SC00113249 LATE FEE - DEC 2013 10-DEC-13 10-DEC-13 \$1.06 ES SC0011767 LATE FEE - JAN 2014 10-JEN-14 10-JEN-14 \$1.06 ES SC0011767 LATE FEE - FEB 2014 10-FEB-14 10-FEB-14 \$1.06 ES SC00120683 LATE FEE - MAR 2014 10-MAR-14 10-MAR-14 \$1.06 ES SC00124873 LATE FEE - MAR 2014 10-APR-14 10-APR-14 \$1.06 ES SC00124875 LATE FEE - MAR 2014 10-APR-14 12-MAY-14 12-MAY-14 \$1.06 ES SC00124765 LATE FEE - MAR 2014 10-APR-14 12-MAY-14 12-MAY-14 \$1.06 ES SC00124765 LATE FEE - MAR 2014 10-APR-14 12-MAY-14 12-MAY-14 \$1.06 ES SC00124765 LATE FEE - MAR 2014 10-APR-14 12-MAY-14 12-MAY-14 \$1.06 ES SC00124765 LATE FEE - MAR 2014 10-APR-14 12-MAY-14 12-MAY-14 \$1.06 ES SC00124765 LATE FEE - MAR 2014 10-APR-14 10-APR-14 \$1.06 ES SC00124765 LATE FEE - MAR 2014 10-APR-14 10-APR-14 \$1.06 ES SC00124765 LATE FEE - MAR 2014 10-APR-14 10-APR-14 \$1.06 ES SC00124765 LATE FEE - MAR 2014 10-APR-14 10-APR-14 \$1.06 ES SC00124765 LATE FEE - MAR 2014 10-APR-14 10-APR-14 \$1.06 ES SC00124765 LATE FEE - MAR 2014 10-APR-14 10-APR-14 \$1.06 ES SC00124765 LATE FEE - MAR 2014 10-APR-14 10-APR-14 \$1.06 ES SC00124765 LATE FEE - MAR 2014 10-APR-14 10-APR-14 \$1.06 ES SC00124765 LATE FEE - MAR 2014 10-APR-14 10-APR-14 \$1.06 ES SC00124765 LATE FEE - MAR 2014 10-APR-14 10-APR-14 \$1.06 ES SC00124765 LATE FEE - MAR 2014 10-APR-14 10-APR-14 \$1.06 ES SC00124765 LATE FEE - MAR 2014 10-APR-14 10-APR-14 \$1.06 ES SC00124765 LATE FEE - MAR 2014 10-APR-14 10-APR-14 10-APR-14 \$1.06 ES SC00124765 LATE FEE - MAR 2014 10-APR-14 10-APR-14 10-APR-14 \$1.06 ES SC00124765 LATE FEE - MAR 2014 10-APR-14 10-APR-14 10-APR-14 \$1.06 ES SC00124765 LATE FEE - MAR 2014 10-APR-14 10-APR-14 10-APR-14 \$1.06 ES SC00124765 LATE FEE - MAR 2014 10-APR-14	PHS					
HE SC00115232 LATE FEE JAN 2014 10-JAN-14 10-JAN-14 \$1.06 HE SC0011767 LATE FEE FEE 2014 10-FEE-14 10-FEE-14 \$1.06 HE SC0011767 LATE FEE FEE MAR 2014 10-MAR-14 10-MAR-14 \$1.06 HE SC0012063 LATE FEE MAR 2014 10-ARR-14 10-ARR-14 \$1.06 HE SC00122873 LATE FEE ARR 2014 10-ARR-14 10-ARR-14 \$1.06 HE SC00122875 LATE FEE MAR 2014 10-ARR-14 10-ARR-14 \$1.06 HE SC00124765 LATE FEE MAR 2014 10-ARR-14 10-ARR-14 \$1.06 HE SC00124765 LATE FEE MAR 2014 10-ARR-14 10-ARR-14 \$1.06 HE SC00124765 LATE FEE MAR 2014 10-ARR-14 10-ARR-14 \$1.06 HE SC00124765 LATE FEE MAR 2014 10-ARR-14 10-ARR-14 \$1.06 HE SC00124765 LATE FEE MAR 2014 10-ARR-14 10-ARR-14 \$1.06 HE SC00124765 LATE FEE MAR 2014 10-ARR-14 10-ARR-14 \$1.06 HE SC00124765 LATE FEE MAR 2014 10-ARR-14 10-ARR-14 \$1.06 HE SC00124765 LATE FEE MAR 2014 10-ARR-14 10-ARR-14 \$1.06 HE SC00124765 LATE FEE MAR 2014 10-ARR-14 10-ARR-14 \$1.06 HE SC00124765 LATE FEE MAR 2014 10-ARR-14 10-ARR-14 \$1.06 HE SC00124765 LATE FEE MAR 2014 10-ARR-14 10-ARR-14 \$1.06 HE SC00124765 LATE FEE MAR 2014 \$1.06 HE SC0012476 LATE SC0012476 LATE SC0012476 \$1.06 HE SC001	PHS					
HS SC00117767 LATE FEE - FEB 2014 10-FEB-14 10-FEB-14 51.06 HS SC0012063 LATE FEE - MAR 2014 10-MAR-14 10-MAR-14 51.06 HS SC00122673 LATE FEE - MAR 2014 10-MAR-14 10-MAR-14 10-MAR-14 10-MAR-14 10-MAR-14 \$1.06 HS SC001226765 LATE FEE - MAY 2014 12-MAY-14 12-MAY-14 \$1.06 HS SC00124765 LATE FEE - MAY 2014 12-MAY-14 12-MAY-14 \$1.06 HS SC00124765 LATE FEE - MAY 2014 12-MAY-14 12-MAY-14 12-MAY-14 \$1.06 HS SC00124765 LATE FEE - MAY 2014 12-MAY-14 12-MAY-14 \$1.06 HS SC00124765 LATE FEE - MAY 2014 12-MAY-14 12-MAY-14 \$1.06 HS SC00124765 LATE FEE - MAY 2014 12-MAY-14 12-MAY-14 \$1.06 HS SC00124765 LATE FEE - MAY 2014 12-MAY-14 12-MAY-14 \$1.06 HS SC00124765 LATE FEE - MAY 2014 12-MAY-14 12-MAY-14 \$1.06 HS SC00124765 LATE FEE - MAY 2014 12-MAY-14 12-MAY-14 \$1.06 HS SC00124765 LATE FEE - MAY 2014 12-MAY-14 12-MAY-14 \$1.06 HS SC00124765 LATE FEE - MAY 2014 12-MAY-14 12-MAY-14 \$1.06 HS SC00124765 LATE FEE - MAY 2014 12-MAY-14 12-MAY-14 \$1.06 HS SC00124765 LATE FEE - MAY 2014 12-MAY-14 12-MAY-14 \$1.06 HS SC00124765 LATE FEE - MAY 2014 12-MAY-14 12-MAY-14 \$1.06 HS SC00124765 LATE FEE - MAY 2014 12-MAY-14 12-MAY-14 \$1.06 HS SC00124765 LATE FEE - MAY 2014 12-MAY-14 12-MAY-14 \$1.06 HS SC00124765 LATE FEE - MAY 2014 12-MAY-14 12-MAY-14 \$1.06 HS SC00124765 LATE FEE - MAY 2014 12-MAY-14 12-MAY-14 \$1.06 HS SC00124765 LATE FEE - MAY 2014 12-MAY-14 12-MAY-14 \$1.06 HS SC00124765 LATE FEE - MAY 2014 12-MAY-14 12-MAY-14 \$1.06 HS SC0012477 LATE FEE - MAY 2014 12-MAY-14 12-MAY-14 12-MAY-14 \$1.06 HS SC0012477 LATE FEE TO SC0012477 SATURE FEE TARE STORMER FYOO TROUBER STORMER STORMER FYOO TROUBER STORMER FYOO TROUBER STORMER FYOO TROUBER STORMER FYOO TROUBER STORMER STORMER FYOO TROUBER STORMER STORMER FYOO TROUBER STORMER STORMER FYOO TROUBER STORMER FYOO TROUBER STORMER FYOO	PHS					
HS SC00120683 LATE FEE - MAR 2014 10-MAR-14 10-MAR-14 \$1.06 HS SC00122873 LATE FEE - APR 2014 10-APR-14 10-APR-14 \$1.06 HS SC00122873 LATE FEE - APR 2014 10-APR-14 10-APR-14 10-APR-14 \$1.06 HS SC00124765 LATE FEE - MAY 2014 12-MAY-14 12-MAY-14 \$1.06 Total of delinquent transactions (Account): \$431.97 Total of delinquent transactions (Customer): \$431.97 Total of delinquent transactions (Customer): \$431.97 Total of delinquent transactions (Account): \$150.00 Total of delinquent transactions (Account): \$150.00 Total of delinquent transactions (Account): \$150.00 Total of delinquent transactions (Customer): \$150.00 HST WEST ARROWS AGREED TANK FEE TANKS: FY03 000052717 30-SEP-03 31-OCT-03 \$150.00 Total of delinquent transactions (Account): \$150.00 Total of Selinquent transactions (Account): \$150.00 Total of Seli	PHS				THE AMERICAN PROPERTY OF THE P	
HS SC00122873 LATE FRE - APR 2014 10-APR-14 10-APR-14 12-MAY-14 \$1.06 HS SC00124765 LATE FRE - MAY 2014 12-MAY-14 12-MAY-14 12-MAY-14 12-MAY-14 \$1.06 HS SC00124765 LATE FRE - MAY 2014 12-MAY-14 12-MAY-14 12-MAY-14 12-MAY-14 \$1.06 HS SC00124765 LATE FRE - MAY 2014 12-MAY-14 12-MAY-14 12-MAY-14 12-MAY-14 \$1.06 HS SC00124765 LATE FRE - MAY 2014 12-MAY-14 12-MAY-14 12-MAY-14 12-MAY-14 \$1.06 HS SC00124765 LATE FRE - MAY 2014 12-MAY-14 12	PHS	SC00120683				
Total of delinquent transactions (Account): \$431.97 Total of delinquent transactions (Customer): \$431.97 UST0206835 REINSTATE INVOICE/APPLY CREDI 37870 11-APR-07 11-MAY-07 \$150.00 Total of delinquent transactions (Account): \$150.00 Total of delinquent transactions (Customer): \$150.00 Total of delinquent transactions (Customer): \$150.00 Total of delinquent transactions (Account): \$150.00 Total of delinquent transactions (Customer): \$150.00 Total of Total	PHS	SC00122873	LATE FEE - APR 2014			44.5
Total of delinquent transactions (Customer): \$431.97	PHS	SC00124765	LATE FEE - MAY 2014	1	12-MAY-14 12-MAY-14	\$1.06
UST0206835 REINSTATE INVOICE/APPLY CREDI 37870 11-APR-07 11-MAY-07 \$150.00				Total of delinquent tran	nsactions (Account):	\$431.97
Debtcollpath Stage: WHOLD:REFERRED, UNCOL:EXHAUST Calls:				Total of delinquent tran	nsactions (Customer):	\$431.97
Debtcollpath Stage: WHOLD:REFERRED, UNCOL:EXHAUST Calls:						
Total of delinquent transactions (Account): \$150.00 Total of delinquent transactions (Customer): \$150.00 LESTOMER MAME: GARDNER & GARDNER INC CCOUNT #: 0021928A Debtcollpath Stage: WHOLD:REFERRED,UNCOL:EXHAUST Calls: ST AST0122740 A'GROUND TANK FEE TANKS:FY03 0000052717 30-SNP-03 31-OCT-03 \$150.00 Total of delinquent transactions (Account): \$150.00 Total of delinquent transactions (Customer): \$150.00 LESTOMER MAME: GARDNER ASPHALT INC CCOUNT #: 20036309 Debtcollpath Stage: WHOLD:REFERRED Calls: MAIL PS GPS0134925 GEN PMTS STORMWTR FY09 TXR05W860 31-DEC-08 31-JAN-09 \$125.00 PS GPS0142172 GEN PMTS STORMWTR FY10 TXR05W860 31-DEC-09 31-JAN-10 \$200.00 PS GPS0150199 GEN PMTS STORMWTR FY10 TXR05W860 31-DEC-10 31-JAN-11 \$200.00		- Marian		llpath Stage: WHOLD:REFER	RRED, UNCOL: EXHAUST Calls	<u>.</u>
Total of delinquent transactions (Account); \$150.00 Total of delinquent transactions (Customer): \$150.00 Lustomer Name: Gardner & Gardner inc Goownt #: 0021928A Debtcollpath Stage: WHOLD:REFERRED,UNCOL:EXHAUST Calls: ST AST0122740 A'GROUND TANK FEE TANKS:FY03 0000052717 30-SKP-03 31-OCT-03 \$150.00 Total of delinquent transactions (Account): \$150.00 Total of delinquent transactions (Customer): \$150.00 Lustomer Name: Gardner Asphalt inc Goownt #: 20036309 Debtcollpath Stage: WHOLD:REFERRED Calls: MAIL PE GPS0134925 GEN PMTS STORMWIR FY09 TXR05W860 31-DEC-08 31-JAN-09 \$125.00 PS GPS0142172 GEN PMTS STORMWIR FY10 TXR05W860 31-DEC-09 31-JAN-10 \$200.00 PS GPS0150199 GEN PMTS STORMWIR FY10 TXR05W860 31-DEC-10 31-JAN-11 \$200.00	UST	UST0206835	REINSTATE INVOICE/AF	PLY CREDI 37870 1	1-APR-07 11MAY-07	¢150 00
Total of delinquent transactions (Customer): \$150.00 Unstomer Name: Gardner a Gardner inc						
### STORMET Name: GARDNER & GARDNER INC CCCOUNT #: 0021928A		6.0			6 PT (100 PT 100	\$150.00
Debtcollpath Stage: WHOLD:REFERRED,UNCOL:EXHAUST Calls:				Total of delinquent tran	nsactions (Customer):	\$150.00
Debtcollpath Stage: WHOLD:REFERRED,UNCOL:EXHAUST Calls:	Custome	r Name: GARDNER	& GARDNER INC			
Total of delinquent transactions (Account): \$150.00 Total of delinquent transactions (Customer): \$150.00 ustomer Name: GARDNER ASPHALT INC ccount #: 20036309		BANK A CONTRACTOR OF THE PARTY		llpath Stage: WHOLD: REFER	RRED, UNCOL: EXHAUST Calls	
Total of delinquent transactions (Customer): \$150.00 Ustomer Name: Gardner Asphalt Inc Gcount #: 20036309 Debtcollpath Stage: WHOLD:REFERRED Calls: MAIL	AST	AST0122740	A'GROUND TANK FEE TA	NKS:FY03 0000052717 3	0-SEP-03 31-OCT-03	\$150.00
Total of delinquent transactions (Customer): \$150.00 Ustomer Name: GARDNER ASPHALT INC				Total of delinquent tran	nsactions (Account):	\$150.00
ustomer Name: GARDNER ASPHALT INC ecount #: 20036309 Debtcollpath Stage: WHOLD:REFERRED Calla: MAXL PE GPS0134925 GEN PMTS STORMWTR FY09 TXR05W860 31-DEC-08 31-JAN-09 \$125.00 PS GPS0142172 GEN PMTS STORMWTR FY10 TXR05W860 31-DEC-09 31-JAN-10 \$200.00 PS GPS0150199 GRN PMTS STORMWTR FY11 TXR05W860 31-DEC-10 31-JAN-11 \$200.00				Total of delinquent tran	nsactions (Customer):	
PS GPS0134925 GEN PMTS STORMWTR FY09 TXR05W860 31-DEC-08 31-JAN-09 \$125.00 PS GPS0142172 GEN PMTS STORMWTR FY10 TXR05W860 31-DEC-09 31-JAN-10 \$200.00 PS GPS0150199 GRN PMTS STORMWTR FY11 TXR05W860 31-DEC-10 31-JAN-11 \$200.00				 8		*******
PE GPS0134925 GEN PMTS STORMWTR FY09 TXR05W860 31-DEC-08 31-JAN-09 \$125.00 PS GPS0142172 GEN PMTS STORMWTR FY10 TXR05W860 31-DEC-09 31-JAN-10 \$200.00 PS GPS0150199 GEN PMTS STORMWTR FY11 TXR05W860 31-DEC-10 31-JAN-11 \$200.00	0 /00	THE PROPERTY OF THE PARTY OF TH	0000 0 E0000 0 CONTRACTOR ALCOHOL TUBE	llnath Ctago, Wooth Paren	ontin a second	123.00
PS GPS0142172 GEN PMTS STORMWTR FY10 TXR05W860 31-DEC-09 31-JAN-10 \$200.00 PS GPS0150199 GEN PMTS STORMWTR FY11 TXR05W860 31-DEC-10 31-JAN-11 \$200.00	0000000	<u>π.</u> 2000003	Depres	Lipach Stage: WHOLD:REFER	Calla:	MAIL
PS GPS0150199 GEN PMTS STORMWTR FY11 TXR05W860 31-DEC-10 31-JAN-11 \$200.00	GPS				1-DEC-08 31-JAN-09	\$125.00
DG GDGA150051	GPS					
FO GFB0130231 GEM PMTS STORMWIR FY12 TER05W860 31-JAN-12 29-FEB-12 \$200.00	GPS CDC					
	urb	GPSUID825I	GEN PMTS STORMWTR	FY12 TXR05W860 3:	I-JAN-12 29-FEB-12	\$200.00
Total of delinquent transactions (Account): \$725.00				Total of delinquent tran	nsactions (Account):	\$725.00

JUDITH ANN GARDNER, TRUSTEE; JACK GARNER GARDNER, JR.; GINA GAY GARDNER, and LU ZANE GARDNER BURLESON

Post Office Box 207

Junction, Texas 76849-0446 Telephone Nos.: 325-446-2966 and 325-446-2320

May 13, 2014

TOE Q
WATER SUFFLY DI

Texas Commission On Environmental Quality Water Permitting MC 160 Post Office Box 13088 Austin, Texas 78711-3088

Re:

Application For Amendment To Water Right; Supplemental Dam/Reservoir

Information Sheet

Maynard Creek, Kimble County, Texas

Dear Sirs:

Enclosed are the completed TCEQ Application For Amendment To Water Right and Supplemental Dam/Reservoir Information Sheet.

The existing dam structure on Maynard Creek was built approximately 75 years and has been in the same location since that time.

We are requesting the TCEQ issue a permit for the existing dam structure for the impoundment of water on Maynard Creek according to the Application and Supplemental Dam/Reservoir Information Sheet.

We are the owners of Certificate of Adjudication No. 1928 authorizing use to divert and use 35 acre feet of water from Maynard Creek, Kimble County, Texas, for irrigation purposes. Should it necessary to obtain the permit for the dam, we are request you furnish us the necessary forms to complete to apply for transferring a sufficient amount of the irrigation feet of water behind the dam.

Yours truly,

ludith Ann Gardner, Trustee

ary Garner Gardner, Jr

Gina Gay Gardner

Lou Zane Gardner Burleson



Received and Original

Texas Commission on Environmental Quality and to Dept.

PO Box 13087, MC-160, Austin, Texas 78711-3087 Telephone (512) 239-4691, FAX (512) 239-4770

JUAT 08 2014

TCEQ/Revenue Section

APPLICATION FOR AMENDMENT TO A WATER RIGHT

Notice: This form will not be processed until all delinquent fees and/or penalties owed to the TCEQ or the Office of the Attorney General on behalf of the TCEQ are paid in accordance with the Delinquent Fee and Penalty Protocol.

Custom	er Reference Number (if issued): <u>CN</u>
Note: If y	ou do not have a Customer Reference Number, complete Section II of the Core Data Form (TCEQ-10400) and submit it with this application.
1.	Name: Judith Ann Gardner, Trustee; Jack Garner Gardner, Jr.; Gina Gay Gardner and
	Address: Post Office Box 207 Lou Zane Gardner Burleson
	Junction, Texas 76849
	Phone Number: 325-446-2966 Fax Number: 325-446-2664
	Email Address:
2.	Applicant owes fees or penalties? Tyes IXXNo If yes, provide the amount and the nature of the fee or penalty as well as any identifying number: The permit No. Certificate of Adjudication No.
3.	
	valersied. North Liano River
	Reservoir (present condition, if one exists):
	County: Kimble
4.	Proposed Changes To Water Right Authorizations:
£.	
	(Attach additional page as necessary, attach map/piat depicting project location, diversion point, place of use, and other pertinent data).
5.	I understand the Agency may require additional information in regard to the requested amendment before considering this application. Ull
	Subscribed and sworn to me as being true and correct before me thisday of
	JEANNIE M. CHOATE MY COMMISSION EXPIRES October 1, 2014 Notary Public, State of Texas

Form TCEQ-10201 (revised 2/2010)

Page 1

Supplemental Diversion Point Information Sheet

Location of point of diversion at Latitude°N, Longit	ude	°W, also,
bearing°,feet (distance) from thec	orner of the	
Original Survey No, A	ostract No	, in
County, Texas. (Provide the latitude a least six decimal places. Indicate the method used to calculate the diversion po	nd longitude coor	dinates in decimal d
Location from County Seat: miles in adirection from _		
County, Texas.	······································	······································
Location from nearby town (if other than County Seat): mil	es in a	
direction from, a nearby town shown on coun		
4) Zip Code:	,	
5) The diversion will be (check ($$) all appropriate boxes and if applicab	e, indicate whet	ther existing or pro
Directly from stream	Existing	
Directly from stream	Existing	Proposed
From an an abannol reconvoir	4	
From a stream to an off shared leasure in		
From a stream to an off-channel reservoir		
From a stream to an off-channel reservoir From a stream to an on-channel reservoir		
From a stream to an off-channel reservoir From a stream to an on-channel reservoir From an off-channel reservoir		
From a stream to an off-channel reservoir From a stream to an on-channel reservoir		
From a stream to an off-channel reservoir From a stream to an on-channel reservoir From an off-channel reservoir Other method (explain fully, use additional sheets if necessary) 6) Rate of Diversion (Check (√) applicable provision):		
From a stream to an off-channel reservoir From a stream to an on-channel reservoir From an off-channel reservoir Other method (explain fully, use additional sheets if necessary) 6) Rate of Diversion (Check (√) applicable provision): 1. Diversion Facility:		
From a stream to an off-channel reservoir From a stream to an on-channel reservoir From an off-channel reservoir Other method (explain fully, use additional sheets if necessary) 6) Rate of Diversion (Check (√) applicable provision): 1. Diversion Facility: A Maximum gpm (gallons per minute)		
From a stream to an off-channel reservoir From a stream to an on-channel reservoir From an off-channel reservoir Other method (explain fully, use additional sheets if necessary) 6) Rate of Diversion (Check (√) applicable provision): 1. Diversion Facility: A Maximum gpm (gallons per minute) 1) Number of pumps 2) Type of pump		
From a stream to an off-channel reservoir From a stream to an on-channel reservoir From an off-channel reservoir Other method (explain fully, use additional sheets if necessary) 6) Rate of Diversion (Check (√) applicable provision): 1. Diversion Facility: A Maximum gpm (gallons per minute) 1) Number of pumps 2) Type of pump 3) gpm, Pump capacity of each pump		
From a stream to an off-channel reservoir From a stream to an on-channel reservoir From an off-channel reservoir Other method (explain fully, use additional sheets if necessary) 6) Rate of Diversion (Check (√) applicable provision): 1. Diversion Facility: A Maximum gpm (gallons per minute) 1) Number of pumps 2) Type of pump		
From a stream to an off-channel reservoir From a stream to an on-channel reservoir From an off-channel reservoir Other method (explain fully, use additional sheets if necessary) 6) Rate of Diversion (Check (√) applicable provision): 1. Diversion Facility: A Maximum gpm (gallons per minute) 1) Number of pumps 2) Type of pump 3) gpm, Pump capacity of each pump		

Supplemental Dam/Reservoir Information Sheet

Dam (structure), Reservoir and Watercourse Data

۹.	Type of Storage Reservoir (indicate by checking (√) all applicable)								
	on-channel off-channel existing structure proposed structure* exempt structure**								
	*Applicant shall provide a copy of the notice that was mailed to each member of the governing body of each county and municipality in which the reservoir, or any part of the reservoir, will be located as well as copies of the certified mailing cards.								
	TWC Section 11.143 for uses of water for other than domestic, livestock, or fish and wildlife from an existing, exempt reservoir with a capacity of 200 acre-feet or less. Please complete Paragraph 6 below if proceeding under TWC 11.143.								
	Date of Construction								
В.	Location of Structure No								
	1) Watercourse: Maynard Creek								
	2) Location from County Seat: 17.9 miles in a /S 86° 45¹ W Junction								
	Kimble County, Texas.								
	Location from nearby town (if other than County Seat): $\frac{1.3}{1.3}$ miles in a $\frac{1.3}{1.3}$ direction from								
	Roosevelt, a nearby town shown on county highway map.								
	3) Zip Code: 76874								
	4) The dam will be/is located in theErnest_FranckeOriginal Survey								
	No. 529, Abstract No. 123 inKimbleCounty, Texas.								
	5) xStattorx XXXXXXXXX the centerline of the dam is S 48 ° 04 ' W (bearing), 8147 feet								
	(distance) from the E or NE corner of Ernest Francke Original								
	Survey No. 529, Abstract No. 123, in <u>Kimble</u> County, Texas, also								
	being at Latitude 30.473800 °N, Longitude 100.065200 °W. (Provide the latitude and longitude coordinates in decimal degrees, to at least six decimal places, indicate the method used to calculate the diversion point location)								
C.	coordinates in decimal degrees, to at least six decimal places. Indicate the method used to calculate the diversion point location). hand held Garmin "GPS map 76" Reservoir:								
	1) Acre-feet of water impounded by structure at normal maximum operating level: 6.7								
	2) Surface area in acres of reservoir at normal maximum operating level: 1.34								
D.	4E 242 70 7								
E.									
	1) If this is a U.S. Natural Resources Conservation Service (NRCS) (formerly Soil Conservation								
	Service (SCS)) floodwater-retarding structure, provide the Site No and watershed								
	project nameNot Applicable								
	2) Do you request authorization to close the "ports" or "windows" in the service spillway?								
	TI Yes INO								

Supplemental Discharge Point Information Sheet

Dis	scharge Point No. or Name: Not Applicable
1)	Select the appropriate box for the source of water being discharged:
	□ Treated effluent
	□ Groundwater
	□ Other
2) !	Location of discharge point will be/is at Latitude° N, Longitude°W,
als	o bearing°,feet from the corner of the
	Original Survey No, Abstract No, inCounty, Texas.
	Provide the latitude and longitude coordinates in decimal degrees, to at least six decimal places, and indicate the method used to calculate the diversion point location. (i.e., GPS Unit, USGS 7.5 Topographic Map, etc.)
3)	Location from County Seat: miles in adirection from,
	County, Texas.
	Location from nearby town (if other than County Seat): miles in a
	direction from, a nearby town shown on county highway map.
4)	
5)	Water will be discharged intostream/reservoir,
	(tributaries)
	Basin.
6)	Water will be discharged at a maximum rate of cfs (gpm).
7)	
8)	The purpose of use for the water being discharged will be
	Additional information required:
Fo	r groundwater
	1. Provide water quality analysis and 24 hour pump test for the well if one has been conducted.
	2. Locate and label the groundwater well(s) on a USGS 7.5 Minute Topographic Map
	3. Provide a copy of the groundwater well permit if it is located in a Groundwater Conservation District.
	4. What aquifer the water is being pumped from?

For treated effluent

- 1. What is the TPDES Permit Number? Provide a copy of the permit.
- 2. Provide the monthly discharge data for the past 5 years.
- 3. What % of treated water was groundwater, surface water?
- 4. If any original water is surface water, provide the base water right number.



TCEQ Core Data Form

TCEQ Use Only

For detailed instructions regarding completion of this form, please read the Core Data Form Instructions or call 512-239-5175.

SECTION I: Ger	neral Information						
	ion (if other is checked please					material of the property for	ā
	tration or Authorization (Core Da	A CHARLESTON		ibmitted w	th the program a	ALABASA ASSA SA S	
	ata Form should be submitted wit				Other		000
2. Attachments	Describe Any Attachments: (sporter Application,		
Yes ☐No 3. Customer Reference	Change of Ownership Fo		s link to sea	100000000000000000000000000000000000000	real and a second second	decident demonstra annistra antira annistra annistra a annistra a annistra a annistra a annistra a a a a annist	5 0
	: Number (II Issued)	for CN or	RN numbers	s in _	1000 N	Reference Numbe	****
CN		<u>Centra</u>	al Registry**	R	<u>N</u>	ယ္	<u>.<</u>
SECTION II: C	istomer Information						
	ustomer Information Updates (r		77.	900			
	osed or Actual) - as it relates to the	,, to 10101 1	ALINE PERSONS	mile that profile	Please check only	r <u>one</u> of the following:	
Owner Occupational License	☐ Operator ee ☐ Responsible Party		Owner & Op Voluntary C		plicant []C	Other:	
7. General Customer In	nformation						
A STATE OF THE PARTY OF THE PAR	ne (Verifiable with the Texas Sec	retary of S	-		□ No	ange in Regulated I Change**	Entity Ownership
**If "No Change" and S	Section I is complete, skip to Se	ction III -	- Regulate	d Entity In	formation.		
8. Type of Customer:	Corporation		Individual		Sole Prop	rietorship- D.B.A	
City Government	County Government		Federal Go	vernment	State Gov	ernment	
Other Government	☐ General Partnership		Limited Par	tnership	·⊠ Other:	Trust	
9. Customer Legal Nar	me (If an ipdividual, print last name fl	rst: ex: Doc	e, John)	If new Cu	istomer, enter pre	nous Customer	End Date:
	er, Trustee of the Gardne r Gardner, Jr.; Lou Zane (The same of the sa		a	n Gardner	<u> </u>	The print of the section of the sect
10 15 1 12 15 11 1 1 1 1 1 1 1 1 1 1 1 1 1	ffice Box 207			l			
10. Mailing							
Address: City	Junction	State	TX	ZIP	76849	ZIP + 4	
		State				6.71.7.7.7.7.7.7.7.7.7.7.7.7.7.7.7.7.7.7	
11. Country Mailing In	formation (if outside USA)	1.74	12	(, E-Mail A	ddress (if applicab	le)	
13. Telephone Number	4	4. Extens	ion or Cod	le	15. Fax)	Number (If applicab	le)
16. Federal Tax ID (9 dig	#s) 17. TX State Franchise Ta	X ID (11 dis	yits) 18.	DUNS Nu	mber(li applicable)	19. TX SOS Filing	Number (if applicable)
20. Number of Employ	ees		7. 40.		21. In	dependently Owne	d and Operated?
☑ 0-20 ☐ 21-100	☐ 101-250 ☐ 251-500		and higher	anti S		☐ Yes	⊠ No
SECTION III. D	legulated Entity Infor			35346			
	Entity Information (if New Regi			tad halaw	this form should	to occaminated by	a hamilt application
New Regulated Enti					gulated Entity Info	150 550	Change** (See below)
Fell i Addition mith	**If "NO CHANGE" is checked	-					Straings (See polosy)
23. Regulated Entity N	ame (name of the site where the reg	7.1.1					

24. Street Address		 !	S				j	
of the Regulated								
Enlity: <u>(No P.O. Boxes)</u>	City		*****	State		ZIP		ZIP + 4
25. Mailing								
Address:	City			State		ZIP		ZIP + 4
26. E-Mail Address:		200 300 000	20000					
27. Telephone Numbe	r		28	Extension	or Code	29. Fax	Number (if applicab	le)
() -						()		
30. Primary SIC Code	(4 digits)	31. Seconda	y SIC Cod	e (4 digits)	32. Primary N 5 or 6 digits)	IAICS Code	33. Seco (5 or 6 digit	ndary NAICS Code
34. What is the Primar	v Busine	ss of this entit	v? /Pleas	e do not renea	t the SIC or NA	IOS descripti	on I	
And other to discussioning	J Buonic	oo or and onde	Yara (Laced)	a do nor ropoc	t ma cro of the	ioo descripij	ang mening mengap	
Qı	.estions	34 - 37 addres	s neograph	nic location	Please refer	to the inet	ructions for appli	cability
35. Description to Physical Location:			o googiupi	110 100000111	7 10400 10101	to the mot	actions for appli	outsiney.
36, Nearest City			Co	unty		State		Nearest ZIP Code
		# 1700 AND TO AN	#1100minute #1			**		
37. Latitude (N) In De	cimal:				38. Longitu	ide (W) li	n Decimal:	
Degrees	Minutes		Seconds		Degrees		Minutes	Seconds
39. TCEQ Programs and updates may not be made. If y	d I D Num our Program	bers Check all Pron is not listed, check	ograms and write other and write	ite in the permit te it in. See the	s/registration num Core Data Form i	bers that will b instructions for	e affected by the updat additional guldance,	tes submitted on this form or the
☐ Dam Safety		Districts	E	☐ Edwards Ad	quifer	□ Industr	al Hazardous Waste	Municipal Solid Waste
New Source Review -	Air 🔲	OSSF	E	Petroleum S	Storage Tank	☐ PWS		Sludge
Stormwater		Title V – Air		Tires		☐ Used (Dil	☐ Utilities
☐ Voluntary Cleanup		Waste Water		Wastewat	er Agriculture	Water Water	Rights	Other:
SECTION IV: P	repar	er Informa	tion					
		on Blackbu	700 700 700 700		41.	Title;	Attorney at La	nw .
42. Telephone Numbe		43. Ext./Code	7 32 3 2 30	ax Number		5. E-Mail Ad	A CONTRACTOR OF THE PARTY OF	
(325)446-3336			(32	5) 446-33:	37			
SECTION V: A	uthor.	ized Signa	ture					
46. By my signature b	elow, I o re autho	certify, to the b	est of my					rm is true and complete, and/or as required for the
(See the Core Data Fo	orm inst	ructions for m	ore inform	ation on w	ho should si	gn this for	m.)	
Company:					Job Title			
		n Garnder, ' dner Burles				r, Jr.; Loı	Phone:	(325)446-2966

Signature:

X Ami Day Landrer
X Dulith ann Barany

X Josh Danny Jardner, Ja.

MALE SUPPLY DIA.

AND ATTACHES USING DIA.

BEOSTAGES

TO ED

TO E





7010 2780 0001 1161 9725



1000





\$7.19

78

WILLIAM KEATON BLACKBURN

Attorney-at-Law Post Office Box 446 Junction, Texas 76849-0446

TO:

Texas Commission On Environmental Quality Water Permitting MC 106
Post Office Box 13088
Austin, Texas 78711-3088

RECEIVED

JUN 09 2014 TCEQ MAIL CENTER MM

CERTIFICATE OF ADJUDICATION

CERTIFICATE OF ADJUDICATION: 14-1496

OWNER:

Bonnie B. Gardner (Mrs. Joe M. Gardner) Fort McKavett Route, Box 57 Junction, Texas 76849

COUNTY: Kimble

PRIORITY DATE: 1898

WATERCOURSE: Maynard Greek,

BASIN: Colorado River

tributary of North Llano River,

tributary of Llano River

WHEREAS, by final decree of the 33rd District Court of Llano County, in Cause No. 5,538, In Re: The Adjudication of Water Rights in the Llano River Matershed of the Colorado River Basin, dated September 24, 1979, a right was recognized under Claim 6841 authorizing Mrs. Joe M. Gardner to appropriate waters of the State of Texas as set forth below;

NOW, THEREFORE, this certificate of adjudication to appropriate waters of the State of Texas in the Colorado River Basin is issued to Mrs. Joe M. Gardner, subject to the following terms and conditions:

1. IMPOUNDMENT

Owner is authorized to maintain a dam and reservoir on Maynard Creek and to impound therein not to exceed 8 acre-feet of water. A point on the dam at the center of the stream is N 65° 30° E, 8100 feet from the west corner of the Ernst Francke Survey 529, Abstract 123, Kimble County, Texas.

2. USE

Owner is authorized to divert and use not to exceed 35 acre-feet of water per annum from the above described reservoir located on Maynard Creek to irrigate a maximum of 53 acres of land out of a 215.7 acre tract in the Ernst Francke Survey 529, Abstract 123, Kimble County, Texas, said 215.7 acre tract being described as follows:

- BEGINNING at a stone mound, the South corner of the E. Francke Survey 529;
- (2) THENCE N 45° E, 2540 varas to a stone mound in South line of Survey 529 on the South/bank of Maynard Creek;
- (3) THENCE with the meanderings of said creek as follows:
 - a. N 60° 15' W, 145 varas;
 - b. N 75° 45' W. 102.5 varas;
 - c. S 85° 15' W, 50 varas;
 - d. N 85° W, 71 varas;
 - e. N 79° 30' W, 117 varas;
 - f. S 61° 30' W, 77 varas:
- (4) THENCE N 42° W, 86 varas crossing Maynard Creek to a stone mound under a high bluff:
- (5) THENCE S 45° W. 2201 varas to a stone mound in the Southwest line of Survey 529;

CERTIFICATE OF ADJUDICATION 14-1496, PAGE 2 OF 2 PAGES.

(6) THENCE S 45° E, 511.5 varas to the place of beginning, containing 215.7 acres of land, more or less.

3. DIVERSION

A. Location:

At a point on the east bank of Maynard Creek which is N 58° 15' E, 6750 feet from the west corner of the aforesaid survey.

B. Maximum Rate: 1.34 cfs (600 gpm).

4. PRIORITY

The time priority of the owner's right is 1898.

5. SPECIAL CONDITION

Owner shall maintain a suitable outlet in the dam authorized herein to allow the free passage of water that owner is not entitled to divert or impound.

The locations of pertinent features related to this certificate are shown on Page 2 of the Llano River Watershed Certificates of Adjudication Maps, copies of which are located in the offices of the Texas Department of Water Resources and the office of the County Clerk.

This certificate of adjudication is issued subject to all terms, conditions and provisions in the final decree of the 33rd District Court of Llano County, in Cause No. 5,538. In Re: The Adjudication of Water Rights in the Llano River Watershed of the Colorado River Basin, dated September 24, 1979, and supersedes all rights of the owner or owners asserted in that cause.

This certificate of adjudication is issued subject to senior and superior water rights in the Colorado River Basin.

This certificate of adjudication is issued subject to the Rules of the I Texas Department of Water Resources and its continuing right of supervision of State water resources consistent with the public policy of the State as set forth in the Texas Water Code.

This water right is appurtenant to the above-described land within which irrigation is authorized, unless and until severed from the land. A transfer of any portion of the above-described land includes, unless otherwise specified, that portion of the water right which is appurtenant to the transferred land at the time of the transaction.

TEXAS WATER COMMISSION

Felix McDonald, Chairman

DATE ISSUED:

AUG 15 1980

ATTEST:

Mary uni Sefue Mary Ann Jefner, Chief Clerk

t l