

Renee Collins
Sr. Director
Environmental Services

Luminant Power 6555 Sierra Drive Irving, TX 75039

T 214.875-8338 C 214.406.2452 F 214.875-8699

December 4, 2023

Texas Commission on Environmental Quality Water Supply Division Water Rights Permitting MC-160 12100 Park 25 Circle Austin, Texas 78753

RE: Luminant Mining Company LLC

Monticello Lignite Mining Area

Pond GR-04 and GR-15 Water Use Application

Dear Sir or Madam:

Luminant Mining Company LLC (Luminant) hereby submits the original Application for a Water Use to authorize the impoundment of inflows for two permanent post-mine ponds greater than 200 acre-feet, ponds GR-04 and GR-15, in the Monticello Lignite Mining Area. No diversion of stored water is being requested.

Also enclosed are two checks for the various fees associated with the costs of processing these two applications. Check No. for \$480.64 is for the GR-04 application and Check No. for \$405.84 is for the GR-15 application.

Your attention to this application is appreciated. If you have any questions, please contact Dr. Justin Ewing of our staff at 214-875-9130 or via e-mail at

Sincerely,

Renee Collins

RC/JME/tg Enclosure

### TEXAS COMMISSION ON ENVIRONMENTAL QUALITY

TCEQ WATER RIGHTS PERMITTING APPLICATION

#### ADMINISTRATIVE INFORMATION CHECKLIST

Complete and submit this checklist for each application. See Instructions Page 5.

ľ		Y/N	
	_Administrative Information Report		_Worksheet 3.0
	_Additional Co-Applicant Information		_Additional W.S. 3.0 for each Point
	_Additional Co-Applicant Signature Pages		_Recorded Deeds for Diversion Points
_	_Written Evidence of Signature Authority		_Consent for Diversion Access
_	_Technical Information Report		_Worksheet 4.0
	_USGS Map (or equivalent)		_TPDES Permit(s)
	_Map Showing Project Details		_WWTP Discharge Data
	_Original Photographs		Groundwater Well Permit
	_Water Availability Analysis		_Signed Water Supply Contract
	_Worksheet 1.0		_Worksheet 4.1
	_Recorded Deeds for Irrigated Land	X	_Worksheet 5.0
	_Consent for Irrigated Land		_Addendum to Worksheet 5.0
	_Worksheet 1.1		_Worksheet 6.0
_	_Addendum to Worksheet 1.1		Water Conservation Plan(s)
	_Worksheet 1.2		Drought Contingency Plan(s)
	_Worksheet 2.0		Documentation of Adoption
	_Additional W.S. 2.0 for Each Reservoir		_Worksheet 7.0
	_Dam Safety Documents		Accounting Plan
	_Notice(s) to Governing Bodies	X	Worksheet 8.0
_	_Recorded Deeds for Inundated Land		Fees
	Consent for Inundated Land		Public Involvement Plan

### ADMINISTRATIVE INFORMATION REPORT

The following information is required for all new applications and amendments.

\*\*\*Applicants are REQUIRED to schedule a pre-application meeting with TCEQ Staff to discuss Applicant's needs prior to submitting an application. Call the Water Rights Permitting Team to schedule a meeting at (512) 239-4600.

1. TYPE OF APPLICATION (Instructions, Page. 6)
Indicate, by marking X, next to the following authorizations you are seeking.
XNew Appropriation of State Water
Amendment to a Water Right *
Bed and Banks
*If you are seeking an amendment to an existing water rights authorization, you must be the owner of record of the authorization. If the name of the Applicant in Section 2 does not match the name of the current owner(s) of record for the permit or certificate or if any of the co-owners is not included as an applicant in this amendment request, your application could be returned. If you or a co-applicant are a new owner, but ownership is not reflected in the records of the TCEQ, submit a change of ownership request (Form TCEQ-10204) prior to submitting the application for an amendment. See Instructions page. 6. Please note that an amendment application may be returned, and the Applicant may resubmit once the change of ownership is complete.
Please summarize the authorizations or amendments you are seeking in the space below or attach a narrative description entitled "Summary of Request."
Applicant (Luminant Generation) seeks to authorize an existing pond that was created as part of Luminant's coal mining operations associated with their Monticello Power Plant. The mining operations are now in the process of ending and this pond will remain in place. The applicant is requesting that the pond be authorized for domestic, livestock, and recreation purposes with no right of diversion. The owners of Lake Monticello, immediately downstream, will provided a letter of agreement stating that they will not use their water right to make priority calls on inflows upstream of the applicant's pond. Said letter is attached to this submittal.

## 2. APPLICANT INFORMATION (Instructions, Page. 6)

a.

Applicant
Indicate the number of Applicants/Co-Applicants $\frac{1}{1}$ (Include a copy of this section for each Co-Applicant, if any)
What is the Full Legal Name of the individual or entity (applicant) applying for this permit?
Luminant Generation Company LLC
(If the Applicant is an entity, the legal name must be spelled exactly as filed with the Texas Secretary of State, County, or in the legal documents forming the entity.)
If the applicant is currently a customer with the TCEQ, what is the Customer Number (CN)? You may search for your CN on the TCEQ website at <a href="http://www15.tceq.texas.gov/crpub/index.cfm?fuseaction=cust.CustSearch">http://www15.tceq.texas.gov/crpub/index.cfm?fuseaction=cust.CustSearch</a>
CN: 603263773 (leave blank if you do not yet have a CN).
What is the name and title of the person or persons signing the application? Unless an application is signed by an individual applicant, the person or persons must submit written evidence that they meet the signatory requirements in <i>30 TAC § 295.14</i> .  First/Last Name: Renee Collins
Title: Sr. Director Environmental Services
Have you provided written evidence meeting the signatory requirements in 30 TAC § 295.14 as an attachment to this application? $Y/N$ $Y$
What is the applicant's mailing address as recognized by the US Postal Service (USPS)? You may verify the address on the USPS website at <a href="https://tools.usps.com/go/ZipLookupAction!input.action">https://tools.usps.com/go/ZipLookupAction!input.action</a> .  Name: <a href="https://tools.usps.com/go/ZipLookupAction!input.action">Luminant Mining</a>
Mailing Address: 6555 Sierra Dr.
City: Irving State: TX ZIP Code: 75039
Indicate an X next to the type of Applicant:
IndividualSole Proprietorship-D.B.A.
Partnership XCorporation
TrustEstate
Federal GovernmentState Government
County GovernmentCity Government
Other GovernmentOther
For Corporations or Limited Partnerships, provide: State Franchise Tax ID Number: 752967821_SOS Charter (filing) Number: 800878300_

## 3. APPLICATION CONTACT INFORMATION (Instructions, Page. 9)

If the TCEQ needs additional information during the review of the application, who should be contacted? Applicant may submit their own contact information if Applicant wishes to be the point of contact.

First and Last Name: Justin Ewing	
Title: Environmental Compliance Manager	
Organization Name: Luminant Mining	
Mailing Address: 6555 Sierra Dr.	
City: Irving	ZIP Code: 75039
Phone Number: 214-875-9130	
Fax Number:	
E-mail Address:	

# 4. WATER RIGHT CONSOLIDATED CONTACT INFORMATION (Instructions, Page. 9)

This section applies only if there are multiple Owners of the same authorization. Unless otherwise requested, Co-Owners will each receive future correspondence from the Commission regarding this water right (after a permit has been issued), such as notices and water use reports. Multiple copies will be sent to the same address if Co-Owners share the same address. Complete this section if there will be multiple owners and all owners agree to let one owner receive correspondence from the Commission. Leave this section blank if you would like all future notices to be sent to the address of each of the applicants listed in section 2 above.

I/We authorize all future notices be	received on my/our behalf	at the following:	
First and Last Name:			
Title:			
Organization Name:			
Mailing Address:			
City:			
Phone Number:			
Fax Number:			
E-mail Address:			

### 5. MISCELLANEOUS INFORMATION (Instructions, Page. 9)

a. The application will not be processed unless all delinquent fees and/or penalties of TCEQ or the Office of the Attorney General on behalf of the TCEQ are paid in according the Delinquent Fee and Penalty Protocol by all applicants/co-applicants. If you need assistance determining whether you owe delinquent penalties or fees, please call the Rights Permitting Team at (512) 239-4600, prior to submitting your application.	
	Does Applicant or Co-Applicant owe any fees to the TCEQ? Yes / No No     If yes, provide the following information:     Account number: Amount past due:
	2. Does Applicant or Co-Applicant owe any penalties to the TCEQ? Yes / No No If yes, please provide the following information:  Enforcement order number: Amount past due:
b.	If the Applicant is a taxable entity (corporation or limited partnership), the Applicant must be in good standing with the Comptroller or the right of the entity to transact business in the State may be forfeited. See Texas Tax Code, Subchapter F. Applicant's may check their status with the Comptroller at <a href="https://mycpa.cpa.state.tx.us/coa/">https://mycpa.cpa.state.tx.us/coa/</a>
	Is the Applicant or Co-Applicant in good standing with the Comptroller? Yes / No $\underline{\text{Yes}}$
c.	The commission will not grant an application for a water right unless the applicant has submitted all Texas Water Development Board (TWDB) surveys of groundwater and surface water use – if required. See TWC §16.012(m) and 30 TAC § 297.41(a)(5). Applicants should check survey status on the TWDB website prior to filing: <a href="https://www3.twdb.texas.gov/apps/reports/WU/SurveyStatus_PriorThreeYears">https://www3.twdb.texas.gov/apps/reports/WU/SurveyStatus_PriorThreeYears</a>
	Applicant has submitted all required TWDR surveys of groundwater and surface water?

Yes / No \_\_\_\_\_

### 6. SIGNATURE PAGE (Instructions, Page. 11)

Applicant:	
I, Renee Collins, Senior Dir	rector - Environmental Services
(Typed or printed name)	(Title)
properly gather and evaluate the persons who manage the system information, the information subaccurate, and complete. I am awa	this document and all attachments were prepared under my dance with a system designed to assure that qualified personnel information submitted. Based on my inquiry of the person or , or those persons directly responsible for gathering the omitted is, to the best of my knowledge and belief, true, are there are significant penalties for submitting false polity of fine and imprisonment for knowing violations.
I further certify that I am authori and submit this document and I	ized under Title 30 Texas Administrative Code §295.14 to sign have submitted written evidence of my signature authority.
Signature: Ru Cu (Use blue ink)	Date: 12/4/2023
Subscribed and Sworn to before roon this  My commission expires on the	_day of
Joh Goodspeed	
Notary Public ()んしんら County, Texas	TISH GOODSPEED My Notary ID # 129536082 Expires August 29, 2025

If the Application includes Co-Applicants, each Applicant and Co-Applicant must submit an original, separate signature page



Vistra Corp. 6555 Sierra Drive Irving, TX 75039

O 214-875-8996

Texas Commission on Environmental Quality 12100 Park 35 Circle Austin, Texas 78753

Re: Delegation of Administrative Authority for Vistra Corp.

This letter confirms the signatory authority for environmental matters related to the subsidiary entities of Vistra Operations Company LLC, which is a subsidiary of Vistra Corp.

Vistra Operations Company LLC hereby authorizes Renee Collins, Senior Director – Environmental Services, to act in the following capacities as it relates to administrative issues related to the below listed subsidiaries: Authorized Responsible Official and Alternate Designated Representative; as well, Ms. Collins has signatory authority for all air, water and waste permitting activities, and for water rights and water quality regulatory submissions. Those subsidiaries for which Ms. Collins has signatory authority are: Luminant Mining Company LLC, Luminant Generation Company LLC, La Frontera Holdings, LLC, Sandow Power Company LLC, Oak Grove Management Company LLC, Coleto Creek Power, LLC, Brightside Solar, LLC, Emerald Grove, LLC, and Core Solar SPV I, LLC.

Vistra Operations Company LLC hereby authorizes Renee Collins, Senior Director – Environmental Services, to act in the following capacities as it relates to administrative issues related to the below listed Vistra Corp. subsidiaries: Duly Authorized Representative and Alternate Designated Representative; as well, Ms. Collins has signatory authority for all air, water and waste permitting activities, and for water rights and water quality regulatory submissions. Those subsidiaries for which Ms. Collins has signatory authority are: Ennis Power Company LLC, Hays Energy, LLC and Midlothian Energy, LLC.

Vistra Operations Company LLC hereby authorizes Renee Collins, Senior Director – Environmental Services, to act in the following capacities as it relates to administrative issues related to the below listed Vistra Corp. subsidiaries: Alternate Designated Representative; as well, Ms. Collins has signatory authority for all air, water and waste permitting activities, and for water rights and water quality regulatory submissions. Those subsidiaries for which Ms. Collins has signatory authority are: Wise County Power Company, LLC.

This delegation of authority is effective as of April 22, 2022, supersedes all previous delegations for this responsibility, and is valid until revoked or revised by Vistra Operations Company LLC.

I, Barry Boswell, being Executive Vice President—Generation Operations and Services of Vistra Operations Company LLC, the parent company to each of the above listed entities, and designee in charge of business functions, policy or decision-making functions for solar, battery, and fossil operations, hereby delegate authority, as detailed berein, to Renee Collins, Senior Director—Environmental Services.

Signature

Date

### TECHNICAL INFORMATION REPORT WATER RIGHTS PERMITTING

This Report is required for applications for new or amended water rights. Based on the Applicant's responses below, Applicants are directed to submit additional Worksheets (provided herein). A completed Administrative Information Report is also required for each application.

Applicants are REQUIRED to schedule a pre-application meeting with TCEQ Permitting Staff to discuss Applicant's needs and to confirm information necessary for an application prior to submitting such application. Please contact the Water Availability Division at (512) 239-4600 or <u>WRPT@tceq.texas.gov</u> to schedule a meeting.

Date of pre-application meeting: 2/21/2023

# 1. New or Additional Appropriations of State Water. Texas Water Code (TWC) § 11.121 (Instructions, Page. 12)

State Water is: The water of the ordinary flow, underflow, and tides of every flowing river, natural stream, and lake, and of every bay or arm of the Gulf of Mexico, and the storm water, floodwater, and rainwater of every river, natural stream, canyon, ravine, depression, and watershed in the state. TWC § 11.021.

- b. Applicant requests an amendment to an existing water right requesting an increase in the appropriation of State Water or an increase of the overall or maximum combined diversion rate?  $Y / N^{N}$  (If yes, indicate the Certificate or Permit number:\_\_\_\_)

If Applicant answered yes to (a) or (b) above, does Applicant also wish to be considered for a term permit pursuant to TWC  $\S$  11.1381? Y / N\_\_\_

c. Applicant requests to extend an existing Term authorization or to make the right permanent? Y / N\_\_\_\_\_(If yes, indicate the Term Certificate or Permit number:\_\_\_\_\_)

If Applicant answered yes to (a), (b) or (c), the following worksheets and documents are required:

- Worksheet 1.0 Quantity, Purpose, and Place of Use Information Worksheet
- Worksheet 2.0 Impoundment/Dam Information Worksheet (submit one worksheet for each impoundment or reservoir requested in the application)
- Worksheet 3.0 Diversion Point Information Worksheet (submit one worksheet for each diversion point and/or one worksheet for the upstream limit and one worksheet for the downstream limit of each diversion reach requested in the application)
- Worksheet 5.0 Environmental Information Worksheet
- Worksheet 6.0 Water Conservation Information Worksheet
- Worksheet 7.0 Accounting Plan Information Worksheet
- Worksheet 8.0 Calculation of Fees
- Fees calculated on Worksheet 8.0 see instructions Page. 34.
- Maps See instructions Page. 15.
- Photographs See instructions Page. 30.

Additionally, if Applicant wishes to submit an alternate source of water for the project/authorization, see Section 3, Page 3 for Bed and Banks Authorizations (Alternate sources may include groundwater, imported water, contract water or other sources).

Additional Documents and Worksheets may be required (see within).

### 2. Amendments to Water Rights. TWC § 11.122 (Instructions, Page. 12)

This section should be completed if Applicant owns an existing water right and Applicant requests to amend the water right. If Applicant is not currently the Owner of Record in the TCEQ Records, Applicant must submit a Change of Ownership Application (TCEQ-10204) prior to submitting the amendment Application or provide consent from the current owner to make the requested amendment. If the application does not contain consent from the current owner to make the requested amendment, TCEQ will not begin processing the amendment application until the Change of Ownership has been completed and will consider the Received Date for the application to be the date the Change of Ownership is completed. See instructions page. 6.

	and deciding page. of	
W	Water Right (Certificate or Permit) number you are	e requesting to amend:
A <sub>]</sub>	Applicant requests to sever and combine existing Certificates into another Permit or Certificate? <b>Y</b>	water rights from one or more Permits or / N(if yes, complete chart below):
I	List of water rights to sever	Combine into this ONE water right
a.	a. Applicant requests an amendment to an existing appropriation of State Water (diversion and/or	ng water right to increase the amount of the impoundment)? $Y / N$
	If yes, application is a new appropriation for the Report (PAGE. 1) regarding New or Additional	te increased amount, complete <b>Section 1 of thi</b> s al <b>Appropriations of State Water</b> .
b.	<ul> <li>Applicant requests to amend existing Term au water right permanent (remove conditions rest Y / N</li> </ul>	thorization to extend the term or make the cricting water right to a term of years)?
	If yes, application is a new appropriation for the Report (PAGE. 1) regarding New or Additional	e entire amount, complete <b>Section 1 of this</b> al <b>Appropriations of State Water</b> .
c.	Applicant requests an amendment to change the additional purpose or place of use to an existing If yes, submit:	he purpose or place of use or to add an ng Permit or Certificate? Y / N
	<ul> <li>Worksheet 1.0 - Quantity, Purpose, and Pl</li> <li>Worksheet 1.2 - Notice: "Marshall Criteria"</li> </ul>	ace of Use Information Worksheet
d.	. Applicant requests to change: diversion point(s <i>If yes, submit:</i>	s); or reach(es); or diversion rate? Y / N
	<ul> <li>Worksheet 3.0 - Diversion Point Informati for each diversion point or one workshe worksheet for the downstream limit of each</li> </ul>	eet for the upstream limit and one

Worksheet 5.0 - Environmental Information (Required for any new diversion

If yes, submit: Worksheet 2.0 - Impoundment/Dam Information Worksheet (submit one

e. Applicant requests amendment to add or modify an impoundment, reservoir, or dam? Y / N\_\_\_\_

TCEQ-10214C (02/01/2022) Water Rights Permitting Availability Technical Information Sheet

worksheet for each impoundment or reservoir)

points that are not already authorized in a water right)

f.	a	other - Applicant requests to change any provision of an authorization not mentioned bove? Y / $N$ If yes, call the Water Availability Division at (512) 239-4600 to iscuss.
$A_{i}$	ddi •	itionally, all amendments require:  Worksheet 8.0 – Calculation of Fees; and Fees calculated – see instructions Page. 34  Maps – See instructions Page. 15.  Additional Documents and Worksheets may be required (see within).
3.		Bed and Banks. TWC § 11.042 (Instructions, Page 13)
a.	tc	ursuant to contract, Applicant requests authorization to convey, stored or conserved water of the place of use or diversion point of purchaser(s) using the bed and banks of a atercourse? TWC § 11.042(a). Y/N
	$\frac{2}{d}$	yes, submit a signed copy of the Water Supply Contract pursuant to 30 TAC §§ 295.101 and 97.101. Further, if the underlying Permit or Authorization upon which the Contract is based oes not authorize Purchaser's requested Quantity, Purpose or Place of Use, or Purchaser's iversion point(s), then either:
		Purchaser must submit the worksheets required under Section 1 above with the Contract Water identified as an alternate source; or Seller must amend its underlying water right under Section 2.
b.	A]	pplicant requests to convey water imported into the state from a source located wholly itside the state using the bed and banks of a watercourse? TWC § 11.042(a-1). Y / N
	If	yes, submit worksheets 1.0, 2.0, 3.0, 4.0, 5.0, 7.0, 8.0, Maps and fees from the list below.
c.	Al gr	oplicant requests to convey Applicant's own return flows derived from privately owned oundwater using the bed and banks of a watercourse? TWC § $11.042$ (b). Y / N
	If	yes, submit worksheets 1.0, 2.0, 3.0, 4.0, 5.0, 7.0, 8.0, Maps, and fees from the list below.
d.	Ap th	oplicant requests to convey Applicant's own return flows derived from surface water using e bed and banks of a watercourse? TWC § 11.042(c). Y / $N_{\perp}$
	If	yes, submit worksheets 1.0, 2.0, 3.0, 4.0, 5.0, 6.0, 7.0, 8.0, Maps, and fees from the list below.
	Ap ap	lease note, if Applicant requests the reuse of return flows belonging to others, the oplicant will need to submit the worksheets and documents under Section 1 above, as the oplication will be treated as a new appropriation subject to termination upon direct or direct reuse by the return flow discharger/owner.
e.	Ap be	oplicant requests to convey water from any other source, other than (a)-(d) above, using the d and banks of a watercourse? TWC § 11.042(c). Y / N
	If	yes, submit worksheets 1.0, 2.0, 3.0, 4.0, 5.0, 7.0, 8.0, Maps, and fees from the list below.
		orksheets and information:
	•	Worksheet 1.0 - Quantity, Purpose, and Place of Use Information Worksheet Worksheet 2.0 - Impoundment/Dam Information Worksheet (submit one worksheet for each impoundment or reservoir owned by the applicant through which water will be conveyed or diverted) Worksheet 3.0 - Diversion Point Information Worksheet (submit one worksheet for the
		downstream limit of each diversion reach for the proposed conveyances)

- Worksheet 4.0 Discharge Information Worksheet (for each discharge point)
- Worksheet 5.0 Environmental Information Worksheet
- Worksheet 6.0 Water Conservation Information Worksheet
- Worksheet 7.0 Accounting Plan Information Worksheet
- Worksheet 8.0 Calculation of Fees; and Fees calculated see instructions Page. 34
- Maps See instructions Page. 15.
- Additional Documents and Worksheets may be required (see within).

# 4. General Information, Response Required for all Water Right Applications (Instructions, Page 15)

a. Provide information describing how this application addresses a water supply need in a manner that is consistent with the state water plan or the applicable approved regional water plan for any area in which the proposed appropriation is located or, in the alternative, describe conditions that warrant a waiver of this requirement (not required for applications to use groundwater-based return flows). Include citations or page numbers for the State and Regional Water Plans, if applicable. Provide the information in the space below or submit a supplemental sheet entitled "Addendum Regarding the State and Regional Water Plans":

The pond is located in Titus county and in TWDB's Region D. The impoundment of water in smalls ponds for the purposes of domestic, livestock, and recreational uses is not inconsistent with the plan.

b. Did the Applicant perform its own Water Availability Analysis? Y / N Y

If the Applicant performed its own Water Availability Analysis, provide electronic copies of any modeling files and reports.

c. Does the application include required Maps? (Instructions Page. 15) Y /  $N_{\perp}$ 

### **WORKSHEET 1.0** Quantity, Purpose and Place of Use

#### 1. New Authorizations (Instructions, Page. 16)

Submit the following information regarding quantity, purpose and place of use for requests for new or additional appropriations of State Water or Bed and Banks authorizations:

Quantity (acre- feet) (Include losses for Bed and Banks)	or  Alternate Source *each alternate source (and new appropriation based on return flows of others) also requires completion of Worksheet 4.0	Purpose(s) of Use	Place(s) of Use *requests to move state water out of basin also require completion of Worksheet 1.1 Interbasin Transfer
388.9	Unnamed tributary of Smith Creek	Domestic, Livestock, Recreation	Titus County
88.9 anks applic	Total amount of water (in acre-feet)	) to be used annually ( <i>in</i>	clude losses for Bed and

If the Purpose of Use is Agricultural/Irrigation for any amount of water, provide:

a. Location Information Regarding the Lands to be Irrigated

	THE PARTY OF THE P	
i) Applicant proposes to irrigate a total of	acres in any one y	ear. This acreage is
all of or part of a larger tract(s) which is	described in a supplemen	nt attached to this
application and contains a total of	acres in	County, TX.

ii) Location of land to be irrigated: In the\_\_\_\_\_\_Original Survey No. \_\_\_\_\_, Abstract No.\_\_\_\_\_.

A copy of the deed(s) or other acceptable instrument describing the overall tract(s) with the recording information from the county records must be submitted. Applicant's name must match deeds.

If the Applicant is not currently the sole owner of the lands to be irrigated, Applicant must submit documentation evidencing consent or other documentation supporting Applicant's right to use the land described.

Water Rights for Irrigation may be appurtenant to the land irrigated and convey with the land unless reserved in the conveyance. 30 TAC § 297.81.

### 2. Amendments - Purpose or Place of Use (Instructions, Page. 12)

a. Complete this section for each requested amendment changing, adding, or removing Purpose(s) or Place(s) of Use, complete the following:

Quantity (acre- feet)	Existing Purpose(s) of Use	Proposed Purpose(s) of Use*	Existing Place(s) of Use	Proposed Place(s) of Use**
				+

<sup>\*</sup>If the request is to add additional purpose(s) of use, include the existing and new purposes of use under "Proposed Purpose(s) of Use."

Changes to the purpose of use in the Rio Grande Basin may require conversion. 30 TAC § 303.43.

- b. For any request which adds Agricultural purpose of use or changes the place of use for Agricultural rights, provide the following location information regarding the lands to be irrigated:
  - i. Applicant proposes to irrigate a total of \_\_\_\_\_acres in any one year. This acreage is all of or part of a larger tract(s) which is described in a supplement attached to this application and contains a total of \_\_\_\_\_acres in \_\_\_\_County, TX.
  - ii. Location of land to be irrigated: In the\_\_\_\_\_Original Survey No. \_\_\_\_\_, Abstract No. \_\_\_\_\_Original Survey No.

A copy of the deed(s) describing the overall tract(s) with the recording information from the county records must be submitted. Applicant's name must match deeds. If the Applicant is not currently the sole owner of the lands to be irrigated, Applicant must submit documentation evidencing consent or other legal right for Applicant to use the land described.

Water Rights for Irrigation may be appurtenant to the land irrigated and convey with the land unless reserved in the conveyance. 30 TAC § 297.81.

- c. Submit Worksheet 1.1, Interbasin Transfers, for any request to change the place of use which moves State Water to another river basin.
- d. See Worksheet 1.2, Marshall Criteria, and submit if required.
- e. See Worksheet 6.0, Water Conservation/Drought Contingency, and submit if required.

<sup>\*\*</sup>If the request is to add additional place(s) of use, include the existing and new places of use under "Proposed Place(s) of Use."

# WORKSHEET 1.1 INTERBASIN TRANSFERS, TWC § 11.085

Submit this worksheet for an application for a new or amended water right which requests to transfer State Water from its river basin of origin to use in a different river basin. A river basin is defined and designated by the Texas Water Development Board by rule pursuant to TWC § 16.051.

Applicant requests to transfer State Water to another river basin within the State? Y / N

1.	Interbasin Transfer Request (Instructions, Page. 20)
a. Pro	ovide the Basin of Origin
b. Pro	ovide the quantity of water to be transferred (acre-feet)
c. Pro	ovide the Basin(s) and count(y/ies) where use will occur in the space below:

### 2. Exemptions (Instructions, Page. 20), TWC § 11.085(v)

Certain interbasin transfers are exempt from further requirements. Answer the following:

- a. The proposed transfer, which in combination with any existing transfers, totals less than 3,000 acre-feet of water per annum from the same water right.  $Y/N_{-}$
- b. The proposed transfer is from a basin to an adjoining coastal basin? Y/N\_\_\_
- c. The proposed transfer from the part of the geographic area of a county or municipality, or the part of the retail service area of a retail public utility as defined by Section 13.002, that is within the basin of origin for use in that part of the geographic area of the county or municipality, or that contiguous part of the retail service area of the utility, not within the basin of origin? Y/N\_\_
- d. The proposed transfer is for water that is imported from a source located wholly outside the boundaries of Texas, except water that is imported from a source located in the United Mexican States? Y/N

### 3. Interbasin Transfer Requirements (Instructions, Page. 20)

For each Interbasin Transfer request that is not exempt under any of the exemptions listed above Section 2, provide the following information in a supplemental attachment titled "Addendum to Worksheet 1.1, Interbasin Transfer":

- a. the contract price of the water to be transferred (if applicable) (also include a copy of the contract or adopted rate for contract water);
- b. a statement of each general category of proposed use of the water to be transferred and a detailed description of the proposed uses and users under each category;
- the cost of diverting, conveying, distributing, and supplying the water to, and treating the
  water for, the proposed users (example expert plans and/or reports documents may be
  provided to show the cost);

- d. describe the need for the water in the basin of origin and in the proposed receiving basin based on the period for which the water supply is requested, but not to exceed 50 years (the need can be identified in the most recently approved regional water plans. The state and regional water plans are available for download at this website:

  (<a href="http://www.twdb.texas.gov/waterplanning/swp/index.asp">http://www.twdb.texas.gov/waterplanning/swp/index.asp</a>);
- e. address the factors identified in the applicable most recently approved regional water plans which address the following:
  - (i) the availability of feasible and practicable alternative supplies in the receiving basin to the water proposed for transfer;
  - (ii) the amount and purposes of use in the receiving basin for which water is needed;
  - (iii) proposed methods and efforts by the receiving basin to avoid waste and implement water conservation and drought contingency measures;
  - (iv) proposed methods and efforts by the receiving basin to put the water proposed for transfer to beneficial use;
  - (v) the projected economic impact that is reasonably expected to occur in each basin as a result of the transfer; and
  - (vi) the projected impacts of the proposed transfer that are reasonably expected to occur on existing water rights, instream uses, water quality, aquatic and riparian habitat, and bays and estuaries that must be assessed under Sections 11.147, 11.150, and 11.152 in each basin (*if applicable*). If the water sought to be transferred is currently authorized to be used under an existing permit, certified filing, or certificate of adjudication, such impacts shall only be considered in relation to that portion of the permit, certified filing, or certificate of adjudication proposed for transfer and shall be based on historical uses of the permit, certified filing, or certificate of adjudication for which amendment is sought;
- f. proposed mitigation or compensation, if any, to the basin of origin by the applicant; and
- g. the continued need to use the water for the purposes authorized under the existing Permit, Certified Filing, or Certificate of Adjudication, if an amendment to an existing water right is sought.

#### WORKSHEET 1.2 NOTICE. "THE MARSHALL CRITERIA"

This worksheet assists the Commission in determining notice required for certain **amendments** that do not already have a specific notice requirement in a rule for that type of amendment, and that do not change the amount of water to be taken or the diversion rate. The worksheet provides information that Applicant **is required** to submit for amendments such as certain amendments to special conditions or changes to off-channel storage. These criteria address whether the proposed amendment will impact other water right holders or the on-stream environment beyond and irrespective of the fact that the water right can be used to its full authorized amount.

This worksheet is **not required for Applications in the Rio Grande Basin** requesting changes in the purpose of use, rate of diversion, point of diversion, and place of use for water rights held in and transferred within and between the mainstems of the Lower Rio Grande, Middle Rio Grande, and Amistad Reservoir. See 30 TAC § 303.42.

This worksheet is **not required for amendments which are only changing or adding diversion points, or request only a bed and banks authorization or an IBT authorization**. However, Applicants may wish to submit the Marshall Criteria to ensure that the administrative record includes information supporting each of these criteria

### 1. The "Marshall Criteria" (Instructions, Page. 21)

Submit responses on a supplemental attachment titled "Marshall Criteria" in a manner that conforms to the paragraphs (a) - (g) below:

- a. <u>Administrative Requirements and Fees.</u> Confirm whether application meets the administrative requirements for an amendment to a water use permit pursuant to TWC Chapter 11 and Title 30 Texas Administrative Code (TAC) Chapters 281, 295, and 297. An amendment application should include, but is not limited to, a sworn application, maps, completed conservation plan, fees, etc.
- b. <u>Beneficial Use.</u> Discuss how proposed amendment is a beneficial use of the water as defined in TWC § 11.002 and listed in TWC § 11.023. Identify the specific proposed use of the water (e.g., road construction, hydrostatic testing, etc.) for which the amendment is requested.
- c. <u>Public Welfare</u>. Explain how proposed amendment is not detrimental to the public welfare. Consider any public welfare matters that might be relevant to a decision on the application. Examples could include concerns related to the well-being of humans and the environment.
- d. <u>Groundwater Effects.</u> Discuss effects of proposed amendment on groundwater or groundwater recharge.

- e. <u>State Water Plan.</u> Describe how proposed amendment addresses a water supply need in a manner that is consistent with the state water plan or the applicable approved regional water plan for any area in which the proposed appropriation is located or, in the alternative, describe conditions that warrant a waiver of this requirement. The state and regional water plans are available for download at:

  <a href="http://www.twdb.texas.gov/waterplanning/swp/index.asp">http://www.twdb.texas.gov/waterplanning/swp/index.asp</a>.
- f. <u>Waste Avoidance</u>. Provide evidence that reasonable diligence will be used to avoid waste and achieve water conservation as defined in TWC § 11.002. Examples of evidence could include, but are not limited to, a water conservation plan or, if required, a drought contingency plan, meeting the requirements of 30 TAC Chapter 288.
- g. <u>Impacts on Water Rights or On-stream Environment</u>. Explain how the proposed amendment will not impact other water right holders or the on-stream environment beyond and irrespective of the fact that the water right can be used to its full authorized amount.

# WORKSHEET 2.0 Impoundment/Dam Information

This worksheet **is required** for any impoundment, reservoir and/or dam. Submit an additional Worksheet 2.0 for each impoundment or reservoir requested in this application.

If there is more than one structure, the numbering/naming of structures should be consistent throughout the application and on any supplemental documents (e.g., maps).

1	. Storage Information (Instructions, Page. 21)
a.	Official USGS name of reservoir, if applicable: NA
b.	Provide amount of water (in acre-feet) impounded by structure at normal maximum operating level: 388.9
c.	The impoundment is on-channel_xor off-channel(mark one)
	<ul> <li>i. Applicant has verified on-channel or off-channel determination by contacting Surface Water Availability Team at (512) 239-4600? Y / N N</li> <li>ii. If on-channel, will the structure have the ability to pass all State Water inflows that Applicant does not have authorization to impound? Y / N</li> </ul>
d.	Is the impoundment structure already constructed? $Y/N_{\underline{Y}}$
	i. For already constructed <b>on-channel</b> structures:
	<ol> <li>Date of Construction: 1992</li> <li>Was it constructed to be an exempt structure under TWC § 11.142? Y / N N A. If Yes, is Applicant requesting to proceed under TWC § 11.143? Y / N N B. If No, has the structure been issued a notice of violation by TCEQ? Y / N N N N N N N N N N N N N N N N N N</li></ol>
	<ol> <li>ii. For any proposed new structures or modifications to structures:</li> <li>1. Applicant must contact TCEQ Dam Safety Section at (512) 239-0326, prior to submitting an Application. Applicant has contacted the TCEQ Dam Safety Section regarding the submission requirements of 30 TAC, Ch. 299? Y/N Provide the date and the name of the Staff Person</li> <li>2. As a result of Applicant's consultation with the TCEQ Dam Safety Section, TCEQ has confirmed that:         <ul> <li>a. No additional dam safety documents required with the Application. Y/N</li> <li>b. Plans (with engineer's seal) for the structure required. Y/N</li> <li>c. Engineer's signed and sealed hazard classification required. Y/N</li> <li>d. Engineer's statement that structure complies with 30 TAC, Ch. 299 Rules required. Y/N</li> </ul> </li> </ol>

	submi	oir to be construct t a copy of all the cation. Notices an	notices and certi	fied mailing care	5.42). Applicant must ds with this		
iii.	Additiona	ıl information requ	ired for <b>on-cha</b> n	<b>nel</b> storage:			
	1. Surfaction level: 1	e area (in acres) of	on-channel rese	rvoir at normal	maximum operating		
	area a calcula Applic If yes, ( <i>If ass</i> i	on the Application bove the on-channe ate the drainage are ant has calculated the drainage area istance is needed, cating the application	el dam or reserve ea they may do s the drainage are s 1.2813 all the Surface W	oir. If Applican to at their option a. Y/N Y sq. miles.	1.		
2. Stru	icture Lo	cation (Instruc	tions, Page.	23)			
a. On Water	course (if on	-channel) (USGS na	me): Unnamed tributary of	f Smith Creek			
b. Zip Code:	75455						
c. In the J. Stev		y, Texas.	Original Survey	No	_, Abstract No.503		
suon inun ** If t or wi docu right	nittea aescr dated. The Applican ill be built a mentation of t to use the	ibing the tract(s) to the sole currently and sole owner of a evidencing consent and described.	hat include the s the sole owner o all lands to be in t or other docun	structure and a of the land on w nundated, Appli nentation suppo	which the structure is cant must submit orting Applicant's		
d. A point on channel) is	i the centerl s:	ne of the dam (on-	channel) or any	where within the	e impoundment (off-		
Latitu	1de 33.135932		itude <u>95.067206</u>	°W.			
*Provide Latitude and Longitude coordinates in decimal degrees to at least six decimal places							
i.	Indicate th	ne method used to ing Program): GIS	calculate the loc	ation (examples	: Handheld GPS Device,		
ii.	Map subm andthe lar	itted which clearly ds to be inundated	identifies the In l. See instructior	npoundment, da is Page. 15. <b>Y</b> / I	um (where applicable), N <u>Y</u>		

3. Applicants **shall** give notice by certified mail to each member of the governing body of each county and municipality in which the reservoir, or any part of the

# WORKSHEET 3.0 DIVERSION POINT (OR DIVERSION REACH) INFORMATION

This worksheet **is required** for each diversion point or diversion reach. Submit one Worksheet 3.0 for **each** diversion point and two Worksheets for **each** diversion reach (one for the upstream limit and one for the downstream limit of each diversion reach).

The numbering of any points or reach limits should be consistent throughout the application and on supplemental documents (e.g., maps).

1.	Divers	ion Information (Instructions, Page. 24	4)				
a.	This Works	heet is to add new (select 1 of 3 below):					
	2Upst:	rsion Point No. ream Limit of Diversion Reach No. nstream Limit of Diversion Reach No.					
b.	Maximum R or	ate of Diversion for <b>this new point</b> gpm (gallons per minute)	_cfs (cubic feet per second)				
c.	If yes, su	oint share a diversion rate with other points? <b>Y / N</b> bmit Maximum Combined Rate of Diversion for ale  cachesgpm	N I				
d.	For amendn	nents, is Applicant seeking to increase combined o	liversion rate? Y / N				
	** An increase in diversion rate is considered a new appropriation and would require completion of Section 1, New or Additional Appropriation of State Water.						
e. ,	Check (√) th diversion lo	e appropriate box to indicate diversion location a cation is existing or proposed):	nd indicate whether the				
	Check one		Write: Existing or Proposed				
		Directly from stream					
		From an on-channel reservoir					
		From a stream to an on-channel reservoir					
		Other method (explain fully, use additional sheets if necessary)					
f.	f. Based on the Application information provided, Staff will calculate the drainage area above the diversion point (or reach limit). If Applicant wishes to also calculate the drainage area, you may do so at their option.						
	Applicant h	as calculated the drainage area. $Y/N$					
	If yes, the drainage area issq. miles. (If assistance is needed, call the Surface Water Availability Team at (512) 239-4600, prior to submitting application)						

2.	Diversion Location (Instructions, Page 25)
a.	On watercourse (USGS name):
b.	Zip Code:
c.	Location of point: In theOriginal Survey No, Abstract No, County, Texas.
	A copy of the deed(s) with the recording information from the county records must be submitted describing tract(s) that include the diversion structure.
	For diversion reaches, the Commission cannot grant an Applicant access to property that the Applicant does not own or have consent or a legal right to access, the Applicant will be required to provide deeds, or consent, or other documents supporting a legal right to use the specific points when specific diversion points within the reach are utilized. Other documents may include, but are not limited to a recorded easement, a land lease, a contract, or a citation to the Applicant's right to exercise eminent domain to acquire access.
d.	Point is at:  Latitude°N, Longitude°W.  Provide Latitude and Longitude coordinates in decimal degrees to at least six decimal places
e.	Indicate the method used to calculate the location (examples: Handheld GPS Device, GIS, Mapping Program):
f.	Map submitted must clearly identify each diversion point and/or reach. See instructions Page. $15$ .
g.	If the Plan of Diversion is complicated and not readily discernable from looking at the map, attach additional sheets that fully explain the plan of diversion.

Page 15 of 23

## WORKSHEET 4.0 DISCHARGE INFORMATION

This worksheet required for any requested authorization to discharge water into a State Watercourse for conveyance and later withdrawal or in-place use. Worksheet 4.1 is also required for each Discharge point location requested. **Instructions Page. 26.** *Applicant is responsible for obtaining any separate water quality authorizations which may be required and for insuring compliance with TWC, Chapter 26 or any other applicable law.* 

a. The purpose of use for the water being discharged will be
b. Provide the amount of water that will be lost to transportation, evaporation, seepage, channel or other associated carriage losses(% or amount) and explain the method of calculation:
c. Is the source of the discharged water return flows? Y / NIf yes, provide the following information:
<ol> <li>The TPDES Permit Number(s)(attach a copy of the current TPDES permit(s))</li> </ol>
2. Applicant is the owner/holder of each TPDES permit listed above? Y / N
PLEASE NOTE: If Applicant is not the discharger of the return flows, or the Applicant is not the water right owner of the underlying surface water right, or the Applicant does not have a contract with the discharger, the application should be submitted under Section 1, New or Additional Appropriation of State Water, as a request for a new appropriation of state water. If Applicant is the discharger, the surface water right holder, or the contract holder, then the application should be submitted under Section 3, Bed and Banks.
3. Monthly WWTP discharge data for the past 5 years in electronic format. (Attach and label as "Supplement to Worksheet 4.0").
4. The percentage of return flows from groundwater, surface water?
5. If any percentage is surface water, provide the base water right number(s)
d. Is the source of the water being discharged groundwater? Y / N If yes, provide the following information:
1. Source aquifer(s) from which water will be pumped:
2. If the well has not been constructed, provide production information for wells in the same aquifer in the area of the application. See <a href="http://www.twdb.texas.gov/groundwater/data/gwdbrpt.asp">http://www.twdb.texas.gov/groundwater/data/gwdbrpt.asp</a> . Additionally, provide well numbers or identifiers
3. Indicate how the groundwater will be conveyed to the stream or reservoir.
4. A copy of the groundwater well permit if it is located in a Groundwater Conservation District (GCD) or evidence that a groundwater well permit is not required.
di. Is the source of the water being discharged a surface water supply contract? Y / N If yes, provide the signed contract(s).
dii. Identify any other source of the water

TCEQ-10214C (02/01/2022) Water Rights Permitting Availability Technical Information Sheet

## WORKSHEET 4.1 DISCHARGE POINT INFORMATION

This worksheet is required for **each** discharge point. Submit one Worksheet 4.1 for each discharge point. If there is more than one discharge point, the numbering of the points should be consistent throughout the application and on any supplemental documents (e.g., maps). **Instructions, Page 27.** 

For v	water	discharged	at	this	location	provide:
-------	-------	------------	----	------	----------	----------

a.	The amount of water that will be discharged at this point is acre-fe per year. The discharged amount should include the amount needed for use and to compensate for any losses.	et
b.	Water will be discharged at this point at a maximum rate ofcfs org	gpm.
c.	Name of Watercourse as shown on Official USGS maps:	
d.	Zip Code	
	Location of point: In theOriginal Survey No, Abstract No, County, Texas.	
f.	Point is at:	
	Latitude°N, Longitude°W.	
	*Provide Latitude and Longitude coordinates in decimal degrees to at least six decimal places	al
g.	Indicate the method used to calculate the discharge point location (examples: Handheld GPS Device, GIS, Mapping Program):	
	Map submitted must clearly identify each discharge point. See instructions Page. 15.	

## WORKSHEET 5.0 ENVIRONMENTAL INFORMATION

<b>ENVIRONMENTAL INFORMATION</b>				
1. Impingement and Entrainment				
This section is required for any new diversion point that is not already authorized. Indicate the measures the applicant will take to avoid impingement and entrainment of aquatic organisms (ex. Screens on any new diversion structure that is not already authorized in a water right). Instructions, Page 28.				
2. New Appropriations of Water (Canadian, Red, Sulphur, and Cypres Creek Basins only) and Changes in Diversion Point(s)	S			
This section is required for new appropriations of water in the Canadian, Red, Sulphur, and Cypress Creek Basins and in all basins for requests to change a diversion point. <b>Instructions, Page 30.</b>				
Description of the Water Body at each Diversion Point or Dam Location. (Provide an Environmental Information Sheet for each location),				
a. Identify the appropriate description of the water body.				
□ Stream				
■ Reservoir				
Average depth of the entire water body, in feet: 20.8 feet				
□ Other, specify:				
b. Flow characteristics				
If a stream, was checked above, provide the following. For new diversion locations, checone of the following that best characterize the area downstream of the diversion (check one).	k			
■ Intermittent - dry for at least one week during most years				
☐ Intermittent with Perennial Pools – enduring pools				

☐ USGS flow records
☐ Historical observation by adjacent landowners
TCEQ-10214C (02/01/2022) Water Rights Permitting Availability Technical Information Sheet

Check the method used to characterize the area downstream of the new diversion

☐ Perennial – normally flowing

location.

□ Personal observation					
Other, specify: WAM estimate					
c. Waterbody aesthetics					
Check one of the following that best describes the aesthetics of the stream segments affected by the application and the area surrounding those stream segments.  Wilderness: outstanding natural beauty; usually wooded or unpastured area; water clarity exceptional					
■ Natural Area: trees and/or native vegetation common; some development evident (from fields, pastures, dwellings); water clarity discolored					
☐ Common Setting: not offensive; developed but uncluttered; water may be colored or turbid					
☐ Offensive: stream does not enhance aesthetics; cluttered; highly developed; dumping areas; water discolored					
d. Waterbody Recreational Uses					
Are there any known recreational uses of the stream segments affected by the application?					
☐ Primary contact recreation (swimming or direct contact with water)					
■ Secondary contact recreation (fishing, canoeing, or limited contact with water)					
□ Non-contact recreation					
e. Submit the following information in a Supplemental Attachment, labeled Addendum to Worksheet 5.0:					
1. Photographs of the stream at the diversion point or dam location. Photographs should be in color and show the proposed point or reservoir and upstream and downstream views of the stream, including riparian vegetation along the banks. Include a description of each photograph and reference the photograph to the mapsubmitted with the application indicating the location of the photograph and the direction of the shot.					
2. If the application includes a proposed reservoir, also include:					
i. A brief description of the area that will be inundated by the reservoir.					
ii. If a United States Army Corps of Engineers (USACE) 404 permit is required, provide the project number and USACE project manager.					
iii. A description of how any impacts to wetland habitat, if any, will be mitigated if the reservoir is greater than 5,000 acre-feet.					

### 3. Alternate Sources of Water and/or Bed and Banks Applications

This section is required for applications using an alternate source of water and bed and banks applications in any basins. **Instructions**, page 31.

- a. For all bed and banks applications:
  - Submit an assessment of the adequacy of the quantity and quality of flows remaining after the proposed diversion to meet instream uses and bay and estuary freshwater inflow requirements.
- b. For all alternate source applications:
  - i. If the alternate source is treated return flows, provide the TPDES permit number
  - ii. If groundwater is the alternate source, or groundwater or other surface water will be discharged into a watercourse provide:

    Reasonably current water chemistry information including but not limited to the following parameters in the table below. Additional parameters may be requested if there is a specific water quality concern associated with the aquifer from which water is withdrawn. If data for onsite wells are unavailable; historical data collected from similar sized wells drawing water from the same aquifer may be provided. However, onsite data may still be required when it becomes available. Provide the well number or well identifier. Complete the information below for each well and provide the Well Number or identifier.

Parameter	Average Conc.	Max Conc.	No. of Samples	Sample Type	Sample Date/Time
Sulfate, mg/L			•		
Chloride, mg/L					
Total Dissolved Solids, mg/L pH, standard units					
Temperature*, degrees Celsius					

<sup>\*</sup> Temperature must be measured onsite at the time the groundwater sample is collected.

iii.	If groundwater will be used, provide the depth of the well	and the name
	of the aquifer from which water is withdrawn	(i)

# WORKSHEET 6.0 Water Conservation/Drought Contingency Plans

This form is intended to assist applicants in determining whether a Water Conservation Plan and/or Drought Contingency Plans is required and to specify the requirements for plans. **Instructions, Page 31.** 

The TCEQ has developed guidance and model plans to help applicants prepare plans. Applicants may use the model plan with pertinent information filled in. For assistance submitting a plan call the Resource Protection Team (Water Conservation staff) at 512-239-4600, or e-mail wras@tceq.texas.gov. The model plans can also be downloaded from the TCEQ webpage. Please use the most up-to-date plan documents available on the webpage.

#### 1. Water Conservation Plans

- a. The following applications must include a completed Water Conservation Plan (30 TAC § 295.9) for each use specified in 30 TAC, Chapter 288 (municipal, industrial or mining, agriculture including irrigation, wholesale):
  - 1. Request for a new appropriation or use of State Water.
  - 2. Request to amend water right to increase appropriation of State Water.
  - 3. Request to amend water right to extend a term.
  - 4. Request to amend water right to change a place of use.

    \*does not apply to a request to expand irrigation acreage to adjacent tracts.
  - 5. Request to amend water right to change the purpose of use. \*applicant need only address new uses.
  - 6. Request for bed and banks under TWC  $\S$  11.042(c), when the source water is State Water.

\*including return flows, contract water, or other State Water.

b.	If Applicant is requesting any authorization in section (1)(a) above, indicate each use for which Applicant is submitting a Water Conservation Plan as an attachment:
	1Municipal Use. See 30 TAC § 288.2. **
	2Industrial or Mining Use. See 30 TAC § 288.3.
	3Agricultural Use, including irrigation. See 30 TAC § 288.4.
	4Wholesale Water Suppliers. See 30 TAC § 288.5. **
	**If Applicant is a water supplier, Applicant must also submit documentation of adoption of the plan. Documentation may include an ordinance, resolution, or tariff, etc. See 30 TAC §§ $288.2(a)(1)(J)(i)$ and $288.5(1)(H)$ . Applicant has submitted such documentation with each water conservation plan? Y / N

c. Water conservation plans submitted with an application must also include data and information which: supports applicant's proposed use with consideration of the plan's water conservation goals; evaluates conservation as an alternative to the proposed

Applicant has included this information in each applicable plan? Y / N\_\_\_\_

Drought Contingency Plans

A drought contingency plan is also required for the following entities if Applicant is requesting any of the authorizations in section (1) (a) above - indicate each that applies:

1. \_\_\_\_Municipal Uses by public water suppliers. See 30 TAC § 288.20.

2. \_\_\_\_Irrigation Use/ Irrigation water suppliers. See 30 TAC § 288.21.

3. \_\_\_\_Wholesale Water Suppliers. See 30 TAC § 288.22.

If Applicant must submit a plan under section 2(a) above, Applicant has also submitted

documentation of adoption of drought contingency plan (ordinance, resolution, or tariff,

appropriation; and evaluates any other feasible alternative to new water development.

See 30 TAC § 288.7.

etc. See 30 TAC § 288.30) Y / N

2.

## WORKSHEET 7.0 ACCOUNTING PLAN INFORMATION WORKSHEET

The following information provides guidance on when an Accounting Plan may be required for certain applications and if so, what information should be provided. An accounting plan can either be very simple such as keeping records of gage flows, discharges, and diversions; or, more complex depending on the requests in the application. Contact the Surface Water Availability Team at 512-239-4600 for information about accounting plan requirements, if any, for your application. **Instructions, Page 34.** 

#### 1. Is Accounting Plan Required

Accounting Plans are generally required:

- For applications that request authorization to divert large amounts of water from a single point where multiple diversion rates, priority dates, and water rights can also divert from that point;
- For applications for new major water supply reservoirs;
- For applications that amend a water right where an accounting plan is already required, if the amendment would require changes to the accounting plan;
- For applications with complex environmental flow requirements;
- For applications with an alternate source of water where the water is conveyed and diverted; and
- For reuse applications.

#### 2. Accounting Plan Requirements

- a. A **text file** that includes:
  - 1. an introduction explaining the water rights and what they authorize;
  - 2. an explanation of the fields in the accounting plan spreadsheet including how they are calculated and the source of the data;
  - 3. for accounting plans that include multiple priority dates and authorizations, a section that discusses how water is accounted for by priority date and which water is subject to a priority call by whom; and
  - 4. Should provide a summary of all sources of water.

#### b. A **spreadsheet** that includes:

- 1. Basic daily data such as diversions, deliveries, compliance with any instream flow requirements, return flows discharged and diverted and reservoir content;
- 2. Method for accounting for inflows if needed:
- 3. Reporting of all water use from all authorizations, both existing and proposed;
- 4. An accounting for all sources of water;
- 5. An accounting of water by priority date:
- 6. For bed and banks applications, the accounting plan must track the discharged water from the point of delivery to the final point of diversion;
- 7. Accounting for conveyance losses:
- 8. Evaporation losses if the water will be stored in or transported through a reservoir. Include changes in evaporation losses and a method for measuring reservoir content resulting from the discharge of additional water into the reservoir:
- 9. An accounting for spills of other water added to the reservoir; and
- 10. Calculation of the amount of drawdown resulting from diversion by junior rights or diversions of other water discharged into and then stored in the reservoir.

# WORKSHEET 8.0 CALCULATION OF FEES

This worksheet is for calculating required application fees. Applications are not Administratively Complete until all required fees are received. **Instructions, Page. 34** 

#### 1. NEW APPROPRIATION

	Description	Amount (\$)	
	Circle fee correlating to the total amount of water* requested for any new appropriation and/or impoundment. Amount should match total on Worksheet 1, Section 1. Enter corresponding fee under <b>Amount (\$)</b> .		
	<u>In Acre-Feet</u>		
Filing Fee	a. Less than 100 \$100.00		
	b. 100 - 5,000 \$250.00		
	c. 5,001 - 10,000 \$500.00		
	d. 10,001 - 250,000 \$1,000.00		
	e. More than 250,000 \$2,000.00		
Recording Fee			
Agriculture Use Fee	Only for those with an Irrigation Use.  Multiply 50¢ xNumber of acres that will be irrigated with State Water. ***	\$25.00	
	Required for all Use Types, excluding Irrigation Use.		
Use Fee	Multiply \$1.00 xMaximum annual diversion of State Water in acrefeet. **		
Recreational Storage	Only for those with Recreational Storage.	200.0	
Fee Fee	Multiply $$1.00 \times 388.9$ acre-feet of in-place Recreational Use State Water to be stored at normal max operating level.	388.9	
	Only for those with Storage, excluding Recreational Storage.		
Storage Fee	Multiply $50 \ x$ acre-feet of State Water to be stored at normal max operating level.		
Mailed Notice	Cost of mailed notice to all water rights in the basin. Contact Staff to determine the amount (512) 239-4600.	66.74	
	TOTAL	\$ 480.64	

#### 2. AMENDMENT OR SEVER AND COMBINE

	Description	Amount (\$)
Filing Fee	Amendment: \$100	
	<b>OR</b> Sever and Combine: \$100 x of water rights to combine	
Recording Fee		\$12.50
Mailed Notice	Additional notice fee to be determined once application is submitted.	
	TOTAL INCLUDED	S

#### 3. BED AND BANKS

	Description	Amount (\$)
Filing Fee		\$100.00
Recording Fee		\$12.50
Mailed Notice	Additional notice fee to be determined once application is submitted.	
	TOTAL INCLUDED	S

## Vistra Corporate Services Company, as Agent

DATE	CHECK NO.
11/07/2023	

			Andrews and the Property of		
DATE	INVOICE/CREDIT MEMO	DESCRIPTION	GROSS	DISCOUNT	NET
11/7/2023			\$480.64	\$0.00	\$480.64
			1		
	- RE				
	<u> </u>				
		43			
THIS ATTACHED	CHECK IS IN PAYMENT	TOTAL	£400.04	00.00	
FOR ITEMS DESC	RIBED ABOVE	TOTAL	\$480.64	\$0.00	\$480.64



### Public Involvement Plan Form for Permit and Registration Applications

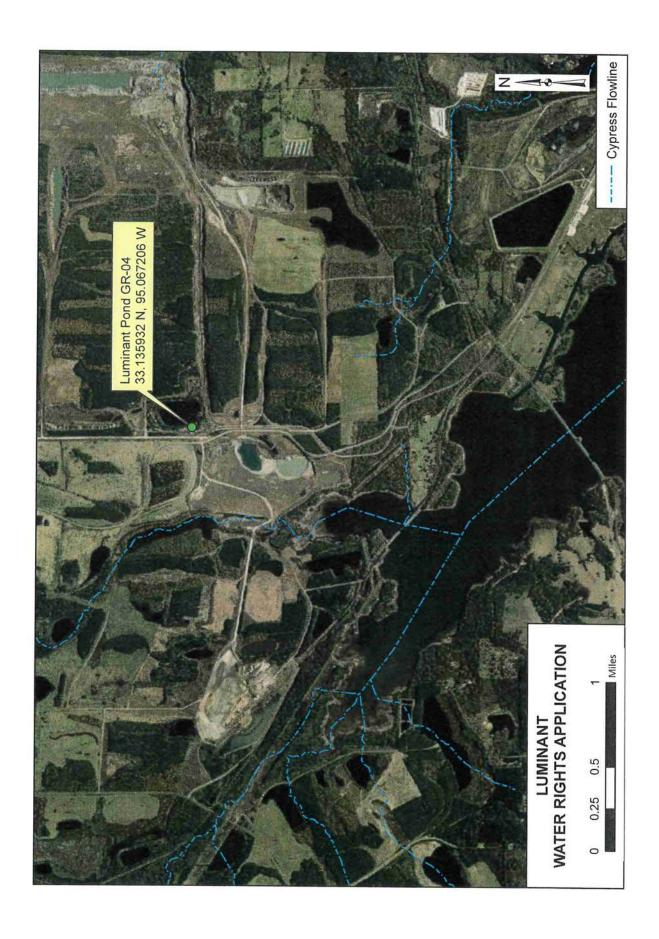
The Public Involvement Plan is intended to provide applicants and the agency with information about how public outreach will be accomplished for certain types of applications in certain geographical areas of the state. It is intended to apply to new activities; major changes at existing plants, facilities, and processes; and to activities which are likely to have significant interest from the public. This preliminary screening is designed to identify applications that will benefit from an initial assessment of the need for enhanced public outreach.

All applicable sections of this form should be completed and submitted with the permit or registration application. For instructions on how to complete this form, see TCEQ-20960-inst.

Section 1. Preliminary Screening
New Permit or Registration Application  New Activity – modification, registration, amendment, facility, etc. (see instructions)
If neither of the above boxes are checked, completion of the form is not required and does not need to be submitted.
Section 2. Secondary Screening
Requires public notice,
Considered to have significant public interest, <u>and</u>
Located within any of the following geographical locations:
<ul> <li>Austin</li> <li>Dallas</li> <li>Fort Worth</li> <li>Houston</li> <li>San Antonio</li> <li>West Texas</li> <li>Texas Panhandle</li> <li>Along the Texas/Mexico Border</li> <li>Other geographical locations should be decided on a case-by-case basis</li> </ul>
If all the above boxes are not checked, a Public Involvement Plan is not necessary.  Stop after Section 2 and submit the form.
Public Involvement Plan not applicable to this application. Provide <b>brief</b> explanation.
Seeking water right permit for small pond to be used for domestic, livestock, and recreation uses.

Section 5. Community and Demographic Information
Community information can be found using EPA's EJ Screen, U.S. Census Bureau information, or generally available demographic tools.
Information gathered in this section can assist with the determination of whether alternative language notice is necessary. Please provide the following information.
Mount Pleasant, Texas
(City)
Titus
(County)
(Census Tract) Please indicate which of these three is the level used for gathering the following information.  City  County  Census Tract
(a) Percent of people over 25 years of age who at least graduated from high school
(b) Per capita income for population near the specified location
(c) Percent of minority population and percent of population by race within the specified location
(d) Percent of Linguistically Isolated Households by language within the specified location
(e) Languages commonly spoken in area by percentage
(f) Community and/or Stakeholder Groups
(g) Historic public interest or involvement

Section 6. Planned Public Outreach Activities
(a) Is this application subject to the public participation requirements of Title 30 Texas Administrative Code (30 TAC) Chapter 39?  Yes No
(b) If yes, do you intend at this time to provide public outreach other than what is required by rule?  Yes No
If Yes, please describe.
If you answered "yes" that this application is subject to 30 TAC Chapter 39, answering the remaining questions in Section 6 is not required.  (c) Will you provide notice of this application in alternative languages?  Yes No
Please refer to Section 5. If more than 5% of the population potentially affected by your application is Limited English Proficient, then you are required to provide notice in the alternative language.
If yes, how will you provide notice in alternative languages?
Publish in alternative language newspaper
Posted on Commissioner's Integrated Database Website
Mailed by TCEQ's Office of the Chief Clerk
Other (specify)
(d) Is there an opportunity for some type of public meeting, including after notice?
Yes No
(e) If a public meeting is held, will a translator be provided if requested?
Yes No
(f) Hard copies of the application will be available at the following (check all that apply):
TCEQ Regional Office TCEQ Central Office
Public Place (specify)
Section 7. Voluntary Submittal
For applicants voluntarily providing this Public Involvement Plan, who are not subject to formal public participation requirements.
Will you provide notice of this application, including notice in alternative languages?  Yes No What types of notice will be provided?
Publish in alternative language newspaper
Posted on Commissioner's Integrated Database Website  Mailed by TCEQ's Office of the Chief Clerk
Other (specify)
Other (specify)





#### Water Availability Analysis

Luminant Generation - Pond GR-04 - Cypress River Basin - Titus County

#### **OVERVIEW**

Luminant Generation Company LLC (Luminant Generation) owns an existing pond called GR-04 that has a full water surface area of 18.7 acres and impounds 388.9 acre-feet at its normal operation capacity. This pond is located on an unnamed tributary of Smith Creek immediately upstream of Lake Monticello, which is also authorized, owned, and operated by Luminant Generation. The pond was created in 1992 as part of Luminant's coal mining operations associated with their Monticello Power Plant. The mining operations are now in the process of ending and the applicant plans to leave this pond in place; therefore, is seeking to get the pond authorized to impound water for domestic, livestock, and recreation purposes with no right of diversion.

#### **TCEQ WAM MODEL DETAILS**

The TCEQ's Cypress RUN3 WAM and associated GIS files were obtained from TCEQ on August 28, 2022. Using the WAM GIS files and information from Luminant, the drainage area of Pond GR-04 was estimated to be 1.2813 square miles and a new control point was inserted into the TCEQ's WAM to represent this pond. Based on the model, GIS information, and the TCEQ Water Rights Viewer, it was noted that there are no existing water rights upstream of Pond GR-04 and the first water right downstream authorizes Luminant Generation (the applicant) Certificate of Adjudication 4563, which authorizes the owner to impound 40,100 acre-feet of water in Lake Monticello and to divert 16,300 acre-feet per year for various uses.

Based on results from the TCEQ's WAM Run3 with Pond GR-04 included as the most junior water right in the basin, the following reliability information quantifies the percent of time the pond was able to be maintained at various degrees of full:

	T/	ABLE 1		
	LUMINANT POND GR-04			
% FULL	WAM SIMULATED STORAGE	% OF TIME STORAGE IN POND GREATER THAN OR EQUALT TO		
100.0%	388.90	6.0%		
94.0%	365.57	25.5%		
90.0%	350.01	32.8%		
80.0%	311.12	54.6%		
70.0%	272.23	83.5%		
60.0%	233.34	93.0%		
50.0%	194.45	100.0%		



#### CONCLUSION

The TCEQ's guideline for evaluating new water right applications for in-place recreation reservoirs is that, based on simulation results using the appropriate TCEQ water rights permitting model, an applicant's reservoir should be full in approximately 25% of the months of the period of record simulated. Although the above results indicate that the reservoir would be full in less than 25% of the months, it does indicate the pond would be 94% full in 25.5% of the months, which is very near the stated criteria. In addition, Luminant Generation has agreed to waive its right, in perpetuity, to use Certificate of Adjudication 4563 to call on inflows rising upstream of this pond to be passed downstream to satisfy its right to impound or divert water from Lake Monticello.



DATE:

11/29/2023

TO:

Texas Commission on Environmental Quality

FROM:

Luminant Generation Company LLC

SUBJECT:

Agreement to Waive Right to Call on Inflows Upstream of Proposed Pond

Luminant Generation Company LLC owns Certificate of Adjudication 04-4563 in the Cypress River Basin, which authorizes the owner to impound 40,100 acre-feet of water in a reservoir named Lake Monticello, which is located on Blundell Creek in Titus County. The certificate, as amended, further authorizes the owner to divert 15,300 acre-feet per year for industrial use (development of thermal electric power) with a priority date of 4/6/1970 and an additional 1,000 acre-feet per year for numerous uses with a priority date of 6/4/1973.

Luminant Mining Company LLC is in the process of obtaining a water right to impound 388.9 acre-feet in an existing pond (GR-4) located on an unnamed tributary of Blundell Creek immediately upstream of the shores of Lake Monticello, which will be used for domestic, recreation, and livestock uses with no right of diversion.

Luminant Generation Company LLC has agreed to waive its right, in perpetuity, to use Certificate of Adjudication 04-4563 to call on inflows rising upstream of this pond in a quantity that would prevent Luminant Mining Company LLC from utilizing the full impoundment right of 388.9 acre-feet.

Matthew Goering

Sr. Vice President Asset Closure Luminant Generation Company LLC

6555 Sierra Drive Irving, TX 75039 COUNTY OF TITUS

0650 VOL 450 PAGE 833

THAT Texas Utilities Generating Company, hereinafter called Grantor, for and in consideration of the sum of Ten and No/100 Dollars (\$10.00) and other good and valuable consideration to it in hand paid by Dallas Power & Light Company, Texas Electric Service Company and Texas Power & Light Company, each a Texas corporation, the receipt of which is hereby acknowledged, has granted, sold, conveyed, assigned and delivered, and by these presents does grant, sell, convey, assign and deliver unto Dallas Power & Light Company an undivided Twenty Percent (20%), unto Texas Electric Service Company an undivided Thirty Percent (30%) and unto Texas Power & Light Company an undivided Fifty Percent (50%), subject to the reservations, exceptions and restrictions hereinafter set forth, of all the coal and lignite in and under, and that may be produced from all those certain lands located in Titus County, Texas and described in the deeds listed in Exhibit A, which is attached hereto and made a part hereof for all purposes, so that from and after this conveyance said coal and lignite in and under, and that may be mined, extracted, produced and saved from said lands will be owned in the following undivided percentage interests to wit:

Dallas Power & Light Company Twenty Percent (20%)

Texas Electric Service Company Thirty Percent (30%)

Texas Power & Light Company Fifty Percent (50%)

Together with the right of ingress and egress at all times for the purpose of mining, extracting and producing from said land, coal and lignite, and removing the same therefrom.

TO HAVE AND TO HOLD the said coal and lignite, together with all rights and appurtenances thereto in anywise belonging, unto the said Dallas Power & Light Company, Texas Electric Service Company and Texas Power & Light Company, their successors and assigns, forever, in the undivided percentage interests above set out, subject, however, to said reservations, exceptions and restrictions, and Grantor, for itself, its successors and assigns, does hereby covenant that it will warrant and defend the same against the lawful claims and demands of all persons whomsoever.

## VOI 450 PAGE 834

It is the intention of Grantees herein to mine such coal and lignite for use in a lignite-fueled steam electric generating station (the "Station") for their mutual use and benefit, and the existence of a right of partition with respect to the coal and lignite conveyed hereby would be inconsistent with the operation of such Station. Accordingly, there is reserved to the Grantor above named, and excepted from this conveyance, all rights and powers to partition the aforesaid coal and lignite, or any part thereof, either in kind or by sale; and the premises herein described and conveyed are restricted against partition, to any extent, either in kind or by sale, by judicial or extrajudicial proceedings, so long as the Station, as originally constructed or as hereafter expanded, altered or reconstructed upon the Station site (including, but not limited to, a separate generating station or stations upon the Station site), shall be used by Grantees or any of them.

And Grantees, Dallas Power & Light Company, Texas Electric Service

Company, and Texas Power & Light Company, do hereby waive, disavow and

relinquish any and all rights and powers to partition, either in kind or by

sale, the aforesaid coal and lignite, or any part thereof, and the said

Grantees and Grantor, and each of them, do hereby covenant and agree for

themselves, their successors, assigns, mortgagees, receivers, trustees, and

other representatives, that the reservation, exception, restriction and

waiver of the right to partition above set forth are reasonable and for

their mutual benefit, and that Grantees, and each of them will not partition,

or attempt to partition, directly or indirectly, by sale or in kind, by

judicial or extrajudicial proceedings, the aforesaid coal and lignite or

any part thereof. Such restrictions and covenants shall be an attribute

of, and run with, the title to the land herein conveyed.

EXECUTED this 17th day of February , 1982.

TEXAS UTILITIES GENERATING COMPANY

By W.B. Flynn

M. B. F.TANN

Agent and Attorney-in-Fact

#### EXHIBIT A

## VOL 450 PAGE 835

- 1. Being 65 acre feet of lignite out of that certain 14.067 acre tract of land located in the John C. Stewart Survey, A-503, Titus County, Texas, and being the same land as described in a deed dated February 4, 1982 from Hattie Payne to Texas Utilities Generating Company, which deed is recorded in Volume 450, Page 517 of the Deed Records of Titus County, Texas. (Tract No. 278, Area 421)
- 2. Being 0.129 acres of land out of the H. H. Clifton Survey,
  A-111, Titus County, Texas, and being the same land described in a deed
  dated January 21, 1982, from the City of Winfield, Texas to Texas Utilities
  Generating Company, which deed is recorded in Volume 450, Page 604 of the
  Deed Records of Titus County, Texas. (Tract No. 123-A, Area 421)
- 3. Being 1/90th undivided interest in that certain 27 acre tract of land out of the Joseph Leech Survey, A-337, Titus County, Texas, and being the same land described in a deed dated January 11, 1982, from Connie Joe Griggs to Texas Utilities Generating Company, which deed is of record in Volume 449, Page 755 of the Deed Records of Titus County, Texas. (Tract Nos. 26 and 26-A, Area 421)

COUNTY OF DALLAS

This instrument	was acknowledged before me on the day of
February	, 1982, by W. B. FLYNN, Agent and Attorney-in-Fact,
of Texas Utilities Gen	erating Company, a Texas corporation, on behalf of
said corporation.	W SVV

Notary Public in and for Dallas County, Texas

My Commission Expires: 10-28-84

WANDA F. WOODS, Notary Public F: In and for the State of Texas My commission expires October 28, 1984

## The State of Texas county of TITUS

	Clerk of the Court of					
day of.	XED.		A. D., 19	, with its Certificate	of Authentication, w	2
filed for record in my	office, the 18 da	vol 18br	Mary	A. D. 19	2 at 10:300 clo	cl
D. M. and duly	recorded the	day of Fest.	A D 1	982 in the	Deed	
	15/	) 522	0,1		***************************************	
Records of said Count	y, in Vol. 450	Page				

WITNESS my hand and seal of the Court of said County, at my office in Mt. Pleasant, Texas, this the date last above written.

**EUGENIA ROACH** 

#### WARRANTY DEED

446 VOL 450 PAGE 517

THE STATE OF TEXAS \$

COUNTY OF TITUS \$

KNOW ALL MEN BY THESE PRESENTS:

That I, HATTIE PAYNE, of Titus County, Texas, for and in consideration of the sum of TEN AND NO/100 (\$10.00) DOLLARS and other good and valuable considerations, to me cash in hand paid by TEXAS UTILITIES GENERATING COMPANY, receipt of which is hereby acknowledged and confessed, have Granted, Sold and Conveyed, and by these presents do Grant, Sell and Convey, unto the said TEXAS UTILITIES GENERATING COMPANY, of Dallas County, Texas, all that certain tract or parcel of land described by metes and bounds as follows, to-wit:

All that certain tract or parcel of land situated in the County of Titus, State of Texas, being a part of the John C. Stewart Survey, Abst. No. 503, and also being the same land conveyed by Paul Crawley to A. T. Payne by deed recorded in Vol. 269, Page 259 of the Deed Records of said County and bounded as follows: BEGINNING at a stake for corner in the center line of the County Road, said stake being the southwest corner of the Charles Coke tract and the southeast corner of the Mike Warren tract;

THENCE N 88° 00' E, 416.91 feet to a stake for corner, an angle point, said point being Charles Coke's southeast corner and the southwest corner of the V. D. Mars tract;

THENCE N 88° 48' 36" E, 1017.93 feet to a stake for corner, Mars' southeast corner, said stake being situated in the upper west line of the James D. Wommack tract; THENCE S 1° 39' E, 424.77 feet to a stake for corner, Wommack's interior corner; THENCE S 87° 52' W along the north lines of the James D. Wommack, Alfred Redfearn, and Russ Crawley tracts, a total distance of 1378.73 feet to a stake for corner, an interior corner of the said Crawley property;

THENCE N 8° 53' W along the center line of the County Road, 445.57 feet to the place of beginning and containing 14.067 acres of land.

The above lands are conveyed subject to a Coal and Lignite Lease from Paul Crawley and wife, Erma Crawley, to J. M. Caviness, Trustee, dated September 27, 1957, recorded in Vol. 235, Page 313, and Amendment thereto dated January 29, 1969, recorded in Vol. 348, Page 11, and Amendment and Ratification dated February 4, 1982, all of the Deed Records of Titus County, Texas.

Notwithstanding the foregoing lease and amendments thereto, Grantee herein acquires all right, title and full ownership to the first sixty-five (65) acre feet of coal and lignite mined from said lands, and thereafter, any additional coal and lignite mined will be owned as provided in the lease and amendments.

Grantor reserves to herself and her heirs and assigns forever, all oil, gas and related minerals; and subject to the present lease and amendments relating to coal and lignite, and further subject to the foregoing paragraph herein, reserves all coal and lignite; however, all reservations are restricted to the extent that same are subservient to the right of Grantee to mine coal and lignite regardless of the method of mining.

## VOL 450 PAGE 518-

TO HAVE AND TO HOLD the above described premises, together with all and singular the rights and appurtenances thereto in any wise belonging unto the said TEXAS UTILITIES GENERATING COMPANY, its successors and assigns forever; and I, the said HATTIE PAYNE, do hereby bind myself, my heirs, executors and administrators, to Warrant and Forever Defend all and singular the said premises unto the said TEXAS UTILITIES GENERATING COMPANY, its successors and assigns, against every person whomsoever lawfully claiming, or to claim the same, or any part thereof.

WITNESS MY HAND, this the 4th day of February, 1982.

HATTIE PAYNE

THE STATE OF TEXAS §
COUNTY OF TITUS §

This instrument was acknowledged before me on the 474 day of February, 1982 by HATTIE PAYNE.

NOTARY PUBLIC, THE STATE OF TEXAS CHARLES W. MAUGHON

My Commission Expires: DEC 9, 1985

JI:36FCI COX AM CHIEV CLERK

FEB 4 1982

When recorded return to:
Mr. Charles W. Maughon
Texas Utilities Services Inc.
P.O. Box 1255
Mt. Pleasant, TX 75455

The State of	Texas
COUNTY OF	TITUS

I, EUGENIA ROACH, Clerk of the Court of said County, do certify that the foregoing instrument of writing, dated on the
filed for record in my office, the Aday of Authentication, was filed for record in my office, the Aday of Aday
Records of said County, in Vol. 450 Page 5/7

written.

EUGENIA ROACH

County Clerk, Titus, County, Texas

VOL 443 PAGE 499

Area 421 Tract No. 281

1686

#### WARRANTY DEED

THE STATE OF TEXAS

KNOW ALL MEN BY THESE PRESENTS:

COUNTY OF TITUS §

That TEXAS UTILITIES GENERATING COMPANY, a Texas corporation, for and in consideration of the transfer to it by RUSS CRAWLEY and wife, BETTY CRAWLEY, of Titus County, Texas, of the title to 68.294 acres of land out of the JOHN C. STEWART SURVEY, A-503, in Titus County, Texas, receipt of which deed is hereby acknowledged and confessed, the said TEXAS UTILITIES GENERATING COMPANY has Granted, Sold and Conveyed, and by these presents do Grant, Sell and Convey unto the said RUSS CRAWLEY and wife, BETTY CRAWLEY, all that certain tract or parcel of land described as follows, to-wit:

All that certain tract of land situated in the R. PORTER SURVEY, A-441 in Titus County, Texas, being out of a 45 acre tract conveyed to V. A. Roberts by deed recorded in Vol. 142, page 229, Deed Records of Titus County, Texas, and more particularly described as: BEGINNING at an iron pin for corner situated North 1° 45' East 50 feet; North 89° 45' East 323 feet; North 89° 23' East 70 feet; North 71° 22' East 150 feet from the SW corner of said 45 acre tract, and said corner being the SE corner of a 0.722 acre tract; THENCE North 71° 22' East with the North ROW of Rotan Avenue, 198 feet to an iron pin for corner; THENCE North 12° 53' West with the WB line of a 0.856 acre tract, 182 feet to an iron pin for corner; THENCE South 75° 53' West 175 feet to an iron pin for corner; THENCE South 6° 32' East with the EB line of a 0.722 acre tract, 199.3 feet to the PLACE OF BEGINNING, containing 0.808 acre of land; and being the same land described in Deed of Trust dated March 7, 1978, recorded in Vol. 134, page 72, Deed of Trust Records of Titus County, Texas, reference to which is here made for all intents and purposes.

This conveyance is made subject to all visible and apparent easements, to any outstanding mineral reservations, royalty reservations and mineral leases, and to all easements and restrictions of record.

TO HAVE AND TO HOLD the above described premises, together with all and singular the rights and appurtenances thereto in any wise belonging unto the said RUSS CRAWLEY and wife, BETTY CRAWLEY, their successors and assigns forever; and the said TEXAS UTILITIES GENERATING COMPANY, does hereby bind itself, its successors and assigns, to Warrant and Forever Defend all and singular the said premises unto the said RUSS CRAWLEY and wife, BETTY CRAWLEY, their heirs, executors and administrators, against every person whomsoever, lawfully claiming or to claim the same or any part thereof.

WITNESS MY HAND on this the 15th day of April 1981.

TEXAS UTILITIES GENERATING COMPANY

W. B. Flynn, Agent and Attorney-in-Fact for Texas Utilities Generating Company

# VOL 443 PAGE 500

THE STATE OF TEXAS

BEFORE ME, the undersigned authority, on this day personally appeared W. B. FLYNN, Agent and Attorney-in-Fact for TEXAS UTILITIES GENERATING COMPANY, a Texas corporation, known to me to be the person whose name is subscribed to the foregoing instrument, and acknowledged to me that he executed same for the purposes therein expressed, and in the capacity therein stated.

GIVEN UNDER MY HAND AND SEAL OF OFFICE this the <u>15th</u> day of April 1981.

The state of the s

OTARY PUBLIC in and for THE STATE OF TEXAS

CHARLES W. MAUGHON

My Commission Expires 11-18-81

The State	e o	fΤ	exas
COUNTY	OF	TIT	TUS

I, EUGENIA ROACH,	Clerk of the Court of said Co	unty, do certify that the fo	oregoing instrument of writing,	dated on the
day of	10	M Qu 1	, with its Certificate of Author	entication, was
- M and duly	recorded the day of	May	19 8/ in the DCE	o'clock
Records of said Count	y, in Vol. 443 Page	499	A D., 19 21, at  A. D., 19 21, at  D., 19 22	

WITNESS my hand and seal of the Court of said County, at my office in Mt. Pleasant, Texas, this the date last above

EUGENIA ROACH

County Clerk, Titus County, Texas

By Deputy

2346

# VOL 444 PAGE 852

WARRANIY DEED

THE STATE OF TEXAS

§

KNOW ALL MEN BY THESE PRESENTS:

COUNTY OF TITUS

That we, ALFRED M. REDFEARN and wife, VERA MAE REDFEARN, of Titus County, Texas, for and in consideration of Ten Dollars and 00/100 (\$10.00) and other good and valuable consideration, receipt of which is hereby acknowledged and confessed the said ALFRED M. REDFEARN and wife, VERA MAE REDFEARN, have Granted, Sold and Conveyed, and by these presents do Grant, Sell and Convey unto the said TEXAS UTILITIES GENERATING COMPANY, of Dallas County, Texas, all that certain lot, tract or parcel of land described as follows, to-wit:

Tract 1 (59.494 Ac.): All that certain tract or parcel of land situated in the County of Titus, State of Texas, being a part of the John C. Stewart Survey, Abst. No. 503, and also being the same called 54.494 acre tract conveyed by Marshall B. Redfearn to Alfred M. Redfearn by deed recorded in Vol. 145, p. 514 of the Deed Records of said County and bounded as follows: BEGINNING at a stake for corner in the south line of the said Stewart Survey at the southeast corner of the Russ Crawley tract;
THENCE N 0° 57' 38" W, 1353.44 ft. to a stake for corner, an interior corner of the said Crawley property; THENCE N 89° 09' E, 209.7 ft. to a stake for corner, another southeast corner of the said Crawley tract; THENCE N 1° 34' W, 419.88 ft. to a stake for corner, a northeast corner of the said Crawley tract, said stake being situated in the south line of the A.T. Payne THENCE N 87° 52' E along Payne's south line, 813.9 ft. to a stake for corner in the center line of the County Road; THENCE Southeasterly along the center line of the County Road as follows: S 70° 23' 43" E, 349.02 ft.; S 58° 10' E, 195.0 ft.; S 26° 18' E, 326.88 ft. to a stake for corner, an interior corner of the L. D. Martin tract; THENCE S 72° 52' W, 226.47 ft. to a stake for corner, the most westerly corner of the said Martin property; THENCE S 16° 37' E, 388.94 ft. to a stake for corner, the most westerly southwest corner of the said Martin property; THENCE N 82° 30' E, 240.26 ft. to a stake for corner, an interior corner of the said Martin property, same being in the center line of the County Road; THENCE S 5° 51' E along the center line of the Road, 235.21 ft. to a stake for corner at the intersection of said County Road with another County Road running in a northeasterly-southwesterly direction; THENCE S 40° 54' W along the center line of the last mentioned Road, 835.93 ft. to a stake for corner in the south line of the said Stewart Survey; THENCE S 89° 05' 51" W along said south line, 1237.95 ft. to the place of beginning and containing 60.494 acres of land. SAVE AND EXCEPT from the above described tract of land a one acre burial site referred to in the deed from J. J. Emerson to B. G. Holmes dated October 4, 1909, and recorded in Vol. 24, p. 8 of the Deed Records of Titus County, Texas, and described as "And also less a one acre lot on said land on which is located a family cemetery", leaving a net area contained herein of 59.494 acres of land.

# VOE 444 PAGE 853

Tract 2 (16.219 Ac.): All that certain tract or parcel of land situated in the County of Titus, State of Texas, being a part of the John Greenwood Survey, Abst. No. 238, and the Mary Smith Survey, Abst. No. 555, and also being all of the 3 1/2 acre tract covered by James A. Redfearn to Alfred Redfearn by deed recorded in Vol. 214, p. 307, and a part of the 21.5 acre tract conveyed to Alfred Redfearn in partition deed recorded in Vol. 214, p. 203, all of the Deed Records of said County and bounded as follows: BEGINNING at a stake for corner in the north line of the said Greenwood Survey and the south line of the said Smith Survey, said beginning point being the southeast corner of the above described 21.5 acre tract, same also being an interior corner of the G. B. Young property;
THENCE N 89° 59' W along the said common Survey line, 331.67 ft. to a stake for corner, the northeast corner of the above described 3 1/2 acre tract; THENCE S 2° 08' E, 209.42 ft. to a stake for corner, the southeast corner of the said 3 1/2 acre tract; THENCE S 89° 58' W, 731.01 ft. to a stake for corner, the southwest corner of the said 3 1/2 acre tract, said stake being situated in the east line of the R. G. Dougherty tract; THENCE N 2° 19' W along Dougherty's east line, 210.99 ft. to a stake for corner, the northwest corner of the said 3 1/2 acre tract and the northeast corner of the Doughtery tract, said stake being situated in the north line of the said Greenwood Survey and the south line of the said Mary Smith Survey;
THENCE N 88° 57' W along said common Survey line, 93.34 ft. to a stake for corner in the center line of the County Road; THENCE N 58° 19' E along the center line of the Road, 147.94 ft. to an angle point; THENCE N 40° 54' E continuing along the center line of the Road, 794.12 ft. to a stake for corner in the north line of the said Smith Survey; THENCE N 87° 49' E along said north line, 504.15 ft. to a stake for corner, an interior corner of the G. B. Young tract; THENCE S 0° 35' E, 700.12 ft. to the place of beginning and containing 16.219 acres of land.

### The above described lands are conveyed subject to:

- 1. That certain Coal and Lignite Lease dated October 14, 1957, from Alfred M. Redfearn and wife, Vera Mae Redfearn, Lessors, to J. M. Caviness, Trustee, as Lessee, recorded in Vol. 236, page 55, Deed Records of Titus County, Texas; and amendment thereto between Alfred M. Redfearn and wife, Vera Mae Redfearn, as Lessors, and Dallas Power & Light Company, Texas Electric Service Company, and Texas Power & Light Company as Lessee, dated May 30, 1974, recorded in Vol. 389, page 585, Deed Records of Titus County, Texas.
- 2. Subject to the foregoing lease and Amendment for coal and lignite, Grantors reserve unto themselves and their heirs and assigns forever, all coal, lignite, oil, gas and related hydrocarbons, sulphur, ores and all other minerals, regardless of the method used in mining or recovering same, together with the right to use so much of the surface of said lands as may be reasonably necessary to prospect for, mine and remove the same.

TO HAVE AND TO HOLD the above described premises, together with all and singular the rights and appurtenances thereto in any wise belonging unto the said TEXAS UTILITIES GENERATING COMPANY, its successors and assigns forever; and we, the said ALFRED M. REDFEARN and wife, VERA MAE REDFEARN, do hereby bind ourselves, our heirs, executors and administrators, to Warrant and Forever Defend all and singular the said premises unto the said TEXAS UTILITIES GENERATING COMPANY, its successors and assigns against every person whomsoever lawfully claiming or to claim the same, or any part thereof.

VOL 444 PAGE 854

WITNESS OUR HANDS on this the  $25^{\text{TH}}$  day of June 1981.

Alfred M. Redfearn Pelflanz

Vira Mil Pelflann

THE STATE OF TEXAS

BEFORE ME, the undersigned authority, on this day personnel appeared ALFRED M. REDFEARN and wife, VERA MAE REDFEARN, known to me to be the persons whose names are subscribed to the foregoing instrument, and acknowledged to me that they executed same for the purposes and consideration therein stated.

GIVEN UNDER MY HAND AND SEAL OF OFFICE this the  $25^{7#}$  day of June 1981.

Notary Public in and fo THE STATE OF TEXAS

CHARLES W. MAUGHON

My Commission Expires 11-18-81

The State of Texas

I, EUGENIA ROACH, Clerk of the Court of said County, do certify that the foregoing instrument of writing, dated on the A. D., 19.0/..., with its Certificate of Authentication, was filed for record in my office, the 25 H. M., and duly recorded the 30 Julie Deed Records of said County, in Vol. 444 Page 8500

WITNESS my hand and seal of the Court of said County, at my office in Mt. Pleasant, Texas, this the date last above written.

County Clerk, Titus County, Texas

Texas Power & Light Co., Dallas Power & Light Co., & Texas Electric Service Company 1402/652 Rusk January 1, 1984 Texas Utitlities Electric Company Certified Copy of Merger 2154/697 Rusk June 14, 1999 Articles of Amendment **TXU Electric Company** December 14, 2001 (effective January 1, 2002), 2297/1 Rusk TXU Generation Company LP, TXU Electric Delivery Co, TXU Mining Company Certificate of Conversion (converted October 8, 2007) 2819/740 Rusk 1427/584 Panola **Luminiant Generation Company LLC** 

VOL 1402 MAGE 652

#### CERTIFICATE

The undersigned, Peter B. Tinkham, Secretary of Texas Utilities Electric Company, a Texas corporation, hereby certifies that Dallas Power & Light Company, Texas Electric Service Company, Texas Power & Light Company and Texas Utilities Electric Company adopted Articles of Merger, with the surviving corporation being Texas Utilities Electric Company. Such Articles of Merger were filed with the Secretary of State of Texas, and became effective on January 1, 1984. Attached hereto is a Certificate of the Secretary of State of Texas evidencing such fact.

WITNESS my hand and the seal of Texas Utilities Electric Company this 30th day of November , 1984.

Peter B. Tinkham

STATE OF TEXAS

COUNTY OF DALLAS

This instrument was acknowledged before me this 30th day of November,

1984 by Peter B. Tinkham, Secretary of Texas Utilities Electric Company, a Texas

corporation, on behalf of said corporation.

Notary Public in and for the State of Texas

My Commissión Expires:

October 13, 1987

You



VOL 1402 PAGE 653

# The State of Texas

SECRETARY OF STATE

#### CERTIFICATE OF MERGER OF DOMESTIC CORPORATIONS INTO

TEXAS UTILITIES ELECTRIC COMPANY

The undersigned, as Secretary of State of The State of Texas, hereby certifies that

Articles of Merger

DALLAS POWER & LIGHT COMPANY TEXAS ELECTRIC SERVICE COMPANY TEXAS POWER & LIGHT COMPANY

CH#031642-0 CH#055857-0 CH#024551-0

INTO

TEXAS UTILITIES ELECTRIC COMPANY

CH#622780-0

duly signed and verified pursuant to the provisions of the Texas Business Corporation Act, have been received in this office and are found to conform to law.

ACCORDINGLY the undersigned, as such Secretary of State, and by virtue of the authority vested in him by law, hereby issues this Certificate of Merger and attaches hereto a copy of the Articles of Merger.

Dated January 1

19\_84

Secretary of State



VOL 1402 PAGE 654

ARTICLES OF MERGER OF

DALLAS POWER & LIGHT COMPANY,

TEXAS ELECTRIC SERVICE COMPANY,

TEXAS POWER & LIGHT COMPANY

with and into

TEXAS UTILITIES ELECTRIC COMPANY

FILED
In the Office of the
Secretary of State of Texas

JAN 01 1984

Clerk III - W Corporations Section

(Domestic Corporations)

Pursuant to the provisions of Article 5.04 of the Texas Business Corporation Act, the undersigned corporations adopt the following Articles of Merger for the purpose of merging certain of them into one of such corporations:

ı.

The Reorganization Agreement and Plan of Merger attached hereto as Exhibit

"A" was approved by the shareholders of each of the undersigned corporations
in the manner prescribed by the Texas Business Corporation Act.

II.

As to each of the undersigned corporations, the number of shares outstanding and the designation and number of outstanding shares of each class entitled to vote as a class on such Reorganization Agreement and Plan of Merger, were as follows:

NAME OF CORPORATION	NUMBER O	OF SHARES OUTS	TANDING	ENTITLED TO	VOTE AS A CLASS
DALLAS POWER	Common	Preferred	Total	Designation of Class	Number of Shares
Light Company	15,000,000		16,044,430	Preferred	1,044,430
			NUMBER OF SH	ARES	
	Makal Vakad	Maka 1 17aka 1	Bnti	tled to Vote	as a Class
	Total Voted For	Total Voted Against	Class	Voted For	Voted Against
	15,744,963	41,972	Preferred	746,663	40,272

## VOL 1402 PAGE 655

NAME OF		- ans and anno	-mayorasc	On delimina	VOTE AS A CLASS
CORPORATION	NUMBER OF SHARES OUTSTANDING			ENTITIES TO	TOTE AD A CENTE
TEXAS ELECTRIC	Common.	Preferred	Total	Designation of Class	Number of Shares
SERVICE COMPANY	30,300 000	2,105,000	32,405,000	Preferred	2,105,000
			NUMBER OF SE	ARES	
			Enti	tled to Vote	as a Class
	Total Voted For	Total Voted			Voted Against
	32,007,268	· 77,161	Preferred	1,707,268	77,161
NAME OF CORPORATION	NUMBER C	F SHARES OUTS	TANDING	ENTITLED TO	VOTE AS A CLASS
'TEXAS POWER	Common	Preferred	Total	Designation of Class	Number of Shares
£ LIGHT COMPANY	39,850,000		42,723,786	Preferred	2,873,786
00141414			NUMBER OF SE	ARES	
					as a Class
	Total Voted	Total Voted	Enti	tled to Vote	
		Total Voted	Enti	tled to Vote	
	For	Total Voted Against	Enti	Voted For	Voted Against
	For	Total Voted Against	Enti	Voted For	Voted Against
NAME OF CORPORATION	For 41,993,384	Total Voted Against	Entit Class Preferred	Voted For 2,143,384	Voted Against
NAME OF CORPORATION TEXAS UTILITIES	For 41,993,384	Total Voted Against 7,179	Entit Class Preferred	Voted For 2,143,384	Voted Against 7,179  VOTE AS A CLASS
NAME OF CORPORATION TEXAS	For 41,993,384 NUMBER C	Total Voted Against 7,179 F SHARES OUTS	Entil Class Preferred	Voted For 2,143,384  ENTITLED TO Designation	Voted Against 7,179  VOTE AS A CLASS Number
NAME OF CORPORATION TEXAS UTILITIES ELECTRIC	POX 41,993,384  NUMBER C	Total Voted Against 7,179 F SHARES OUTS Preferred -0-	Class Preferred TANDING Total 1,700	Voted For 2,143,384  ENTITLED TO Designation of Class None	Voted Against 7,179  VOTE AS A CLASS Number
NAME OF CORPORATION TEXAS UTILITIES ELECTRIC	POX 41,993,384  NUMBER C	Total Voted Against 7,179 F SHARES OUTS Preferred -0-	Preferred  Total  1,700  NUMBER OF SE	Voted For 2,143,384  ENTITLED TO Designation of Class None	Voted Against 7,179  VOTE AS A CLASS  Number of Shares
NAME OF CORPORATION TEXAS UTILITIES ELECTRIC	NUMBER C	Total Voted Against 7,179 P SHARES OUTS Preferred -0-	Class Preferred  TANDING  Total  1,700  NUMBER OF SE	Voted For 2,143,384  ENTITLED TO Designation of Class None	Voted Against 7,179  VOTE AS A CLASS  Number of Shares
NAME OF CORPORATION TEXAS UTILITIES ELECTRIC	POX 41,993,384  NUMBER C	Total Voted Against 7,179 F SHARES OUTS Preferred -0-	Total  1,700  NUMBER OF SH	Voted For 2,143,384  ENTITLED TO Designation of Class None ARES	Voted Against 7,179  VOTE AS A CLASS  Number of Shares

VOL 1402 PMCE 656

THE STATE OF TEXAS

COUNTY OF DALLAS

IN WITNESS WHEREOF, I have hereunto set my hand and seal the day and year before written.

Notary Public in and for the State of Texas

My Commission expires:

October 13 1987

THE STATE OF TEXAS

COUNTY OF DALLAS

IN WITNESS WHEREOF, I have hereunto set my hand and seal the day and year before written.

Notary Public in and for the State of Texas

My Commission expires:

October 13, 1987

VOL 1402PAGE 657

DALLAS POWER & LIGHT COMPANY

BY: W. W. Cleton

W. W. Aston, President

BY: L. Mamillan, To.

G.M. Hamilton, III, Secretary

TEXAS ELECTRIC SERVICE COMPANY

BY: AMarwardt

W. G. Marquardt, President

Y:

/

TEXAS POWER & LIGHT COMPANY

sy: T.K. anglina

R. K. Campbell, President

C. V. McCarter, Secretary

TEXAS QTILITIES BLECTRIC COMPANY

BY:

Erle Nye, Executive Vice President

B. Omblem

BY:

Peter B. Tinkham, Secretary

VOL 1402PAGE 658
THE STATE OF TEXAS
COUNTY OF DALLAS

IN WITNESS WHEREOF, I have hereunto set my hand and seal the day and year before written.

Nopery Public in and for the State

My Commission expires:

October 1.3, 1987

THE STATE OF TEXAS )
COUNTY OF DALLAS

I, Men'M, a Notary Public, do hereby certiff that on this day of December, 1983, personally appeared before me ERLE NYE, who declared he is Executive Vice President of TEXAS UTILITIES ELECTRIC COMPANY, and PETER B. TINKHAM, who declared he is Secretary of TEXAS UTILITIES ELECTRIC COMPANY, executing the foregoing document, and being first duly sworn, acknowledged that they signed the foregoing document in the capacity therein set forth and declared that the statements therein contained are true and correct.

IN WITNESS WHEREOF, I have hereunto set my hand and seal the day and year before written.

Nowary Problic in and for the State of Texas

My Commission expires:

October 13, 1987

# vol 1402mm 659 **EXHBIT** A

# REORGANIZATION AGREEMENT AND PLAN OF MERGER

DALLAS POWER & LIGHT COMPANY
TEXAS ELECTRIC SERVICE COMPANY
TEXAS POWER & LIGHT COMPANY
TEXAS UTILITIES ELECTRIC COMPANY

### Reorganization Agreement and Plan of Merger

## VOL 1402PAGE 660

### INDEX

Page	
1 2	Parties Authorized Capital Stock - Electric Company, DP&L, TESCo, TP&L
	Article I - Effect of Merger
3344445	1.1 The Merger 1.2 Name 1.3 Certificate of Incorporation and Bylaws 1.4 Effective Time 1.5 Transfer of Rights and Liabilities 1.6 Further Assurances 1.7 Directors and Officers of Surviving Corporation
	Article II - Conversion of Shares
6 7 7 8 9	2.1 Stock of DP&L 2.2 Stock of TESCO 2.3 Stock of TP&L 2.4 Exchange of Shares 2.5 Payment for DP&L Common Stock Cancelled in Accordance with Section 2. 2.6 Dissenting Shareholders
	Article III - Conditions Precedent to the Merger
11 12 12 12	3.1 Shareholder Approval 3.2 Regulatory Approval 3.3 Tax Consequences 3.4 Termination
	Article IV - Mortgage Matters
13 14 15	4.1 DP&L Mortgage 4.2 TESCo Mortgage 4.3 TP&L Mortgage
	Article V - General Provisions
15 16 16 16 17 17 17	5.1 Expenses 5.2 Notices 5.3 Employee Retirement Plans 5.4 Interim Operations 5.5 Amendment 5.6 Successors 5.7 Assignment 5.8 Governing Law
12	Article VI - Execution of Agreement

This Reorganization Agreement and Plan of Merger (the "Agreement") is dated this 19th day of November, 1982, and is hereby made by and among Texas Utilities Electric Company, a corporation organized and existing under the laws of the State of Texas (hereinafter sometimes referred to as "Electric Company" or "Surviving Corporation"), Dallas Power & Light Company, a corporation organized and existing under the laws of the State of Texas (hereinafter sometimes referred to as "DP&L"), Texas Electric Service Company, a corporation organized and existing under the laws of the State of Texas (hereinafter sometimes referred to as "TESCO"), and Texas Power & Light Company, a corporation organized and existing under the laws of the State of Texas (hereinafter sometimes referred to as "TP&L"). Electric Company, DP&L, TESCO and TP&L are hereinafter sometimes collectively referred to as "Constituent Corporations" and each individually as "Constituent Corporation". DP&L, TESCO and TP&L are hereinafter sometimes collectively referred to as "Merging Subsidiaries" and each individually as "Merging Subsidiary".

#### WITNESSETH:

VOL: 1402 PAGE 662

WHEREAS, as of the date hereof, the authorized capital stock of Electric Company consists of (a) 180,000,000 shares of Common Stock, without par value, of which 1,700 shares are issued and outstanding, and (b) 17,000,000 shares of Preferred Stock, cumulative, without par value, none of which have been issued; and

WHEREAS, as of the date hereof, the authorized capital stock of DP&L consists of (a) 20,000,000 shares of Common Stock, without par value, of which 15,000,000 shares are issued and outstanding, and (b) 2,000,000 shares of Preferred Stock, cumulative, without par value, of which 1,044,430 shares are issued and outstanding in seven separate series; and

WHEREAS, as of the date hereof, the authorized capital stock of TESCO consists of (a) 80,000,000 shares of Common Stock, without par value, of which 30,300,000 shares are issued and outstanding, and (b) 10,000,000 shares of Preferred Stock, cumulat ive, without par value, of which 2,105,000 shares are issued and outstanding in ten separate series; and

WHEREAS, as of the date hereof, the authorized capital stock of TP&L consists of (a) 80,000,000 shares of Common Stock, without par value, of which 39,850,000 shares are issued and outstanding, and (b) 5,000,000 shares of Preferred Stock, cumulative, without par value, of which 2,873,786 shares are issued and outstanding in thirteen separate series; and

WHEREAS, it is deemed by the parties to this Agreement to be in the best interests of the Constituent Corporations, and the shareholders of each, that the Merging Subsidiaries be merged into Surviving Corporation (the "Merger") pursuant to this Agreement and the terms and conditions hereinafter set forth and as set forth in the Articles of Merger;

NOW THEREFORE, in consideration of the premises and mutual agreements herein contained, and the mutual benefits hereby provided, the parties hereto agree as follows:

#### ARTICLE I Effect of Merger

- 1.1 The Merger. At the Effective Time, as defined in Section 1.4, DP&L, TESCO and TP&L shall be merged into Electric Company, which shall be the Surviving Corporation, and the separate existence of DP&L, TESCO and TP&L shall cease. Surviving Corporation shall have all the rights, privileges, immunities, and powers and shall be subject to all the duties and liabilities of a corporation organized under the laws of the State of Texas.
- 1.2 Name. If the name of Electric Company is changed in the manner provided by the laws of the State of Texas prior to the Effective Time, as defined in Section 1.4, the Merger may nonetheless be consummated and on and after the Effective Time the name of the Surviving Corporation shall be the name as so changed.

- 1.3 <u>Certificate of Incorporation and Bylaws</u>. At the Effective Time, the Certificate of Incorporation and the Bylaws of Electric Company, as in effect prior to the Effective Time, shall remain the Certificate of Incorporation and the Bylaws of Electric Company, the Surviving Corporation, until altered, amended or repealed as provided pursuant to the laws of the State of Texas.
- 1.4 Effective Time. The Merger shall be effective upon the issuance of the Certificate of Merger by the Secretary of State of Texas.
- 1.5 Transfer of Rights and Liabilities. At the Effective Time, the Surviving Corporation shall thereupon and thereafter possess all the rights, privileges, powers, immunities and franchises, of a public as well as of a private nature, of each of the Merging Subsidiaries; and all property, real, personal and mixed, and all debts due on whatever account, and all other choses in action, and all and every other interest, of or belonging to or due to each of the Merging Subsidiaries, shall be taken and deemed to be transferred to and vested in Surviving Corporation without further act or deed.
- 1.6 Further Assurances. At the Effective Time, the Surviving Corporation shall thereupon and thereafter be responsible and liable for all liabilities and obligations of each of the Merging Subsidiaries; and any claim existing or action or proceeding pending by or against any of such Merging Subsidiaries may be prosecuted as if the Merger had not taken place, or the Surviving Corporation

may be substituted in such Merging Subsidiary's place. Neither the rights of creditors nor any liens upon the property of any of the Merging Subsidiaries shall be impaired by the Merger.

If at any time the Surviving Corporation shall consider or be advised that any further assignments, conveyances or assurances are necessary or desirable to vest, perfect or confirm in the Surviving Corporation the title to any property or rights of DP&L, TESCO or TP&L, or otherwise carry out the provisions hereof, the proper officers and directors of DP&L, TESCO or TP&L, as the case may be, as of the Effective Time of the Merger, and thereafter the officers of the Surviving Corporation acting on behalf of DP&L, TESCO or TP&L, as the case may be, shall execute and deliver any and all proper assignments, conveyances and assurances, and do all things necessary or desirable to vest, perfect or confirm title to such property or rights and otherwise to carry out the provisions hereof.

1.7 Directors and Officers of Surviving Corporation.

The directors and officers of Electric Company at the Effective Time of the Merger, shall be the directors and officers, as the case may be, of the Surviving Corporation, until their successors shall have been elected and qualify or until otherwise as provided by the laws of the State of Texas, the Certificate of incorporation and the Bylaws of Electric Company, the Surviving Corporation

VOL 1402 PAGE 666

## ARTICLE II Conversion of Shares

2.1 Stock of DP&L. Each share of the Common Stock, without par value, of DP&L issued, outstanding and owned by Texas Utilities Company shall, at the Effective Time of the Merger, be converted into and become, without further action of the holder thereof or any of the parties hereto, one share of the Common Stock, without par value, of the Surviving Corporation.

Each share of the Common Stock, without par value, of DP&L issued and outstanding immediately prior to the Effective Time of the Merger, other than those shares held by Texas Utilities Company, shall be cancelled by virtue of the Merger and shall be converted into and exchanged for the right to receive \$32.50 in cash to be paid pursuant to Section 2.5 hereof.

Each share of the Preferred Stock, cumulative, without par value, of DP&L issued and outstanding shall, at the Effective Time of the Merger, be converted into and become, without further action of the holders thereof or of any of the parties hereto, one share of the Preferred Stock, cumulative, without par value, of the Surviving Corporation, of a series having substantially the same preferences, designations, relative rights, privileges and powers, and subject to substantially the same restrictions, limitations, and qualifications as the DP&L Preferred Stock.

2.2 Stock of TESCO. Each share of the Common Stock, without par value, of TESCO issued and outstanding shall, at the Effective Time of the Merger, be converted into and become, without further action of the holder thereof or any of the parties hereto, one share of the Common Stock, without par value, of the Surviving Corporation.

Each share of the Preferred Stock, cumulative, without par value, of TESCO issued and outstanding shall, at the Effective Time of the Merger, be converted into and become, without further action of the holders thereof or of any of the parties hereto, one share of the Preferred Stock, cumulative, without par value, of the Surviving Corporation, of a series having substantially the same preferences, designations, relative rights, privileges and powers and subject to substantially the same restrictions, limitations and qualifications as the TESCO Preferred Stock.

2.3 Stock of TP&L. Each share of the Common Stock, without par value, of TP&L issued and outstanding shall, at the Effective Time of the Merger, be converted into and become, without further action of the holder thereof or any of the parties hereto, one share of the Common Stock, without par value, of the Surviving Corporation.

Each share of the Preferred Stock, cumulative, without par value, of TP&L issued and outstanding shall, at the Effective Time of the Merger, be converted into and become, without further

## VOL 1402 PAGE 668

action of the holders thereof or of any of the parties hereto, one share of the Preferred Stock, cumulative, without par value, of the Surviving Corporation, of a series having substantially the same preferences, designations, relative rights, privileges and powers and subject to substantially the same restrictions, limitations and qualifications as the TP&L Preferred Stock.

2.4 Exchange of Shares. After the Effective Time of the Merger, each holder of an outstanding certificate for shares of the capital stock of DP&L (other than any holder of DP&L Common Stock cancelled in accordance with Section 2.1 hereof), TESCO or TP&L may, but shall not be required to, surrender such certificate to the Surviving Corporation. Upon such surrender such holder shall be entitled to receive in exchange for the certificate so surrendered a certificate for the number, class and series of shares of the Surviving Corporation into which his shares of DP&L, TESCO or TP&L, as the case may be, shall have been converted as hereinabove set forth, but such certificate for shares of the Surviving Corporation shall not be issued in a name other than that in which the surrendered certificate for shares of DP&L, TESCO or TP&L, as the case may be, shall be registered on the Effective Time of the Merger unless the surrendered certificate shall be properly endorsed for transfer and any transfer or other taxes required by reason of such transfer shall have been paid by the person requesting such transfer. Until so surrendered for exchange or transfer, each such outstanding certificate which, prior to the Effective Time of the Merger, represented shares of the capital stock of DP&L, TESCO or TP&L, as the case may be, shall be deemed for all corporate purposes to evidence the ownership of the shares of the Common Stock or Preferred Stock, as the case may be, without par value, of the Surviving Corporation into which such shares have been so converted.

2.5 Payment for DP&L Common Stock Cancelled In Accordance With Section 2.1. Prior to the Effective Time of the Merger, Electric Company shall designate a disbursing agent (the "Paying Agent") and deliver to the Paying Agent cash (or shall make other banking arrangements believed by the Board of Directors of DP&L to offer the shareholders of DP&L comparable assurance of payment) in an amount sufficient to pay, promptly upon present ment of stock certificates to the Paying Agent, all amounts to which holders of DP&L Common Stock will be entitled pursuant to Section 2.1 hereof (without regard to the possibility that certain shareholders may elect to pursue appraisal rights under Texas law). After the Effective Time of the Merger each such holder of the outstanding certificate or certificates which immediately prior thereto represented outstanding shares of DP&L Common Stock shall be entitled upon surrender to the Paying Agent of such certificate or certificates for cancellation to receive \$32.50 in cash in exchange for each share represented prior to the Effective Time of the Merger by the certificate or certificates so surrendered. Until so surrendered and exchanged,

VOL 1402 PM 670

each outstanding certificate of such holder, which prior to the Effective Time of the Merger represented shares of DP&L Common Stock, shall be deemed after the Effective Time of the Merger for all purposes to represent only the right to receive \$32.50 in cash for each share of DP&L Common Stock represented thereby. If payment is to be made to a person other than the one in whose name a certificate surrendered is registered, it shall be a condition of such payment that the certificate to be surrendered shall be properly endorsed (with such signature guarantees as may be required by the Paying Agent) or otherwise in proper form for transfer and that the person requesting such payment shall pay to the Paying Agent any transfer or other taxes required by reason of the payment to a person other than the registered holder of the certificate surrendered or establi sh to the satisfaction of the Paying Agent that such tax has been paid or is not applicable. After the Effective Time of the Merger, no transfer of the shares of DP&L Common Stock outstanding immediately prior to the Effective Time of the Merger shall be entered on the share records of DP&L. Any cash deposited with the Paying Agent for the benefit of the holders of certificates formerly representing shares of DP&L Common Stock which remains unclaimed after the expiration of one year after the Effective Time of the Merger shall be delivered to the Surviving Corporation by the Paying Agent, and thereafter the Paying Agent shall not be liable to any person claiming the same. No interest shall accrue or be payable with

respect to any cash held by the Paying Agent or the Surviving Corporation for the benefit of holders of certificates which, immediately prior to the Effective Time of the Merger, represented shares of DP&L Common Stock, or with respect to the cash amount per share owing to any former holder of DP&L Common Stock.

2.6 Dissenting Shareholders. In the event that any holder of shares of capital stock of DP&L, TESCO or TP&L shall object to the Merger in writing and demand payment of the value of their shares pursuant to Articles 5.11, 5.12 and 5.13 of the Texas Business Corporation Act, such holder shall have only the rights provided by such Articles.

### ARTICLE III Conditions Precedent to the Merger

3.1 Shareholder Approval. The Boards of Directors of Electric Company, DP&L, TESCO and TP&L, upon approving this Agreement, shall by resolution direct that this Agreement be submitted to a vote at a meeting of shareholders of each such Constituent Corporation as provided in the Articles of Incorporation and Bylaws of each such corporation and in accordance with the laws of the State of Texas.

It is understood by the Constituent Corporations that the affirmative vote of the holders of at least two-thirds of the Common Stock (in the case of Electric Company) and Common Stock and Preferred Stock (in the case of DP&L, TESCO and

TP&L), voting as a single class as to each such corporation, is required to approve this Agreement. In addition, the affirmative vote of the holders of at least two-thirds of the Preferred Stock of each of DP&L, TESCO and TP&L, voting as a separate class of each such corporation, is required to approve this Agreement.

- 3.2 Regulatory Approval. The Merger provided for by this Agreement shall be subject to obtaining all necessary regulatory approvals, authorizations and consents (including, without limiting the generality of the foregoing, any which may be requisite to the effective transfer to the Surviving Corporation of all material franchises, certificates, licenses and permits of each of the Merging Subsidiaries).
- 3.3 Tax Consequences. The Merger provided for by this Agreement shall be subject to obtaining rulings of the Internal Revenue Service satisfactory to the Constituent Corporations, or in the event the Internal Revenue Service will not as a matter of general policy issue such rulings, an opinion or opinions of counsel satisfactory to the Constituent Corporations, with respect to the Federal income tax consequences of the Merger and other transactions incident thereto.
- 3.4 <u>Termination</u>. This Agreement may be terminated for any reason at any time prior to the filing of the Articles of Merger, whether before or after approval of this Agreement by the shareholders of the Constituent Corporations, by a vote of a majority of the Board of Directors of any of the Constituent Corporations. In the event of such termination, this Agreement

10

shall be without further effect and there shall be no liability on the part of any parties to the Agreement. Notwithstanding its approval by the shareholders of the Constituent Corporations, if, in accordance with Articles 5.11, 5.12 and 5.13 of the Texas Business Corporation Act, demands for cash payments for shares, aggregating in excess of 3% of the total number of shares of outstanding Preferred Stock of all the Merging Companies, are received, the Agreement may be terminated by majority vote of the Board of Directors of any of the Constituent Corporations.

#### ARTICLE IV Mortgage Matters

4.1 DP&L Mortgage. Anything herein contained to the contrary notwithstanding, the Merger provided for by and the terms of this Agreement shall not in any respect impair the lien and security of the Mortgage and Deed of Trust from DP&L to Old Colony Trust Company, trustee (The First National Bank of Boston, successor trustee), dated as of February 1, 1937, as amended and supplemented by all indentures supplemental thereto (hereinafter referred to as the "DP&L Mortgage"), and the lien and security of the DP&L Mortgage and all of the rights and powers of the trustee and the bondholders thereunder shall be unimpaired and fully preserved. The Surviving Corporation will, upon the Effective Time of the Merger, execute and deliver to said trustee an instrument in writing expressly assuming and agreeing to pay, duly

VOL 1402 PM CE 674

and punctually, the principal of and interest on the bonds issued under the DP&L Mortgage in accordance with the provisions of said bonds, of the coupons appertaining thereto and of the DP&L Mortgage, and expressly agreeing to perform and fulfill, duly and punctually, all the covenants and conditions of the DP&L Mortgage to be kept or performed by DP&L.

4.2 TESCO Mortgage. Anything herein contained to the contrary notwithstanding, the Merger provided for by and the terms of this Agreement shall not in any respect impair the lien and security of the Mortgage and Deed of Trust from TESCO to The Fort Worth National Bank, trustee, dated as of March 1, 1945, as amended and supplemented by all indentures supplemental thereto (hereinafter referred to as the "TESCO Mortgage"), and the lien and security of the TESCO Mortgage and all of the rights and powers of the trustees and the bondholders thereunder shall be unimpaired and fully preserved. The Surviving Corporation will, upon the Effective Time of the Merger, execute and deliver to said trustee an instrument in writing expressly assuming and agreeing to pay, duly and punctually, the principal of and interest on the bonds issued under the TESCO Mortgage in accordance with the provisions of said bonds, of the coupons appertaining thereto and of the TESCO Mortgage, and expressly agreeing to perform and fulfill, duly and punctually, all the covenants and conditions of the TESCO Mortgage to be kept or performed by TESCO.

4.3 TP&L Mortgage. Anything herein contained to the contrary notwithstanding, the Merger provided for by and the terms of this Agreement shall not in any respect impair the lien and security of the Mortgage and Deed of Trust from TP&L to RepublicBank Dallas, National Association (formerly Republic National Bank of Dallas), trustee, dated as of May 1, 1945, as amended and supplemented by all indentures supplemental thereto (hereinafter referred to as the "TP&L Mortgage"), and the lien and security of the TP&L Mortgage and all of the rights and powers of the trustee and the bondholders thereunder shall be unimpaired and fully preserved. The Surviving Corporation will, upon the Effective Time of the Merger, execute and deliver to said trustee an instrument in writing expressly assuming and agreeing to pay, duly and punctually, the principal of and interest on the bonds issued under the TP&L Mortgage in accordance with the provisions of said bonds, of the coupons appertaining thereto and of the TP&L Mortgage, and expressly agreeing to perform and fulfill, duly and punctually, all the covenants and conditions of the TP&L Mortgage to be kept or performed by TP&L.

#### ARTICLE V General Provisions

5.1 Expenses. The expenses of printing this Agreement, the expenses of printing and filing any Joint Proxy Statement and Prospectus with respect to the solicitation of proxies for use in

#### VOL 1402 PART 676

connection with special meetings of the shareholders necessary to obtain the vote set forth in Section 3.1 hereof, and the expenses of any related registration statements filed with the Securities and Exchange Commission will be shared equally by the Constituent Corporations. All other expenses (including, without limitation, accounting and legal fees) will be paid by the party incurring them.

- 5.2 Notices. All notices and other communications hereunder shall be in writing and shall be sent to the chief executive officer of the party to whom directed.
- 5.3 Employee Retirement Plans. At the Effective Time, the Surviving Corporation shall assume the rights and obligations of the Merging Corporations under their respective Employee Retirement Plans.
- 5.4 Interim Operations. The Merging Corporations covenant with each other that between the date of this Agreement and the Effective Time each will use its best efforts to solicit the requisite approval and consent from all parties whose approval and consent is required under the terms of any indenture, contract or agreement to which such Merging Corporation is a party; and, except as contemplated by this Agreement, the Merging Corporations each will carry on its respective business in substantially the same manner as heretofore.

Prior to the Effective Time, it is anticipated that TESCO, which owns all of the stock of Old Ocean Fuel Company ("Old Ocean") will distribute the stock of Old Ocean to Texas

Utilities Company as a dividend and that Old Ocean will thereupon merge into Texas Utilities Fuel Company, a wholly owned subsidiary of Texas Utilities Company.

- of their respective Boards of Directors may, to the extent permitted by law, amend, modify or supplement this Agreement in such manner as may be agreed upon by them in writing, at any time before or after approval of this Agreement by the shareholders of the Constituent Corporations; provided, however, that no such amendment, modification or supplement shall, in the sole judgment of the respective Board of Directors of each Constituent Corporation, materially and adversely affect the rights of the shareholders of such Constituent Corporation.
- 5.6 <u>Successors</u>. References in this Agreement to particular persons, firms, agencies, statutes, regulations and the like shall be considered as references to any successors thereto.
- 5.7 Assignment. This Agreement and all of the provisions hereof shall be binding upon and inure to the benefit of the parties hereto and their respective successors and permitted assigns, but neither this Agreement nor any of the rights, interests, or obligations hereunder is assignable, or shall be assigned, by any of the parties hereto without the prior written consent of the others.
- 5.8 Governing Law. This Agreement shall be governed by and construed in accordance with the laws of the State of Texas.

VOL 1402mct 678

#### ARTICLE VI Execution of Agreement

The Agreement shall be executed in several counterparts, each of which shall be an original and all of which shall constitute but one and the same instrument.

IN WITNESS WHEREOF, each of the parties hereto has caused this Agreement to be executed on its behalf and its corporate seal to be affixed hereunto and attested by its officer thereunto duly authorized, as of the day and year first above written.

Texas Utilities Electric Company

(Corporate Seal)

By tung & Duttan

Attest:

Peter B. Gulle

Dallas Power & Light Company

(Corporate Seal)

By A taking

Attest:

J. M. Hamilton, W

VOL 1402 PAGE 679

Texas Electric Service Company

(Corporate Seal)

By Magnase

Attest:

- 6 Laylor

Texas Power & Light Company

(Corporate Seal)

By K. Campbeec

Attest:

Of Intat

VOL

PAGE

COUNTY OF DALLAS

2154

697

STATE OF TEXAS

44910

#### **AFFIDAVIT OF NAME CHANGE**

BEFORE ME, the undersigned authority, on this day personally appeared the undersigned, to me well known, who, after being by me first duly sworn, did depose and say as follows:

- That he is the Land Minerals and Right of Way Manager of TXU Business Services Company, a Texas corporation and a wholly owned subsidiary of Texas Utilities Company, a Texas corporation doing business as TXU Corp.
- 2. That he is duly authorized to make this Affidavit.
- 3. That effective as of June 14, 1999, the name of Texas Utilities Electric Company was changed to TXU Electric Company, as evidenced by the Articles of Amendment filed with the Secretary of State of Texas, a true and correct copy of which is attached to this Affidavit as Exhibit A.
- 4. That TXU Electric Company and Texas Utilities Company are one and the same Texas corporation.
- 5. Further the Affiant saith not.

Mele Car Affiant


Name: W. Kyle Ray
Title: Attorney in Fact

the 1st SUBSCRIBED, ACKNOWLEDGED AND SWORN TO BEFORE ME, on this the 1st day of 1st contact 1999.

Notary Public, State of Texas

My Commission expires:

06/15/2003



VOL.

PAGE

2154

698



# The State of Texas

SECRETARY OF STATE

### CERTIFICATE OF AMENDMENT . OF

## TXU ELECTRIC COMPANY FORMERLY TEXAS UTILITIES ELECTRIC COMPANY

The undersigned, as Secretary of State of Texas, hereby certifies that the attached Articles of Amendment for the above named entity have been received in this office and are found to conform to law.

ACCORDINGLY the undersigned, as Secretary of State, and by virtue of the authority vested in the Secretary by law, hereby issues this Certificate of Amendment.

Dated:

May 28, 1999

Effective:

June 14, 1999



Elton Bomer Secretary of State LCS

VOL

PAGE

2154

699

ARTICLES OF AMENDMENT TO THE ARTICLES OF INCORPORATION OF TEXAS UTILITIES ELECTRIC COMPAN In the Office of the secretary of State of Texas

MAY 28 1999

Corporations Section

Pursuant to the provisions of Articles 4.04 and 10.03 of the Texas Business Corporation Act, the undersigned corporation adopts the following articles of amendment to its restated articles of incorporation to be effective as set forth herein.

#### ARTICLE ONE

The name of the corporation is Texas Utilities Electric Company.

#### ARTICLE TWO

The following amendment to the restated articles of incorporation was adopted by the sole shareholder of the corporation on May 14, 1999. The restated articles of incorporation are amended to change the name of the corporation.

The amendment alters or changes Article I of the restated articles of incorporation and the full text of each provision of Article I is amended to read as follows:

#### "ARTICLE I

The name of the Corporation is TXU Electric Company."

#### ARTICLE THREE

The number of shares of the corporation outstanding at the time of such adoption was 138,156,400; and the number entitled to vote thereon was 138,156,400.

#### ARTICLE FOUR

The holder of all of the shares outstanding and entitled to vote on said amendment has signed a consent in writing pursuant to Article 9.10 adopting said amendment and any written notice required by Article 9.10 has been given.

#### ARTICLE FIVE

This amendment does not necessitate an exchange, reclassification or cancellation of issued shares.

VOL PAGE 2154 700

#### **ARTICLE SIX**

This amendment does not effect a change in stated capital.

#### ARTICLE SEVEN

The name of the registered agent as PRESENTLY shown in the records of the Texas Secretary of State is Texas Utilities Services Inc. (Office of the Corporate Secretary). The name of the NEW registered agent is TXU Business Services Company (Office of the Corporate Secretary). The address of the registered office will remain the same. This change of registered agent was authorized by the Board of Directors of the Corporation.

#### ARTICLE EIGHT

This amendment shall be effective as of June 14, 1999.

TEXAS UTILITIES ELECTRIC COMPANY

L:\CLIENTS\TUCO\002002\Amendments\Texas\Art of Amend\_TUEC.wpd

After recording return to: TU Services, Inc. P.O. Box 966 Henderson, TX 75653 903-836-6531

PAGE VOL 701 2154

FILED FOR RECORD 99 SEP 15 PH 12: 42

FRANK HUDSON, COUNTY CLK RUSK COUNTY, TEXAS BY James DEPUTY

STATE OF TEXAS COUNTY OF RUSK
I hereby certify that this instrument was filed on
the date and time stamped hereon by me and was
duly recorded in the volume and page of the named
records of Rusk County. Texas as stamped hereon
by me. OFFICIAL PUBLIC RECORDS

SEP 1 5 1999



FRANK HUDSON, COUNTY CLERK RUSK COUNTY, TEXAS

Corporations Section
P.O.Box 13697
Austin, Texas 78711-3697

Vol 1427

뽔똕



005821

Phil Wilson Secretary of State

VOL. 1975 PAGE 236

#### Office of the Secretary of State


The undersigned, as Secretary of State of Texas, does hereby certify that the attached is a true and correct copy of each document on file in this office as described below:

Luminant Generation Company LLC Filing Number: 800881216

Certificate of Conversion

October 08, 2007

In testimony whereof, I have hereunto signed my name officially and caused to be impressed hereon the Seal of State at my office in Austin, Texas on October 09, 2007.



Pholisten

Phil Wilson Secretary of State

FILED FOR RECORD

2007 OCT | | AH | | : 58

CDUM! Y CLERN (FIUS CU. 1X

BY DDD \_\_DEPUTY

Phone: (512) 463-5555 Prepared by: SOS-WEB Come visit us on the internet at http://www.sos.state.tx.us/ Fax: (512) 463-5709 TID: 10266

53-5709 Dial: 7-1-1 for Relay Services
Document: 188673840003

VOL. 1975 PAGE 237

Form 642 (Rivised 01/06)

Secretary of State P.O. Box 13697 Austra, TX 78711-3697 Austri, TX 78 512 463-5555 PAJC 512 463-5709



in the Office of the Secretary of State of Texas

DCT 08 2807 Certificate of Conversion Limited Parmeralty Converting Corporations Section to a Limited Liability Company Pring Pos: See instruc The name of the converting limited pastnership is: TXI Osperation Company LP The jurisdiction of formation of the limited partnership in Taxes The date of formation of the limited partnership is: November 6, 2001. The file number, if any, issued to the limited partnership by the secretary of state is: 800023435 The Healted permeably named above is converting to a limited liability company. The name of the little description is: Luminant Generation Company LLC The Series liability company will be formed under the laste of : Texas : . The plan of convection is anached. If the plan of conversion is not consistent, the following assessment must be compared by Instead of attaching the plan of conversion, the limited partnership certifies to the following A signed plan of conversion is on file at the principal place of business of the limited partnership, the converting entity. The address of the principal place of business of the limited partnership is: Dallas A signed plan of conversion will be on file after the conversion at the principal place of husiness of the limited liability company, the converted entity. The address of the principal place of business of the limited liability company is: TX USA 1601 Bryen Street

A copy of the plan of conversion will be firmished on written request without cost by the converting emity before the conversion or by the converted emity after the conversion to any owner or member of the converting or converted emity.

Ports 642

Vol 1427

꿆뚬

	400000	
The converted earlity is a Tuxes limited Hability company. Texas limited liability company is estached to this certificate.	The certificate of form	sation of the or exhibit to the
19678 Married beautif doublent in arrivant in any commen	10	On other has not

R. [7] This document becomes effective at a later date, which is not more than sinety (90) days from the date of signing. The delayed effective date is:

8:30 a.m. Central Time on October 9; 2007.

C. This document takes effect upon the occurrace of the fature event or flee, other then the passage of time. The 90<sup>th</sup> day after the date of signing in:

The following event or fact will cause the document to take effect in the manner described below:

The undersigned signs this document subject to the penalties imposed by law for the submission of a maintaily false or freedulant instrument.

Date: October 8 . 2007

Pg 287 ж

١

VOL. 1975 PAGE 239

in the Office of the Secretary of State of Texas OCT 08 2007

## OF LUMINANT GENERATION COMPANY LLC CORPORTIONS SECTION

- (1) The name of the filing entity being formed is Luminant Generation Company LLC (the "Company").
- (2) The Company will be a Toxas limited liability company.
- (3) The purpose for which the Company is formed is for the transaction of any and all lawful purpose for which a limited liability company may be organized under the Texas Business Organizations
- (4) The period of duration of the Company is perpential, or until the earlier dissolution of the Company in accordance with the provisions of the Company's Hashed Hability company agreement.
- (3) The address of the Company's loking registered office is 350 N. St. Pant Street, Soine 2900, Dalles, These 75201. The remain of the Company's initial registered agent at such address is CT Composition System.
- (6) The Company will be managed by managers. The names and addresses of the initial sumagers are as follows: David A. Campbell, 1601 Bryon Street, Dallas, Texas 75201, M.S. Graess, 1601 Bryon Street, Dallas, Texas 75201 and C. John Wilder, 1601 Bryon Street, Dallas, Texas 75201.
- (7) The Company is being thread under a plan of convenien. The conventing earley (the "Conventing Earley") is TXU Generation Company LP, a Texas limited permeable. The Conventing Barley was formed in the Sinic of Taxas on November 6, 2001. The address of the Conventing Earley is 1601 Bryon Street, Dellas, Texas 75201.
- (8) The formation of the Company will be effective at 2:30 a.m. Central Time on October 9, 2007. Bracostod this Birth day of October 2007.

LUMINANT GENERATION COMPANY LLC

Authorized Person

Step 770 DALLAS VARIALI

COUNTY OF RUSK FILED FOR RECORD STATE OF TEXAS I hereby certify that this instrument was filed on the date and time stamped hereon by me and was duly recorded in the volume and page of the samed records of Rusk County Texas as stamped hereon by me. OFFICIAL PUBLIC RECORDS

Feb 19,2008 12:49P

JOYCE LEWIS, COUNTY CLERK RUSK COUNTY, TEXAS

Feb 19:2008 12:49P

JAKE WHITEY, CONNEAS CLERK

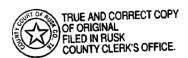
or therible sepur

anninini litter

THE STATE OF TEXAS:
COUNTY OF RUSK: 1, JOYCE ENTS, County Clerk of Busic County.
Texas, do hereby certify that the above and foregoing instrument is an fine and correct copy of the original instrument filed in the biffer on the base of AD COOK at 1 1 1 2 1 o clock.
As the same appears of record in Vol 2019 Page 10 farm Page 11 of the County County Texas.

Given Cander My Hand and Seal of Office this 20 1 day of JOYCE LEWIS, County Clerk of the County Court of Rusk County, Texas

By: Brisage



CLERK'S NOTE ALL OH PARTS OF THE TEXT ON THIS INSTRUMENT WAS NOT CLEARLY LEGIBLE FOR SATISFACTORY RECORDATION

STATE OF TEXAS
I hereby certify that this instrument was filed on the date and time stamped hereon by me and was duly recorded in the volume and page of the named records of PANDLA County, Texas as stamped hereon by me.

OFFICIAL PUBLIC RECORDS

FILED FOR RECORD

MICKEY DORMAN, CO PANDLA COUNTY, TEX

Feb 26,2008 11:35A

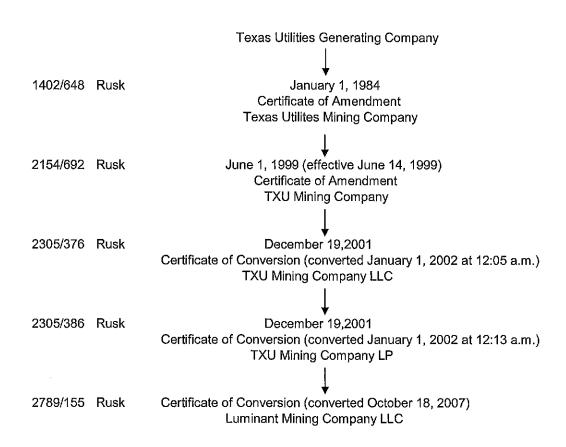
MICKEY DORMAN, COUNTY CLERK PANOLA COUNTY, TEXAS

Feb 26+2008 11:35A

MICKEY DORMAN, COUNTY CLERK PANDLA COUNTY, TEXAS

BY: Cinda Schelhouse, Deputa

## ADDENDUM LUMINANT - TEXAS UTILITIES NAME CHANGE DOCUMENTATION



BLC Corporation is an entity affiliated with TXU Mining Company LP

62928

VOL 1402 PACE 648

#### CERTIFICATE

The undersigned, Peter B. Tinkham, Secretary of Texas Utilities Mining Company, a Texas corporation, hereby certifies that Texas Utilities Generating Company adopted Articles of Amendment to its Restated Articles of Incorporation, effective January 1, 1984, by which it changed its name to Texas Utilities Mining Company. Attached hereto is a Certificate of the Secretary of State of Texas evidencing such fact.

WITNESS my hand and the seal of Texas Utilities Mining Company this 30th day of November , 1984.

A Company of the Comp

Peter B. Tinkham

STATE OF TEXAS

COUNTY OF DALLAS

This instrument was acknowledged before me this 30th day of November, 1984 by Peter B. Tinkham, Secretary of Texas Utilities Mining Company, a Texas corporation, on behalf of said corporation.

lotary Public in and for the State of T

345

1...4

in it



VOL 1402 PAGE 649

# The State of Texas

SECRETARY OF STATE

CERTIFICATE OF AMENDMENT
OF

#### TEXAS UTILITIES MINING COMPANY

(formerly:) TEXAS UTILITIES GENERATING COMPANY
The undersigned, as Secretary of State of the State of Texas, hereby certifies that
the attached Articles of Amendment, duly signed and verified, have been received in
this office and are found to conform to law.

ACCORDINGLY the undersigned, as such Secretary of State, and by virtue of the authority vested in him by law, issues this Certificate and attaches hereto a copy.

Dated January 01 10 84



Secretary of State

FILED in the Office of the Secretary of State of Texas

JAN 1 1984

ARTICLES OF AMENDMENT TO THE RESTATED ARTICLES OF INCORPORATION OF

vo. 1402mm650

TEXAS UTILITIES GENERATING COMPANY

Clerk II S Corporations Section

Pursuant to the provisions of Article 4.04 of the Texas Business Corporation Act, the undersigned corporation adopts the following Articles of Amendment to its Restated Articles of Incorporation:

#### ARTICLE ONE

The name of the corporation is TEXAS UTILITIES GENERATING COMPANY.

#### ARTICLE TWO

The following amendment to the Articles of Incorporation was adopted by written consent of the sole shareholder of the corporation dated December Z 1, 1983:

RESOLVED that Article I of the Restated Articles of Incorporation of the Company be, and it hereby is, amended to provide for a change in the corporate name from Texas Utilities Generating Company to Texas Utilities Mining Company so that such Article shall read as follows: "The name of the Corporation is TEXAS UTILITIES MINING COMPANY".

The amendment alters or changes ARTICLE I of the RESTATED ARTICLES OF INCORPORATION and the full text of such provision is:

#### \*ARTICLE I

The name of the Corporation is TEXAS UTILITIES MINING COMPANY."

ΔÍ,

VOL 1402 PAGE 651

. The number of shares of the corporation outstanding at the time of such adoption was One Hundred Thousand, and the number of shares entitled to vote thereon was One Hundred Thousand.

	vote on said amendment.	der of all the	CLE FOUR  shares outstanding and entitled to  ada consent in writing adopting said
	vote on said amendment.		·
	amendment	dment has signe	ed a consent in writing adopting said
			•
	DATED:		
		December 22,	1983.
		,	TEXAS UTILITIES GENERATING COMPANY
			BY: Mickage 1 122
	•		Michael D. Spence, Praeident
			BY: Peter 3. On Clan
•		• •	Peter B. Tinkham, Secretary
	•	٠	•
:	THE STATE OF TEXA	S )	
(	COUNTY OF DALLAS	<u>,                                    </u>	
1 1 0 6	personally appears President of TEX TINKEAM, who decla COMPANY, executin sworn, acknowledge	certify that of the before me Mi AS UTILITIES ared he is Secret the foregoined that they set forth and of the forth and of the set fort	on this day of December, 1983, ICHAEL D. SPENCE, who declared he is GENERATING COMPANY, and PETER B. retary of TEXAS UTILITIES GENERATING ng document, and being first duly igned the foregoing document in the leclared that the statements therein
ŧ	IN WITNI the day and year b		have hereunto set my hand and seal
			Notary Public in and for the State of Texas
'n	My Commission expi	res:	·
	· ·	,	
- 446	**************************************		
			•
	•		
HE STATE OF ertify that the	foregoing linstrument of w	riting, with its Certi <u>600-</u> , A.D. 19 <u>85</u> ,	ck, County Clerk of the County Court of said county, do hereby discate of Authentication, was filed for record in my office on the at 2:35 o'clock M., in the And on pages 648 - 651
Witness n	my hand and seal of County		y at office in Henderson, Texas, the day and year last above written.
ا مده ا وقد حدا ا			Clerk, County Court, Rusk County Texas.
			By Geggy Coffee Deputy

. . . . .

	·						
	÷				•		
			•				
						·	
	·						
		,					

VOL

PAGE

COUNTY OF DALLAS 2 | 54

692

STATE OF TEXAS

44909

#### AFFIDAVIT OF NAME CHANGE

BEFORE ME, the undersigned authority, on this day personally appeared the undersigned, to me well known, who, after being by me first duly sworn, did depose and say as follows:

- That he is the Land Minerals and Right of Way Manager of TXU Business Services Company, a Texas corporation and a wholly owned subsidiary of Texas Utilities Company, a Texas corporation doing business as TXU Corp.
- 2. That he is duly authorized to make this Affidavit.
- 3. That effective as of June 14, 1999, the name of TU Mining (TUMCO) was changed to TXU Mining Company, as evidenced by the Articles of Amendment filed with the Secretary of State of Texas, a true and correct copy of which is attached to this Affidavit as Exhibit A.
- 4. That TXU Electric Company and Texas Utilities Company are one and the same Texas corporation.

5.	Furth	er the	Affiant	saith	not.

Name: W. Kyle Ray
Title: Attorney in Fact

SUBSCRIBED, ACKNOWLEDGED AND SWORN TO BEFORE ME, on this the 10ff day of Suprember 1999.

Notary Public, State of Texas

My Commission expires:

04/15/03

L. J. ROBINSON NOTARY PUBLIC State of Texas Comm. Exp. 06-15-2003



VOL PAGE 2154 693

## The State of Texas

SECRETARY OF STATE

### CERTIFICATE OF AMENDMENT OF

#### TXU MINING COMPANY FORMERLY TEXAS UTILITIES MINING COMPANY

The undersigned, as Secretary of State of Texas, hereby certifies that the attached Articles of Amendment for the above named entity have been received in this office and are found to conform to law.


ACCORDINGLY the undersigned, as Secretary of State, and by virtue of the authority vested in the Secretary by law, hereby issues this Certificate of Amendment.

Dated:

June 1, 1999

Effective:

June 14, 1999



Elton Bomer Secretary of State VOL PAGE 2154 694

> ARTICLES OF AMENDMENT TO THE ARTICLES OF INCORPORATION OF TEXAS UTILITIES MINING COMPANY

In the Office of the Secretary of State of Texas

JUN 1 1999

Corporations Section

Pursuant to the provisions of Articles 4.04 and 10.03 of the Texas Business Corporation Act, the undersigned corporation adopts the following articles of amendment to its amended and restated articles of incorporation to be effective as set forth herein.

#### ARTICLE ONE

The name of the corporation is Texas Utilities Mining Company.

#### **ARTICLE TWO**

The following amendment to the amended and restated articles of incorporation was adopted by the sole shareholder of the corporation on May 14, 1999. The amended and restated articles of incorporation are amended to change the name of the corporation.

The amendment alters or changes Article I of the amended and restated articles of incorporation and the full text of each provision of Article I is amended to read as follows:

#### "ARTICLE I.

The name of the Corporation is TXU Mining Company."

#### ARTICLE THREE

The number of shares of the corporation outstanding at the time of such adoption was 100,000; and the number entitled to vote thereon was 100,000.

#### ARTICLE FOUR

The holder of all of the shares outstanding and entitled to vote on said amendment has signed a consent in writing pursuant to Article 9.10 adopting said amendment and any written notice required by Article 9.10 has been given.

#### ARTICLE FIVE

This amendment does not necessitate an exchange, reclassification or cancellation of issued shares.

VOL PAGE 2154 695

#### ARTICLE SIX

This amendment does not effect a change in stated capital.

#### ARTICLE SEVEN

The name of the registered agent as PRESENTLY shown in the records of the Texas Secretary of State is Texas Utilities Services Inc. (Office of the Corporate Secretary). The name of the NEW registered agent is TXU Business Services Company (Office of the Corporate Secretary). The address of the registered office will remain the same. This change of registered agent was authorized by the Board of Directors of the Corporation.

#### ARTICLE EIGHT

This amendment shall be effective as of June 14, 1999.

TEXAS UTILITIES MINING COMPANY

John Stephens, Assistant Secretary

L:VCLIENTS\TUCO\002002\Amendmenu\Texas\Art of Amend\_TUMCO .wpd

After recording return to: TU Services, Inc. P.O. Box 966 Henderson, TX 75653 903-836-6531

٠,

VOL PAGE 2154 696

FILED FOR RECORD

99 SEP 15 PHI2: 42

FRANK HUDSON, COUNTY CLK
RUSK COUNTY TO AS

DY JUNE OF THE PROPERTY

STATE OF TEXAS COUNTY OF RUSK
I hereby certify that this instrument was filed on
the date and time etamped hereon by me and was
duly recorded in the volume and page of the named
records of Rusk County, Texas as stamped hereon
by me. OFFICIAL PUBLIC RECORDS

SEP 1 5 1999



FRANK HUDSON, COUNTY CLERK RUSK COUNTY, TEXAS

·			·	
	-			
·				

Corporations Section VOL. P.O.Box 13697 Austin, Texas 7872-559 5 PAGE 376



Geoffrey S. Connor Assistant Secretary of State

72272

Office of the Secretary of State

# CERTIFICATE OF CONVERSION OF

TXU Mining Company LLC Filing Number: 800038276

The undersigned, as Secretary of State of Texas, hereby certifies that the attached Articles of Conversion

TXU MINING COMPANY Filing Number: 11277100

Converting it to

TXU Mining Company LLC

have been received in this office and have been found to conform to law. ACCORDINGLY, the undersigned, as Secretary of State, and by virtue of the authority vested in the Secretary by law, hereby issues this Certificate of Conversion.

Dated: 12/19/2001

Effective: 01/01/2002 at 12:05AM



CS Commers

Geoffrey S. Connor Assistant Secretary of State

Come visit us on the internet at http://www.sos.state.tx.us/ FAX(512) 463-5709

TTY7-1-1

PHONE(\$12) 463-5555 Prepared by: Krissie Farmer

,

PAGE

2305

377



SECRETARY OF STATE

CERTIFICATE OF ORGANIZATION OF

> TXU Mining Company LLC FILE NUMBER: \$00038276

The undersigned, as Secretary of State of Texas, hereby certifies that the attached Articles of Organization for the above named company have been received in this office and are found to conform to law.

ACCORDINGLY, the undersigned, as Secretary of State, and by virtue of the authority vested in the Secretary by law, hereby issues this Certificate of Organization.

Issuance of this Certificate of Organization does not authorize the use of a corporate name in this state in violation of the rights of another under the federal Trademark Act of 1946, the Texas trademark law, the Assumed Business or Professional Name Act, or the common law.

Filed:

12/19/2001

Effective:

01/01/2002 at 12:05 AM



Secretary of State

VOL:

PAGE

2305

378

ARTICLES OF CONVERSION Jecretary of State of Toxas OF

TXU MINING COMPANY INTO

DEC 19 2001

TXU MINING COMPANY LLC Corporations Section

Pursuant to the provisions of Article 5.18 of the Texas Business Corporation Act and Article 10.09 of the Texas Limited Liability Company Act, the undersigned converting entity hereby adopts the following Articles of Conversion for the purpose of effecting a conversion in accordance with the provisions of the Texas Business Corporation Act and the Texas Limited Liability Company Act.

- The name of the converting entity is TXU Mining Company, a Texas corporation. · 1.
- A Plan of Conversion was approved and adopted in accordance with the provisions of Article 5.17 of the Texas Business Corporation Act and Article 10.08 of the Texas Limited Liability Company Act providing for the conversion of TXU Mining Company, a corporation incorporated under the Texas Business Corporation Act, to TXU Mining Company LLC, a limited liability company organized under the Texas Limited Liability Company Act.
- An executed Plan of Conversion is on file at the principal place of business of 3, TXU Mining Company at 1601 Bryan Street, Energy Plaza, Dallas, Texas 75201 and, from and after the conversion, an executed Plan of Conversion will be on file at the principal place of business of TXU Mining Company LLC at 1601 Bryan Street, Energy Plaza, Dallas, Texas 75201.
- 4. A copy of the Plan of Conversion will be furnished by TXU Mining Company (prior to the conversion) or by TXU Mining Company LLC (after the conversion) on written request and without cost to any shareholder of TXU Mining Company or any member of TXU Mining Company LLC.
- The approval of the Plan of Conversion was duly authorized by all action required 5. by the laws of the State of Texas and by the constituent documents of TXU Mining Company. The number of outstanding shares of each class or series of stock of TXU Mining Company entitled to vote, with other shares or as a class, on the Plan of Conversion are as follows:

Number of Shares Class or Series Number of Shares Entitled to Vote Outstanding 100,000 100,000 Common

6. The number of shares of TXU Mining Company, not entitled to vote only as a class, voted for and against the Plan of Conversion, respectively, and, if the shares

PAGE

2305

379

N/A

of any class or series are entitled to vote as a class, the number of shares of each such class or series voted for and against the Plan of Conversion, are as follows:

	Total Voted Against	Class or Series	Number of to Vote as C	umber of Shares Emitled Vote as Class or Series	
			Voted For	<u>Voted</u> Against	
100,000	0	Common	NYA		

Common N/A TXU Mining Company LLC will be responsible for the payment of all fees and franchise taxes and will be obligated to pay such fees and franchise taxes if the

7.

same are not timely paid. The Articles of Organization of TXU Mining Company LLC, which is to be 8. created pursuant to the Plan of Conversion, are attached hereto as Exhibit A.

The conversion will become effective on January 1, 2002 at 12:05 A.M. Central 9. Standard Time in accordance with the provisions of Article 10.03 of the Texas Business Corporation Act and Article 9.03 of the Texas Limited Liability Company Act.

VOL .

PAGE

2305

380

Dated: Occember 19, 2001

TXU MINING COMPANY

John A. Stephens, Jr. An Authorized Officer

PAGE

2305

381

#### EXHIBIT A

# ARTICLES OF ORGANIZATION

OF

# TXU MINING COMPANY LLC

### ARTICLE ONE

The name of the limited liability company is TXU Mining Company LLC (the "Company"). The Company is being organized pursuant to a Plan of Conversion.

#### ARTICLE TWO

The Company's existence shall be perpetual unless earlier terminated in accordance with its regulations as adopted and amended from time to time in accordance with the Texas Limited Liability Company Act (the "Regulations").

#### ARTICLE THREE

The purpose for which the Company is organized is the transaction of any lawful business for which limited liability companies may be organized under the laws of the State of Texas.

#### ARTICLE FOUR

The address of the Company's initial registered office in the State of Texas is Energy Plaza, 1601 Bryan Street, Dallas, Texas 75201-3411, and the name of its initial registered agent at such address is TXU Business Services Company (Office of the Corporate Secretary).

#### ARTICLE FIVE

The powers of the Company shall be exercised by or under the authority of, and the business and affairs of the Company shall be managed under the direction of one or more Managers. The number, and the classes and qualifications of Managers shall be fixed from time to time by or in accordance with the Regulations. The names and addresses of the persons who are to serve as initial Managers until the first annual meeting of Members or until their successors are duly elected and qualify are:

VOL.

PAGE

382

Ν	a	ш	e

#### Address

Brian N. Dickie

Energy Plaza 1601 Bryan Street Dallas, Texas 75201

H. Jarrell Gibbs

Energy Plaza 1601 Bryan Street Dallas, Texas 75201

Michael J. McNally

Energy Plaza 1601 Bryan Street Dallas, Texas 75201

Erle Nye

Energy Plaza 1601 Bryan Street Dallas, Texas 75201

Phillip G. Turberville

Energy Plaza 1601 Bryan Street Dallas, Texas 75201

R.A. Wooldridge

Energy Plaza · 1601 Bryan Street Dallas, Texas 75201

#### ARTICLE SIX

The name of the entity that is party to the Plan of Conversion, its address, the form of such entity, the date of incorporation and jurisdiction are as follows:

### Name

#### <u>Address</u>

### Form and Date

TXU Mining Company

**Energy Plaza** 1601 Bryan Street Dallas, Texas 75201-3411 Texas corporation; Incorporated July 7, 1977

#### ARTICLE SEVEN

Except as and to the extent the Regulations specifically provide otherwise, a Member or Manager shall not be liable for the debts, obligations or liabilities of the Company including under a judgment, decree or order of a court. A Manager shall not be personally liable to the Company or any of its Members for any monetary damages for any act or omission in his capacity as a Manager except to the extent otherwise expressly provided by a statute of the State

PAGE

2305

383

of Texas. Any repeal or modification of this Article or the Regulations shall be prospective only, and shall not adversely affect any limitation of the personal liability of a Manager or Member of the Company at the time of the repeal or modification.

#### ARTICLE EIGHT

Cumulative voting by the Members of the Company at any election for Managers is expressly prohibited.

#### ARTICLE NINE

Except as expressly provided in the Regulations, no Member shall by reason of holding a unit or other membership interest in the Company have a preemptive, preferential or other right to subscribe for, purchase or acquire any additional or greater membership interest in the Company (or any security of the Company convertible into or carrying such a right).

#### ARTICLE TEN

Any action required or permitted to be taken at a meeting of Members may be taken without a meeting, without prior notice, and without a vote, if a consent or consents in writing, setting forth the action so taken shall be signed by Members having not less than the minimum number of votes that would be necessary to take such action at a meeting.

#### ARTICLE ELEVEN

The power to adopt, alter, amend or repeal the Regulations of the Company shall be vested in the Managers of the Company, subject to any power expressly vested by the Regulations in the Members to adopt, alter, amend or repeal the Regulations.

#### ARTICLE TWELVE

These Articles of Organization shall become effective at 12:05 A.M. Central Standard Time on January 1, 2002.

VOL PAGE 2305 384

Dated: Datember 19, 2001

TXU MINING COMPANY LLC

John F. Stepheos, Jr. An Authorized Officer

ă ... A

LACLIENTISATUCO/000130/ce/ATXU Mining/Mining Articles of Conversion (to LLC) Dec 17.doc

After recording return to: TXU Business Services, Inc. P.O. Box 966 Henderson, TX 75653

PAGE

2305

FILED FOR DECOMO

385
STATE OF TEXAS
COUNTY OF RUSK
Thereby certify that this instrument was filled on
the date and time stamped hereon by me and was
stuly recorded in the volume and page of the named
acords of Rusk County, Texas as stamped hereon
by me.
OFFICIAL PUBLIC RECORDS

FEB 1 2 2002

1902 PGS) 12 PH 1:51



FRANK HUDSON, COUNTY CLERK RUSK COUNTY, TEXAS

•			
			-
•			
•			
4			
	·		
		•	

Corporations Section P.O.Box 13697 Austin, Texas 787 H-36 9 5 7227 386

Geoffrey S. Connor Assistant Secretary of State

## Office of the Secretary of State

# CERTIFICATE OF CONVERSION OF

TXU Mining Company LP Filing Number: 800038318

The undersigned, as Secretary of State of Texas, hereby certifies that the attached Articles of Conversion

TXU Mining Company LLC Filing Number: 800038276

Converting it to


TXU Mining Company LP

have been received in this office and have been found to conform to law. ACCORDINGLY, the undersigned, as Secretary of State, and by virtue of the authority vested in the Secretary by law, hereby issues this Certificate of Conversion.

Dated: 12/19/2001

Effective: 01/01/2002 at 12:13AM





Geoffrey S. Connor Assistant Secretary of State

Come visit us on the internet at http://www.sos.state.tx.us/ FAX(512) 463-5709

TTY7-1-1

PHONE(512) 463-5555 Prepared by: Krissle Parmer Corporations Section P.O. Box 13697 Austin, Texas 78711-3697



PAGE

3 8 Geoffrey S. Connor Secretary of State

# Office of the Secretary of State

ENTITY:

TXU Mining Company LP

FILE NUMBER:

800038318

DOCUMENT FILED:

Certificate of Limited Partnership

FILED:

12/19/2001

EFFECTIVE: 01/01/2002 at 12:13AM

This letter will acknowledge the receipt and filing of the above referenced document. The relevant statutory provision does not provide for a certificate of filing for this type of document and, therefore, this letter may be used as evidence of filing.

Corporations Section Statutory Filings Division 512-463-5555

Come visit us on the Internet @ http://www.sos.state.tc.us/

(512) 463-5555

FAN (512) 463-5709

TTY (800) 735-2989

;VOL

PAGE

2305

388

ARTICLES OF CONVERSION OF
TXU MINING COMPANY LLC

Secretary of Sizte 5

DEC 19 2001

INTO TXU MINING COMPANY LP

diaron rations Section

Pursuant to the provisions of Article 10.09 of the Texas Limited Liability Company Act and Section 2.15 of the Texas Revised Limited Partnership Act, the undersigned converting entity hereby adopts the following Articles of Conversion for the purpose of effecting a conversion in accordance with the provisions of the Texas Limited Liability Company Act and the Texas Revised Limited Partnership Act.

- The name of the converting entity is TXU Mining Company LLC, a Texas limited liability company.
- 2. A Plan of Conversion was approved and adopted in accordance with the provisions of Article 10.08 of the Texas Limited Liability Company Act and Section 2.15b of the Texas Revised Limited Partnership Act providing for the conversion of TXU Mining Company LLC, a limited liability company organized under the Texas Limited Liability Company Act, to TXU Mining Company LP, a limited partnership organized under the Texas Revised Limited Partnership Act.
- An executed Plan of Conversion is on file at the principal place of business of TXU Mining Company LLC at 1601 Bryan Street, Energy Plaza, Dallas, Texas 75201 and, from and after the conversion, an executed Plan of Conversion will be on file at the principal place of business of TXU Mining Company LP at 1601 Bryan Street, Energy Plaza, Dallas, Texas 75201.
- 4. A copy of the Plan of Conversion will be furnished by TXU Mining Company LLC (prior to the conversion) or by TXU Mining Company LP (after the conversion) on written request and without cost to any member of TXU Mining Company LLC or any partner of TXU Mining Company LP.
- The approval of the Plan of Conversion was duly authorized by all action required by the laws of the State of Texas and by the constituent documents of TXU Mining Company LLC.
- 6. TXU Mining Company LP will be responsible for the payment of all fees and franchise taxes and will be obligated to pay such fees and franchise taxes if the same are not timely paid.
- The Certificate of Limited Partnership of TXU Mining Company LP, which is to be created pursuant to the Plan of Conversion, is attached hereto as <u>Exhibit A</u>.

2305 389

PAGE

8. The conversion will become effective on January 1, 2002 at 12:13 A.M. Central Standard Time in accordance with the provisions of Article 9.03 of the Texas Limited Liability Company Act and Section 2.12 of the Texas Revised Limited Partnership Act.

VOL PAGE 2305 390

Dated: December 19, 2001

TXU MINING COMPANY LLC

VOL PAGE 2305 391

#### EXHIBIT A

## CERTIFICATE OF LIMITED PARTNERSHIP OF TXU MINING COMPANY LP

TXU Mining Management Company LLC, General Partner of TXU Mining Company LP, hereby duly executes this Certificate of Limited Partnership, which is being filed with the Secretary of State in accordance with Section 2.01 and Section 2.15 of the Texas Revised Limited Partnership Act (the "Act").

- The name of the Limited Partnership is TXU Mining Company LP (the "Limited Partnership"). The Limited Partnership is being formed pursuant to a Plan of Conversion.
- 2. The name of the entity that is party to the Plan of Conversion, its address, the form of such entity, the date of incorporation and jurisdiction are as follows:

	- 2 - 2 - 2 - 2 - 2 - 2 - 2 - 2 - 2 - 2		
Name	Address	Form and Date	
TXU Mining Company LLC	Energy Plaza 1601 Bryan Street Dallas, Texas 75201-3411	Texas corporation, incorporated July 7, 1977; converted to a Texas limited liability company January 1, 2002, effective 12:05 a.m.	

- The address of the registered office of the Limited Partnership in the State of
  Texas is Energy Plaza, 1601 Bryan Street, Dallas, Texas 75201-3411 and the
  name of the registered agent for service of process on the Limited Partnership in
  the State of Texas at such address is TXU Business Services Company (Office of
  the Corporate Secretary).
- 4. The address of the principal office of the Limited Partnership in the United States where its partnership records are to be kept or made available under Section 1.07

Energy Plaza 1601 Bryan Street Dallas, Texas 75201

5. The name and the mailing and street address of the principal place of business of the General Partner is as follows: VOL PAGE 2305 392

TXU Mining Management Company LLC Energy Plaza 1601 Bryan Street Dallas, Texas 75201

 This Certificate of Limited Partnership shall become effective at 12:13 A.M. Central Standard Time on January 1, 2002.

V0L

PAGE

2305

393

Dated: December 19 2001

GENERAL PARTNER;

TXU MINING MANAGEMENT COMPANY LLC

By:

John F. Stephens, Jr. An Authorized Officer

A - 3

Cowindows/TEMP/Mining Articles of Conversion (to LP) Dec 17.doc

After recording return to: TXU Business Services, Inc. P.O. Box 966 Henderson, TX 75653 YOL.

PAGE

2305

394 1

FILED FOR RECORD

2002 FEB-12 PH 1:52

CH. SCURTY CLK UNITY, TEXAS

STATE OF TEXAS

I hereby coultry that this instrument was filed on the date and time stamped hereon by me and was tuly recorded in the volume and page of the named acords of Rusk County, Texas as stamped hereon yme.

OFFICIAL PUBLIC RECORDS

FEB 1 2 2002



FRANK HUDSON, COUNTY CLERK RUSK COUNTY, TEXAS

					•
					•
					•
		•			
	•				
				•	
					·
				•	·
	•				
			•		
•					
					•
•		•			
•					

### AFFIDAVIT AND CERTIFICATE OF CONVERSION

STATE OF TEXAS	
COUNTY OF TITUS	

BEFORE ME, the undersigned authority, on this day personally appeared Kevin Kent Attorney-in-Fact for Luminant Mining Company, LLC, a Texas limited liability company, Affiant herein, upon his oath, deposes and says as follows:

THAT TXU Mining Company LP, a Texas limited partnership as shown by the secretary of state file number 800038318 is now converted to a limited liability company. The name of the limited liability company is Luminant Mining Company LLC. THAT the attached Exhibit "A" is a true and correct copy of the Certificate of Conversion of a Limited Partnership Converting to a Limited Liability Company for said Luminant Mining Company LLC, as filed in the office of the Secretary of State of Texas on October 1, 2007.

Executed this 18th day of October, 2007.

		By: Kevin Kent Title: Attorney-in-Fact
THE STATE OF TEXAS	§	
COUNTY OF TITUS	§ §	

SWORN TO AND SUBSCRIBED BEFORE ME, by the said Kevin Kent, Attorney-in-Fact for Luminant Mining Company LLC, a limited liability company, on behalf of said limited liability company and in the capacity stated therein, this the 18 day of October 2007.

Notary Public in and for the State of Texas

My Commission Expires:



# EXHIBIT "A"

Form 642 (Revised 01/06)

Return in duplicate to: Secretary of State P.O. Box 13697 Austin, TX 78711-3697 512 463-5555 PAX: 512 463-5709



This space reserved for office

Certificate of Conversion of a

FILED in the Office of the . Secretary of State of Texas

Limited Partnership Converting to a

OCT 0 1 2007

The name of the converting limited partial manner of the company LP  The jurisdiction of formation of the limited partial date of formation of the limited partial fo	rtnership is:			ions Sectio
TXU Mining Company LP  The jurisdiction of formation of the limited per date of formation of the limited per date of formation of the limited per date.	nited partnership is: _T	exas		
The date of formation of the limited pe		exas		
•	ertnershim is: January l		****************	
The file mucher if our laws to the !	an enter a secondary 1 of	1, 2002	······	
**** **** ****************************	imited partnership by th	e secretary of sta	te is: <u>.80</u>	0038318
No. of the second se	nicoji incesti dina incesti dina			
The limited partnership named above is limited liability company is:	s converting to a limited	l liability compan	y. The n	ame of the
Luminant Mining Company LLC			io.zemisjanjaji	
The limited liability company will be for	ormed under the laws o	f: Texas		***************************************
The plan of conversion is attached.				
If the plan of conversion is Instead of attaching the plan of constatements:	not attached, the following state exercising the limited per	tements must be compl rinership cortifies	eted to the fo	ollowing
A signed plan of conversion is on file at converting entity. The address of the pa				
1601 Bryan Street	Dallas	TX	USA	7201
Street or Mailing Address	City	Sinte	Country	Zlp Code
A signed plan of conversion will be on a the limited liability company, the conve the limited liability company is:				
1601 Bryan Street	Dallas	XT	USA	75201
ireet or Mailing Address	Clay	State	Country	ZIp Code

the converting or converted entity.

Form 642

RECEIVED OCT 0 1 2007

Texas limited liability company is attached	liability company. The certificate of formation of the lot this certificate either as an attachment or exhibit to the exhibit to this certificate of conversion if the plan has not on.
	prince in the Company of the Company
The plan of conversion has been approved the governing documents of the converting	as required by the laws of the jurisdiction of formation and entity.
	philiffling de Sajanis-Copycial)
A. [2] This document becomes effective wi	ien the document is accepted and filed by the secretary of
	a later date, which is not more than ninety (90) days from late is:
C. This document takes effect upon the passage of time. The 90th day after the date	occurrence of the future event or fact, other than the
•	ocument to take effect in the manner described below:
The undersigned signs this document subject materially false or fraudulent instrument.	t to the penalties imposed by law for the submission of a
Date: October 1,2007	Assistant Secretary Signature and title of authorized person on behalf of the converting entity

FILED
In the Office of the
Secretary of State of Texas

OCT 01 2007

# CERTIFICATE OF FORMATION OF LUMINANT MINING COMPANY LLC

Corporations Section

- (i) The name of the filing entity being formed is Luminant Mining Company LLC (the "Company").
- (2) The Company will be a Texas limited liability company.
- (3) The purpose for which the Company is formed is for the transaction of any and all lawful purposes for which a limited liability company may be organized under the Texas Business Organizations Code.
- (4) The period of duration of the Company is perpetual, or until the earlier dissolution of the Company in accordance with the provisions of the Company's limited liability company agreement.
- (5) The address of the Company's initial registered office is 350 N. St. Paul Street, Suite 2900, Dallas, Texas 75201. The name of the Company's initial registered agent at such address is CT Corporation System.
- (6) The Company will be managed by managers. The names and addresses of the initial managers are as follows: David A. Campbell, 1601 Bryan Street, Dallas, Texas 75201 and M. S. Greene, 1601 Bryan Street, Dallas, Texas 75201.
- (7) The Company is being formed under a plan of conversion. The converting entity (the "Converting Entity") is TXU Mining Company LP, a Texas limited partnership. The Converting Entity was formed in the State of Texas on January 1, 2002. The address of the Converting Entity is 1601 Bryan Street, Dallas, Texas 75201.

Executed this St day of October 2007.

LUMINANT MINING COMPANY LLC

Jared S. Richardson

Authorized Person, Astistant Secretary

STATE OF TEXAS

I hereby certify that this instrument was filed on the date and time stamped hereon by me and was duly recorded in the volume and page of the named records of Rusk County, Texas as stamped hereon by me.

OFFICIAL PUBLIC RECORDS

FILED FOR RECORD

Oct 22:2007 12:49P

JOYCE LEWIS, COUNTY CLERK RUSK COUNTY, TEXAS

Oct 22,2007 12:49F

Step 32 DALLAS/342989,2

JDYCE LEWIS: COUNTY CLERK RUSK COUNTY: TEXAS BY O O P DEPUTY