# TEXAS COMMISSION ON ENVIRONMENTAL QUALITY



## NOTICE OF AN APPLICATION FOR A WATER USE PERMIT

#### APPLICATION NO. 13775

Enbridge Ingleside Oil Terminal, LLC seeks a water use permit to divert 500 acre-feet of water per year from a reach on Corpus Christi Bay, San Antonio-Nueces Coastal Basin, for industrial purposes in San Patricio County. More information on the application and how to participate in the permitting process is given below.

**APPLICATION**. Enbridge Ingleside Oil Terminal, LLC, 1450 Lexington Road, Ingleside, Texas 78362, Applicant, has applied to the Texas Commission on Environmental Quality (TCEQ) for a Water Use Permit pursuant to Texas Water Code (TWC) § 11.121 and TCEQ Rules Title 30 Texas Administrative Code (TAC) §§ 295.1, et seq. Published and mailed notice to the water right holders of record in the San Antonio-Nueces Coastal Basin is required pursuant to Title 30 TAC §§ 295.152 and 295.153.

Applicant seeks a water use permit to divert and use not to exceed 500 acre-feet of water per year from a diversion reach on Corpus Christi Bay, San Antonio-Nueces Coastal Basin, at a maximum combined diversion rate of 222.8 cfs (100,000 gpm), for industrial purposes in San Patricio County.

The proposed upstream diversion point is located at Latitude 27.821405° N, Longitude 97.209573° W and the proposed downstream diversion point is located at Latitude 27.820763° N, Longitude 97.203362° W within ZIP code 78362.

The application and fees were received on July 27, 2021. The application was declared administratively complete and accepted for filing with the Office of the Chief Clerk on August 11, 2021. Additional information was received on October 12, and December 2, 2022.

The Executive Director has completed the technical review of the application and prepared a draft permit. The draft permit, if granted, would include special conditions, including, but not limited to, installation of screens at diversion structures. The application, technical memoranda, and Executive Director's draft permit are available for viewing on the TCEQ web page at <a href="https://www.tceq.texas.gov/permitting/water\_rights/wr-permitting/view-wr-pend-apps">https://www.tceq.texas.gov/permitting/water\_rights/wr-permitting/view-wr-pend-apps</a>. Alternatively, you may request a copy of the documents by contacting the TCEQ Office of the Chief Clerk by phone at (512) 239-3300 or by mail at TCEQ OCC, Notice Team (MC-105), P.O. Box 13087, Austin, Texas 78711.

**PUBLIC COMMENT / PUBLIC MEETING.** Written public comments and requests for a public meeting should be submitted to the Office of the Chief Clerk, at the address provided in the information section below, within 30 days of the date of newspaper publication of the notice. A public meeting is intended for the taking of public comment, and is not a contested case hearing. A public meeting will be held if the Executive Director determines that there is a significant degree of public interest in the application.

**CONTESTED CASE HEARING.** The TCEQ may grant a contested case hearing on this application if a written hearing request is filed within 30 days from the date of newspaper publication of this notice. The Executive Director may approve the application unless a written request for a contested case hearing is filed within 30 days after newspaper publication of this notice.

To request a contested case hearing, you must submit the following: (1) your name (or for a group or association, an official representative), mailing address, daytime phone number, and fax number, if any; (2) applicant's name and permit number; (3) the statement "[I/we] request a contested case hearing;" (4) a brief and specific description of how you would be affected by the application in a way not common to the general public; and (5) the location and distance of your property relative to the proposed activity. You may also submit proposed conditions for the requested permit which would satisfy your concerns. Requests for a contested case hearing must be submitted in writing to the Office of the Chief Clerk at the address provided in the information section below.

If a hearing request is filed, the Executive Director will not issue the permit and will forward the application and hearing request to the TCEQ Commissioners for their consideration at a scheduled Commission meeting.

**INFORMATION.** Written hearing requests, public comments or requests for a public meeting should be submitted to the Office of the Chief Clerk, MC 105, TCEQ, P.O. Box 13087, Austin, TX 78711-3087 or electronically at <a href="http://www14.tceq.texas.gov/epic/eComment/">http://www14.tceq.texas.gov/epic/eComment/</a> by entering WRPERM 13775 in the search field. For information concerning the hearing process, please contact the Public Interest Counsel, MC 103, at the same address.

For additional information, individual members of the general public may contact the Public Education Program at 1-800-687-4040. General information regarding the TCEQ can be found at our web site at <a href="www.tceq.texas.gov">www.tceq.texas.gov</a>. Si desea información en Español, puede llamar al 1-800-687-4040 o por el internet al <a href="http://www.tceq.texas.gov">http://www.tceq.texas.gov</a>.

Issued: February 28, 2023

# TEXAS COMMISSION ON ENVIRONMENTAL QUALITY



# WATER USE PERMIT

PERMIT NO. 13775 TYPE § 11.121

Permittee: Enbridge Ingleside Oil Address: 1450 Lexington Road

Terminal, LLC Ingleside, Texas 78362

Filed: August 11, 2021 Granted:

Purpose: Industrial County: San Patricio

Watercourse: Corpus Christi Bay Watershed: San Antonio-Nueces

Coastal Basin

WHEREAS, Enbridge Ingleside Oil Terminal, LLC seeks a water use permit to divert and use not to exceed 500 acre-feet of water per year from a diversion reach on Corpus Christi Bay, San Antonio-Nueces Coastal Basin, at a maximum combined diversion rate of 222.8 cfs (100,000 gpm), for industrial purposes in San Patricio County; and

WHEREAS, the proposed upstream diversion point is located at Latitude 27.821405° N, Longitude 97.209573° W; and

WHEREAS, the proposed downstream diversion point is located at Latitude 27.820763° N, Longitude 97.203362° W; and

WHEREAS, the Texas Commission on Environmental Quality finds that jurisdiction over the application is established; and

WHEREAS, this permit, if granted, is subject to requirements and orders of the South Texas Watermaster; and

WHEREAS, the Executive Director recommends special conditions be included in the permit; and

WHEREAS, the Commission has complied with the requirements of the Texas Water Code and Rules of the Texas Commission on Environmental Quality in issuing this permit;

NOW, THEREFORE, this permit, designated Water Use Permit No. 13775, is issued to Enbridge Ingleside Oil Terminal, LLC subject to the following terms and conditions:

#### 1. USE

Permittee is authorized to divert and use not to exceed 500 acre-feet of water per year from Corpus Christi Bay, San Antonio-Nueces Coastal Basin for industrial purposes in San Patricio County.

#### 2. DIVERSION

- A. Permittee is authorized to divert from a reach on Corpus Christi Bay with the upstream point being at Latitude 27.821405° N, Longitude 97.209573° W and the downstream point being at Latitude 27.820763° N, Longitude 97.203362° W in San Patricio County.
- B. Permittee is authorized to divert at a maximum combined diversion rate of 222.8 cfs (100,000 gpm).

#### TIME PRIORITY

The time priority for the water right is August 11, 2021.

#### 4. CONSERVATION

Permittee shall implement water conservation plans that provide for the utilization of those practices, techniques, and technologies that reduce or maintain the consumption of water, prevent or reduce the loss or waste of water, maintain or improve the efficiency in the use of water, increase the recycling and reuse of water, and prevent the pollution of water, so that a water supply is made available for future or alternative uses. Such plans shall include a requirement that in every water supply contract entered into on or after the effective date of this permit, including any contract extension or renewal, that each successive wholesale customer develop and implement conservation measures. If the customer intends to resell the water, then the contract for resale of the water shall have water conservation requirements so that each successive customer in the resale of the water will be required to implement water conservation measures.

#### 5. SPECIAL CONDITIONS

- A. Permittee shall implement reasonable measures in order to reduce impacts to aquatic resources due to entrainment or impingement. Such measures shall include, but shall not be limited to, the installation of screens at the diversion structure(s).
- B. Permittee shall install and maintain a measuring device which accounts for, within 5% accuracy, the quantity of water diverted from the point(s) authorized above in Paragraph 2. DIVERSION and maintain measurement records.
- C. Permittee shall allow representatives of the South Texas Watermaster reasonable access to the property to inspect the measuring device and records.
- D. Permittee shall contact the South Texas Watermaster prior to diversion of water authorized by this permit.

This permit is issued subject to all superior and senior water rights in the San Antonio-Nueces Coastal Basin.

This permit is subject to the requirements and orders of the South Texas Watermaster.

Permittee agrees to be bound by the terms, conditions and provisions contained herein and such agreement is a condition precedent to the granting of this permit.

All other matters requested in the application which are not specifically granted by this permit are denied.

This permit is issued subject to the Rules of the Texas Commission on Environmental Quality and to the right of continuing supervision of State water resources exercised by the Commission.

For	the	Comn	nission	_

Date Issued:

From: Campbell
To: Sarah Henderson
Cc: Gasparini

**Subject:** RE: Enbridge Ingleside Oil Terminal, LLC WRPERM No. 13775

**Date:** Wednesday, February 22, 2023 12:02:06 PM

Sarah,

Great catching up with you this morning! Per our discussion, Roberto Gasparini will be taking over the public notice portion of the Enbridge Ingleside surface water rights application process. Please send the public notice instructions package to the address below:

Spirit Environmental ATTN: Roberto Gasparini 20465 TX-249 Suite 300 Houston, TX 77070

Let me know if you have any questions.

Thanks!

#### **Chase Campbell**

Project Manager

MOBILE 913-832-4782



#### spiritenv.com

From: Sarah Henderson <sarah.henderson@tceq.texas.gov>

Sent: Wednesday, February 8, 2023 4:23 PM

To: Chase Campbell

Subject: Enbridge Ingleside Oil Terminal, LLC WRPERM No. 13775

Mr. Campbell,

Please find the attached draft public notice, draft permit and related technical memoranda for your review

Any comments or concerns are requested by February 22, 2023.

Feel free to contact me with any questions.

Sincerely,

Sarah

Sarah Henderson Water Rights Permitting Team Water Availability Division Texas Commission on Environmental Quality P.O. Box 13087/MC-160 Austin, TX 78711-3087 (P) 512.239.2535 (F) 512.239.4770 From: Campbell
To: Sarah Henderson

Cc:
Subject: RE: Enbridge Ingleside Oil Terminal, LLC WRPERM No. 13775

**Date:** Thursday, February 16, 2023 11:50:29 AM

Sarah,

We have reviewed the draft public notice and draft permit. We have no comments or concerns and are ready to proceed to the next step. Could you please provide the information on next steps regarding public notice?

Thank you!

# **Chase Campbell**

Project Manager

**MOBILE** 913-832-4782



#### spiritenv.com

**From:** Sarah Henderson <sarah.henderson@tceq.texas.gov>

Sent: Wednesday, February 8, 2023 4:23 PM

To: Chase Campbell

Subject: Enbridge Ingleside Oil Terminal, LLC WRPERM No. 13775

Mr. Campbell,

Please find the attached draft public notice, draft permit and related technical memoranda for your review

Any comments or concerns are requested by February 22, 2023.

Feel free to contact me with any questions.

Sincerely,

Sarah

Sarah Henderson Water Rights Permitting Team Water Availability Division Texas Commission on Environmental Quality P.O. Box 13087/MC-160 Austin, TX 78711-3087 (P) 512.239.2535 (F) 512.239.4770 Jon Niermann, *Chairman*Emily Lindley, *Commissioner*Bobby Janecka, *Commissioner*Erin E. Chancellor, *Interim Executive Director* 



# TEXAS COMMISSION ON ENVIRONMENTAL QUALITY

Protecting Texas by Reducing and Preventing Pollution

February 8, 2023

Mr. Chase Campbell Spirit Environmental, LLC 11136 Lost Maples Trail Austin, TX 78748 VIA E-MAIL

RE: Enbridge Ingleside Oil Terminal, LLC

**WRPERM 13775** 

CN605636521, RN111303897

Application No. 13775 for a Water Use Permit

Texas Water Code § 11.121, Requiring Mailed and Published Notice

Corpus Christi Bay, San Antonio-Nueces Coastal Basin

San Patricio County

Dear Mr. Campbell:

Drafts, subject to revision, of the public notice, proposed Water Use Permit No. 13775 and the related technical memoranda are attached.

Staff is recommending that the referenced application be granted in accordance with the enclosed drafts. Please review the drafts and contact me no later than February 22, 2023 with any comments or questions as the notice will be forwarded to the Office of the Chief Clerk for mailing after that date.

Please note this application requires a 30-day comment period, and once the comment period has closed, proposed Water Use Permit No. 13775 may be issued as drafted given no comments and or hearing requests are received.

If you have questions concerning this application, please contact Sarah Henderson via e-mail at sarah.henderson@tceq.texas.gov or by phone at 512-239-2535.

Sincerely,

Sarah Henderson, Project Manager Water Rights Permitting Team

Sarah Henderson

Water Rights Permitting and Availability Section

Attachments

# TEXAS COMMISSION ON ENVIRONMENTAL QUALITY



## NOTICE OF AN APPLICATION FOR A WATER USE PERMIT

#### APPLICATION NO. 13775

Enbridge Ingleside Oil Terminal, LLC seeks a water use permit to divert 500 acre-feet of water per year from a reach on Corpus Christi Bay, San Antonio-Nueces Coastal Basin, for industrial purposes in San Patricio County. More information on the application and how to participate in the permitting process is given below.

APPLICATION. Enbridge Ingleside Oil Terminal, LLC, 1450 Lexington Road, Ingleside, Texas 78362, Applicant, has applied to the Texas Commission on Environmental Quality (TCEQ) for a Water Use Permit pursuant to Texas Water Code (TWC) § 11.121 and TCEQ Rules Title 30 Texas Administrative Code (TAC) §§ 295.1, et seq. Published and mailed notice to the water right holders of record in the San Antonio-Nueces Coastal Basin is required pursuant to Title 30 TAC §§ 295.152 and 295.153.

Applicant seeks a water use permit to divert and use not to exceed 500 acre-feet of water per year from a diversion reach on Corpus Christi Bay, San Antonio-Nueces Coastal Basin, at a maximum combined diversion rate of 222.8 cfs (100,000 gpm), for industrial purposes in San Patricio County.

The proposed upstream diversion point is located at Latitude 27.821405° N, Longitude 97.209573° W and the proposed downstream diversion point is located at Latitude 27.820763° N, Longitude 97.203362° W within ZIP code 78362.

The application and fees were received on July 27, 2021. The application was declared administratively complete and accepted for filing with the Office of the Chief Clerk on August 11, 2021. Additional information was received on October 12, and December 2, 2022.

The Executive Director has completed the technical review of the application and prepared a draft permit. The draft permit, if granted, would include special conditions, including, but not limited to, installation of screens at diversion structures. The application, technical memoranda, and Executive Director's draft permit are available for viewing on the TCEQ web page at <a href="https://www.tceq.texas.gov/permitting/water\_rights/wr-permitting/view-wr-pend-apps">https://www.tceq.texas.gov/permitting/water\_rights/wr-permitting/view-wr-pend-apps</a>. Alternatively, you may request a copy of the documents by contacting the TCEQ Office of the Chief Clerk by phone at (512) 239-3300 or by mail at TCEQ OCC, Notice Team (MC-105), P.O. Box 13087, Austin, Texas 78711.

PUBLIC COMMENT / PUBLIC MEETING. Written public comments and requests for a public meeting should be submitted to the Office of the Chief Clerk, at the address provided in the information section below, within 30 days of the date of newspaper publication of the notice. A public meeting is intended for the taking of public comment, and is not a contested case

hearing. A public meeting will be held if the Executive Director determines that there is a significant degree of public interest in the application.

CONTESTED CASE HEARING. The TCEQ may grant a contested case hearing on this application if a written hearing request is filed within 30 days from the date of newspaper publication of this notice. The Executive Director may approve the application unless a written request for a contested case hearing is filed within 30 days after newspaper publication of this notice.

To request a contested case hearing, you must submit the following: (1) your name (or for a group or association, an official representative), mailing address, daytime phone number, and fax number, if any; (2) applicant's name and permit number; (3) the statement "[I/we] request a contested case hearing;" (4) a brief and specific description of how you would be affected by the application in a way not common to the general public; and (5) the location and distance of your property relative to the proposed activity. You may also submit proposed conditions for the requested permit which would satisfy your concerns. Requests for a contested case hearing must be submitted in writing to the Office of the Chief Clerk at the address provided in the information section below.

If a hearing request is filed, the Executive Director will not issue the permit and will forward the application and hearing request to the TCEQ Commissioners for their consideration at a scheduled Commission meeting.

INFORMATION. Written hearing requests, public comments or requests for a public meeting should be submitted to the Office of the Chief Clerk, MC 105, TCEQ, P.O. Box 13087, Austin, TX 78711-3087 or electronically at <a href="http://www14.tceq.texas.gov/epic/eComment/">http://www14.tceq.texas.gov/epic/eComment/</a> by entering WRPERM 13775 in the search field. For information concerning the hearing process, please contact the Public Interest Counsel, MC 103, at the same address.

For additional information, individual members of the general public may contact the Public Education Program at 1-800-687-4040. General information regarding the TCEQ can be found at our web site at <a href="www.tceq.texas.gov">www.tceq.texas.gov</a>. Si desea información en Español, puede llamar al 1-800-687-4040 o por el internet al <a href="http://www.tceq.texas.gov">http://www.tceq.texas.gov</a>.

Is		_	_	_	_
10	QI	п	ρ	П	
10	0	u	·	u	

# TEXAS COMMISSION ON ENVIRONMENTAL QUALITY



# WATER USE PERMIT

PERMIT NO. 13775 TYPE § 11.121

Permittee: Enbridge Ingleside Oil Address: 1450 Lexington Road

Terminal, LLC Ingleside, Texas 78362

Filed: August 11, 2021 Granted:

Purpose: Industrial County: San Patricio

Watercourse: Corpus Christi Bay Watershed: San Antonio-Nueces

Coastal Basin

WHEREAS, Enbridge Ingleside Oil Terminal, LLC seeks a water use permit to divert and use not to exceed 500 acre-feet of water per year from a diversion reach on Corpus Christi Bay, San Antonio-Nueces Coastal Basin, at a maximum combined diversion rate of 222.8 cfs (100,000 gpm), for industrial purposes in San Patricio County; and

WHEREAS, the proposed upstream diversion point is located at Latitude 27.821405° N, Longitude 97.209573° W; and

WHEREAS, the proposed downstream diversion point is located at Latitude 27.820763° N, Longitude 97.203362° W; and

WHEREAS, the Texas Commission on Environmental Quality finds that jurisdiction over the application is established; and

WHEREAS, this permit, if granted, is subject to requirements and orders of the South Texas Watermaster; and

WHEREAS, the Executive Director recommends special conditions be included in the permit; and

WHEREAS, the Commission has complied with the requirements of the Texas Water Code and Rules of the Texas Commission on Environmental Quality in issuing this permit;

NOW, THEREFORE, this permit, designated Water Use Permit No. 13775, is issued to Enbridge Ingleside Oil Terminal, LLC subject to the following terms and conditions:

#### 1. USE

Permittee is authorized to divert and use not to exceed 500 acre-feet of water per year from Corpus Christi Bay, San Antonio-Nueces Coastal Basin for industrial purposes in San Patricio County.

#### 2. DIVERSION

- A. Permittee is authorized to divert from a reach on Corpus Christi Bay with the upstream point being at Latitude 27.821405° N, Longitude 97.209573° W and the downstream point being at Latitude 27.820763° N, Longitude 97.203362° W in San Patricio County.
- B. Permittee is authorized to divert at a maximum combined diversion rate of 222.8 cfs (100,000 gpm).

#### TIME PRIORITY

The time priority for the water right is August 11, 2021.

#### 4. CONSERVATION

Permittee shall implement water conservation plans that provide for the utilization of those practices, techniques, and technologies that reduce or maintain the consumption of water, prevent or reduce the loss or waste of water, maintain or improve the efficiency in the use of water, increase the recycling and reuse of water, and prevent the pollution of water, so that a water supply is made available for future or alternative uses. Such plans shall include a requirement that in every water supply contract entered into on or after the effective date of this permit, including any contract extension or renewal, that each successive wholesale customer develop and implement conservation measures. If the customer intends to resell the water, then the contract for resale of the water shall have water conservation requirements so that each successive customer in the resale of the water will be required to implement water conservation measures.

#### 5. SPECIAL CONDITIONS

- A. Permittee shall implement reasonable measures in order to reduce impacts to aquatic resources due to entrainment or impingement. Such measures shall include, but shall not be limited to, the installation of screens at the diversion structure(s).
- B. Permittee shall install and maintain a measuring device which accounts for, within 5% accuracy, the quantity of water diverted from the point(s) authorized above in Paragraph 2. DIVERSION and maintain measurement records.
- C. Permittee shall allow representatives of the South Texas Watermaster reasonable access to the property to inspect the measuring device and records.
- D. Permittee shall contact the South Texas Watermaster prior to diversion of water authorized by this permit.

This permit is issued subject to all superior and senior water rights in the San Antonio-Nueces Coastal Basin.

This permit is subject to the requirements and orders of the South Texas Watermaster.

Permittee agrees to be bound by the terms, conditions and provisions contained herein and such agreement is a condition precedent to the granting of this permit.

All other matters requested in the application which are not specifically granted by this permit are denied.

This permit is issued subject to the Rules of the Texas Commission on Environmental Quality and to the right of continuing supervision of State water resources exercised by the Commission.

For	the	Comn	nission	_

Date Issued:

# Texas Commission on Environmental Quality

#### INTEROFFICE MEMORANDUM

To: Sarah Henderson, Project Manager Date: January 19, 2023

Water Rights Permitting Team

Kathy Alexander, Ph.D., Policy and Technical Analyst

Water Availability Division

TG Trent Gay, Team Leader Surface Water Availability Team

From: Jenny M. Torres, Hydrologist

Surface Water Availability Team

Subject: Enbridge Ingleside Oil Terminal, LLC

> **WRPERM 13775** CN605636521

Corpus Christi Bay, San Antonio-Nueces Costal Basin

San Patricio County

#### WATER AVAILABILITY REVIEW

#### **Application Summary**

Enbridge Ingleside Oil Terminal, LLC (Applicant) seeks a water use permit to divert 500 acre-feet of water per year from a reach on Corpus Christi Bay, San Antonio-Nueces Coastal Basin, at a maximum combined diversion rate of 222.8 cfs (100,000 gpm), for industrial purposes in San Patricio County.

#### **Water Availability Review**

Resource Protection staff did recommend that the application be subject to instream flow requirements. See Resource Protection staff's December 22, 2022.

On February 12, 2014, the TCEQ adopted environmental flow standards for the Nueces River, and Corpus Christi and Baffin Bays (Chapter 298-Environmental Flow Standards for Surface Water, Subchapter F.) The adopted rules include freshwater inflow standards for the Nueces Bay and Delta. This application is located in Corpus Christi Bay which is downstream of the location where the freshwater inflow standards apply. Therefore, this application does not impair freshwater inflows to Nueces Bay and Delta. Regarding water availability, no analysis is needed because the application is located in Corpus Christi Bay where the water is saline.

Enbridge Ingleside Oil Terminal, LLC, WRPERM 13775 Corpus Christi Bay, San Antonio-Nueces Coastal Basin Page 2 of 2

In addition, the application is subject to the requirements and orders of the South Texas Watermaster. The Watermaster actively manages water rights on a daily basis and protects senior water rights in times of shortage.

#### Conclusion

Hydrology Staff can support granting the application as requested.

Note that the application is subject to the requirements and orders of the South Texas Watermaster.

Jenny W Torres

Jenny M Torres, Hydrologist

# **Texas Commission on Environmental Quality**

#### INTEROFFICE MEMORANDUM

Sarah Henderson, Project Manager Date: December 28, 2022 To:

Water Rights Permitting Team

Leslie Patterson, Team Leader Through:

Resource Protection Team

Trent Jennings, Water Conservation Specialist From:

Resource Protection Team

Subject: Enbridge Ingleside Oil Terminal, LLC

> **WRPERM 13775** CN605636521

Corpus Christi Bay, San Antonio-Nueces Coastal Basin

San Patricio County

#### **APPLICATION SUMMARY**

Enbridge Ingleside Oil Terminal, LLC (Applicant) seeks a water use permit to divert 500 acre-feet of water per year from a reach on Corpus Christi Bay, San Antonio-Nueces Coastal Basin, at a maximum combined diversion rate of 222.8 cfs (100,000 gpm), for industrial purposes in San Patricio County.

#### WATER CONSERVATION REVIEW

Pursuant to Title 30 Texas Administrative Code (TAC) §295.9(1), an application requesting to appropriate or to use water for industrial use requires the submittal of a water conservation plan.

The water conservation plan for industrial use was reviewed and found to be administratively complete per 30 TAC §288.3.

#### Requirements for Water Right Application under 30 TAC §288.7

Under 30 TAC §288.7, a water conservation plan submitted with a water right application for a new or additional appropriation of water must include data and information which:

- (1) supports the applicant's proposed use of water with consideration of the water conservation goals of the water conservation plan;
- (2) evaluates conservation as an alternative to the proposed appropriation; and
- (3) evaluates any other feasible alternative to new water development including, but not limited to, waste prevention, recycling and reuse, water transfer and marketing, regionalization, and optimum water management practices and procedures.

#### Consideration of Water Conservation Goals

Applicant stated the requested water will be used for firefighting and testing the firewater pump system for mechanical integrity and leaks. The target for water use efficiency is 98 percent of water will not be consumed and therefore returned as flow, with an estimated loss of 2 percent due to evaporation. Water diverted but not consumed shall be discharged into Corpus Christi Bay. Additionally, Applicant will monitor the pump system for potential leaks and will repair discovered leaks in a timely manner. The target for water savings proposed by limiting water use and fixing leaks is a savings of 5 percent for a five-year goal and 10 percent for a tenyear goal.

#### Conservation as an Alternative to the Proposed Appropriation

Applicant stated that the water will only be used as necessary to support required testing and for emergency use for firefighting should the need occur. Any unused water will be returned to the source so that there will be minimum consumption of water.

#### Feasible Alternatives to New Water Development

Applicant has taken conservation into account through the development of efficient use and reuse practices stated within the Water Conservation Plan. Due to the amount of water needed for emergency firewater pump system testing, no feasible alternatives exist to the proposed appropriation and the requested amount of appropriation is necessary and reasonable to ensure the facility has adequate water for testing and emergency situations.

Based on the information provided in the application and in the industrial water conservation plan, Resource Protection Staff has determined that these goals and strategies are reasonable.

#### **Consistency with State and Regional Water Plans**

The application is consistent with the 2021 Region N Water Plan and the 2022 State Water Plan because there is nothing in the water plans that conflicts with issuing this proposed permit.

#### **RECOMMENDATIONS**

Based on the analysis, Resource Protection staff has evaluated the application and determined that it meets the review requirements.

The following water conservation language should be included in the proposed permit, if granted:

Permittee shall implement water conservation plans that provide for the utilization of those practices, techniques, and technologies that reduce or maintain the consumption of water, prevent or reduce the loss or waste of water, maintain or improve the efficiency in the use of water, increase the recycling and reuse of water, and prevent the pollution of water, so that a water supply is made available

Enbridge Ingleside Oil Terminal, LLC, 13775 Corpus Christi Bay, San Antonio-Nueces Coastal Basin Page 3 of 3

for future or alternative uses. Such plans shall include a requirement that in every water supply contract entered into on or after the effective date of this permit, including any contract extension or renewal, that each successive wholesale customer develop and implement conservation measures. If the customer intends to resell the water, then the contract for resale of the water shall have water conservation requirements so that each successive customer in the resale of the water will be required to implement water conservation measures.

Trent Jennings
Trent Jennings, Water Conservation Specialist

# **Texas Commission on Environmental Quality**

#### INTEROFFICE MEMORANDUM

**To:** Sarah Henderson, Project Manager **Date:** December 22, 2022

Water Rights Permitting Team

Through: Leslie Patterson, Team Leader

**Resource Protection Team** 

**From:** George Gable, Aquatic Scientist

Resource Protection Team

**Subject:** Enbridge Ingleside Oil Terminal, LLC

WRPERM 13775 CN605636521

Corpus Christi Bay, San Antonio-Nueces Coastal Basin

San Patricio County

Environmental reviews of water right applications are conducted in accordance with applicable provisions of the Texas Water Code (TWC) and the administrative rules of the Texas Commission on Environmental Quality (TCEQ). The provisions applicable to environmental reviews can vary according to the type and the location of the authorization requested.

#### **APPLICATION SUMMARY**

Enbridge Ingleside Oil Terminal, LLC (Applicant) seeks a water use permit to divert 500 acre-feet of water per year from a reach on Corpus Christi Bay, San Antonio-Nueces Coastal Basin, at a maximum combined diversion rate of 222.8 cfs (100,000 gpm), for industrial purposes in San Patricio County.

#### **ENVIRONMENTAL ANALYSIS**

On February 12, 2014, the TCEQ adopted environmental flow standards for the Nueces River and Corpus Christi and Baffin Bays (Title 30 Texas Administrative Code (TAC) Chapter 298 Subchapter F). These environmental flow standards are considered adequate to support a sound ecological environment (Title 30 TAC §298.410). This review is conducted in accordance with §11.147(e-3) of the TWC and Title 30 TAC Chapter 298 Subchapter F (Nueces River and Corpus Christi and Baffin Bays). The Applicant's proposed diversion reach is located on Corpus Christi Bay.

Enbridge Ingleside Oil Terminal, LLC, WRPERM 13775 Corpus Christi Bay, San Antonio-Nueces Coastal Basin Page 2 of 2

#### RECOMMENDATIONS

Resource Protection staff recommend the following Special Condition be included in the proposed permit, if granted:

Permittee shall implement reasonable measures in order to reduce impacts to aquatic resources due to entrainment or impingement. Such measures shall include, but shall not be limited to, the installation of screens on any new diversion structure(s).

George M. Gable II	
George Gable, Aquatic Scientist	

From: Campbell
To: Sarah Henderson

**Subject:** RE: Enbridge Ingleside Oil Terminal, LLC WRPERM No. 13775

**Date:** Friday, December 2, 2022 1:54:05 PM

#### Hey Sarah!

So sorry just now getting back to you! I was out of the country for the last couple weeks. That is correct, the legal name changed to Enbridge Ingleside Oil Terminal, LLC. I listened to your voicemail, and I think you are right, we talked about that over the phone a few months ago I believe.

Let me know if you need anything else.

Thanks!

# **Chase Campbell**

Associate Project Manager

**DIRECT** 512-879-3127 | **MOBILE** 913-832-4782



3307 Northland Drive, Suite 215 | Austin, TX 78731 MAIN 512-879-3120 | FAX 281-664-2491 spiritenv.com

From: Sarah Henderson <sarah.henderson@tceq.texas.gov>

**Sent:** Friday, November 18, 2022 11:05 AM

To: Chase Campbell

**Subject:** Enbridge Ingleside Oil Terminal, LLC WRPERM No. 13775

Good morning Chase,

Regarding the referenced water use permit application no. 13775, attached, please confirm the applicants legal name has since changed to Enbridge Ingleside Oil Terminal, LLC as listed in the Texas Secretary of State, attached.

Sincerely,

Sarah

Sarah Henderson Water Rights Permitting Team Water Availability Division Texas Commission on Environmental Quality P.O. Box 13087/MC-160 Austin, TX 78711-3087 (P) 512.239.2535 (F) 512.239.4770 Jon Niermann, *Chairman*Emily Lindley, *Commissioner*Bobby Janecka, *Commissioner*Toby Baker, *Executive Director* 



# TEXAS COMMISSION ON ENVIRONMENTAL QUALITY

Protecting Texas by Reducing and Preventing Pollution

August 11, 2021

Mr. Chase Campbell Spirit Environmental, LLC 3307 Northland Dr., Ste. 215 Austin, Texas 78731 VIA EMAIL

RE: Moda Ingleside Oil Terminal, LLC

WRPERM 13775

CN605636521, RN111303897

Application No. 13775 for a Water Use Permit

Texas Water Code § 11.121, Requiring Mailed and Published Notice

Corpus Christi Bay, San Antonio-Nueces Coastal Basin

San Patricio County

Dear Mr. Campbell:

This acknowledges receipt, on July 27, 2021, of the referenced application and fees in the amount of \$789.10 (Receipt No. M120811, copy attached).

The application was declared administratively complete and filed with the Office of the Chief Clerk on August 11, 2021. Staff will continue processing the application for consideration by the Executive Director.

Please be advised that additional information may be requested during the technical review phase of the application process.

If you have any questions concerning this matter please contact me via email at sarah henderson@tceq.texas.gov or by telephone at (512) 239-2535.

Sincerely,

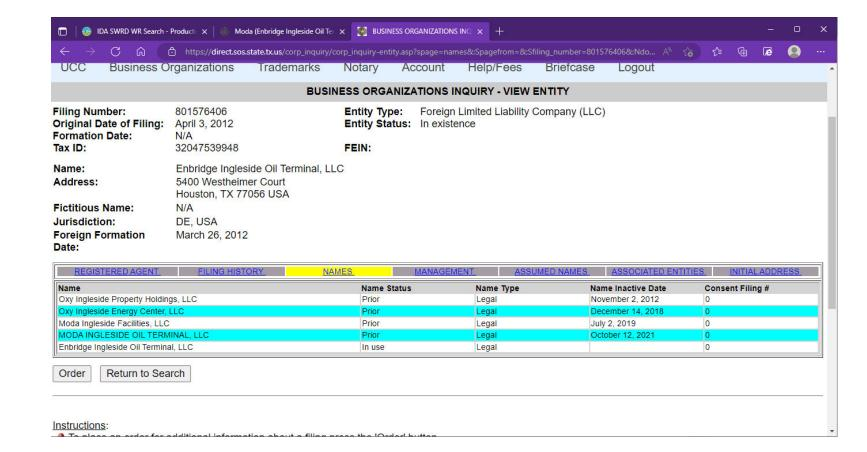
Sarah Henderson, Project Manager

Sarah EHenderson

Water Rights Permitting Team

Water Rights Permitting and Availability Section

Attachment



 From:
 \_Campbell

 To:
 \_Sarah Henderson

 Cc:
 \_Gasparini

**Subject:** RE: Enbridge Ingleside Oil Terminal LLC WRPERM No. 13775

**Date:** Wednesday, October 12, 2022 1:13:22 PM

Hey Sarah,

Long time no chat, I hope all is well! My client (Enbridge) wanted me to check in with you on the status of this application. Do you have any updates?

Also, I will be handling the public notice for them, and I need to update the address I provided in the application. Could you please send any draft permits/public notice information to the following address: 11136 Lost Maples Trl, Austin, TX 78748. We closed our Austin office and are now fully remote.

Thanks!

# **Chase Campbell**

Associate Project Manager

**DIRECT** 512-879-3127 | **MOBILE** 913-832-4782



3307 Northland Drive, Suite 215 | Austin, TX 78731 MAIN 512-879-3120 | FAX 281-664-2491 spiritenv.com

**From:** Sarah Henderson <sarah.henderson@tceq.texas.gov>

**Sent:** Friday, May 6, 2022 6:46 PM

To: Chase Campbell

Subject: Enbridge Ingleside Oil Terminal LLC WRPERM No. 13775

Hi Chase,

Per your voicemail, the referenced water use permit application is still under technical review. I do not have any further updates at this time but feel free to check back in.

Hope you are well.

Sincerely,

Sarah

Sarah Henderson Water Rights Permitting Team Water Availability Division Texas Commission on Environmental Quality P.O. Box 13087/MC-160 Austin, TX 78711-3087 (P) 512.239.2535 (F) 512.239.4770

# **TCEQ Interoffice Memorandum**

TO: Office of the Chief Clerk

Texas Commission on Environmental Quality

THRU: Chris Kozlowski, Team Leader

Water Rights Permitting Team

FROM: Sarah Henderson, Project Manager

Water Rights Permitting Team

DATE: February 24, 2023

SUBJECT: Enbridge Ingleside Oil Terminal, LLC

**WRPERM 13775** 

CN605636521, RN111303897

Application No. 13775 for a Water Use Permit

Texas Water Code § 11.121, Requiring Mailed and Published Notice

Corpus Christi Bay, San Antonio-Nueces Coastal Basin

San Patricio County

This memo is to correct the previous filing memo dated August 11, 2021. The applicants legal name has changed and has been updated in the subject line above.

Sarah Henderson

Sarah Henderson, Project Manager Water Rights Permitting Team

Water Rights Permitting and Availability Section

# **TCEQ Interoffice Memorandum**

TO: Office of the Chief Clerk

Texas Commission on Environmental Quality

THRU: Chris Kozlowski, Team Leader

Water Rights Permitting Team

FROM: Sarah Henderson, Project Manager

Water Rights Permitting Team

DATE: August 11, 2021

SUBJECT: Moda Ingleside Oil Terminal, LLC

**WRPERM 13775** 

CN605636521, RN111303897

Application No. 13775 for a Water Use Permit

Texas Water Code § 11.121, Requiring Mailed and Published Notice

Corpus Christi Bay, San Antonio-Nueces Coastal Basin

San Patricio County

The application and fees were received on July 27, 2021. The application was declared administratively complete and accepted for filing with the Office of the Chief Clerk on August 11, 2021. Published and mailed notice to the water right holders of record in the San Antonio-Nueces Coastal Basin is required pursuant to Title 30 Texas Administrative Code § 295.151.

All fees have been paid and the application is sufficient for filing.

Sarah Henderson, Project Manager

Water Rights Permitting Team

Sarah Henderson

Water Rights Permitting and Availability Section

Jon Niermann, *Chairman*Emily Lindley, *Commissioner*Bobby Janecka, *Commissioner*Toby Baker, *Executive Director* 



# TEXAS COMMISSION ON ENVIRONMENTAL QUALITY

Protecting Texas by Reducing and Preventing Pollution

August 11, 2021

Mr. Chase Campbell Spirit Environmental, LLC 3307 Northland Dr., Ste. 215 Austin, Texas 78731 **VIA EMAIL** 

RE: Moda Ingleside Oil Terminal, LLC

**WRPERM 13775** 

CN605636521, RN111303897

Application No. 13775 for a Water Use Permit

Texas Water Code § 11.121, Requiring Mailed and Published Notice

Corpus Christi Bay, San Antonio-Nueces Coastal Basin

San Patricio County

Dear Mr. Campbell:

This acknowledges receipt, on July 27, 2021, of the referenced application and fees in the amount of \$789.10 (Receipt No. M120811, copy attached).

The application was declared administratively complete and filed with the Office of the Chief Clerk on August 11, 2021. Staff will continue processing the application for consideration by the Executive Director.

Please be advised that additional information may be requested during the technical review phase of the application process.

If you have any questions concerning this matter please contact me via email at sarah.henderson@tceq.texas.gov or by telephone at (512) 239-2535.

Sincerely.

Sarah Henderson, Project Manager

Sarah Henderson

Water Rights Permitting Team

Water Rights Permitting and Availability Section

Attachment

# TCEQ 29-JUL-21 11:58 AM

# TCEQ - A/R RECEIPT REPORT BY ACCOUNT NUMBER

Fee Description	Fee Code Account# Account Name	Ref#1 Ref#2 Paid In By	Check Number Card Auth. User Data	CC Type Tran Code Rec Code	Slip Key Document#	Tran Date	Tran Amount
WTR USE PERMITS	WUP	M120809	38399		BS00087880	29-JUL-21	-\$123.48
J. Schaull	WUP WATER USE PERMITS	ADJ141280	072921	N 	D1803901		7123110
poració	WAIER USE PERMITS	LLOYD GOSSELINK ROCHELLE & TOWNSEND PC	RHDAVIS	CK			
	WUP	M120810	1119		BS00087880	29-JUL-21	-\$100.00
1 0	WUP	ADJ141078	072921	N	D1803901		
K. Brickley	WATER USE PERMITS	MCLARTY, SAM	RHDAVIS	CK			
	WUP	M120811	13668		BS00087880	29-JUL-21	-\$789.10
	WUP	13775	072921	N	D1803901		·
S.Almolusen	WATER USE PERMITS	SPIRIT ENVIRONMENT AL LLC	RHDAVIS	CK			

Total (Fee Code): -\$1,012.58

RECEIVED

JUL 30 2021

Page 6 of 7

Water Availability Division



July 20, 2021

Texas Commission on Environmental Quality Water Availability Division, MC-160 Building F, Ste. 3101 12100 Park 35 Circle Austin, Texas 78753

via email

RE: TCEQ Water Rights Permit Application, Administrative Information Checklist and Technical Information Report Moda Ingleside Oil Terminal, LLC CN605636521 Moda Ingleside Energy Center, RN101225746 San Patricio County, Texas

Water Availability Division:

On behalf of Moda Ingleside Oil Terminal, LLC ("Moda"), Spirit Environmental, LLC ("Spirit"), is submitting the enclosed surface water rights permit application to obtain a new appropriation of State Water in Texas, administrated by the Texas Commission on Environmental Quality ("TCEQ").

The enclosed application includes the Administrative Information Checklist (TCEQ-10214B), the Technical Information Report (TCEQ-10214C), and supplemental documents in support of this application. The application is organized as follows:

#### **Administrative and Technical Documents:**

- Cover letter
- Administrative Information Report
- Technical Information Report:
  - Worksheets 1.0-8.0
- Supplemental Information: Text, Maps, Plot Plans, Photographs, Property Special Warranty Deed, Water Conservation Plan

One (1) original and six (6) copies of the entire application (both forms and all worksheets required) are included with this submittal to the TCEQ Water Availability Division.

OFFICE: 281-664-2490 FAX: 281-664-2491

20465 State Highway 249, Suite 300 Houston, TX 77070

# **Water Availability Division** July 20, 2021 Page 2

If you have any questions or require additor by email at	tional information, please contact me at 913-832-4782
Sincerely,	
Com	Michl Gate Fore

Chase Campbell Project Consultant Spirit Environmental

Michele Foss Senior Project Manager Spirit Environmental

## Enclosures

Mr. Clayton Curtis, Vice President of Regulatory Affairs, Moda Midstream, LLC. Via email: Clayton

# TEXAS COMMISSION ON ENVIRONMENTAL QUALITY

# TCEQ WATER RIGHTS PERMITTING APPLICATION

# ADMINISTRATIVE INFORMATION CHECKLIST

Complete and submit this checklist for each application. See Instructions Page. 5.

APPLICANT(S): Moda Ingleside Oil Terminal, LLC
--

Indicate whether the following items are included in your application by writing either Y (for yes) or N (for no) next to each item (all items are <u>not</u> required for every application).

Y/N		Y/N	1
Υ	_Administrative Information Report	Υ	Worksheet 3.0
N	_Additional Co-Applicant Information	Υ	_Additional W.S 3.0 for each Point
N	_Additional Co-Applicant Signature Pages	Υ	_Recorded Deeds for Diversion Points
Υ	_Written Evidence of Signature Authority	N	_Consent For Diversion Access
Υ	_Technical Information Report	N	Worksheet 4.0
Υ	_ USGS Map (or equivalent)	N	TPDES Permit(s)
Υ	_ Map Showing Project Details	N	_ WWTP Discharge Data
Υ	_Original Photographs	N	_24-hour Pump Test
N	_Water Availability Analysis	N	_ Groundwater Well Permit
Υ	_Worksheet 1.0	N	_ Signed Water Supply Contract
N	_Recorded Deeds for Irrigated Land	N	Worksheet 4.1
N	_Consent For Irrigation Land	N	Worksheet 5.0
N	_Worksheet 1.1	N	Addendum to Worksheet 5.0
N	Addendum to Worksheet 1.1	Υ	Worksheet 6.0
N	_Worksheet 1.2	Υ	Water Conservation Plan(s)
N	_Addendum to Worksheet 1.2	N	_Drought Contingency Plan(s)
N	_Worksheet 2.0	N	_Documentation of Adoption
N	Additional W.S 2.0 for Each Reservoir	N	Worksheet 7.0
N	_Dam Safety Documents	N	Accounting Plan
N	_Notice(s) to Governing Bodies	Υ	Worksheet 8.0
N	_Recorded Deeds for Inundated Land	Υ	_Fees
N	_Consent For Inundation Land		
	Commission Use Only:  posed/Current Water Right Number:  Watermaster area V/	/i·	

# ADMINISTRATIVE INFORMATION REPORT

The following information is required for all new applications and amendments.

\*\*\*Applicants are strongly encouraged to schedule a pre-application meeting with TCEQ Staff to discuss Applicant's needs prior to submitting an application. Call the Water Rights Permitting Team to schedule a meeting at (512) 239-4691.

1. TYPE OF APPLICATION (Instructions, Page. 6)
Indicate, by marking X, next to the following authorizations you are seeking.
XNew Appropriation of State Water
Amendment to a Water Right *
Bed and Banks
*If you are seeking an amendment to an existing water rights authorization, you must be the owner of record of the authorization. If the name of the Applicant in Section 2, does not match the name of the current owner(s) of record for the permit or certificate or if any of th co-owners is not included as an applicant in this amendment request, your application could be returned. If you or a co-applicant are a new owner, but ownership is not reflected in the records of the TCEQ, submit a change of ownership request (Form TCEQ-10204) prior to submitting the application for an amendment. See Instructions page. 6. Please note that an amendment application may be returned, and the Applicant may resubmit once the change ownership is complete.
Please summarize the authorizations or amendments you are seeking in the space below or attach a narrative description entitled "Summary of Request."
See Supplemental Text Section 2.1 "Summary of Request"

# 2. APPLICANT INFORMATION (Instructions, Page. 6)

	Applicant					
	Indicate the number of Applicants/Co-Applicants 1 (Include a copy of this section for each Co-Applicant, if any)					
	What is the Full Legal Name o	What is the Full Legal Name of the individual or entity (applicant) applying for this permit?				
	Moda Ingleside Oil Terminal,	LLC				
(If the Applicant is an entity, the legal name must be spelled exactly as filed with the Tex Secretary of State, County, or in the legal documents forming the entity.)						
	You may search for your CN o	on the TCEQ web	he TCEQ, what is the Customer Nosite at <a href="mailto:n?fuseaction=cust.CustSearch">n?fuseaction=cust.CustSearch</a>	umber (CN)?		
	CN: CN605636521	( leave b	lank if you do not yet have a CN).			
		dividual applica	ersons signing the application? Unnt, the person or persons must suments in 30 TAC § 295.14.			
	First/Last Name: Clayton (	Curtis				
Title: VP of Regulatory Affairs						
	Tr or regulatory 7 th					
	Have you provided writter	n evidence meeti	ng the signatory requirements in On? Yes, see Section 2.2 of text	30 TAC §		
	Have you provided written 295.14, as an attachment	n evidence meeti to this application ag address as rec e USPS website a	On? Yes, see Section 2.2 of text cognized by the US Postal Service t			
	Have you provided written 295.14, as an attachment to What is the applicant's mailin may verify the address on the	n evidence meeti to this application ag address as rec t USPS website a pLookupAction! ergy Cen	On? Yes, see Section 2.2 of text cognized by the US Postal Service t			
	Have you provided written 295.14, as an attachment of What is the applicant's mailin may verify the address on the https://tools.usps.com/go/Zi Name: Moda Ingleside Ene	n evidence meeti to this application ag address as rec t USPS website a pLookupAction! ergy Cen	On? Yes, see Section 2.2 of text cognized by the US Postal Service t			
	Have you provided written 295.14, as an attachment of What is the applicant's mailin may verify the address on the https://tools.usps.com/go/Zi Name: Moda Ingleside Ene Mailing Address: 1450 Lex	n evidence meetito this applications as received uses as received uses as received uses as received uses website as pLookupAction! ergy Centaington Road  State: Texas	on? Yes, see Section 2.2 of text cognized by the US Postal Service of the transfer of the tran			
	Have you provided written 295.14, as an attachment of What is the applicant's mailin may verify the address on the https://tools.usps.com/go/Zi Name: Moda Ingleside Ene Mailing Address: 1450 Lex City: Ingleside	n evidence meeting to this application app	on? Yes, see Section 2.2 of text cognized by the US Postal Service of the transfer of the tran			
	Have you provided written 295.14, as an attachment of the What is the applicant's mailing may verify the address on the https://tools.usps.com/go/Zij  Name: Moda Ingleside Ene Mailing Address: 1450 Lex City: Ingleside  Indicate an X next to the type	n evidence meeting to this application app	Yes, see Section 2.2 of text cognized by the US Postal Service of the transfer			
	Have you provided writter 295.14, as an attachment of the What is the applicant's mailing may verify the address on the https://tools.usps.com/go/Zi_Name: Moda Ingleside Ene Mailing Address: 1450 Lex City: Ingleside  Indicate an X next to the typeIndividual	a evidence meeti to this application ag address as rece to USPS website a pLookupAction! ergy Cen sington Road State: Texas  of Applicant:Sole Proprie	Yes, see Section 2.2 of text cognized by the US Postal Service of the transfer			
	Have you provided writter 295.14, as an attachment of the work of the applicant's mailing may verify the address on the https://tools.usps.com/go/Zi Name: Moda Ingleside Ene Mailing Address: 1450 Lex City: Ingleside  Indicate an X next to the type Individual Partnership	a evidence meeting to this application app	Yes, see Section 2.2 of text cognized by the US Postal Service of the transfer			
	Have you provided writter 295.14, as an attachment of the work of the applicant's mailing may verify the address on the https://tools.usps.com/go/Zi  Name: Moda Ingleside Ene Mailing Address: 1450 Lex City: Ingleside  Indicate an X next to the typeIndividualPartnershipTrust	a evidence meeti to this application ag address as rece e USPS website a pLookupAction! ergy Cen sington Road State: Texas  of Applicant: Sole Proprie X_CorporationEstate	Yes, see Section 2.2 of text cognized by the US Postal Service of the transfer			

# 3. APPLICATION CONTACT INFORMATION (Instructions, Page. 9)

If the TCEQ needs additional information during the review of the application, who should be contacted? Applicant may submit their own contact information if Applicant wishes to be the point of contact.

First and Last Name: Chase Campbell

Title: Project Consultant

Organization Name: Spirit Environmental, LLC Mailing Address: 3307 Northland Dr. Ste 215

City: Austin State: TX ZIP Code: 78731

Phone No.: **512-879-3127** Extension:

Fax No.: E-mail Address:

# 4. WATER RIGHT CONSOLIDATED CONTACT INFORMATION (Instructions, Page. 9)

I/We authorize all future notices be received on my/our behalf at the following:

This section applies only if there are multiple Owners of the same authorization. Unless otherwise requested, Co-Owners will each receive future correspondence from the Commission regarding this water right (after a permit has been issued), such as notices and water use reports. Multiple copies will be sent to the same address if Co-Owners share the same address. Complete this section if there will be multiple owners and all owners agree to let one owner receive correspondence from the Commission. Leave this section blank if you would like all future notices to be sent to the address of each of the applicants listed in section 2 above.

First and Last Name:			
Title:			
Organization Name:			
Mailing Address:			
City:	State:		ZIP Code:
Phone No.:		Extension:	
Fax No.:		E-mail Addre	ess:

### 5. MISCELLANEOUS INFORMATION (Instructions, Page. 9)

- a. The application will not be processed unless all delinquent fees and/or penalties owed to the TCEQ or the Office of the Attorney General on behalf of the TCEQ are paid in accordance with the Delinquent Fee and Penalty Protocol by all applicants/co-applicants. If you need assistance determining whether you owe delinquent penalties or fees, please call the Water Rights Permitting Team at (512) 239-4691, prior to submitting your application.
  - 1. Does Applicant or Co-Applicant owe any fees to the TCEQ? Yes / No No

If **yes**, provide the following information: Account number:

Amount past due:

2. Does Applicant or Co-Applicant owe any penalties to the TCEQ? Yes / No No

If **yes**, please provide the following information:

Enforcement order number:

Amount past due:

b. If the Applicant is a taxable entity (corporation or limited partnership), the Applicant must be in good standing with the Comptroller or the right of the entity to transact business in the State may be forfeited. See Texas Tax Code, Subchapter F. Applicant's may check their status with the Comptroller at https://mycpa.cpa.state.tx.us/coa/

Is the Applicant or Co-Applicant in good standing with the Comptroller? Yes / No Yes

c. The commission will not grant an application for a water right unless the applicant has submitted all Texas Water Development Board (TWDB) surveys of groundwater and surface water use – if required. See TWC §16.012(m) and 30 TAC § 297.41(a)(5).

Applicant has submitted all required TWDB surveys of groundwater and surface water? Yes / No Yes

# 6. SIGNATURE PAGE (Instructions, Page. 11) Applicant: I, C/2/2 Corbs VP at Krsule I-ry Assires (Typed or printed name) (Title) certify under penalty of law that this document and all attachments were prepared under my direction or supervision in accordance with a system designed to assure that qualified personnel properly gather and evaluate the information submitted. Based on my inquiry of the person or persons who manage the system, or those persons directly responsible for gathering the information, the information submitted is, to the best of my knowledge and belief, true, accurate, and complete. I am aware there are significant penalties for submitting false information, including the possibility of fine and imprisonment for knowing violations. I further certify that I am authorized under Title 30 Texas Administrative Code §295.14 to sign and submit this document and I have submitted written evidence of my signature authority. Signature: (Use blue ink)

Subscribed and Sworn to before me by the said

on this day of July , 20 21.

My commission expires on the 4th day of February , 20 22.

Harris County, Texas

CINDY M. GUERRERO MY COMMISSION EXPIRES [SEAL] **FEBRUARY 4, 2022** NOTARY ID: 11147412

If the Application includes Co-Applicants, each Applicant and Co-Applicant must submit an original, separate signature page

# TECHNICAL INFORMATION REPORT WATER RIGHTS PERMITTING

This Report is required for applications for new or amended water rights. Based on the Applicant's responses below, Applicant are directed to submit additional Worksheets (provided herein). A completed Administrative Information Report is also required for each application.

Applicants are strongly encouraged to schedule a pre-application meeting with TCEQ Permitting Staff to discuss Applicant's needs and to confirm information necessary for an application prior to submitting such application. Please call Water Availability Division at (512) 239-4600 to schedule a meeting. Applicant attended a pre-application meeting with TCEQ Staff for this Application? Y /  $N_{----}^{Y}$  (If yes, date: July 8, 2021).

# 1. New or Additional Appropriations of State Water. Texas Water Code (TWC) § 11.121 (Instructions, Page. 12)

**State Water is:** The water of the ordinary flow, underflow, and tides of every flowing river, natural stream, and lake, and of every bay or arm of the Gulf of Mexico, and the storm water, floodwater, and rainwater of every river, natural stream, canyon, ravine, depression, and watershed in the state. TWC § 11.021.

a.	Applicant requests a	new appropriation	(diversion or impoundment)	of State Water? Y / NY
----	----------------------	-------------------	----------------------------	------------------------

b.	Applicant requ	lests an amendment to an existing water right requesting an	increa	se in the
	appropriation	of State Water or an increase of the overall or maximum com	bined	diversion
	rate? $Y / N_N$	(If yes, indicate the Certificate or Permit number:	)	

If Applicant answered yes to (a) or (b) above, does Applicant also wish to be considered for a term permit pursuant to TWC § 11.1381? Y / N  $^{\rm N}$ 

c.	Applicant requ	ests to extend an existing Term authorization or to make the right permanent?
	Y / N N	(If yes, indicate the Term Certificate or Permit number:)

*If Applicant answered yes to (a), (b) or (c), the following worksheets and documents are required:* 

- Worksheet 1.0 Quantity, Purpose, and Place of Use Information Worksheet
- Worksheet 2.0 Impoundment/Dam Information Worksheet (submit one worksheet for each impoundment or reservoir requested in the application)
- Worksheet 3.0 Diversion Point Information Worksheet (submit one worksheet for each diversion point and/or one worksheet for the upstream limit and one worksheet for the downstream limit of each diversion reach requested in the application)
- Worksheet 5.0 Environmental Information Worksheet
- Worksheet 6.0 Water Conservation Information Worksheet
- Worksheet 7.0 Accounting Plan Information Worksheet
- Worksheet 8.0 Calculation of Fees
- Fees calculated on Worksheet 8.0 see instructions Page. 34.
- Maps See instructions Page. 15.
- Photographs See instructions Page. 30.

Additionally, if Applicant wishes to submit an alternate source of water for the project/authorization, see Section 3, Page 3 for Bed and Banks Authorizations (Alternate sources may include groundwater, imported water, contract water or other sources).

Additional Documents and Worksheets may be required (see within).

### 2. Amendments to Water Rights. TWC § 11.122 (Instructions, Page. 12)

This section should be completed if Applicant owns an existing water right and Applicant requests to amend the water right. If Applicant is not currently the Owner of Record in the TCEQ Records, Applicant must submit a Change of Ownership Application (TCEQ-10204) prior to submitting the amendment Application or provide consent from the current owner to make the requested amendment. If the application does not contain consent from the current owner to make the requested amendment, TCEQ will not begin processing the amendment application until the Change of Ownership has been completed and will consider the Received Date for the application to be the date the Change of Ownership is completed. See instructions page. 6.

<b>1</b> 1/-	ater Right (Certificate or Permit) number you	are requesting to amend:
Αŗ	oplicant requests to sever and combine existir rtificates into another Permit or Certificate?	ng water rights from one or more Permits or
L	ist of water rights to sever	Combine into this ONE water right
a.	Applicant requests an amendment to an exist appropriation of State Water (diversion and/	sting water right to increase the amount of the or impoundment)? Y / N
	If yes, application is a new appropriation for Report (PAGE. 1) regarding New or Addition	the increased amount, complete <b>Section 1 of this</b> anal <b>Appropriations of State Water</b> .
b.		authorization to extend the term or make the estricting water right to a term of years)? $\mathbf{Y} / \mathbf{N}$
	If yes, application is a new appropriation for Report (PAGE. 1) regarding New or Addition	the entire amount, complete <b>Section 1 of this onal Appropriations of State Water</b> .
c.	Applicant requests an amendment to change additional purpose or place of use to an exist <i>If yes, submit:</i>	
	<ul> <li>Worksheet 1.0 - Quantity, Purpose, and</li> <li>Worksheet 1.2 - Notice: "Marshall Criter</li> </ul>	
d.	Applicant requests to change: diversion poir <i>If yes, submit:</i>	nt(s); or reach(es); or diversion rate? Y / N
	<ul> <li>Worksheet 3.0 - Diversion Point Inform for each diversion point or one works worksheet for the downstream limit of each Worksheet 5.0 - Environmental Inform points that are not already authorized in</li> </ul>	sheet for the upstream limit and one ach diversion reach)  nation (Required for <u>any</u> new diversion
e.	Applicant requests amendment to add or mo	odify an impoundment, reservoir, or dam? <b>Y</b> / <b>N</b>

If yes, submit: Worksheet 2.0 - Impoundment/Dam Information Worksheet (submit one

worksheet for each impoundment or reservoir)

f.	Other - Applican	t requests to change an	ny provision of an	authorization not n	ıentioned
	above? <b>Y</b> / <b>N</b>	If yes, call the Wa	iter Availability Di	vision at (512) 239-4	1600 to
	discuss.				

Additionally, all amendments require:

- Worksheet 8.0 Calculation of Fees; and Fees calculated see instructions Page. 34
- Maps See instructions Page. 15.
- Additional Documents and Worksheets may be required (see within).

### 3. Bed and Banks. TWC § 11.042 (Instructions, Page 13)

a. Pursuant to contract, Applicant requests authorization to convey, stored or conserved water to the place of use or diversion point of purchaser(s) using the bed and banks of a watercourse? TWC § 11.042(a). Y/N\_\_\_\_\_

If yes, submit a signed copy of the Water Supply Contract pursuant to 30 TAC §§ 295.101 and 297.101. Further, if the underlying Permit or Authorization upon which the Contract is based does not authorize Purchaser's requested Quantity, Purpose or Place of Use, or Purchaser's diversion point(s), then either:

- 1. Purchaser must submit the worksheets required under Section 1 above with the Contract Water identified as an alternate source; or
- 2. Seller must amend its underlying water right under Section 2.
- b. Applicant requests to convey water imported into the state from a source located wholly outside the state using the bed and banks of a watercourse? TWC § 11.042(a-1). Y / N\_\_\_\_

If yes, submit: worksheets 1.0, 2.0, 3.0, 4.0, 5.0, 7.0, 8.0, Maps and fees from the list below.

c. Applicant requests to convey Applicant's own return flows derived from privately owned groundwater using the bed and banks of a watercourse? TWC § 11.042(b). Y / N

*If yes, submit: worksheets 1.0, 2.0, 3.0, 4.0, 5.0, 7.0, 8.0, Maps, and fees from the list below.* 

d. Applicant requests to convey Applicant's own return flows derived from surface water using the bed and banks of a watercourse? TWC § 11.042(c). Y / N\_\_\_

*If yes, submit: worksheets 1.0, 2.0, 3.0, 4.0, 5.0, 6.0, 7.0, 8.0, Maps, and fees from the list below.* 

\*Please note, if Applicant requests the reuse of return flows belonging to others, the Applicant will need to submit the worksheets and documents under Section 1 above, as the application will be treated as a new appropriation subject to termination upon direct or indirect reuse by the return flow discharger/owner.

e. Applicant requests to convey water from any other source, other than (a)-(d) above, using the bed and banks of a watercourse? TWC § 11.042(c). Y/N\_\_\_\_

If yes, submit: worksheets 1.0, 2.0, 3.0, 4.0, 5.0, 7.0, 8.0, Maps, and fees from the list below. Worksheets and information:

- Worksheet 1.0 Quantity, Purpose, and Place of Use Information Worksheet
- Worksheet 2.0 Impoundment/Dam Information Worksheet (submit one worksheet for each impoundment or reservoir owned by the applicant through which water will be conveyed or diverted)
- **Worksheet 3.0 Diversion Point Information Worksheet** (submit one worksheet for the downstream limit of each diversion reach for the proposed conveyances)
- Worksheet 4.0 Discharge Information Worksheet (for each discharge point)

- Worksheet 5.0 Environmental Information Worksheet
- Worksheet 6.0 Water Conservation Information Worksheet
- Worksheet 7.0 Accounting Plan Information Worksheet
- Worksheet 8.0 Calculation of Fees; and Fees calculated see instructions Page. 34
- **Maps** See instructions **Page. 15**.

	<ul> <li>Additional Documents and Worksheets may be required (see within).</li> </ul>
4	General Information, Response Required for all Water Right Applications (Instructions, Page 15)
a.	Provide information describing how this application addresses a water supply need in a manner that is consistent with the state water plan or the applicable approved regional water plan for any area in which the proposed appropriation is located or, in the alternative, describe conditions that warrant a waiver of this requirement ( <i>not required for applications to use groundwater-based return flows</i> ). Include citations or page numbers for the State and Regional Water Plans, if applicable. Provide the information in the space below or submit a supplemental sheet entitled "Addendum Regarding the State and Regional Water Plans":
	See Supplemental Text Section 3.1 "Addendum Regarding the State and Regional Water Plans"
b.	Did the Applicant perform its own Water Availability Analysis? Y / N $\ \ \ \ \ \ \ \ \ \ \ \ \ \ \ \ \ \ \ $
	If the Applicant performed its own Water Availability Analysis, provide electronic copies of any modeling files and reports.
0	December and instruction in children and Manage (Instructions Benefit 15) W (N)

C. Does the application include required Maps? (Instructions Page. 15) Y /  $N_{\perp}^{\gamma}$ 

# WORKSHEET 1.0 Quantity, Purpose and Place of Use

### 1. New Authorizations (Instructions, Page. 16)

Submit the following information regarding quantity, purpose and place of use for requests for new or additional appropriations of State Water or Bed and Banks authorizations:

Quantity (acrefeet) (Include losses for Bed and Banks)	State Water Source (River Basin) or Alternate Source *each alternate source (and new appropriation based on return flows of others) also requires completion of Worksheet 4.0	Purpose(s) of Use	Place(s) of Use  *requests to move state water out of basin also require completion of Worksheet 1.1 Interbasin Transfer
500	San Antonio Nueces River Basin	Industrial Use	San Patricio County
500	Total amount of water (in acre-feet	t) to be used annually (in	iclude losses for Red and

Total amount of water (in acre-feet) to be used annually (*include losses for Bed and Banks applications*)

If the Purpose of Use is Agricultural/Irrigation for any amount of water, provide:

a.	Location Information Regarding the Land	ds to be l	frrigated N/A - No	Lands to be Irrigated
	<ul> <li>i) Applicant proposes to irrigate a total all of or part of a larger tract(s) vapplication and contains a total of</li> </ul>	l of_ which is	acres in any described in a supp _acres in	one year. This acreage i llement attached to thi County, TX
	ii) Location of land to be irrigated:, Abstract No			Original Survey No.

A copy of the deed(s) or other acceptable instrument describing the overall tract(s) with the recording information from the county records must be submitted. Applicant's name must match deeds.

If the Applicant is not currently the sole owner of the lands to be irrigated, Applicant must submit documentation evidencing consent or other documentation supporting Applicant's right to use the land described.

Water Rights for Irrigation may be appurtenant to the land irrigated and convey with the land unless reserved in the conveyance. 30 TAC § 297.81.

### 2. Amendments - Purpose or Place of Use (Instructions, Page. 12)

a. Complete this section for each requested amendment changing, adding, or removing Purpose(s) or Place(s) of Use, complete the following:

Quantity (acrefeet)	Existing Purpose(s) of Use	Proposed Purpose(s) of Use*	Existing Place(s) of Use	Proposed Place(s) of Use**

<sup>\*</sup>If the request is to add additional purpose(s) of use, include the existing and new purposes of use under "Proposed Purpose(s) of Use."

Changes to the purpose of use in the Rio Grande Basin may require conversion. 30 TAC § 303.43.

For any request which adds Agricultural purpose of use or changes the place of use for

	agricultural rights, provide the following locat crigated:	tion information regarding the lands to be
i.	Applicant proposes to irrigate a total of_all of or part of a larger tract(s) which i application and contains a total of_County, TX.	s described in a supplement attached to this

ii. Location of land to be irrigated: In the\_\_\_\_\_\_Original Survey No.\_\_\_\_\_, Abstract No.\_\_\_\_\_.

A copy of the deed(s) describing the overall tract(s) with the recording information from the county records must be submitted. Applicant's name must match deeds. If the Applicant is not currently the sole owner of the lands to be irrigated, Applicant must submit documentation evidencing consent or other legal right for Applicant to use the land described.

Water Rights for Irrigation may be appurtenant to the land irrigated and convey with the land unless reserved in the conveyance. 30 TAC § 297.81.

- c. Submit Worksheet 1.1, Interbasin Transfers, for any request to change the place of use which moves State Water to another river basin.
- d. See Worksheet 1.2, Marshall Criteria, and submit if required.
- e. See Worksheet 6.0, Water Conservation/Drought Contingency, and submit if required.

<sup>\*\*</sup>If the request is to add additional place(s) of use, include the existing and new places of use under "Proposed Place(s) of Use."

# WORKSHEET 1.1 INTERBASIN TRANSFERS, TWC § 11.085

Submit this worksheet for an application for a new or amended water right which requests to transfer State Water from its river basin of origin to use in a different river basin. A river basin is defined and designated by the Texas Water Development Board by rule pursuant to TWC  $\S$  16.051.

Applicant requests to transfer State Water to another river basin within the State? Y / N\_\_\_\_\_

1.	Interbasin Transfer Request (Instructions, Page. 20)
a. Prov	vide the Basin of Origin
b. Prov	vide the quantity of water to be transferred (acre-feet)
c. Prov	vide the Basin(s) and count(y/ies) where use will occur in the space below:

### 2. Exemptions (Instructions, Page. 20), TWC § 11.085(v)

Certain interbasin transfers are exempt from further requirements. Answer the following:

- a. The proposed transfer, which in combination with any existing transfers, totals less than 3,000 acre-feet of water per annum from the same water right. Y/N\_
- b. The proposed transfer is from a basin to an adjoining coastal basin? Y/N\_\_\_\_
- c. The proposed transfer from the part of the geographic area of a county or municipality, or the part of the retail service area of a retail public utility as defined by Section 13.002, that is within the basin of origin for use in that part of the geographic area of the county or municipality, or that contiguous part of the retail service area of the utility, not within the basin of origin? Y/N\_\_
- d. The proposed transfer is for water that is imported from a source located wholly outside the boundaries of Texas, except water that is imported from a source located in the United Mexican States? Y/N\_\_

## 3. Interbasin Transfer Requirements (Instructions, Page. 20)

For each Interbasin Transfer request that is not exempt under any of the exemptions listed above Section 2, provide the following information in a supplemental attachment titled "Addendum to Worksheet 1.1, Interbasin Transfer":

- a. the contract price of the water to be transferred (if applicable) (also include a copy of the contract or adopted rate for contract water);
- b. a statement of each general category of proposed use of the water to be transferred and a detailed description of the proposed uses and users under each category;
- c. the cost of diverting, conveying, distributing, and supplying the water to, and treating the water for, the proposed users (example expert plans and/or reports documents may be provided to show the cost);

- d. describe the need for the water in the basin of origin and in the proposed receiving basin based on the period for which the water supply is requested, but not to exceed 50 years (the need can be identified in the most recently approved regional water plans. The state and regional water plans are available for download at this website:

  (<a href="http://www.twdb.texas.gov/waterplanning/swp/index.asp">http://www.twdb.texas.gov/waterplanning/swp/index.asp</a>);
- e. address the factors identified in the applicable most recently approved regional water plans which address the following:
  - (i) the availability of feasible and practicable alternative supplies in the receiving basin to the water proposed for transfer;
  - (ii) the amount and purposes of use in the receiving basin for which water is needed;
  - (iii) proposed methods and efforts by the receiving basin to avoid waste and implement water conservation and drought contingency measures;
  - (iv) proposed methods and efforts by the receiving basin to put the water proposed for transfer to beneficial use;
  - (v) the projected economic impact that is reasonably expected to occur in each basin as a result of the transfer; and
  - (vi) the projected impacts of the proposed transfer that are reasonably expected to occur on existing water rights, instream uses, water quality, aquatic and riparian habitat, and bays and estuaries that must be assessed under Sections 11.147, 11.150, and 11.152 in each basin (*if applicable*). If the water sought to be transferred is currently authorized to be used under an existing permit, certified filing, or certificate of adjudication, such impacts shall only be considered in relation to that portion of the permit, certified filing, or certificate of adjudication proposed for transfer and shall be based on historical uses of the permit, certified filing, or certificate of adjudication for which amendment is sought;
- f. proposed mitigation or compensation, if any, to the basin of origin by the applicant; and
- g. the continued need to use the water for the purposes authorized under the existing Permit, Certified Filing, or Certificate of Adjudication, if an amendment to an existing water right is sought.

## WORKSHEET 1.2 NOTICE. "THE MARSHALL CRITERIA"

This worksheet assists the Commission in determining notice required for certain **amendments** that do not already have a specific notice requirement in a rule for that type of amendment, and *that do not change the amount of water to be taken or the diversion rate*. The worksheet provides information that Applicant **is required** to submit for such amendments which include changes in use, changes in place of use, or other non-substantive changes in a water right (such as certain amendments to special conditions or changes to off-channel storage). These criteria address whether the proposed amendment will impact other water right holders or the onstream environment beyond and irrespective of the fact that the water right can be used to its full authorized amount.

This worksheet is **not required for Applications in the Rio Grande Basin** requesting changes in the purpose of use, rate of diversion, point of diversion, and place of use for water rights held in and transferred within and between the mainstems of the Lower Rio Grande, Middle Rio Grande, and Amistad Reservoir. See 30 TAC § 303.42.

This worksheet is **not required for amendments which are only changing or adding diversion points, or request only a bed and banks authorization or an IBT authorization.** However, Applicants may wish to submit the Marshall Criteria to ensure that the administrative record includes information supporting each of these criteria

### 1. The "Marshall Criteria" (Instructions, Page. 21)

Submit responses on a supplemental attachment titled "Marshall Criteria" in a manner that conforms to the paragraphs (a) – (g) below:

- a. <u>Administrative Requirements and Fees.</u> Confirm whether application meets the administrative requirements for an amendment to a water use permit pursuant to TWC Chapter 11 and Title 30 Texas Administrative Code (TAC) Chapters 281, 295, and 297. An amendment application should include, but is not limited to, a sworn application, maps, completed conservation plan, fees, etc.
- b. <u>Beneficial Use.</u> Discuss how proposed amendment is a beneficial use of the water as defined in TWC § 11.002 and listed in TWC § 11.023. Identify the specific proposed use of the water (e.g., road construction, hydrostatic testing, etc.) for which the amendment is requested.
- c. <u>Public Welfare</u>. Explain how proposed amendment is not detrimental to the public welfare. Consider any public welfare matters that might be relevant to a decision on the application. Examples could include concerns related to the well-being of humans and the environment.
- d. <u>Groundwater Effects.</u> Discuss effects of proposed amendment on groundwater or groundwater recharge.

- e. <u>State Water Plan.</u> Describe how proposed amendment addresses a water supply need in a manner that is consistent with the state water plan or the applicable approved regional water plan for any area in which the proposed appropriation is located or, in the alternative, describe conditions that warrant a waiver of this requirement. The state and regional water plans are available for download at:

  <a href="http://www.twdb.texas.gov/waterplanning/swp/index.asp">http://www.twdb.texas.gov/waterplanning/swp/index.asp</a>.
- f. <u>Waste Avoidance</u>. Provide evidence that reasonable diligence will be used to avoid waste and achieve water conservation as defined in TWC § 11.002. Examples of evidence could include, but are not limited to, a water conservation plan or, if required, a drought contingency plan, meeting the requirements of 30 TAC Chapter 288.
- g. <u>Impacts on Water Rights or On-stream Environment.</u> Explain how proposed amendment will not impact other water right holders or the on-stream environment beyond and irrespective of the fact that the water right can be used to its full authorized amount.

# WORKSHEET 2.0 Impoundment/Dam Information

This worksheet **is required** for any impoundment, reservoir and/or dam. Submit an additional Worksheet 2.0 for each impoundment or reservoir requested in this application.

If there is more than one structure, the numbering/naming of structures should be consistent throughout the application and on any supplemental documents (e.g. maps).

1	. Storage Information (Instructions, Page. 21)
a.	Official USGS name of reservoir, if applicable:
b.	Provide amount of water (in acre-feet) impounded by structure at normal maximum operating level:
c.	The impoundment is on-channelor off-channel(mark one)
	<ul> <li>i. Applicant has verified on-channel or off-channel determination by contacting Surface Water Availability Team at (512) 239-4600? Y / N</li> <li>ii. If on-channel, will the structure have the ability to pass all State Water inflows that Applicant does not have authorization to impound? Y / N</li> </ul>
d.	Is the impoundment structure already constructed? Y/N
	i. For already constructed <b>on-channel</b> structures:
	1. Date of Construction:
	<ul> <li>2. Was it constructed to be an exempt structure under TWC § 11.142? Y / N</li> <li>a. If Yes, is Applicant requesting to proceed under TWC § 11.143? Y / N</li> <li>b. If No, has the structure been issued a notice of violation by TCEQ? Y / N</li> </ul>
	3. Is it a U.S. Natural Resources Conservation Service (NRCS) (formerly Soil Conservation Service (SCS)) floodwater-retarding structure? Y/N a. If yes, provide the Site No and watershed project name; b. Authorization to close "ports" in the service spillway requested? Y/N
	ii. For <b>any</b> proposed new structures or modifications to structures:
	<ol> <li>Applicant must contact TCEQ Dam Safety Section at (512) 239-0326, prior to submitting an Application. Applicant has contacted the TCEQ Dam Safety Section regarding the submission requirements of 30 TAC, Ch. 299? Y / N Provide the date and the name of the Staff Person</li> </ol>
	<ul> <li>2. As a result of Applicant's consultation with the TCEQ Dam Safety Section, TCEQ has confirmed that:</li> <li>a. No additional dam safety documents required with the Application. Y / N</li> <li>b. Plans (with engineer's seal) for the structure required. Y / N</li> <li>c. Engineer's signed and sealed hazard classification required. Y / N</li> <li>d. Engineer's statement that structure complies with 30 TAC, Ch. 299 Rules required. Y / N</li> </ul>

			body of each county and municipality in which the reservoir, or any part of the reservoir to be constructed, will be located. (30 TAC § 295.42). Applicant must submit a copy of all the notices and certified mailing cards with this Application. Notices and cards are included? Y / N					
	iii.	Ad	ditional information required for	on-channel storage:				
		1.	Surface area (in acres) of on-char level:	nnel reservoir at normal i	maximum operating			
		2.	Based on the Application informarea above the on-channel dam of calculate the drainage area they are Applicant has calculated the drainage area is (If assistance is needed, call the S submitting the application, (512)	or reservoir. If Applican may do so at their optior inage area. <b>Y/N</b> sq. miles. urface Water Availability	t wishes to also n.			
2.	Stru	ıctu	re Location (Instructions,	Page. 23)				
a. On	Water	cours	se (if on-channel) (USGS name):					
			(					
			Original		. Abstract No.			
			County, Texas.					
	subn inun ** If t	nitte date the A	of the deed(s) with the recording d describing the tract(s) that incl d. applicant is not currently the sole built and sole owner of all land	ude the structure and a cowner of the land on w	ll lands to be which the structure is			
	docu	ımen	tation evidencing consent or oth issee the land described.	er documentation suppo	orting Applicant's			
d. A p	oint oi nnel) i	n the s:	centerline of the dam (on-channe	el) or anywhere within the	e impoundment (off-			
	Latit	ude_	^N, Longitude	°W.				
	*Pro plac		Latitude and Longitude coordina	ates in decimal degrees	to at least six decimal			
di.			ne method used to calculate the lo Program):		neld GPS Device, GIS, —			
dii.			nitted which clearly identifies the ito be inundated. See instructions	Impoundment, dam (whe				

3. Applicants **shall** give notice by certified mail to each member of the governing

# WORKSHEET 3.0 DIVERSION POINT (OR DIVERSION REACH) INFORMATION

This worksheet **is required** for each diversion point or diversion reach. Submit one Worksheet 3.0 for **each** diversion point and two Worksheets for **each** diversion reach (one for the upstream limit and one for the downstream limit of each diversion reach).

The numbering of any points or reach limits should be consistent throughout the application and on supplemental documents (e.g. maps).

1.	Divers	sion Information (Instructions, Page. 2	(4)		
a.	. This Worksheet is to add new (select 1 of 3 below):				
	<ol> <li>Diversion Point No.</li> <li>DR-1-1 Upstream Limit of Diversion Reach No.</li> <li>Downstream Limit of Diversion Reach No.</li> </ol>				
b.	o. Maximum Rate of Diversion for <b>this new point</b> cfs (cubic feet per second) or100,000gpm (gallons per minute)				
C.	c. Does this point share a diversion rate with other points? Y / N Y If yes, submit Maximum Combined Rate of Diversion for all points/reaches cfs or 100,000 gpm				
d.	d. For amendments, is Applicant seeking to increase combined diversion rate? Y / N  ** An increase in diversion rate is considered a new appropriation and would require completion of Section 1, New or Additional Appropriation of State Water.				
e.	e. Check $()$ the appropriate box to indicate diversion location and indicate whether the diversion location is existing or proposed):				
	Check one		Write: Existing or Proposed		
		Directly from stream			
		From an on-channel reservoir			
		From a stream to an on-channel reservoir			
	X	Other method (explain fully, use additional sheets if necessary)	Proposed - See Supplemental Text Section 3.6.1		
<ul> <li>f. Based on the Application information provided, Staff will calculate the drainage area above the diversion point (or reach limit). If Applicant wishes to also calculate the drainage area, you may do so at their option.</li> <li>Applicant has calculated the drainage area. Y / N N</li> </ul>					
If yes, the drainage area issq. miles. (If assistance is needed, call the Surface Water Availability Team at (512) 239-4600, prior to submitting application)					

2.	Diversion Location (Instructions, Page 25)
a.	On watercourse (USGS name): Corpus Christi Bay
b.	Zip Code:
c.	Location of point: In the <u>L. Von Zacharias</u> Original Survey No. 1 , Abstract No. 271 , San Patricio County, Texas.
	A copy of the deed(s) with the recording information from the county records must be submitted describing tract(s) that include the diversion structure.  For diversion reaches, the Commission cannot grant an Applicant access to property that the Applicant does not own or have consent or a legal right to access, the Applicant will be required to provide deeds, or consent, or other documents supporting a legal right to use the specific points when specific diversion points within the reach are utilized. Other documents may include, but are not limited to: a recorded easement, a land lease, a contract, or a citation to the Applicant's right to exercise eminent domain to acquire access.
d.	Point is at:  Latitude 27.821405 °N, Longitude -97.209573 °W.  Provide Latitude and Longitude coordinates in decimal degrees to at least six decimal places

- e. Indicate the method used to calculate the location (examples: Handheld GPS Device, GIS, Mapping Program): Google Earth Pro
- f. Map submitted must clearly identify each diversion point and/or reach. See instructions Page. 38.
- g. If the Plan of Diversion is complicated and not readily discernable from looking at the map, attach additional sheets that fully explain the plan of diversion.

See Supplemental Information Section 3.6.1

## WORKSHEET 3.0 DIVERSION POINT (OR DIVERSION REACH) INFORMATION

This worksheet **is required** for each diversion point or diversion reach. Submit one Worksheet 3.0 for **each** diversion point and two Worksheets for **each** diversion reach (one for the upstream limit and one for the downstream limit of each diversion reach).

The numbering of any points or reach limits should be consistent throughout the application and on supplemental documents (e.g. maps).

1.	Divers	sion Information (Instructions, Page. 2	4)		
a.	. This Worksheet is to add new (select 1 of 3 below):				
	2Upst	rsion Point No. ream Limit of Diversion Reach No. nstream Limit of Diversion Reach No.			
b.	. Maximum Rate of Diversion for <b>this new point</b> cfs (cubic feet per second) or100,000gpm (gallons per minute)				
C.	If yes, si	point share a diversion rate with other points? <b>Y</b> / 2 Submit Maximum <b>Combined</b> Rate of Diversion for a Seachescfs or100,000gpm			
d.	1. For amendments, is Applicant seeking to increase combined diversion rate? Y / N  ** An increase in diversion rate is considered a new appropriation and would require completion of Section 1, New or Additional Appropriation of State Water.				
e. Check $()$ the appropriate box to indicate diversion location and indicate whether the diversion location is existing or proposed):					
	Check one		Write: Existing or Proposed		
		Directly from stream			
		From an on-channel reservoir			
		From a stream to an on-channel reservoir			
	X	Other method (explain fully, use additional sheets if necessary)	Proposed - See Supplemental Text Section 3.6.1		
f. Based on the Application information provided, Staff will calculate the drainage area above the diversion point (or reach limit). If Applicant wishes to also calculate the drainage area, you may do so at their option.					
	Applicant l	Applicant has calculated the drainage area. Y / N $_{ m N}$			
	(If assist	ne drainage area issq. miles. tance is needed, call the Surface Water Availability ing application)	Team at (512) 239-4600, prior to		

2.	Diversion Location (Instructions, Page 25)
a.	On watercourse (USGS name): Corpus Christi Bay
b.	Zip Code:
c.	Location of point: In the <u>L. Von Zacharias</u> Original Survey No. 1 , Abstract No. 271 , San Patricio County, Texas.
	A copy of the deed(s) with the recording information from the county records must be submitted describing tract(s) that include the diversion structure.
	For diversion reaches, the Commission cannot grant an Applicant access to property that the Applicant does not own or have consent or a legal right to access, the Applicant will be required to provide deeds, or consent, or other documents supporting a legal right to use the specific points when specific diversion points within the reach are utilized. Other documents may include, but are not limited to: a recorded easement, a land lease, a contract, or a citation to the Applicant's right to exercise eminent domain to acquire access.
d.	Point is at:  Latitude 27.820763 °N, Longitude -97.203362 °W.  Provide Latitude and Longitude coordinates in decimal degrees to at least six decimal places
e.	Indicate the method used to calculate the location (examples: Handheld GPS Device, GIS, Mapping Program): Google Earth Pro
f.	Map submitted must clearly identify each diversion point and/or reach. See instructions Page. 38.
g.	If the Plan of Diversion is complicated and not readily discernable from looking at the map, attach additional sheets that fully explain the plan of diversion.

See Supplemental Information Section 3.6.1

### WORKSHEET 4.0 DISCHARGE INFORMATION

This worksheet required for any requested authorization to discharge water into a State Watercourse for conveyance and later withdrawal or in-place use. Worksheet 4.1 is also required for each Discharge point location requested. **Instructions Page. 26.** *Applicant is responsible for obtaining any separate water quality authorizations which may be required and for insuring compliance with TWC, Chapter 26 or any other applicable law.* 

a.	The purpose of use for the water being discharged will be
b.	Provide the amount of water that will be lost to transportation, evaporation, seepage, channel or other associated carriage losses
	Is the source of the discharged water return flows? Y / NIf yes, provide the following information:
	1. The TPDES Permit Number(s)(attach a copy of the current TPDES permit(s))
	2. Applicant is the owner/holder of each TPDES permit listed above? Y / N
su. ap	EASE NOTE: If Applicant is not the discharger of the return flows, the application should be bmitted under Section 1, New or Additional Appropriation of State Water, as a request for a new propriation of state water. If Applicant is the discharger, then the application should be bmitted under Section 3, Bed and Banks.
	3. Monthly WWTP discharge data for the past 5 years in electronic format. (Attach and label as "Supplement to Worksheet 4.0").
	4. The percentage of return flows from groundwater, surface water?
	5. If any percentage is surface water, provide the base water right number(s)
c.	Is the source of the water being discharged groundwater? Y / N If yes, provide the following information:
	1. Source aquifer(s) from which water will be pumped:
	2. Any 24 hour pump test for the well if one has been conducted. If the well has not been constructed, provide production information for wells in the same aquifer in the area of the application. See <a href="http://www.twdb.texas.gov/groundwater/data/gwdbrpt.asp">http://www.twdb.texas.gov/groundwater/data/gwdbrpt.asp</a> . Additionally, provide well numbers or identifiers
	3. Indicate how the groundwater will be conveyed to the stream or reservoir.
	4. A copy of the groundwater well permit if it is located in a Groundwater Conservation District (GCD) or evidence that a groundwater well permit is not required.
ci.	Is the source of the water being discharged a surface water supply contract? Y / $N_{\_\_}$ If yes, provide the signed contract(s).
cii.	Identify any other source of the water

# WORKSHEET 4.1 DISCHARGE POINT INFORMATION

This worksheet is required for **each** discharge point. Submit one Worksheet 4.1 for each discharge point. If there is more than one discharge point, the numbering of the points should be consistent throughout the application and on any supplemental documents (e.g. maps). **Instructions, Page 27.** 

a.	The amount of water that per year. The discharged compensate for any losse	will be discharg amount should i s.	ed at this point is nclude the amou	s_ nt needed for use	acre-feet and to
b.	Water will be discharged	at this point at a	maximum rate o	ofcfs or_	gpm.
c.	Name of Watercourse as s	shown on Officia	l USGS maps:		
	Zip Code	Or	County, Texas.	•	t
h.	*Provide Latitude and Loplaces Indicate the method used GPS Device, GIS, Mapping	ngitude coording to calculate the	ates in decimal	degrees to at leas	s: Handheld

Map submitted must clearly identify each discharge point. See instructions Page. 15.

### **WORKSHEET 5.0 ENVIRONMENTAL INFORMATION**

#### 1. **Impingement and Entrainment**

This section is required for any new diversion point that is not already authorized. Indicate the measures the applicant will take to avoid impingement and entrainment of aquatic organisms (ex. Screens on any new diversion structure that is not already authorized in a water right). Instructions, Page 29.

This application is for a new appropriation of State water. Moda Ingleside Oil Terminal, LLC will take reasonable measures to avoid impingement and entrainment of aquatic organisms for all new diversion structures. Reasonable measures include, but are not limited to, screens.

#### 2. New Appropriations of Water (Canadian, Red, Sulphur, and Cypress Creek Basins only) and Changes in Diversion Point(s)

This section is required for new appropriations of water in the Canadian, Red, Sulphur, and Cypress Creek Basins and in all basins for requests to change a diversion point. Instructions, Page 30.

Description of the Water Body at each Diversion Point or Dam Location. (Provide an Environmental Information Sheet for each location),

a. Ide	ntify the appropriate description of the water body.	N/A - See Suppleme	ental Text Section 3.8
	□ Stream		
	□ Reservoir		
	Average depth of the entire water body, in feet:		
	☐ Other, specify:		
b. Flo	w characteristics		
	If a stream, was checked above, provide the following. For one of the following that best characterize the area downone).		
	☐ Intermittent – dry for at least one week during most y	rears	
	$\square$ Intermittent with Perennial Pools – enduring pools		
	☐ Perennial – normally flowing		
	Check the method used to characterize the area downstrlocation.	ream of the new div	version
	□ USGS flow records		
TCEQ-1	☐ Historical observation by adjacent landowners 0214C (08/12/2020) Water Rights Permitting Availability Technical Informat	tion Sheet	Page 17 of 23

	☐ Personal observation
	□ Other, specify:
c. V	Waterbody aesthetics
	Check one of the following that best describes the aesthetics of the stream segments affected by the application and the area surrounding those stream segments.   Wilderness: outstanding natural beauty; usually wooded or unpastured area; water clarity exceptional
	□ Natural Area: trees and/or native vegetation common; some development evident (from fields, pastures, dwellings); water clarity discolored
	☐ Common Setting: not offensive; developed but uncluttered; water may be colored or turbid
	$\square$ Offensive: stream does not enhance aesthetics; cluttered; highly developed; dumping areas; water discolored
d. V	Waterbody Recreational Uses
	Are there any known recreational uses of the stream segments affected by the application?
	☐ Primary contact recreation (swimming or direct contact with water)
	☐ Secondary contact recreation (fishing, canoeing, or limited contact with water)
	□ Non-contact recreation
	Submit the following information in a Supplemental Attachment, labeled Addendum to Worksheet 5.0:
	1. Photographs of the stream at the diversion point or dam location. Photographs should be in color and show the proposed point or reservoir and upstream and downstream views of the stream, including riparian vegetation along the banks. Include a description of each photograph and reference the photograph to the majority with the application indicating the location of the photograph and the

- ap submitted with the application indicating the location of the photograph and the direction of the shot.
- 2. If the application includes a proposed reservoir, also include:
  - A brief description of the area that will be inundated by the reservoir. i.
  - ii. If a United States Army Corps of Engineers (USACE) 404 permit is required, provide the project number and USACE project manager.
  - A description of how any impacts to wetland habitat, if any, will be iii. mitigated if the reservoir is greater than 5,000 acre-feet.

### 3. Alternate Sources of Water and/or Bed and Banks Applications

This section is required for applications using an alternate source of water and bed and banks applications in any basins. **Instructions, page 31.** 

- a. For all bed and banks applications:
  - i. Submit an assessment of the adequacy of the quantity and quality of flows remaining after the proposed diversion to meet instream uses and bay and estuary freshwater inflow requirements.
- b. For all alternate source applications:
  - i. If the alternate source is treated return flows, provide the TPDES permit number\_\_\_\_\_
  - ii. If groundwater is the alternate source, or groundwater or other surface water will be discharged into a watercourse provide: Reasonably current water chemistry information including but not limited to the following parameters in the table below. Additional parameters may be requested if there is a specific water quality concern associated with the aquifer from which water is withdrawn. If data for onsite wells are unavailable; historical data collected from similar sized wells drawing water from the same aquifer may be provided. However, onsite data may still be required when it becomes available. Provide the well number or well identifier. Complete the information below for each well and provide the Well Number or identifier.

Parameter	Average Conc.	Max Conc.	No. of	Sample Type	Sample
			Samples		Date/Time
Sulfate, mg/L					
Chloride,					
mg/L					
Total					
Dissolved					
Solids, mg/L					
pH, standard					
units					
Temperature*,					
degrees					
Celsius					

<sup>\*</sup> Temperature must be measured onsite at the time the groundwater sample is collected.

iii.	If groundwater will be used, provide the depth of the well_	and the name
	of the aquifer from which water is withdrawn	

# WORKSHEET 6.0 Water Conservation/Drought Contingency Plans

This form is intended to assist applicants in determining whether a Water Conservation Plan and/or Drought Contingency Plans is required and to specify the requirements for plans. **Instructions, Page 31.** 

The TCEQ has developed guidance and model plans to help applicants prepare plans. Applicants may use the model plan with pertinent information filled in. For assistance submitting a plan call the Resource Protection Team (Water Conservation staff) at 512-239-4600, or e-mail wras@tceq.texas.gov. The model plans can also be downloaded from the TCEQ webpage. Please use the most up-to-date plan documents available on the webpage.

#### 1. Water Conservation Plans

- a. The following applications must include a completed Water Conservation Plan (30 TAC § 295.9) for each use specified in 30 TAC, Chapter 288 (municipal, industrial or mining, agriculture including irrigation, wholesale):
  - 1. Request for a new appropriation or use of State Water.
  - 2. Request to amend water right to increase appropriation of State Water.
  - 3. Request to amend water right to extend a term.
  - 4. Request to amend water right to change a place of use.

    \*does not apply to a request to expand irrigation acreage to adjacent tracts.
  - 5. Request to amend water right to change the purpose of use. \*applicant need only address new uses.
  - 6. Request for bed and banks under TWC § 11.042(c), when the source water is State Water

b. If Applicant is requesting any authorization in section (1)(a) above, indicate each use for

\*including return flows, contract water, or other State Water.

which Applicant is submitting a Water Conservation Plan as an attachment:

1	Municipal Use. See 30 TAC § 288.2. **
2. <u>x</u>	Industrial or Mining Use. See 30 TAC § 288.3.
3	Agricultural Use, including irrigation. See 30 TAC § 288.4.
4	Wholesale Water Suppliers. See 30 TAC § 288.5. **
of the TAC §	oplicant is a water supplier, Applicant must also submit documentation of adoption plan. Documentation may include an ordinance, resolution, or tariff, etc. See 30 § 288.2(a)(1)(J)(i) and 288.5(1)(H). Applicant has submitted such documentation ach water conservation plan? Y / N

c. Water conservation plans submitted with an application must also include data and information which: supports applicant's proposed use with consideration of the plan's water conservation goals; evaluates conservation as an alternative to the proposed

appropriation; and evaluates any other feasible alternative to new water development. See 30 TAC § 288.7. Applicant has included this information in each applicable plan? Y / N  $\underline{\underline{Y}}$  See Supplemental Text Section 3.9.1 and 4.0, Attachment 3

## 2. Drought Contingency Plans

a. A drought contingency plan is also required for the following entities if Applicant is requesting any of the authorizations in section (1) (a) above – indicate each that applies:

\_\_\_\_Municipal Uses by public water suppliers. See 30 TAC § 288.20.
\_\_\_\_Irrigation Use/ Irrigation water suppliers. See 30 TAC § 288.21.
\_\_\_\_Wholesale Water Suppliers. See 30 TAC § 288.22.

b. If Applicant must submit a plan under section 2(a) above, Applicant has also submitted documentation of adoption of drought contingency plan (ordinance, resolution, or tariff, etc. See 30 TAC § 288.30) Y / N\_\_\_

N/A - Drought Contingency Plan not required, see Supplemental Text Section 3.9.2

# WORKSHEET 7.0 ACCOUNTING PLAN INFORMATION WORKSHEET

The following information provides guidance on when an Accounting Plan may be required for certain applications and if so, what information should be provided. An accounting plan can either be very simple such as keeping records of gage flows, discharges, and diversions; or, more complex depending on the requests in the application. Contact the Surface Water Availability Team at 512-239-4600 for information about accounting plan requirements, if any, for your application. **Instructions, Page 34.** 

### 1. Is Accounting Plan Required

Accounting Plans are generally required:

- For applications that request authorization to divert large amounts of water from a single point where multiple diversion rates, priority dates, and water rights can also divert from that point;
- For applications for new major water supply reservoirs;
- For applications that amend a water right where an accounting plan is already required, if the amendment would require changes to the accounting plan;
- For applications with complex environmental flow requirements;
- For applications with an alternate source of water where the water is conveyed and diverted; and
- For reuse applications.

## 2. Accounting Plan Requirements

#### a. A **text file** that includes:

- 1. an introduction explaining the water rights and what they authorize;
- 2. an explanation of the fields in the accounting plan spreadsheet including how they are calculated and the source of the data;
- 3. for accounting plans that include multiple priority dates and authorizations, a section that discusses how water is accounted for by priority date and which water is subject to a priority call by whom; and
- 4. Should provide a summary of all sources of water.

#### b. A **spreadsheet** that includes:

- 1. Basic daily data such as diversions, deliveries, compliance with any instream flow requirements, return flows discharged and diverted and reservoir content;
- 2. Method for accounting for inflows if needed;
- 3. Reporting of all water use from all authorizations, both existing and proposed:
- 4. An accounting for all sources of water;
- 5. An accounting of water by priority date;
- 6. For bed and banks applications, the accounting plan must track the discharged water from the point of delivery to the final point of diversion;
- 7. Accounting for conveyance losses;
- 8. Evaporation losses if the water will be stored in or transported through a reservoir. Include changes in evaporation losses and a method for measuring reservoir content resulting from the discharge of additional water into the reservoir;
- 9. An accounting for spills of other water added to the reservoir; and
- 10. Calculation of the amount of drawdown resulting from diversion by junior rights or diversions of other water discharged into and then stored in the reservoir.

# WORKSHEET 8.0 CALCULATION OF FEES

This worksheet is for calculating required application fees. Applications are not Administratively Complete until all required fees are received. **Instructions, Page. 34** 

#### 1. NEW APPROPRIATION

	Description	Amount (\$)	
	Circle fee correlating to the total amount of water* requested for any new appropriation and/or impoundment. Amount should match total on Worksheet 1, Section 1. Enter corresponding fee under <b>Amount (\$).</b>	\$250.00	
	<u>In Acre-Feet</u>		
Filing Fee	a. Less than 100 \$100.00		
_	b. 100 - 5,000 \$250.00		
	c. 5,001 - 10,000 \$500.00		
	d. 10,001 - 250,000 \$1,000.00		
	e. More than 250,000 \$2,000.00		
Recording Fee		\$25.00	
Agriculture Use Fee	Only for those with an Irrigation Use.  Multiply 50¢ xNumber of acres that will be irrigated with State Water. **	\$0	
	Required for all Use Types, excluding Irrigation Use.	\$500	
Use Fee	Multiply \$1.00 x $\underline{^{500}}$ _Maximum annual diversion of State Water in acrefeet. **	\$500	
Dogwootional Storego	Only for those with Recreational Storage.	\$0	
Recreational Storage Fee	Multiply \$1.00 xacre-feet of in-place Recreational Use State Water to be stored at normal max operating level.	φυ	
	Only for those with Storage, excluding Recreational Storage.	\$0	
Storage Fee	Multiply $50 \ x$ acre-feet of State Water to be stored at normal max operating level.		
Mailed Notice	Cost of mailed notice to all water rights in the basin. Contact Staff to determine the amount (512) 239-4600.	\$14.10	
	TOTAL	\$789.10	

#### 2. AMENDMENT OR SEVER AND COMBINE

	Description		
Filing Foo	Amendment: \$100		
Filing Fee	<b>OR</b> Sever and Combine: \$100 x of water rights to combine		
Recording Fee		\$12.50	
Mailed Notice	Additional notice fee to be determined once application is submitted.		
	TOTAL INCLUDED	\$ O	

#### 3. BED AND BANKS

	Description	Amount (\$)
Filing Fee		\$100.00
Recording Fee		\$12.50
Mailed Notice	Additional notice fee to be determined once application is submitted.	
	TOTAL INCLUDED	\$ 0



# **Surface Water Rights Permit Application – Supplemental Information**

# **Moda Ingleside Energy Center**

San Patricio County, Texas

July 2021

#### PREPARED FOR:

### Moda Ingleside Oil Terminal, LLC

Ingleside, Texas

TCEQ PROJECT: TBD

SPIRIT PROJECT: 21341.00A

FOR SPIRIT ENVIRONMENTAL:

Chase Campbell

Com

Michele Foss

Michl Gater Fors

OFFICE: 281-664-2490 FAX: 281-664-2491

20465 State Highway 249, Suite 300 Houston, TX 77070

spiritenv.com

# **Table of Contents**

1.0	Introdu	uction	. 1–1		
2.0	Administrative Information Checklist2-				
	2.1	Summary of Request	2–1		
	2.2	Applicant Information – Signatory Requirements 30 Texas Administrative Code §295.14	2–1		
3.0	Techn	ical Information Report	. 3–1		
	3.1	Addendum Regarding the State and Regional Water Plans	3–1		
	3.2	Worksheet 1.0: Quantity, Purpose, and Place of Use	3–1		
	3.3	Worksheet 1.1: Interbasin Transfers	3–2		
	3.4	Worksheet 1.2: Notice. "The Marshall Criteria"	3–2		
	3.5	Worksheet 2.0: Impoundment/Dam Information	3–2		
	3.6	Worksheet 3.0: Diversion Point (Or Diversion Reach) Information	3–2		
	3.7	Worksheet 4.0: Discharge Information	3–0		
	3.8	Worksheet 5.0: Environmental Information	3–0		
	3.9	Worksheet 6.0: Water Conservation/Drought Contingency Plans	3–1		
	3.10	Worksheet 7.0: Accounting Plan Information Worksheet	3–2		
	3.11	Worksheet 8.0: Calculation of Fees	3–2		
	3.12	Certificate of Conversion and Property Special Warranty Deeds	3–2		
4.0	Attach	ments	. 4–1		
	Attachment 1 – Maps and Plot Plans				
	Attachment 2 – Photo Log				
	Attac	hment 3 – Water Conservation Plan	4–1		
	Attac	hment 4 – Certificate of Conversion and Property Special Warranty  Deeds	4–1		
	Attac	hment 5 – Corporate Authorization for Duly Authorized Representati	ive4–		

# **List of Tables**

Table 3-1	Summary of Proposed Diversion Reach Locations and
	Diversion Rates

# 1.0 Introduction

Moda Ingleside Oil Terminal, LLC ("Moda") owns and operates the Moda Ingleside Energy Center ("MIEC", "the site") located in San Patricio County, Texas. The site includes two for-hire terminals, one for petroleum products (crude oil, condensate, and fuel oil) and another for liquified petroleum gases ("LPG"). Each terminal receives materials into onsite storage tanks, then loads those materials into ships and barges for further transport.

The purpose of this document is to provide the necessary information to obtain a water use permit from the TCEQ to provide the site with adequate firewater in case of an emergency. Additionally, the water would be used to test the firewater pump systems for mechanical integrity and leaks.

Sections 2.0 through 4.0 of this document contain supporting information for this application. Section 2.0 provides supplemental information in support of the Administrative Information Report (Form: TCEQ-10214B). Section 3.0 provides supplemental information in support of the Technical Information Report (Form: TCEQ-10214C) and its accompanying worksheets. Section 4.0 contains attachments, which includes maps detailing application features (i.e., diversion reach, property boundaries, river basins, water bodies, etc.), photographs of proposed diversion reach, a Water Conservation Plan, and a site property deed.

# 2.0 Administrative Information Checklist

The Administrative Information Checklist is required to be submitted for each application. This section provides supplemental information in support of the Administrative Information Checklist submitted with this application package.

## 2.1 Summary of Request

The Moda Ingleside Energy Center site includes two for-hire terminals that store and load petroleum products and LPG. The facility contains firewater pumps to be used in case of an emergency. As such, Moda is applying for a new appropriation of State Water to provide the site with adequate firewater in case of an emergency and for periodic mechanical integrity and leak testing of the firewater pump systems.

The site will have multiple firewater pumps that will be used to divert a quantity not to exceed 500 Acre-Feet ("AF") of water per year from Corpus Christi Bay located in the San Antonio-Nueces River Basin. The pumps will divert water at a combined maximum flow rate not to exceed 100,000 gallons per minute ("gpm"). Since the use of water will be on an "as needed" basis, usage will fluctuate year over year based on emergency occurrences and mechanical integrity and leak testing requirements. Moda will take every precautionary measure to ensure that emergency situations do not occur; however, Moda wishes to permit the site with enough water in case it is needed for an emergency. Moda must test the firewater pump systems based on manufacturer specifications for mechanical integrity and leaks. As such, the site will need to run the pumps for approximately 30 minutes per week. With this application, Moda is requesting 500 AF per year to ensure sufficient water is permitted to account for testing of pump systems and emergency situations. The site will not be storing water; the appropriated water will be released directly back to Corpus Christi Bay.

Section 3.2 provides further information regarding the quantity, purpose, and place of use of the new appropriation of State Water. Section 3.6 provides detailed information regarding the diversion points.

July 2021

# 2.2 Applicant Information – Signatory Requirements 30 Texas Administrative Code §295.14

Title 30 Texas Administrative Code ("TAC") §295.14 states that if the application is by a corporation, the application shall be signed by a duly authorized official. Written evidence in the form of bylaws, charters, or resolutions which specify the authority of the official to take such action shall be submitted. This application has been signed by Clayton Curtis (Vice President of Regulatory Affairs), a duly authorized official of Moda Ingleside Oil Terminal, LLC; therefore, the signatory requirements of 30 TAC §295.14 have been met.

# 3.0 Technical Information Report

The Technical Information Report is required for applications for new or amended water rights. This section provides supplemental information in support of the Technical Information Report submitted with this application package.

# 3.1 Addendum Regarding the State and Regional Water Plans

The state and regional water plans generally do not address every possible use in individual water rights. This application is consistent with the 2021 Region N Water Plan and the 2017 State Water Plan because the proposed water use in this application (industry/safety) does not conflict with any of the provisions of these Plans.

## 3.2 Worksheet 1.0: Quantity, Purpose, and Place of Use

This worksheet provides information regarding quantity, purpose, and place of use for new or additional appropriations of State Water or Bed and Banks authorizations. As stated in Worksheet 1.0 of the Technical Information Report, Moda is seeking authorization for a new appropriation of State Water in the amount of and not to exceed 500 AF of water per year. The water will be diverted from and returned to Corpus Christi Bay located in the San Antonio-Nueces River Basin. The purpose and place of use for the water is detailed below:

#### **Purpose of Use:**

The new appropriation of State Water requested with this application will be for industrial use. Moda will use the water for the following two (2) reasons, but not limited to:

- Firewater: Water will be used for firefighting in case of an emergency at the site.
- **Firewater pump systems flow tests:** The firewater pump systems will be periodically tested for mechanical integrity and leaks.

#### Place of Use:

The water will be used onsite at the site located in San Patricio County, Texas. A scaled area map and photographs that show the location of the site and proposed diversion reach are provided in Attachments 1 and 2.

#### 3.3 Worksheet 1.1: Interbasin Transfers

Worksheet 1.1 applies to new or amended water rights which request to transfer State Water from its river basin of origin to use in a different river basin. A river basin is defined and designated by the Texas Water Development Board ("TWDB") by rule pursuant to Texas Water Code ("TWC") §16.051. With this application, Moda is not requesting to transfer State Water between river basins; therefore, this worksheet is not required.

### 3.4 Worksheet 1.2: Notice. "The Marshall Criteria"

Worksheet 1.2 is intended to assist the TCEQ in determining notice required for certain amendments to existing water rights permits. This application is for a new appropriation of State Water; therefore, this worksheet is not required.

## 3.5 Worksheet 2.0: Impoundment/Dam Information

Worksheet 2.0 is required for an impoundment, reservoir, and/or dam. With this application, Moda is not intending to use or construct an impoundment or dam; therefore, this worksheet is not required.

# 3.6 Worksheet 3.0: Diversion Point (Or Diversion Reach) Information

Worksheet 3.0 is required for each diversion point or diversion reach requested. Moda is seeking to divert water from one (1) proposed diversion reach. Table 3-1 provides a summary of the proposed diversion reach and diversion rate. The following subsection provides supplemental information in support of Worksheet 3.0 for the proposed diversion reach. According to Worksheet 3.0, TCEQ staff will calculate the drainage area at each diversion reach. Moda will provide any additional information necessary for TCEQ staff to complete the drainage calculations.

Table 3-1 Summary of Proposed Diversion Reach Locations and Diversion Rates

Diversion Point or Reach No.	Diversion Type	Diversion Method	Latitude/Longitude	Watercourse	Maximum Rate of Diversion (gpm)	Plan of Diversion	
DR-1-1 (Upstream)	Diversion Reach 1	Reach 1 Pump(s)	Firewater	27.821405 / -97.209573	Commune Christi Boy	100.000	See Section
DR-1-2 (Downstream)			Pump(s)	27.820763 / -97.203362	Corpus Christi Bay	100,000	3.6.1

#### 3.6.1 Diversion Reach 1: DR-1-1 and DR-1-2

Proposed Diversion Reach 1 will have an upstream boundary located at the southwest corner of the property (DR-1-1) and a downstream boundary located at the southeast corner of the property (DR-1-2). There are currently three (3) proposed mobile pump systems to be located along this diversion reach. However, Moda may add additional pump systems to be placed anywhere along the proposed diversion reach as needed for future expansion. The three (3) proposed mobile pump systems, and any additional pump systems constructed in the future, will divert water at a combined maximum flow rate not to exceed 100,000 gpm. This proposed diversion reach is reflected on the site map located in Section 4.0, Attachment 1.

## 3.7 Worksheet 4.0: Discharge Information

Worksheet 4.0 is required for any requested authorization to discharge water into a State Watercourse for conveyance and later withdrawal or in-place use. Moda is not requesting to authorize discharge into a State Watercourse for conveyance and later withdrawal or in-place use; therefore, this worksheet is not applicable. After use of the requested water appropriation, Moda will release the water directly back to Corpus Christi Bay and will ensure no illicit discharges under the Texas Pollutant Discharge Elimination System ("TPDES") occur at this site.

#### 3.8 Worksheet 5.0: Environmental Information

Worksheet 5.0 is required for new appropriations of water in the Canadian, Red, Sulphur, and Cypress Creek Basins. The worksheet is also required in all basins for requests to change a diversion point, applications using an alternate source of water, and bed and banks applications. Moda is not requesting a new appropriation of water in the aforementioned basins. Additionally, Moda is not requesting to change a diversion point, apply for an alternate source of water, or apply for a bed and banks application; therefore, this worksheet is not required.

Moda will take reasonable measures to avoid impingement and entrainment of aquatic organisms for all new diversion structures. Reasonable measures include, but are not limited to, filter screens.

# 3.9 Worksheet 6.0: Water Conservation/Drought Contingency Plans

Worksheet 6.0 is intended to assist applicants in determining whether a Water Conservation Plan and/or Drought Contingency Plan is required and to specify the requirements for the plans. The following subsections detail the requirements pertaining to Moda.

#### 3.9.1 Water Conservation Plan

A Water Conservation Plan must be completed for a request for a new appropriation or use of State Water.

Part III of the Water Conservation Plan must include information which supports the applicant's proposed use of water with consideration of water conservation goals and evaluates conservation as an alternative to the proposed appropriation. It is the burden of proof of the applicant to demonstrate that no feasible alternative to the proposed appropriation exists. Moda is requesting to divert 500 AF of water, of which, approximately 98% is expected to be returned directly to the water body it was diverted from. Moda has taken conservation into account through development of efficient use and reuse practices stated within the Water Conservation Plan. Due to the amount of water needed for emergency firewater pump system testing, no feasible alternatives exist to the proposed appropriation and the requested amount of appropriation is necessary and reasonable to ensure the facility has adequate water for testing and emergency situations.

A full completed Water Conservation Plan can be found in Section 4.0, Attachment 3 of this application.

## 3.9.2 Drought Contingency Plan

A Drought Contingency Plan is required for entities that are requesting any authorization in section (1)(a) of Worksheet 6.0. Moda is seeking authorization in section (1)(a); however, the requested authorization is for industrial use, which does not fall under the municipal, irrigation, or wholesale categories listed on the Drought Contingency Plan requirements. Therefore, a Drought Contingency Plan is not required for this application.

## 3.10 Worksheet 7.0: Accounting Plan Information Worksheet

Accounting Plans are generally required for applications that request authorization to divert large amounts of water from a single point where multiple diversion rates, priority dates, and water rights can also divert from that point. With this application, Moda is requesting 500 AF per year and will be diverting the water from Corpus Christ Bay; therefore, this project does not require an Accounting Plan.

#### 3.11 Worksheet 8.0: Calculation of Fees

Worksheet 8.0 is used for calculating required application fees. Below is a list of the applicable application fees for this requested authorization:

• Filing Fee: \$250.00

Recording Fee: \$25.00

Use Fee: \$500.00 (\$1.00 x 500 AF requested)

Mailed Notice: \$14.10

Total: \$789.10

The requested appropriation of State Water will not be used for irrigation and will not be stored onsite; therefore, the Agriculture Use Fee, Storage Fee, and Recreational Storage Fee are not included in the calculation of fees above.

# 3.12 Certificate of Conversion and Property Special Warranty Deeds

The title ownership of all tracts of land for the facility in this proposed application are held by Moda Ingleside Oil Terminal, LLC. A copy of the Declaration of Name Change from when the property was purchased from "Oxy Ingleside Energy Center, LLC" can be found in Section 4.0, Attachment 4. Additionally, the Property Special Warranty Deeds for all tracts of land can also be found in Section 4.0, Attachment 4. No letter of consent for use of land is necessary with this application since all tracts of land are owned by the applicant.

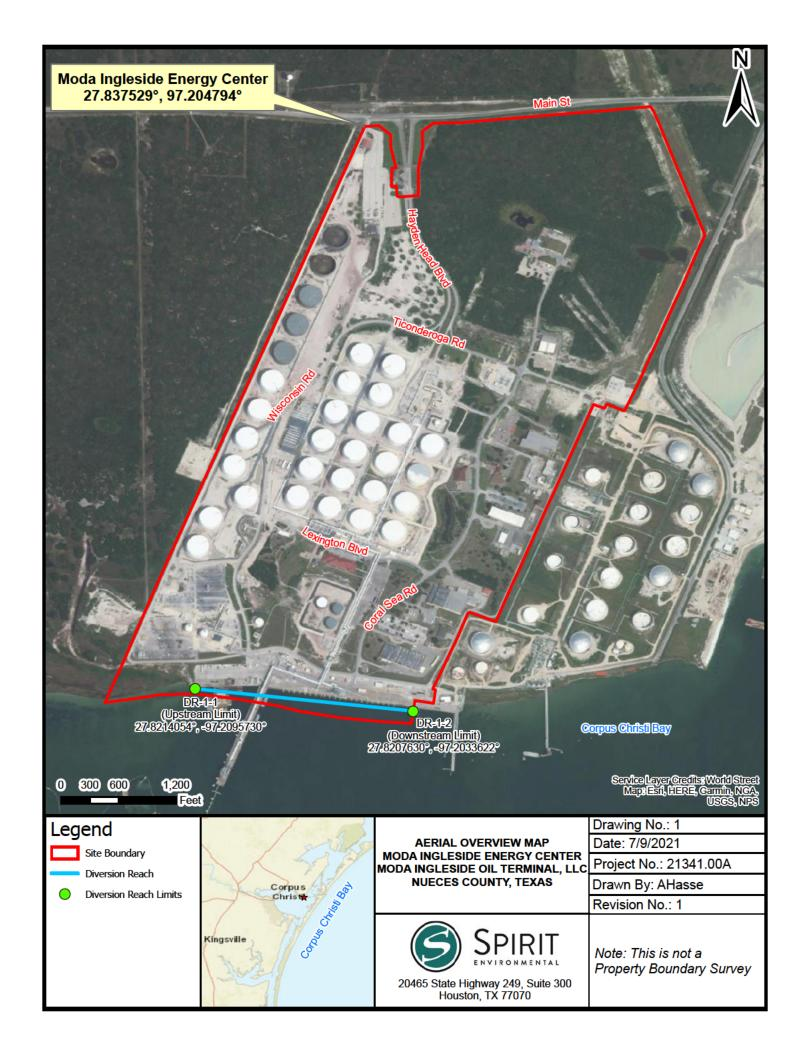
# 4.0 Attachments

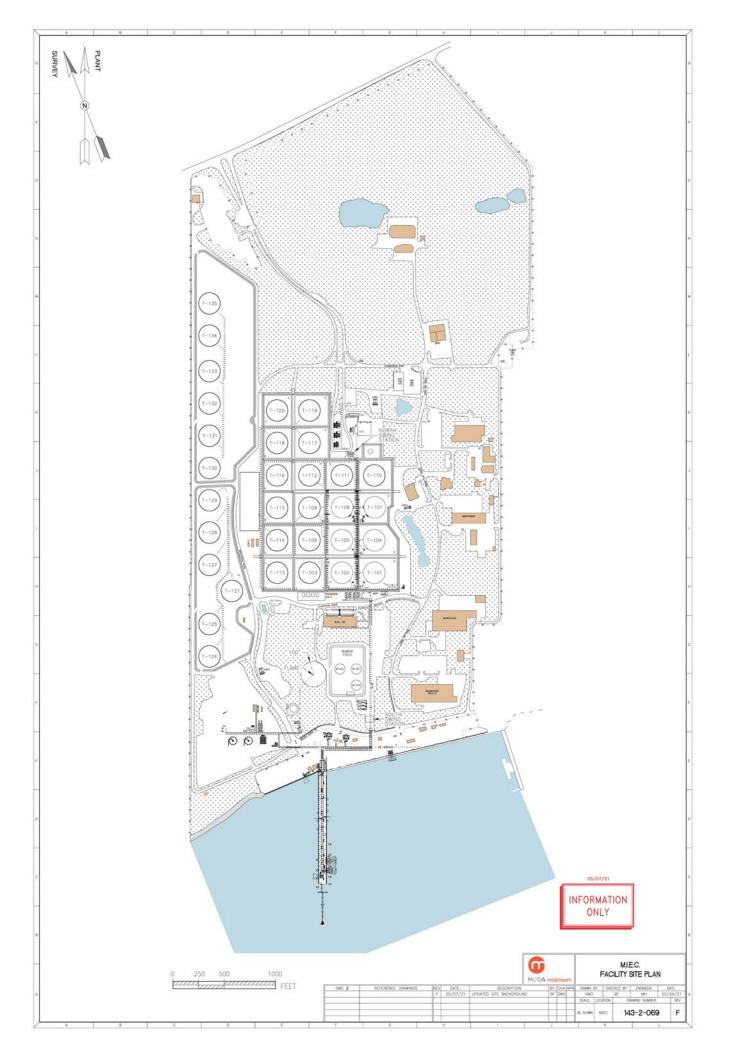
The following information is included in this section:

- 1. Maps and Plot Plans
- 2. Photo Log
- 3. Water Conservation Plan (Form TCEQ-10213)
- 4. Certificate of Conversion and Property Special Warranty Deed
- 5. Corporate Authorization for Duly Authorized Representative

# **Attachment 1 – Maps and Plot Plans**

21341.00A





# Attachment 2 – Photo Log

Photo 1: View facing west to Corpus Christi Bay at the proposed upstream limit DR-1-1



Photo 3: View facing east to Corpus Christi Bay at the proposed upstream limit DR-1-1




Photo 5: View facing south to Corpus Christi Bay at the proposed downstream limit DR-1-2



Photo 2: View facing south to Corpus Christi Bay at the proposed upstream limit DR-1-1



Photo 4: View facing west to Corpus Christi Bay at the proposed downstream limit DR-1-2



Photo 6: View facing east to Corpus Christi Bay at the proposed downstream limit DR-1-2



# **Attachment 3 – Water Conservation Plan**



## **Texas Commission on Environmental Quality**

Water Availability Division MC-160, P.O. Box 13087 Austin, Texas 78711-3087 Telephone (512) 239-4600, FAX (512) 239-2214

#### **Industrial Water Conservation Plan**

This form is provided to assist entities in developing a water conservation plan for industrial water use. If you need assistance in completing this form or in developing your plan, please contact the Conservation staff of the Resource Protection Team in the Water Availability Division at (512) 239-4600.

Additional resources such as best management practices (BMPs) are available on the Texas Water Development Board's website <a href="http://www.twdb.texas.gov/conservation/BMPs/index.asp">http://www.twdb.texas.gov/conservation/BMPs/index.asp</a>. The practices are broken out into sectors such as Agriculture, Commercial and Institutional, Industrial, Municipal and Wholesale. BMPs are voluntary measures that water users use to develop the required components of Title 30, Texas Administrative Code, Chapter 288. BMPs can also be implemented in addition to the rule requirements to achieve water conservation goals.

#### Contact Information

Name:	Moda Ingleside Oil Terminal, LLC				
Address:	1450 Lexington Drive, Ingleside, Texas 78362-6301				
Telephone Number:	(832) 930-4838 Fax: ( )				
Form Completed By:	Clayton Curtis				
Title:	Vice President of Regulatory Affairs				
Signature:	Date: 7/15/202/				

A water conservation plan for industrial use must include the following requirements (as detailed in 30 TAC Section 288.3). If the plan does not provide information for each requirement, you must include in the plan an explanation of why the requirement is not applicable.

#### I. BACKGROUND DATA

#### A. Water Use

1. Annual diversion appropriated or requested (in acre-feet):

500

2. Maximum diversion rate (cfs):

222.8

#### B. Water Sources

1. Please indicate the maximum or average annual amounts of water currently used and anticipated to be used (in acre-feet) for industrial purposes:

Source	Water Right No.(s)	Current Use	Anticipated Use
Surface Water			500
Groundwater			
Purchased			
Total			500

2. How was the surface water data and/or groundwater data provided in B(1) obtained?

Master meter ; Customer meter ; Estimated X; Other

3. Was purchased water raw or treated?

If both, % raw ; % treated ; and Supplier(s)

#### C. Industrial Information

1. Major product(s) or service(s) produced by applicant:

Moda Ingleside primarily functions as a bulk propane and crude oil storage terminal.

2. North American Industry Classification System (NAICS):

424710 and 493190

#### II. WATER USE AND CONSERVATION PRACTICES

A. Water Use in Industrial Processes

Production Use	% Groundwater	% Surface Water	% Saline Water	% Treated Water	Water Use (in acre-ft)
Cooling, condensing, & refrigeration					
Processing, washing, transport					
Boiler feed					
Incorporated into product					
Other		100%			300-500 AF

TCEQ-20839 (Rev. 06/2019) Page 2 of 6

	Facility Use	% Groundwater	% Surface Water	% Saline Water	% Treated Water	Water Use (in acre-ft)		
	Cooling tower(s)							
	Pond(s)							
	Once through							
	Sanitary & drinking water							
	Irrigation & dust control							
1.	Was fresh water recir	culated at this facili	ty?	☐ Yes	⊠ No			
2.	Provide a detailed des	scription of how the	water will be ı	ıtilized in the	e industrial pr	ocess.		
	The water will be use leaks. The water will water will be returned emergency situation	l be pulled from Co ed directly to the ba	rpus Christi B	ay. Once tes	ting is compl	ete, the		
3.	Estimate the quantity unavailable for reuse,				d is therefore			
	An estimated 2% of water pulled is anticipated to be lost due to evaporation. 98% of water will be returned to the bay.							
4.	Monthly water consu	mption for previous	year (in acre-fe	eet).				
	Month	Diversion Amo		f Water ed (If Any)	Monthly Consumpti			
	January							
	February							
	March							

TCEQ-20839 (Rev. 06/2019) Page **3** of **6** 

April May June

July	 	
August	 	
September	 	
October	 	
November	 	
December	 	
Totals		

5. Projected monthly water consumption for next year (in acre-feet).

Month	Diversion Amount	% of Water Returned (If Any)	Monthly Consumption
January	25	98%	0.5
February	25	98%	0.5
March	25	98%	0.5
April	25	98%	0.5
May	25	98%	0.5
June	25	98%	0.5
July	25	98%	0.5
August	25	98%	0.5
September	25	98%	0.5
October	25	98%	0.5
November	25	98%	0.5
December	25	98%	0.5
Totals	300	98%	6

#### B. Specific and Quantified Conservation Goal

Water conservation goals for the industrial sector are generally established either for (1) the amount of water recycled, (2) the amount of water reused, or (3) the amount of water not lost or consumed, and therefore is available for return flow.

1. Water conservation goal (water use efficiency measure)

Type of goal(s):

% reused water

98 % of water not consumed and therefore returned

TCEQ-20839 (Rev. 06/2019) Page **4** of **6** 

Other (specify)

2. Provide specific, quantified 5-year and 10-year targets for water savings and the basis for development of such goals for this water use/facility.

Moda will ensure that water used for mechanical integrity and leak testing of the firewater pump system will only be conducted using the least amount of time and water as required by manufacturer specification. This will ensure that the tests are not pulling more water than necessary. Additionally, Moda will monitor the pump system for potential leaks and will repair discovered leaks in a timely manner. The percentage of surface water savings proposed by limiting water use and fixing leaks for the five (5) year goal is a water savings of 5%; ten (10) year goal is a water savings of 10%.

Quantified 5-year and 10-year targets for water savings:

a. 5-year goal: **5%** 

b. 10-year goal: **10**%

3. Describe the device(s) and/or method(s) used to measure and account for the amount of water diverted from the supply source, and verify the accuracy is within plus or minus 5%.

Moda will monitor pumping capacity rates and keep a log of water being diverted. This practice will measure the amount of water diverted from the supply source within an accuracy of plus or minus 5%.

4. Provide a description of the leak-detection and repair, and water-loss accounting measures used.

Periodic visual inspection of firewater pump system lines will be made while water is being diverted. Should leaks be discovered, repairs will be made promptly to reduce water loss.

5. Describe the application of state-of-the-art equipment and/or process modifications used to improve water use efficiency.

Water used for firewater pump mechanical leak testing will be conducted using the least amount of time and water as required by manufacturer specifications. Leaks will be repaired promptly to reduce water loss.

6. Describe any other water conservation practice, method, or technique which the user shows to be appropriate for achieving the stated goal or goals of the water conservation plan:

Periodic monitoring of pump system for leaks will ensure that the maximum amount of water diverted will be returned.

# III. Water Conservation Plans submitted with a Water Right Application for New or Additional State Water

Water Conservation Plans submitted with a water right application for New or Additional State Water must include data and information which:

1. support the applicant's proposed use of water with consideration of the water conservation goals of the water conservation plan;

TCEQ-20839 (Rev. 06/2019) Page 5 of 6

- 2. evaluates conservation as an alternative to the proposed appropriation; and
- 3. evaluates any other feasible alternative to new water development including, but not limited to, waste prevention, recycling and reuse, water transfer and marketing, regionalization, and optimum water management practices and procedures.

Additionally, it shall be the burden of proof of the applicant to demonstrate that no feasible alternative to the proposed appropriation exists and that the requested amount of appropriation is necessary and reasonable for the proposed use.

TCEQ-20839 (Rev. 06/2019) Page **6** of **6** 

# Attachment 4 – Certificate of Conversion and Property Special Warranty Deeds



#### San Patricio County

Gracie Alaniz-Gonzales, County Clerk
400 W. Sinton Street
Sinton, Texas 78387
361-364-9350

Receipt: 19-5836

Name	Extended
MERGER	\$150.00
Pages	32
Document #	690115
Document Info:	CRAIN CATON & JAMES
TERMINATION	\$42.00
Pages	6
Document #	690116
Document Info:	CRAIN CATON & JAMES
DEED	\$62.00
Pages	10
Document #	690117
Document Info:	CRAIN CATON & JAMES
DEED	\$70.00
Pages	12
Document #	690118
Document Info:	CRAIN CATON & JAMES
	\$324.00
	\$324.00
159758	
CRAIN CATON & JAMES	
	Pages Document # Document Info: TERMINATION Pages Document # Document Info: DEED Pages Document # Document Info: DEED Pages Document # Document Info: DEED Pages Document Info: DEED Pages Document # Document Info:



690115 MERGER Total Pages: 32

## Declaration of Merger and Name Change

(MODA Ingleside Facilities, LLC to MODA Ingleside Oil Terminal, LLC)

THE STATE OF TEXAS	§ §	KNOW ALL MEN BY THESE PRESENTS:
COUNTY OF SAN PATRICIO	§	

That, **MODA INGLESIDE OIL TERMINAL**, **LLC**, a Delaware limited liability company (f/k/a and merged with Moda Ingleside Facilities, LLC ("**Owner**"), is the current fee simple tile owner or easement holder of the following tracts of real property located in San Patricio County, Texas, as described as follows (collectively, the "**Property**"):

Being all those certain tracts, lots, pieces, or parcels of land together with certain submerged land held by exclusive easements described in **EXHIBIT "A"** attached hereto and incorporated herein by this reference for all purposes.

Attached hereto as **EXHIBIT "B"** is a true and correct copy of the Certificate of Merger and Certificate of Amendment (Name Change) for Moda Ingleside Facilities, LLC to MODA Ingleside Oil Terminal LLC (Delaware Secretary of State File No.: \_\_\_\_\_\_\_) submitted for recording to clarify and provide legal and construction notice of proper vesting of title to the Property.

Owner has duly executed, acknowledged and delivered this instrument as of July 1, 2019 (the "Effective Date").

#### Owner:

Moda Ingleside Oil Terminal, LLC a Delaware limited liability company (f/k/a Moda Ingleside Facilities, LLC and f/k/a Oxy Ingleside Energy Center, LLC)

Vitle Espless

STAT	E OF TEXAS	§					
		§					
COUN	TY OF HARRIS	§					
	On this 2011	day of -		2010 hofo	no mo tho and	anai ana da ffi aa	
nerson	On this <u>20th</u> ally appeared					0. 1. <del>1. 1. 1. 1. 1. 1. 1. 1. 1. 1. 1. 1. 1. 1</del>	
person	of <b>Moda Ingles</b>					utive Vice P	
author	ized to do so, exe		170	5			
	poses therein cor					saen company	101
2019.	GIVEN UNDEF		AND SEA	L OF OFFICE	1949		
				Nam Nota M	D L GRIFFIS  THE OF NORDBY PURPLY PUBLIC, STATE OF Y COMMISSION EXPIRE  JUNE 18, 2022	ablic Nere)	e.

#### **ATTACHMENTS:**

Exhibit "A" - Property Legal Descriptions

Exhibit "B" – Name Change Certificate of MODA Ingleside Facilities, LLC to MODA Ingleside Oil Terminal, LLC

#### After Recording, Please Return To:

Jason Davis Crain, Caton & James, PC 1401 McKinney Street, 17<sup>th</sup> Floor Houston, Texas 77010-4035

## Exhibit "A"

**Property Legal Description** 

(See Attached)

#### Tract 1

#### 378.83 acres (save except Campus Tracts A, B, & C)

FIELD NOTES to describe the boundary of a 378.83-acre tract of land, herein designated Tract I, being out of a 478.551-acre remainder of 483.158-acres known as Tract I as described in a deed to The Department of The Navy as recorded in Volume 2081, Page 483, Deed Records, Nueces County, Texas and being out of the L. Von Zacharias Survey 1, Abstract 271 and the T.H. Judson Survey 63, Abstract 177, both in San Patricio County, Texas, Save and Except a 8.496-acre tract herein designated Tract V, Campus "A", a 85.947-acre tract herein designated Tract VI, Campus "B" and a 5.280-acre tract herein designated Tract VII, Campus "C", said 378.83-acre tract being more particularly described by metes and bounds as follows;

**BEGINNING** at a concrete monument with a square brass plate stamped "14.86" found in the west right-of-way of F.M. Road 1069 at the southwest area of the intersection with F.M. 2725 for the most southerly northeast corner of this tract, said monument having coordinates of N 17195295.81, E 1406451.58, Texas State Plane Coordinates, South Zone, NAD 83;

**THENCE**, S-21°-18'-43"-W, along said west right-of-way, a distance of **1216.17'** to a concrete monument with a square brass plate found for a bend point in said right-of-way and a bend point in the east line of this tract;

**THENCE,** S-21°-09'-10"-W, continuing along said right-of-way and along the west line of a called 40-acre tract described in a deed to the State of Texas as recorded in Volume 195, Page 19, Deed Records, San Patricio County, Texas, at 541.46' pass a found concrete monument with a square brass plate, in all a distance of **1610.15'** to a concrete monument with a square brass plate found for an exterior corner in the east line of this tract;

**THENCE**, N-68°-51'-00"-W, a distance of **249.35**' to a concrete monument with a square brass plate found for an interior corner of this tract;

**THENCE,** S-21°-08'-35"-W, a distance of **191.54**' to a monument with a cap stamped "OXY Ingleside Property Holdings", herein after referred to as "an OXY monument", set at the time of this survey to replace the original found property marker in the north line of the current Flint Hills facility described in a deed to Koch Refining Company, L.P. as recorded in Clerks File #447427, Real Property Records, San Patricio County, Texas for an exterior of this tract;

**THENCE**, N-68°-54'-55"-W, at 86.04' pass a concrete monument with a square brass plate found for the northwest corner of said Flint Hills tract and the northeast corner of a 1.62-acre tract of land out of said Tract I described as Parcel A in a deed to Flint Hills Resources Corpus Christi, LLC as recorded in Clerks File #606859, Official Public Records, San Patricio, Texas, in all a distance of **105.04**' to an OXY monument set for an interior corner of this tract;

**THENCE,** S-21°-08'-40"-W, a distance of **2505.41'** to an OXY monument set for an interior corner of said Parcel A and an exterior corner of this tract;

**THENCE**, N-68°-51'-30"-W, a distance of **260.90'** to an OXY monument set for an exterior corner of said Parcel A and an interior corner of this tract;

**THENCE**, S-65°-41'-03"-W, a distance of **16.86'** to an OXY monument for an exterior corner of said Parcel A and an interior corner of this tract;

**THENCE**, S-21°-08'-50"-W, at 812.38' pass a 5/8" steel rod found for the southwest corner of said Parcel A and the northwest corner of Parcel B as recorded in the same deed, in all a distance of **855.93'** to an OXY monument set for an exterior corner of said Parcel B and an interior comer of this tract;

**THENCE**, S-81°-27'-49"-E, a distance of **20.23'** to an OXY monument set for an interior corner of said Parcel B and an exterior corner of this tract;

**THENCE**, S-07°-57'-56"-W, a distance of **138.38'** to an OXY monument set for an interior corner of said Parcel B and an exterior corner of this tract;

**THENCE**, N-82°-02'-54"-W, a distance of **168.65'** to an OXY monument set for an exterior corner of said Parcel B and an interior corner of this tract;

**THENCE,** S-07°-57'-06"-W, at 64.41' pass an OXY monument set for a 15.00' offset to the corner, in all a distance of **79.41'** to a point on the face of the bulkhead of the existing dock facility, now agreed on to be the location of the existing shoreline, said point being the northeast corner of Tract IV of this description, shown on the same plat as this Tract I and the southeast corner of this tract, said point having coordinates of N 17189367.17, E 1403379.78, Texas State Plane Coordinates, South Zone, NAD 83;

THENCE, along the south line of said Tract I, said line being the face of the bulkhead, the following calls;

N-82°-03'-17"-W, a distance of 1364.36';

N-69°-04'-59"-W, a distance of **79.86'**;

S-88°-09'-25"-W, a distance of 559.60';

**THENCE,** N-47°-31'-29"-W, continuing along said bulkhead line, a distance of **33.82'** to the point at which the bulkhead line meets the existing natural shoreline as determined by the 0.7' contour line, then continuing along said contour line the following calls;

S-47°-55'-30"-W, a distance of 15.27'; S-68°-58'-00"-W, a distance of 38.73'; N-64°-23'-51"-W, a distance of 27.79'; N-73°-10'-44"-W, a distance of 62.07'; S-76°-13'-49"-W, a distance of 43.76; S-87°-56'-22"-W, a distance of 41.82'; S-70°-46'-41"-W, a distance of 64.04'; S-73°-12'-49"-W, a distance of 126.80'; S-62°-08'-19"-W, a distance of 160.68'; S-60°-21'-58"-W, a distance of 85.26'; S-74°-07'-34"-W, a distance of 97.00'; N-89°-52'-20"-W, a distance of 119.54'; N-89°-06'-15"-W, a distance of 26.69';

**THENCE,** N-84°-55'-44"-W, continuing along the shoreline, a distance of **2.79**' to an unmarked point in the east boundary line of a called 98.44-acre tract described in a deed to Baker's Port, Inc. as recorded in Clerks File #353262, Real Property Records, San Patricio County, Texas for the northwest corner of said Tract IV and the southwest corner of this tract;

**THENCE,** N-21°-09'-21"-E, at 100.00' pass an OXY monument set on line for reference, at 156.92' pass a found concrete monument with a square brass plate, at 6308.78' pass an OXY monument set for the south right-of-way of F.M. 1069 as described in Clerks File #374150, Real Property Records, San Patricio County, Texas, in all a distance of **6628.43**' to a broken concrete monument found in the original south right-of-way of F.M. 1069 for the northeast corner of said 98.44-acre tract and for the northwest corner of this tract;

**THENCE,** N-88°-21'-05"-E, a distance of **3291.23**' to an OXY monument set for the most northerly northeast corner of this tract, said point being the point of curvature for a curve to the right from which the radius bears S-01°-38'-55"-E, 266.26, said curve having a central angle of 112°-57'-40" and non-tangent of 401.98';

**THENCE**, along said curve and right-of-way, an arc length of **524.94**' to the **POINT OF BEGINNING** and containing 478.551-acres of land of which 6.849-acres are within the right-of-way of F.M. 1069.

#### SAVE AND EXCEPT TRACT V, CAMPUS "A"

FIELD NOTES to describe the boundary of a 8.496-acre tract herein designated Tract V, Campus "A", being out of the 478.551-acre remainder of a 483.158-acre tract known as Tract I as described in a deed to The Department of The Navy as recorded in Volume 2081, Page 483, Deed Records, Nueces County, Texas and being out of the L. Von Zacharias Survey 1, Abstract 271 and the T.H. Judson Survey 63, Abstract 177, both in San Patricio County, Texas, said 8.496-acre tract being more particularly described by metes and bounds as follows;

**BEGINNING** at a 5/8" steel rod set for the northwest corner of this tract and having coordinates of N 17193449.71, E 1402151.38, Texas State Plane Coordinates, South Zone, NAD 83, from which an OXY monument found in the south right-of-way of F.M. Road 1069 for the lower northwest corner of said 478.551-acre tract bears N-68°-50'-39"-W, 60.00' and N-21°-09'-21"-E, 2081.34';

**THENCE,** S-68°-50'-39"-E, a distance of **535.54'** to a 5/8" steel rod set 40' west of the centerline of Wisconsin Road as constructed for the northeast corner of this tract, said point being the non-tangent point of curvature for a curve to the left from which the radius bears S-48°-23'-39"-E, 455.00', said curve having a central angle of 25°-14'-53" and a tangent of 101.90';

**THENCE,** continuing along said curve and 40' offset, an arc length of **200.50**' to a 5/8" steel rod set for the point of tangency;

**THENCE,** S-16°-21'-28"-W, continuing along 40' offset, a distance of **152.49'** to a 5/8" steel rod set for the point of curvature for a curve to the right from which the radius bears N-73°-38'-32"-W, 675.00', said curve having a central angle of 28°-08'-16" and a tangent of 169.16';

**THENCE**, continuing along said curve and 40' offset, an arc length of **331.49**' to a 5/8" steel rod set for the point of tangency;

**THENCE,** S-44°-29'-44"-W, a distance of **30.41'** to a 5/8 steel rod set for the point of curvature for a curve to the left from which the radius bears S-45°-30'-16"-E, 1255.00', said curve having a central angle of 01°-24'-37" and a tangent of 15.45';

**THENCE,** continuing along said curve and 40' offset, an arc length of **30.89**' to a 5/8" steel rod set for the southeast corner of this tract;

THENCE, N-68°-50'-39"-W, a distance of 444.41' to a 5/8" steel rod set for the southwest corner of this tract;

THENCE, N-21°-09'-21"-E, a distance of **729.30'** to the **POINT OF BEGINNING** and containing 8.496-acres of land, more or less.

#### SAVE AND EXCEPT TRACT VI, CAMPUS "B"

FIELD NOTES to describe the boundary of a 85.947-acre tract herein designated Tract VI, Campus "B", being out of the 478.551-acre remainder of a 483.158-acre tract known as Tract I as described in a deed to The Department of The Navy as recorded in Volume 2081, Page 483, Deed Records, Nueces County, Texas and being out of the L. Von Zacharias Survey 1, Abstract 271 and the T.H. Judson Survey 63, Abstract 177, both in San Patricio County, Texas, said 85.947-acre tract being more particularly described by metes and bounds as follows;

**BEGINNING** at a 5/8" steel rod set in a 40' offset from the centerline of South Coral Sea Road as constructed for the lower northeast corner of this tract and having coordinates of N 17192761.03, E 1404254.52, Texas State Plane Coordinates, South Zone, NAD 83, from which an OXY monument found for the northwest corner of a 1.62-acre tract described as "Parcel A" in a deed to Flint Hills as recorded in Clerks File #606859, Official Public Records, San Patricio County, Texas and an interior corner in the east line of said 478.551-acre tract bears S-78°-59'-23"-E, 788.23';

**THENCE**, S-21°-07'-17"-W, continuing along said 40' offset, a distance of **63.27'** to a 5/8" steel rod set for the point of curvature for a curve to the right from which the radius bears N-68°-52'-43"-W, 675.00', said curve having a central angle of 15°-05'-38" and a tangent of 89.43';

**THENCE**, continuing along said curve and 40' offset, an arc length of **177.82**' to a 5/8" steel rod set for the point of tangency;

**THENCE,** S-36°-12'-56"-W, continuing along 40' offset, a distance of **140.09'** to a 5/8" steel rod set for the point of curvature for a curve to the left from which the radius bears S-53°-47'-04"-E, 855.00', said curve having a central angle of 35°-56'-54" and a tangent of 277.38';

**THENCE**, continuing along said curve and 40' offset, an arc length of **536.44'** to a Mag nail set in asphalt paving for the point of tangency;

**THENCE,** S-00°-16'-01"-W, a distance of **268.99'** to a 5/8 steel rod set for the point of curvature for a curve to the right from which the radius bears N-89°-43'-59"-W, 1175.00', said curve having a central angle of 45°-21'-40" and a tangent of 491.05';

**THENCE**, continuing along said curve and 40' offset, an arc length of **930.25'** to a 5/8" steel rod set for the upper southeast corner of this tract and the point of compound curvature for a curve to the right from which the radius bears N-44°-22'-19"-W, 50.00', said curve having a central angle of 85°-00'-14" and a tangent of 45.82';

**THENCE**, continuing along said curve, an arc length of **74.18**' to a 5/8" steel rod set in a 40' offset from the centerline of Midway Road as constructed and the lower southeast corner of this tract for the point of reverse curvature for a curve to the left from which the radius bears S-40°-37'-58"-W, 505.00', said curve having a central angle of 39°-45'-31" and a tangent of 182.60';

**THENCE**, continuing along said curve and 40' offset, an arc length of **350.43'** to a 5/8" steel rod set for the point of tangency;

**THENCE**, N-89°-07'-35"-W, continuing along said 40' offset, a distance of **84.85**' to a 5/8" steel rod set for the point of curvature for a curve to the right from which the radius bears N-00°-52'-25"-E, 475.00', said curve having a central angle of 20°-14'-52" and a tangent of 84.81';

**THENCE**, continuing along said curve and 40' offset, an arc length of **167.86**' to a 5/8" steel rod set for the point of tangency;

**THENCE**, N-68°-52'-43"-W, continuing along said 40' offset, a distance of **201.09'** to a 5/8" steel rod set for the point of curvature for a curve to the left from which the radius bears S-21°-07'-17"-W, 530.00', said curve having a central angle of 07°-30'-56" and a tangent of 34.81';

**THENCE**, continuing along said curve and 4 0 ' offset, an arc length of **69.52**' to a 5/8" steel rod set for the point of tangency;

**THENCE,** N-76°-23'-38"-W, continuing along said 40' offset, a distance of **106.64'** to a 5/8" steel rod set for the point of curvature for a curve to the right from which the radius bears N-13°-36'-22"-E, 475.00', said curve having a central angle of 26°-57'-20" and a tangent of 113.84';

**THENCE**, continuing along said curve and 40' offset, an arc length of **223.47**' to a 5/8" steel rod set for the point of tangency;

**THENCE,** N-49°-26'-18"-W, continuing along 40' offset, a distance of **87.14**' to a 5/8" steel rod set for the point of curvature for a curve to the left from which the radius bears S-40°-33'-42"-W, 455.00', said curve having a central angle of 29°-59'-07" and a tangent of 121.85';

**THENCE**, continuing along said curve and 40' offset, an arc length of **238.12'** to a 5/8" steel rod set for the point of tangency;

**THENCE,** N-79°-25'-26"-W, continuing along said 40' offset, a distance of **24.84'** to a 5/8" steel rod set for the lower southwest corner of this tract and the point of curvature for a curve to the right from which the radius bears N-10°-34'-34"-E, 50.00', said curve having a central angle of 84°-40'-18" and a tangent of 45.55';

**THENCE**, continuing along said curve, an arc length of **73.89**' to a 5/8" steel rod set in a 40' offset from the centerline of Wisconsin Road as constructed for the upper southwest corner of this tract and for the point of tangency;

**THENCE,** N-05°-15'-II"-E, continuing along said 40' offset, a distance of **444.22'** to a 5/8" steel rod set for the point of curvature for a curve to the right from which the radius bears S-84°-44'-49"-E, 1175.00', said curve having a central angle of 39°-14'-33" and a tangent of 418.89';

**THENCE,** continuing along said curve and 40' offset, an arc length of **804.77**' to a 5/8" steel rod set for the point of tangency;

**THENCE,** N-44°-29'-44"-E, continuing along 40' offset, a distance of **30.41'** to a Mag nail set in asphalt paving for the point of curvature for a curve to the left from which the radius bears N-45°-30'-16"-W, 755.00', said curve having a central angle of 28°-08'-17" and a tangent of 189.21';

**THENCE,** continuing along said curve and 40' offset, an arc length of **370.78'** to a 5/8" steel rod set for the point of tangency;

**THENCE,** N-16°-21'-28"-E, continuing along said 40' offset, a distance of **152.49'** to a 5/8" steel rod set for the lower northwest corner of this tract and for the point of curvature for a curve to the right from which the radius bears S-73°-38'-32"-E, 375.00', said curve having a central angle of 94°-45'-51" and a tangent of 407.55';

**THENCE**, continuing along said curve, an arc length of **620.23'** to a 5/8" steel rod set in a 40' offset from the centerline of Ticonderoga Road as constructed for the upper northwest corner of this tract and for the point of tangency;

**THENCE**, S-68°-52'-43"-E, a distance of **1148.24'** to a 5/8" steel rod set for the upper northeast corner of this tract and for the point of curvature for a curve to the right from which the radius bears S-21°-07'-17"-W, 100.00', said curve having a central angle of 90°-00'-01" and a tangent of 100.00';

**THENCE**, continuing along said curve, an arc length of **157.08**′ to the **POINT OF BEGINNING** and containing 85.947-acres of land, more or less.

#### SAVE AND EXCEPT TRACT VII, CAMPUS "C"

FIELD NOTES to describe the boundary of a 5.280-acre tract herein designated Tract VII, Campus "C", being out of the 478.551-acre remainder of a 483.158-acre tract known as Tract I as described in a deed to The Department of The Navy as recorded in Volume 2081, Page 483, Deed Records, Nueces County, Texas and being out of the L. Von Zacharias. Survey 1, Abstract 271 in San Patricio County, Texas, said 5.280-acre tract being more particularly described by metes and bounds as follows;

**BEGINNING** at a 5/8" steel rod set for the northeast corner of this tract and having coordinates of N 17192157.44, E 1404820.86, Texas State Plane Coordinates, South Zone, NAD 83, from which an OXY monument found for the northwest corner of a 1.62-acre tract of land described as "Parcel A" in a deed to Flint Hills as recorded in Clerks File #606859, Official Public Records, San Patricio County, Texas bears S-68°-51'-20"-E, 30.00' andN-21°-08'-40"-E, 497.36';

THENCE, S-21°-08'-40"-W, a distance of 258.89' to a 5/8" steel rod set for the southeast corner of this tract;

**THENCE,** N-68°-51'-20"-W, a distance of **554.93'** to a drill hole set in concrete for an interior corner in the south line of this tract;

**THENCE,** S-21°-17'-40"-W, a distance of **35.01'** to a drill hole set in concrete for an exterior corner in the south line of this tract;

**THENCE**, N-68°-49'-05"-W, a distance of **197.93'** to a drill hole set in concrete 40' east of the centerline of South Coral Sea Road as constructed for the southwest corner of this tract, said point being the non-tangent point of curvature for a curve to the right from which the radius bears S-72°-59'-03"-E, 775.00', said curve having a central angle of 19°-11'-59" and a tangent of 131.08';

**THENCE**, continuing along said 40' offset and curve, an arc length of **259.70**' to a 5/8" steel rod set for the point of tangency;

**THENCE,** N-36°-12'-56"-E, continuing along said 40' offset, a distance of **140.09**' to a Mag nail set in asphalt paving for the point of curvature for a curve to the left from which the radius bears N-53°-47'-04"-W, 755.00', said curve having a central angle of 01°-00'-03" and a tangent of 6.60';

**THENCE,** continuing along said 40' offset and curve, an arc length of **13.19**' to a 5/8" steel rod set for the northwest corner of this tract;

**THENCE,** S-55°-00'-01"-E, a distance of **282.69'** to a drill hole set in concrete for the point of curvature for a curve to the left from which the radius bears N-34°-59'-59"-E, 202.50', said curve having a central angle of 13°-45'-14" and a tangent of 24.42';

**THENCE**, along said curve, an arc length of **48.61**' to a 5/8" steel rod set for the point of tangency;

**THENCE,** S-68°-45'-15"-E, a distance of **60.33'** to a 5/8" steel rod set for the point of curvature for a curve to the left from which the radius bears N-21°-14'-45"-E, 20.00', said curve having a central angle of 89°-45'-14" and a tangent of 19.91';

**THENCE,** continuing along said 40' offset and curve, an arc length of **31.33**' to a drill hole set in concrete for the point of tangency;

**THENCE**, N-21°-29'-38"-E, a distance of **12.27**' to a 5/8" steel rod set for an exterior corner in the north line of this tract;

**THENCE,** S-68°-36'-41"-E, a distance of **23.78'** to a drill hole set in concrete for an exterior corner in the north line of this tract;

THENCE, S-20°-53'-41"-W, a distance of 30.14' to a Mag nail set in concrete for an interior corner of this tract;

**THENCE,** S-69°-08'-07"-E, a distance of **20.02'** to a 5/8" steel rod set for an exterior corner in the north line of this tract;

THENCE, S-21°-12'-41"-W, a distance of 39.89' to a 5/8" steel rod set for an interior corner of this tract;

**THENCE,** S-68°-51'-20"-E, a distance of **241.64**' to the **POINT OF BEGINNING** and containing 5.280-acres of land, more or less.

#### Tract 2

#### 435.7 acres (undeveloped tract)

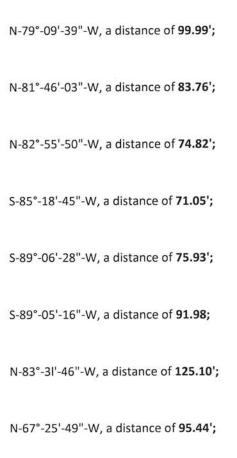
FIELD NOTES to describe the boundary of a 435.7-acre tract, herein called Tract II, being the 258.879-acre "Exhibit A" in a correction deed to The Port of Corpus Christi Authority as recorded in Clerks File #512869, Real Property Records, San Patricio County, Texas, 74.71-acres as described in a deed to The Port of Corpus Christi Authority as recorded in Clerks File #353260, Real Property Records, San Patricio County, Texas, a called 98.44-acre tract described in a deed to The Port of Corpus Christi Authority as recorded in Clerks File #353262, Real Property Records, San Patricio County, Texas and a called 3.861-acre tract described in a quitclaim deed to The Port of Corpus Christi Authority as recorded in Clerks File #508819, Real Property Records, San Patricio County, Texas, all being out of the L. Von Zacharias Survey 1, Abstract 271, the T.H. Judson Survey 63, Abstract 177, the J. Robinson Survey, Abstract 225 and the T.T. Williamson Survey, Abstract 295, all in San Patricio County, Texas, said 435.7-acre tract being more particularly described by metes and bounds as follows:

**BEGINNING** at a broken concrete monument found in the original south right-of-way of F.M. Road 1069 for the northwest corner of a called 483.158-acre tract of land described as Tract I in a deed to the Department of the Navy as recorded in Volume 2081, Page 483, Deed Records, Nueces County, Texas and the northeast corner of this tract, said monument having coordinates of N 17195564.17, E 1402905.32, Texas State Plane Coordinates, South Zone, NAD 83;

THENCE, S-21°-09'-21"-W, at 162.72' pass a monument with a cap stamped "OXY Ingleside Property Holdings", herein after referred to as "an OXY monument", set at the time of this survey to replace the original found property marker in the existing south right-of-way of F.M. 1069 for the southeast corner of a tract described in Clerks File #383009, Real Property Records, San Patricio County, Texas, at 6471.50' pass a found concrete monument with a square brass plate previously set for reference, at 6528.43' pass an OXY monument set online for reference, in all a distance of 6628.43' to an unmarked point on the existing shoreline for the southeast corner of this tract and being the beginning of the state land boundary as measured along the 0.7' contour;

**THENCE,** along the north line of a 29.26-acre tract, herein called Tract III, said line being the 0.7' contour as observed on this date, the following calls;

N-84°-55'-44"-W, a distance of **90.28**';
N-80°-56'-04"-W, a distance of **90.53**';
N-73°-42'-00"-W, a distance of **117.72**';
N-76°-25'-18"-W, a distance of **94.85**';



**THENCE**, N-52°-26'-36"-W, a distance of **31.20'** to an unmarked point which is the point of intersection of the current shoreline and a line created to parallel the east line of this tract for the northwest corner of said Tract III and the southwest corner of this tract;

**THENCE**, N-21°-09'-21"-E, at 30.00' set an OXY monument online for reference, in all a distance of **71.36'** to an OXY monument set for the southwest corner of said 3.861-acre tract and an interior corner of this tract;

THENCE, N-01°-14'-20"-W, along a line which is the extension of the east right-of-way of Rustic Avenue as shown on the plat of Ingleside Townsite as recorded in Volume 5, Page 39, Map Records, San Patricio County, Texas, at 316.16' pass the northwest corner of said 3.861-acre tract and the southwest corner of said 258.879-acre tract, from this point continuing along said right-of-way as platted (70' r.o.w.), in all a distance of 898.51' to an OXY monument set in the northeast right-of-way of Live Oak Street (50' r.o.w.) as shown on said plat for an interior corner of this tract;

**THENCE**, N-53°-28'-10"-W, along said right-of-way, a distance of **2425.49**' to an OXY monument set in the southeast right-of-way of Wildwood Drive (50' r.o.w.) as shown on said plat for an exterior corner in the west line of this tract;

**THENCE,** N-36°-31'-10"-E, along said right-of-way, a distance of **349.90'** to an OXY monument set in the northeast right-of-way of Ebony Street (49.90' r.o.w.) as shown on said plat for an interior corner in the west line of this tract;

**THENCE,** N-53°-28'-50"-W, along said right-of-way, a distance of **210.00'** to an OXY monument set for the south corner of Lot 1, Block 105, as shown on the old map of Ingleside Townsite as recorded in Volume 2, Pages 5 and 6, Map Records, San Patricio County, several blocks of which have been vacated except those portions of Blocks 105 and 93 as described in a Cession Agreement recorded in Clerks File 587749, Real Property Records, San Patricio County, Texas and for an exterior corner in the west line of this tract;

**THENCE,** N-36°-31'-10"-E, a distance of **300.00**' to an OXY monument set for the east corner of Lot 6 in said Block 105 and the southwest right-of-way of Fifteenth Street (unopened 49.90' r.o.w.) for an exterior corner in the west line of this tract;

**THENCE,** S-53°-28'-50"-E, along said right-of-way, a distance of **10.00'** to an OXY monument set in the centerline of a 20' wide alley shown on said plat for an interior corner in the west line of this tract;

**THENCE,** N-36°-31'-10"-E, along the center of said alley, a distance of **150.32'** to an OXY monument set found for an interior corner in the west line of this tract;

**THENCE,** N-53°-28'-50"-W, at 10' pass the east corner of Lot 5, Block 93 of said subdivision, in all a distance of **149.64**' to an OXY monument set in the south right-of-way of Starlight Drive (50' r.o.w.) for the north corner of said Lot 5 and an exterior corner in the west line of this tract;

**THENCE**, N-36°-30′-45″-E, along said right-of-way, a distance of **2782.72**′ to an OXY monument set in said east right-of-way of Rustic Avenue for an interior corner in the west line of this tract;

**THENCE,** N-01°-13'-43"-W, along said right-of-way, at 392.73 pass an OXY monument set in the existing south right-of-way of F.M. 1069, in all a distance of **402.73'** to an OXY monument set in the original south right-of-way of said F.M. 1069 for the northwest corner of this tract;

**THENCE,** N-88°-21'-05"-E, along said original right-of-way, a distance of **3609.81**' to the **POINT OF BEGINNING** and containing 435.7-acres of land of which 3.677-acres are within the right-of-way of F.M. 1069.

#### Tract 3

#### 29.26 acres (submerged land for dock)

#### **EXCLUSIVE EASEMENT**

A 29.26 acre tract of submerged land. more or less, herein called Tract III, being out or the called 10.301.37-acre tract of submerged land conveyed by The State of Texas to Nueces County Navigation District No. 1 by Patent 217 dated January 24, 1950 us recorded in Volume 455, Page 586. Deed Records Nueces County Texas said 29.26-acre tract or submerged land being more particularly described by metes and bounds as follows:

**BEGINNING** at an unmarked point being the southeast corner of Tract II of this survey and the northeast corner of this Tract III. said point having coordinates of N 17189382.49, E 1400513.08, Texas State Plane Coordinates. South Zone. NAD 83;

**THENCE**, S-21°-09′-21″-W along the west line or said Tract IV of this survey, a distance of **1196.58**′ to a point in the Port of Corpus Christi bulkhead line for the southeast comer of this tract;

**THENCE**, N-76°-58' -15"-W. along said bulkhead line, a distance of **116.29'** to a point for the southwest corner or this tract;

**THENCE**, N-21°-09'-'21'E, along a line created to the parallel with the east line or this tract, a distance of **1118.51'** to an unmarked corner on the existing shoreline for the northwest corner of this tract and being the beginning of the state land boundary as measured along the 0.7' contour, said point having coordinates of N 171119561.34. E 1399397.35, Texas State Plane Coordinates, South Zone, NAD 83;

**THENCE**, along the 0.7' contour as observed on this date and the south line or said Tract 11 of this survey, the following calls:

S-S2°-26' -16"-E, a distance of **31.20'**:

S-67°-25'-49"-E, a distance of **95.44**':

S-83°-31' -46"-E, a distance of **125.10'**:

N-89°-05"-16"'-E, a distance of 91.98';

N-89°-06' -28"-E. a distance of **75.93**';

N-85°-18'-45"-E, a distance of **71.05**';

S-82°-55'-50"- E, a distance of **74.82**';

S-81°-46'-03"-E, a distance of **83.76**;

S-79°-09'-39"-E, a distance of **99.99**';

S-76°-25'-18"-E, a distance of **94.85**';

S-73°-42'-00"-E, a distance of **117.72**';

S-80°-56' -04"-E, a distance of **90.53**';

THENCE, S-84°-55'-44"-E, a distance of 90.28' to the POINT OF BEGINNING and containing 29.26-acres by calculation.

# Tract 4

# 84.33 acres (submerged land - existing docks)

# **EXCLUSIVE EASEMENT**

An 84.33 acre tract of submerged land. more or less, herein designated Tract IV, being out of 9.3457-acres of submerged land known as Tract II described in a deed to The. Department of The Navy as recorded in Volume 2081, Page 483, Deed Records, Nueces County, Texas and being out of the called 10,301.37-acre tract of submerged land conveyed by (The State of Texas to Nueces County Navigation District No. 1 by Patent 217 dated January 24, 1950 as recorded in Volume 455, Page 586, Deed Records, Nueces County, Texas, said 84.33-acre tract being more particularly described by metes and bounds as follows:

**BEGINNING** at an unmarked point being the southwest corner of Tract I of this survey and the northwest comer of this tract and being the beginning of the state land boundary as measured along the 0.7' contour, said point having coordinates of N I7189382.49, E 1400513.08, Texas Stace Plane Coordinates, South Zone, NAD 83;

THENCE, along the south line of said Tract I and said 0.7' contour 'line, the following calls;

```
S-84°-55'-44"-E. a distance of 2,79';

S-89°-06'-15"-E, a distance of 26.69';

S-89°-52'-20"-E, a distance of 119.54';

N-74°-07'-34"-E, a distance of 97.00';

N-60°-21'-58"-E, a distance of 85.26';

N-62°-08'-19"-E, a distance of 160.68';

N-73°-12'-49"-E, a distance of 126.80';
```

N-70°-46'-41"-E, a distance of 64.04;

```
N-87'-56'-22"-E, a distance of 41.82';
N-76°-13'-49"-E, a distance of 43.76';
S-73°-l0'-44"-E, a distance of 62.07';
S-64°-23"-51"-E, a distance of 27.79';
N-68°-58'-00"-E, a distance of 38.73';
```

**THENCE**, N-47°-55′-30″-E, continuing along said shoreline to the point where it meets the bulkhead of the existing dock facility, now agreed on to be the location of the existing shoreline, a distance of **15.27'** and continuing along the face of the bulkhead the following calls;

```
S-47°-31'-29"-E, a distance of 33.82';
N-88°-09'-25"-E, a distance of 559.60';
S-69°-04'-59"-E, a distance of 79.86';
```

THENCE, S-82°-03'- 17"·E, continuing along said bulkhead line, a distance of I364.36' to a point in the west line of a 8.86-acrc tract described as Lease "A" in a deed to Flint Hills Resources Corpus Christi; LLC as recorded in Clerks File #606859, Official Public Records, San Patricio County, Texas for a southeast corner of said Tract I and the northeast corner of this tract, said point having coordinates of N 17189382.49, E 1400513.08, Texas Stale Plane Coordinates, South Zone, NAD 83;

**THENCE,** S-07°-57'-06"-W, along the west line of said Lease "A", a distance of **808.37'** to a point in the Port of Corpus Christi bulkhead line for the southwest corner of said Lease "A" and the southeast corner of this tract;

**THENCE,** S-77°-33'-29"-W, along said bulkhead line, a distance of **2350.24**' to a bend point in said bulkhead line and a bend point in the south line of this tract;

**THENCE,** N-76°-58'-15"-W, continuing along said bulkhead line, a distance of **915.24'** to a point for the southwest comer of this tract;

THENCE, N-21"-09'-21"-E, along a line parallel with the west line of said Tract I, a distance of **1196.58'** to the **POINT OF BEGINNIG** and containing 84.33-acres by calculation.

# Tract 5

# 8.496 acres Campus Tract A (within Tract 1)

FIELD NOTES to describe the boundary of a 8.496-acre tract herein designated Tract V, Campus "A", being out of the 478.551-acre remainder of a 483.158-acre tract known as Tract I as described in a deed to The Department of The Navy as recorded in Volume 2081, Page 483, Deed Records, Nueces County, Texas and being out of the L. Von Zacharias Survey 1, Abstract 271 and the T.H. Judson Survey 63, Abstract 177, both in San Patricio County, Texas, said 8.496-acre tract being more particularly described by metes and bounds as follows;

**BEGINNING** at a 5/8" steel rod set for the northwest corner of this tract and having coordinates of N 17193449.71, E 1402151.38, Texas State Plane Coordinates, South Zone, NAD 83, from which an OXY monument found in the south right-of-way of F.M. Road 1069 for the lower northwest corner of said 478.551-acre tract bears N-68°-50'-39"-W, 60.00' and N-21°-09'-21"-E, 2081.34';

**THENCE**, S-68°-50'-39"-E, a distance of **535.54'** to a 5/8" steel rod set 40' west of the centerline of Wisconsin Road as constructed for the northeast corner of this tract, said point being the non-tangent point of curvature for a curve to the left from which the radius bears S-48°-23'-39"-E, 455.00', said curve having a central angle of 25°-14'-53" and a tangent of 101.90';

**THENCE**, continuing along said curve and 40' offset, an arc length of **200.50**' to a 5/8" steel rod set for the point of tangency;

**THENCE**, S-16°-21'-28"-W, continuing along 40' offset, a distance of **152.49**' to a 5/8" steel rod set for the point of curvature for a curve to the right from which the radius bears N-73°-38'-32"-W, 675.00', said curve having a central angle of 28°-08'-16" and a tangent of 169.16';

**THENCE**, continuing along said curve and 40' offset, an arc length of **331.49'** to a 5/8" steel rod set for the point of tangency;

**THENCE,** S-44°-29'-44"-W, a distance of **30.41**' to a 5/8 steel rod set for the point of curvature for a curve to the left from which the radius bears S-45°-30'-16"-E, 1255.00', said curve having a central angle of 01°-24'-37" and a tangent of 15.45';

**THENCE**, continuing along said curve and 40' offset, an arc length of **30.89**' to a 5/8" steel rod set for the southeast corner of this tract:

THENCE, N-68°-50'-39"-W, a distance of 444.41' to a 5/8" steel rod set for the southwest corner of this tract;

**THENCE,** N-21°-09'-21"-E, a distance of **729.30'** to the **POINT OF BEGINNING** and containing 8.496-acres of land, more or less.

# Tract 6

# 85.947 acres Campus Tract B (within Tract 1)

FIELD NOTES to describe the boundary of a 85.947-acre tract herein designated Tract VI, Campus "B", being out of the 478.551-acre remainder of a 483.158-acre tract known as Tract I as described in a deed to The Department of The Navy as recorded in Volume 2081, Page 483, Deed Records, Nueces County, Texas and being out of the L. Von Zacharias Survey 1, Abstract 271 and the T.H. Judson Survey 63, Abstract 177, both in San Patricio County, Texas, said 85.947-acre tract being more particularly described by metes and bounds as follows;

**BEGINNING** at a 5/8" steel rod set in a 40' offset from the centerline of South Coral Sea Road as constructed for the lower northeast corner of this tract and having coordinates of N 17192761.03, E 1404254.52, Texas State Plane Coordinates, South Zone, NAD 83, from which an OXY monument found for the northwest corner of a 1.62-acre tract described as "Parcel A" in a deed to Flint Hills as recorded in Clerks File #606859, Official Public Records, San Patricio County, Texas and an interior corner in the east line of said 478.551-acre tract bears S-78°-59'-23"-E, 788.23';

**THENCE,** S-21°-07'-17"-W, continuing along said 40' offset, a distance of **63.27**' to a 5/8" steel rod set for the point of curvature for a curve to the right from which the radius bears N-68°-52'-43"-W, 675.00', said curve having a central angle of 15°-05'-38" and a tangent of 89.43';

**THENCE**, continuing along said curve and 40' offset, an arc length of **177.82**' to a 5/8" steel rod set for the point of tangency;

**THENCE**, S-36°-12'-56"-W, continuing along 40' offset, a distance of **140.09'** to a 5/8" steel rod set for the point of curvature for a curve to the left from which the radius bears S-53°-47'-04"-E, 855.00', said curve having a central angle of 35°-56'-54" and a tangent of 277.38';

**THENCE**, continuing along said curve and 40' offset, an arc length of **536.44'** to a Mag nail set in asphalt paving for the point of tangency;

**THENCE,** S-00°-16'-01"-W, a distance of **268.99'** to a 5/8 steel rod set for the point of curvature for a curve to the right from which the radius bears N-89°-43'-59"-W, 1175.00', said curve having a central angle of 45°-21'-40" and a tangent of 491.05';

**THENCE**, continuing along said curve and 40' offset, an arc length of **930.25'** to a 5/8" steel rod set for the upper southeast corner of this tract and the point of compound curvature for a curve to the right from which the radius bears N-44°-22'-19"-W, 50.00', said curve having a central angle of 85°-00'-14" and a tangent of 45.82';

**THENCE**, continuing along said curve, an arc length of **74.18'** to a 5/8" steel rod set in a 4 0' offset from the centerline of Midway Road as constructed and the lower southeast corner of this tract for the point of reverse curvature for a curve to the left from which the radius bears S-40°-37'-58"-W, 505.00', said curve having a central angle of 39°-45'-31" and a tangent of 182.60';

**THENCE**, continuing along said curve and 40' offset, an arc length of **350.43**' to a 5/8" steel rod set for the point of tangency;

**THENCE,** N-89°-07'-35"-W, continuing along said 40' offset, a distance of **84.85'** to a 5/8" steel rod set for the point of curvature for a curve to the right from which the radius bears N-00°-52'-25"-E, 475.00', said curve having a central angle of 20°-14'-52" and a tangent of 84.81';

**THENCE**, continuing along said curve and 40' offset, an arc length of **167.86**' to a 5/8" steel rod set for the point of tangency;

**THENCE,** N-68°-52'-43"-W, continuing along said 40' offset, a distance of **201.09**' to a 5/8" steel rod set for the point of curvature for a curve to the left from which the radius bears S-21°-07'-17"-W, 530.00', said curve having a central angle of 07°-30'-56" and a tangent of 34.81';

**THENCE,** continuing along said curve and 4 0 ' offset, an arc length of **69.52**' to a 5/8" steel rod set for the point of tangency;

**THENCE,** N-76°-23'-38"-W, continuing along said 40' offset, a distance of **106.64'** to a 5/8" steel rod set for the point of curvature for a curve to the right from which the radius bears N-13°-36'-22"-E, 475.00', said curve having a central angle of 26°-57'-20" and a tangent of 113.84';

**THENCE**, continuing along said curve and 40' offset, an arc length of **223.47'** to a 5/8" steel rod set for the point of tangency;

**THENCE**, N-49°-26'-18"-W, continuing along 40' offset, a distance of **87.14**' to a 5/8" steel rod set for the point of curvature for a curve to the left from which the radius bears S-40°-33'-42"-W, 455.00', said curve having a central angle of 29°-59'-07" and a tangent of 121.85';

**THENCE**, continuing along said curve and 40' offset, an arc length of **238.12**' to a 5/8" steel rod set for the point of tangency;

**THENCE,** N-79°-25'-26"-W, continuing along said 40' offset, a distance of **24.84**' to a 5/8" steel rod set for the lower southwest corner of this tract and the point of curvature for a curve to the right from which the radius bears N-10°-34'-34"-E, 50.00', said curve having a central angle of 84°-40'-18" and a tangent of 45.55';

**THENCE,** continuing along said curve, an arc length of **73.89'** to a 5/8" steel rod set in a 40' offset from the centerline of Wisconsin Road as constructed for the upper southwest corner of this tract and for the point of tangency;

**THENCE,** N-05°-15'-II"-E, continuing along said 40' offset, a distance of **444.22'** to a 5/8" steel rod set for the point of curvature for a curve to the right from which the radius bears S-84°-44'-49"-E, 1175.00', said curve having a central angle of 39°-14'-33" and a tangent of 418.89';

**THENCE**, continuing along said curve and 40' offset, an arc length of **804.77'** to a 5/8" steel rod set for the point of tangency;

**THENCE**, N-44°-29'-44"-E, continuing along 40' offset, a distance of **30.41'** to a Mag nail set in asphalt paving for the point of curvature for a curve to the left from which the radius bears N-45°-30'-16"-W, 755.00', said curve having a central angle of 28°-08'-17" and a tangent of 189.21';

**THENCE,** continuing along said curve and 40' offset, an arc length of **370.78**' to a 5/8" steel rod set for the point of tangency;

**THENCE,** N-16°-21'-28"-E, continuing along said 40' offset, a distance of **152.49'** to a 5/8" steel rod set for the lower northwest corner of this tract and for the point of curvature for a curve to the right from which the radius bears S-73°-38'-32"-E, 375.00', said curve having a central angle of 94°-45'-51" and a tangent of 407.55';

**THENCE**, continuing along said curve, an arc length of **620.23'** to a 5/8" steel rod set in a 40' offset from the centerline of Ticonderoga Road as constructed for the upper northwest corner of this tract and for the point of tangency;

**THENCE**, S-68°-52'-43"-E, a distance of **1148.24'** to a 5/8" steel rod set for the upper northeast corner of this tract and for the point of curvature for a curve to the right from which the radius bears S-21°-07'-17"-W, 100.00', said curve having a central angle of 90°-00'-01" and a tangent of 100.00';

**THENCE,** continuing along said curve, an arc length of **157.08**′ to the **POINT OF BEGINNING** and containing 85.947-acres of land, more or less.

# Tract 7

# 5.28 acres Campus Tract C (within Tract 1)

FIELD NOTES to describe the boundary of a 5.280-acre tract herein designated Tract VII, Campus "C", being out of the 478.551-acre remainder of a 483.158-acre tract known as Tract I as described in a deed to The Department of The Navy as recorded in Volume 2081, Page 483, Deed Records, Nueces County, Texas and being out of the L. Von Zacharias. Survey 1, Abstract 271 in San Patricio County, Texas, said 5.280-acre tract being more particularly described by metes and bounds as follows;

**BEGINNING** at a 5/8" steel rod set for the northeast corner of this tract and having coordinates of N 17192157.44, E 1404820.86, Texas State Plane Coordinates, South Zone, NAD 83, from which an OXY monument found for the northwest corner of a 1.62-acre tract of land described as "Parcel A" in a deed to Flint Hills as recorded in Clerks File #606859, Official Public Records, San Patricio County, Texas bears S-68°-51'-20"-E, 30.00' andN-21°-08'-40"-E, 497.36';

THENCE, S-21°-08'-40"-W, a distance of 258.89' to a 5/8" steel rod set for the southeast corner of this tract;

**THENCE,** N-68°-51'-20"-W, a distance of **554.93'** to a drill hole set in concrete for an interior corner in the south line of this tract;

**THENCE**, S-21°-17'-40"-W, a distance of **35.01'** to a drill hole set in concrete for an exterior corner in the south line of this tract;

**THENCE**, N-68°-49'-05"-W, a distance of **197.93'** to a drill hole set in concrete 40' east of the centerline of South Coral Sea Road as constructed for the southwest corner of this tract, said point being the non-tangent point of curvature for a curve to the right from which the radius bears S-72°-59'-03"-E, 775.00', said curve having a central angle of 19°-11'-59" and a tangent of 131.08';

**THENCE,** continuing along said 40' offset and curve, an arc length of **259.70**' to a 5/8" steel rod set for the point of tangency;

**THENCE,** N-36°-12'-56"-E, continuing along said 40' offset, a distance of **140.09**' to a Mag nail set in asphalt paving for the point of curvature for a curve to the left from which the radius bears N-53°-47'-04"-W, 755.00', said curve having a central angle of 01°-00'-03" and a tangent of 6.60';

**THENCE,** continuing along said 40' offset and curve, an arc length of **13.19**' to a 5/8" steel rod set for the northwest corner of this tract;

**THENCE,** S-55°-00'-01"-E, a distance of **282.69**' to a drill hole set in concrete for the point of curvature for a curve to the left from which the radius bears N-34°-59'-59"-E, 202.50', said curve having a central angle of 13°-45'-14" and a tangent of 24.42';

THENCE, along said curve, an arc length of 48.61' to a 5/8" steel rod set for the point of tangency;

**THENCE,** S-68°-45'-15"-E, a distance of **60.33'** to a 5/8" steel rod set for the point of curvature for a curve to the left from which the radius bears N-21°-14'-45"-E, 20.00', said curve having a central angle of 89°-45'-14" and a tangent of 19.91';

**THENCE,** continuing along said 40' offset and curve, an arc length of **31.33**' to a drill hole set in concrete for the point of tangency;

**THENCE,** N-21°-29'-38"-E, a distance of **12.27**' to a 5/8" steel rod set for an exterior corner in the north line of this tract;

**THENCE,** S-68°-36'-41"-E, a distance of **23.78'** to a drill hole set in concrete for an exterior corner in the north line of this tract;

THENCE, S-20°-53'-41"-W, a distance of 30.14' to a Mag nail set in concrete for an interior corner of this tract;

**THENCE,** S-69°-08'-07"-E, a distance of **20.02'** to a 5/8" steel rod set for an exterior corner in the north line of this tract;

**THENCE,** S-21°-12'-41"-W, a distance of **39.89**' to a 5/8" steel rod set for an interior corner of this tract;

**THENCE,** S-68°-51'-20"-E, a distance of **241.64'** to the **POINT OF BEGINNING** and containing 5.280-acres of land, more or less.

# End of Exhibit "A"

# Exhibit "B"

Certificate of Merger and Name Change Certificate
(See Attached)

Page 1

# Delaware The First State

I, JEFFREY W. BULLOCK, SECRETARY OF STATE OF THE STATE OF
DELAWARE, DO HEREBY CERTIFY THE ATTACHED IS A TRUE AND CORRECT
COPY OF THE CERTIFICATE OF MERGER, WHICH MERGES:

"MODA INGLESIDE OIL TERMINAL, LLC", A DELAWARE LIMITED LIABILITY COMPANY,

WITH AND INTO "MODA INGLESIDE FACILITIES, LLC" UNDER THE

NAME OF "MODA INGLESIDE OIL TERMINAL, LLC", A LIMITED LIABILITY

COMPANY ORGANIZED AND EXISTING UNDER THE LAWS OF THE STATE OF

DELAWARE, AS RECEIVED AND FILED IN THIS OFFICE ON THE TWENTIETH

DAY OF JUNE, A.D. 2019, AT 9:56 O'CLOCK P.M.

AND I DO HEREBY FURTHER CERTIFY THAT THE EFFECTIVE DATE OF THE AFORESAID CERTIFICATE OF MERGER IS THE THIRTIETH DAY OF JUNE, A.D. 2019 AT 11:59 O'CLOCK P.M.



Authentication: 203082588

Date: 06-24-19

5130003 8100M SR# 20195575103

State of Delaware
Secretary of State
Division of Corporations
Delivered 09:47 PM 06/20/2019
FILED 09:56 PM 06/20/2019
SR 20195575103 - File Number 5130003

#### CERTIFICATE OF MERGER

OF

# MODA INGLESIDE OIL TERMINAL, LLC

#### WITH AND INTO

# MODA INGLESIDE FACILITIES, LLC

Pursuant to Title 6, Section 18-209 of the Delaware Limited Liability Act, the undersigned limited liability company executed the following Certificate of Merger:

**FIRST:** The name of the surviving limited liability company is MODA INGLESIDE FACILITIES, LLC, and the name of the limited liability company being merged into this surviving limited liability company is MODA INGLESIDE OIL TERMINAL, LLC.

**SECOND:** The Agreement and Plan of Merger has been approved, adopted, certified, executed and acknowledged by each of the constituent limited liability companies.

**THIRD:** The name of the surviving limited liability company is MODA INGLESIDE FACILITIES, LLC.

**FOURTH:** The surviving company's Certificate of Formation shall be amended in the merger, and the amendment to said Certificate of Formation shall be as set forth in <u>Exhibit A</u> attached hereto.

FIFTH: The merger is to become effective at 11:59 p.m. on June 30, 2019.

**SIXTH:** The Agreement and Plan of Merger is on file at 1000 Louisiana Street, Suite 7100, Houston, Texas 77002, the place of business of the surviving limited liability company.

**SEVENTH:** A copy of the Agreement and Plan of Merger will be furnished by the surviving limited liability company on request, without cost, to any member of the constituent limited liability companies.

IN WITNESS WHEREOF, said surviving limited liability company has caused this certificate to be signed by an authorized person, the 18th day of June 2019.

MODA INGLESIDE FACILITIES, LLC

Name: Jonathan Z. Ackerman

Title: Vice President and Chief Financial Officer

# CERTIFICATE OF AMENDMENT

OF

# MODA INGLESIDE FACILITIES, LLC

- 1. The name of the limited liability company is Moda Ingleside Facilities, LLC.
- 2. The Certificate of Formation of the limited liability company is hereby amended by striking out Article FIRST thereof in its entirety and by substituting in lieu of said Article the following new Article:

FIRST: The name of the limited liability company (hereinafter called the "limited liability company") is **Moda Ingleside Oil Terminal**, **LLC**.

IN WITNESS WHEREOF, the undersigned has caused this certificate to be signed by an authorized person, the 6th day of June 2019.

MODA INGLESIDE FACILITIES, LLC

Name: Jonathan Z. Ackerman

Title: Vice President and Chief Financial Officer

FILED AND RECORDED
OFFICIAL PUBLIC RECORDS

Gracie Alaniz

Gracie Alaniz-Gonzales County Clerk San Patricio County, Texas 07/15/2019 10:48 AM

Fee: \$150.00 690115 MERGER

# **Declaration of Name Change**

(Oxy Ingleside Energy Center, LLC to MODA Ingleside Facilities, LLC)

THE STATE OF TEXAS

KNOW ALL MEN BY THESE PRESENTS:

COUNTY OF SAN PATRICIO

That, MODA INGLESIDE FACILITIES, LLC, a Delaware limited liability company (f/n/a Oxy Ingleside Energy Center, LLC, which name change certificate is attached hereto as Exhibit "A") ("Owner"), is the current fee simple tile owner or easement holder of the following tracts of real property located in San Patricio County, Texas, as described as follows (collectively, the "Property"):

> Being all those certain tracts, lots, pieces, or parcels of land together with certain submerged land held by exclusive easements described in Error! Reference source not found."B" attached hereto and incorporated herein by this reference for all purposes.

Attached hereto is a true and correct copy of the Certificate of Amendment (Name Change) for Oxy Ingleside Energy Center, LLC to MODA Ingleside Facilities, LLC, submitted for recording to clarify and provide legal and construction notice of proper vesting of title to the Property.

Owner has duly executed, acknowledged and delivered this instrument as of February , 2019 (the "Effective Date").

# Owner:

Moda Ingleside Facilities, LLC

a Delaware limited liability company

(f/n/a Oxy Ingleside Energy Center, LLC)

STATE OF TEXAS	§	
	§	
COUNTY OF HARRIS	§	
	e Facilities, LLC, a ted the foregoing in	a Delaware limited liability company, on, being astrument as the act and deed of such company for
GIVEN UNDER M 2019.	MY HAND AND S	EAL OF OFFICE this <u>21</u> day of <u>February</u>
	M. GUERRERO	Curdy M Just Notary Public In and for the State of Texas

# **ATTACHMENTS:**

Exhibit "A" – Name Change Certificate of Oxy Ingleside Energy Center, LLC to MODA Ingleside Facilities, LLC

(Print Name of Notary Public Here)

Exhibit "B" - Property Legal Descriptions

# After Recording, Please Return To:

Jason Davis Crain, Caton & James, PC 1401 McKinney Street, 17<sup>th</sup> Floor Houston, Texas 77010-4035

Al Habriday

Hammed Commen

promoted 18

- - Millipani

Sindy M. CINCIPER

CINDY M SHERRERO CINDY M SHERRES Y MY COMMISSION EAPIRES Y A 2022 NOTARY ID: HINTAI?

# Exhibit "A"

Name Change Certificate
(See Attached)

Page 1

# Delaware The First State

I, JEFFREY W. BULLOCK, SECRETARY OF STATE OF THE STATE OF DELAWARE, DO HEREBY CERTIFY THE ATTACHED IS A TRUE AND CORRECT COPY OF THE CERTIFICATE OF AMENDMENT OF "OXY INGLESIDE ENERGY CENTER, LLC", CHANGING ITS NAME FROM "OXY INGLESIDE ENERGY CENTER, LLC" TO "MODA INGLESIDE FACILITIES, LLC", FILED IN THIS OFFICE ON THE FIRST DAY OF NOVEMBER, A.D. 2018, AT 2:37 O'CLOCK P.M.

5130003 8100 SR# 20187437541 Authentication: 203822066 Date: 11-02-18

State of Delaware Secretary of State Division of Corporations Delivered 02:37 PM 11/01/2018 FILED 02:37 PM 11/01/2018 SR 20187437541 - File Number 5130003

# STATE OF DELAWARE CERTIFICATE OF AMENDMENT

The Certificat	te of Formation of the limited liability company is hereby amende
s follows:	
Article I in its ent	of the Certificate of Formation is deleted tirety and replaced with the following:
"FIRST: 7 (hereinaft is Moda Ir	The name of the limited liability company ter called the "limited liability company") ngleside Facilities, LLC."
N WITNESS	S WHEREOF, the undersigned have executed this Certificate on
he 3/ 37	
	By: Smuth 3 Ca
	Authorized Person(s)

# Exhibit "B"

# **Property Legal Description**

(See Attached)

# Tract 1

# 378.83 acres (save except Campus Tracts A, B, & C)

FIELD NOTES to describe the boundary of a 378.83-acre tract of land, herein designated Tract I, being out of a 478.551-acre remainder of 483.158-acres known as Tract I as described in a deed to The Department of The Navy as recorded in Volume 2081, Page 483, Deed Records, Nueces County, Texas and being out of the L. Von Zacharias Survey 1, Abstract 271 and the T.H. Judson Survey 63, Abstract 177, both in San Patricio County, Texas, Save and Except a 8.496-acre tract herein designated Tract V, Campus "A", a 85.947-acre tract herein designated Tract VI, Campus "B" and a 5.280-acre tract herein designated Tract VII, Campus "C", said 378.83-acre tract being more particularly described by metes and bounds as follows;

**BEGINNING** at a concrete monument with a square brass plate stamped "14.86" found in the west right-of-way of F.M. Road 1069 at the southwest area of the intersection with F.M. 2725 for the most southerly northeast corner of this tract, said monument having coordinates of N 17195295.81, E 1406451.58, Texas State Plane Coordinates, South Zone, NAD 83;

**THENCE**, S-21°-18'-43"-W, along said west right-of-way, a distance of **1216.17'** to a concrete monument with a square brass plate found for a bend point in said right-of-way and a bend point in the east line of this tract;

**THENCE**, S-21°-09'-10"-W, continuing along said right-of-way and along the west line of a called 40-acre tract described in a deed to the State of Texas as recorded in Volume 195, Page 19, Deed Records, San Patricio County, Texas, at 541.46' pass a found concrete monument with a square brass plate, in all a distance of **1610.15'** to a concrete monument with a square brass plate found for an exterior corner in the east line of this tract;

**THENCE,** N-68°-51'-00"-W, a distance of **249.35'** to a concrete monument with a square brass plate found for an interior corner of this tract;

**THENCE,** S-21°-08'-35"-W, a distance of **191.54**' to a monument with a cap stamped "OXY Ingleside Property Holdings", herein after referred to as "an OXY monument", set at the time of this survey to replace the original found property marker in the north line of the current Flint Hills facility described in a deed to Koch Refining Company, L.P. as recorded in Clerks File #447427, Real Property Records, San Patricio County, Texas for an exterior of this tract;

**THENCE,** N-68°-54'-55"-W, at 86.04' pass a concrete monument with a square brass plate found for the northwest corner of said Flint Hills tract and the northeast corner of a 1.62-acre tract of land out of said Tract I described as Parcel A in a deed to Flint Hills Resources Corpus Christi, LLC as recorded in Clerks File #606859, Official Public Records, San Patricio, Texas, in all a distance of **105.04'** to an OXY monument set for an interior corner of this tract;

**THENCE**, S-21°-08'-40"-W, a distance of **2505.41**' to an OXY monument set for an interior corner of said Parcel A and an exterior corner of this tract;

**THENCE**, N-68°-51'-30"-W, a distance of **260.90'** to an OXY monument set for an exterior corner of said Parcel A and an interior corner of this tract;

**THENCE**, S-65°-41'-03"-W, a distance of **16.86'** to an OXY monument for an exterior corner of said Parcel A and an interior corner of this tract:

**THENCE**, S-21°-08'-50"-W, at 812.38' pass a 5/8" steel rod found for the southwest corner of said Parcel A and the northwest corner of Parcel B as recorded in the same deed, in all a distance of **855.93'** to an OXY monument set for an exterior corner of said Parcel B and an interior comer of this tract;

**THENCE,** S-81°-27'-49"-E, a distance of **20.23'** to an OXY monument set for an interior corner of said Parcel B and an exterior corner of this tract;

**THENCE**, S-07°-57'-56"-W, a distance of **138.38**' to an OXY monument set for an interior corner of said Parcel B and an exterior corner of this tract;

**THENCE**, N-82°-02'-54"-W, a distance of **168.65'** to an OXY monument set for an exterior corner of said Parcel B and an interior corner of this tract;

**THENCE**, S-07°-57'-06"-W, at 64.41' pass an OXY monument set for a 15.00' offset to the corner, in all a distance of **79.41'** to a point on the face of the bulkhead of the existing dock facility, now agreed on to be the location of the existing shoreline, said point being the northeast corner of Tract IV of this description, shown on the same plat as this Tract I and the southeast corner of this tract, said point having coordinates of N 17189367.17, E 1403379.78, Texas State Plane Coordinates, South Zone, NAD 83;

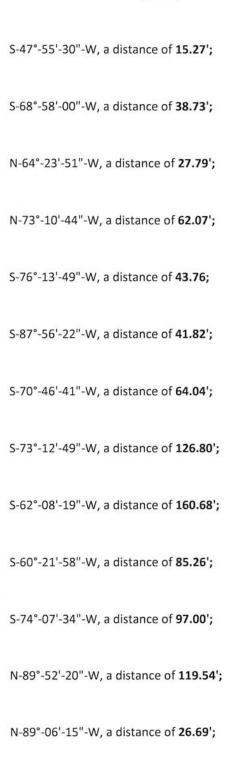
THENCE, along the south line of said Tract I, said line being the face of the bulkhead, the following calls;

N-82°-03'-17"-W, a distance of 1364.36';

N-69°-04'-59"-W, a distance of 79.86';

S-88°-09'-25"-W, a distance of 559.60';

**THENCE**, N-47°-31'-29"-W, continuing along said bulkhead line, a distance of **33.82'** to the point at which the bulkhead line meets the existing natural shoreline as determined by the 0.7' contour line, then continuing along said contour line the following calls;



**THENCE,** N-84°-55'-44"-W, continuing along the shoreline, a distance of **2.79**' to an unmarked point in the east boundary line of a called 98.44-acre tract described in a deed to Baker's Port, Inc. as recorded in Clerks File #353262, Real Property Records, San Patricio County, Texas for the northwest corner of said Tract IV and the southwest corner of this tract;

**THENCE,** N-21°-09'-21"-E, at 100.00' pass an OXY monument set on line for reference, at 156.92' pass a found concrete monument with a square brass plate, at 6308.78' pass an OXY monument set for the south right-of-way of F.M. 1069 as described in Clerks File #374150, Real Property Records, San Patricio County, Texas, in all a distance of **6628.43'** to a broken concrete monument found in the original south right-of-way of F.M. 1069 for the northeast corner of said 98.44-acre tract and for the northwest corner of this tract;

**THENCE**, N-88°-21'-05"-E, a distance of **3291.23**' to an OXY monument set for the most northerly northeast corner of this tract, said point being the point of curvature for a curve to the right from which the radius bears S-01°-38'-55"-E, 266.26, said curve having a central angle of 112°-57'-40" and non-tangent of 401.98';

**THENCE,** along said curve and right-of-way, an arc length of **524.94**' to the **POINT OF BEGINNING** and containing 478.551-acres of land of which 6.849-acres are within the right-of-way of F.M. 1069.

# SAVE AND EXCEPT TRACT V, CAMPUS "A"

FIELD NOTES to describe the boundary of a 8.496-acre tract herein designated Tract V, Campus "A", being out of the 478.551-acre remainder of a 483.158-acre tract known as Tract I as described in a deed to The Department of The Navy as recorded in Volume 2081, Page 483, Deed Records, Nueces County, Texas and being out of the L. Von Zacharias Survey 1, Abstract 271 and the T.H. Judson Survey 63, Abstract 177, both in San Patricio County, Texas, said 8.496-acre tract being more particularly described by metes and bounds as follows;

**BEGINNING** at a 5/8" steel rod set for the northwest corner of this tract and having coordinates of N 17193449.71, E 1402151.38, Texas State Plane Coordinates, South Zone, NAD 83, from which an OXY monument found in the south right-of-way of F.M. Road 1069 for the lower northwest corner of said 478.551-acre tract bears N-68°-50'-39"-W, 60.00' and N-21°-09'-21"-E, 2081.34';

**THENCE**, S-68°-50'-39"-E, a distance of **535.54'** to a 5/8" steel rod set 40' west of the centerline of Wisconsin Road as constructed for the northeast corner of this tract, said point being the non-tangent point of curvature for a curve to the left from which the radius bears S-48°-23'-39"-E, 455.00', said curve having a central angle of 25°-14'-53" and a tangent of 101.90';

**THENCE**, continuing along said curve and 40' offset, an arc length of **200.50**' to a 5/8" steel rod set for the point of tangency;

**THENCE,** S-16°-21'-28"-W, continuing along 40' offset, a distance of **152.49'** to a 5/8" steel rod set for the point of curvature for a curve to the right from which the radius bears N-73°-38'-32"-W, 675.00', said curve having a central angle of 28°-08'-16" and a tangent of 169.16';

**THENCE,** continuing along said curve and 40' offset, an arc length of **331.49**' to a 5/8" steel rod set for the point of tangency;

**THENCE,** S-44°-29'-44"-W, a distance of **30.41**' to a 5/8 steel rod set for the point of curvature for a curve to the left from which the radius bears S-45°-30'-16"-E, 1255.00', said curve having a central angle of 01°-24'-37" and a tangent of 15.45';

**THENCE,** continuing along said curve and 40' offset, an arc length of **30.89**' to a 5/8" steel rod set for the southeast corner of this tract;

THENCE, N-68°-50'-39"-W, a distance of 444.41' to a 5/8" steel rod set for the southwest corner of this tract;

THENCE, N-21°-09'-21"-E, a distance of **729.30'** to the **POINT OF BEGINNING** and containing 8.496-acres of land, more or less.

# SAVE AND EXCEPT TRACT VI, CAMPUS "B"

FIELD NOTES to describe the boundary of a 85.947-acre tract herein designated Tract VI, Campus "B", being out of the 478.551-acre remainder of a 483.158-acre tract known as Tract I as described in a deed to The Department of The Navy as recorded in Volume 2081, Page 483, Deed Records, Nueces County, Texas and being out of the L. Von Zacharias Survey 1, Abstract 271 and the T.H. Judson Survey 63, Abstract 177, both in San Patricio County, Texas, said 85.947-acre tract being more particularly described by metes and bounds as follows;

**BEGINNING** at a 5/8" steel rod set in a 40' offset from the centerline of South Coral Sea Road as constructed for the lower northeast corner of this tract and having coordinates of N 17192761.03, E 1404254.52, Texas State Plane Coordinates, South Zone, NAD 83, from which an OXY monument found for the northwest corner of a 1.62-acre tract described as "Parcel A" in a deed to Flint Hills as recorded in Clerks File #606859, Official Public Records, San Patricio County, Texas and an interior corner in the east line of said 478.551-acre tract bears S-78°-59'-23"-E, 788.23';

**THENCE**, S-21°-07'-17"-W, continuing along said 40' offset, a distance of **63.27'** to a 5/8" steel rod set for the point of curvature for a curve to the right from which the radius bears N-68°-52'-43"-W, 675.00', said curve having a central angle of 15°-05'-38" and a tangent of 89.43';

**THENCE**, continuing along said curve and 40' offset, an arc length of **177.82**' to a 5/8" steel rod set for the point of tangency;

**THENCE**, S-36°-12'-56"-W, continuing along 40' offset, a distance of **140.09**' to a 5/8" steel rod set for the point of curvature for a curve to the left from which the radius bears S-53°-47'-04"-E, 855.00', said curve having a central angle of 35°-56'-54" and a tangent of 277.38';

**THENCE**, continuing along said curve and 40' offset, an arc length of **536.44**' to a Mag nail set in asphalt paving for the point of tangency;

**THENCE**, S-00°-16'-01"-W, a distance of **268.99**' to a 5/8 steel rod set for the point of curvature for a curve to the right from which the radius bears N-89°-43'-59"-W, 1175.00', said curve having a central angle of 45°-21'-40" and a tangent of 491.05';

**THENCE**, continuing along said curve and 40' offset, an arc length of **930.25'** to a 5/8" steel rod set for the upper southeast corner of this tract and the point of compound curvature for a curve to the right from which the radius bears N-44°-22'-19"-W, 50.00', said curve having a central angle of 85°-00'-14" and a tangent of 45.82';

**THENCE**, continuing along said curve, an arc length of **74.18**' to a 5/8" steel rod set in a 40' offset from the centerline of Midway Road as constructed and the lower southeast corner of this tract for the point of reverse curvature for a curve to the left from which the radius bears S-40°-37'-58"-W, 505.00', said curve having a central angle of 39°-45'-31" and a tangent of 182.60';

**THENCE,** continuing along said curve and 40' offset, an arc length of **350.43**' to a 5/8" steel rod set for the point of tangency;

**THENCE**, N-89°-07'-35"-W, continuing along said 40' offset, a distance of **84.85**' to a 5/8" steel rod set for the point of curvature for a curve to the right from which the radius bears N-00°-52'-25"-E, 475.00', said curve having a central angle of 20°-14'-52" and a tangent of 84.81';

**THENCE**, continuing along said curve and 40' offset, an arc length of **167.86**' to a 5/8" steel rod set for the point of tangency;

**THENCE**, N-68°-52'-43"-W, continuing along said 40' offset, a distance of **201.09'** to a 5/8" steel rod set for the point of curvature for a curve to the left from which the radius bears S-21°-07'-17"-W, 530.00', said curve having a central angle of 07°-30'-56" and a tangent of 34.81';

**THENCE,** continuing along said curve and 4 0 ' offset, an arc length of **69.52**' to a 5/8" steel rod set for the point of tangency;

**THENCE,** N-76°-23'-38"-W, continuing along said 40' offset, a distance of **106.64'** to a 5/8" steel rod set for the point of curvature for a curve to the right from which the radius bears N-13°-36'-22"-E, 475.00', said curve having a central angle of 26°-57'-20" and a tangent of 113.84';

**THENCE,** continuing along said curve and 40' offset, an arc length of **223.47**' to a 5/8" steel rod set for the point of tangency;

**THENCE,** N-49°-26'-18"-W, continuing along 40' offset, a distance of **87.14**' to a 5/8" steel rod set for the point of curvature for a curve to the left from which the radius bears S-40°-33'-42"-W, 455.00', said curve having a central angle of 29°-59'-07" and a tangent of 121.85';

**THENCE,** continuing along said curve and 40' offset, an arc length of **238.12**' to a 5/8" steel rod set for the point of tangency;

**THENCE**, N-79°-25'-26"-W, continuing along said 40' offset, a distance of **24.84**' to a 5/8" steel rod set for the lower southwest corner of this tract and the point of curvature for a curve to the right from which the radius bears N-10°-34'-34"-E, 50.00', said curve having a central angle of 84°-40'-18" and a tangent of 45.55';

**THENCE,** continuing along said curve, an arc length of **73.89'** to a 5/8" steel rod set in a 40' offset from the centerline of Wisconsin Road as constructed for the upper southwest corner of this tract and for the point of tangency;

**THENCE**, N-05°-15'-II"-E, continuing along said 40' offset, a distance of **444.22'** to a 5/8" steel rod set for the point of curvature for a curve to the right from which the radius bears S-84°-44'-49"-E, 1175.00', said curve having a central angle of 39°-14'-33" and a tangent of 418.89';

**THENCE**, continuing along said curve and 40' offset, an arc length of **804.77'** to a 5/8" steel rod set for the point of tangency;

**THENCE**, N-44°-29'-44"-E, continuing along 40' offset, a distance of **30.41'** to a Mag nail set in asphalt paving for the point of curvature for a curve to the left from which the radius bears N-45°-30'-16"-W, 755.00', said curve having a central angle of 28°-08'-17" and a tangent of 189.21';

**THENCE**, continuing along said curve and 40' offset, an arc length of **370.78'** to a 5/8" steel rod set for the point of tangency;

**THENCE**, N-16°-21'-28"-E, continuing along said 40' offset, a distance of **152.49**' to a 5/8" steel rod set for the lower northwest corner of this tract and for the point of curvature for a curve to the right from which the radius bears S-73°-38'-32"-E, 375.00', said curve having a central angle of 94°-45'-51" and a tangent of 407.55';

**THENCE**, continuing along said curve, an arc length of **620.23'** to a 5/8" steel rod set in a 40' offset from the centerline of Ticonderoga Road as constructed for the upper northwest corner of this tract and for the point of tangency;

**THENCE**, S-68°-52'-43"-E, a distance of **1148.24'** to a 5/8" steel rod set for the upper northeast corner of this tract and for the point of curvature for a curve to the right from which the radius bears S-21°-07'-17"-W, 100.00', said curve having a central angle of 90°-00'-01" and a tangent of 100.00';

**THENCE**, continuing along said curve, an arc length of **157.08**′ to the **POINT OF BEGINNING** and containing 85.947-acres of land, more or less.

# SAVE AND EXCEPT TRACT VII, CAMPUS "C"

FIELD NOTES to describe the boundary of a 5.280-acre tract herein designated Tract VII, Campus "C", being out of the 478.551-acre remainder of a 483.158-acre tract known as Tract I as described in a deed to The Department of The Navy as recorded in Volume 2081, Page 483, Deed Records, Nueces County, Texas and being out of the L. Von Zacharias. Survey 1, Abstract 271 in San Patricio County, Texas, said 5.280-acre tract being more particularly described by metes and bounds as follows;

**BEGINNING** at a 5/8" steel rod set for the northeast corner of this tract and having coordinates of N 17192157.44, E 1404820.86, Texas State Plane Coordinates, South Zone, NAD 83, from which an OXY monument found for the northwest corner of a 1.62-acre tract of land described as "Parcel A" in a deed to Flint Hills as recorded in Clerks File #606859, Official Public Records, San Patricio County, Texas bears S-68°-51'-20"-E, 30.00' andN-21°-08'-40"-E, 497.36';

THENCE, S-21°-08'-40"-W, a distance of 258.89' to a 5/8" steel rod set for the southeast corner of this tract;

**THENCE**, N-68°-51'-20"-W, a distance of **554.93'** to a drill hole set in concrete for an interior corner in the south line of this tract;

**THENCE**, S-21°-17'-40"-W, a distance of **35.01'** to a drill hole set in concrete for an exterior corner in the south line of this tract;

**THENCE,** N-68°-49'-05"-W, a distance of **197.93'** to a drill hole set in concrete 40' east of the centerline of South Coral Sea Road as constructed for the southwest corner of this tract, said point being the non-tangent point of curvature for a curve to the right from which the radius bears S-72°-59'-03"-E, 775.00', said curve having a central angle of 19°-11'-59" and a tangent of 131.08';

**THENCE**, continuing along said 40' offset and curve, an arc length of **259.70**' to a 5/8" steel rod set for the point of tangency;

**THENCE,** N-36°-12'-56"-E, continuing along said 40' offset, a distance of **140.09**' to a Mag nail set in asphalt paving for the point of curvature for a curve to the left from which the radius bears N-53°-47'-04"-W, 755.00', said curve having a central angle of 01°-00'-03" and a tangent of 6.60';

**THENCE**, continuing along said 40' offset and curve, an arc length of **13.19**' to a 5/8" steel rod set for the northwest corner of this tract;

**THENCE,** S-55°-00'-01"-E, a distance of **282.69'** to a drill hole set in concrete for the point of curvature for a curve to the left from which the radius bears N-34°-59'-59"-E, 202.50', said curve having a central angle of 13°-45'-14" and a tangent of 24.42';

THENCE, along said curve, an arc length of 48.61' to a 5/8" steel rod set for the point of tangency;

**THENCE,** S-68°-45'-15"-E, a distance of **60.33'** to a 5/8" steel rod set for the point of curvature for a curve to the left from which the radius bears N-21°-14'-45"-E, 20.00', said curve having a central angle of 89°-45'-14" and a tangent of 19.91';

**THENCE**, continuing along said 40' offset and curve, an arc length of **31.33'** to a drill hole set in concrete for the point of tangency;

**THENCE**, N-21°-29'-38"-E, a distance of **12.27**' to a 5/8" steel rod set for an exterior corner in the north line of this tract;

**THENCE**, S-68°-36'-41"-E, a distance of **23.78'** to a drill hole set in concrete for an exterior corner in the north line of this tract;

THENCE, S-20°-53'-41"-W, a distance of 30.14' to a Mag nail set in concrete for an interior corner of this tract;

**THENCE,** S-69°-08'-07"-E, a distance of **20.02'** to a 5/8" steel rod set for an exterior corner in the north line of this tract;

THENCE, S-21°-12'-41"-W, a distance of 39.89' to a 5/8" steel rod set for an interior corner of this tract;

**THENCE,** S-68°-51'-20"-E, a distance of **241.64**' to the **POINT OF BEGINNING** and containing 5.280-acres of land, more or less.

#### Tract 2

# 435.7 acres (undeveloped tract)

FIELD NOTES to describe the boundary of a 435.7-acre tract, herein called Tract II, being the 258.879-acre "Exhibit A" in a correction deed to The Port of Corpus Christi Authority as recorded in Clerks File #512869, Real Property Records, San Patricio County, Texas, 74.71-acres as described in a deed to The Port of Corpus Christi Authority as recorded in Clerks File #353260, Real Property Records, San Patricio County, Texas, a called 98.44-acre tract described in a deed to The Port of Corpus Christi Authority as recorded in Clerks File #353262, Real Property Records, San Patricio County, Texas and a called 3.861-acre tract described in a quitclaim deed to The Port of Corpus Christi Authority as recorded in Clerks File #508819, Real Property Records, San Patricio County, Texas, all being out of the L. Von Zacharias Survey 1, Abstract 271, the T.H. Judson Survey 63, Abstract 177, the J. Robinson Survey, Abstract 225 and the T.T. Williamson Survey, Abstract 295, all in San Patricio County, Texas, said 435.7-acre tract being more particularly described by metes and bounds as follows:

**BEGINNING** at a broken concrete monument found in the original south right-of-way of F.M. Road 1069 for the northwest corner of a called 483.158-acre tract of land described as Tract I in a deed to the Department of the Navy as recorded in Volume 2081, Page 483, Deed Records, Nueces County, Texas and the northeast corner of this tract, said monument having coordinates of N 17195564.17, E 1402905.32, Texas State Plane Coordinates, South Zone, NAD 83;

**THENCE,** S-21°-09'-21"-W, at 162.72' pass a monument with a cap stamped "OXY Ingleside Property Holdings", herein after referred to as "an OXY monument", set at the time of this survey to replace the original found property marker in the existing south right-of-way of F.M. 1069 for the southeast corner of a tract described in Clerks File #383009, Real Property Records, San Patricio County, Texas, at 6471.50' pass a found concrete monument with a square brass plate previously set for reference, at 6528.43' pass an OXY monument set online for reference, in all a distance of **6628.43'** to an unmarked point on the existing shoreline for the southeast corner of this tract and being the beginning of the state land boundary as measured along the 0.7' contour;

**THENCE**, along the north line of a 29.26-acre tract, herein called Tract III, said line being the 0.7' contour as observed on this date, the following calls;

N-84°-55'-44"-W, a distance of **90.28'**;

N-80°-56'-04"-W, a distance of **90.53'**;

N-73°-42'-00"-W, a distance of **117.72'**;

N-76°-25'-18"-W, a distance of **94.85'**;

```
N-79°-09'-39"-W, a distance of 99.99';
N-81°-46'-03"-W, a distance of 83.76';
N-82°-55'-50"-W, a distance of 74.82';
S-85°-18'-45"-W, a distance of 71.05';
S-89°-06'-28"-W, a distance of 75.93';
S-89°-05'-16"-W, a distance of 91.98;
N-83°-3l'-46"-W, a distance of 91.98;
N-67°-25'-49"-W, a distance of 95.44';
```

**THENCE**, N-52°-26'-36"-W, a distance of **31.20'** to an unmarked point which is the point of intersection of the current shoreline and a line created to parallel the east line of this tract for the northwest corner of said Tract III and the southwest corner of this tract;

**THENCE,** N-21°-09'-21"-E, at 30.00' set an OXY monument online for reference, in all a distance of **71.36'** to an OXY monument set for the southwest corner of said 3.861-acre tract and an interior corner of this tract;

**THENCE,** N-01°-14'-20"-W, along a line which is the extension of the east right-of-way of Rustic Avenue as shown on the plat of Ingleside Townsite as recorded in Volume 5, Page 39, Map Records, San Patricio County, Texas, at 316.16' pass the northwest corner of said 3.861-acre tract and the southwest corner of said 258.879-acre tract, from this point continuing along said right-of-way as platted (70' r.o.w.), in all a distance of **898.51**' to an OXY monument set in the northeast right-of-way of Live Oak Street (50' r.o.w.) as shown on said plat for an interior corner of this tract;

**THENCE**, N-53°-28'-10"-W, along said right-of-way, a distance of **2425.49**' to an OXY monument set in the southeast right-of-way of Wildwood Drive (50' r.o.w.) as shown on said plat for an exterior corner in the west line of this tract;

**THENCE**, N-36°-31'-10"-E, along said right-of-way, a distance of **349.90'** to an OXY monument set in the northeast right-of-way of Ebony Street (49.90' r.o.w.) as shown on said plat for an interior corner in the west line of this tract;

**THENCE,** N-53°-28'-50"-W, along said right-of-way, a distance of **210.00**' to an OXY monument set for the south corner of Lot 1, Block 105, as shown on the old map of Ingleside Townsite as recorded in Volume 2, Pages 5 and 6, Map Records, San Patricio County, several blocks of which have been vacated except those portions of Blocks 105 and 93 as described in a Cession Agreement recorded in Clerks File 587749, Real Property Records, San Patricio County, Texas and for an exterior corner in the west line of this tract;

**THENCE,** N-36°-31'-10"-E, a distance of **300.00'** to an OXY monument set for the east corner of Lot 6 in said Block 105 and the southwest right-of-way of Fifteenth Street (unopened 49.90' r.o.w.) for an exterior corner in the west line of this tract;

**THENCE,** S-53°-28'-50"-E, along said right-of-way, a distance of **10.00'** to an OXY monument set in the centerline of a 20' wide alley shown on said plat for an interior corner in the west line of this tract;

**THENCE,** N-36°-31'-10"-E, along the center of said alley, a distance of **150.32'** to an OXY monument set found for an interior corner in the west line of this tract;

**THENCE,** N-53°-28'-50"-W, at 10' pass the east corner of Lot 5, Block 93 of said subdivision, in all a distance of **149.64'** to an OXY monument set in the south right-of-way of Starlight Drive (50' r.o.w.) for the north corner of said Lot 5 and an exterior corner in the west line of this tract;

**THENCE**, N-36°-30'-45"-E, along said right-of-way, a distance of **2782.72'** to an OXY monument set in said east right-of-way of Rustic Avenue for an interior corner in the west line of this tract;

**THENCE,** N-01°-13'-43"-W, along said right-of-way, at 392.73 pass an OXY monument set in the existing south right-of-way of F.M. 1069, in all a distance of **402.73'** to an OXY monument set in the original south right-of-way of said F.M. 1069 for the northwest corner of this tract;

**THENCE,** N-88°-21'-05"-E, along said original right-of-way, a distance of **3609.81**' to the **POINT OF BEGINNING** and containing 435.7-acres of land of which 3.677-acres are within the right-of-way of F.M. 1069.

#### Tract 3

# 29.26 acres (submerged land for dock)

# **EXCLUSIVE EASEMENT**

A 29.26 acre tract of submerged land. more or less, herein called Tract III, being out or the called 10.301.37-acre tract of submerged land conveyed by The State of Texas to Nueces County Navigation District No. 1 by Patent 217 dated January 24, 1950 us recorded in Volume 455, Page 586. Deed Records Nueces County Texas said 29.26-acre tract or submerged land being more particularly described by metes and bounds as follows:

**BEGINNING** at an unmarked point being the southeast corner of Tract II of this survey and the northeast corner of this Tract III. said point having coordinates of N 17189382.49, E 1400513.08, Texas State Plane Coordinates. South Zone. NAD 83;

**THENCE**, S-21°-09′-21″-W along the west line or said Tract IV of this survey, a distance of **1196.58**′ to a point in the Port of Corpus Christi bulkhead line for the southeast comer of this tract;

**THENCE**, N-76°-58' -15"-W. along said bulkhead line, a distance of **116.29'** to a point for the southwest corner or this tract;

**THENCE**, N-21°-09'-'21'E, along a line created to the parallel with the east line or this tract, a distance of **1118.51**' to an unmarked corner on the existing shoreline for the northwest corner of this tract and being the beginning of the state land boundary as measured along the 0.7' contour, said point having coordinates of N 171119561.34. E 1399397.35, Texas State Plane Coordinates, South Zone, NAD 83;

**THENCE,** along the 0.7' contour as observed on this date and the south line or said Tract 11 of this survey, the following calls:

S-S2°-26' -16"-E, a distance of 31.20':

S-67°-25'-49"-E, a distance of 95.44':

S-83°-31' -46"-E, a distance of 125.10':

N-89°-05"-16"'-E, a distance of 91.98';

```
N-89°-06' -28"-E. a distance of 75.93';

N-85°-18'-45"-E, a distance of 71.05';

S-82°-55'-50"- E, a distance of 74.82';

S-81°-46'-03"-E, a distance of 83.76;

S-79°-09'-39"-E, a distance of 99.99';

S-76°-25'-18"-E, a distance of 94.85';

S-73°-42'-00"-E, a distance of 117.72';
```

S-80°-56' -04"-E, a distance of 90.53';

THENCE, S-84°-55'-44"-E, a distance of 90.28' to the POINT OF BEGINNING and containing 29.26-acres by calculation.

### 84.33 acres (submerged land - existing docks)

#### **EXCLUSIVE EASEMENT**

An 84.33 acre tract of submerged land. more or less, herein designated Tract IV, being out of 9.3457-acres of submerged land known as Tract II described in a deed to The. Department of The Navy as recorded in Volume 2081, Page 483, Deed Records, Nueces County, Texas and being out of the called 10,301.37-acre tract of submerged land conveyed by (The State of Texas to Nueces County Navigation District No. 1 by Patent 217 dated January 24, 1950 as recorded in Volume 455, Page 586, Deed Records, Nueces County, Texas, said 84.33-acre tract being more particularly described by metes and bounds as follows:

**BEGINNING** at an unmarked point being the southwest corner of Tract I of this survey and the northwest comer of this tract and being the beginning of the state land boundary as measured along the 0.7' contour, said point having coordinates of N I7189382.49, E 1400513.08, Texas Stace Plane Coordinates, South Zone, NAD 83;

THENCE, along the south line of said Tract I and said 0.7' contour °line, the following calls;

S-84°-55'-44"-E. a distance of 2,79';

S-89°-06'-15"-E, a distance of 119.54';

N-74°-07'-34"-E, a distance of 97.00';

N-60°-21'-58"-E, a distance of 85.26';

N·62°-08'-19"-E, a distance of 160.68';

N-73°-12'-49"-E, a distance of 126.80';

N-70°-46'-41"-E, a distance of 64.04;

```
N-87'-56'-22"-E, a distance of 41.82';
N-76°-13'-49"-E, a distance of 43.76';
S-73°-10'-44"-E, a distance of 62.07';
S-64°-23"-51"-E, a distance of 27. 79';
N-68°-58'-00"-E, a distance of 38.73';
```

**THENCE**, N-47°-55′-30″-E, continuing along said shoreline to the point where it meets the bulkhead of the existing dock facility, now agreed on to be the location of the existing shoreline, a distance of **15.27**′ and continuing along the face of the bulkhead the following calls;

```
S-47°-31'-29"-E, a distance of 33.82';
N-88°-09'-25"-E, a distance of 559.60';
```

S-69°-04'-59"-E, a distance of 79.86';

THENCE, S-82°-03'- I7"·E, continuing along said bulkhead line, a distance of I364.36' to a point in the west line of a 8.86-acrc tract described as Lease "A" in a deed to Flint Hills Resources Corpus Christi; LLC as recorded in Clerks File #606859, Official Public Records, San Patricio County, Texas for a southeast corner of said Tract I and the northeast corner of this tract, said point having coordinates of N 17189382.49, E 1400513.08, Texas Stale Plane Coordinates, South Zone, NAD 83;

**THENCE**, S-07°-57'-06"-W, along the west line of said Lease "A", a distance of **808.37'** to a point in the Port of Corpus Christi bulkhead line for the southwest corner of said Lease "A" and the southeast corner of this tract;

**THENCE**, S-77°-33'-29"-W, along said bulkhead line, a distance of **2350.24**' to a bend point in said bulkhead line and a bend point in the south line of this tract;

**THENCE**, N-76°-58′-15"-W, continuing along said bulkhead line, a distance of **915.24**′ to a point for the southwest comer of this tract;

THENCE, N-21"-09'-21"-E, along a line parallel with the west line of said Tract I, a distance of **1196.58'** to the **POINT OF BEGINNIG** and containing 84.33-acres by calculation.

## 8.496 acres Campus Tract A (within Tract 1)

FIELD NOTES to describe the boundary of a 8.496-acre tract herein designated Tract V, Campus "A", being out of the 478.551-acre remainder of a 483.158-acre tract known as Tract I as described in a deed to The Department of The Navy as recorded in Volume 2081, Page 483, Deed Records, Nueces County, Texas and being out of the L. Von Zacharias Survey 1, Abstract 271 and the T.H. Judson Survey 63, Abstract 177, both in San Patricio County, Texas, said 8.496-acre tract being more particularly described by metes and bounds as follows;

**BEGINNING** at a 5/8" steel rod set for the northwest corner of this tract and having coordinates of N 17193449.71, E 1402151.38, Texas State Plane Coordinates, South Zone, NAD 83, from which an OXY monument found in the south right-of-way of F.M. Road 1069 for the lower northwest corner of said 478.551-acre tract bears N-68°-50'-39"-W, 60.00' and N-21°-09'-21"-E, 2081.34';

**THENCE,** S-68°-50'-39"-E, a distance of **535.54'** to a 5/8" steel rod set 40' west of the centerline of Wisconsin Road as constructed for the northeast corner of this tract, said point being the non-tangent point of curvature for a curve to the left from which the radius bears S-48°-23'-39"-E, 455.00', said curve having a central angle of 25°-14'-53" and a tangent of 101.90';

**THENCE,** continuing along said curve and 40' offset, an arc length of **200.50**' to a 5/8" steel rod set for the point of tangency;

**THENCE,** S-16°-21'-28"-W, continuing along 40' offset, a distance of **152.49**' to a 5/8" steel rod set for the point of curvature for a curve to the right from which the radius bears N-73°-38'-32"-W, 675.00', said curve having a central angle of 28°-08'-16" and a tangent of 169.16';

**THENCE,** continuing along said curve and 40' offset, an arc length of **331.49**' to a 5/8" steel rod set for the point of tangency;

**THENCE,** S-44°-29'-44"-W, a distance of **30.41**' to a 5/8 steel rod set for the point of curvature for a curve to the left from which the radius bears S-45°-30'-16"-E, 1255.00', said curve having a central angle of 01°-24'-37" and a tangent of 15.45';

**THENCE**, continuing along said curve and 40' offset, an arc length of **30.89**' to a 5/8" steel rod set for the southeast corner of this tract;

THENCE, N-68°-50'-39"-W, a distance of 444.41' to a 5/8" steel rod set for the southwest corner of this tract;

**THENCE,** N-21°-09'-21"-E, a distance of **729.30'** to the **POINT OF BEGINNING** and containing 8.496-acres of land, more or less.

#### 85.947 acres Campus Tract B (within Tract 1)

FIELD NOTES to describe the boundary of a 85.947-acre tract herein designated Tract VI, Campus "B", being out of the 478.551-acre remainder of a 483.158-acre tract known as Tract I as described in a deed to The Department of The Navy as recorded in Volume 2081, Page 483, Deed Records, Nueces County, Texas and being out of the L. Von Zacharias Survey 1, Abstract 271 and the T.H. Judson Survey 63, Abstract 177, both in San Patricio County, Texas, said 85.947-acre tract being more particularly described by metes and bounds as follows;

**BEGINNING** at a 5/8" steel rod set in a 40' offset from the centerline of South Coral Sea Road as constructed for the lower northeast corner of this tract and having coordinates of N 17192761.03, E 1404254.52, Texas State Plane Coordinates, South Zone, NAD 83, from which an OXY monument found for the northwest corner of a 1.62-acre tract described as "Parcel A" in a deed to Flint Hills as recorded in Clerks File #606859, Official Public Records, San Patricio County, Texas and an interior corner in the east line of said 478.551-acre tract bears S-78°-59'-23"-E, 788.23';

**THENCE**, S-21°-07'-17"-W, continuing along said 40' offset, a distance of **63.27**' to a 5/8" steel rod set for the point of curvature for a curve to the right from which the radius bears N-68°-52'-43"-W, 675.00', said curve having a central angle of 15°-05'-38" and a tangent of 89.43';

**THENCE**, continuing along said curve and 40' offset, an arc length of **177.82**' to a 5/8" steel rod set for the point of tangency;

**THENCE**, S-36°-12'-56"-W, continuing along 40' offset, a distance of **140.09'** to a 5/8" steel rod set for the point of curvature for a curve to the left from which the radius bears S-53°-47'-04"-E, 855.00', said curve having a central angle of 35°-56'-54" and a tangent of 277.38';

**THENCE,** continuing along said curve and 40' offset, an arc length of **536.44**' to a Mag nail set in asphalt paving for the point of tangency;

**THENCE,** S-00°-16'-01"-W, a distance of **268.99**' to a 5/8 steel rod set for the point of curvature for a curve to the right from which the radius bears N-89°-43'-59"-W, 1175.00', said curve having a central angle of 45°-21'-40" and a tangent of 491.05';

**THENCE**, continuing along said curve and 40' offset, an arc length of **930.25'** to a 5/8" steel rod set for the upper southeast corner of this tract and the point of compound curvature for a curve to the right from which the radius bears N-44°-22'-19"-W, 50.00', said curve having a central angle of 85°-00'-14" and a tangent of 45.82';

**THENCE**, continuing along said curve, an arc length of **74.18**' to a 5/8" steel rod set in a 40' offset from the centerline of Midway Road as constructed and the lower southeast corner of this tract for the point of reverse curvature for a curve to the left from which the radius bears S-40°-37'-58"-W, 505.00', said curve having a central angle of 39°-45'-31" and a tangent of 182.60';

**THENCE**, continuing along said curve and 40' offset, an arc length of **350.43'** to a 5/8" steel rod set for the point of tangency;

**THENCE**, N-89°-07'-35"-W, continuing along said 40' offset, a distance of **84.85**' to a 5/8" steel rod set for the point of curvature for a curve to the right from which the radius bears N-00°-52'-25"-E, 475.00', said curve having a central angle of 20°-14'-52" and a tangent of 84.81';

**THENCE,** continuing along said curve and 40' offset, an arc length of **167.86**' to a 5/8" steel rod set for the point of tangency;

**THENCE,** N-68°-52'-43"-W, continuing along said 40' offset, a distance of **201.09**' to a 5/8" steel rod set for the point of curvature for a curve to the left from which the radius bears S-21°-07'-17"-W, 530.00', said curve having a central angle of 07°-30'-56" and a tangent of 34.81';

**THENCE,** continuing along said curve and 4 0 ' offset, an arc length of **69.52**' to a 5/8" steel rod set for the point of tangency;

**THENCE,** N-76°-23'-38"-W, continuing along said 40' offset, a distance of **106.64**' to a 5/8" steel rod set for the point of curvature for a curve to the right from which the radius bears N-13°-36'-22"-E, 475.00', said curve having a central angle of 26°-57'-20" and a tangent of 113.84';

**THENCE**, continuing along said curve and 40' offset, an arc length of **223.47**' to a 5/8" steel rod set for the point of tangency;

**THENCE**, N-49°-26'-18"-W, continuing along 40' offset, a distance of **87.14**' to a 5/8" steel rod set for the point of curvature for a curve to the left from which the radius bears S-40°-33'-42"-W, 455.00', said curve having a central angle of 29°-59'-07" and a tangent of 121.85';

**THENCE**, continuing along said curve and 40' offset, an arc length of **238.12**' to a 5/8" steel rod set for the point of tangency;

**THENCE,** N-79°-25'-26"-W, continuing along said 40' offset, a distance of **24.84**' to a 5/8" steel rod set for the lower southwest corner of this tract and the point of curvature for a curve to the right from which the radius bears N-10°-34'-34"-E, 50.00', said curve having a central angle of 84°-40'-18" and a tangent of 45.55';

**THENCE**, continuing along said curve, an arc length of **73.89**' to a 5/8" steel rod set in a 40' offset from the centerline of Wisconsin Road as constructed for the upper southwest corner of this tract and for the point of tangency;

**THENCE,** N-05°-15'-II"-E, continuing along said 40' offset, a distance of **444.22'** to a 5/8" steel rod set for the point of curvature for a curve to the right from which the radius bears S-84°-44'-49"-E, 1175.00', said curve having a central angle of 39°-14'-33" and a tangent of 418.89';

**THENCE**, continuing along said curve and 40' offset, an arc length of **804.77'** to a 5/8" steel rod set for the point of tangency;

**THENCE,** N-44°-29'-44"-E, continuing along 40' offset, a distance of **30.41**' to a Mag nail set in asphalt paving for the point of curvature for a curve to the left from which the radius bears N-45°-30'-16"-W, 755.00', said curve having a central angle of 28°-08'-17" and a tangent of 189.21';

**THENCE**, continuing along said curve and 40' offset, an arc length of **370.78'** to a 5/8" steel rod set for the point of tangency;

**THENCE,** N-16°-21'-28"-E, continuing along said 40' offset, a distance of **152.49'** to a 5/8" steel rod set for the lower northwest corner of this tract and for the point of curvature for a curve to the right from which the radius bears S-73°-38'-32"-E, 375.00', said curve having a central angle of 94°-45'-51" and a tangent of 407.55';

**THENCE**, continuing along said curve, an arc length of **620.23'** to a 5/8" steel rod set in a 40' offset from the centerline of Ticonderoga Road as constructed for the upper northwest corner of this tract and for the point of tangency;

**THENCE**, S-68°-52'-43"-E, a distance of **1148.24'** to a 5/8" steel rod set for the upper northeast corner of this tract and for the point of curvature for a curve to the right from which the radius bears S-21°-07'-17"-W, 100.00', said curve having a central angle of 90°-00'-01" and a tangent of 100.00';

**THENCE**, continuing along said curve, an arc length of **157.08'** to the **POINT OF BEGINNING** and containing 85.947-acres of land, more or less.

## 5.28 acres Campus Tract C (within Tract 1)

FIELD NOTES to describe the boundary of a 5.280-acre tract herein designated Tract VII, Campus "C", being out of the 478.551-acre remainder of a 483.158-acre tract known as Tract I as described in a deed to The Department of The Navy as recorded in Volume 2081, Page 483, Deed Records, Nueces County, Texas and being out of the L. Von Zacharias. Survey 1, Abstract 271 in San Patricio County, Texas, said 5.280-acre tract being more particularly described by metes and bounds as follows;

**BEGINNING** at a 5/8" steel rod set for the northeast corner of this tract and having coordinates of N 17192157.44, E 1404820.86, Texas State Plane Coordinates, South Zone, NAD 83, from which an OXY monument found for the northwest corner of a 1.62-acre tract of land described as "Parcel A" in a deed to Flint Hills as recorded in Clerks File #606859, Official Public Records, San Patricio County, Texas bears S-68°-51'-20"-E, 30.00' andN-21°-08'-40"-E, 497.36';

THENCE, S-21°-08'-40"-W, a distance of 258.89' to a 5/8" steel rod set for the southeast corner of this tract;

**THENCE,** N-68°-51'-20"-W, a distance of **554.93'** to a drill hole set in concrete for an interior corner in the south line of this tract;

**THENCE**, S-21°-17'-40"-W, a distance of **35.01'** to a drill hole set in concrete for an exterior corner in the south line of this tract;

**THENCE**, N-68°-49'-05"-W, a distance of **197.93'** to a drill hole set in concrete 40' east of the centerline of South Coral Sea Road as constructed for the southwest corner of this tract, said point being the non-tangent point of curvature for a curve to the right from which the radius bears S-72°-59'-03"-E, 775.00', said curve having a central angle of 19°-11'-59" and a tangent of 131.08';

**THENCE**, continuing along said 40' offset and curve, an arc length of **259.70**' to a 5/8" steel rod set for the point of tangency;

**THENCE**, N-36°-12'-56"-E, continuing along said 40' offset, a distance of **140.09**' to a Mag nail set in asphalt paving for the point of curvature for a curve to the left from which the radius bears N-53°-47'-04"-W, 755.00', said curve having a central angle of 01°-00'-03" and a tangent of 6.60';

**THENCE**, continuing along said 40' offset and curve, an arc length of **13.19**' to a 5/8" steel rod set for the northwest corner of this tract;

**THENCE**, S-55°-00'-01"-E, a distance of **282.69'** to a drill hole set in concrete for the point of curvature for a curve to the left from which the radius bears N-34°-59'-59"-E, 202.50', said curve having a central angle of 13°-45'-14" and a tangent of 24.42';

THENCE, along said curve, an arc length of 48.61' to a 5/8" steel rod set for the point of tangency;

**THENCE**, S-68°-45'-15"-E, a distance of **60.33'** to a 5/8" steel rod set for the point of curvature for a curve to the left from which the radius bears N-21°-14'-45"-E, 20.00', said curve having a central angle of 89°-45'-14" and a tangent of 19.91';

**THENCE**, continuing along said 40' offset and curve, an arc length of **31.33'** to a drill hole set in concrete for the point of tangency;

**THENCE,** N-21°-29'-38"-E, a distance of **12.27'** to a 5/8" steel rod set for an exterior corner in the north line of this tract;

**THENCE**, S-68°-36'-41"-E, a distance of **23.78'** to a drill hole set in concrete for an exterior corner in the north line of this tract;

THENCE, S-20°-53'-41"-W, a distance of 30.14' to a Mag nail set in concrete for an interior corner of this tract;

**THENCE**, S-69°-08'-07"-E, a distance of **20.02**' to a 5/8" steel rod set for an exterior corner in the north line of this tract;

THENCE, S-21°-12'-41"-W, a distance of 39.89' to a 5/8" steel rod set for an interior corner of this tract;

**THENCE,** S-68°-51'-20"-E, a distance of **241.64'** to the **POINT OF BEGINNING** and containing 5.280-acres of land, more or less.

### End of Exhibit "B"

# Attachment 5 – Corporate Authorization for Duly Authorized Representative



To be filed by Corporations, Limited Liability Companies (LLC), Limited Partnerships (LP),
Professional Associations (PA) and Financial Institutions

Taxpoyer name  MODA INGLESIDE FACILITIES, LLC  Mailing address  1000 LOUISIANA STREET STE 7100  Secretary of State (505)  MODA INGLESIDE FACILITIES, LLC  Mailing address  1000 LOUISIANA STREET STE 7100  Secretary of State (505)  MOSTON  State  TX  SIP code plus 4  77002  MOSTON  MOSTON  MOSTON  MOSTON  State  TX  MOSTON  MOSTON  MOSTON  TX  MOSTON  MOSTON  To must report office, director, member, general partner or manager.  Name  JONATHAN ACKERMAN  Mailing address  1000 LOUISIANA STREET STE 7100  City  HOUSTON  Name  Title  Director  Term  m d  Term  m d  Term  m d  JONATHAN ACKERMAN  Mailing address  1000 LOUISIANA STREET STE 7100  Mailing address  1000 LOUISIANA STREET STE 7100  Mailing address  1000 LOUISIANA STREET STE 7100  City  HOUSTON  Name  Title  Director  Term  m d  Term  despiration  Term  m d  JONATHAN ACKERMAN  Mailing address  1000 LOUISIANA STREET STE 7100  Mailing address  1000 LOUISIANA	pter 552 and 559,												
Moda Ingleside Facilities, LLC   Blacken circle if the mailing address   1000 LOUISIANA STREET STE 7100   Secretary of State (SOS)   Comptroller file number   State   TX   ZIP code plus 4   77002   08015764	rrect information												
Comptroller file number    State   TX   ZIP code plus 4   T7002   O8015764	Taxpayer name MODA INGLESIDE FACILITIES, LLC  Blacken circle if the mailing address has changed.												
Blacken circle if there are currently no changes from previous year; if no information is displayed, complete the applicable information in Sections A, B ar Principal office    Doo	Secretary of State (SOS) file number or Comptroller file number												
Principal office    Director   Title   Director   Term   Tit	06												
Principal place of business 1000 LOUISIANA STREET STE 7100, HOUSTON, TX, 77002  You must report officer, director, member, general partner and manager information as of the date you complete this report.  Please sign below!  This report must be signed to satisfy franchise tax requirements.  SECTION A Name, title and mailing address of each officer, director, member, general partner or manager.  SECTION A Name, title and mailing address of each officer, director, member, general partner or manager.  State  Trile  State  Tyes  Trile  VP & CAO  YES  State  TX  ZIP Co  Mailing address  1000 LOUISIANA STREET STE 7100  State  TX  ZIP Co  SECTION B Enter information for each corporation, LLC, LP, PA or financial institution, if any, in which this entity owns an interest of 10 per centage with a state of formation  Texas SOS file number, if any  Percentage  SECTION C Enter information for each corporation, LLC, LP, PA or financial institution, if any, that owns an interest of 10 percent or more  Name of owned (subsidiary) corporation, LLC, LP, PA or financial institution, if any, that owns an interest of 10 percent or more  Name of owned (subsidiary) corporation, LLC, LP, PA or financial institution, if any, that owns an interest of 10 percent or more  Name of owned (subsidiary) corporation, LLC, LP, PA or financial institution, if any, that owns an interest of 10 percent or more  Name of owned (subsidiary) corporation, LLC, LP, PA or financi	d C.												
Principal place of business 1000 LOUISIANA STREET STE 7100, HOUSTON, TX, 77002  You must report officer, director, member, general partner and manager information as of the date you complete this report.  Please sign below! This report must be signed to satisfy franchise tax requirements.  SECTION A Name, title and mailing address of each officer, director, member, general partner or manager.  Name  Title  SECTION A Name, title and mailing address of each officer, director, member, general partner or manager.  Name  Title  SECTION A Name  Title  DIrector  Term  EVP, CFO  WYES  Term  EVP & CAO  Term  EVP & CAO  Term  EVP & CAO  Term  EVP & CAO  Term  EVP & COO  Mailing address  1000 LOUISIANA STREET STE 7100  Maili													
This report must be signed to satisfy franchise tax requirements.  SECTION A Name, title and mailling address of each officer, director, member, general partner or manager.  Name  JONATHAN ACKERMAN  EVP, CFO  Term  Wight State  TX  ZIPCO  Mailling address  1 Title  DONNA HYMEL  VP & CAO  Term  Wight State  TX  ZIPCO  Term  Term  Wight State  TX  ZIPCO  Term  Term  Wight State  Ty  Wight State													
SECTION A Name, title and mailling address of each officer, director, member, general partner or manager.    Name	You must report officer, director, member, general partner and manager information as of the date you complete this report.												
SECTION A Name, title and mailing address of each officer, director, member, general partner or manager.  Name    Title	Please sign below! This report must be signed to satisfy franchise tax requirements.												
Mailing address   TX	SECTION A Name, title and mailing address of each officer, director, member, general partner or manager.												
Mailing address 1000 LOUISIANA STREET STE 7100  Name  DONNA HYMEL  Mailing address 1000 LOUISIANA STREET STE 7100  Mailing address 1000 LOUISIANA STREET STE 7100  Name  Title  Director  Trem  EVP & COO  YES  Term  Expiration  Trem  EVP & COO  Mailing address 1000 LOUISIANA STREET STE 7100  State of formation  Fexas 505 file number, if any  Percentage  Name of owned (subsidiary) corporation, LLC, LP, PA or financial institution  State of formation  Texas 505 file number, if any  Percentage  SECTION C Enter information for each corporation, LLC, LP, PA or financial institution  Name of owned (parent) corporation, LLC, LP, PA or financial institution  State of formation  Texas 505 file number, if any  Percentage  SECTION C Enter information for each corporation, LLC, LP, PA or financial institution  MODA MIIDSTREAM, LLC  DE  Noust make a filing with the Secretary of State to a ogent, registered office or general partner information of general partner information of general partner information of this form is required by Section 171.203 of the Tax Code for each corporation, LLC, LP, PA or financial institution that files a Texas Franchise Tax Report. sheets for Sections A, B and C, if necessary. The information will be available for public inspection.  State TX  Zif Co	d y y												
Name DONNA HYMEL  Mailing address 1000 LOUISIANA STREET STE 7100  SECTION B Enter information for each corporation, LLC, LP, PA or financial institution, if any, in which this entity owns an interest of 10 per centage  Name of owned (subsidiary) corporation, LLC, LP, PA or financial institution  State of formation  Texas SOS file number, if any Percentage  SECTION C Enter information for each corporation, LLC, LP, PA or financial institution, if any, that owns an interest of 10 percent or more  Name of owned (subsidiary) corporation, LLC, LP, PA or financial institution, if any, that owns an interest of 10 percent or more  Name of owned (parent) corporation, LLC, LP, PA or financial institution, if any, that owns an interest of 10 percent or more  Name of owned (parent) corporation, LLC, LP, PA or financial institution, if any, that owns an interest of 10 percent or more  Name of owned (parent) corporation, LLC, LP, PA or financial institution, if any, that owns an interest of 10 percent or more  Name of owned (parent) corporation, LLC, LP, PA or financial institution, if any, that owns an interest of 10 percent or more  Name of owned (parent) corporation, LLC, LP, PA or financial institution, if any, that owns an interest of 10 percent or more  Name of owned (parent) corporation, LLC, LP, PA or financial institution, if any, that owns an interest of 10 percent or more  Name of owned (parent) corporation, LLC, LP, PA or financial institution, if any, that owns an interest of 10 percent or more  Name of owned (parent) corporation, LLC, LP, P	70.6 - 4-												
DONNA HYMEL    Mailing address   City   HOUSTON   State   TX   ZIP Co	77002												
Mailing address 1000 LOUISIANA STREET STE 7100    Name	d y y												
Name    State   Director   Fermion   Director   Fermion   Director   Fermion   Director   Fermion   Fermion   Director   Fermion   Fermi	le l												
JAVIER DEL OLMO    Section   State   Tx   Zip Co	77002 d y y												
Mailing address 1000 LOUISIANA STREET STE 7100  SECTION B Enter information for each corporation, LLC, LP, PA or financial institution, if any, in which this entity owns an interest of 10 pe  Name of owned (subsidiary) corporation, LLC, LP, PA or financial institution  State of formation  Texas SOS file number, if any  Percentage  SECTION C Enter information for each corporation, LLC, LP, PA or financial institution  SECTION C Enter information for each corporation, LLC, LP, PA or financial institution  State of formation  Texas SOS file number, if any  Percentage  SECTION C Enter information for each corporation, LLC, LP, PA or financial institution  Name of owned (parent) corporation, LLC, LP, PA or financial institution  Name of owned (parent) corporation, LLC, LP, PA or financial institution  MODA MIDSTREAM, LLC  State of formation  DE  Texas SOS file number, if any  Percentage  Nou must make a filing with the Secretary of State to Cagent, registered office or general partner information  Office: 1999 BRYAN STREET STE 900  The information on this form is required by Section 171.203 of the Tax Code for each corporation, LLC, LP, PA or financial institution that files a Texas Franchise Tax Report. Sheets for Sections A, B and C, if necessary. The information will be available for public inspection.  I declare that the information in this document and any attachments is true and correct to the best of my knowledge and belief, as of the date below, and that a copy of been mailed to each person named in this report who is an officer, director, member, general partner or manager and who is not currently employed by this or a related LLC, LP, PA or financial institution.  State  Title  Date  Area code and pho													
SECTION B Enter information for each corporation, LLC, LP, PA or financial institution, if any, in which this entity owns an interest of 10 percentage Name of owned (subsidiary) corporation, LLC, LP, PA or financial institution State of formation Texas SOS file number, if any Percentage Name of owned (subsidiary) corporation, LLC, LP, PA or financial institution State of formation Texas SOS file number, if any Percentage SECTION C Enter information for each corporation, LLC, LP, PA or financial institution, if any, that owns an interest of 10 percent or more Name of owned (parent) corporation, LLC, LP, PA or financial institution State of formation Texas SOS file number, if any Percentage MODA MIDSTREAM, LLC DE Texas SOS file number, if any O802137279 10 Percentage O802137279 10 Percen													
Name of owned (subsidiary) corporation, LLC, LP, PA or financial institution  State of formation  Texas SOS file number, if any  Percentage  SECTION C Enter information for each corporation, LLC, LP, PA or financial institution  Name of owned (parent) corporation, LLC, LP, PA or financial institution  State of formation, if any, that owns an interest of 10 percent or more  Name of owned (parent) corporation, LLC, LP, PA or financial institution  MODA MIDSTREAM, LLC  State of formation  Texas SOS file number, if any  Percentage  None of owned (parent) corporation, LLC, LP, PA or financial institution  MODA MIDSTREAM, LLC  Registered agent and registered office currently on file (see instructions if you need to make changes)  Agent: C T CORPORATION SYSTEM  Office: 1999 BRYAN STREET STE 900  City  DALLAS  State  TX  The information on this form is required by Section 171.203 of the Tax Code for each corporation, LLC, LP, PA or financial institution that files a Texas Franchise Tax Report. sheets for Sections A, B and C, if necessary. The information will be available for public inspection.  I declare that the information in this document and any attachments is true and correct to the best of my knowledge and belief, as of the date below, and that a copy of been mailed to each person named in this report who is an officer, director, member, general partner or manager and who is not currently employed by this or a related LLC, LP, PA or financial institution.  Sign	77002												
SECTION C Enter information for each corporation, LLC, LP, PA or financial institution, if any, that owns an interest of 10 percent or more  Name of owned (parent) corporation, LLC, LP, PA or financial institution  MODA MIDSTREAM, LLC  Registered agent and registered office currently on file (see instructions if you need to make changes)  Agent: C T CORPORATION SYSTEM  Office: 1999 BRYAN STREET STE 900  City  DALLAS  State TX  The information on this form is required by Section 171.203 of the Tax Code for each corporation, LLC, LP, PA or financial institution that files a Texas Franchise Tax Report. sheets for Sections A, B and C, if necessary. The information will be available for public inspection.  I declare that the information in this document and any attachments is true and correct to the best of my knowledge and belief, as of the date below, and that a copy of been mailed to each person named in this report who is an officer, director, member, general partner or manager and who is not currently employed by this or a related LLC, LP, PA or financial institution.  Fittle  Date  Area code and pho	of ownership												
Name of owned (parent) corporation, LLC, LP, PA or financial institution  MODA MIDSTREAM, LLC  Registered agent and registered office currently on file (see instructions if you need to make changes)  Agent: C T CORPORATION SYSTEM  Office: 1999 BRYAN STREET STE 900  City  DALLAS  State TX  The information on this form is required by Section 171.203 of the Tax Code for each corporation, LLC, LP, PA or financial institution that files a Texas Franchise Tax Report. sheets for Sections A, B and C, if necessary. The information will be available for public inspection.  I declare that the information in this document and any attachments is true and correct to the best of my knowledge and belief, as of the date below, and that a copy of been mailed to each person named in this report who is an officer, director, member, general partner or manager and who is not currently employed by this or a related LLC, LP, PA or financial institution.  Figh.  Title  Date  Area code and pho	of ownership												
Name of owned (parent) corporation, LLC, LP, PA or financial institution  MODA MIDSTREAM, LLC  Registered agent and registered office currently on file (see instructions if you need to make changes)  Agent: C T CORPORATION SYSTEM  Office: 1999 BRYAN STREET STE 900  City  DALLAS  State TX  The information on this form is required by Section 171.203 of the Tax Code for each corporation, LLC, LP, PA or financial institution that files a Texas Franchise Tax Report. sheets for Sections A, B and C, if necessary. The information will be available for public inspection.  I declare that the information in this document and any attachments is true and correct to the best of my knowledge and belief, as of the date below, and that a copy of been mailed to each person named in this report who is an officer, director, member, general partner or manager and who is not currently employed by this or a related LLC, LP, PA or financial institution.  Figh.  Title  Date  Area code and pho													
Registered agent and registered office currently on file (see instructions if you need to make changes) Agent: C T CORPORATION SYSTEM  Office: 1999 BRYAN STREET STE 900  The information on this form is required by Section 171.203 of the Tax Code for each corporation, LLC, LP, PA or financial institution that files a Texas Franchise Tax Report. sheets for Sections A, B and C, if necessary. The information will be available for public inspection.  I declare that the information in this document and any attachments is true and correct to the best of my knowledge and belief, as of the date below, and that a copy of been mailed to each person named in this report who is an officer, director, member, general partner or manager and who is not currently employed by this or a related LLC, LP, PA or financial institution.  Title  Date  Area code and pho	•												
Agent: C T CORPORATION SYSTEM  Office: 1999 BRYAN STREET STE 900  The information on this form is required by Section 171.203 of the Tax Code for each corporation, LLC, LP, PA or financial institution that files a Texas Franchise Tax Report. sheets for Sections A, B and C, if necessary. The information will be available for public inspection.  I declare that the information in this document and any attachments is true and correct to the best of my knowledge and belief, as of the date below, and that a copy of been mailed to each person named in this report who is an officer, director, member, general partner or manager and who is not currently employed by this or a related LLC, LP, PA or financial institution.  Title  Date  Area code and pho	0.000												
Title  The information on this form is required by Section 171.203 of the Tax Code for each corporation, LLC, LP, PA or financial institution that files a Texas Franchise Tax Report. sheets for Sections A, B and C, if necessary. The information will be available for public inspection.  I declare that the information in this document and any attachments is true and correct to the best of my knowledge and belief, as of the date below, and that a copy of been mailed to each person named in this report who is an officer, director, member, general partner or manager and who is not currently employed by this or a related LLC, LP, PA or financial institution.  Sign  Title  Date  Area code and pho													
sheets for Sections A, B and C, if necessary. The information will be available for public inspection.  I declare that the information in this document and any attachments is true and correct to the best of my knowledge and belief, as of the date below, and that a copy of been mailed to each person named in this report who is an officer, director, member, general partner or manager and who is not currently employed by this or a related LLC, LP, PA or financial institution.  Title  Date  Area code and pho	<sup>Code</sup> 75201												
been mailed to each person named in this report who is an officer, director, member, general partner or manager and who is not currently employed by this or a related LLC, LP, PA or financial institution.  Title  Date  Area code and pho	Jse additional												
DONNA HYME!	I declare that the information in this document and any attachments is true and correct to the best of my knowledge and belief, as of the date below, and that a copy of this report has been mailed to each person named in this report who is an officer, director, member, general partner or manager and who is not currently employed by this or a related corporation,												
	Area code and phone number ( 832 ) 930 - 4838												
Texas Comptroller Official Use Only													



To be filed by Corporations, Limited Liability Companies (LLC), Limited Partnerships (LP),
Professional Associations (PA) and Financial Institutions

■ Taxp	oayer nun	nber							<b>■</b> F	Report y	ear					You hav	e certain i	r <b>iahts</b> un	der Chan	ter 552 (	and 559
3	2 0	4	7	5	3 9	9	4	8	2	0	2	0				ernment Co we have on	de, to revie	w, reques	t and cor	ect info	rmation
Taxpa	Taxpayer name MODA INGLESIDE FACILITIES, LLC  Blacken circle if the mailing address has changed.																				
Mailin	ng addres:	 S			IANA												Secretary of State (SOS) file number or Comptroller file number				
City HOUSTON State												ZIP	ode plus 4	7700	2		0801576406				
O B	Blacken ci	here a	re curre	ently no cl	nanges	from p	oreviou	ıs year; if n	o inforr	nation	is disp	olayed, coi	mplete	the applic	able inform	nation in S	Sections	A, B and	C.		
Princi	pal office	10	00 L	ouis	IANA S	STRE	EET S	STE	7100, H	IOUS	OT	I, TX	, 7700	2							
Princi	pal place	of busi 10	ness 00 L	ouis	IANA S	STRE	EET :	STE	7100, F	lous	TON	I, TX	, 7700	2							
You m	ust repo	rt offic	er, dire	ctor, m	ember, ge	neral p	artnei	and n	nanager in	format	ion as	of the	date you	comple	te this rep	ort.					
Pl	ease s	ign b	elow!	/ Thi	s repoi	rt mu	st be	sigr	ned to sa	atisfy	fran	chis	e tax re	quire	ments.		1	0000	0000	015	
		Name	, title a	and ma	ailing ad	dress	of eac	h offic	er, directo	or, mer	mber,	gene	ral partne		<del>-</del>						
Name	BERT	- NAC	CAL						Title	Dr	es 8	CE	^	Dire	YES	m         d         d         y           Term					у
	ng address			<b>-</b>					City							expirat State	ion		ZIP Code		<u></u>
100	00 LO		ANA	STR	EET S	ΓΕ 7 <sup>-</sup>	100		Title		<u>l</u>	HOU	STON	Dir	ector	June	TX			7002	
Name  KEVIN CAMPBELL								Title	VPO						Term		Π"Τ		, <u>, , , , , , , , , , , , , , , , , , </u>		
Mailin	Mailing address									VPO YES						State	expiration				
	1000 LOUISIANA STREET STE 7100 Name									HOUSTON Title Director						TX 77002					<u>y</u>
LU	LUIS PEREZ									VPE C						Term expiration				T	
	Mailing address 1000 LOUISIANA STREET STE 7100								City	City HOUSTON						State	TX		ZIP Code	7002	
SECT	ION B	Enter	inforr	nation	for each	corpo	oration	າ, LLC,	, LP, PA or	financ	ial ins	stituti	on, if any	, in wh	ich this e	ntity owr	s an inte	erest of	10 perc	ent or	r more
Name	of owner	d (subsi	diary) d	corporat	ion, LLC, L	P, PA or	financi	al instit	tution		State c	of form	ation		Texas S	OS file num	ber, if any	Perce	entage o	owners	ship
Name	of owner	d (subsi	diary) d	corporat	ion, LLC, L	P, PA or	financi	al instit	tution		State c	of form	ation		Texas S	OS file num	ber, if any	Perce	entage o	owners	ship
SECT	ION C	Enter	inforn	nation	for each	corpc	oration	າ , LLC	, LP, PA o	r finan	cial in	stitut	ion, if any	y, that	owns an	interest o	f 10 per	cent or	more in	this e	ntity.
Name	of owner	d (pare	nt) corp	oration	, LLC, LP, P/	or fina	ancial ir	nstitutio	on		State o	of form	ation	-	Texas S	OS file num	ber, if any	Perce	entage o	owners	ship
								structio	ons if you nee	ed to ma	ıke chai	nges)				a filing witi				nge regi	istered
	400				ON SY					agent, reg						stered office or general partner information.  State TX ZIP Code 75					1
	formation	on this	form i	s require	ed by Secti	on 171.	.203 of		Code for ea				LP, PA or fir			hat files a Te					
I decl been	lare that t mailed to	he info each i	rmatior person	n in this named i	document	and an	y attac	hment	ailable for p s is true and lirector, mer	correct	to the	best o									
sig	LP, PA or fi <b>n</b> k	nancia	l institu							Title				Dat	e			a code ai	•		
her	e'			DC	NNA I	HYMI	EL 					VP					( ;	832)	930 -	4838	3
								Te	xas Con		oller (		ial Use	Only		VE/[	DE C	PIF	RIND		
			Mili	ווווי)	╵┛┪╿╽╢╹							`  <b> </b>   "			ĭ∎∥∥"	is is iis ii	: ::= : <b>= !!!</b>	. im ii <b>m</b> ii	. 11 <b>. (8</b> )	::= <b>=</b>	



To be filed by Corporations, Limited Liability Companies (LLC), Limited Partnerships (LP),
Professional Associations (PA) and Financial Institutions

■ Tax	payer nun	nber							■ Re	eport ye	ear					You ha	we certa	in riahte	· under C	hanter 5	52 and 559,	
3	2 0	4	7	5	3 9	9	4	8	2	0	2	0				nment C	ode, to re	eview, req	quest and	correct	information	
	Taxpayer name  MODA INGLESIDE FACILITIES, LLC  We have on file about you. Contact us at 1-800-252-138  Blacken circle if the mailing address has changed.																					
Maili	Mailing address 1000 LOUISIANA STREET STE 7																	Secretary of State (SOS) file nui Comptroller file number				
City	City HOUSTON State											ZIP	ode plus 4	7700	2	0801576406						
	Blacken circle if there are currently no changes from previous ye										nation	is disp	olayed, com	plete t	he applicat	ole infor	mation i	in Sectio	ns A, B a	and C.		
Princ	Principal office 1000 LOUISIANA STREET STE 7100, HOUSTON, TX, 77002											7										
Princ	Principal place of business 1000 LOUISIANA STREET STE 7100, HOUSTON, TX, 77002																					
You n	nust repoi												date you co		e this repor	] rt.						
D	lease si	ign bl	elow!	/ This	repor	t mu	st be	sign	ed to sa	tisfy	fran	chis	e tax rec	uire	ments.			1.000				
*																		1000	0000		.5	
Name         Title         Director											T		m n	n d	d	у у						
RI	CARD	O PI	ETRI								sv	P			) YES	S Term expiration						
Mailii 10	ng address	JISIA	ANA	STRE	ET S1	E 7	100		City			HOU	ISTON			State	TX	TX ZIP Code <b>77002</b>				
Name	e								Title					Dire	ector	Term	Г	m m d d			у у	
lar	ı Levir	ie								VI	P Fir	nanc	e		) YES	expira	ation [					
	Mailing address 1000 LOUSIANA STREET STE 7100								City			Hou	uston			State TX				ode <b>770</b>	02	
1	Name								Title							m m d d					у у	
	Clayton Curtis									VP Reg Affairs (						expiration						
	Mailing address 1000 LOUSIANA STREET STE 7100							City	City <b>Houston</b>							TX	ZIP C	770	02			
										financ	ial ins	stituti	on, if any,	in wh	ich this en	tity ow	ns an ii	nterest	of 10 p	ercent	or more	
Name	e of owned	d (subsi	diary) c	orporation	on, LLC, LF	P, PA or	financia	ıl institu	ition		State c	of form	ation		Texas SO:	5 file nun	nber, if a	ny P	'ercentag	je of ow	nership	
Name	e of owned	d (subsi	diary) c	orporation	on, LLC, LF	P, PA or	financia	ıl institu	ition		State c	of form	ation		Texas SO:	5 file nun	nber, if a	ny P	'ercenta <u>c</u>	je of ow	nership	
SECT	TION C	Enter	inforn	nation f	or each	corpo	ration	.LLC.	LP. PA or	finan	cial in	stitut	ion, if any,	that o	owns an in	iterest (	of 10 p	ercent	or mor	e in thi	s entity.	
	e of owned										State o				Texas SO:				ercentag			
Regis	tered age	nt and i	eaister	ed office	currently	on file	(see ins	truction	s if you need	d to ma	ike chai	naes)		V		- 6lin	:4b 4b - C -		6 C4 -4 - 4 -	-h -u		
Agen	O T				N SYS							_			must make o nt, registered		general	partner ii	nformatio	on.	-	
Office					EET S							Cit			LAS		Stat	TX		IP Code <b>75</b>		
sheets	for Section	ns A, B	and C,	if necess	ary. The in	format	ion will	be avai	lable for pu	ıblic ins	pectio	n.	LP, PA or fina						•			
beer	n mailed to	each p	erson i	named ir									f my knowle or manager									
sig	LLC, LP, PA or financial institution.  Sign  DONNA HYMEL									Title		VP		Dat	Date Area code and phone r							
Hei	<u>e'</u>							Tax	· C					\	***************************************							
								lex 	as Com	ibric 1	ilei (		ial Use C	zniy II III I								
		▋▍▋							<del>╽</del> ╅╢┇╏╹		M					VE/	DE (	$\bigcirc$	PIR IN	D	0	
					811 <b>- 819</b> 11 1 <b>1 1 8 8 1</b> 1								0,0          <b>        </b>    									
															Ţ <b>.</b>							
									<b> </b>			$\parallel \parallel \parallel$	<b> </b>       <b>   </b>									



To be filed by Corporations, Limited Liability Companies (LLC), Limited Partnerships (LP),
Professional Associations (PA) and Financial Institutions

■ Taxpayer number	■ Report	year			You have certai	in riahte w	oder Chapter 552	and 550					
3 2 0 4 7 5 3 9 9 4 8	2 0	2 0	]	,	Government Code, to rev we have on file abou	view, reque:	st and correct inf	ormation					
Taxpayer name MODA INGLESIDE FACILITIES, LLC  Blacken circle if the mailing address has changed.													
Mailing address 1000 LOUISIANA STREET STE 7100 Secretary of State (SOS) file number Comptroller file number													
City   HOUSTON   State   TX     ZIP code plus 4 77002   0801570													
Blacken circle if there are currently no changes from previous year; if no information is displayed, complete the applicable information in Sections A, B and C.													
Principal office 1000 LOUISIANA STREET STE 7100, HOUSTON, TX, 77002													
Principal place of business 1000 LOUISIANA STREET STE 7100, HOUSTON, TX, 77002													
You must report officer, director, member, general partner and manager information as of the date you complete this report.													
Diagre sign below. This report must be signed to satisfy franchise tay requirements													
SECTION A Name, title and mailing address of each officer, director, member, general partner or manager.													
Name Title Director m m d d													
David Griffis	Gen	eral Co	unsel	○ YES	Term expiration								
Mailing address 1000 LOUSIANA STREET STE 7100	City	Ho	uston		State <b>TX</b>		ZIP Code <b>77002</b>						
Name	Title			Director	· · · · · · · · · · · · · · · · · · ·	m m	<del></del>						
				YES	Term expiration								
Mailing address	City				State		ZIP Code						
Name	Title			Director	. Term F	m m d d y y							
				YES	expiration _								
Mailing address	City				State	State ZIP Code							
SECTION B Enter information for each corporation, LLC, LP	, PA or finar	ncial institu	tion, if any, i	n which th	is entity owns an ir	iterest of	10 percent c	or more.					
Name of owned (subsidiary) corporation, LLC, LP, PA or financial institution	on	State of for	mation	Texa	as SOS file number, if ar	ny Perc	entage of owne	rship					
Name of owned (subsidiary) corporation, LLC, LP, PA or financial institution	on	State of for	mation	Texa	as SOS file number, if ar	ny Perc	entage of owne	rship					
	_												
<b>SECTION C</b> Enter information for each corporation , LLC, LP. Name of owned (parent) corporation, LLC, LP. PA or financial institution	P, PA or finai	ncial institu State of for	·····		an interest of 10 pe as SOS file number, if ar		more in this e						
, , , , , , , , , , , , , , , , , , ,				16%	as 505 life fluttiber, it at	ly Ferc	entage of owne	rsnip					
Registered agent and registered office currently on file (see instructions in Agent: CTCORPORATION SYSTEM	f you need to m	nake changes,			nake a filing with the Sec stered office or general p			gistered					
Office: 1999 BRYAN STREET STE 900			ity	DALLAS	State	TX	ZIP Code <b>752</b> (	01					
The information on this form is required by Section 171.203 of the Tax Corsheets for Sections A, B and C, if necessary. The information will be available.			, LP, PA or fina	ncial instituti	on that files a Texas Frai	nchise Tax I	Report. Use add	itional					
I declare that the information in this document and any attachments is true and correct to the best of my knowledge and belief, as of the date below, and that a copy of this report has been mailed to each person named in this report who is an officer, director, member, general partner or manager and who is not currently employed by this or a related corporation, LLC, LP, PA or financial institution.													
sign here DONNA HYMEL	Titl	e <b>V</b>	P	Date	•		nd phone numb 930 - 483						
Texa	s Comptr	oller Off	cial Use O	nly									
					VE/DE (	PI	R IND						