TEXAS COMMISSION ON ENVIRONMENTAL QUALITY



NOTICE OF AN APPLICATION TO AMEND A CERTIFICATE OF ADJUDICATION

APPLICATION NO. 18-1935B

Robert P. Michel and Edythe S. Michel seek to amend Certificate of Adjudication No. 18-1935 to increase their combined diversion rate to 0.2451 cfs (110 gpm) in Kerr County, Guadalupe River Basin. More information on the application and how to participate in the permitting process is given below.

APPLICATION. Robert P. Michel and Edythe S. Michel, 712 Sparks Ave., Austin, Texas 78705, Owners/Applicants, have applied to the Texas Commission on Environmental Quality (TCEQ) to amend Certificate of Adjudication No. 18-1935 pursuant to Texas Water Code (TWC) § 11.122 and TCEQ Rules Title 30 Texas Administrative Code (TAC) §§ 295.1, et seq. Notice is being published and mailed to water rights holders of record in the Guadalupe River Basin pursuant to Title 30 TAC § 295.158(b)(2).

Certificate of Adjudication No. 18-1935, as amended, authorizes Robert P. Michel and Edythe S. Michel (Owners) to divert and use not to exceed 8.0 acre-feet of water per year from a point on the North Fork of the Guadalupe River, tributary of the Guadalupe River, Guadalupe River Basin at a maximum diversion rate of 0.1 cfs (44.9 gpm) for agricultural purposes to irrigate 8 acres out of a 56.15-acre tract in Kerr County.

Owners are also authorized to divert and use not to exceed 0.45 acre-feet of water per year from the same point on the North Fork of the Guadalupe River at a maximum diversion rate of 0.0225 cfs (10.1 gpm) for agricultural purposes to irrigate 0.68 acres out of an 18.49-acre portion of a 81.5-acre tract in Kerr County.

The priority date for the owner's right to 8 acre-feet of water per year is 1967, and the priority date for the owner's right to 0.45 acre-feet of water is 1967, and it is junior to Permit No. 5348.

The property to which Certificate of Adjudication No. 18-1935 is appurtenant was updated based on a Change of Ownership that was completed on June 28, 2007 and the appurtenant acreage was updated to 42.60 acres out of 45.10 acres in Survey No. 1724, Abstracts 844 and 1379, Survey No. 638, Abstract 368, Survey No. 1911, Abstract 2024, Survey No. 1912, Abstract 2036, and Survey No. 1329, Abstract 574 in Kerr County.

Applicants seek to amend Certificate of Adjudication No. 18-1935 to increase the combined diversion rate to 0.2451 cfs (110 gpm).

The application and partial fees were received on July 16, 2018. Additional fees were received on August 23, 2018. The application was declared administratively complete and filed with the Office of the Chief Clerk on August 31, 2018.

The Executive Director has completed the technical review of the application and prepared a draft amendment. The draft amendment, if granted, would include special conditions,

including, but not limited to, streamflow restrictions. The application, technical memoranda, and Executive Director's draft amendment are available for viewing on the TCEQ web page at: https://www.tceq.texas.gov/permitting/water_rights/wr-permitting/view-wr-pend-apps.
Alternatively, you may request a copy of the documents by contacting the TCEQ Office of the Chief Clerk by phone at (512) 239-3300 or by mail at TCEQ OCC, Notice Team (MC-105), P.O. Box 13087, Austin, Texas 78711.

PUBLIC COMMENT / PUBLIC MEETING. Written public comments and requests for a public meeting should be submitted to the Office of the Chief Clerk, at the address provided in the information section below, within 30 days of the date of newspaper publication of the notice. A public meeting is intended for the taking of public comment and is not a contested case hearing. A public meeting will be held if the Executive Director determines that there is a significant degree of public interest in the application.

CONTESTED CASE HEARING. The TCEQ may grant a contested case hearing on this application if a written hearing request is filed within 30 days from the date of newspaper publication of this notice. The Executive Director may approve the application unless a written request for a contested case hearing is filed within 30 days after newspaper publication of this notice.

To request a contested case hearing, you must submit the following: (1) your name (or for a group or association, an official representative), mailing address, daytime phone number, and fax number, if any; (2) applicant's name and permit number; (3) the statement "[*I/we*] request a contested case hearing;" (4) a brief and specific description of how you would be affected by the application in a way not common to the general public; and (5) the location and distance of your property relative to the proposed activity. You may also submit proposed conditions for the requested permit which would satisfy your concerns. Requests for a contested case hearing must be submitted in writing to the Office of the Chief Clerk at the address provided in the information section below.

If a hearing request is filed, the Executive Director will not issue the permit and will forward the application and hearing request to the TCEQ Commissioners for their consideration at a scheduled Commission meeting.

INFORMATION. Written hearing requests, public comments, or requests for a public meeting should be submitted to the Office of the Chief Clerk, MC 105, TCEQ, P.O. Box 13087, Austin, TX 78711-3087 or electronically at https://www14.tceq.texas.gov/epic/eComment/ by entering ADJ 1935 in the search field. For information concerning the hearing process, please contact the Public Interest Counsel, MC 103, at the same address. For additional information, individual members of the general public may contact the Public Education Program at 1-800-687-4040. General information regarding the TCEQ can be found at our web site at www.tceq.texas.gov. Si desea información en Español, puede llamar al 1-800-687-4040 o por el internet al http://www.tceq.texas.gov.

Issued: July 19, 2022

TEXAS COMMISSION ON ENVIRONMENTAL QUALITY



AMENDMENT TO A CERTIFICATE OF ADJUDICATION

CERTIFICATE NO. 18-1935B

TYPE § 11.122

Owner: Robert P. Michel and Edythe S. Address:

Michel

712 Sparks Ave. Austin, TX 78705

Filed: August 31, 2018 Granted:

Purpose: Agricultural County: Kerr

Watercourse: North Fork of the Guadalupe Watershed: Guadalupe River Basin

River

WHEREAS, Certificate of Adjudication No. 18-1935, as amended, authorizes Robert P. Michel and Edythe S. Michel (Owners/Applicants) to divert and use not to exceed 8.0 acre-feet of water per year from a point on the North Fork of the Guadalupe River, tributary of the Guadalupe River, Guadalupe River Basin, at a maximum diversion rate of 0.1 cfs (44.9 gpm), for agricultural purposes to irrigate 8 acres out of a 56.15-acre tract in Kerr County; and

WHEREAS, Owners are also authorized to divert and use not to exceed 0.45 acre-feet of water per year from the same point on the North Fork of the Guadalupe River, at a maximum diversion rate of 0.0225 cfs (10.1 gpm), for agricultural purposes to irrigate 0.68 acres out of a 18.49 acre portion of a 81.5-acre tract in Kerr County; and

WHEREAS, the priority date for the owner's right to 8.0 acre-feet of water per year is 1967, and the priority date for the owner's right to 0.45 acre-feet of water is 1967, and it is junior to Permit No. 5348; and

WHEREAS, the property to which Certificate of Adjudication No. 18-1935 is appurtenant was updated based on a Change of Ownership that was completed on June 28, 2007 and the appurtenant acreage was updated to 42.60 acres out of 45.10 acres in Survey No. 1724, Abstracts 844 and 1379, Survey No. 638, Abstract 368, Survey No. 1911, Abstract 2024, Survey No. 1912, Abstract 2036, and Survey No. 1329, Abstract 574 in Kerr County; and

WHEREAS, Applicants seek to amend Certificate of Adjudication No. 18-1935 to increase the combined diversion rate to 0.2451 cfs (110 gpm); and

WHEREAS, the Texas Commission on Environmental Quality finds that jurisdiction over the application is established; and

WHEREAS, this permit, if granted, is subject to requirements and orders of the South Texas Watermaster: and

WHEREAS, the Executive Director recommends that special conditions be included in this amendment; and

WHEREAS, the Commission has complied with the requirements of the Texas Water Code and rules of the Texas Commission on Environmental Quality in issuing this amendment;

NOW, THEREFORE, this amendment to Certificate of Adjudication No. 18-1935, designated Certification of Adjudication No. 18-1935B, is issued to Robert P. Michel and Edythe S. Michel, subject to the following terms and conditions:

1. DIVERSION

In lieu of the previous maximum diversion rate authorization, Owners are authorized to divert at a maximum combined diversion rate of 0.2451 cfs (110 gpm).

2. PRIORITY

- A. The priority date for the owner's right to 8.0 acre-feet of water per year is 1967, and the priority date for the owner's right to 0.45 acre-feet of water is 1967, and it is junior to Permit No. 5348.
- B. The time priority for the increase in diversion rate is August 31, 2018.

3. SPECIAL CONDITIONS

A. Diversion of water at the increased diversion rate shall be restricted based on the following streamflows at USGS Gage No. 08167000 – Guadalupe River at Comfort, TX, as set forth in Paragraphs 3.B-3.E below.

Season	Subsistence	Base
Winter	31 cfs	110 cfs
Spring	18 cfs	100 cfs
Summer	2 cfs	75 cfs
Fall	25 cfs	110 cfs

cfs = cubic feet per second

B. Seasons are defined as follows: Winter (January through March), Spring (April through June), Summer (July through September), and Fall (October through December).

Subsistence Flow Special Conditions and 50% Rule

C. Owners shall not divert at the increased diversion rate if the average adjusted streamflow at USGS Gage No. 08167000 – Guadalupe River at Comfort, TX, is less than or equal to the applicable subsistence flow. The "average adjusted streamflow" at the gage is the average of adjusted streamflows measured at the gage for the previous 24 hours. The "adjusted streamflow" at the gage at any time is the measured streamflow that would occur at the gage at that time in the absence of any diversions by Owners. Unless informed otherwise by the South Texas Watermaster, Owners may assume that under all conditions, measured

streamflow plus the rate at which water is being diverted at that time by Owners under this water right equals adjusted streamflow.

D. If average adjusted streamflow at USGS Gage No. 08167000 – Guadalupe River at Comfort, TX is greater than the applicable subsistence flow but less than the applicable base flow, Owners shall not divert in excess of the rate that would reduce average streamflow at the gage to the applicable subsistence flow plus 50% of the difference between average adjusted streamflow at the gage and the applicable subsistence flow; provided, however, Owners are not required to adjust the diversion rate more frequently than once every 24 hours.

Base Flow Special Condition

- E. If average adjusted streamflow at USGS Gage No. 08167000 Guadalupe River at Comfort, TX is greater than the applicable base flow, Owners shall not divert in excess of the rate that would reduce average streamflow at the gage to the applicable base flow; provided, however, Owners are not required to adjust the diversion rate more frequently than once every 24 hours.
- F. Owners shall install and maintain a measuring device which accounts for, within 5% accuracy, the quantity of water diverted from the point and maintain measurement records.
- G. Owners shall allow representatives of the South Texas Watermaster reasonable access to the property to inspect the measuring device and records.
- H. Owners shall contact the South Texas Watermaster prior to diversion of water authorized by this amendment.

This amendment is issued subject to all terms, conditions, and provisions contained in Certificate of Adjudication No. 18-1935, as amended, except as specifically amended herein.

This amendment is issued subject to all senior and superior water rights in the Guadalupe River Basin.

Owners agree to be bound by the terms, conditions and provisions contained herein and such agreement is a condition precedent to the granting of this amendment.

All other matters requested in the application which are not specifically granted by this amendment are denied.

This amendment is issued subject to the Rules of the Texas Commission on Environmental Quality and to the right of continuing supervision of state water resources exercised by the Commission.

	For the Commission
Date issued:	

Natalia Ponebshek

From: Katy Hennings

Sent: Wednesday, July 6, 2022 2:59 PM

To: Natalia Ponebshek

Cc: John Carlton; Kelli Carlton; Grayson McDaniel

Subject: RE: Robert P. Michel and Edythe S. Michel App No. 18-1935B Draft Amend

Good afternoon, Natalia.

Thank you for sending the draft amendment. In follow-up to our conversation, we have reviewed the draft and do not have any changes; however, we have one question. Given the timing requirements, do you have an idea as to when the Notice will have to be published?

If you want to visit about this further, please give me a call back on my direct line – 512-614-4093.

Thanks! Katy

Katy Hennings Paralegal



4301 Westbank Drive, Suite B-130 Austin, Texas 78746

(512) 614-0901(o) (512) 614-4093(d) (512) 900-2855(f)

CONFIDENTIALITY NOTICE: This e-mail transmission (and any attachments) may contain confidential information belonging to the sender that is protected by the attorney-client privilege. If you receive this in error please contact the sender.

From: Natalia Ponebshek < Natalia. Ponebshek@tceq.texas.gov>

Sent: Monday, June 13, 2022 12:43 PM

Subject: Robert P. Michel and Edythe S. Michel App No. 18-1935B Draft Amend

Hello,

Please find the attached draft amendment and notice for the abovementioned application. Please provide any comments you may have by close of business on June 27, 2022.

Thank you,

Natalia Ponebshek, Project Manager Water Rights Permitting Team Water Rights Permitting and Availability Section (512) 239-4641

Natalia Ponebshek

From: Natalia Ponebshek

Sent: Monday, June 13, 2022 12:43 PM

To:

Subject: Robert P. Michel and Edythe S. Michel App No. 18-1935B Draft Amend

Attachments: Michel_R_18-1935B_Draft_Amendment_Package_6.13.2022.pdf

Hello,

Please find the attached draft amendment and notice for the abovementioned application. Please provide any comments you may have by close of business on June 27, 2022.

Thank you,

Natalia Ponebshek, Project Manager Water Rights Permitting Team Water Rights Permitting and Availability Section (512) 239-4641 Jon Niermann, *Chairman*Emily Lindley, *Commissioner*Bobby Janecka, *Commissioner*Toby Baker, *Executive Director*



TEXAS COMMISSION ON ENVIRONMENTAL QUALITY

Protecting Texas by Reducing and Preventing Pollution

June 13, 2022

Mr. John J. Carlton, Attorney The Carlton Law Firm, P.L.L.C 4301 Westbank Dr., Suite B-130 Austin, TX 78746 VIA E-MAIL

RE: Robert P. Michel and Edythe S. Michel

ADJ 1935

CN603993619, CN604858225, RN101470680

Application No. 18-1935B to Amend Certificate of Adjudication No. 18-1935

Texas Water Code § 11.122, Requiring Mailed and Published Notice

North Fork of the Guadalupe River, Guadalupe River Basin

Kerr County

Dear Mr. Carlton:

A draft, subject to revision, of the public notice, proposed amendment to Certificate of Adjudication No. 18-1935B, and the related technical memoranda are attached.

Staff is recommending that the referenced application be granted in accordance with the attached drafts. Please review the drafts and contact me no later than June 27, 2022 with any comments or questions as the notice will be forwarded to the Office of the Chief Clerk for mailing after that date.

Please note this application requires a 30-day comment period and once the comment period has closed, the proposed Certificate of Adjudication No. 18-1935B may be issued as drafted given no hearing requests are received.

If you have any questions concerning this matter, please contact me via e-mail at natalia.ponebshek@tceq.texas.gov or by telephone at (512) 239-4641.

Sincerely,

Natalia Ponebshek, Project Manager

Water Rights Permitting Team

Natalia Ponobahok

Water Rights Permitting and Availability Section

Texas Commission on Environmental Quality

Attachments

TEXAS COMMISSION ON ENVIRONMENTAL QUALITY



AMENDMENT TO A CERTIFICATE OF ADJUDICATION

CERTIFICATE NO. 18-1935B

TYPE § 11.122

Owner: Robert P. Michel and Edythe S. Address:

Michel

712 Sparks Ave. Austin, TX 78705

Filed: August 31, 2018 Granted:

Purpose: Agricultural

County: Kerr

Watercourse: North Fork of the Guadalupe River Watershed:

Guadalupe River Basin

WHEREAS, Certificate of Adjudication No. 18-1935, as amended, authorizes Robert P. Michel and Edythe S. Michel (Owners/Applicants) to divert and use not to exceed 8.0 acre-feet of water per year from a point on the North Fork of the Guadalupe River, tributary of the Guadalupe River, Guadalupe River Basin, at a maximum diversion rate of 0.1 cfs (44.9 gpm), for agricultural purposes to irrigate 8 acres out of a 56.15-acre tract in Kerr County; and

WHEREAS, Owners are also authorized to divert and use not to exceed 0.45 acre-feet of water per year from the same point on the North Fork of the Guadalupe River, at a maximum diversion rate of 0.0225 cfs (10.1 gpm), for agricultural purposes to irrigate 0.68 acres out of a 18.49 acre portion of a 81.5-acre tract in Kerr County; and

WHEREAS, the priority date for the owner's right to 8.0 acre-feet of water per year is 1967, and the priority date for the owner's right to 0.45 acre-feet of water is 1967, and it is junior to Permit No. 5348; and

WHEREAS, the property to which Certificate of Adjudication No. 18-1935 is appurtenant was updated based on a Change of Ownership that was completed on June 28, 2007 and the appurtenant acreage was updated to 42.60 acres out of 45.10 acres in Survey No. 1724, Abstracts 844 and 1379, Survey No. 638, Abstract 368, Survey No. 1911, Abstract 2024, Survey No. 1912, Abstract 2036, and Survey No. 1329, Abstract 574 in Kerr County; and

WHEREAS, Applicants seek to amend Certificate of Adjudication No. 18-1935 to increase the combined diversion rate to 0.2451 cfs (110 gpm); and

WHEREAS, the Texas Commission on Environmental Quality finds that jurisdiction over the application is established; and

WHEREAS, this permit, if granted, is subject to requirements and orders of the South Texas Watermaster; and

WHEREAS, the Executive Director recommends that special conditions be included in this amendment; and

WHEREAS, the Commission has complied with the requirements of the Texas Water Code and rules of the Texas Commission on Environmental Quality in issuing this amendment;

NOW, THEREFORE, this amendment to Certificate of Adjudication No. 18-1935, designated Certification of Adjudication No. 18-1935B, is issued to Robert P. Michel and Edythe S. Michel, subject to the following terms and conditions:

1. DIVERSION

In lieu of the previous maximum diversion rate authorization, Owners are authorized to divert at a maximum combined diversion rate of 0.2451 cfs (110 gpm).

2. PRIORITY

- A. The priority date for the owner's right to 8.0 acre-feet of water per year is 1967, and the priority date for the owner's right to 0.45 acre-feet of water is 1967, and it is junior to Permit No. 5348.
- B. The time priority for the increase in diversion rate is August 31, 2018.

3. SPECIAL CONDITIONS

A. Diversion of water at the increased diversion rate shall be restricted based on the following streamflows at USGS Gage No. 08167000 - Guadalupe River at Comfort, TX, as set forth in Paragraphs 3.B-3.E below.

Season	Subsistence	Base
Winter	31 cfs	110 cfs
Spring	18 cfs	100 cfs
Summer	2 cfs	75 cfs
Fall	25 cfs	110 cfs

cfs = cubic feet per second

B. Seasons are defined as follows: Winter (January through March), Spring (April through June), Summer (July through September), and Fall (October through December).

Subsistence Flow Special Conditions and 50% Rule

C. Owners shall not divert at the increased diversion rate if the average adjusted streamflow at USGS Gage No. 08167000 – Guadalupe River at Comfort, TX, is less than or equal to the applicable subsistence flow. The "average adjusted streamflow" at the gage is the average of adjusted streamflows measured at the gage for the previous 24 hours. The "adjusted streamflow" at the gage at any time is the measured streamflow that would occur at the gage at that time in the absence of any diversions by Owners. Unless informed otherwise by the South Texas Watermaster, Owners may assume that under all conditions, measured

- streamflow plus the rate at which water is being diverted at that time by Owners under this water right equals adjusted streamflow.
- D. If average adjusted streamflow at USGS Gage No. 08167000 Guadalupe River at Comfort, TX is greater than the applicable subsistence flow but less than the applicable base flow, Owners shall not divert in excess of the rate that would reduce average streamflow at the gage to the applicable subsistence flow plus 50% of the difference between average adjusted streamflow at the gage and the applicable subsistence flow; provided, however, Owners are not required to adjust the diversion rate more frequently than once every 24 hours.

Base Flow Special Condition

- E. If average adjusted streamflow at USGS Gage No. 08167000 Guadalupe River at Comfort, TX is greater than the applicable base flow, Owners shall not divert in excess of the rate that would reduce average streamflow at the gage to the applicable base flow; provided, however, Owners are not required to adjust the diversion rate more frequently than once every 24 hours.
- F. Owners shall install and maintain a measuring device which accounts for, within 5% accuracy, the quantity of water diverted from the point and maintain measurement records.
- G. Owners shall allow representatives of the South Texas Watermaster reasonable access to the property to inspect the measuring device and records.
- H. Owners shall contact the South Texas Watermaster prior to diversion of water authorized by this amendment.

This amendment is issued subject to all terms, conditions, and provisions contained in Certificate of Adjudication No. 18-1935, as amended, except as specifically amended herein.

This amendment is issued subject to all senior and superior water rights in the Guadalupe River Basin.

Owners agree to be bound by the terms, conditions and provisions contained herein and such agreement is a condition precedent to the granting of this amendment.

All other matters requested in the application which are not specifically granted by this amendment are denied.

This amendment is issued subject to the Rules of the Texas Commission on Environmental Quality and to the right of continuing supervision of state water resources exercised by the Commission.

	For the Commission
Date issued:	

TEXAS COMMISSION ON ENVIRONMENTAL QUALITY



NOTICE OF AN APPLICATION TO AMEND A CERTIFICATE OF ADJUDICATION

APPLICATION NO. 18-1935B

Robert P. Michel and Edythe S. Michel seek to amend Certificate of Adjudication No. 18-1935 to increase their combined diversion rate to 0.2451 cfs (110 gpm) in Kerr County, Guadalupe River Basin. More information on the application and how to participate in the permitting process is given below.

APPLICATION. Robert P. Michel and Edythe S. Michel, 712 Sparks Ave., Austin, Texas 78705, Owners/Applicants, have applied to the Texas Commission on Environmental Quality (TCEQ) to amend Certificate of Adjudication No. 18-1935 pursuant to Texas Water Code (TWC) § 11.122 and TCEQ Rules Title 30 Texas Administrative Code (TAC) §§ 295.1, et seq. Notice is being published and mailed to water rights holders of record in the Guadalupe River Basin pursuant to Title 30 TAC § 295.158(b)(2).

Certificate of Adjudication No. 18-1935, as amended, authorizes Robert P. Michel and Edythe S. Michel (Owners) to divert and use not to exceed 8.0 acre-feet of water per year from a point on the North Fork of the Guadalupe River, tributary of the Guadalupe River, Guadalupe River Basin at a maximum diversion rate of 0.1 cfs (44.9 gpm) for agricultural purposes to irrigate 8 acres out of a 56.15-acre tract in Kerr County.

Owners are also authorized to divert and use not to exceed 0.45 acre-feet of water per year from the same point on the North Fork of the Guadalupe River at a maximum diversion rate of 0.0225 cfs (10.1 gpm) for agricultural purposes to irrigate 0.68 acres out of an 18.49-acre portion of a 81.5-acre tract in Kerr County.

The priority date for the owner's right to 8 acre-feet of water per year is 1967, and the priority date for the owner's right to 0.45 acre-feet of water is 1967, and it is junior to Permit No. 5348.

The property to which Certificate of Adjudication No. 18-1935 is appurtenant was updated based on a Change of Ownership that was completed on June 28, 2007 and the appurtenant acreage was updated to 42.60 acres out of 45.10 acres in Survey No. 1724, Abstracts 844 and 1379, Survey No. 638, Abstract 368, Survey No. 1911, Abstract 2024, Survey No. 1912, Abstract 2036, and Survey No. 1329, Abstract 574 in Kerr County.

Applicants seek to amend Certificate of Adjudication No. 18-1935 to increase the combined diversion rate to 0.2451 cfs (110 gpm).

The application and partial fees were received on July 16, 2018. Additional fees were received on August 23, 2018. The application was declared administratively complete and filed with the

Office of the Chief Clerk on August 31, 2018.

The Executive Director has completed the technical review of the application and prepared a draft amendment. The draft amendment, if granted, would include special conditions, including, but not limited to, streamflow restrictions. The application, technical memoranda, and Executive Director's draft amendment are available for viewing on the TCEQ web page at: https://www.tceq.texas.gov/permitting/water_rights/wr-permitting/view-wr-pend-apps.
Alternatively, you may request a copy of the documents by contacting the TCEQ Office of the Chief Clerk by phone at (512) 239-3300 or by mail at TCEQ OCC, Notice Team (MC-105), P.O. Box 13087, Austin, Texas 78711.

PUBLIC COMMENT / PUBLIC MEETING. Written public comments and requests for a public meeting should be submitted to the Office of the Chief Clerk, at the address provided in the information section below, within 30 days of the date of newspaper publication of the notice. A public meeting is intended for the taking of public comment and is not a contested case hearing. A public meeting will be held if the Executive Director determines that there is a significant degree of public interest in the application.

CONTESTED CASE HEARING. The TCEQ may grant a contested case hearing on this application if a written hearing request is filed within 30 days from the date of newspaper publication of this notice. The Executive Director may approve the application unless a written request for a contested case hearing is filed within 30 days after newspaper publication of this notice.

To request a contested case hearing, you must submit the following: (1) your name (or for a group or association, an official representative), mailing address, daytime phone number, and fax number, if any; (2) applicant's name and permit number; (3) the statement "[I/we] request a contested case hearing;" (4) a brief and specific description of how you would be affected by the application in a way not common to the general public; and (5) the location and distance of your property relative to the proposed activity. You may also submit proposed conditions for the requested permit which would satisfy your concerns. Requests for a contested case hearing must be submitted in writing to the Office of the Chief Clerk at the address provided in the information section below.

If a hearing request is filed, the Executive Director will not issue the permit and will forward the application and hearing request to the TCEQ Commissioners for their consideration at a scheduled Commission meeting.

INFORMATION. Written hearing requests, public comments, or requests for a public meeting should be submitted to the Office of the Chief Clerk, MC 105, TCEQ, P.O. Box 13087, Austin, TX 78711-3087 or electronically at https://www14.tceq.texas.gov/epic/eComment/ by entering ADJ 1935 in the search field. For information concerning the hearing process, please contact the Public Interest Counsel, MC 103, at the same address. For additional information, individual members of the general public may contact the Public Education Program at 1-800-687-4040. General information regarding the TCEQ can be found at our web site at_www.tceq.texas.gov. Si desea información en Español, puede llamar al 1-800-687-4040 o por el internet al http://www.tceq.texas.gov.

Issued:

Texas Commission on Environmental Quality

INTEROFFICE MEMORANDUM

To: Natalia Ponebshek, Project Manager Date: March 9, 2022

Water Rights Permitting Team

Through: Leslie Patterson, Team Leader

Resource Protection Team

Jennifer Allis, Senior Water Conservation Specialist

Resource Protection Team

From: Trent Jennings, Water Conservation Specialist

Resource Protection Team

Subject: Robert P. Michel and Edythe S. Michel

ADJ 1935B

CN603993619, CN604858225

North Fork of the Guadalupe River, Guadalupe River Basin

Kerr County

APPLICATION SUMMARY

Certificate of Adjudication No. 18-1935 (Certificate), as amended, authorizes Robert P. Michel and Edythe S. Michel (Applicants) to divert 8.0 acre-feet of water and 0.45 acre-feet of water per year from a point on the North Fork of the Guadalupe River, Guadalupe River Basin, at a maximum diversion rate of 0.1 (44.9 gpm) and 0.0225 cfs (10.1 gpm), respectively, for agricultural purposes in Kerr County.

Applicants' request to amend the Certificate to increase the diversion rate to a maximum combined diversion rate of 0.2451 cfs (110 gpm).

WATER CONSERVATION REVIEW

Pursuant to Title 30 Texas Administrative Code §295.9, a water conservation plan is not required to be submitted for this application.

The application is consistent with the 2021 Region J Water Plan and the 2022 State Water Plan because there is nothing in the water plans that conflicts with issuing this proposed amendment.

RECOMMENDATIONS

Resource Protection Staff have no recommendations regarding the proposed amendment, if granted.

Trent Jennings, Water Conservation Specialist

Texas Commission on Environmental Quality

INTEROFFICE MEMORANDUM

To: Natalia Ponebshek, Project Manager **Date:** March 11, 2022

Water Rights Permitting Team

Through: Leslie Patterson Team Leader

> Resource Protection Team

From: George Gable, Aquatic Scientist

Resource Protection Team

Subject: Robert P. Michel and Edythe S. Michel

ADJ 1935

CN603993619, CN604858225

North Fork Guadalupe River, Guadalupe River Basin

Kerr County

Environmental reviews of water right applications are conducted in accordance with applicable provisions of the Texas Water Code (TWC) and the administrative rules of the Texas Commission on Environmental Quality (TCEQ). The provisions applicable to environmental reviews can vary according to the type and the location of the authorization requested.

APPLICATION SUMMARY

Certificate of Adjudication No. 18-1935 (Certificate), as amended, authorizes Robert P. Michel and Edythe S. Michel (Applicants) to divert 8.0 acre-feet of water and 0.45 acre-feet of water per year from a point on the North Fork of the Guadalupe River, Guadalupe River Basin, at a maximum diversion rate of 0.1 (44.9 gpm) and 0.0225 cfs (10.1 gpm), respectively, for agricultural purposes in Kerr County.

Applicants' request to amend the Certificate to increase the diversion rate to a maximum combined diversion rate of 0.2451 cfs (110 gpm).

ENVIRONMENTAL ANALYSIS

Aquatic and Riparian Habitats: The Applicants' diversion point is located on the North Fork Guadalupe River, a perennial river, in the Balcones Canyonlands ecoregion (Griffith *et. al.* 2007).

The checklist for the Guadalupe River Basin identified 57 species of ichthyofauna occurring within the Upper Guadalupe hydrologic unit (United States Geologic Survey (USGS) code 12100201) (Hendrickson and Cohen 2015). The Cascade Caverns salamander (*Eurycea latitans*), Guadalupe bass (*Micropterus treculii*), Guadalupe darter (*Percina apristis*), headwater catfish (*Ictalurus lupus*), Medina roundnose minnow (*Dionda nigrotaeniata*), plateau shiner (*Cyprinella lepida*), a

Robert P. Michel and Edythe S. Michel, ADJ 1935B North Fork Guadalupe River, Guadalupe River Basin Page 2 of 4

caddisfly (Ochrotrichia capitana), false spike (Fusconaia mitchelli), Guadalupe fatmucket (Lampsilis bergmanni), Guadalupe orb (Cyclonaias necki), two mollusks species with no common name (Marstonia comalensis and Elimia comalensis), and Cagle's map turtle (Graptemys caglei), high-interest aquatic and aquatic dependent species, have been determined to occur in Kerr County (TPWD 2015). This amendment is not expected to have an effect on any high-interest aquatic or aquatic dependent species because Resource Protection staff is recommending streamflow restrictions.

On August 8, 2012, the TCEQ adopted environmental flow standards for the Guadalupe, San Antonio, Mission, and Aransas Rivers, and Mission, Copano, Aransas, and San Antonio Bays (Title 30 Texas Administrative Code (TAC) Chapter 298 Subchapter E). These environmental flow standards are considered adequate to support a sound ecological environment (Title 30 TAC §298.360).

The Applicants are requesting to increase the diversion rate, which would be subject to the adopted standards. This review is conducted in accordance with §11.147(e-3) of the TWC and Title 30 TAC Chapter 298 Subchapter E Guadalupe, San Antonio, Mission, and Aransas Rivers, and Mission, Copano, Aransas, and San Antonio Bays. In Title 30 TAC §298.380(c)(1) environmental flow standards were established at USGS Gage No. 08167000 – Guadalupe River at Comfort, Texas, and the applicable environmental flow standards are shown in Table 1.

Table 1. Environmental Flow Standards at USGS Gage No. 08167000 – Guadalupe River at Comfort, TX.

<u> </u>	Coole all a second	D
Season	Subsistence	Base
Winter	31 cfs	110 cfs
Spring	18 cfs	100 cfs
Summer	2 cfs	75 cfs
Fall	25 cfs	110 cfs

cfs = cubic feet per second

Subsistence and base flow standards vary depending on the season. Seasons are defined in Title 30 TAC §298.355 as follows: Winter (January through March), Spring (April through June), Summer (July through September), and Fall (October through December).

No special conditions for high flow pulses are required because the proposed maximum diversion rate, 0.2451 cfs (110 gpm), is less than 20 % of the applicable pulse trigger level requirements of an applicable high flow pulse, as described in Title 30 TAC § 298.385(b).

Resource Protection staff recommend that diversion of water under this proposed amendment should be limited to comply with the applicable environmental flow standards.

Recreational Uses: The North Fork Guadalupe River (Segment 1817), has a designated primary contact recreation 1 use (TCEQ 2018). The Applicants' request should not adversely impact recreational uses of the segment.

Water Quality: The North Fork Guadalupe River (Segment 1817) has a designated exceptional aquatic life use (TCEQ 2018). Segment 1817, from the confluence with the Guadalupe River in Kerr County to a point 18.2 km (11.3 mi) upstream of Boneyard Draw in Kerr County, is identified as non-supporting for fish and macrobenthic communities and concerns for screening levels for impaired habitat (TCEQ 2020). The Applicants' request should not adversely impact water quality.

RECOMMENDATIONS

Resource Protection staff recommend the following Special Conditions be included in the proposed amendment, if granted:

1. Diversion of water shall be restricted based on the following streamflows at USGS Gage No. 08167000 – Guadalupe River at Comfort, TX, as set forth in Special Conditions 2-5 below.

Season	Subsistence	Base
Winter	31 cfs	110 cfs
Spring	18 cfs	100 cfs
Summer	2 cfs	75 cfs
Fall	25 cfs	110 cfs

cfs = cubic feet per second

2. Seasons are defined as follows: Winter (January through March), Spring (April through June), Summer (July through September), and Fall (October through December).

Subsistence Flow Special Conditions and 50% rule

3. Owners shall not divert if the average adjusted streamflow at USGS Gage No. 08167000 – Guadalupe River at Comfort, TX, is less than or equal to the applicable subsistence flow. The "average adjusted streamflow" at the gage is the average of adjusted streamflows measured at the gage for the previous 24 hours. The "adjusted streamflow" at the gage at any time is the measured streamflow that would occur at the gage at that time in the absence of any diversions by Owners. Unless informed otherwise by the South Texas Watermaster, Owners may assume that under all conditions, measured streamflow plus the rate at which water is being diverted at that time by Owners under this water right equals adjusted streamflow.

Robert P. Michel and Edythe S. Michel, ADJ 1935B North Fork Guadalupe River, Guadalupe River Basin Page 4 of 4

4. If average adjusted streamflow at USGS Gage No. 08167000 – Guadalupe River at Comfort, TX is greater than the applicable subsistence flow but less than the applicable base flow, Owners shall not divert in excess of the rate that would reduce average streamflow at the gage to the applicable subsistence flow plus 50% of the difference between average adjusted streamflow at the gage and the applicable subsistence flow; provided, however, Owners are not required to adjust the diversion rate more frequently than once every 24 hours.

Base Flow Special Condition

5. If average adjusted streamflow at USGS Gage No. 08167000 – Guadalupe River at Comfort, TX is greater than the applicable base flow, Owners shall not divert in excess of the rate that would reduce average streamflow at the gage to the applicable base flow; provided, however, Owners are not required to adjust the diversion rate more frequently than once every 24 hours.

LITERATURE CITED

Griffith GE, Bryce SA, Omernik JM, Rogers AC. 2007. Ecoregions of Texas - Project Report to Texas Commission on Environmental Quality. Reston (VA): U.S. Geological Survey. Report No.: AS-199. 125p.

Hendrickson DA, Cohen AE. 2015. Fishes of Texas Project Database [Internet]. [2022 February 23]; Version 2.0. Available from http://www.fishesoftexas.org/home/doi:10.17603/C3WC70

TCEQ. 2018. Texas Surface Water Quality Standards §§307.1-307.10. Austin (TX): Texas Commission on Environmental Quality.

TCEQ. 2020. Texas Integrated Report of Surface Water Quality. Austin (TX): Texas Commission on Environmental Quality.

TPWD. 2015. TPWD County Lists of Texas Protected Species and Species of Greatest Conservation Need [Internet]. Austin (TX): Kerr County, revised October 21, 2021. [2022 February 14]. Available from http://tpwd.texas.gov/gis/rtest/.

George M. Gable II	
George Gable, Aquatic Scientist	

Texas Commission on Environmental Quality

INTEROFFICE MEMORANDUM

To: Natalia Ponebshek, Project Manager Date: May 9, 2022

Water Rights Permitting Team

Through Kathy Alexander, Ph.D., Policy and Technical Analyst

Water Availability Division

TG Trent Gay, Team Leader

Surface Water Availability Team

From: Jenny M. Torres, Hydrologist

Surface Water Availability Team

Subject: Robert P. Michel and Edythe S. Michel

ADJ 1935

CN603993619, CN604858225

North Fork of the Guadalupe River, Guadalupe River Basin

Kerr County

HYDROLOGY REVIEW

Application Summary

Certificate of Adjudication No. 18-1935 (Certificate), as amended, authorizes Robert P. Michel and Edythe S. Michel (Applicants) to divert 8.0 acre-feet of water and 0.45 acre-feet of water per year from a point on the North Fork of the Guadalupe River, Guadalupe River Basin, at a maximum diversion rate of 0.1 cfs (44.9 gpm) and 0.0225 cfs (10.1 gpm), respectively, for agricultural purposes in Kerr County.

Applicants' request to amend the Certificate to increase the diversion rate to a maximum combined diversion rate of 0.2451 cfs (110 gpm).

The application was declared administratively complete on August 31, 2018.

Hydrology Review

Resource protection staff recommended flow requirements for this application. See the Resource Protection Memo dated March 11, 2022.

The application does not request to increase the authorized diversion amount; therefore, a water availability analysis is not necessary. However, the application must be reviewed to ensure that the request does not affect other water rights. Increasing the diversion rate does not increase the amount of water authorized for diversion. Therefore, Staff is of the opinion that no other water rights should be affected by the application.

In addition, the application is subject to the requirements and orders of the South Texas Watermaster. The Watermaster actively manages water rights on a daily basis and protects senior water rights in times of shortage. Therefore, existing water rights should not be affected by the application.

Conclusion

Staff can support granting the application.

Note that the application is subject to the requirements and orders of the South Texas Watermaster.

Jenny M Torres, Hydrologist

TCEQ Interoffice Memorandum

To:	Office of Chief Clerk Texas Commission on Environmental Quality	113259
Thru:	Christopher Kozlowski, Team Leader Water Rights Permitting Team	ON ESC CHIEF C
From:	Martha Todd, Project Manager Water Rights Permitting Team	LEBIS
Date:	August 31, 2018	OFFICE S. S.
Subject:	Robert and Edythe Michel	7

ADJ 1935 CN603993619, CN604858225, RN101470680

Application No. 18-1935B to amend Certificate of Adjudication No. 18-

1935A

Texas Water Code § 11.122, Requiring Mailed and Published Notice

North Fork of the Guadalupe River, Guadalupe River Basin

Kerr County

The application and partial fees were received on July 16, 2018. Additional fees were received on August 28, 2018. The application was declared administratively complete and filed with the Office of the Chief Clerk on August 31, 2018. Full Basin mailed and published notice to water right holders of record in the Guadalupe River Basin is required pursuant to Title 30 Texas Administrative Code § 295.158.

All fees have been paid and the application is sufficient for filing.

Martha Todd, Project Manager Water Rights Permitting Team

martha Jold

Water Rights Permitting and Availability Section

OCC Mailed Notice Required YES

 \square NO





TEXAS COMMISSION ON ENVIRONMENTAL QUALITY

Protecting Texas by Reducing and Preventing Pollution August 15, 2018

Mr. John J. Carlton The Carlton Law Firm, PLLC 4301 Westbank Dr, Suite B-130 Austin, TX 78746-6568

CERTIFIED MAII

AJ

RE:

Robert P. Michel and Edythe S. Michel

ADJ 1935

CN603993619, CN604858225, RN101470680

Application No. 18-1935B to Amend Certificate of Adjudication No. 18-1935

Texas Water Code § 11.122, Requiring Mailed and Published Notice

North Fork of the Guadalupe River, Guadalupe River Basin

Kerr County

Dear Mr. Carlton:

This acknowledges receipt, on July 16, 2018, of the referenced application and fees in the amount of \$112.50 (Receipt No. M827856, enclosed).

Before the application can be declared administratively complete, remit fees in the amount of \$336.52 as described below. Please make checks payable to the TCEQ or Texas Commission on Environmental Quality.

Fees Due	\$	33652
		112.50
Fees Received	æ	
	\$	449.02
Total Fees	<u>\$</u>	336.52
Postage Fee (Guadalupe River Basin)	Φ.	
Recording Fee	\$	12.50
	D	100.00
Filing Fee (Amendment)	ď	100.00

Please provide the requested fees by September 14, 2018 or the application may be returned pursuant to Title 30 Texas Administrative Code § 281.18.

If you have any questions concerning this matter, please contact me via email at martha.todd@tceq.texas.gov or by telephone at (512) 239-4022.

Sincerely,

Martha Todd, Project Manager Water Rights Permitting Team

Water Rights Permitting and Availability Section

Enclosure

The Carlton Law Firm, P.L.L.C.

4301 Westbank Drive, Suite B-130 Austin, Texas 78746

> Phone: (512) 614-0901 Facsimile: (512) 900-2855

John J. Carlton

August 23, 2018

VIA FIRST CLASS MAIL

TCEQ, Financial Administration Division Cashier's Office, MC-214 PO Box 13087 Austin, Texas 78711-3087

RE:

Submission of Additional Payment – Robert P. Michel and Edythe S. Michel; ADJ 1935; CN603993619, CN604858225, RN101470680 Application No. 18-1935B to Amend Certificate of Adjudication No. 18-1935, Texas Water Code §11.122, Requiring Mailed and Published Notice

Dear Clerk:

Enclosed please find check number 3368, in the amount of \$336.52, and made payable to "TCEQ." This payment is being submitted pursuant to correspondence received from Martha Todd and dated August 15, 2018, a copy of which is also enclosed for your convenience.

Thank you for your attention to the enclosed and please do not hesitate to contact me if you have any questions or need anything further.

Sincerely,

RECEIVED

AUG 2 0 2018

WATER RIGHTS PERMITTING

THE CARLTON LAW FIRM, P.L.L.C.

John J. Carlton

Attorney for Robert P. and Edythe S. Michel

Enclosures as stated.

cc: Martha Todd, with enclosures, via email to martha.todd@tceq.texas.gov

800-40-18 09-18 NK

Basis2 Historical Receipt Report

Selected date range 28-AUG-18 - 28-AUG-18

		Fee WUP
		Account Number & Name WUP: WATER USE PERMITS
M830030	M830014A M830029	<u>Endorse.</u> # M830028
N	z z	T-Code
ADJ142539	ADJ142538	<u>Fac/Per</u> ADJ181935B
1630	60100607 1629	Check #
EASON JR, C R	PLLC (THE) LH WILDRIDGE LLC EASON JR, C R	Paid In By CARLTON LAW FIRM
CARMON R CHANGE OF OWNER/EASON JR, CARMON R	ROBERT P/EDYTHE S CHANGE OF OWNER/EASON JR,	Paid In For AMEND/MICHEL,
28-AUG-18	28-AUG-18 28-AUG-18	Tran Date
-\$100.00	-\$134.90 -\$100.00	Receipt Amount

Total (Fee Code):

-\$671.42

Report_ID:

Martha Todd

From:

Katy Hennings

Sent:

Thursday, August 23, 2018 2:38 PM

To:

Martha Todd

Cc:

John Carlton

Subject:

Robert and Edythe Michel - Application No. 18-1935B to Amend Certificate of

Adjudication

Follow Up Flag:

Follow up

Flag Status:

Flagged

Good afternoon, Ms. Todd.

Attached please find a courtesy copy of correspondence to the TCEQ Financial Administration Division, including its enclosures, regarding the above-referenced matter.

If you have any questions or need anything further, please let us know.

Thank you!

Katy

Please note our new office location below for your records, effective November 1, 2017.

Katy Hennings Paralegal



P.L.L.C. 4301 Westbank Drive, Suite B-130 Austin, Texas 78746

(512) 614-0901(o) (512) 900-2855(f)

CONFIDENTIALITY NOTICE: This e-mail transmission fand day attachments) may contain confidential information belonging to the sender that is protected by the attorney-chent privilege. If you receive this in error please contact the sender.

The Carlton Law Firm, P.L.L.C.

4301 Westbank Drive, Suite B-130 Austin, Texas 78746

> Phone: (512) 614-0901 Facsimile: (512) 900-2855

John J. Carlton

August 23, 2018

VIA FIRST CLASS MAIL

TCEQ, Financial Administration Division Cashier's Office, MC-214 PO Box 13087 Austin, Texas 78711-3087

RE:

Submission of Additional Payment – Robert P. Michel and Edythe S. Michel; ADJ 1935; CN603993619, CN604858225, RN101470680 Application No. 18-1935B to Amend Certificate of Adjudication No. 18-1935, Texas Water Code §11.122, Requiring Mailed and Published Notice

Dear Clerk:

Enclosed please find check number 3368, in the amount of \$336.52, and made payable to "TCEQ." This payment is being submitted pursuant to correspondence received from Martha Todd and dated August 15, 2018, a copy of which is also enclosed for your convenience.

Thank you for your attention to the enclosed and please do not hesitate to contact me if you have any questions or need anything further.

Sincerely,

THE CARLTON LAW FIRM, P.L.L.C.

John J. Carlton

Attorney for Robert P. and Edythe S. Michel

Enclosures as stated.

cc: Martha Todd, with enclosures, via email to martha.todd/@iceq.texas.gov

Bryan W. Shaw, Ph.D., P.E., Chairman Toby Baker, Commissioner Jon Niermann, Commissioner Stephanie Bergeron Perdue, Interim Executive Director



TEXAS COMMISSION ON ENVIRONMENTAL QUALITY

Protecting Texas by Reducing and Preventing Pollution

August 15, 2018

Mr. John J. Carlton The Carlton Law Firm, PLLC 4301 Westbank Dr, Suite B-130 Austin, TX 78746-6568

CERTIFIED MAIL

RE:

Robert P. Michel and Edythe S. Michel

ADJ 1935

CN603993619, CN604858225, RN101470680

Application No. 18-1935B to Amend Certificate of Adjudication No. 18-1935

Texas Water Code § 11.122, Requiring Mailed and Published Notice

North Fork of the Guadalupe River, Guadalupe River Basin

Kerr County

Dear Mr. Carlton:

This acknowledges receipt, on July 16, 2018, of the referenced application and fees in the amount of \$112.50 (Receipt No. M827856, enclosed).

Before the application can be declared administratively complete, remit fees in the amount of \$336.52 as described below. Please make checks payable to the TCEQ or Texas Commission on Environmental Quality.

Filing Fee (Amendment)	\$ 100.00
Recording Fee	\$ 12.50
Postage Fee (Guadalupe River Basin)	\$ 336.52
Total Fees	\$ 449.02
Fees Received	\$ 112.50
Fees Due	\$ 336.52

Please provide the requested fees by September 14, 2018 or the application may be returned pursuant to Title 30 Texas Administrative Code § 281.18.

If you have any questions concerning this matter, please contact me via email at martha.todd@tceq.texas.gov or by telephone at (512) 239-4022.

Sincerely,

Martha Todd, Project Manager

(marther foods

Water Rights Permitting Team Water Rights Permitting and Availability Section

Enclosure


TCEQ - A/R RECEIPT REPORT BY ACCOUNT NUMBER

		WTR USE PERMITS	Fee Description	
WATER USE PERMITS	WUP	MUÞ .	Account Name	Account#

USE PERMITS	int# int Name
M827856 ADJ181935 CARLTON LAW FIRM PLLC (THE)	Ref#1 Ref#2 Paid In By
3330 071618 SPREDEAU	Check Number CC Type Card Auth. Tran Coc User Data Rec Code
C N	Tran Code
BS00067339 D8806981	Slip Key Document#
16-JUL-18	<u>Tran Date</u>
-\$112.50	Tran Amount

Total (Fee Code):

-\$112.50



Bryan W. Shaw, Ph.D., P.E., Chairman Toby Baker, Commissioner Jon Niermann, Commissioner Stephanie Bergeron Perdue, Interim Executive Director



TEXAS COMMISSION ON ENVIRONMENTAL QUALITY

Protecting Texas by Reducing and Preventing Pollution

August 15, 2018

Mr. John J. Carlton The Carlton Law Firm, PLLC 4301 Westbank Dr, Suite B-130 Austin, TX 78746-6568

CERTIFIED MAIL

9489 0090 0027 6009 3701 19

RE: Robert P. Michel and Edythe S. Michel

ADJ 1935

CN603993619, CN604858225, RN101470680

Application No. 18-1935B to Amend Certificate of Adjudication No. 18-1935

Texas Water Code § 11.122, Requiring Mailed and Published Notice

North Fork of the Guadalupe River, Guadalupe River Basin

Kerr County

Dear Mr. Carlton:

This acknowledges receipt, on July 16, 2018, of the referenced application and fees in the amount of \$112.50 (Receipt No. M827856, enclosed).

Before the application can be declared administratively complete, remit fees in the amount of \$336.52 as described below. Please make checks payable to the TCEQ or Texas Commission on Environmental Quality.

Filing Fee (Amendment)	\$ 100.00
Recording Fee	\$ 12.50
Postage Fee (Guadalupe River Basin)	\$ 336.52
Total Fees	\$ 449.02
Fees Received	\$ 112.50
Fees Due	\$ 336.52

Please provide the requested fees by **September 14, 2018** or the application may be returned pursuant to Title 30 Texas Administrative Code § 281.18.

If you have any questions concerning this matter, please contact me via email at martha.todd@tceq.texas.gov or by telephone at (512) 239-4022.

Sincerely,

Martha Todd, Project Manager Water Rights Permitting Team

Water Rights Permitting and Availability Section

Enclosure




TCEQ - A/R RECEIPT REPORT BY ACCOUNT NUMBER

WIX OUR TERMITS	Fee Description
WUP WUP WATER USE PERMITS	Account# Account Name
M827856 ADJ181935 CARLTON LAW FIRM PLLC (THE)	Ref#1 Ref#2 Paid In By
3330 071618 SPREDEAU	Check Number CC Type Card Auth. Tran Cod User Data Rec Code
C ^X	Tran Code Rec Code
B\$00067339 D8806981	Slip Key Document#
16-JUL-18	Tran Date
-\$112.50	Tran Amount

Total (Fee Code):

-\$112.50



The Carlton Law Firm, P.L. ... C.

4301 Westbank Drive, Suite B-130 Austin, Texas 78746

> Phone: (512) 614-0901 Facsimile: (512) 900-2855

John J. Carlton

July 16, 2018

05

STATE COMPTACE

<u>Via Hand Delivery</u>

TCEQ, Financial Administration Division Cashier's Office, MC-214 Building A, 3rd Floor 12100 Park 35 Circle Austin, Texas 78711-3088

RE:

Submission of Payment for Application to Amend Water Rights for Certificate of Adjudication No. 18-1935, owned by Robert P. Michel (CN603993619) and Edythe S. Michel (CN604858225).

Dear Clerk:

Enclosed please find check number 3330, in the amount of \$112.50, and made payable to "TCEQ." Also enclosed is completed Worksheet 8.0, detailing the calculation of the enclosed fees.

These materials are being submitted pursuant to the above-referenced Application to Amend Water Rights for Certificate of Adjudication No. 18-1935, owned by Robert P. Michel and Edythe S. Michel.

Thank you for your attention to the enclosed and please do not hesitate to contact me if you have any questions or need anything further.

Sincerely,

THE CARLTON LAW FIRM, P.L.L.C.

John J. Carlton

Attorney for Robert P. and Edythe S. Michel

Enclosures as stated.

cc:

TCEQ Water Availability Division, via hand delivery, with enclosures.

WORKSHEET 8.0 CALCULATION OF FEES

This worksheet is for calculating required application fees. Applications are not Administratively Complete until all required fees are received. **Instructions, Page. 34**

1. NEW APPROPRIATION


	Description	Amount (\$)
	Circle fee correlating to the total amount of water* requested for any new appropriation and/or impoundment. Amount should match total on Worksheet 1, Section 1. Enter corresponding fee under Amount (\$) .	
	<u>In Acre-Feet</u>	
Filing Fee	a. Less than 100 \$100.00	
	b. 100 - 5,000 \$250.00	
	c. 5,001 - 10,000 \$500.00	
	d. 10,001 - 250,000 \$1,000.00	
	e. More than 250,000 \$2,000.00	
Recording Fee		\$25.00
Agriculture Use Fee	Only for those with an Irrigation Use. Multiply 50¢ x Number of acres that will be irrigated with State Water. **	
	Required for all Use Types, excluding Irrigation Use.	
Use Fee	Multiply \$1.00 x Maximum annual diversion of State Water in acrefeet. **	
Recreational Storage	Only for those with Recreational Storage.	
Fee	Multiply \$1.00 x acre-feet of in-place Recreational Use State Water to be stored at normal max operating level.	
	Only for those with Storage, excluding Recreational Storage.	
Storage Fee	Multiply $50 \$ x acre-feet of State Water to be stored at normal max operating level.	
Mailed Notice	Cost of mailed notice to all water rights in the basin. Contact Staff to determine the amount (512) 239-4691.	
	TOTAL	S

2. AMENDMENT OR SEVER AND COMBINE

	Description	Amount (\$)
Filing Fee	Amendment: \$100	100.00
1 ming 1 ce	OR Sever and Combine: \$100 xof water rights to combine	
Recording Fee		\$12.50
Mailed Notice	Additional notice fee to be determined once application is submitted.	577, 34
	TOTAL INCLUDED	\$ 112.50

3. BED AND BANKS

	Description	Amount (\$)
Filing Fee		\$100.00
Recording Fee		\$12.50
Mailed Notice	Additional notice fee to be determined once application is submitted.	
	TOTAL INCLUDED	S



The Carlton Law Firm, P.L.L.C.

4301 Westbank Drive, Suite B-130 Austin, Texas 78746

> Phone: (512) 614-0901 Facsimile: (512) 900-2855

John J. Carlton

Via Hand Delivery

TCEQ Water Availability Division, MC-160 Building F, Suite 3101 12100 Park 35 Circle Austin, Texas 78753

RE:

July 13, 2018

Nivery

Solity Division, MC-160

Application to Amend Water Rights for Certificate of Adjudication No. 18-1935, owned by Robert P. Michel (CN603993619) and Edytha S. Michel 1935, owned by Robert P. Michel (CN603993619) and Edythe S. Michel (CN604858225).

Dear Clerk:

Enclosed please find one original and six copies of an application for water rights amendment, submitted on behalf of Robert P. Michel and Edythe S. Michel.

Please note that the payment associated with the enclosed amendment, in the amount of \$112.50, is being submitted separately to the TCEQ Cashier's Office. A courtesy copy of check number 3330 and the transmittal letter are enclosed for your convenience.

Thank you for your attention to the enclosed materials and please do not hesitate to contact me if you have any questions or need anything further.

Sincerely,

THE CARLTON LAW FIRM, P.L.L.C.

John J. Carlton

Attorney for Robert P. and Edythe S. Michel

Enclosures as stated.

cc:

TCEQ Cashier's Office, via hand delivery, without enclosures.

TEXAS COMMISSION ON ENVIRONMENTAL QUALITY

TCEQ WATER RIGHTS PERMITTING APPLICATION

ADMINISTRATIVE INFORMATION CHECKLIST

Complete and submit this checklist for each application. See Instructions Page. 5.

APPLICANT(S): Robert P. Michel and Edythe S. Michel

/N	Y/N
Administrative Information Report	YWorksheet 3.0
Additional Co-Applicant Information	NAdditional W.S 3.0 for each Point
Additional Co-Applicant Signature Pages	NRecorded Deeds for Diversion Points
Written Evidence of Signature Authority	NConsent For Diversion Access
Technical Information Report	N Worksheet 4.0
USGS Map (or equivalent)	N TPDES Permit(s)
Map Showing Project Details	N WWTP Discharge Data
Original Photographs	N 24-hour Pump Test
Water Availability Analysis	N Groundwater Well Permit
Worksheet 1.0	N Signed Water Supply Contract
Recorded Deeds for Irrigated Land	N Worksheet 4.1
Consent For Irrigation Land	N Worksheet 5.0
Worksheet 1.1	NAddendum to Worksheet 5.0
Addendum to Worksheet 1.1	N Worksheet 6.0
Worksheet 1.2	N Water Conservation Plan(s)
Addendum to Worksheet 1.2	N Drought Contingency Plan(s)
Worksheet 2.0	Documentation of Adoption 👄 💢
Additional W.S 2.0 for Each Reservoir	N Worksheet 7.0
Dam Safety Documents	N Accounting Plan
Notice(s) to Governing Bodies	Y Worksheet 8.0
Recorded Deeds for Inundated Land	YFees
Consent For Inundation Land	Worksheet 7.0

ADMINISTRATIVE INFORMATION REPORT

The following information is required for all new applications and amendments.

***Applicants are strongly encouraged to schedule a pre-application meeting with TCEQ Staff to discuss Applicant's needs prior to submitting an application. Call the Water Rights Permitting Team to schedule a meeting at (512) 239-4691.

1. TYPE OF APPLICATION (Instructions, Page. 6)
Indicate, by marking X, next to the following authorizations you are seeking.
New Appropriation of State Water XX Amendment to a Water Right * Bed and Banks
*If you are seeking an amendment to an existing water rights authorization, you must be the owner of record of the authorization. If the name of the Applicant in Section 2, does not match the name of the current owner(s) of record for the permit or certificate or if any of the co-owners is not included as an applicant in this amendment request, your application could be returned. If you or a co-applicant are a new owner, but ownership is not reflected in the records of the TCEQ, submit a change of ownership request (Form TCEQ-10204) prior to submitting the application for an amendment. See Instructions page. 6. Please note that an amendment application may be returned, and the Applicant may resubmit once the change of ownership is complete.
Please summarize the authorizations or amendments you are seeking in the space below or attach a narrative description entitled "Summary of Request."
Amendment to Certificate of Adjudication No. 18-1935 to increase the authorized withdrawal rate
from 40 gpm to 110 gpm. The annual diversion would remain unchanged at 8.45 acre-feet from
the North Fork of the Guadalupe River, Guadalupe River Basin.

2. APPLICANT INFORMATION (Instructions, Page. 6)

a.

Applicant			
Indicate the number of App (Include a copy of this secti			
What is the Full Legal Name	of the individual	or entity (applicant) applying for this permit?	
Robert P. Michel			
(If the Applicant is an entity, Secretary of State, County, or	the legal name r in the legal doc	nust be spelled exactly as filed with the Texas uments forming the entity.)	
You may search for your CN	on the TCEQ we	the TCEQ, what is the Customer Number (CN)? bsite at m?fuseaction=cust.CustSearch	
CN:603993619	(leave l	plank if you do not yet have a CN).	
What is the name and title of application is signed by an in evidence that they meet the	idividual applica	persons signing the application? Unless an ant, the person or persons must submit written the ements in 30 TAC § 295.14.	
First/Last Name: Robert F	^o . Michel		
Title: Co-Owner			
Have you provided writte 295.14, as an attachment	n evidence meet to this applicati	ing the signatory requirements in 30 TAC §	
What is the applicant's mailing may verify the address on thhttps://tools.usps.com/go/Z	e USPS website a		
Name: Robert P. Michel			
Mailing Address: 712 Spa	rks Ave		
City: Austin	State: TX	ZIP Code: 78705-3103	
Indicate an X next to the type	e of Applicant:		
XX _{Individual}	Sole Propri	etorship-D.B.A.	
Partnership	• •		
Trust	Estate		
Federal Government			
County Government			
Other Government	,		
For Corporations or Limited l State Franchise Tax ID Numb		ovide: SOS Charter (filing) Number:	

2. APPLICANT INFORMATION (Instructions, Page. 6) a. Applicant

Indicate the number of Applica	ınts/Co-Applican	ts ²
(Include a copy of this section	for each Co-Appl	licant, if any)
What is the Full Legal Name of t	he individual or ϵ	entity (applicant) applying for this permit?
Edythe S. Michel		
(If the Applicant is an entity, the Secretary of State, County, or in	legal name must the legal docume	be spelled exactly as filed with the Texas nts forming the entity.)
If the applicant is currently a cu You may search for your CN on http://www15.tceq.texas.gov/cr	the TCEQ website	
CN: 604858225	(leave blank	t if you do not yet have a CN).
What is the name and title of the application is signed by an indivevidence that they meet the sign	idual applicant, t	ns signing the application? Unless an he person or persons must submit written ats in 30 TAC § 295.14.
First/Last Name: Edythe S. N	1ichel	
Title: Co-Owner		
Have you provided written evaluation 295.14, as an attachment to	vidence meeting t this application?	he signatory requirements in 30 TAC § Yes
What is the applicant's mailing a may verify the address on the Uhttps://tools.usps.com/go/ZipLe	SPS website at	ized by the US Postal Service (USPS)? You
Name: Edythe S. Michel		ACCOUNTS OF THE PROPERTY OF TH
Mailing Address: 712 Sparks	Ave	
City: Austin St	ate: TX	ZIP Code: 78705-3103
Indicate an X next to the type of	Applicant:	
XX Individual	Sole Proprietor:	shin-D R A
	Corporation	5.54 S.154 N
	Estate	
	 State Governme	ent
County Government	City Governme	at
Other Government	Other	
For Corporations or Limited Part State Franchise Tax ID Number:	nerships, provide	

3. APPLICATION CONTACT INFORMATION (Instructions, Page. 9)

If the TCEQ needs additional information during the review of the application, who should be contacted? Applicant may submit their own contact information if Applicant wishes to be the point of contact.

First and Last Name: John J. Carlton

Title: Attorney

Organization Name: The Carlton Law Firm, P.L.L.C.

Mailing Address: 4301 Westbank Dr., B-130

City: Austin

State: TX

ZIP Code: 78746

Phone No.: 512-614-0901

Extension: N/A

Fax No.: 512-900-2855

E-mail Address:

4. WATER RIGHT CONSOLIDATED CONTACT INFORMATION (Instructions, Page. 9)

This section applies only if there are multiple Owners of the same authorization. Unless otherwise requested, Co-Owners will each receive future correspondence from the Commission regarding this water right (after a permit has been issued), such as notices and water use reports. Multiple copies will be sent to the same address if Co-Owners share the same address. Complete this section if there will be multiple owners and all owners agree to let one owner receive correspondence from the Commission. Leave this section blank if you would like all future notices to be sent to the address of each of the applicants listed in section 2 above.

I/We authorize all future notices be received on my/our behalf at the following:

First and Last Name: Robert P. Michel

Title: Co-Owner

Organization Name:

Mailing Address: 712 Sparks Avenue

City: Austin

State: TX

ZIP Code: 78705-3103

Phone No.:

Extension:

Fax No.:

E-mail Address:

MISCELLANEOUS INFORMATION (Instructions, Page. 9)

- a. The application will not be processed unless all delinquent fees and/or penalties owed to the TCEQ or the Office of the Attorney General on behalf of the TCEQ are paid in accordance with the Delinquent Fee and Penalty Protocol by all applicants/co-applicants. If you need assistance determining whether you owe delinquent penalties or fees, please call the Water Rights Permitting Team at (512) 239-4691, prior to submitting your application.
 - 1. Does Applicant or Co-Applicant owe any fees to the TCEO? Yes / No NO

If **yes**, provide the following information: Account number:

Amount past due:

2. Does Applicant or Co-Applicant owe any penalties to the TCEQ? Yes / No NO

If **yes**, please provide the following information: Enforcement order number:

Amount past due:

b. If the Applicant is a taxable entity (corporation or limited partnership), the Applicant must be in good standing with the Comptroller or the right of the entity to transact business in the State may be forfeited. See Texas Tax Code, Subchapter F. Applicant's may check their status with the Comptroller at https://mycpa.cpa.state.tx.us/coa/

Is the Applicant or Co-Applicant in good standing with the Comptroller?

c. The commission will not grant an application for a water right unless the applicant has submitted all Texas Water Development Board (TWDB) surveys of groundwater and surface water use - if required. See TWC \$16.012(m) and 30 TAC \$ 297.41(a)(5).

Applicant has submitted all required TWDB surveys of groundwater and surface water? Yes / No N/A

SIGNATURE PAGE (Instructions, Page. 11) Applicant: TRobert P. Michel CO-OWNER (Typed or printed name) (Title) certify under penalty of law that this document and all attachments were prepared under my direction or supervision in accordance with a system designed to assure that qualified personnel properly gather and evaluate the information submitted. Based on my inquiry of the person or persons who manage the system, or those persons directly responsible for gathering the information, the information submitted is, to the best of my knowledge and belief, true, accurate, and complete. I am aware there are significant penalties for submitting false information, including the possibility of fine and imprisonment for knowing violations. I further certify that I am authorized under Title 30 Texas Administrative Code §295.14 to sign and submit this document and I have submitted written evidence of my signature authority. Date: June 8th 2018 Signature:

Travis County, Texas

on this 8th

(Use blue ink)

Subscribed and Sworn to before me by the said

_____day of June

My commission expires on the 3rd day of May , 2021

If the Application includes Co-Applicants, each Applicant and Co-Applicant must submit an original, separate signature page

Applicant: I. Edythe S. Michel CO-OWNER (Typed or printed name) (Title) certify under penalty of law that this document and all attachments were prepared under my direction or supervision in accordance with a system designed to assure that qualified personnel properly gather and evaluate the information submitted. Based on my inquiry of the person or persons who manage the system, or those persons directly responsible for gathering the information, the information submitted is, to the best of my knowledge and belief, true. accurate, and complete. I am aware there are significant penalties for submitting false information, including the possibility of fine and imprisonment for knowing violations.

SIGNATURE PAGE (Instructions, Page. 11)

I further certify that I am authorized under Title 30 Texas Administrative Code §295.14 to sign and submit this document and I have submitted written evidence of my signature authority.

c.	ig	•	_	4.			_	
	ıν	П	а	ı	ы	Г	u	1

Use blue ink

Subscribed and Sworn to before me by the said

on this 8th

My commission expires on the <u>3rd</u> day of <u>May</u> , 20 21

day of June

Travis County, Texas

If the Application includes Co-Applicants, each Applicant and Co-Applicant must submit an original, separate signature page

TECHNICAL INFORMATION REPORT WATER RIGHTS PERMITTING

This Report is required for applications for new or amended water rights. Based on the Applicant's responses below, Applicants are directed to submit additional Worksheets (provided herein). A completed Administrative Information Report is also required for each application.

Applicants are strongly encouraged to schedule a pre-application meeting with TCEQ Permitting Staff to discuss Applicant's needs and to confirm information necessary for an application prior to submitting such application. Please call Water Availability Division at (512) 239-4691 to schedule a meeting. Applicant attended a pre-application meeting with TCEQ Staff for this Application? Y/N Y (If yes, date: January 26, 2018).

1. New or Additional Appropriations of State Water. Texas Water Code (TWC) § 11.121 (Instructions, Page. 12)

State Water is: The water of the ordinary flow, underflow, and tides of every flowing river, natural stream, and lake, and of every bay or arm of the Gulf of Mexico, and the storm water, floodwater, and rainwater of every river, natural stream, canyon, ravine, depression, and watershed in the state. TWC § 11.021.

- a. Applicant requests a new appropriation (diversion or impoundment) of State Water? Y / N N
- b. Applicant requests an amendment to an existing water right requesting an increase in the appropriation of State Water or an increase of the overall or maximum combined diversion rate? Y / N Y (If yes, indicate the Certificate or Permit number: 18-1935)

If Applicant answered yes to (a) or (b) above, does Applicant also wish to be considered for a term permit pursuant to TWC \S 11.1381? N Y/N

c. Applicant requests to extend an existing Term authorization or to make the right permanent? Y / N N/A (If yes, indicate the Term Certificate or Permit number:_____)

If Applicant answered yes to (a), (b) or (c), the following worksheets and documents are required:

- N/A Worksheet 1.0 Quantity, Purpose, and Place of Use Information Worksheet
- N/A Worksheet 2.0 Impoundment/Dam Information Worksheet (submit one worksheet for each impoundment or reservoir requested in the application)
 - **Worksheet 3.0 Diversion Point Information Worksheet** (submit one worksheet for each diversion point and/or one worksheet for the upstream limit and one worksheet for the downstream limit of each diversion reach requested in the application)
- N/A Worksheet 5.0 Environmental Information Worksheet
- N/A Worksheet 6.0 Water Conservation Information Worksheet
- N/A Worksheet 7.0 Accounting Plan Information Worksheet
 - Worksheet 8.0 Calculation of Fees
 - Fees calculated on Worksheet 8.0 see instructions Page. 34.
 - Maps See instructions Page. 15.
 - Photographs See instructions Page. 30.

Additionally, if Applicant wishes to submit an alternate source of water for the project/authorization, see Section 3, Page 3 for Bed and Banks Authorizations (Alternate sources may include groundwater, imported water, contract water or other sources).

Additional Documents and Worksheets may be required (see within).

ADJ 18-1935 January 26, 2018 Room F 3107A

Name	Company	Contact (Phone/email)
	TCEQ/ELD	(512) 237-0617
Dinniah C. Taden		dinniah. tademaa treg.
Josh Schauer	TCEB Water Rights Pennis	*(371
Bes-Galvon		V4013
Juson Grodeaux		112-239-2495
Alisa Patterson	TCEQ-Surface Water Availab	
		The company of the company and the company of the c
and the familiar primer and primer and primer and primer and primer and a constraint of the primer and the prim		
Можен повіт нависнавані, то то над повідна дівнова повідна до до до на под не под над штородна суд то под над		
nt en ry en den hande van de en enventreen de houde de fante verskere weldt fan he	a ner man higina menemban kalabangan ner kara in menena maganannan apangan ang malaban ner menengan apanan apa I	станова ция проти менят менят на постоя на сторборо после завеля на против на постанова с советства на постанова на пост
ме Ал Були везмейн Арамее, удем в во очино с отностью остольного со от состоя население основных отностравают	именя настройня профилантира, в том раздойных должных должных настройных подраждать в профилантира в профилант	Anterestent of the state of the
	Benedition of the Completion of the Art of the Completion of the Completion of the Art of the Completion of the Completi	ar the property and a thirt is a facility of the control of the co
. The the collection becomes sensoring as the state, Φ_i and ϕ_i is a superinguishing surjective and ϕ_i		. — не в бългания по се то подава с 200 мг. — апосе в съсъ в се то се с с с в в съдова остадаще въздащения
en 1962 - Mendikakan magan sebagian sebagai kenaran sebagai berandaran dan dan dan dari sebagai kenaran dan da		Manufally, and with a find of the control of the co
and all the first productions and area in the second of the control of the contro	and the second s	an application operated Matter . The control of the application and the property of the control of the application and the control of the con
en e		

2. Amendments to Water Rights. TWC § 11.122 (Instructions, Page. 12)

This section should be completed if Applicant owns an existing water right and Applicant requests to amend the water right. If Applicant is not currently the Owner of Record in the TCEQ Records, Applicant must submit a Change of Ownership Application (TCEQ-10204) prior to submitting the amendment Application or provide consent from the current owner to make the requested amendment. See instructions page. 6.

Water Right (Certificate or Permit) number you	are requesting to amend: 18-1935
Applicant requests to sever and combine existi Certificates into another Permit or Certificate?	ng water rights from one or more Permits or $Y / N N$ (if yes, complete chart below):
List of water rights to sever	Combine into this ONE water right
	l e e e e e e e e e e e e e e e e e e e

a. Applicant requests an amendment to an existing water right to increase the amount of the appropriation of State Water (diversion and/or impoundment)? $\mathbf{Y} / \mathbf{N}_{N}$

If yes, application is a new appropriation for the increased amount, complete Section 1 of this Report (PAGE. 1) regarding New or Additional Appropriations of State Water.

b. Applicant requests to amend existing Term authorization to extend the term or make the water right permanent (remove conditions restricting water right to a term of years)? Y / N N

If yes, application is a new appropriation for the entire amount, complete Section 1 of this Report (PAGE. 1) regarding New or Additional Appropriations of State Water.

- c. Applicant requests an amendment to change the purpose or place of use or to add an additional purpose or place of use to an existing Permit or Certificate? Y/N $_{
 m N}$ If yes, submit:
 - Worksheet 1.0 Quantity, Purpose, and Place of Use Information Worksheet
 - Worksheet 1.2 Notice: "Marshall Criteria"
- d. Applicant requests to change: diversion point(s); or reach(es); or diversion rate? Y / N Y

If yes, submit: Worksheet 3.0 - Diversion Point Information Worksheet (submit one worksheet for each diversion point or one worksheet for the upstream limit and one worksheet for the downstream limit of each diversion reach)

e. Applicant requests amendment to add or modify an impoundment, reservoir, or dam? Y / N N

If yes, submit: **Worksheet 2.0 - Impoundment/Dam Information Worksheet** (submit one worksheet for each impoundment or reservoir)

- - Worksheet 8.0 Calculation of Fees; and Fees calculated see instructions Page.34
 - Maps See instructions Page. 15.
 - Additional Documents and Worksheets may be required (see within).

3. Bed and Banks. TWC § 11.042 (Instructions, Page 13)

a. Pursuant to contract, Applicant requests authorization to convey, stored or conserved water to the place of use or diversion point of purchaser(s) using the bed and banks of a watercourse? TWC \S 11.042(a). Y/N $_{N}$

If yes, submit a signed copy of the Water Supply Contract pursuant to 30 TAC §§ 295.101 and 297.101. Further, if the underlying Permit or Authorization upon which the Contract is based does not authorize Purchaser's requested Quantity, Purpose or Place of Use, or Purchaser's diversion point(s), then either:

- 1. Purchaser must submit the worksheets required under Section 1 above with the Contract Water identified as an alternate source: or
- 2. Seller must amend its underlying water right under Section 2.
- b. Applicant requests to convey water imported into the state from a source located wholly outside the state using the bed and banks of a watercourse? TWC § 11.042(a-1). Y / N $_{
 m N}$

If yes, submit: worksheets 1.0, 2.0, 3.0, 4.0, 5.0, 7.0, 8.0, Maps and fees from the list below.

c. Applicant requests to convey Applicant's own return flows derived from privately owned groundwater using the bed and banks of a watercourse? TWC § 11.042(b). Y / N N

If yes, submit: worksheets 1.0, 2.0, 3.0, 4.0, 5.0, 7.0, 8.0, Maps, and fees from the list below.

d. Applicant requests to convey Applicant's own return flows derived from surface water using the bed and banks of a watercourse? TWC § 11.042(c). Y / N N

If yes, submit: worksheets 1.0, 2.0, 3.0, 4.0, 5.0, 6.0, 7.0, 8.0, Maps, and fees from the list below.

*Please note, if Applicant requests the reuse of return flows belonging to others, the Applicant will need to submit the worksheets and documents under Section 1 above, as the application will be treated as a new appropriation subject to termination upon direct or indirect reuse by the return flow discharger/owner.

e. Applicant requests to convey water from any other source, other than (a)-(d) above, using the bed and banks of a watercourse? TWC § 11.042(c). Y/N_N

If yes, submit: worksheets 1.0, 2.0, 3.0, 4.0, 5.0, 7.0, 8.0, Maps, and fees from the list below. Worksheets and information:

- Worksheet 1.0 Quantity, Purpose, and Place of Use Information Worksheet
- Worksheet 2.0 Impoundment/Dam Information Worksheet (submit one worksheet for each impoundment or reservoir owned by the applicant through which water will be conveyed or diverted)
- **Worksheet 3.0 Diversion Point Information Worksheet** (submit one worksheet for the downstream limit of each diversion reach for the proposed conveyances)
- Worksheet 4.0 Discharge Information Worksheet (for each discharge point)
- Worksheet 5.0 Environmental Information Worksheet
- Worksheet 6.0 Water Conservation Information Worksheet
- Worksheet 7.0 Accounting Plan Information Worksheet
- Worksheet 8.0 Calculation of Fees; and Fees calculated see instructions Page. 34
- Maps See instructions Page. 15.
- Additional Documents and Worksheets may be required (see within).

4. General Information, Response Required for all Water Right Applications (Instructions, Page 15)

a.	Provide information describing how this application addresses a water supply need in a manner that is consistent with the state water plan or the applicable approved regional water plan for any area in which the proposed appropriation is located or, in the alternative, describe conditions that warrant a waiver of this requirement (not required for applications to use groundwater-based return flows). Include citations or
	page numbers for the State and Regional Water Plans, if applicable. Provide the information in the space below or submit a supplemental sheet entitled "Addendum Regarding the State and Regional Water Plans":
	Yes, see 2017 State Water Plan, page 79.
b.	Did the Applicant perform its own Water Availability Analysis? Y / N $_{ m N}$
	If the Applicant performed its own Water Availability Analysis, provide electronic copies of any modeling files and reports.
c.	Does the application include required Maps? (Instructions Page. 15) $ Y / N \gamma $

Property Boundary 71456 FM 1340 Legend Robert P. Michel, et ux Certificate of Adjudication 18-1935 45.1-acre Tract in Kerr Co., Tx 1456 FM 1340, Hunt, TX 78024 oogle Earth

WORKSHEET 1.0 Quantity, Purpose and Place of Use

N/A

1. New Authorizations (Instructions, Page. 16)

Submit the following information regarding quantity, purpose and place of use for requests for new or additional appropriations of State Water or Bed and Banks authorizations:

Quantity (acre- feet) (Include losses for Bed and Banks)	State Water Source (River Basin) or Alternate Source *each alternate source (and new appropriation based on return flows of others) also requires completion of Worksheet 4.0	Purpose(s) of Use	Place(s) of Use *requests to move state water out of basin also require completion of Worksheet 1.1 Interbasin Transfer
Banks applic	Total amount of water (in acre-feet	to be used annually (in	nclude losses for Bed and

If the Purpose of Use is Agricultural/Irrigation for any amount of water, provide:

1.	Location Information Regarding the Lands to be Irrigated
	 i) Applicant proposes to irrigate a total ofacres in any one year. This acreage i all of or part of a larger tract(s) which is described in a supplement attached to thi application and contains a total ofacres inCounty, TX
	ii) Location of land to be irrigated: In theOriginal Survey No.

A copy of the deed(s) or other acceptable instrument describing the overall tract(s) with the recording information from the county records must be submitted. Applicant's name must match deeds.

If the Applicant is not currently the sole owner of the lands to be irrigated, Applicant must submit documentation evidencing consent or other documentation supporting Applicant's right to use the land described.

Water Rights for Irrigation may be appurtenant to the land irrigated and convey with the land unless reserved in the conveyance. 30 TAC § 297.81.

2. Amendments - Purpose or Place of Use (Instructions, Page. 12)

a. Complete this section for each requested amendment changing, adding, or removing Purpose(s) or Place(s) of Use, complete the following:

Quantity (acre- feet)	Existing Purpose(s) of Use	Proposed Purpose(s) of Use*	Existing Place(s) of Use	Proposed Place(s) of Use**

^{*}If the request is to add additional purpose(s) of use, include the existing and new purposes of use under "Proposed Purpose(s) of Use."

Changes to the purpose of use in the Rio Grande Basin may require conversion. 30 TAC § 303.43.

b.	or any request which adds Agricultural purpose of use or changes the place of use for agricultural rights, provide the following location information regarding the lands to be rigated:
	Applicant proposes to irrigate a total ofacres in any one year. This acreage i all of or part of a larger tract(s) which is described in a supplement attached to thi application and contains a total of acres inCounty, TX.
) Location of land to be irrigated: In theOriginal Survey No, Abstract No
	A copy of the deed(s) describing the overall tract(s) with the recording information

from the county records must be submitted. Applicant's name must match deeds. If the Applicant is not currently the sole owner of the lands to be irrigated, Applicant must submit documentation evidencing consent or other legal right for Applicant to use the land described.

Water Rights for Irrigation may be appurtenant to the land irrigated and convey with the land unless reserved in the conveyance. 30 TAC § 297.81.

- c. Submit Worksheet 1.1, Interbasin Transfers, for any request to change the place of use which moves State Water to another river basin.
- d. See Worksheet 1.2, Marshall Criteria, and submit if required.
- e. See Worksheet 6.0, Water Conservation/Drought Contingency, and submit if required.

^{**}If the request is to add additional place(s) of use, include the existing and new places of use under "Proposed Place(s) of Use."

WORKSHEET 1.1 INTERBASIN TRANSFERS, TWC § 11.085



Submit this worksheet for an application for a new or amended water right which requests to transfer State Water from its river basin of origin to use in a different river basin. A river basin is defined and designated by the Texas Water Development Board by rule pursuant to TWC § 16.051.

Applicant requests to transfer State Water to another river basin within the State? Y / N

a.	Provide the Basin of Origin.
b.	Provide the quantity of water to be transferred (acre-feet).
c.	Provide the Basin(s) and count(y/ies) where use will occur in the space below:

2. Exemptions (Instructions, Page. 20), TWC § 11.085(v)

Certain interbasin transfers are exempt from further requirements. Answer the following:

- a. The proposed transfer, which in combination with any existing transfers, totals less than 3,000 acre-feet of water per annum from the same water right. Y/N
- b. The proposed transfer is from a basin to an adjoining coastal basin? Y/N
- c. The proposed transfer from the part of the geographic area of a county or municipality, or the part of the retail service area of a retail public utility as defined by Section 13.002, that is within the basin of origin for use in that part of the geographic area of the county or municipality, or that contiguous part of the retail service area of the utility, not within the basin of origin? Y/N
- d. The proposed transfer is for water that is imported from a source located wholly outside the boundaries of Texas, except water that is imported from a source located in the United Mexican States? Y/N

3. Interbasin Transfer Requirements (Instructions, Page. 20)

For each Interbasin Transfer request that is not exempt under any of the exemptions listed above Section 2, provide the following information in a supplemental attachment titled "Addendum to Worksheet 1.1, Interbasin Transfer":

- a. the contract price of the water to be transferred (if applicable) (also include a copy of the contract or adopted rate for contract water);
- b. a statement of each general category of proposed use of the water to be transferred and a detailed description of the proposed uses and users under each category;
- c. the cost of diverting, conveying, distributing, and supplying the water to, and treating the water for, the proposed users (example expert plans and/or reports documents may be provided to show the cost);

- d. describe the need for the water in the basin of origin and in the proposed receiving basin based on the period for which the water supply is requested, but not to exceed 50 years (the need can be identified in the most recently approved regional water plans. The state and regional water plans are available for download at this website: (http://www.twdb.texas.gov/waterplanning/swp/index.asp);
- e. address the factors identified in the applicable most recently approved regional water plans which address the following:
 - (i) the availability of feasible and practicable alternative supplies in the receiving basin to the water proposed for transfer;
 - (ii) the amount and purposes of use in the receiving basin for which water is needed;
 - (iii) proposed methods and efforts by the receiving basin to avoid waste and implement water conservation and drought contingency measures;
 - (iv) proposed methods and efforts by the receiving basin to put the water proposed for transfer to beneficial use;
 - (v) the projected economic impact that is reasonably expected to occur in each basin as a result of the transfer; and
 - (vi) the projected impacts of the proposed transfer that are reasonably expected to occur on existing water rights, instream uses, water quality, aquatic and riparian habitat, and bays and estuaries that must be assessed under Sections 11.147, 11.150, and 11.152 in each basin (*if applicable*). If the water sought to be transferred is currently authorized to be used under an existing permit, certified filing, or certificate of adjudication, such impacts shall only be considered in relation to that portion of the permit, certified filing, or certificate of adjudication proposed for transfer and shall be based on historical uses of the permit, certified filing, or certificate of adjudication for which amendment is sought;
- (f) proposed mitigation or compensation, if any, to the basin of origin by the applicant; and
- (g) the continued need to use the water for the purposes authorized under the existing Permit, Certified Filing, or Certificate of Adjudication, if an amendment to an existing water right is sought.



WORKSHEET 1.2 NOTICE. "THE MARSHALL CRITERIA"

This worksheet assists the Commission in determining notice required for certain **amendments** that do not already have a specific notice requirement in a rule for that type of amendment, and that do not change the amount of water to be taken or the diversion rate. The worksheet provides information that Applicant **is required** to submit for such amendments which include changes in use, changes in place of use, or other non-substantive changes in a water right (such as certain amendments to special conditions or changes to off-channel storage). These criteria address whether the proposed amendment will impact other water right holders or the onstream environment beyond and irrespective of the fact that the water right can be used to its full authorized amount.

This worksheet is **not required for Applications in the Rio Grande Basin** requesting changes in the purpose of use, rate of diversion, point of diversion, and place of use for water rights held in and transferred within and between the mainstems of the Lower Rio Grande, Middle Rio Grande, and Amistad Reservoir. See 30 TAC § 303.42.

This worksheet is **not required for amendments which are only changing or adding diversion points, or request only a bed and banks authorization or an IBT authorization**. However, Applicants may wish to submit the Marshall Criteria to ensure that the administrative record includes information supporting each of these criteria

1. The "Marshall Criteria" (Instructions, Page. 21)

Submit responses on a supplemental attachment titled "Marshall Criteria" in a manner that conforms to the paragraphs (a) - (g) below:

- a. <u>Administrative Requirements and Fees.</u> Confirm whether application meets the administrative requirements for an amendment to a water use permit pursuant to TWC Chapter 11 and Title 30 Texas Administrative Code (TAC) Chapters 281, 295, and 297. An amendment application should include, but is not limited to, a sworn application, maps, completed conservation plan, fees, etc.
- b. <u>Beneficial Use.</u> Discuss how proposed amendment is a beneficial use of the water as defined in TWC § 11.002 and listed in TWC § 11.023. Identify the specific proposed use of the water (e.g., road construction, hydrostatic testing, etc.) for which the amendment is requested.
- c. <u>Public Welfare.</u> Explain how proposed amendment is not detrimental to the public welfare. Consider any public welfare matters that might be relevant to a decision on the application. Examples could include concerns related to the well-being of humans and the environment.
- d. <u>Groundwater Effects.</u> Discuss effects of proposed amendment on groundwater or groundwater recharge.

- e. <u>State Water Plan.</u> Describe how proposed amendment addresses a water supply need in a manner that is consistent with the state water plan or the applicable approved regional water plan for any area in which the proposed appropriation is located or, in the alternative, describe conditions that warrant a waiver of this requirement. The state and regional water plans are available for download at: http://www.twdb.texas.gov/waterplanning/swp/index.asp.
- f. Waste Avoidance. Provide evidence that reasonable diligence will be used to avoid waste and achieve water conservation as defined in TWC § 11.002. Examples of evidence could include, but are not limited to, a water conservation plan or, if required, a drought contingency plan, meeting the requirements of 30 TAC Chapter 288.
- g. <u>Impacts on Water Rights or On-stream Environment</u>. Explain how proposed amendment will not impact other water right holders or the on-stream environment beyond and irrespective of the fact that the water right can be used to its full authorized amount.

WORKSHEET 2.0 Impoundment/Dam Information

NA

This worksheet **is required** for any impoundment, reservoir and/or dam. Submit an additional Worksheet 2.0 for each impoundment or reservoir requested in this application.

If there is more than one structure, the numbering/naming of structures should be consistent throughout the application and on any supplemental documents (e.g. maps).

1.	Storage Information (Instructions, Page. 21)
a.	Official USGS name of reservoir, if applicable:
b.	Provide amount of water (in acre-feet) impounded by structure at normal maximum operating level:
c.	The impoundment is on-channel or off-channel (mark one)
	 Applicant has verified on-channel or off-channel determination by contacting Surface Water Availability Team at (512) 239-4691? Y/N
	2. If on-channel, will the structure have the ability to pass all State Water inflows that Applicant does not have authorization to impound? Y / N
d.	Is the impoundment structure already constructed? Y / N
	i. For already constructed on-channel structures:
	1. Date of Construction:
	 Was it constructed to be an exempt structure under TWC § 11.142? Y / N a. If Yes, is Applicant requesting to proceed under TWC § 11.143? Y / N b. If No, has the structure been issued a notice of violation by TCEQ? Y / N
	3. Is it a U.S. Natural Resources Conservation Service (NRCS) (formerly Soil Conservation Service (SCS)) floodwater-retarding structure? Y/N a. If yes, provide the Site Noand watershed project name; b. Authorization to close "ports" in the service spillway requested? Y/N
	ii. For any proposed new structures or modifications to structures:
	 Applicant must contact TCEQ Dam Safety Section at (512) 239-0326, prior to submitting an Application. Applicant has contacted the TCEQ Dam Safety Section regarding the submission requirements of 30 TAC, Ch. 299? Y/N Provide the date and the name of the Staff Person
	 As a result of Applicant's consultation with the TCEQ Dam Safety Section, TCEQ has confirmed that: a. No additional dam safety documents required with the Application. Y / N b. Plans (with engineer's seal) for the structure required. Y / N c. Engineer's signed and sealed hazard classification required. Y / N d. Engineer's statement that structure complies with 30 TAC, Ch. 299 Rules required. Y / N

Application. Notices and cards are included? Y / \overline{N} iii. Additional information required for **on-channel** storage: 1. Surface area (in acres) of on-channel reservoir at normal maximum operating level:_____ 2. Based on the Application information provided, Staff will calculate the drainage area above the on-channel dam or reservoir. If Applicant wishes to also calculate the drainage area they may do so at their option. Applicant has calculated the drainage area. Y/N If yes, the drainage area is ______sq. miles. (If assistance is needed, call the Surface Water Availability Team prior to submitting the application, (512) 239-4691). Structure Location (Instructions, Page. 23) a. On Watercourse (if on-channel) (USGS name): b. Zip Code: c. In the _______, Original Survey No. ______, Abstract No. ______, County, Texas. * A copy of the deed(s) with the recording information from the county records must be submitted describing the tract(s) that include the structure and all lands to be inundated. ** If the Applicant is not currently the sole owner of the land on which the structure is or will be built and sole owner of all lands to be inundated. Applicant must submit documentation evidencing consent or other documentation supporting Applicant's right to use the land described. d. A point on the centerline of the dam (on-channel) or anywhere within the impoundment (off-channel) is: *Provide Latitude and Longitude coordinates in decimal degrees to at least six decimal places di. Indicate the method used to calculate the location (examples: Handheld GPS Device, GIS. Mapping Program): dii. Map submitted which clearly identifies the Impoundment, dam (where applicable), and the lands to be inundated. See instructions Page. 15. Y / N

3. Applicants **shall** give notice by certified mail to each member of the governing body of each county and municipality in which the reservoir, or any part of the reservoir to be constructed, will be located. (30 TAC § 295.42). Applicant must

submit a copy of all the notices and certified mailing cards with this

WORKSHEET 3.0 DIVERSION POINT (OR DIVERSION REACH) INFORMATION

This worksheet **is required** for each diversion point or diversion reach. Submit one Worksheet 3.0 for **each** diversion point and two Worksheets for **each** diversion reach (one for the upstream limit and one for the downstream limit of each diversion reach).

The numbering of any points or reach limits should be consistent throughout the application and on supplemental documents (e.g. maps).

Diver:	sion Information (Instructions, Page. 2	4)	
This Wo	rksheet is to add new (select 1 of 3 below):		
o. Maximum Rate of Diversion for this new point cfs (cubic feet per second) or 110 gpm (gallons per minute)			
If yes, su	ıbmit Maximum Combined Rate of Diversion for a		
For ame	ndments, is Applicant seeking to increase combin	ed diversion rate? Y/NN	
complet Check (v	ion of Section 1, New or Additional Appropriation of the appropriate box to indicate diversion location.	of State Water.	
Check one		Write: Existing or Proposed	
Х	Directly from stream	EXISTING	
	From an on-channel reservoir		
	TOTAL WILL OUR CHARACTER TOOL TOTAL		
l	From a stream to an on-channel reservoir		
	1. N/A 2. N/A 3. N/A Maximum or 110 Does this of the second of the sec	1. N/A Diversion Point No. 2. N/A Upstream Limit of Diversion Reach No. 3. N/A Downstream Limit of Diversion Reach No. Maximum Rate of Diversion for this new point or gpm (gallons per minute) Does this point share a diversion rate with other points? If yes, submit Maximum Combined Rate of Diversion for a points/reaches cfs or gpm For amendments, is Applicant seeking to increase combin ** An increase in diversion rate is considered a new appropriation of Section 1, New or Additional Appropriation of Check (√) the appropriate box to indicate diversion location diversion location is existing or proposed): Check one	

2.	Diversion Location (Instructions, Page 25)
a.	On watercourse (USGS name): North Fork Guadalupe River
	Zip Code:
c.	Location of point: In theOriginal Survey No, Abstract No, County, Texas.
	A copy of the deed(s) with the recording information from the county records must be submitted describing tract(s) that include the diversion structure. For diversion reaches, the Commission cannot grant an Applicant access to property that the Applicant does not own or have consent or a legal right to access, the Applicant will be required to provide deeds, or consent, or other documents supporting a legal right to use the specific points when specific diversion points within the reach are utilized. Other documents may include, but are not limited to: a recorded easement, a land lease, a contract, or a citation to the Applicant's right to exercise eminent domain to acquire access.
d.	Point is at: Latitude^N, Longitude^W. Provide Latitude and Longitude coordinates in decimal degrees to at least six decimal places
e.	Indicate the method used to calculate the location (examples: Handheld GPS Device, GIS, Mapping Program): NO PROPOSED CHANGE IN POINT OF DIVERSION – SAME AS EXISTING WATER RIGHT
f.	Map submitted must clearly identify each diversion point and/or reach. See instructions Page. 38.
g.	If the Plan of Diversion is complicated and not readily discernable from looking at the map, attach additional sheets that fully explain the plan of diversion.

WORKSHEET 5.0 ENVIRONMENTAL INFORMATION



This worksheet is required for new appropriations of water in the Canadian, Red, Sulphur, and Cypress Creek Basins. The worksheet is also required in all basins for: requests to change a diversion point, applications using an alternate source of water, and bed and banks applications. **Instructions**, **Page 28**.

1. New Appropriations of Water (Canadian, Red, Sulphur, and Cypress Creek Basins only) and Changes in Diversion Point(s)

Description of the Water Body at each Diversion Point or Dam Location. (Provide an Environmental Information Sheet for each location).

a. Identify the appropriate description of the water body.
Stream Stream
Reservoir
Average depth of the entire water body, in feet:
Other, specify:
b. Flow characteristics
If a stream, was checked above, provide the following. For new diversion locations, check one of the following that best characterize the area downstream of the diversion (check one).
Intermittent - dry for at least one week during most years
Intermittent with Perennial Pools – enduring pools
Perennial – normally flowing
Check the method used to characterize the area downstream of the new diversion location.
USGS flow records
Historical observation by adjacent landowners
Personal observation
Other, specify:
c. Waterbody aesthetics
Check one of the following that best describes the aesthetics of the stream segments

affected by the application and the area surrounding those stream segments.

	Wilderness: outstanding natural beauty; usually wooded or unpastured area; water clarity exceptional
	Natural Area: trees and/or native vegetation common; some development evident (from fields, pastures, dwellings); water clarity discolored
	Common Setting: not offensive; developed but uncluttered; water may be colored or turbid
	Offensive: stream does not enhance aesthetics; cluttered; highly developed; dumping areas; water discolored
d. Wa	terbody Recreational Uses
	Are there any known recreational uses of the stream segments affected by the application?
	Primary contact recreation (swimming or direct contact with water)
	Secondary contact recreation (fishing, canoeing, or limited contact with water)
	□ Non-contact recreation

Submit the following information in a Supplemental Attachment, labeled Addendum to Worksheet 5.0:

- 1. Photographs of the stream at the diversion point or dam location. Photographs should be in color and show the proposed point or reservoir and upstream and downstream views of the stream, including riparian vegetation along the banks. Include a description of each photograph and reference the photograph to the map submitted with the application indicating the location of the photograph and the direction of the shot.
- 2. Measures the applicant will take to avoid impingement and entrainment of aquatic organisms (ex. Screens on the new diversion structure).
- 3. If the application includes a proposed reservoir, also include:
 - i. A brief description of the area that will be inundated by the reservoir.
 - ii. If a United States Army Corps of Engineers (USACE) 404 permit is required, provide the project number and USACE project manager.
 - iii. A description of how any impacts to wetland habitat, if any, will be mitigated if the reservoir is greater than 5,000 acre-feet.

2. Alternate Sources of Water and/or Bed and Banks Applications

For all bed and banks applications:

a. Indicate the measures the applicant will take to avoid impingement and entrainment of aquatic organisms (ex. Screens on the new diversion structure).

ti	An assessment of the adequacy of the quantity and quality of flows remaining after the proposed diversion to meet instream uses and bay and estuary freshwater inflow requirements.					
If the alternate	If the alternate source is treated return flows, provide the TPDES permit number					
If groundwater into a watercou	f groundwater is the alternate source, or groundwater or other surface water will be discharged nto a watercourse provide:					
a. Reasonably current water chemistry information including but not limited to the following parameters in the table below. Additional parameters may be requested if there is a specific water quality concern associated with the aquifer from which water is withdrawn. If data for onsite wells are unavailable; historical data collected from similar sized wells drawing water from the same aquifer may be provided. However, onsite data may still be required when it becomes available. Provide the well number or well identifier. Complete the information below for each well and provide the Well Number or identifier.						
Parameter	Average Conc.	Max Conc.	No. of Samples	Sample Type	Sample Date/Time	
Sulfate, mg/L						
Chloride, mg/L				Market de la companya		
Total Dissolved Solids, mg/L						
pH, standard units						
Temperature*, degrees Celsius					4,00 to	
Temperature must be measured onsite at the time the groundwater sample is collected. b. If groundwater will be used, provide the depth of the well and the name of the aquifer from which water is withdrawn						

WORKSHEET 6.0 Water Conservation/Drought Contingency Plans



This form is intended to assist applicants in determining whether a Water Conservation Plan and/or Drought Contingency Plans is required and to specify the requirements for plans. **Instructions, Page 31.**

The TCEQ has developed guidance and model plans to help applicants prepare plans. Applicants may use the model plan with pertinent information filled in. For assistance submitting a plan call the Resource Protection Team (Water Conservation staff) at 512-239-4691, or e-mail wras@tceq.texas.gov. The model plans can also be downloaded from the TCEQ webpage. Please use the most up-to-date plan documents available on the webpage.

1. Water Conservation Plans

- a. The following applications must include a completed Water Conservation Plan (30 TAC § 295.9) for each use specified in 30 TAC, Chapter 288 (municipal, industrial or mining, agriculture including irrigation, wholesale):
 - 1. Request for a new appropriation or use of State Water.
 - 2. Request to amend water right to increase appropriation of State Water.
 - 3. Request to amend water right to extend a term.
 - 4. Request to amend water right to change a place of use.

 *does not apply to a request to expand irrigation acreage to adjacent tracts.
 - 5. Request to amend water right to change the purpose of use. *applicant need only address new uses.
 - 6. Request for bed and banks under TWC § 11.042(c), when the source water is State Water *including return flows, contract water, or other State Water.
- b. If Applicant is requesting any authorization in section (1)(a) above, indicate each use for which Applicant is submitting a Water Conservation Plan as an attachment:

1.	Municipal Use. See 30 TAC § 288.2. **
2.	Industrial or Mining Use. See 30 TAC § 288.3.
3.	Agricultural Use, including irrigation. See 30 TAC § 288.4.
4.	Wholesale Water Suppliers. See 30 TAC § 288.5. **

**If Applicant is a water supplier, Applicant must also submit documentation of adoption of the plan. Documentation may include an ordinance, resolution, or tariff, etc. See 30 TAC §§ 288.2(a)(1)(J)(i) and 288.5(1)(H). Applicant has submitted such documentation with each water conservation plan? $\mathbf{Y} / \mathbf{N} \mathbf{N}$

c. Water conservation plans submitted with an application must also include data and information which: supports applicant's proposed use with consideration of the plan's water conservation goals; evaluates conservation as an alternative to the proposed

appropriation; and evaluates any other feasible alternative to new water development. See 30 TAC \S 288.7.

Applicant has included this information in each applicable plan? Y / N

2. Drought Contingency Plans

a.	A drought contingency plan is also required for the following entities if Applicant is requesting any of the authorizations in section (1) (a) above – indicate each that applies:
	1Municipal Uses by public water suppliers. See 30 TAC § 288.20.
	2Irrigation Use/ Irrigation water suppliers. See 30 TAC § 288.21.
	3Wholesale Water Suppliers. See 30 TAC § 288.22.

b. If Applicant must submit a plan under section 2(a) above, Applicant has also submitted documentation of adoption of drought contingency plan (*ordinance, resolution, or tariff, etc. See 30 TAC § 288.30*) $\,\mathbf{Y}/\mathbf{N}\,$

WORKSHEET 7.0 ACCOUNTING PLAN INFORMATION WORKSHEET

N/A

The following information provides guidance on when an Accounting Plan may be required for certain applications and if so, what information should be provided. An accounting plan can either be very simple such as keeping records of gage flows, discharges, and diversions; or, more complex depending on the requests in the application. Contact the Surface Water Availability Team at 512-239-4691 for information about accounting plan requirements, if any, for your application. **Instructions, Page 34.**

1. Is Accounting Plan Required

Accounting Plans are generally required:

- For applications that request authorization to divert large amounts of water from a single point where multiple diversion rates, priority dates, and water rights can also divert from that point;
- For applications for new major water supply reservoirs;
- For applications that amend a water right where an accounting plan is already required, if the amendment would require changes to the accounting plan;
- For applications with complex environmental flow requirements;
- For applications with an alternate source of water where the water is conveyed and diverted; and
- For reuse applications.

2. Accounting Plan Requirements

- a. A **text file** that includes:
 - 1. an introduction explaining the water rights and what they authorize;
 - 2. an explanation of the fields in the accounting plan spreadsheet including how they are calculated and the source of the data;
 - 3. for accounting plans that include multiple priority dates and authorizations, a section that discusses how water is accounted for by priority date and which water is subject to a priority call by whom; and
 - 4. Should provide a summary of all sources of water.

b. A **spreadsheet** that includes:

- 1. Basic daily data such as diversions, deliveries, compliance with any instream flow requirements, return flows discharged and diverted and reservoir content;
- 2. Method for accounting for inflows if needed;
- 3. Reporting of all water use from all authorizations, both existing and proposed;
- 4. An accounting for all sources of water;
- 5. An accounting of water by priority date;
- 6. For bed and banks applications, the accounting plan must track the discharged water from the point of delivery to the final point of diversion;
- 7. Accounting for conveyance losses:
- 8. Evaporation losses if the water will be stored in or transported through a reservoir. Include changes in evaporation losses and a method for measuring reservoir content resulting from the discharge of additional water into the reservoir;
- 9. An accounting for spills of other water added to the reservoir; and
- 10. Calculation of the amount of drawdown resulting from diversion by junior rights or diversions of other water discharged into and then stored in the reservoir.

WORKSHEET 8.0 CALCULATION OF FEES

This worksheet is for calculating required application fees. Applications are not Administratively Complete until all required fees are received. **Instructions, Page. 34**

1. NEW APPROPRIATION

	Description	Amount (\$)
	Circle fee correlating to the total amount of water* requested for any new appropriation and/or impoundment. Amount should match total on Worksheet 1, Section 1. Enter corresponding fee under Amount (\$) .	
	<u>In Acre-Feet</u>	
Filing Fee	a. Less than 100 \$100.00	
•	b. 100 - 5,000 \$250.00	
	c. 5,001 - 10,000 \$500.00	
	d. 10,001 - 250,000 \$1,000.00	
	e. More than 250,000 \$2,000.00	
Recording Fee		\$25.00
	Only for those with an Irrigation Use.	
Agriculture Use Fee	Multiply 50¢ x Number of acres that will be irrigated with State Water. **	
	Required for all Use Types, excluding Irrigation Use.	
Use Fee	Multiply \$1.00 x Maximum annual diversion of State Water in acrefeet. **	
Decreational Stanson	Only for those with Recreational Storage.	
Recreational Storage Fee	Multiply \$1.00 x acre-feet of in-place Recreational Use State Water to be stored at normal max operating level.	
	Only for those with Storage, excluding Recreational Storage.	
Storage Fee	Multiply 50€ x acre-feet of State Water to be stored at normal max operating level.	
Mailed Notice	Cost of mailed notice to all water rights in the basin. Contact Staff to determine the amount (512) 239-4691.	
	TOTAL	S

2. AMENDMENT OR SEVER AND COMBINE

	Description	Amount (\$)
Filing Foo	Amendment: \$100	100.00
Filing Fee	OR Sever and Combine: \$100 xof water rights to combine	
Recording Fee		\$12.50
Mailed Notice	Additional notice fee to be determined once application is submitted.	
	TOTAL INCLUDED	\$ 112.50

3. BED AND BANKS

	Description	Amount (\$)
Filing Fee		\$100.00
Recording Fee		\$12.50
Mailed Notice	Additional notice fee to be determined once application is submitted.	
	TOTAL INCLUDED	\$