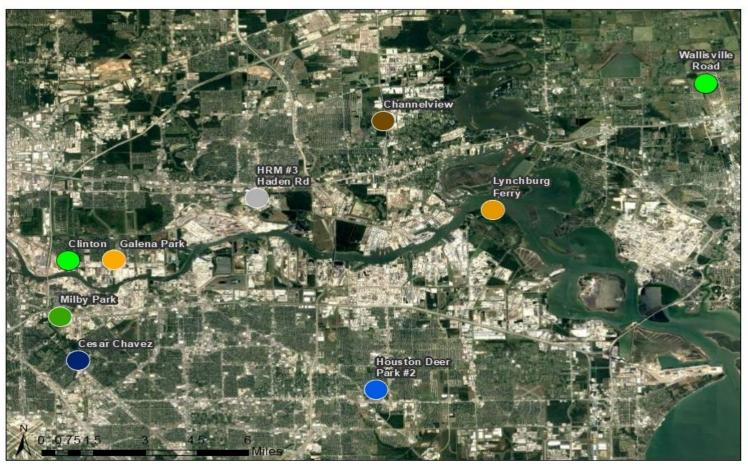
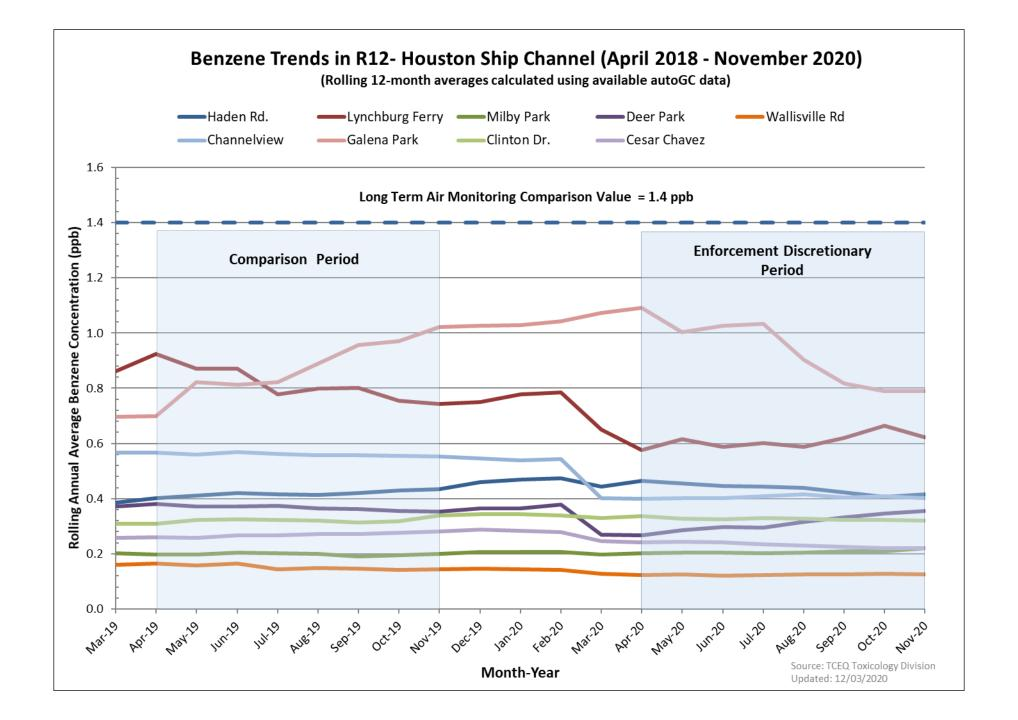
Houston Ship Channel, Region 12

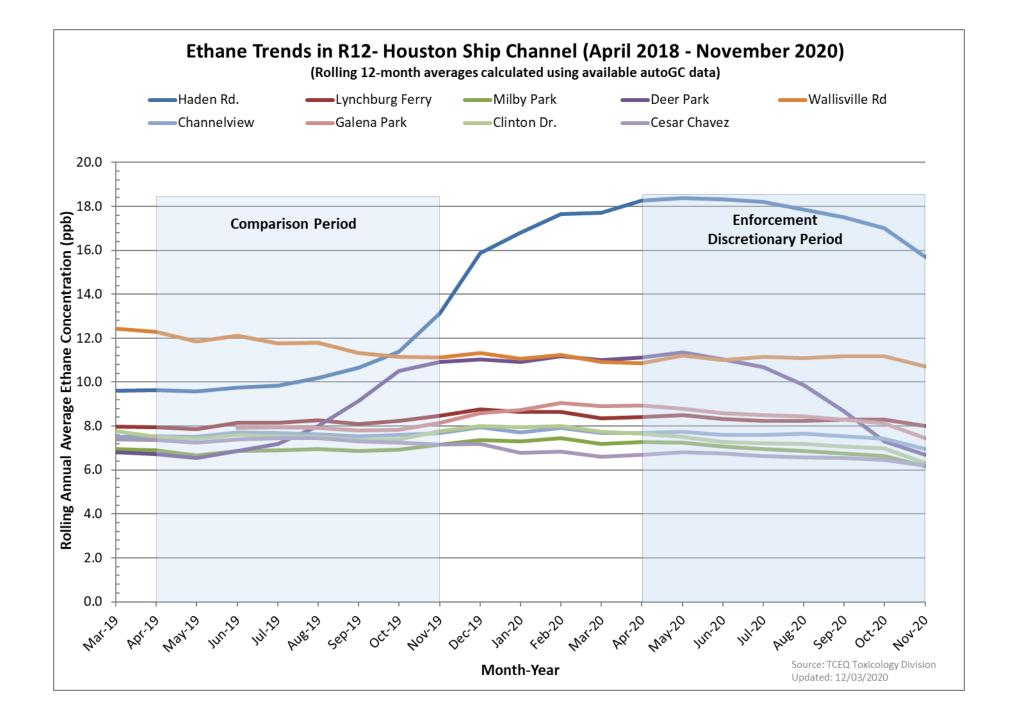
Region 12 - Houston: Harris County AutoGC Monitoring Sites

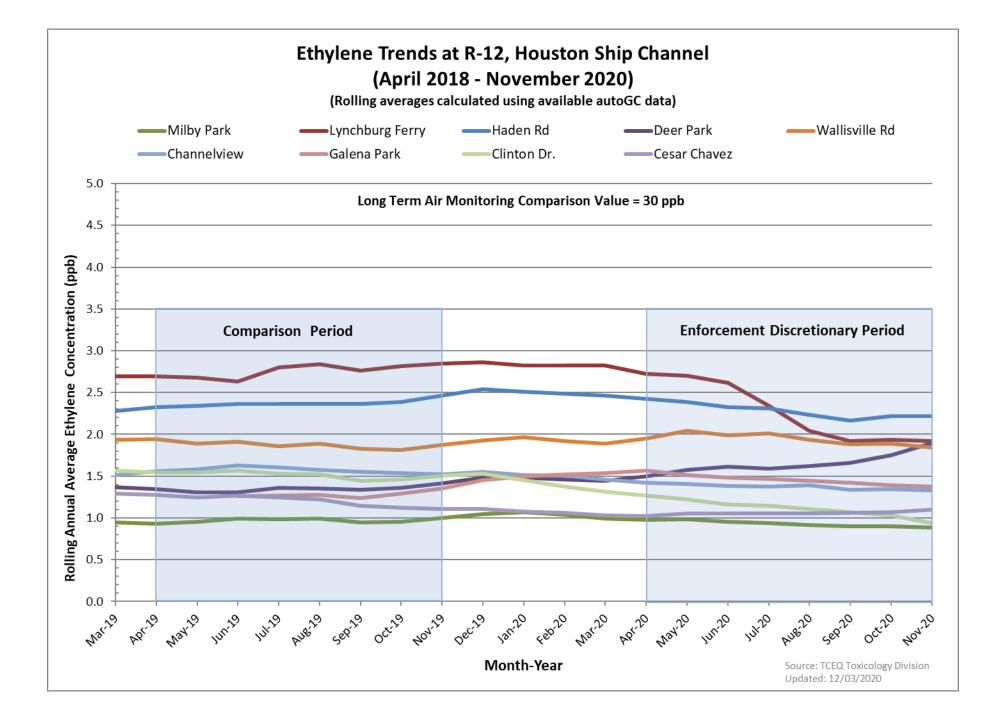


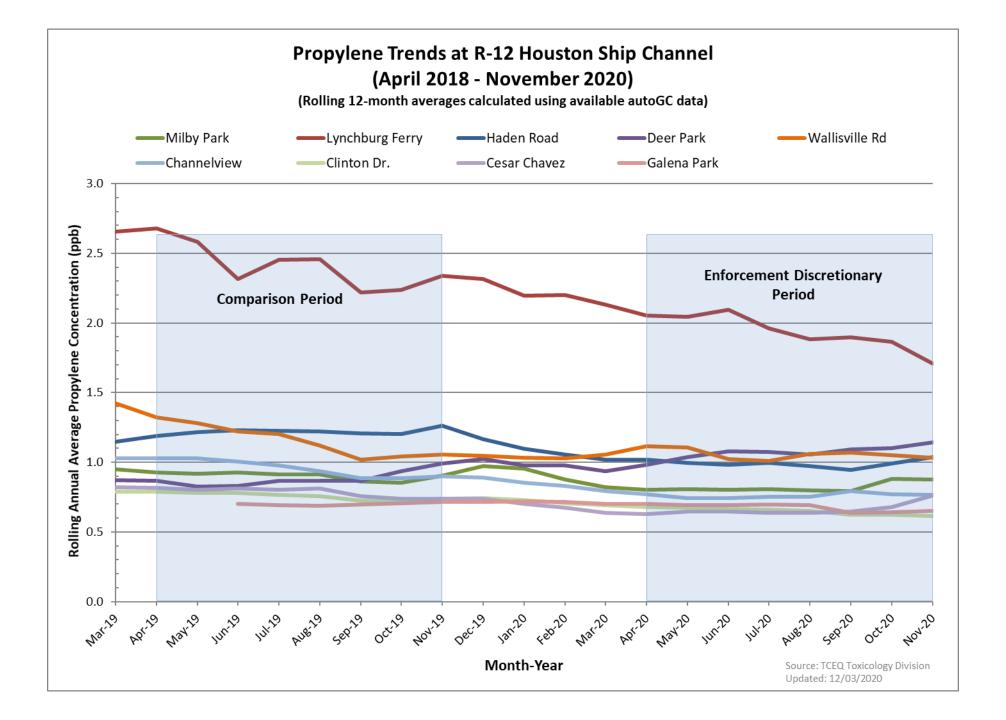


Texas Commission on Environmental Quality



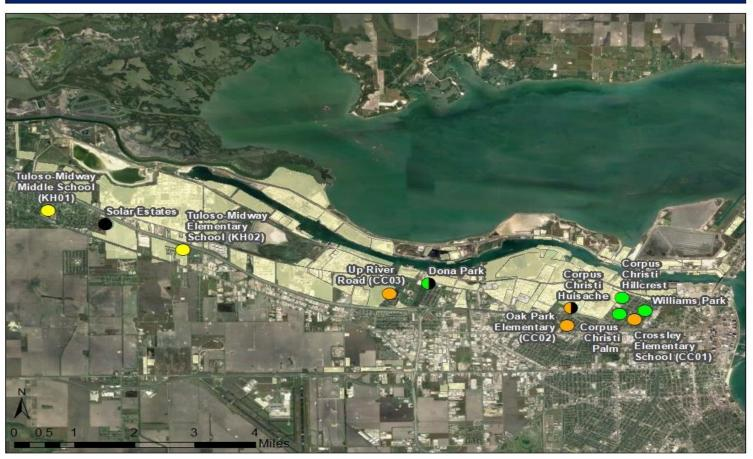






Corpus Christi Bay Area, Region 14

Air Toxics Monitor Locations in the Corpus Christi Bay Area, Nueces County, Texas




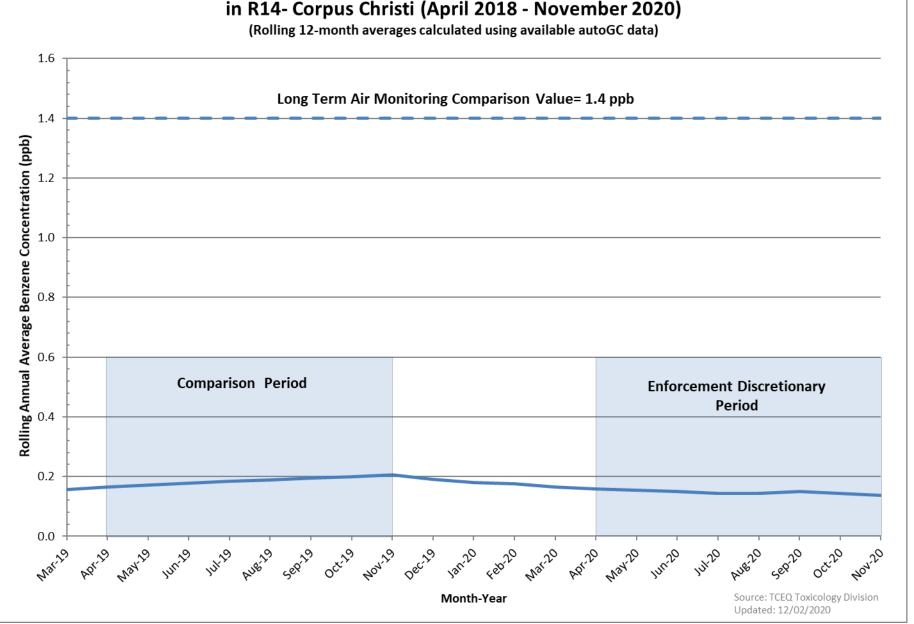




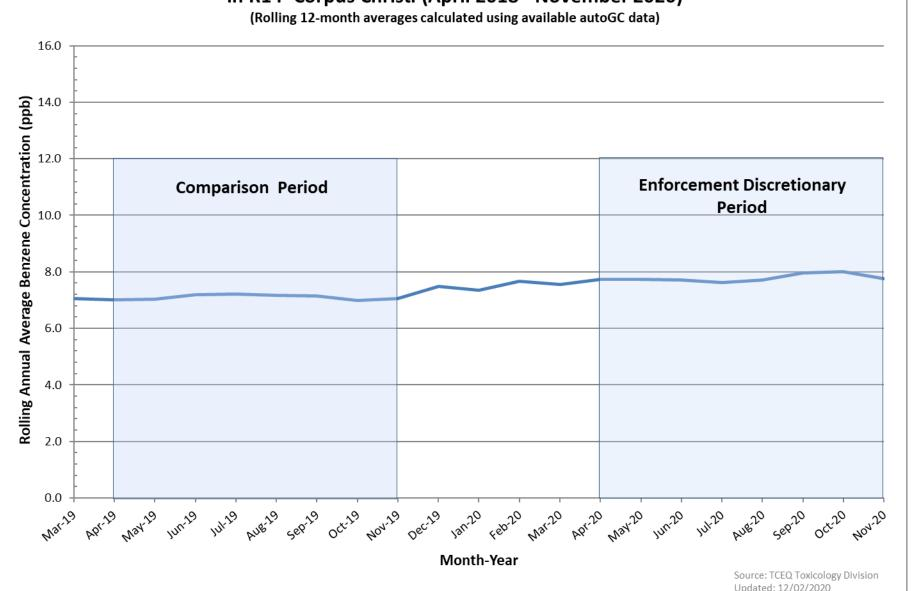
Texas Commission on Environmental Quality

This map was generated by the Toxicology Division (TD). No claims are made to the accuracy or completeness of the data, or to the suitability of the map for a particular use. This area may contain facilities other than those identified. For more information regarding this map, please contact the TD at (512) 239-3900.





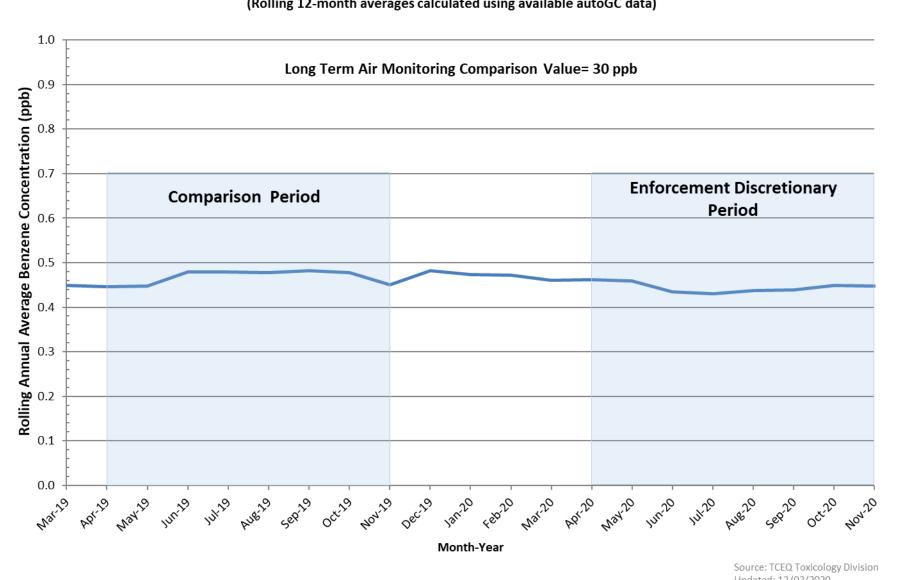
Ethane Trends at Palm Refinery Row in R14- Corpus Christi (April 2018 - November 2020)



Updated: 12/02/2020

Ethylene Trends at Palm Refinery Row in R14- Corpus Christi (April 2018 - November 2020)

(Rolling 12-month averages calculated using available autoGC data)



Updated: 12/02/2020



