



Tara Bushnoe Natural Resources Coordinator UGRA





Welcome Stakeholders

 Provide input and feedback on Bacteria Reduction Plan activities


 Stay informed and apprised of all Bacteria Reduction Plan activities

Assist in disseminating accurate information

\bigcirc

Guadalupe River above Canyon Lake TMDL

- Bacteria impairment for contact recreation in a 3.5 mile reach of Guadalupe River in Kerrville
- Placed on 303(d) list in 2002
- TMDL approved in 2007
- Implementation Plan approved in 2011



TMDL Implementation Plan Year 1







Key Elements

- TMDL
- Implementation Plan
- Status Updates
- Telling Our Story



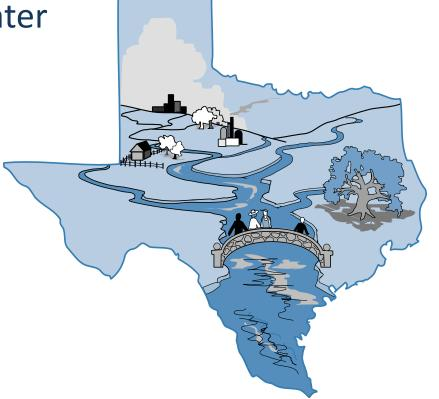


What is a TMDL?

Total <u>Maximum Daily Load</u>

A basis for restoring water

quality







Federal Legal Requirements

- Clean Water Act
 - Identify polluted water bodies Section 303 (d)
 - Develop TMDLs to guide restoration







Why do a TMDL?

- Restoration
- Tool
- Sources



TCEQ Adopted: July 25, 2007

One Total Maximum Daily Load for Bacteria in the Guadalupe River Above Canyon Lake

For Segment Number 1806

Prepared by the:

Chief Engineer's Office, Water Programs, TMDL Section

TEXAS COMMISSION ON ENVIRONMENTAL QUALITY





What is an I-Plan?







Why do an Implementation Plan?

- TMDL requirement
- Developed by stakeholders
- Approved by TCEQ 8/31/2011



Approved August 31, 2011

Implementation Plan for One Total Maximum Daily Load for Bacteria in Guadalupe River Above Canyon Lake Segment 1806

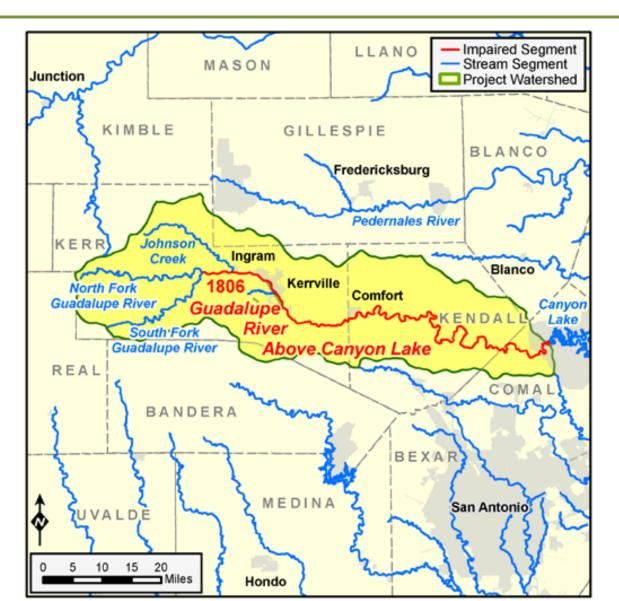
Water Quality Planning Division, Office of Water

TEXAS COMMISSION ON ENVIRONMENTAL QUALITY





Why GRACL?







Ultimate Goal

Reduce bacteria concentrations



copyright Matthew Lee High









9


Bacteria Reduction Plan

- Funded by TCEQ Non Point Source Program
- \$475,201 Total Project
 - 60% Federal Funding (\$285,121)
 - 40% Local Match (\$190,080)
- October 15, 2011 August 31, 2014
- Partners
 - UGRA
 - City of Kerrville
 - Kerr County
 - TXDOT



Wildlife

- Install bird exclusion/deterrent structures
- Reduce bird feeding
- Manage waterfowl population
- Partners involved:
 - UGRA
 - City of Kerrville
 - Kerr County
 - -TxDOT



copyright Matthew Lee High





Wildlife Results

- Install bird exclusion/deterrent devices
 - Bird deterrent structures designed for SH 16 and SH 534 bridges
 - Plans reviewed by local partners
 - Comments incorporated
 - TXDOT utility installation agreement
 - Publically bid
 - Contractor selected
 - Construction start date December 17th



Wildlife Results

 Installation of bird deterrent structures on three sections of SH 16 bridge



Lane closures – one lane in each direction



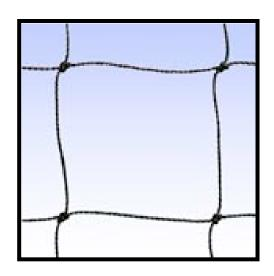
Spikes







Netting



3/4-inch mesh polyethylene

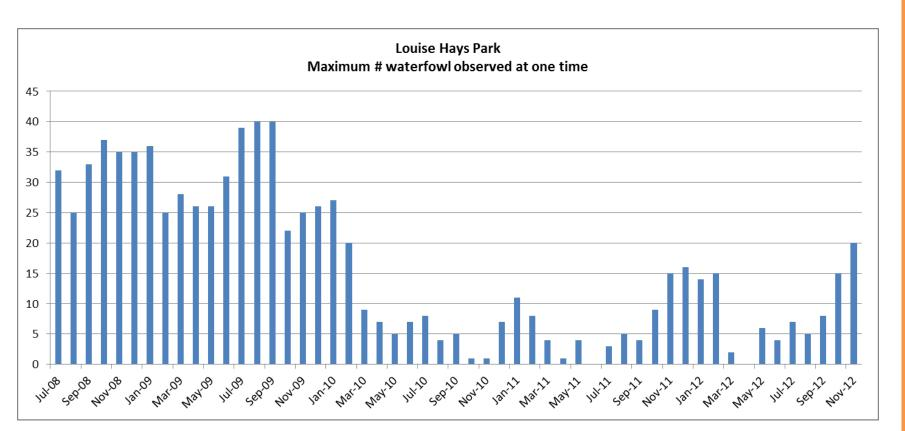






Wildlife Results

- Reduce bird feeding
- Manage waterfowl population

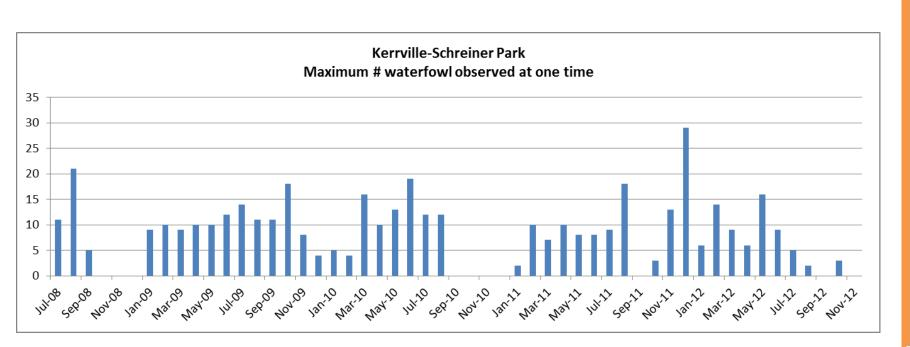






Wildlife Results

- Reduce bird feeding
- Manage waterfowl population

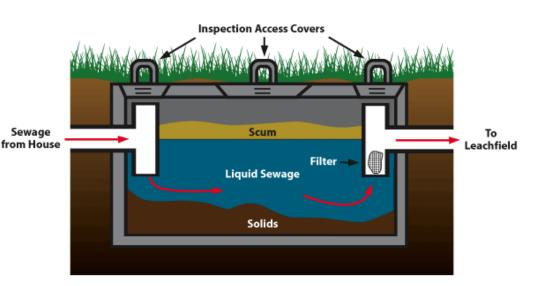






Human Contributions

- Ongoing lateral sewage line replacement
- Sewer inspection and rehabilitation
- OSSFs
- Partners involved:
 - UGRA
 - City of Kerrville
 - Kerr County
 - TxDOT







- Improvements to wastewater collection systems
 - \$7,938,219.60 spent on improvements
 - 25,660 lateral feet of collection line system repaired/replaced
 - 1 lift station replaced (Birkdale)
 - 15 manholes replaced
 - 59 manholes rehabilitated
 - -9 city cleanouts replaced
 - 276 customer service cleanouts repaired





- Gravity main footage
 - 54,481 lateral feet inspected via camera
 - 190,225 lateral feet cleaned/vacuumed
 - 1,698 lateral feet root sawed

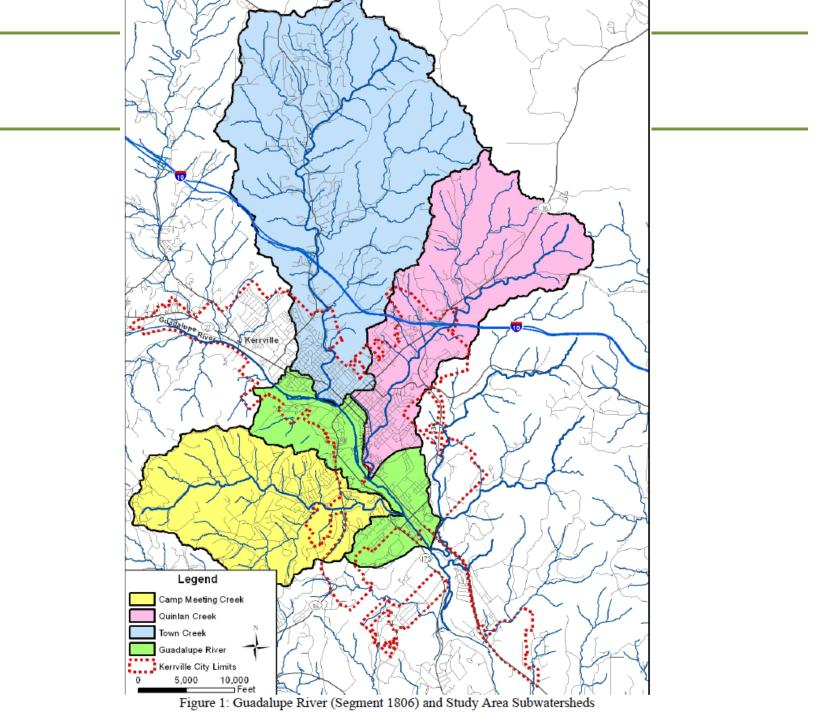






- Mapping of On-site Sewage Facilities (OSSF)
 - Designate priority area 300 feet from waterbody
 - Identify properties in area
 - Cross reference with OSSF database









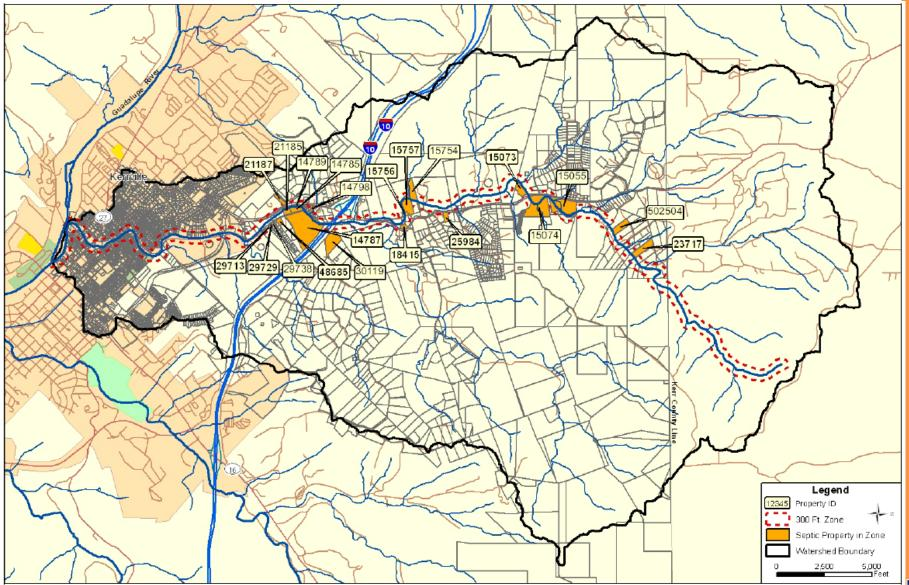


Figure 2: Town Creek Septic System Priority Zone



Summary of OSSFs in priority area

Watershed	Total Number of Septic Properties	Number of Septic Properties in Priority Area
Town Creek	276	21
Camp Meeting Creek	906	69
Quinlan Creek	121	9
Guadalupe River	84	6
Total	1390	105



Pet Waste

- Implement education program
- Install pet waste stations
- Partners involved:
 - UGRA
 - City of Kerrville
 - Kerr County





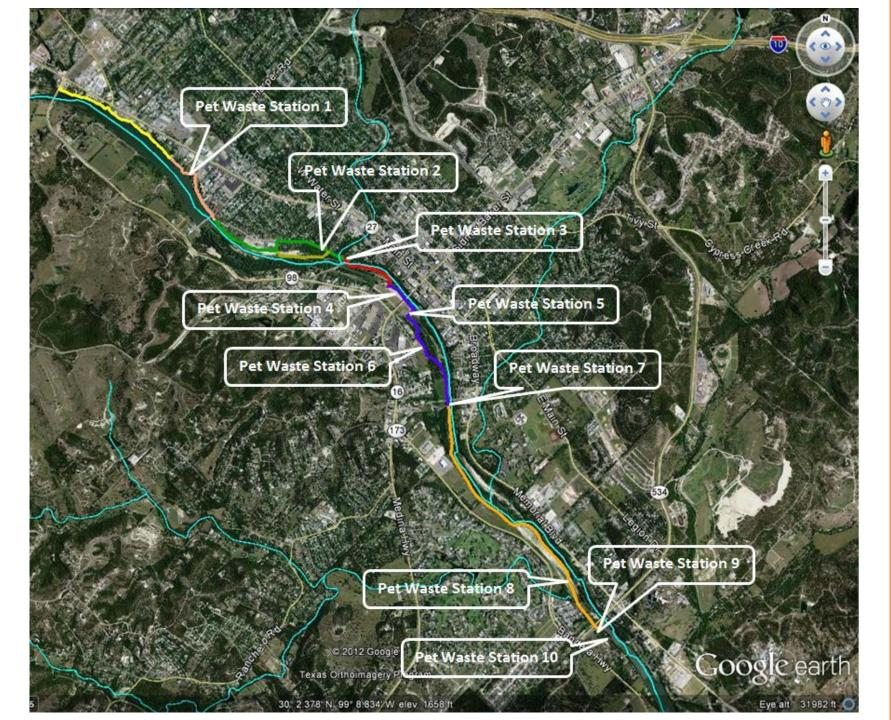


Pet Waste Results

- Seven active station in Flat Rock Park
- Five active stations in Kerrville Parks
- Ten planned stations along River Trail











Pet Waste Results

- Education materials in Years 2 and 3
- Effectiveness monitoring
 - Weekly monitoring
 - -80-100 pounds of waste/month
 - -2,700 pounds removed since November 2010
 - 1,207 pounds removed in Year One





Urban Runoff

- Storm water education programs
- River clean ups
- Street sweeping
- Partners involved:
 - UGRA
 - City of Kerrville







Urban Runoff Results

- Interactive kiosk coming soon
- Watershed model presentations
- Clean ups
 - 2012 UGRA Annual River Clean 11,165 pounds
 - UGRA Annual River Crossing Clean Up Program
 16,170 pounds
 - Tim Lewis work on Town Creek
- City of Kerrville 488 hours of street sweeping











Wastewater

- Monitor and report E. coli concentrations
- Partners involved:
 - Local WWTFs
 - TCEQ TMDL Program



Wastewater Results

- WWTFs
- TCEQ TMDL Program
 - Review water quality data
 - Single WWTF not currently operating

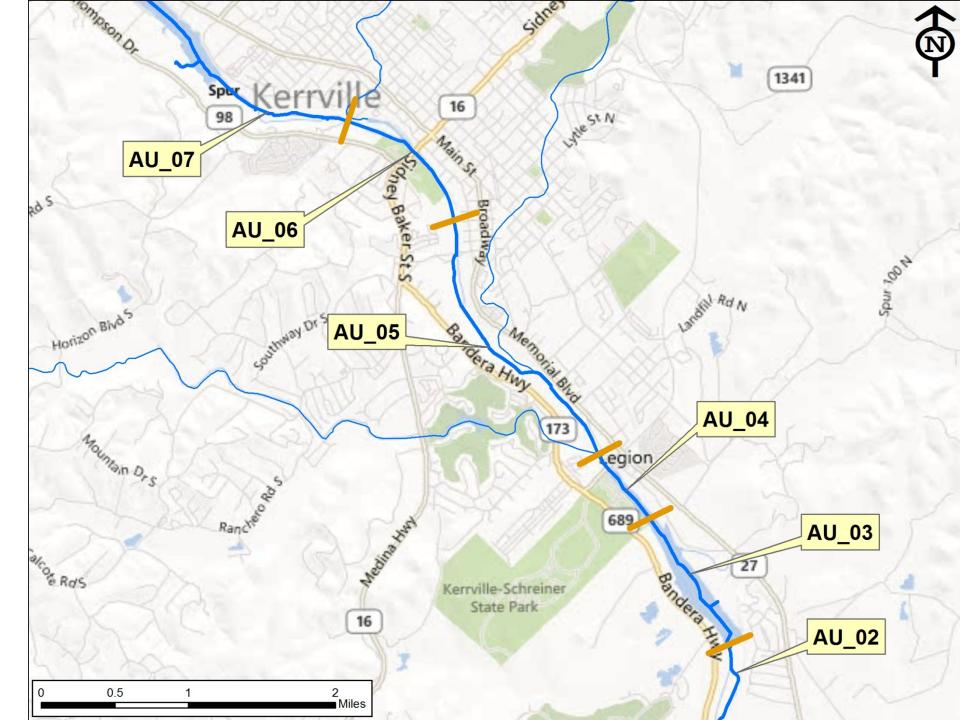




Texas Integrated Reports

- Segment 1806
- Contact recreation use
 - − *E. coli* samples
 - Geometric mean exceeds 126 cfu/100mL







What's Next?

Year 2

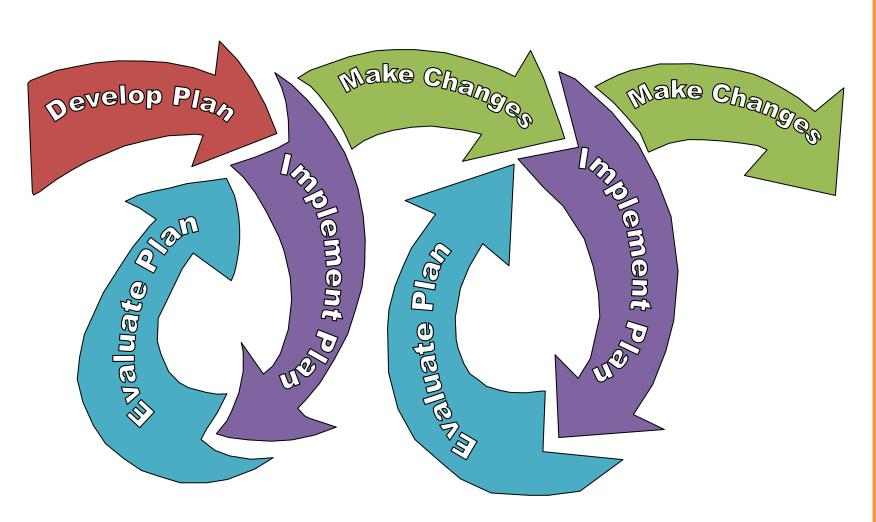
- Continuation of Year 1 activities
- Complete bird deterrent structures
- Install pet waste stations
- Waterfowl management
- OSSF homeowner's guide
- Education
- Evaluating effectiveness







Adaptive Management





























Home | AIR | LAND | WATER | Public | Businesses | Governments

Site Navigation

Licensing

Recycling

Reporting

Rules

□ Data

Maps

Public Notices

Publications

Records

Webcasts

Cleanups, Remediation

Emergency Response

Permits, RegistrationsPreventing Pollution

You are here: Home > Water Quality > Total Maximum Daily Load Program > Gilleland Creek: Implementing a TMDL for Bacteria

» Questions or Comments: tmdl@tceq.texas.gov

> Taylor Municipal

Gilleland Creek: Implementing a TMDL for Bacteria

The goal of this project is to make recreation safe in Gilleland Creek by reducing bacteria. The adopted TMDL and the approved I-Plan combined are the road map to improving water quality in the creek.

Back to TMDL Projects

Watershed County: Travis

Parameter: Bacteria River Basin: Colorado

Segment: 1428C

Overview

Why there's a project for Gilleland Creek

Participate

Ways to get involved, including meeting notices

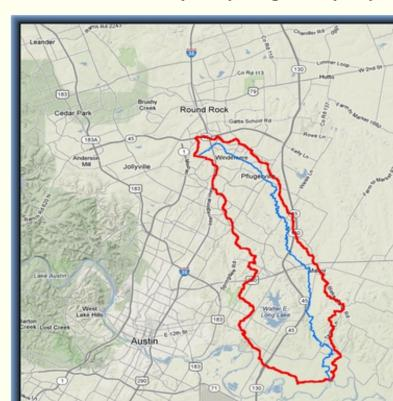
Partners

People and agencies working on this project

· Status and Activities

What's going on and what's been done to improve water quality

Videos, News, and Galleries Videos, news, maps, and photos



Click map to see monitoring stations, permitted discharges, flood control project sites, and educational inititatives

Austin-Bergstrom

.

About Us

Contact Us

How 's our Customer Service? Please fill out our Customer

Google maps

Displaying content from www.tceq.texas.gov

The content displayed below and overlaid onto this map is provided by a third party, and Google is not responsible for it. Information you enter below may become available to the third party.



- Gilleland Creek
 - ☐ Gilleland-AUs
 - Gilleland Creek Watershed
 - - Watershed Outline

 - General Information
 - ☐ ☑ Gilleland General Information
 - Pet Waste

Pet Waste Travis County and City of Pflu

- Gilleland General Information
 - Water Quality Ordinances
 Water Quality Ordinances The Travis Coun
- Gilleland General Information
 - Wastewater Ci

Wastewater City of Austin, City of Pflug

- Gilleland General Information
 - Riparian Zones

Riparian Zones Texas Wildlife Service

- Gilleland General Information
 - Septic Systems
 Septic Systems The authorized agents (Tr
- Retrofitting Flood Control

